

Attachment A

Memoranda of Mining Leases

This page intentionally left blank

December 2012 Attachment A



Table of Contents

Memoranua of Mining Leases of Purchase Agreements	
Andersen, Clint	
Andersen, Donald and Lynda	
Andersen, Irene	
Bakewell-Andis Ranch, LLP	
Barnard, Robert and Alice	
Barnard, William and Joyce	
Black Stone Minerals Company, L.P	
Daniel, Chris and Amy	
Daniel Properties, LLC	
Ellison	
Elston Bros. Realty Co., LLC	
Elston, Richard	
Guess and Swirczynksi	
Jozwik, Francis and Phyllis	
Jozwik, Paul and Janet	
Kellberg	
Laesch, Carol	
Laesch, Fredrick and Marilyn	
Laesch, Rev. Norman and Joyce	
Laesch, Roger and Jeanette	
Laesch, Steven and Elizabeth	
Laesch, William	
Lovell and Johnson	
Lowham	
Medsker	
Mueller	
Peterson & Son, Inc	
Putnam & Putnam, LLP	
Sander	
Spencer	
Stritar	A-66
TerraTecTonics Corporation	A-68
Viel	A-78
Wilson	A-80
Other Mining Lease Documents	
USDOI BLM Affidavit of Payment for Mining Claims	A-70
Neutron Energy, Inc. Quitclaim Deed and Assignment	
Denver Uranium Purchase Agreement	

A-i

This page intentionally left blank

December 2012 Attachment A

50-41010-G FILF

MEMORANDUM OF MINING LEASE

STATE OF South Dakota)	
)	SS
COUNTY OF Fall River)	

KNOWN ALL MEN BY THESE PRESENTS THAT:

Clint E. Andersen of Edgemont, SD 57735, as Lessor, has executed and delivered to DENVER URANIUM COMPANY, LLC, a Colorado LLC, 9910 East Costilla, Suites F and G, Centennial, Colorado 80112 (herein called "DENVER URANIUM"), as Lessee, a Mining Lease thereto dated October 21, 2005, covering lands situated in Fall River County, South Dakota, said land being more particularly described as follows, to-wit:

Township 7 South, Range 1 East, Black Hills Meridian
Section 10: SE1/4SE1/4
Section 11: SW1/4SW1/4
Section 14: NW1/4NW1/4
Section 15: NE1/4NE1/4

Containing 160.00 acres, more or less.

AND WHEREAS, duplicate copies of said Mining Lease are in the possession of Clint E. Andersen, and DENVER URANIUM COMPANY, LLC, where the same may be examined at the above addresses by any person having the lawful right or legitimate interest therein during normal business hours.

NOW THEREFORE, for the consideration set out in said Mining Lease, Clint E. Andersen, hereby grants unto DENVER URANIUM COMPANY, LLC, all rights as specified in such lease into and upon the land covered thereby, being the lands described and referred to above, for the purposes and considerations therein set forth. Reference is hereby made to said Mining Lease for all purposes and said document is made a part hereof to the same extent and with the same force and effect as though the same were fully and completely incorporated herein.

IN WITNESS WHEREOF, the parties hereto have executed this instrument this 10 day of

GRANTOR.

MARKUNIV

GRANTEE: DENVER URANIUM COMPANY, LLC

ging Member -

By: Richard F. Clement, Jr.

Title:

rrepared by: LoneTree Energy & Associates 141 Union Blvd., Suite 260 Lebswood, CO 80228 303-233-8700

ACKNOWLEDGMENT

TATE OF	} se:	
COUNTY OF		
oroon(e) described in and t	who executed the Within and	day of, 2006, before me, a Notary heared Clint B. Andersen, known to me to be the identical differegoing instrument and acknowledged to me that she ed for the uses and purposes therein set forth.
N WITNESS WHEREOF bove.	, I have hereunto set my ha	and affixed my Official Seal the day and year first written
	·	Notary Public
	•	Residing at:
My Commission Expires:		
	ACKNO	OWLEDGMENT
STATE OF New M	(exico) alillo) ss:	
DENVER URANIUM CO	BERED, That on this 10 mpANY, LLC, known to no astrument and acknowledge and purposes therein set forti	meaned Richard R. Clament Is the Middle and Man 12 for ne to be the identical person(s) described in and who executed id to me that she executed the same as her free and voluntary
IN WITNESS WHEREOI above.	F, I have hereunto set my h	and and affixed my Official Seal the day and year first written
My Committee	OFFICIAL SEAL Marya Pezzano NOTARY PUBLIC STATE OF NEW MEXICO clos Expires: 6-7-07	Residing at: 3400 Calle del Marte N Albuquerges, NM 87110
My Commission Expires:	6-9-09	() ()

PREPARED BY: JIM
BONNER
5575 DTE PARKWAY
\$140

OREEN WOOD YILLAGE, ED
503-790-7528

80111

MEMORANDUM OF MINING LEASE

STATE OF SOUTH DAKOTA)
) ss
COUNTY OF FALL RIVER)

KNOWN ALL MEN BY THESE PRESENTS THAT:

Donald J. and Lynda J. Andersen, husband and wife, whose address is 10194 Argentine Road, Edgemont SD 57735 ("Lessor"), has executed and delivered to Powertech (USA). Inc. ("Lessee"), 5575 DTC Parkway, Suite 140. Greenwood Village, CO 80111, a South Dakota corporation, herein called "Powertech", a mining lease thereto dated May 1, 2012, covering lands situated in Fall River County, South Dakota, said land being more particularly described as follows, to-wit:

Township 7 South, Range 1 East
Section 10: E½NW¼SW¼, less lots
Containing 15 acres, more or less

AND WHEREAS, duplicate copies of said Mining Lease are in the possession of Donald J. and Lynda J. Andersen and Powertech, where the same may be examined at the above addresses by any person having the lawful right or legitimate interest therein during normal business hours.

NOW THEREFORE, for the consideration set out in said Mining Lease, Donald J. and Lynda J. Andersen hereby grant unto Powertech, all rights as specified in such lease into and upon the land covered thereby, being the lands described and referred to above for the purposes and considerations therein set forth. Reference is hereby made to said Mining Lease for all purposes and said document is made a part hereof to the same extent and with the same force and effect as though the same were fully and completely incorporated herein.

1N WITNESS WHEREOF, the parties hereto have executed this instrument this day of Suplember. 2012.

GRANTORS:

Donald J. Andersen

ynda J. Andersen

By: James A. Bonner Title: VP Exploration ACKNOWLEDGEMENT IN REPRESENTATIVE CAPACITY COUNTY OF <u>Fall River</u>)s On this 20 day of November . 2012. before me. Jud; the location of the undersigned officer, personally appeared Donald J. and Lynda J. Andersen, husband and wife, known to me to be the persons whose names are subscribed to the within instrument and acknowledged that they executed the same for the purposes therein contained. WHEREOF, I hereunto set my hand and official seal. ACKNOWLEDGEMENT IN REPRESENTATIVE CAPACITY COUNTY OF Anapahore) On this the 28 day of Siplantia . 2012, before me.

The cundersigned officer. personally appeared James A. Bonner, who acknowledged himself to be the Vice President of POWERTECH (USA), INC., and he. being authorized so to do, executed the foregoing instrument for the purpose therein contained. IN WITNESS WHEREOF. I hereunto set my hand and official seal. **BARBARA HOUSTON NOTARY PUBLIC** (SEAL) STATE OF COLORADO My CommayiGPMMIRRION EXPIRES 03/09/2016

GRANTEE: Powertech (USA) Inc.

Prepared by:
Powertech (USA), INC.
6200 S. Troy Circle #150
Centennial, CO 80111
303-790-7528

STATE OF SOUTH DAKOTA
)
ss.

COUNTY OF FALL RIVER
)

KNOW ALL MEN BY THESE PRESENTS THAT:

IRENE R. ANDERSEN, widow of Edwin H. Andersen, HC 59, Box 20, Edgemont, SD 57735, as Lessor, has executed and delivered to Denver Uranium Company, LLC, a Colorado LLC, 6200 S. Troy Circle, Suite 150, Centennial, CO 80111, as Lessee, a Mining Lease thereto dated August 19, 2005, covering lands situated in Fall River County, South Dakota, said land being more particularly described as follows, to-wit:

Township 7 South, Range 1 East, Black Hills Meridian

Section 10: SE/4SE/4
Section 11: SW/4SW/4

Section 14: NW/4NW/4
Section 15: NE/4NE/4

Containing 160 acres, more or less, in Fall River County, South Da

AND WHEREAS, duplicate copies of said Mining Lease are in the possession of Irene R. Andersen and Denver Uranium Company, LLC, where the same may be examined at the above addresses by any person having the lawful right or legitimate interest therein during normal business hours.

NOW THEREFORE, for the consideration set out in said Mining Lease, Irene R. Andersen, hereby grants unto Denver Uranium Company, LLD, all rights as specified in such lease into and upon the lands covered thereby, being the lands described and referred to above, for the purposes and considerations therein set forth. Reference is hereby made to said Mining Lease for all purposes and said document is made a part hereof to the same extent and with the same force and effect as though the same were fully and completely incorporated herein.

IN WITNESS WHEREOF, the parties herete have executed this instrument this day of august, 2007.


GRANTED Benver Uranium Company, LLC.

Irene R. Andersen

Title: Managery Warber

INDIVIDUAL ACKNOWLEDGEMENT

STATE OF Jordh Salate
COUNTY OF fall Live) SS.
BE IT REMEMBERED, that on this day of
IN WITNESS WHERE, I have hereunto set my hand and affixed my Official Seal the day and year first written above.
My Commission Expires: LYNDA J. ANDERSEN Notary Public Notary Public Residing at: Edgmont, SD
ACKNOWLEDGEMENT IN REPRESENTATIVE CAPACITY
STATE OF COLORADO) ss.
COUNTY OF ARAPAHOE)
BE IT REMEMBERED, that on this 28 day of Quant, 2007, before me, a Notary Public in and for said County and State, personally appeared furnation of DENVER URANIUM COMPANY, LLC., known to me to be
the identical person described in and who executed the within and foregoing instrument and acknowledged to me that he executed the same as his free and voluntary act and deed for the uses and purposes therein set forth.
IN WITNESS WHEREOF, I have hereunto set my hand and affixed my Official Seal the day and year first written above.
My Commission Expires: KIM M. KENNEDY NOTARY PUBLIC STATE OF COLORADO Notary Public Residing at" Limna, Coloralo
MV Commission Funtage as we want



MEMORANDUM OF MINING LEASE

STATE OF South Dalos	STATE OF SOUTH DANOTA, 39606 COUNTY OF CUSTERIAS 39606 Filed the Stey of 110 county of 250 county of
COUNTY OF Author and Fall River	PEGESTER OF DEEDS FEE \$ 127 & DEPUTY
KNOWN ALL MEN BY THESE PRESENTS THAT:	· · · · · · · · · · · · · · · · · · ·

Lois J. Bakewell, Trustee of the Lois J. Bakewell Trust of 16730 E. Inca Avenue, Fountain Hills, AZ 85268-4524 as Lessor, has executed and delivered to DENVER URANIUM COMPANY, LLC, A Colorado LLC, 9910 East Costilla, Suites f & G, Centennial, Colorado 80112, herein called "DENVER URANIUM" as Lessee, a Mining Lease thereto dated September 7th, 2005, covering lands situated in Custer County and Fall River County, South Dakots, said land being more particularly described as follows, to-wit:

> Township 6 South, Range 1 East, Black Hills Meridian Section 31: NE/4, E/2NW/4, Lots 2(36.99) 3(37.11) 4(37.33), B/2/SW/4, SE4

Containing 591.43 acres, more or less, in Custer County, South Dakota

Township 7 South, Range 1 East, Black Hills Meridian Section 6: Lot 3(39.51) 4(37.15)

Containing 76.66 acres, more or less.

AND WHEREAS, duplicate copies of said Mining Lease are in the possession of Lois J. Bakewell, Trustee of the Lois J. Bakewell Trust, and DENVER URANIUM COMPANY, LLC, where the same may be examined at the above addresses by any person having the lawful right or legitimate interest therein during normal business hours.

NOW THEREFORE, for the consideration set out in said Mining Lease, Lois J. Bakewell, Trustee of the Lois J. Bakewell Trust, hereby grants unto DENVER URANIUM COMPANY, LLC, all rights as specified in such lease into and upon the land covered thereby, being the lands described and referred to above, for the purposes and considerations therein set forth. Reference is hereby made to said Mining Lease for all purposes and said document is made a part hereof to the same extent and with the same force and effect as though the same were fully and completely incorporated herein.

IN WITNESS WHEREOF, the parties hereto have executed this instrument this

GRANTOR:

Lois J. Bakewell, Trustee of the Lois J. Bakewell Trust

Trudie

GRANTEE: DENV

URANIUM COMPANY, LLC

By: Richard F. Cle aging brember

INDIVIDUAL ACKNOWLEDGMENT

STATE OF ARIZONA
COUNTY OF MARICOPA
BB IT REMEMBERED, That on this 30th day of May 2006, before me, a Notary Public in and for said County and State, personally appeared Lois J. Bakewell, Trustee of the Lois J. Bakewell Trust, known to me to be the identical person(s) described in and who executed the within and foregoing instrument and acknowledged to me that she executed the same as her free and voluntary act and deed for the uses and purposes therein set forth. IN WITNESS WHEREOF, I have hereunto set my hand and affixed my Official Scal the day and year first written above.
Notary Public Residing at: 13404 N. 4/Nortana D Thn. Hilla AZ 85268 My Commission Expires (Tan. 3, 8010) OFFICIAL SEAL DEANNA M. WORKMAN Netwy Public - State of Advance MAPRICOMA COUNTY My season, supplies days, 3, 8010
My Commission Express (1)
: ACKNOWLEDGMENT IN REPRESENTATIVE CAPACITY
STATE OF New Mexico; COUNTY OF Bernalillo; 88:
BE IT REMEMBERED, That on this O day of MAY 2006, before me, a Notary Public in and for said County and State, personally appeared Richard F. Clement, Ir. the League Mumber for DENVER URANIUM COMPANY, LLC, known to me to be the identical person(s) described in any who executed
the within and foregoing instrument and acknowledged to me that she executed the same as her free and voluntary act and deed for the uses and purposes therein set forth.
act and deed for the uses and purposes therein set forth. IN WITNESS WHEREOF, I have hereunto set my hand and affixed my Official Seal the day and year first written above.
act and deed for the uses and purposes therein set forth. IN WITNESS WHEREOF, I have hereunto set my hand and affixed my Official Seal the day and year first written

337607

Serie of Sculin Domina 1888
Courty of Fall River
Filed For Record

2 "A Eay of Neverable 20 06
Filed For Record

2 "A Eay of Neverable 20 06
Filed For Record

Recording Page of Dodo

Recording 12.00CK

Files Non Sec 12.00CK

Files Non Sec 12.00CK

Rep Number 23822 // Page 18.00CK

Files Non Sec 12.00CK

-- llah-os

Prepared by:

Edward M. Topham Neutron Energy, Inc. 5320 North 16th Street, No. 114 Phoenix, AZ 85016-3241 Telephone: (602) 795-1664

PRODUCTION OF DEEDS FEE \$ 12 DEPUTY

Memorandum of Mining Lease (Short Form)

THIS MEMORANDUM OF MINING LEASE (SHORT FORM) is made and entered into effective September 30, 2006; by and between ROBERT N. BARNARD and ALICE H. BARNARD (hereinafter "Lessor"), currently residing at 1131 Stafford, Casper, WY 82609, and KELSEY BOLTZ (hereinafter "Lessee"), currently residing at 6606 North Hillside Drive, Paradise Valley, AZ 85253-4072 (both Lessor and Lessee being collectively referred to hereinafter as the "Parties").

WITNESSTH:

WHEREAS, the Parties hereto entered into a Mining Lease (hereinafter "Lease") effective November 22, 2005, covering lands more particularly described as follows (hereinafter as the "Leased Premises:):

Township 6 South, Range I East, B.H.M.

Section 19: E1/2 NW1/4; S1/2 NE1/4; SE1/4; E1/2 SW1/4, Lots 3 and LOT 4;

Section 30: NE1/4, E1/2 W1/2; Lots 1, 2, 3 and 4;

Section 31: Lot 1

Containing 979.09 acres, more or less, Custer County, South Dakota

WHEREAS, pursuant to said Lease and in consideration of the rentals, royalties, and mutual covenants contained therein, Kelsey Boltz was granted certain access and mining rights on and in the Leased Premises, for a period of ten (10) years, and so long thereafter as certain minerals (excluding coal, oil, gas, gasoline, sulphur, condensates and associated hydrocarbon substances) are produced from said Leased Premises; said Lease being in the possession of all Parties thereto.

NOW THEREFORE, this Memorandum of Mining Lease (Short Form), made in recordable form and duly recorded in the Office of the Clerk of Fall River County, South Dakots, shall, for all purposes, serve notice of the Lease and for all purposes hereinafter give notice of the effective date thereto;

This Memorandum is executed by EDWARD M. TOPHAM as Agent on behalf of the Lessee, Kelsey Boltz, under authority granted to said Agent under that certain Agreement to Represent as Agent for Mining Interests executed by Kelsey Boltz in his favor, on January 1, 2006.

IN WITNESS WHEREOF this Memorandum is executed on this 1st day of August, 2006, by EDWARD M. TOPHAM.

Memorandum of Mining Lease - Jozwik 0003: Page 1 of 2

Doc SDF000043

KELSEY BOLTZ

EDWARD M. TOPHAS

Agent for Kelsey Boltz, the herein named Lessee

5320 North 16th Street, No. 114

Phoenix, AZ 85016-3241

Acknowledgment

State of Arizona)
) s.
County of Maricopa)
	,

On this 157 day of August, 2006, before me personally appeared EDWARD M. TOPHAM, acting as agent on behalf of Kelsey Boltz, under authority granted to him in the above-referenced Agreement, who is known to me to be the person described in, and who executed the foregoing Memorandum of Mining Lease (Short Form) and acknowledged that he executed same for the purposes expressed therein, having authority to so do.

IN WITNESS WHEREOF, I have set my hand and official seal.

My Commission Expires:

February 24, 2010

Maudi Gomez Notary Public



Memorandum of Mining Lease - Jozwik 0003: Page 2 of 2

Prepared by:

Edward M. Topham Neutron Energy, Inc. 5320 North 16th Street, No. 114 Phoenix, AZ 85076-3241

(602) 795-1664

STATE OF SOUTH DAKOTA,
COUNTY OF CUSTEFUSS.

Find Hypol Day of LLOW SECOND L CO COCCUPY

SOON 4/ OF MIND PAGE 958

REGISTER OF DEEDS FREE 12 - TO DEPUTY

Memorandum of Mining Lease (Short Form)

THIS MEMORANDUM OF MINING LEASE (SHORT FORM) is made and entered into effective September 30, 2006; by and between WILLIAM N. BARNARD and JOYCE M. BARNARD (hereinafter "Lessor"), currently residing at 421 South Center, Casper, WY 82601, and KELSEY BOLTZ (hereinafter "Lessee"), currently residing at 6606 North Hillside Drive, Paradise Valley, AZ 85253-4072 (both Lessor and Lessee being collectively referred to hereinafter as the "Parties").

WITNESSTH:

WHEREAS, the Parties hereto entered into a Mining Lease (hereinafter "Lease") effective November 22, 2005, covering lands more particularly described as follows (hereinafter as the "Leased Premises:):

Township 6 South, Range 1 East, B.H.M.

Section 19: B1/2 NW1/4; S1/2 NE1/4; SE1/4; E1/2 SW1/4, Lots 3 and LOT 4;

Section 30: NE1/4, E1/2 W1/2; Lots 1, 2, 3 and 4;

Section 31: Lot 1

Containing 979.09 acres, more or less, Custer County, South Dakota

WHEREAS, pursuant to said Lease and in consideration of the rentals, royalties, and mutual covenants contained therein, Kelsey Boltz was granted certain access and mining rights on and in the Leased Premises, for a period of ten (10) years, and so long thereafter as certain minerals (excluding coal, oil, gas, gasoline, sulphur, condensates and associated hydrocarbon substances) are produced from said Leased Premises; said Lease being in the possession of all Parties thereto.

NOW THEREFORE, this Memorandum of Mining Lease (Short Form), made in recordable form and duly recorded in the Office of the Clerk of Fall River County, South Dakota, shall, for all purposes, serve notice of the Lease and for all purposes hereinafter give notice of the effective date thereto;

This Memorandum is executed by EDWARD M. TOPHAM as Agent on behalf of the Lessee, Kelsey Boltz, under authority granted to said Agent under that certain Agreement to Represent as Agent for Mining Interests executed by Kelsey Boltz in his favor, on January 1, 2006.

IN WITNESS WHEREOF this Memorandum is executed on this 1" day of August, 2006, by EDWARD M. TOPHAM.

Memorandum of Mining Lease - Jozwik 0004: Page 1 of 2

Doc SDF000044

KELSEY BOLTZ

EDWARD M. TOPHAM

Agent for Kelsey Boltz the herein named Lessee

5320 North 16th Street, No. 114

Phoenix, AZ 85016-3241

Acknowledgment

State of Arizona)
) s
County of Maricopa)
)


On this 1st day of August, 2006, before me personally appeared EDWARD M. TOPHAM, acting as agent on behalf of Kelsey Boltz, under authority granted to him in the above-referenced Agreement, who is known to me to be the person described in, and who executed the foregoing Memorandum of Mining Lease (Short Form) and acknowledged that he executed same for the purposes expressed therein, having authority to so do.

IN WITNESS WHEREOF, I have set my hand and official seal.

My Commission Expires:

February 24, 2010

Maudi Gomez Notary Public



Memorandum of Mining Lease - Jozwik 0001: Page 2 of 2

Prepared by: Powertech (USA) Inc.
6200 S. Troy Circle, Suite 150
Centennial, CO 80111
303-790-7528

M2799-001

MEMORANDUM OF MINING LEASE

STATE OF SOUTH DAKOTA
COUNTY OF FALL RIVER

THIS MEMORANDUM of Mining Lease, by and between BLACK STONE MINERALS COMPANY, L.P., a Delaware limited partnership, whose address is 1001 Fannin, Suite 2020, Houston, Texas 77002-6709, hereinafter called Lessor, and POWERTECH (USA), INC., a South Dakota corporation, whose address is 9200 South Troy Circle, Centennial, Colorado 80111, hereinafter called "POWERTECH".

WITNESSETH: That Lessor, for a valuable consideration and in consideration of the covenants of POWERTECH set forth in that certain Mining Lease made and entered into as of April 2nd, 2007, by and between the parties hereto, does hereby grant, demise, lease and let unto said POWERTECH the exclusive right to mine, remove and dispose of all uranium, thorium and other fissionable materials, or any other minerals produced in connection therewith through the in situ leach process ("Minerals"), but excluding bentonite, coal, oil, gas, easinghead gasoline, and associated hydrocarbon substances, and all other Minerals not expressly leased to POWERTECH herein, together with the excusive right and privilege to enter upon and use the Property for purposes of surveying, exploring, prospecting, sampling, drilling, developing, mining exclusively by in situ leach methods, stockpiling, removing, shipping, processing, marketing, or otherwise disposing of any of the Minerals and all other rights specifically enumerated in the Mining Lease to the extend Lessor has the right to grant same, covering those lands situated in the County of Fall River, State of South Dakota, described as follows to wit:

Township 7 South, Range I East, R. H. M.
Section 10! NE/4; E/2SW/4; SW/4NW/4SW/4;
SW/4SW/4 Less 3.97 scree in the
Northeast corner of said SW/4SW/4;
W/2SE/4,
Section 11: SE/4SW/4; S/2SE/4,
Section 15: SE/4NE/4; W/2NE/4; W/2; SE/4,

and containing 1,086.03 seres, more or less, herein called the "Property".

The term of said Mining Lease shall be for a Primary Term of Five (5) Years from the date set forth above with the option to extend the Primary Term for an additional Three (3) Years, and so long thereafter as Minerals are being produced from the Property as therein provided.

Reference is hereby made to executed copies of said Mining Lease in possession of Lessor and POWERTECH, respectively, for all of the provisions thereof, and by this reference same are incorporated herein and made a part hereof in all respects as though fully set forth herein.

IN WITNESS WHEREOF, the parties hereto have caused this Memorandum of Mining Lease to be entered into this 2nd day of April 2007.

LESSOR:

BLACK STONE MINERALS COMPANY, L.P.

By: Black Stone Interests, L.L.C.,

Its General Partner

By:

Mark E. Robinson Vice President

Minerals Management and Legal

POWERTECH (USA), INC.

By: '

Richard F. Clement

ACKNOWLEDGEMENTS

STATE OF TEXAS
COUNTY OF HARRIS

Before me, the undersigned, a Notary Public in and for said County and State, on this day personally appeared Mark E. Robinson, known to me to be the person and office whose name is subscribed to the foregoing instrument and acknowledged to me that the same was the act of the said Black Stone Interests, L.L.C., General Partner of BLACK STONE MINERALS COMPANY, L.P., a Delaware limited partnership, and that he executed the same as the act of said partnership for the purposes and consideration therein expressed and in the capacity therein stated.

Given under my hand and seal this the day of April 2007.

My Cooling 16h Repires

Notary Public, State of Texas

NEW MEXICO STATE OF COLORADO

COUNTY OF Bernafillo

On this day of April, 2007, before me, the undersigned officer, personally appeared Richard F. Clement, Jr. of POWERTECH, known to me (or satisfactorily proven) to be the person whose name is subscribed to the foregoing and who acknowledged that he executed the foregoing instrument for the purposes therein contained for and on behalf of POWERTECH (USA), INC.

In witness whereof, I hereunto set my hand and seal.

My Commission Expires

T Louing Lessed POWERTECH (formerly Denver Unamon) Mc2799-001 Uranhi den dot

MACONALI BESSON (Y/U) | YW 0 |
Martin of Hon Monto
DANING V WICHA



Record 2007	Page 178 Hunu 180	14.00ch	247Ch
County of Fall River Filled For Record	Book 72M F	Recording FEES Non Std Transfor	Key Number 25

00-41012 prepared by: style

MEMORANDUM OF MINING LEASE		
STATE OF SOUTH DAKOTA, 39605		
Filed this Day of 1111 20 Day 1 Lordoof A		
BOOK 4 OF MINCPAGE 74		
18 Trances massen		
REGISTER OF DEEDS FEE \$ 18 CEPUT		
my Daniel, husband and wife, of 8000 Pollock Road, vered to DENVER URANIUM COMPANY, LLC, A entennial, Colorado 80112, herein called "DENVER ctober 18, 2005, covering lands situated in CUSTER cribed as follows, to-wit:		
Black Hills Meridian 8), S/2SW/4		
uster County, South Dakota		
Lease are in the possession of Daniel Properties, LLC ENVER URANIUM COMPANY, LLC, where the same ring the lawful right or legitimate interest therein during in said Mining Lease, Daniel Properties, LLC and Chris NIUM COMPANY, LLC, all rights as specified in such is described and referred to above, for the purposes and to said Mining Lease for all purposes and said document me force and effect as though the same were fully and these executed this instrument this		
By: Richard F. Clement Jr. Title: Menaging Musber		

INDIVIDUAL ACKNOWLEDGMENT

A	W W W W W W W W W W W W W W W W W W W
STATE OF HOMESON	
COUNTY OF BENTON 38:	
BE IT REMEMBERED, That on this _9_ da	y of June 2006, before me, a Notary
Public in and for said County and State, personally appears	
Daniel Properties, LLC, known to me to be the identical perforegoing instrument and acknowledged to me that she exe	
the uses and purposes therein set forth.	·
IN WITNESS WHEREOF, I have hereunto set my hand above.	and affixed my Official Seal the day and year first written
CR. O. A Bushaman	
Notary Public	BRENDA JO BUCHANAN
Residing at:	and the state of t
A 1 A 4	
My Commission Expires: April 7 2109	MY COMM. EXP. APRIL 7, 2009
,	
	•
INDIVIDUAL ACK	NAMI EDCMENT
NAME OF STREET	NOW LEDGINEN (
STATE OF Alanas	
1 000	
COUNTY OF BUNTON	
BE IT REMEMBERED, That on this	y of Query, 2006, before me, a Notary
Public in and for said County and State, personally appeare	od Chris Damel and Amy Daniel, known to me to be the
identical person(s) described in and who executed the with	in and foregoing instrument and acknowledged to me that
she executed the same as her free and voluntary act and dec IN WITNESS WHEREOF, I have hereunto set my hand a	ed for the uses and purposes therein set forth.
above.	server my original sour and my min you like withten
0 0 0	
Benca & Buelanan	
Notary Public	BRENDA JO BUCHANAN
Residing at:	NOTARY PUBLIC-STATE OF ARKANSAS
Dai Mai area	BENTON COUNTY MY COMM. EXP. APRIL 7, 2009
	mi primir po (1/1/2 ;) because

MEMORANDUM OF MINING LEASE

STATE OF SOUTH DAKOTA)	PREPARED BY:	POWERTECH (USA) INC
) ss.		6200 S TROY CIRCLE #150
COUNTY OF FALL RIVER)		CENTENNIAL CO 80111

KNOW ALL MEN BY THESE PRESENTS THAT:

DANIEL PROPERTIES, LLC, of 32114 473rd Avenue, Elk Point, SD 57025-6718, as Lessor, has executed and delivered to Denver Uranium Company, LLC, a Colorado LLC, 6200 S. Troy Circle, Suite 150, Centennial, CO 80111, as Lessee, a Mining Lease thereto dated September 12, 2005, covering lands situated in Fall River County, South Dakota, said land being more particularly described as follows, to-wit:

Township 7 South, Range 1 East, Black Hills Meridian

Section 1: Lots 1(40.07), 2(40.19), 3(40.31), 4(40.43), S/2N/2, S/2

Section 2: Lots 1(40.57), 2(40.75), 3(40.93), 4(41.11), S/2, S/2N/2

Section 11: NE/4, N/2SE/4, NE/4NW/4, SE/4NW/4, NE/4SW/4

Containing 1644.36 acres, more or less, in Fall River County, South Dakota

AND WHEREAS, duplicate copies of said Mining Lease are in the possession of Daniel Properties, LLC and Denver Uranium Company, LLC, where the same may be examined at the above addresses by any person having the lawful right or legitimate interest therein during normal business hours.

NOW THEREFORE, for the consideration set out in said Mining Lease, Daniel Properties, LLC, hereby grants unto Denver Uranium Company, LLC, all rights as specified in such lease into and upon the lands covered thereby, being the lands described and referred to above, for the purposes and considerations therein set forth. Reference is hereby made to said Mining Lease for all purposes and said document is made a part hereof to the same extent and with the same force and effect as though the same were fully and completely incorporated herein.

IN WITNESS WHEREOF, the parties hereto have executed this instrument this day of August 2007.

Daniel Properties, LLC

By: Chris Daniel

RANGEE. Denver Uranium Company, LLC.

By: Richard P/C.buert, J.

ACKNOWLEDGEMENT IN REPRESENTATIVE CAPACITY
STATE OF ARCAUSES)) 88. COUNTY OF WASHINGTON)
COUNTY OF WASHINGTON)
BE IT REMEMBERED, that on thisday of
IN WITNESS WHERE, I have hereunto set my hand and affixed my Official Seal the
Jeway year first written above.
My Complisation Expires: 01-12-2010
My Complisation Expires: 01-12-2010 Notary Public Residing at: 1000 SNAVELY RO SMINLANIE, AR TURKS COUNTY TO COUNTY
ACKNOWLEDGEMENT IN REPRESENTATIVE CAPACITY
STATE OF COLORADO) ss.
COUNTY OF ARAPAHOE)
BE IT REMEMBERED, that on this day of august, 2007, before me, a
Notary Public in and for said County and State, personally appeared Library.
of DENVER URANIUM COMPANY, LLC., known to me to be
the identical person described in and who executed the within and foregoing instrument
and acknowledged to me that he executed the same as his free and voluntary act and deed
for the uses and purposes therein set forth.

IN WITNESS WHEREOF, I have hereunto set my hand and affixed my Official Seal the day and year first-written above-

My Commission ExPOSARY PUBLIC STATE OF COLORADO

My Commission Expires 08/02/2008

Notary Public
Residing at" Alma Colombia

Prepared by:

Edward M. Topham Neutron Energy, Inc. 5320 North 16th Street, No. 114 Phoenix, AZ 85016-3241 Telephone: (602) 795-1664

FEES Non Std

Transfer

Key Number

Return To: ______

Memorandum of Mining Lease (Short Form)

THIS MEMORANDUM OF MINING LEASE (SHORT FORM) is made and entered into effective May 30, 2006; by and between BARBARA JACQUELINE S. LAESCH BLLISON (hereinafter "Lessor"), currently residing at 10012 Mayfield Drive, Bethesda, MD 20817, and KELSEY BOLTZ (hereinafter "Lessee"), currently residing at 6606 North Hillside Drive, Paradise Valley, AZ 85253-4072 (both Lessor and Lessee being collectively referred to hereinafter as the "Parties").

WITNESSTH:

WHEREAS, the Parties hereto entered into a Mining Lease (hereinafter "Lease") effective July 25, 2006, covering lands more particularly described as follows (heroinafter as the "Leased Premises:):

Township 7 South, Range 1 East, B.H.M. Section 10: N1/2 NW1/4

Containing 80.00 acres, more or less, Fall River County, South Dakota

WHEREAS, pursuant to said Lease and in consideration of the rentals, royalties, and mutual covenants contained therein, Kelsey Boltz was granted certain access and mining rights on and in the Leased Premises, for a period of ten (10) years, and so long thereafter as certain minerals (excluding coal, oil, gas, gasoline, sulphur, condensates and associated hydrocarbon substances) are produced from said Leased Premises; said Lease being in the possession of all Parties thereto.

NOW THEREFORE, this Memorandum of Mining Lease (Short Form), made in recordable form and duly recorded in the Office of the Clerk of Fall River County, South Dakota, shall, for all purposes, serve notice of the Lease and for all purposes hereinafter give notice of the effective date thereto;

This Memorandum is executed by EDWARD M. TOPHAM as Agent on behalf of the Lessee, Kelsey Boltz, under authority granted to said Agent under that certain Agreement to Represent as Agent for Mining Interests executed by Kelsey Boltz in his favor, on January 1, 2006.

IN WITNESS WHEREOF this Memorandum is executed on this 1th day of August, 2006, by EDWARD M. TOPHAM.

Doc 8DF000032

Memorandum of Mining Lease - Laesch 0006: Page 1 of 2

KELSEY BOLTZ

EDWARD M. TOPHAM

Agent for Kelsey Boltz, the herein named Lessee

5320 North 16th Street, No. 114

Phoenix, AZ 85016-3241

Acknowledgment

State of Arizona)
):
County of Maricopa)
	l l


On this 154 day of August, 2006, before me personally appeared EDWARD M. TOPHAM, acting as agent on behalf of Kelsey Boltz, under authority granted to him in the above-referenced Agreement, who is known to me to be the person described in, and who executed the foregoing Memorandum of Mining Lease (Short Form) and acknowledged that he executed same for the purposes expressed therein, having authority to so do.

IN WITNESS WHEREOF, I have set my hand and official seal.

My Commission Expires:

February 24, 2010

Maudi Gomez Notary Public



preparen by:
Sut Japey
50-41017

MEMORANDUM OF MINING LEASE

STATE OF South Dakota____)

SE

COUNTY OF Custer _____)

STATE OF SOUTH DAKO COUNTY OF CUSTER SS	-36	603	
Filed this 50ey of 11	- mark	11 Palock M	P
SI France	מדושל פנים	Para	, ,
REGISTER OF DEEDS	FEE \$ 12	PD DEPUTY	

KNOWN ALL MEN BY THESE PRESENTS THAT:

Elston Bros. Realty Co., LLC, a Nebraska Limited Liability Corporation principally located at 2227 So. 185th Street, Omaha, Nebraska 68130, as Lessor, has executed and delivered to DENVER URANIUM COMPANY, LLC, a Colorado LLC, 9910 East Costilla, Suites F & G, Centennial, Colorado 80112 (herein called "DENVER URANIUM"), as Lessee, a Mining Lease thereto dated September 21st, 2005, covering lands situated in Custer County, South Dakota, said land being more particularly described as follows, to-wit:

Township 6 South, Range 1 East, Black Hills Meridan

Section 29: N/2NW/4, SW/4NE/4, W/2SE/4

Section 30: SE/4

Section 32: S/2NW/4, W/2NE/4, SE/4NE/4

Containing a total of 560.00 acres, more or less.

AND WHEREAS, duplicate copies of said Mining Lease are in the possession of Elston Brothers Realty Company, LLC, and DENVER URANIUM COMPANY, LLC, where the same may be examined at the above addresses by any person having the lawful right or legitimate interest therein during normal business hours.

NOW THEREFORE, for the consideration set out in said Mining Lease, Elston Brothers Realty Company, LLC, hereby grants unto DENVER URANIUM COMPANY, LLC, all rights as specified in such lease into and upon the land covered thereby, being the lands described and referred to above, for the purposes and considerations therein set forth. Reference is hereby made to said Mining Lease for all purposes and said document is made a part hereof to the same extent and with the same force and effect as though the same were fully and completely incorporated herein.

IN WITNESS WHEREOF, the parties hereto have executed this instrument this

day of

GRANTOR: Elston Bros. Reald Co., LLC

By: Jour A Cem

By: Richard F. Clement

Title

GRANTEE DENX

Menazis Mento

er uranium comi

Title

ACKNOWLEDGMENT

COUNTY OF Daugles	
BE IT REMEMBERED, That on thisday Public in and for said County and State, personally appeared for Elston Brothers Realty Company, LLC, known to me to be the within and foregoing instrument and acknowledged to ma act and deed for the uses and purposes therein set forth.	
IN WITNESS WHEREOF, I have hereunto set my hand an above.	d affixed my Official Seal the day and year first written
A GENERAL NOTIVITY - State of Interests	Notary Public
ICEVIN MCMANUS My Corea, Bp. Oct. 4, 2009	Residing at:
My Commission Expires:	
ACKNOWLE	DOMENT
COUNTY OF Bernalillo	
BE IT REMEMBERED, That on this day Public in and for said County and State, personally appeared DENVER URANIUM COMPANY, LLC, known to me to be the within and foregoing instrument and acknowledged to me act and deed for the uses and purposes therein set forth.	be the identical person(s) described(ih and who executed
IN WITNESS WHEREOF, I have hereunto set my hand as above.	nd affixed my Official Seal the day and year first written
OFFICIAL SEAL Marya Pezzano MOTARY PUBLIC STATE OF NEW MODICO My Commission Expires: (a-7-1/4)	Montagy Public Residing st: 3600 Calle: del Monte NE Albuquerque, NM 87110
My Commission Expires: 6909	υU

•

COPY

PURCHASE AGREEMENT

This Purchase Agreement is entered into effective the _______day of March, 2006, by and between RICHARD E. ELSTON, of 3312 West Companyit, Spokane, Washington 99208, hereinafter referred to as seller, and FOWERTECES (USA) INOs, a South Dakota corporation, of 618 State Street, Belle Fourche, South Dakota 57717-1489, hereinafter referred to as buyer.

TERMS

1. Mineral Interest. Soller hereby offers and agrees to sell, and buyer hereby accepts and agrees to buy, an undivided one-third (1/3) interest in and to the following-described minerals (the "Mineral Interest") located in, on and under the following-described real property in Custer County, South Dakota:

Minerals:

All minerals of whatever nature, except oil and gas.

Real Preparty:

Township 6 South, Range I Rest, B.H.M.;

Sec. 29: NKNWK: SWKNEK; and WKSEK.

Sec. 30: SB%.

Sec. 32: SKNW4: WKNEY: and SB4NE4.

- 2. Sale Price. The total sale price for the Mineral Interest shall be in payable as set forth in Paragraph 3 below.
 - 3. Payment of Sale Price.

a. At Closing, buyer shall pay to seller a down payment of the sand buyer shall continue to pay seller a like amount on or before the second through tenth yearly suniversaries of the date of Closing, subject to acceleration as set forth in Paragraph 3(b) below. The down payment and the ten (10) yearly payments after Closing will total

3/28/06 Revision

hald untile

MEMORANDUM OF MINING LEASE

STATE OF SOUTH DAKOTA)
COUNTY OF FALL RIVER) ss.)

KNOW ALL MEN BY THESE PRESENTS THAT:

ROY GUESS, whose address is 1865 Beverly St., Apt. 101, Casper, WY 82609, and JEAN SWIRCZYNSKI, whose address is P.O. Box 1848, Casper, WY 82602, as Lessors, have executed and delivered to POWERTECH (USA), INC., A South Dakota Corporation, 6200 S. Troy Circle, Suite 150, Centennial, CO 80111, as Lessee, a Mining Lease thereto dated September 5, 2007, covering lands situated in Fall River County, South Dakota, said land being more particularly described as follows, to-wit:

Township 7 South, Range 1 East, Black Hills Meridian

Section 9: E/2SE/4/

Section 10: NE/4, SW/4, W/2SE/4

Section 11: \$/2\$E/4, \$E/4\$W/4

Section 14: N/2NE/4NW/4, N/2NW/4NE/4

Section 15: N/2 less and except NE/4NE/4

Containing 920 acres, more or less, in Fall River County, South Dakota

AND WHEREAS, duplicate copies of said Mining Lease are in the possession of Roy Guess et al and Powertech (USA), Inc., where the same may be examined at the above addresses by any person having the lawful right or legitimate interest therein during normal business hours.

NOW THEREFORE, for the consideration set out in said Mining Lease, Roy Guess et al, grants unto Powertech (USA), Inc. all rights as specified in such lease into and upon the lands covered thereby, being the lands described and referred to above, for the purposes and considerations therein set forth. Reference is hereby made to said Mining Lease for all purposes and said document is made a part hereof to the same extent and with the same force and effect as though the same were fully and completely incorporated herein.

IN WITNESS WHEREOF, the parties hereto have executed this instrument this day of <u>September</u>, 2007.

GRANTOR.

GRANTOR

Jean Swittzwiski

Powertech (U\$A), Inc. - Grantee

INDIVIDUAL ACKNOWLEDGEMENT


STATE OF Wyoming) ss.

COUNTY OF Matrona)

BE IT REMEMBERED, that on this 19 day of September, 2007, before me a Notary Public in and for said County and State, personally appeared ROY GUESS and JEAN SWIRCZYNSKI, known to me to be the persons who executed the foregoing instrument and acknowledged to me that they executed the same as their free and voluntary act and deed.

IN WITNESS WHERE, I have hereunto set my hand and affixed my Official Seal the day and year first written above.

My Commission Expires: 3-1-09



My Commission Expires 08/02/2008

Notary Public

Residing at: <u>Casper Wyou</u>

ACKNOWLEDGEMENT IN REPRESENTATIVE CAPACITY

STATE OF COLORADO)	
) ss. COUNTY OF ARAPAHOE)	
BE IT REMEMBERED, that on this 24 Notary Public in and for said County and of POWERTED person described in and who executed the acknowledged to me that he executed the corporation.	
IN WITNESS WHEREOF, I have hereur day and year first written above.	nto set my hand and affixed my Official Seal the
My Commission Figure NNEDY NOTARY PUBLIC STATE OF COLORADO	Notary Public Residing at" Gurna Chouls

FEES

Prepared by:

Edward M. Topham Neutron Energy, Inc. 5320 North 16th Street, No. 114 Phoenix, AZ 85016-3241 Telephone: (602) 795-1664

FIGHT STATE OF SOUTH DAKOTA, 38669
COUNTY OF CUSTELL S
FINE DRY STATE OF STATE PAGE 155

REGISTER UF DELUS FEE \$ 12 PD DEPUTY

Memorandum of Mining Lease (Short Form)

THIS MEMORANDUM OF MINING LEASE (SHORT FORM) is made and entered into effective September 30, 2006; by and between FRANCIS X. JOZWIK and PHYLLIS JOZWIK (hereinafter "Lessor"), currently residing at 2941 Pilot Drive, Casper, WY 82604, and KELSKY BOLTZ (hereinafter "Lessee"), currently residing at 6606 North Hillside Drive, Paradise Valley, AZ 85253-4072 (both Lessor and Lessee being collectively referred to hereinafter as the "Parties").

WITNESSTH:

WHEREAS, the Parties hereto entered into a Mining Lease (hereinafter "Lease") effective November 22, 2005, covering lands more particularly described as follows (hereinafter as the "Leased Premises:):

Township 6 South, Range 1 East, B.H.M.

Section 19: E1/2 NW1/4; S1/2 NE1/4; SE1/4; E1/2 SW1/4, Lots 3 and LOT 4;

Section 30: NE1/4, E1/2 W1/2; Lots 1, 2, 3 and 4;

Section 31: Lot 1

Containing 979.09 acres, more or less, Custer County, South Dakota

WHERAS, pursuant to said Lease and in consideration of the rentals, royalties, and mutual covenants contained therein, Kelsey Boltz was granted certain access and mining rights on and in the Leased Premises, for a period of ten (10) years, and so long thereafter as certain minerals (excluding coal, oil, gas, gasoline, sulphur, condensates and associated hydrocarbon substances) are produced from said Leased Premises; said Lease being in the possession of all Parties thereto.

NOW THEREFORE, this Memorandum of Mining Lease (Short Form), made in recordable form and duly recorded in the Office of the Clerk of Fall River County, South Dakota, shall, for all purposes, serve notice of the Lease and for all purposes hereinafter give notice of the effective date thereto;

This Memorandum is executed by EDWARD M. TOPHAM as Agent on behalf of the Lessee, Kelsey Boltz, under authority granted to said Agent under that certain Agreement to Represent as Agent for Mining Interests executed by Kelsey Boltz in his favor, on January 1, 2006.

IN WITNESS WHEREOF this Memorandum is executed on this 1st day of August, 2006, by EDWARD M. TOPHAM.

Memorandum of Mining Lease - Jozwik 0001: Page 1 of 2.

Dec 8DF000041

KELSEY BOLTZ

EDWARD M. TOPHAM

Agent for Kelsey Boltz, the herein named Lessee

5320 North 16th Street, No. 114

Phoenix, AZ 85016-3241

Acknowledgment

State of Arizona)
) :
County of Maricopa)
),

On this 15' day of August, 2006, before me personally appeared EDWARD M. TOPHAM, acting as agent on behalf of Kelsey Boltz, under authority granted to him in the above-referenced Agreement, who is known to me to be the person described in, and who executed the foregoing Memorandum of Mining Lease (Short Form) and acknowledged that he executed same for the purposes expressed therein, having authority to so do.

IN WITNESS WHEREOF, I have set my hand and official seal.

My Commission Expires:

February 24, 2010

Maudi Gomez Notary Public



Prepared by:

Edward M. Topham Neutron Energy, Inc. 5320 North 16th Street, No. 114 Phoenix, AZ 85016-3241 Telephone: (602),795-1664

Plad Start OF SOUTH DAKOTA. 3670

COUNTY OF CUSTER SS

Plad Start Day of LLICE 200 on 8 - Cream Market Page 756

REGISTER OF DEEDS FEE \$ /2 - RE DEPUTY

Memorandum of Mining Lease (Short Form)

THIS MEMORANDUM OF MINING LEASE (SHORT FORM) is made and entered into effective September 30, 2006; by and between PAUL JOZWIK and JANET JOZWIK (hereinafter "Lessor"), currently residing at 294138 Pilot Drive, Casper, WY 82604, and KELSEY BOLTZ (hereinafter "Lessee"), currently residing at 6606 North Hillside Drive, Paradisc Valley, AZ 85253-4072 (both Lessor and Lessee being collectively referred to hereinafter as the "Parties").

WITNESSTH:

WHEREAS, the Parties hereto entered into a Mining Lease (hereinafter "Lease") effective November 22, 2005, covering lands more particularly described as follows (hereinafter as the "Leased Premises:):

Township 6 South, Range 1 East, B.H.M.

Section 19: E1/2 NW1/4; S1/2 NE1/4; SE1/4; E1/2 SW1/4, Lots 3 and LOT 4;

Section 30: NE1/4, E1/2 W1/2; Lots 1, 2, 3 and 4;

Section 31: Lot 1

Containing 979.09 acres, more or less, Custer County, South Dakota

WHEREAS, pursuant to said Lease and in consideration of the rentals, royalties, and mutual covenants contained therein, Kelsey Boltz was granted certain access and mining rights on and in the Leased Premises, for a period of ten (10) years, and so long thereafter as certain minerals (excluding coal, oil, gas, gasoline, sulphur, condensates and associated hydrocarbon substances) are produced from said Leased Premises; said Lease being in the possession of all Parties thereto.

NOW THEREFORE, this Memorandum of Mining Lease (Short Form), made in recordable form and duly recorded in the Office of the Clerk of Fall River County, South Dakota, shall, for all purposes, serve notice of the Lease and for all purposes hereinafter give notice of the effective date thereto;

This Memorandum is executed by EDWARD M. TOPHAM as Agent on behalf of the Lessee, Kelsey Boltz, under authority granted to said Agent under that certain Agreement to Represent as Agent for Mining Interests executed by Kelsey Boltz in his favor, on January 1, 2006.

IN WITNESS WHEREOF this Memorandum is executed on this 1st day of August, 2006, by EDWARD M. TOPHAM.

Memorandum of Mining Lease - Jozwik 0002: Page 1 of 2

Doc SDF000042

EDWARD M. TOPHAM

Agent for Kelsey Boltz, the herein named Lessee

5320 North 16th Street, No. 114 Phoenix, AZ 85016-3241

Acknowledgment

State of Arizona)
County of Maricopa) ss)
3011.j 011.11.11.	Ś

On this 157 day of August, 2006, before me personally appeared EDWARD M. TOPHAM, acting as agent on behalf of Kelsey Boltz, under authority granted to him in the above-referenced Agreement, who is known to me to be the person described in, and who executed the foregoing Memorandum of Mining Lease (Short Form) and acknowledged that he executed same for the purposes expressed therein, having authority to so do.

IN WITNESS WHEREOF, I have set my hand and official seal.

My Commission Expires:

| Maudi Gomez | Notary Public | Notary



Memorandum of Mining Lease - Jozwik 0002: Page 2 of 2

Prepared by: James R. Wann Rocky Mountain Land Services 1738 West E. Street Torrington, WY 82240 Stato of nilivanola SS
County of Fall River

Filed For Record

Day of All And recorded in
Book 1680 Page 125-thru 26

Recording 12-00CK

FEES Non Std

Transfer

Key Number 21274C N

Return To: 12-00CK

MEMORANDUM OF MINING LEASE (SHORT FORM)

THIS MEMORANDUM OF MINING LEASE (SHORT FORM) is made and entered into effective lene 1, 2006 by and between Helen L. Kellberg and Carl Lovey Kellberg, wife and hashend, ("LESSORS"), whose address is 14516 SE 112th Place, Renton, WA 98055 and Kellsey Boltz ("LESSEE"), whose address is 6606 N. Hillside Dr., Paradise Valley, AZ 85253

WITNESSETH:

WHEREAS, the Parties hereto entered into a Mining Lease ("LEASE") effective August 8, 2005 covering hade more particularly described as ("LEASED PREMISES"):

SER EXHIBIT "A" ATTACHED HERETO AND MADE A PART HEREOF

WHEREAS, pursuant to said lease and in consideration of the restale, royalties and mutual coverants contained therein, Kelney Holtz was granted certain access and missing rights on and in the LEASED PREMISES for a period of ten (10) years and so long thereafter as certain minerals (excluding coal, oil, gas, casinghood gas, gasoline, sulpher, condensates and associated hydrocarbon substances) are produced from said LEASED PREMISES; said LEASE being in the possession of all Parties thereto.

NOW THEREPORE, this MEMORANDUM OF MINING LEASE (SHORT FORM), made in recordable form and duly recorded in the Clerk's Office of Fell River County, South Dakota shall for all purposes serve notice of the LEASE and for all purposes hereinafter give notice of the affective date thereto;

IN WEINESS WHEREOF this instrument is executed the land of the lan	d the day and year first above written.
	CKNOWLEDGEMENT:
STATE OF WASHINGTON)	
On this 5th day of June of	, 2006, before me personally appeared Helen Kellberg
Known to me to be the person(s) who is (are) described executed some for the purposes therein expressed.	in and who executed the foregoing instrument and acknowledged that house
IN WITNESS WHEREOF, I have set my hand and offi	cial seal.
My Commission expires: 8-9-09	Notary Public: Scresa & wish

TOWNSHIP 7 SOUTH-RANGE FEAST, R.H.M. Section 10: N/2NW/4

Containing 80.00 acres, more or less Fall River County, South Dakota Propared by: James E. Wann Rocky Mountain Land Services 1738 West E. Street Terrington, WY 82240

MEMORANDUM OF MINING LEASE (SHORT FORM)

THIS MEMORANDUM OF MINING LEASE (SHORT FORM) is made and entered into effective June 1, 2006 by and between Carvel A. Leesth, a widow, ("LESSOR"), whose address is 6 Clearbrook Court, St. Charles, MO 63304 and Kelsey Builts ("LESSEE"), whose address is 6606 N. Hillside Dr., Paradise Valley, AZ 85253

WITNESSETH:

WHEREAS, the Parties hereto entered into a Mining Lease ("LEASE") effective July 26, 2005 covering lands more particularly described as ("LEASED PREMIRES"):

SEE EXHIBIT "A" ATTACHED HERETO AND MADE A PART HEREOF

WHEREAS, pursuant to said lease and in consideration of the rentals, repulsies and mutual covenants contained therein, Kelsey Beltz was granted certain access and mining rights on and in the LEASED PREMISES for a period of ton (10) years and so long thereafter as certain minutals (concluding coal, oil, gan, cosinghead gan, gasoline, sulphur, condensates and associated hydrocarbon substances) are produced from said LEASED PREMISES; said LEASE being in the possession of all Parties thereto.

NOW THEREFORE, this MEMORANDUM OF MINING LEASE (SHORT FORM), made in recordable form and duly recorded in the Clerk's Office of Fall River County, South Dakota shall for all purposes serve notice of the LEASE and for all purposes hereinafter give notice of the effective date thereto;

IN WITNESS WHEREOF this instrument is executed the day and year first above written.

ACKNOWLEDGEMENT:

STATE OF MISSOURI

Op this Sold day of Jine 2006, before me personally appeared Carol A 2.5 Ch Charles Me bill described in and who executed the foregoing instrument and acknowledged that he she executed same for the purposes therein expressed.

IN WITNESS WHEREOF, I have set my hand and official seal.

My Commission empires: 3-27-08

Notary Public House Same

N

Carol A. Lacach

TOWNSHIP 7 BOUTH-RANGE (RAST, R.H.M. Section 18: N/2NW/4

Containing 80.00 acres, more or less Fall River County, South Daltota Prepared by: James E. Wann Rocky Mountain Land Services 1738 West E. Street Torrington, WY 82240

	jouth Dakota of Fall River Ellert/For F	Secord 4
10th still	Day of Mi, sin	Record 20 06 A recorded in
• • •	Register of	her
FEES	Recording	12.00CK
	Non Std Transfer	280 C M
Return	umber 21)

MEMORANDUM OF MINING LEASE (SHORT FORM)

THIS MEMORANDUM OF MINING LEASE (SHORT FORM) is made and entered into effective June 1, 2006 by and between Fredrick W. Leesch and Marilyn C. Leesch, humband and wife, ("LESSORS"), whose address is 524 N. 14th Street, Niles, MI 49120 and Kelney Boltz ("LESSEE"), whose address is 6606 N. Hillside Dr., Paradise Valley, AZ 85253

WITNESSETH:

WHEREAS, the Parties hereto entered into a Mining Lease ("LEASE") effective July 25, 2005 covering lands more particularly described as ("LEASED PREMISES"):

SEE EXHIBIT "A" ATTACHED HERETO AND MADE A PART HEREOF

WHEREAS, pursuant to said lease and in consideration of the rentals, royalties and untual covenants contained therein, Kelsey Boltz was granted certain access and mining rights on and in the LEASED PREMISES for a period of ten (10) years and so long thereafter as certain minerals (excluding coal, oil, gas, casinghead gas, gasoline, sulphur, condensates and associated hydrocarbon substances) are produced from said LEASED PREMISES; said LEASE being in the possession of all Parties thereto.

NOW THEREFORE, this MEMORANDUM OF MINING LEASE (SHORT FORM), made in recordable form and duly recorded in the Clerk's Office of Fall River County, South Dakots shall for all purposes serve notice of the LEASE and for all purposes hereinafter give notice of the effective date thereto;

DY WITHESS WHEREOF	his instrument is expossed th	be day and year first above written.
Fredrick W. Lacoch	Design	Marilyn C. Lacoch
	ACK	KNOWLEDGEMENT:
STATE OF MICHIGAN) _	
COUNTY OF) a a.)	
	<u></u>	
executed same for the barboses		any and effecting in Medicins were smen and advisoration were no
IN WITNESS WHEREOF, I be	ave set my hand and official	ecal.
My Commission captres:	10/14/0010	Notary Public: and Manager
		C C C C C C C C C C C C C C C C C C C

TOWNSHIP 7 SOUTH-RANGE 1 RAST, R.H.M.

Containing 80.00 acres, more or less Foll River County, South Dakota 036586

Prepared by: James E. Wann Rocky Mauntain Land Services 1738 West E. Street Torrington, WY 82240

MEMORANDUM OF MINING LEASE (REFORT FORM)

THIS MEMORANDUM OF MINING LEASE (SHORT FORM) is made and entered into effective June 1, 2006 by and between Rev. Norman Theodore Laesch and Joyce Margaret Leasch, husband and wife, ("LESSORS"), whose address is 24721 Dephne East, Mission Viejo, CA 92691 and Kelsey Boltz ("LESSEE"), whose address is 6606 N. Hillside Dr., Paradise Valley, AZ 85253

WITNESSETH:

WHEREAS, the Parties betwee entered into a Mining Lease ("LEASE") offective July 25, 2005 covering leads more particularly described as ("LEASED PREMISES"):

SEE EXHIBIT "A" ATTACHED HERETO AND MADE A PART HEREOF

WHEREAS, pursuant to said losse and in consideration of the restale, royalties and mutual covenants contained therein, Kelsey Boltz was granted certain access and mining rights on and in the LEASED PREMISES for a period of ten (10) years and so long thereafter as certain minerals (excluding coal, oil, gas, casinghead gas, gasoline, sulpher, condensates and succeisted hydrocarbon substances) are produced from said LEASED PREMISES; said LEASE being in the possession of all Parties thereto.

NOW THEREFORE, this MEMORANDUM OF MINING LEASE (SHORT PORM), made in recordable form and duly recorded in the Clerk's Office of Fall River County, South Dakota shall for all purposes serve notice of the LEASE and for all purposes hereinafter give notice of the effective date thereto;

TH MITHESS MHEKENL mm magning	use is expectated the only west lost. Hist 800	A	1
Norman Theodore Lacech	Laser	Topo Ingered Leach	L
• /	ACKNOWLEDGEMENT	p	
STATE OF CALIFORNIA)		
COUNTY OF) =.		
On this	re) described in said with executed the firesent.	cronally appeared Dans Would and Color of the boyse foregoing instrument and anknowledged that be be	sit.
IN WITNESS WHEREOF, I have set my b	and and official soal.		
My Commission expires: May	8,2009 Notary Public:	Jusi mulle	
GOMB M. William Comments of 180 Hostory Public - Comments of 180 Hostory Public - Comments of the Aregular Comments of the Inc.	7106 Service State		

TOWNSHIP 7 SOUTH-RANGE 1 RAST, R.H.M.

Containing 90.00 seres, more or less Fall River County, South Dalasts Prepared by: James E. Wana Rocky Mountain Land Services 1736 West E. Street Torrington, WY 82246

Register of Deeds / Recording 12.00CK	State c guin Oakota County or Fall River Filed For it Oay of Ace et Line M, on Back Loom of P	Record Ly 2006 d recorded in acry 138 Thru 39
	•	•
	Transfer Key Number 212 Return To:	MICH

MEMORANDUM OF MINING LEASE (EHORT FORM)

THIS MEMORANDUM OF MINING LEASE (SHORT FORM) is made and entered into affective June 1, 2006 by and between Roger C. Leasch and Jeanstte R. Lecsch, hunband and wife, ("LESSORS"), whose address is 4503 N.106th Street, Wauwstosa, WI 53225-4518 and Krissy Boltz ("LESSEE"), whose address is 6606 N. Hillside Dr., Paradise Valley, AZ 85253

WITNESSETH:

WHEREAS, the Parties hereto entered into a Mining Lease ("LEASE") effective July 25, 2005 covering lands more particularly described as ("LEASED PREMISES"):

SEE EXHIBIT "A" ATTACHED HERETO AND MADE A PART HEREOF

WHEREAS, pursuant to said leave and in consideration of the reathly, royalties and methal covenants contained therein, Kelney Beltz was granted certain access and mining rights on and in the LEASED PREMISES for a period of ten (10) years and so long thereafter as certain minerals (excluding coal, oil, gas, casinghead gas, gasoline, sulphur, condensates and associated hydrocarbon substances) are produced from said LEASED PREMISES; said LEASE being in the possession of all Parties thereto.

NOW THEREFORE, this MEMORANDUM OF MINING LEASE (SHORT FORM), made in recordable form and duly recorded in the Clerk's Office of Fall River County, South Dakota shall for all purposes serve notice of the LEASE and for all purposes hereignflor give notice of the effective date thereto;

IN WITNESS WHEREOF this instrument is executed	the day and year first above written. Assaulte X. Lauacl
Pager C. Leech	Menotic R. Leosch
AC	Knowledgement!
COUNTY OF Milatrikee.	Doc SDF000056
On this 21sd day of June	, 2006, before me personally appeared
Knows to see to be the person(s) who is (are) described in executed same for the purposes therein expressed.	and who executed the foregoing instrument and acknowledged that he'she
IN WITNESS WHEREOF, I have set my hand and official	el acea).
My Commission expires: 05/09/09	Notary Public: Calle.
	DAVE WENDAK Notary Public Note of Wiscontin

TOWNSHIP 7 SOUTH- RANGE 1 BAST, B.H.M.
Section 10: N/2NW/4

Containing 90.00 acres, more or less Fall River County, South Dakota 036583

Prepared by: James E. Wann Rocky Mountain Land Services 1738 West E. Street Turrington, WY 82249 County creatilities

Filed For Record

Day of La La 2006

at 110 P MI, and recorded in
Book 168 M Page 134 Havid 34

Register of Deede

FEES Non Std

Transfer

Key Number 21279 CV

Return To: Cim C

MEMORANDUM OF MINING LEASE (SHORT FORM)

THIS MEMORANDUM OF MINING LEASE (SHORT FORM) is made and entered into effective June 1, 2006 by and between Steven Leasth and Kisabeth Leasth, husband and wife, ("LESSORS"), whose address is 7509 Vista Ridge Court, Garland, TX 75004 and Keisery Boltz ("LESSEE"), whose address is 6606 N. Hillside Dr., Paradise Valley, AZ 85253

WITNESSETH:

WHEREAS, the Parties hereto entered into a Mining Losse ("LEASE") effective August 8, 2005 covering lands more particularly described as ("LEASED PREMISES"):

SEE EXHIBIT "A" ATTACHED HERETO AND MADE A PART HEREOF

WHEREAS, pursuant to said lease and in consideration of the rentals, royalties and mutual covenants contained therein, Kaleey Boliz was granted certain access and mining rights on and in the LEASED PREMISES for a period of ten (10) years and so long thereafter as certain minerals (excluding coal, oil, gas, casinghead gas, gasoline, sulphur, condensates and associated hydrocarbon substances) are produced from said LEASED PREMISES; said LEASE being in the possession of all Parties thereto.

NOW THEREFORE, this MEMORANDUM OF MINING LEASE (SHORT FORM), made in recordable form and duly recorded in the Clerk's Office of Fall River County, South Dakota shall for all purposes serve notice of the LEASE and for all purposes hereinafter give notice of the effective date thereto;

IN WITNESS WHEREOF this infirement is executed the day and year first above write

State of Texas
On this 5 day of SULIS 2006, before me personally appeared STEVEN H LACCH

CLUMBER ACTION A LACCH

On this 5 day of SULIS 2006, before me personally appeared STEVEN H LACCH

CLUMBER ACTION A LACCH OF 7509 VIOTA RIDGE CT GARLAND TX 75044.

Rnown to use to be the persona(s) who is (are) described in and who executed the foregoing instrument and acknowledged that he/she executed same for the purposes therein expressed.

IN WITNESS WHEREOF, I have set my hand and official seal.

My Commission expires: OI II / 2008

Notary Public:

EANT, NOLIVEN
MEANT OF TEXAS
Ny fisses, Bay, 01-11-8008

Doc SDF000037

TOWNSHIP 7 SOUTH- RANGE 1 EAST, B.H.M.
Section 10: 17/2NW/4

Containing 20.00 seres, more or less Fall River County, South Dakota Propered by:

James E. Wates

Rocky Meantule Land Services

1738 West E. Street

Torrington, WY \$2246

Return To:

MEMORANDUM OF MINING LEASE (SHORT FORM)

THIS MEMORANDUM OF MINING LEASE (SHORT FORM) is made and entered into effective June 1, 2006 by and between William Leesch, a single man, ("LESSOR"), whose address is 1608 Hickory Lene, Apt. 6, New Holstein, WI 53061 and Kelsey Boltz ("LESSEE"), whose address is 6606 N. Hillside Dr., Paradise Valley, AZ 85253

WITNESSETH:

WHEREAS, the Parties hereto entered into a Mining Lease ("LEASE") effective July 25, 2005 covering lands more particularly described as ("LEASED PREMISES"):

SEE EXHIBIT "A" ATTACHED HERETO AND MADE A PART HEREOF

WHEREAS, pursuant to said lease and in consideration of the rentals, royalties and natural covenants contained therein, Keiney Holtz was granted certain access and mining rights on and in the LEASED PREMISES for a period of ten (10) years and so long thereafter as certain minerals (excluding coal, oil, gas, exsinghead yes, pasoline, sulphur, condensates and associated hydrocarbon substances) are produced from said LEASED PREMISES; said LEASE being in the possession of all Parties thereto.

NOW THEREFORE, this MEMORANDUM OF MINING LEASE (SHORT FORM), made in recordable form and duly recorded in the Clerk's Office of Fall River County, South Dakota shall for all purposes serve notice of the LEASE and for all purposes hereinafter give notice of the effective date thereto;

IN WITNESS WHEREOF this instrument is executed the day and year first above written.

William Lacach

ACKNOWLEDGEMENT:

STATE OF WISCONSIN

) 85.

On this 5th day of June, 2006, before the personally appeared William

Known to me to be the parson(s) who is (are) described in and who executed the foregoing instrument and acknowledged that he/si executed same for the purposes therein expressed.

IN WITNESS WHEREOF, I have set my hand and official seal.

My Commission expires: 3/23/08

Mary Praye Dandy

Doc 8DF000338

TOWNSHIP 7 SOUTH- BANGE 1 FAST, B.H.M.

Containing 80.00 acres, usure or less Fall River County, South Dalesta

MEMORANDUM OF MINING LEASE

STATE OF SOUTH DAKOTA)
) ss
COUNTY OF FALL RIVER)

KNOWN ALL MEN BY THESE PRESENTS THAT:

James Clifford Lovell and Patricia C. Johnson, joint tenants, whose address is P.O. Box 473, Hot Springs, SD 57747 ("Lessor"), has executed and delivered to Powertech (USA), Inc. ("Lessee"), 5575 DTC Parkway, Suite 140, Greenwood Village, CO 80111, a South Dakota corporation, herein called "Powertech", a mining lease thereto dated May 17, 2012, covering lands situated in Fall River County, South Dakota, said land being more particularly described as follows, to-wit:

Township 7 South, Range 1 East

Section 10: Lots 9, 10, 11 & 12 in Blk 2 of the ("Townsite of Burdock") in the southern portion of the E½NW¼SW¼. Containing 0.32 acres, more or less

AND WHEREAS, duplicate copies of said Mining Lease are in the possession of James Clifford Lovell and Patricia C. Johnson and Powertech, where the same may be examined at the above addresses by any person having the lawful right or legitimate interest therein during normal business hours.

NOW THEREFORE, for the consideration set out in said Mining Lease, James Clifford Lovell and Patricia C. Johnson hereby grant unto Powertech, all rights as specified in such lease into and upon the land covered thereby, being the lands described and referred to above for the purposes and considerations therein set forth. Reference is hereby made to said Mining Lease for all purposes and said document is made a part hereof to the same extent and with the same force and effect as though the same were fully and completely incorporated herein.

IN WITNESS WHEREOF, the parties hereto have executed this instrument this day of August 7, 2012.

GRANTORS:

James Clifford Lovell

Patricia C Johnson

By: James A. Bonner Title: VP Exploration ACKNOWLEDGEMENT IN REPRESENTATIVE CAPACITY COUNTY OF Arapahol On this 27 day of August, 2012, before me, the undersigned officer, personally appeared James Clifford Lovell and Patricia C. Johnson, joint tenants, known to me to be the persons whose names are subscribed to the within instrument and acknowledged that they executed the same for the purposes therein contained. IN WITNESS WHEREOF, I hereunto set my hand and official seal. BARBARA HOUSTON **OTARY PUBLIC** (SEAL) My Commission EXPIRES 03/09/2018 ACKNOWLEDGEMENT IN REPRESENTATIVE CAPACITY COUNTY OF July River , 2012, before me, On this the 1 a day of Ω the undersigned officer, personally appeared James A. Bonner, who acknowledged himself to be the Vice President of POWERTECH (USA), INC., and he, being authorized so to do, executed the foregoing instrument for the purpose therein contained. MITNESS WHEREOF, I hereunto set my hand and official seal. Expires: My Commission Expires October 20, 2016

GRANTEE: Powertech (USA) Inc.

Prepared by:

Edward M. Topham Neutron Energy, Inc. 5320 North 16th Street, No. 114 Phoenix, AZ 85016-3241 Telephone: (602) 795-1664

STATE OF SOUTH DANOTA
COUNTY OF CUSTEE SS

Pled shall bey of 11/1/10/cm 2 creed in
BOOK 4/ OF THE PAGE /5

REGISTER OF DEEDS FEE \$22-22 DEPUTY

Memorandum of Mining Lease (Short Form)

THIS MEMORANDUM OF MINING LEASE (SHORT FORM) is made and entered into effective September 30, 2006; by and between PAUL LOWHAM (hereinafter "Lessor"), currently residing at P.O. Box 14760, Jackson, WY 83002, and KELSEY BOLTZ (hereinafter "Lessee"), currently residing at 6606 North Hillside Drive, Paradise Valley, AZ 85253-4072 (both Lessor and Lessee being collectively referred to hereinafter as the "Parties").

WITNESSTH:

WHEREAS, the Parties hereto entered into a Mining Lease (hereinafter "Lease") effective November 22, 2005, covering lands more particularly described as follows (hereinafter as the "Leased Premises:):

Township 6 South, Range 1 Rast, B.H.M.

Section 19: E1/2 NW1/4; \$1/2 NB1/4; \$E1/4; E1/2 SW1/4, Lots 3 and LOT 4;

Section 30: NE1/4, E1/2 W1/2; Lots 1, 2, 3 and 4;

Section 31: Lot 1

Containing 979.09 acres, more or less, Custer County, South Dakota

WHEREAS, pursuant to said Lease and in consideration of the rentals, royalties, and mutual covenants contained therein, Kelsey Boltz was granted certain access and mining rights on and in the Leased Premises, for a period of ten (10) years, and so long thereafter as certain minerals (excluding coal, oil, gas, gasoline, sulphur, condensates and associated hydrocarbon substances) are produced from said Leased Premises; said Lease being in the possession of all Parties thereto.

NOW THEREFORE, this Memorandum of Mining Lease (Short Form), made in recordable form and duly recorded in the Office of the Clerk of Fall River County, South Dakota, shall, for all purposes, serve notice of the Lease and for all purposes hereinafter give notice of the effective date thereto;

This Memorandum is executed by EDWARD M. TOPHAM as Agent on behalf of the Lessee, Kelsey Boltz, under authority granted to said Agent under that certain Agreement to Represent as Agent for Mining Interests executed by Kelsey Boltz in his favor, on January 1, 2006.

IN WITNESS WHEREOF this Memorandum is executed on this 1st day of August, 2006, by EDWARD M. TOPHAM.

Memorandum of Mining Lease - Jozwik 0005: Page 1 of 2

Doc SDF000045

KELSEY BOLTZ

EDWARD M. TOPHAM

Agent for Kelsey Boltz, the herein named Lessee

5320 North 16th Street, No. 114 Phoenix, AZ 85016-3241

Acknowledgment

State of Arizona)
) 84
County of Maricopa)
)

On this 15th day of August, 2006, before me personally appeared EDWARD M. TOPHAM, acting as agent on behalf of Kelsey Boltz, under authority granted to him in the above-referenced Agreement, who is known to me to be the person described in, and who executed the foregoing Memorandum of Mining Lease (Short Form) and acknowledged that he executed same for the purposes expressed therein, having authority to so do.

IN WITNESS WHEREOF, I have set my hand and official seal.

My Commission Expires:

February 24, 2010

Maudi Gemez Notary Public



		prepared by:
•		in our raketh iss coatory
	· •	County of Fa ver
		Filed For Record
		1. / Day of Tourney 20 00
•	MEMORANDUM OF MI	M. End recorded in
		Book 16817 Page 284 thru 285
		Chuta teller
2	STATE OF South Dakota	Register of Deeds
) ss.	- 1,
572	COUNTY OF Fall River)	Recording 12.00CK
_		FEES Non Std 10.00 CK
යා		
0		Transfer
	KNOWN ALL MEN BY THESE PRESENTS THAT:	Key Number 22768(T)
	MIO WILLIAM INDIVIDUAL TIMES TO THE TENT	Return To: Jone Tree Ree file
	Agnes Medsker of 62 Cypress Cir, Port Angeles,	WA 08362-01/4 as Lessor has executed and
	Agnes Medisker of 02 Cypiess Cit, For Angeles,	

delivered to DENVER URANIUM COMPANY, LLC, a Colorado LLC, 9910 East Costilla, Suites F and G, Centennial, Colorado 80112 (herein called "DENVER URANIUM"), as Lessee, a Mining Lease thereto dated October 19, 2005, covering lands situated in Fall River County, South Dakota, said land being more particularly described as follows, to-wit:

> Township 7 South, Range 1, East, Black Hills Meridian Section 10: SE1/4SE1/4 Section 11. SW1/4SW1/A Section 14: NW1/4NW1/4 Section 15: NE1/4NE1/4

Containing 160 acres, more or less

AND WHEREAS, duplicate copies of said Mining Lease are in the possession of Agnes Medsker, and DENVER URANIUM COMPANY, LLC, where the same may be examined at the above addresses by any person having the lawful right or legitimate interest therein during normal business hours.

NOW THEREFORE, for the consideration set out in said Mining Lease, Agnes Medsker, hereby grants unto DENVER URANIUM COMPANY, LLC, all rights as specified in such lease into and upon the land covered thereby, being the lands described and referred to above, for the purposes and considerations therein set forth. Reference is hereby made to said Mining Lease for all purposes and said document is made a part hereof to the same extent and with the same force and effect as though the same were fully and completely incorporated herein.

IN WITNESS WHEREOF, the parties hereto have executed this instrument this GRANTOR: GRANTEH: DENVER FRANIUM COMPANY, LLC By: Richard F Clement, Jr.

ACKNOWLEDGMENT

STATE OF (Lachengton) 55: COUNTY OF Clallann)
BE IT REMEMBERED, That on this 31 day of 2006, before me, a Notary Public in and for said County and State, personally appeared Agnes Medker, known to me to be the identical person(s) described in and who executed the within and foregoing instrument and acknowledged to me that she executed the same as her free and voluntary act and deed for the uses and purposes therein set forth.
IN WITNESS WHEREOF, I have hereunto set my hand and affixed my Official Seal the day and year first written above.
Policia Ligar Notary Public Residing at: Pt. Angeles (unch.
My Commission Expires: 26, 2016
ACKNOWLEDGMENT
STATE OF New Mexico Series Series
BE IT REMEMBERED, That on this day of MAY, 2006, before me, a Notary Public in and for said County and State, personally appeared Richard F. Clement, Jr. the Newson Mension for DENVER URANIUM COMPANY, LLC, known to me to be the identical person(s) described if and who executed the within and foregoing instrument and acknowledged to me that she executed the same as her free and voluntary act and deed for the uses and purposes therein set forth.
IN WITNESS WHEREOF, I have hereunto set my hand and affixed my Official Seal the day and year first written above.
OFFICIAL SEAL Marya Pezzano NOTARY PUBLIC STATE OF NEW MERICO Ny Commission Empires 6-1-01 Residing at: 3600 Calle dal Monte NE

Prepared by: James E. Wassa Recky Meastain Land Services 1738 West E. Street Torrington, WY 82240 State County of Fall River

Filed For Record

Oth Day of M., and recorded in

Book 168M Page 127 thru 128

Fiesurer of Doods

Fies Non Std

Transfer

Return To: 1275 M.

Return To: 1275

MEMORANDUM OF MINING LEASE (SHORT FORM)

THIS MEMORANDUM OF MINING LEASE (SHORT FORM) is made and entered into effective June 1, 2006 by and between Rev. Richard W. Musilier and Irene L. Musilier, husband and wife, ("LESSORS"), whose address is 1520 Lakeside Terrace, Watertown, WI 53094-7023 and Kelsey Boltz ("LESSEE"), whose address is 6606 N. Hillside Dr., Paradise Valley, AZ 83253

WITNESSETH:

WHEREAS, the Parties hereto entered into a Mining Lease ("LEASE") effective August 8, 2005 covering lands more particularly described as ("LEASED PREMISES"):

SEE EXHIBIT "A" ATTACHED HERETO AND MADE A PART HEREOF

WHEREAS, pursuent to said lease and in consideration of the reastle, royalties and mutual covenants contained therein, Kelesy Boltz was granted cortain access and mining rights on ead in the LEASED PREMISES for a period of ten (10) years and so long thereafter as certain minerels (excluding cost, cil, gas, casinghead gas, gasoline, sulphur, condomntes and associated hydrocarbon substances) are produced from said LEASED PREMISES; said LEASE being in the possession of all Parties thereto.

NOW THEREFORE, this MEMORANDUM OF MINING LEASE (SHORT FORM), made in recordable form and duly recorded in the Clark's Office of Fall River County, South Dakota shall for all purposes serve notice of the LEASE and for all purposes have inaffer give notice of the effective date thereto:

•				
EN WITNESS WHEREOF this instrument is executed and an analysis of the state of the	ited the day and year first above written. Lane			
ACKNOWLEDGEMENT:				
STATE OF WISCONSIN COUNTY OF JUHUSON) **.				
Trine 1 Muller a	, 2006, before the personally appeared Richard W. Miller			
Knows to said to be the purson(s) who is (sre) describ encounted same for the purposes therein expressed.	ed in and who executed the foregoing instrument and acknowledged that he/she			
IN WITNESS WHEREOF, I have set my hand and of My Commission expires:				
A HOO	Notary Public Jebrah A Robinsm			
W NOTARY Q				
OF WISCOM	•			

TOWNSHIP 7 SOUTH RANGE I BAST, B.H.M.

Containing \$0.00 acres, more or less Fall River County, South Dahots

	Stat Dakota SS prepared by:
	17 Pay of Movember 20 06 50-4102
MEMORANDUM OF N	7.7 (-3.5 P) is a deponded in
STATE OF South Dakota	Register of Deeds
) ss. COUNTY OF Fall River)	FEES Non Std 12.00 CK
KNOWN ALL MEN BY THESE PRESENTS THAT:	Transfer Key Number 22767: 11 Paturn To: Long Tage see fell

Peterson & Son, Inc. of HCR 59, Box 16, Edgemont, SD 57735, as Lessor, has executed and delivered to DENVER URANIUM COMPANY, LLC, A Colorado LLC, 9910 East Costilla, Suites F & G, Centennial, Colorado 80112 (herein called "DENVER URANIUM"), as Lessee, a Mining Lease thereto dated September 14, 2005, covering lands situated in Fall River County, South Dakota, said land being more particularly described as follows, to-wit:

> Township 7 South, Range 1 East, Black Hills Meridian Section 8:5/2SW Section 9: Part of SE/4NE/4 (approximately 13 acres west of the Railroad), SE/4 Section 10: NE/4, E/2SW/4, NW/4SW/4, SW/4SW/4, (less 3.97 acres in the NE Corner of said SW/4SW/4), W/2SE/4, SE/4SE/4 Section 11: SW/4SW/4, SE/4SW/4, S/2SE/4 Section 14: N/2NE/4, SW/4NE/4, NW/4NW/4, E/2NW/4, SW/4NW/4, W/2SW/4. E/2SW/4: SE/4 Section 15: NE/4NE/4, SE/4NE/4, W/2NE/4, W/2, SE/4 Section 16: \$/2NW/4, N/2SW/4, S/2SE/4 Section 17: NE/4, N/2NW/4 Section 21; NE/4/E/2NW/4 Section 22: N/2, N/2SE/4, SE/4SE/4 Section 23: N/2NE/4, NW/4, SW/4SW/4

Containing 3,529.03 acres, more or less

AND WHEREAS, duplicate copies of said Mining Lease are in the possession of Peterson & Son, Inc., and DENVER URANIUM COMPANY, LLC, where the same may be examined at the above addresses by any person having the lawful right or legitimate interest therein during normal business hours.

NOW THEREFORE, for the consideration set out in said Mining Lease, Peterson & Son, Inc. hereby grants unto DENVER URANIUM COMPANY, LLC, all rights as specified in such lease into and upon the land covered thereby, being the lands described and referred to above, for the purposes and considerations therein set forth. Reference is hereby made to said Mining Lease for all purposes and said document is made a part hereof to the same extent and with the same force and effect as though the same were fully and completely incorporated herein.

IN WITNESS WHEREOF, the parties hereto have executed this instrument this /6 GRANTOR: Peterson & Son, Inc. ENVER URANIUM COMPANY, LLC Vanes les Rv. Richard F. Clement, Jr.

Attachment A

ACKNOWLEDGMENT

COUNTY OF FALL RIVER }
BE IT REMEMBERED, That on this 30 day of
IN WITNESS WHEREOF, I have hereunto set my hand and affixed my Official Seal the day and year first written above. J. Micson Notary Public Residing at: Edgement S.O.
My Commission Expires: 03-14-07
ACKNOWLEDGMENT
COUNTY OF Bernalille 3 550
BE IT REMEMBERED, That on this day of, 2006, before me, a Notary Public in and for said County and State, personally appeared Richard F. Clement, Jr. the
IN WITNESS WHEREOF, I have hereunto set my hand and affixed my Official Seal the day and year first written above.
OFFICIAL SEAL Marya Pezzano Notany Public STATE OF MERINEPHICO My Commission Expires (2709) Residing at: 3600 Calle dal. Non. te No. Clouque que, NM 87110
My Commission Expires: 6-9-09

		30 - 9101	prepared by:
		."South Daketa	1857 X1119
	C ty	of Fail River	1 1000
`~	Ţ,	Filed For f	Record
	1700	Day of Nove	1 01
MEMORANDUM OF MINING LEA	\$72!	SSP M.SI	d recorded in
	Beok_	166M F	280 thru 281
	وسل)	2. Hill	<u>u</u>
STATE OF South Dakota	مستح	Register of	Desds
) 88.		•	•
COUNTY OF Fall River)		Recording	12.00 ck
•	FEES	Non Std	10.00 CK
			111.00
		Transfer	·
KNOWN ALL MEN BY THESE PRESENTS THAT:	Key N	umber <u>4 22'</u>	766cn
Known all men di inese (kesenis inai:	•		eo splile
	THE COLUMN		The state of the s

Putnam and Putnam Partnership of HC 59 Box 22, Edgemont, SD 57735, as Lessor, has executed and delivered to DENVER URANIUM COMPANY, LLC, a Colorado LLC, 9910 East Costilla, Suites F & G, Centennial, Colorado 80112 (herein called "DENVER URANIUM"), as Lessee, a Mining Lease thereto dated August 15th, 2005, covering lands situated in Fall River County, South Dakota, said land being more particularly described as follows, to-wit:

Township 7 South, Range 1 East, Black Hills Meridan Section 5: Lots 1(39.19) 2(39.05) 3(38.91) 4(38.77), S/2N/2, S/2

Containing 635.92 acres, more or less.

AND WHEREAS, duplicate copies of said Mining Lease are in the possession of Putnum and Putnam Partnership, and DENVER URANIUM COMPANY, LLC, where the same may be examined at the above addresses by any person having the lawful right or legitimate interest therein during normal business hours.

NOW THEREFORE, for the consideration set out in said Mining Lease, Putnam and Putnam Partnership, hereby grants unto DENVER URANIUM COMPANY; LLC, all rights as specified in such lease into and upon the land covered thereby, being the lands described and referred to above, for the purposes and considerations therein set forth. Reference is hereby made to said Mining Lease for all purposes and said document is made a part hereof to the same extent and with the same force and effect as though the same were fully and completely incorporated herein.

IN WITNESS WHEREOF, the parties hereto have executed this instrument this 10 day of 120 0 c.

GRANTOR: Putnam and Putnam Partnership

By: Richard F. Clement, Jr.

Title:

Managing Member

Grantee: Denver Uranium Company.

ACKNOWLEDGMENT
STATE OF SS: COUNTY OF BE IT REMEMBERED, That on this day of fille 2006, before me, a Notary Public in and for said County and State, personally appeared for Putnam and Putnam Partnership, known to me to be the identical person(s) described in and who executed the within and foregoing instrument and acknowledged to me that she executed the same as her free and voluntary act and deed for the uses and purposes therein set forth.
IN WITNESS WHEREOF, I have hereunto set my hand and affixed my Official Seal the day and year first written above.
Mary Darlenbecke Notary Public Residing at Alway A A
My Commission Expires: 8/24/2006
STATE OF New Mexico 88: COUNTY OF Bernalillo 88:
BE IT REMEMBERED, That on this 10 day of MAY, 2006, before me, a Notary Public in and for said County and State, personally appeared Richard F. Clement, Jr. the Manageme Management for DENVER URANIUM COMPANY, LLC, known to me to be the identical person(s) described in any who executed the within and foregoing instrument and acknowledged to me that she executed the same as her free and voluntary act and deed for the uses and purposes therein set forth.
OFFICIAL SEAL Marya Pezzano Notary Public STATE OF NEW MEXICO My Commission Expires: 6-9-09 My Commission Expires: 6-9-09 My Commission Expires: 6-9-09

Prepared By	·		50-41019
Address	٠,		
Telephone	*	~	
	MEMORANDI	M OF MINING LEASE	
·	,	STATE OF SOUTH DAKOT.	A 40017
		COUNTY OF CUSTER-88_	40017
STATE OF Court Deleger	**	Fled this 3 Day of Jan	2007 at 121 Gelock PM
STATE OF South Dakota			SC PAGE 108
- w) SS.		1 11
COUNTY OF Custer		ISI FRANCES MILARSEN	BY: Augus
an interior		REGISTER OF DEEDS	FEE & J.24E PD nepury
• •		AEGISTER OF DEEDS	N/4
			,,
KNOWN ALL MEN BY TH	IESE PRESENTS 1	THAT:	
Marie Marie Language Control of the	1,14.		
delivered to DENVER URA G, Centennial, Colorado 80	NIUM COMPANY 0112 (herein called 05, covering lands	Creek, Custer, SD 57730, as 17, LLC, a Colorado LLC, 9910 11 "DENVER URANIUM"), as situated in Custer County, Sout	East Costilla, Suites Fand Lessee, a Mining Lease
Sec		ige 1 East, Black Hills Meridian E/2SW/4, W/2SE/4, E/2SE/4	· · · · · · · · · · · · · · · · · · ·
Con	taining 360 acres, r	nore or less.	
Sander, and DENVER URA	ANIUM COMPAN	F said Mining Lease are in the Y, LLC, where the same may ght or legitimate interest therei	be examined at the above
hereby grants unto DENVEI upon the land covered ther considerations therein set fo	R URANIUM COM eby, being the land rth. Reference is he reof to the same ext	ration set out in said Mining lipany, LLC, all rights as species described and referred to absereby made to said Mining Leasent and with the same force and	ified in such lease into and ove, for the purposes and e for all purposes and said
	REOF, the parties 20_06.	hereto have executed this instru	ment this day of
GRANTOR:		GRANTEE: DENVER URA	NIUM COMPANY, LLC
Clayton J. Sander		By: Richard F.	Clement, Jr.

ACKNOWLEDGMENT

STATE OF SS: COUNTY OF Custer ss:
BE IT REMEMBERED, That on this day of, 2006, before me, a Notary Public in and for said County and State, personally appeared Clayton J. Sander, known to me to be the identical person(s) described in and who executed the within and foregoing instrument and acknowledged to me that she executed the same as her free and voluntary act and deed for the uses and purposes therein set forth.
IN WITNESS WHEREOF, I have hereunto set my hand and affixed my Official Seal the day and year first written above.
PATRICIA SCHIEFER CON STATE NOTARY PUBLIC Notary Public Notary Public Residing at: Center, AD 57730 My Commission Expires: 9/13/2012
My Commission Expires: 1/13/2012
ACKNOWLEDGMENT
COUNTY OF argahae 355:
BE IT REMEMBERED, That on this day of Office, 2006, before me, a Notary Public in and for said County and State, personally appeared Richard F. Clement, Jr. the for DENVER URANIUM COMPANY, LLC, known to me to be the identical person(s) described in and who executed the within and foregoing instrument and acknowledged to me that she executed the same as her free and voluntary act and deed for the uses and purposes therein set forth.
IN WITNESS WHEREOF, I have hereunto set my hand and affixed my Official Seal the day and year first written above.
KIM M. KENNEDY NOTARY PUBLIC STATE OF COLORADO Residing at: Denue, Co 2014

Mr. Commission Dunisas

SD-41018

MEMORANDUM OF MINING LEASE

STATE OF SOUTH PAKOTA

STATE OF South Dakota)	COUNTY OF CUSTER-88
) 88	Filed the Spay of May 2005
COUNTY OF Custer and Fall River)	BOOK 42 OF MILECOM
SEAL	n thanes m
	REGISTER OF DESCR. PRE & /

KNOWN ALL MENBY THESE PRESENTS THAT:

Donald Spiencer and Pat Spencer, husband and wife, Tenants in Common of HCR 59, Box 74, Edgemont, SD 577.35, as Lessor, has executed and delivered to DENVER URANIUM COMPANY, LLC, a Colorado LLC, 9910 East Costilla, Suites F & G, Centennial, Colorado 80112 (herein called "DENVER URANIUM"), as Lessee, a Mining Lease thereto dated September 1, 2005, covering lands situated in Custer County and Fall River County, South Dakota, said land being more particularly described as follows, to-wit:

Township 6 South, Range 1 East, Black Hills Meridian, Custer County Section 33: S/2NE/4, SE/4 Section 34: NE/4NE/4, N/2NW/4, NW/4NE/4, S/2N/2, S/2 Section 35: Lots 1(38.63) 2(38.72) 3(38.83) 4(38.74) 5(38.86) 6(38.95), NE/4SW/4, E/2NW/4, NW/4NW/4, SW/4NW/4, NW/4SW/4

Township 7 South, Range 1 East, Black Hills Meridian, Fall River County
Section 3: Lots 1(41.05) 2(40.75) 3(40.45) 4(40.15), S/2NE/4, SW/4NW/4,
SE/4NW/4, W/2SW/4, E/2SW/4, N/2SE/4, SW/4SE/4
Section 4: Lots 1(39.90) 2(40.75) 3(39.54), excepting 2.09 acres for highway
purposes), S/2NE/4, SE/4NW/4 (excepting 2.16 acres for highway
purposes)/
Section 9: E/2NE/4 (less 13 acres m/I in SE/4NE/4 lying west of Railroad)
Section 10: N/2NW/4, S/2NW/4

Containing 2,414.07 acres, more or less

AND WHEREAS, duplicate copies of said Mining Lease are in the possession of Donald Spencer and Pat Spencer, husband and wife, Tenants in Common, and DENVER URANIUM COMPANY, LLC, where the same may be examined at the above addresses by any person having the lawful right or legitimate interest therein during normal business hours.

NOW THEREFORE, for the consideration set out in said Mining Lease, Donald Spencer and Pat Spencer, husband and wife, Tenants in Common, hereby grants unto DENVER URANIUM COMPANY, LLC, all rights as specified in such lease into and upon the land covered thereby, being the lands described and referred to above, for the purposes and considerations therein set forth. Reference is hereby made to said Mining Lease for all purposes and said document is made a part hereof to the same extent and with the same force and effect as though the same were fully and completely incorporated herein.

ACKNOWLEDGMENT

Public in and for said County and State, personally appeared Donald Spencer and Pat Spencer, husband and wife, Tenants in Common, known to me to be the identical person(s) described in and who executed the within and foregoing instrument and acknowledged to me that she executed the same as her free and voluntary act and deed for the uses and purposes therein set forth.
IN WITNESS WHEREOF, I have hereanto set my hand and affixed my Official Seal the day and year first written above. SEAL Notary Public Residing at: Edgement, S 057735
My Commission Expires: 07-12-07
ACKNOWLEDGMENT
STATE OF Acui Merico } COUNTY OF Bernalillo 180:
BE IT REMEMBERED, That on this day of MAY, 2006, before me, a Notary Public in and for said County and State, personally appeared Richard F. Clement, Ir. the Handley for DENVER URANIUM COMPANY, LLC, known to me to be the identical person(s) described in and who executed the within and foregoing instrument and acknowledged to me that she executed the same as her free and voluntary act and deed for the uses and purposes therein set forth.
IN WITNESS WHEREOF, I have hereunto set my hand and affixed my Official Seal the day and year first written above.
OFFICIAL SEAL Marya Pezzang NOTARY PUBLIC STATE OF MRW MEXICO My Commission Expires 27-29 Residing at: 3600 Calle del Monte. No. Alluguerque, NM 87110
My Commission Expires: 6-9-09 Allaguerque, NM 87110

MEMORANDUM OF MINING LEASE

STATE OF SOUTH DAKOTA)
) ss.
COUNTY OF FALL RIVER)

KNOWN ALL MEN BY THESE PRESENTS THAT:

Kathleen L. Stritar, whose address is 23000 Morninglight Drive, Rapid City, South Dakota 57703 ("Lessor"), has executed and delivered to Powertech (USA), Inc. ("Lessee"), 5575 DTC Parkway, Suite 140, Greenwood Village, CO 80111, a South Dakota corporation, herein called "Powertech", a mining lease thereto dated July 23, 2012, covering lands situated in Fall River County, South Dakota, said land being more particularly described as follows, to-wit:

Township 7S, Range 1E

Section 10: 3.97 acres in the NE Corner of the SW4SW4

Section 10: Lots 13, 14, 15, 16, 17, 18, 19, 20, 21, 22, 23 & 24 in Blk 1 and Lots 7 & 8 in Blk 2 of the ("Townsite of Burdock") in the southern portion of the E½NW½SW½.

In total, containing 5.17 acres, more or less

AND WHEREAS, duplicate copies of said Mining Lease are in the possession of Kathleen L. Stritar and Powertech, where the same may be examined at the above addresses by any person having the lawful right or legitimate interest therein during normal business hours.

NOW THEREFORE, for the consideration set out in said Mining Lease, Kathleen L. Stritar hereby grants unto Powertech, all rights as specified in such lease into and upon the land covered thereby, being the lands described and referred to above for the purposes and considerations therein set forth. Reference is hereby made to said Mining Lease for all purposes and said document is made a part hereof to the same extent and with the same force and effect as though the same were fully and completely incorporated herein.

IN WITNESS WHEREOF, the parties hereto have executed this instrument this day of Accest, 2012.

GRANTOR:

Kathleen L. Stritar

By: James A. Bonner Title: VP Exploration ACKNOWLEDGEMENT IN REPRESENTATIVE CAPACITY STATE OF South Dakota COUNTY OF Pennington On this <u>II</u> day of <u>September</u>, 2012, before me, <u>Tuanita Edinger</u>, the undersigned officer, personally appeared Kathleen L. Stritar, known to me to be the person whose name is subscribed to the within instrument and acknowledged that she executed the same for the purposes therein contained. ESS WHEREOF, I hereunto set my hand and official seal. My Commission Expines December 30, 2017 ACKNOWLEDGEMENT IN REPRESENTATIVE CAPACITY STATE OF Colorado COUNTY OF Anapahoe ___, 2012, before me, , the undersigned officer, personally appeared James A. Bonner, who acknowledged himself to be the Vice President of POWERTECH (USA), INC., and he, being authorized so to do, executed the foregoing instrument for the purpose therein contained. **Startuse** unto set my hand and official seal. (SEAL) My Commission Expires:

GRANTEE: Powertech (USA) Inc.

PREPARED BY: JIM
BONNEL
5575 DTC PARKWAY #146
GREENWOOD YILLAGE; CO
80111

MEMORANDUM OF MINING LEASE

STATE OF SOUTH DAKOTA	
) ss
COUNTY OF FALL RIVER)

KNOWN ALL MEN BY THESE PRESENTS THAT:

TerraTecTonics Corporation, whose address is 10852 W. Ontario Ave. Littleton, CO 80127, ("Lessor"), has executed and delivered to Powertech (USA), Inc. ("Lessee"), 5575 DTC Parkway, Suite 140, Greenwood Village, CO 80111, a South Dakota corporation, herein called "Powertech", a mining lease thereto dated May 1, 2012, covering lands situated in Fall River County, South Dakota, said land being more particularly described as follows, to-wit:

Township 7 South, Range 1 East Section 10: NW1/4, NW1/4, SW/4 Containing 10 acres, more or less

AND WHEREAS, duplicate copies of said Mining Lease are in the possession of TerraTecTonics Corporation and Powertech, where the same may be examined at the above addresses by any person having the lawful right or legitimate interest therein during normal business hours.

NOW THEREFORE, for the consideration set out in said Mining Lease, TerraTecTonics Corporation hereby grant unto Powertech, all rights as specified in such lease into and upon the land covered thereby, being the lands described and referred to above for the purposes and considerations therein set forth. Reference is hereby made to said Mining Lease for all purposes and said document is made a part hereof to the same extent and with the same force and effect as though the same were fully and completely incorporated herein.

IN WITNESS WHEREOF, the parties hereto have executed this instrument this day of October, 2012.

GRANTOR:

TerraTecTonics
Del C. Gehrett

By: James A. Bonner Title: VP Exploration ACKNOWLEDGEMENT IN REPRESENTATIVE CAPACITY STATE OF COLORADO COUNTY OF JEFFERSON 17 day of OCTOBE ____, 2012, before me, Claire Dischler Hanson, the undersigned officer, personally TerraTecTonics (Del C Gehrett) known to me to be the persons whose names are subscribed to the within instrument and acknowledged that they execute the the purposes therein contained. IN WITNESS WHEREOF, I hereunto set my hand and of trial seal. (SEAL) Notary Public 5-11-2013 My Commission Expires: ACKNOWLEDGEMENT IN REPRESENTATIVE CAPACITY STATE OF Colorado COUNTY OF Anapohor On this the 10th day of October ____, 2012, before me, ____, the undersigned officer, personally Barbara Houston appeared James A. Bonner, who acknowledged himself to be the Vice President of POWERTECH (USA), INC., and he, being authorized so to do, executed the foregoing instrument for the purpose therein contained. IN WITNESS WHEREOF, I hereunto set my hand and official seal. (SEAL) My Commission

GRANTEE: Powertech (USA) Inc.

AFFIDAVIT OF PAYMENT and

NOTICE OF INTENT TO HOLD MINING CLAIMS

STATE OF COLORADO)	·, ·	- <u> </u>	. J.
) ss		CJ	
COUNTY OF ARAPAHOE)	FEE VERIFICATION-2013 CLAIMS FILED 22	3 Maintena	nce Fees
James A. Bonner, being duly sworn, upon	oath deposes and states:	AMT RECD 3.0.0. RECEIPT NO. 216 39 SURNAME/DATE S WH	185	SISIZ.

James A. Bonner, being duly sworn, upon oath deposes and states:

- 1. That in making this Affidavit, he is a officer and acting on behalf of Powertech (USA) Inc., whose office is at 5575 DTC Parkway, Suite 140, Greenwood Village, CO 80111.
- 2. That this Affidavit is made for the purpose of showing and making of record that Powertech (USA) Inc. owns or leases said claims and intends to hold the below listed 370 mining claims for the assessment year period beginning at noon September 1, 2012 and ending at noon on September 1, 2013.
- 3. That the amount of \$51,800 is enclosed herewith as payment for the annual maintenance fee for the assessment year beginning noon on September 1, 2012 and ending at noon on September 1, 2013, as required by 43 CFR 3800 et seq.
- 4. The contiguous, unpatented lode claims for which this Affidavit and Notice of Intent is made, are under common ownership of Powertech (USA) Inc., all claims being located in Custer and Fall River Counties, South Dakota, and more particularly described as follows:

	BLM Serial No.	Sec.		Twp.	Rng.	County	Book	Page
36-1	MMC 216180		36	6S	1E	Custer	31	414
36-2	MMC 216181		36	6S	1E	Custer	31	415
36-3	MMC 216182		36	6S	1E	Custer	31	416
36-4	MMC 216183		36	6S	1E	Custer Custer	31	417
36-5	MMC 216184		36	6S	1E	Custer	31	418
36-6	MMC 216185		36	6S	IE	Custer	31	419
36-7	MMC 216186		36	6S	1E	Custer	31	420
36-8	MMC 216187		36	6S	1E	Custer	31	421
36-9	MMC 216188		36	6S	1E	Custer	31	422
36-10	MMC 216189		36	6S	1E	Custer	31	423
DB-4.	MMC 212194		22	6S	1E	Custer	30	958
DB-5	MMC 212195		22	6S	ΙE	Custer	30	959
DB-6	MMC 212196		22	6S	1E	Custer	30	960
DB-7	MMC 212197		22	6S ·	1E	Custer	30	961
DB-8	MMC 212198		22	6S .	1E	Custer	30	962
DB-9	MMC 212199		22	6S ·	1E	Custer	30	963
DB-10 .	MMC 212200		21	6 S	1E.	Custer .	30	964
DB-11	MMC 212201		21	6S	lE.	Custer	30	965
DB-12	MMC 212202		21	6S	1E -	Custer	30	966
DB-13	MMC 212203		21	6S	1E	Custer	30	967
DB-14	MMC 212204		28.	6S .	1E	Custer	30	968
DB-15	MMC 212205		28	6S	ie	Custer	30	969

DB-16	MMC 212206	28	6S	1E	Custer	30	970
DB-17	MMC 212207	28	. 6S	1E	Custer	30	97 1
DB-18	MMC 212208	28	6S	1E	Custer	30	972
DB-19	MMC 212209	28	6S	1E	Custer	05P300F	14 1 978 OR
DB-20	MMC 212210	28	68	1E	Custer	30	974
DB-21	MMC 212211	28	6S	1E	Custer	30	975
DB-22	MMC 212212	28	6S	1E	Custer 201	? AUG₃&4	F1978 11 43
DB-27	MMC 212216	28	6S	1E	Custer	30	977
DB-27 DB-28	MMC 213597	28	6S	1E	Custer		VI 150
		28 & 33	6S	1E			√E 1\$F F '
DB-51	MMC 213598				Custer		
DB-52	MMC 213599	33	6S	1E	Custer	31	T52
DB-53	MMC 213600	33	68	1E	Custer	31	153
DB-54	MMC 213601	33	6S	1E	Custer	31	154
DB-55	MMC 213602	33	6S	IE .	Custer	31	155
DB-56	MMC 213603	33	68	ΙE	Custer	31	156
DB-57	MMC 213604	33	6S	1 E	Custer	31	157
DB-58	MMC 213605	28 & 33	6S	1E	Custer	31	158
DB-59	MMC 213606	28 & 33	6S	1E	Custer	31	159
DB-60	MMC 213607	33	6S	1E	Custer	31	160
DB-61	MMC 213608	33	6S	1 E	Custer	31	161
DB-62	MMC 213609	33	6S	1E	Custer	31	162
DB-63	MMC 213610	33	6S	1E	Custer	31	163
DB-64	MMC 213611	33	6S	1E	Custer	31	164
DB-65	MMC 213612	33	6S	1E	Custer	31	165
			6S			30	997
DB-66	MMC 212233	28 & 33		1E	Custer		
DB-67	MMC 213613	28 & 33	6S	1E	Custer	31	166
DB-68	MMC 213614	33	6S	1E	Custer	31	167
DB-69	MMC 213615	33	6S	1E	Custer	31	168
DB-70	MMC 213616	33	6S	1E	Custer	31	169
DB-71	MMC 213617	33	6S	1 E	Custer	31	170
DB-72	MMC 213618	33	68	1E	Custer	31	171
DB-73	MMC 213619	33	6S	1E	Custer	31	172
DB-74	MMC 213620	28 & 33	6S	1E	Custer	31	173
DB-75	MMC 213621	28 & 33	6S	1 E	Custer	31	174
DB-76	MMC 213622	33	6S	1E	Custer	31	175
DB-77	MMC 213623	33	6S	1E	Custer	31	176
DB-78	MMC 213624	33	6S	1 E	Custer	31	177
DB-79	MMC 213625	33	6S	1 E	Custer	31 ⁻	178
DB-80	MMC 213626	33	6S	1 E	Custer	31	179
DB-61	MMC 213627	33	6S	1E	Custer	31	180
DB-82	MMC 213628	28 & 33	6S	1 E	Custer	31	181
DB-83	MMC 213629	28 & 33	6S	1E		31	
					Custer		182
DB-84	MMC 213630	28	6S	1E	Custer	31	183
DB-85	MMC 213631	28	6S	1E	Custer	31	184
DB-86	MMC 213632	28	6S	1E	Custer	31	185
DB-87	MMC 213633	28 & 29	6S	1E	Custer	31	186
DB-88	MMC 213634	28 & 29	6S	1 E	Custer	31	187
DB-89	MMC 213635	28 & 29	6S	1E	Custer	31	188
DB-90	MMC 213636	28 & 29	6S	1E	Custer	31	189
DB-91	MMC 213637	28 & 29	6S	1 E	Custer	31	190
DB-92	MMC 213638	28 & 29	6S	1 E	Custer	31	191
DB-93	MMC 213639	28	6S	1E	Custer	31	192
DB-94	MMC 213640	28	6S	1 E	Custer	31	193
DB-95	MMC 213641	28 & 29	6S	1E	Custer	31	194
DB-96	MMC 213642	20,21,28,29	6S	1E	Custer	31	195
DB-97	MMC 213643	29	6S	1 E	Custer	31	1 96
DB-98	MMC 213644	29	6S	1 E	Custer	31	197
_ _							*

DB-99	MMC 213645	29	6S	1E	Custer	31	198
DB-100	MMC 213646	29 & 32	6S	1E	Custer	31	199
DB-101	MMC 213647	29 & 32	6S	1E	Custer	31 5.27.	DE200 TERIOR
DB-102	MMC 213648	29	6 S	1E	Custer	31 =	201
DB-103	MMC 213649	29	6S	1E	Custer	31	202
DB-104	MMC 213650	29	6S	1E	Custer	2012 39 UG	242039M 10
DB-105	MMC 213651	29	6S	1E	Custer	31	204
DB-106	MMC 213652	29 & 32	6S	1E	Custer	31 ;	205
DB-107	MMC 213653	29 & 32	6S	1E	Custer	31	206 E FF
DB-108	MMC 213654	29	6S	1E	Custer	31 ,	207 -
DB-109	MMC 213655	29	6S	1E	Custer	31	208
DB-110	MMC 213656	29	6S	1E	Custer	31	209
DB-111	MMC 213657	29	6S	1E	Custer	31	210
DB-112	MMC 213658	29 & 32	6S	1E	Custer	31	211
DB-113	MMC 213659	29 & 32	6S	1E	Custer	31	212
DB-114	MMC 213660	29	6S	ΙE	Custer	31	213
DB-115	MMC 213661	29	6S	1E	Custer	31	214
DB-116	MMC 213662	32	6S	1E	Custer	31	215
DMNE-110	MMC 213937	20	6S	1E	Custer	31	257
DMNE-111	MMC 213938	20	6S	1E	Custer	31	258
DMNE-112	MMC 213939	20	6S	1E	Custer	31	259
DMNE-113	MMC 213940	20	6S	1E	Custer	31	260
DMNE-114	MMC 213941	20	6S	1E	Custer	31	261
DMNE-133	MMC 213960	20 & 29	6S	IE	Custer	31	281
DMNE-134	MMC 213961	29	6S	1E	Custer	31	280
DMNE-136	MMC 213963	20 & 29	6S	1E	Custer	31	281
DMNE-166	MMC 213903 MMC 213993	21 & 28	6S	1E	Custer	31	283
DMNE-200	MMC 213993 MMC 214027	27 27	6S	1E	Custer	31	247
DMNE-201	MMC 214027	27	6S	1E	Custer	31	248
DMNE-202	MMC 214029	27	6S	1 E	Custer	31	249
DMNE-202	MMC 214029	27	6S	1E	Custer	31	250
DMNE-204	MMC 214030	27 & 34	6S	1E	Custer	31	251
DMNE-205	MMC 214031	27 27	6S	lE	Custer	31	252
DMNE-206	MMC 214032	27	6S	1E	Custer	31	253
DMNE-207	MMC 214033 MMC 214034	27	6S	1E	Custer	31	253 254
DMNE-208	MMC 214035	27	6S	1E	Custer	31	255
JOHN-1	MMC 214834	20	6S	1 E	Custer	31	359
JOHN-2	MMC 214835	20	6S	1E	Custer	31	360
JOHN-3	MMC 214835	20	6S	1E	Custer	31	361
JOHN-4	MMC 214837	20	6S	1E	Custer	31	362
JOHN-5	MMC 214838	20	6S	1E	Custer	31	363
JOHN-6	MMC 214839 MMC 214840	20	6S	1E	Custer	31	364
JOHN-7	MMC 214841	20	6S	IE 16	Custer	31	365
JOHN-8 JOHN-9	MMC 214841 MMC 214842	20 20	6S	1E	Custer	31	366
			6S	1E	Custer	31	367
JOHN-10 JOHN-11	MMC 214843 MMC 214844	20 20	6S 6S	1E 1E	Custer Custer	31	368
JOHN-12	MMC 214845	20	6S			31 31	369 370
JOHN-13	MMC 214845	20	6S	1E 1E	Custer	31	370 371
					Custer		371
JOHN-14	MMC 214847	20	6S	iE	Custer	31	372
JOHN-15 JOHN-16	MMC 214848	20	6S	1E	Custer	31	373
JOHN-16 JOHN-17	MMC 214849	20	6S	1E	Custer	31	374 375
JOHN-17 JOHN-18	MMC 214850	20	6S	IE 1E	Custer	31	375
JOHN-18 JOHN-19	MMC 214851	20	6S	lE	Custer	31	376
	MMC 214852	20	6S	1E	Custer	31	377 378
JOHN-20	MMC 214853	20	6S	1E	Custer	31	378 370
JOHN-21	MMC 214854	20	6S	1E	Custer	31	379

•								
JOHN-22	MMC 214855	20	6 \$	1E	Custer	31	380	
JOHN-23	MMC 214856	20	6S	1E	Custer	31	381	
JOHN-24	MMC 214857	20	6S	1E	Custer	31	382	
JOHN-25	MMC 214858	20 & 21	6S	1E	Custer	31	DE 383 , 0	F turnmine
JOHN-26	MMC 214859	20 & 21	6S	1E	Custer	31	384	
JOHN-27	MMC 214860	20 & 21	6S	1E	Custer	31,00	385	• • • • • • • • • • • • • • • • • • • •
JOHN-28	MMC 214861	20 & 21	6S	1E	Custer	3 1 40	2 AU38621	! Em to up
JOHN-29	MMC 214862	21	6S	1E	Custer	31	387	F 414 10 43
JOHN-30	MMC 214863	21	68	1E	Custer	31	388	* , i + = +.
JOHN-31	MMC 214864	21	6 S	1E	Custer	31		identid Tiene
JOHN-32	MMC 214865	21	6S	ΙE	Custer	31 -	390	MARIE TEF
JOHN-33	MMC 214866	21	6S	1E	Custer	31	391	T .
JOHN-34	MMC 214867	21	6 S	1E	Custer	31	392	
JOHN-35	MMC 214868	21	6S	1E	Custer	31	393	
JOHN-36	MMC 214869	21	6S	IE	Custer	31	394	
JOHN-37	MMC 214870	21	6S	1E	Custer	31	395	
JOHN-37	White 214070	21	05		Cusion	31	373	
FRACTION	MMC 221944	21	6S	1E	Custer	31	537	
JOHN-38	MMC 214871	21	68	1E	Custer	31	396	
JOHN-38								
FRACTION	MMC 221945	21	6 S	1E	Custer	31	538	
JOHN-39								
FRACTION	MMC 221946	21	6S	ĴΕ	Custer	31	539	
JOHN-39	MMC 214872	21 & 28	6S	ŧΕ	Custer	31	397	
JOHN-41	MMC 214874	17	6S	۱E	Custer	31	399	
JOHN-42	MMC 214875	17	6S	1E	Custer	31	400	
JOHN-43	MMC 214876	17	6S	ΙĖ	Custer	31	401	
JOHN-44	MMC 214877	17	6S	1E	Custer	31	402	
JOHN-45	MMC 214878	17	6S	(E	Custer	31	403	
KIM-1	MMC 220256	29	6S	1 E	Custer	31	474	
KIM-2	MMC 220257	29	6S	۱E	Custer	31	475	
KIM-3	MMC 220258	29 & 32	6S	1E	Custer	31	476	
KIM-4	MMC 220259	32	6S	1E	Custer	31	477	
KIM-5	MMC 220260	32	6S	1E	Custer	31	478	
KIM-6	MMC 220261	32	6\$	1E	Custer	31	479	
KIM-7	MMC 220262	32	6S	1E	Custer	31	480	
KIM-8	MMC 220263	33	68	1 E	Custer	31	481	
KIM-23	MMC 220278	33	6 S	1E	Custer	31	482	
KIM-24	MMC 220279	33	6 S	1E	Custer	31	483	
KIM-25	MMC 220280	33	6S	1E	Custer	31	484	
KIM-26	MMC 220281	33	6S	1E	Custer	31	485	
KIM-27	MMC 220282	32	6S	1E	Custer	31	486	
KIM-62	MMC 222133	27 & 34	6S	1 E	Custer	31	552	
KIM-63	MMC 222134	34	6S	1E	Custer	31	553	
KIM-64	MMC 222135	34	68	1E	Custer	31	554	70 HT h. d.
KIM-65	MMC 222136	29	6S	1E	Custer	31	556	CLAIMS AMT RE RECEIPT SURNAM
KIM-66	MMC 222137	29	6S	1E	Custer	31	555	SERA!
NE-42	MMC 213737	21	6S	1E	Custer	31	242	37055 37055
NE-43	MMC 213738	21	6S	1E				₽Ó Z E
NE-44	MMC 213739	21	6S		Custer	31	243	∄M™ @ §
NE-45		21		lE IE	Custer	31	244	
NE-46	MMC 213740		6S	IE 1E	Custer	31	245	\$HORIO
	MMC 213741	21 8 28	6S	1E	Custer	31	246	
NE-46 FRACTION NE-51		21 & 28	6S	IE	Custer	31	540	
NE-52	MMC 213742	21	6S	lE	Custer	31	247	
	MMC 213743	21	6S	1E	Custer	31	248	O I I
NE-53	MMC 213744	21	6S	1E	Custer	31	249	ISIZ Inc. Fees
NE-54	MMC 213745	21	. 6S	1E	Custer	31	250	
NE-55	MMC 213746	21	6S	lE	Custer	31	251	fa l ()

NE-55 FRACTION	MMC 221948	21 & 28	6 S	1E	Cuntan	31	541	
NE-56	MMC 213272	21 & 28	6S	1E	Custer	31	216	
NE-57	MMC 213272	21	6S		Custer Custer	31		
NE-65	MMC 213273	21		IE			217	
NE-66			6S	1E	Custer	31	DE 218 CF	MITERIOR
NE-69	MMC 213275	21 21	6S	1E	Custer	31 H		**************************************
NE-70	MMC 213277		6S	1E	Custer	31	221	
	MMC 213278	21	6S	1E	Custer	312.93	2 11/22/24	FM IN HO
NE-72	MMC 213280	21 & 22	6S	1E	Custer	31	224	, -
NE-73	MMC 213281	21 & 22	6S	1E	Custer	31	225 232 233	AVEL
NE-80	MMC 213288	22	6S	!E	Custer	31	232 12 ST	DATE OF STREET
NE-81	MMC 213289	22	6S	1 E	Custer	31	233	10000
NE-82	MMC 213290	22	6S	1E	Custer	31	234	
NE-83	MMC 213291	22 & 23	6S	1E	Custer	31	235	
NE-84	MMC 213747	17	6S	lE	Custer	31	252	
NE-85	MMC 213748	17	6S	ΙE	Custer	31	253	
NE-86	MMC 213749	17	6S	1E	Custer	31	254	
NE-87	MMC 213750	17	6S	iE	Custer	31	255	
NE-88	MMC 213751	17	6S	ΙE	Custer	31	256	
NE-687	MMC 220597	21	68	lΕ	Custer	31	489	
NE-688	MMC 220598	21	6S	1E	Custer	31	490	
NE-689	MMC 220599	21 & 22	6S	lE	Custer	31	491	
NE-690	MMC 220600	22	6S	1E	Custer	31	492	
NE-691	MMC 220601	22	6S	lE	Custer	31	493	
NE-692	MMC 220602	22	6S	ΙE	Custer	31	494	
NE-693	MMC 220603	22	6S	ΙE	Custer	31	495	
NE-694	MMC 220604	22	6 S	1E	Custer	31	496	
R-1	MMC 216174	26	6S	1E	Custer	31	408	
R-2	MMC 216175	26	6S	1E	Custer	31	409	
R-3	MMC 216176	26	6 S	1E	Custer	31	410	
R-4	MMC 216177	26	6S	lE	Custer	31	411	
R-5	MMC 216178	26	6\$	1E	Custer	31	412	
R-6	MMC 216179	26	6S	1E	Custer	31	413	
S-1	MMC 216321	35	6S	lE	Custer	31	425	
S-2	MMC 216322	35	6S	lE	Custer	31	426	
S-3	MMC 216323	35	6 S	1E	Custer	31	427	
S-4	MMC 216324	35	6S	lE	Custer	31	428	
S-5	MMC 216325	35	6S	1E	Custer	31	429	
S-6	MMC 216326	35 & 36	6S	ΙE	Custer	31	430	
9 -7	MMC 216327	35	6S	1E	Custer	31	431	
S-8	MMC 216328	35 & 36	6S	lE	Custer	31	432	
S-9	MMC 216329	35	6S	1E	Custer	31	433	
S-10	MMC 216330	35	6S	1E	Custer	31	434	
S-11	MMC 216331	35	6S	lE	Custer	31	435	
S-12	MMC 216332	35	6S	ΙE	Custer	31	436	
S-13	MMC 216333	35 & 36	6S	1E	Custer	31	437	
S-14	MMC 216334	35 & 36	6S	!E	Custer	31	438	
S-15	MMC 216335	35	6S	lE	Custer	31	439	CLAIMS FI AMT RECE RECEIPT'N SURNAME
S-16	MMC 216336	35	6S	1E	Custer	31	440	동범규동
S-17	MMC 216337	35	6S	1E	Custer	31	441	MACE
S-18	MMC 216338	35	6S	1E	Custer	. 31	442	365
S-19	MMC 216339	35	6S	1E	Custer	31	443	3 2 00
S-20	MMC 216340	35	6S	1E	Custer	31	444	W. Jou
3-2 1	MMC 216341	35	6S	lE	Custer	31	444	₹ 15612
DB-51	MMC 213204	11	7S	1E	Fall River	165M	17&18	360
DB-52	MMC 213205	11	7S	1E	Fall River	165M	176218	₽ CAR
DB-53	MMC 213206	11	7S	1E	Fall River	165M	20	E VI
DB-54	MMC 213207	11	7S	1E	Fall River	165M	21	
- • •		**	13	LL	ran Kivei	102141	21	<u> </u>

5

DB-56	MMC 213208	11	7 S	1E	Fall River	165M	22	
DB-57	MMC 213209	11	7S	ΙE	Fall River	165M	23	
DB-58	MMC 213210	11	7S	1 E	Fall River	165M	24	
DB-59	MMC 213211	11	7S	1 E	Fall River	165M ^{© E.F}	T. 9725 H / E	ลเวล
DB-60	MMC 213212	11 & 12	7S	1E	Fall River		5 26 W	* 1. * 1. 1
DB-61	MMC 213213	11 & 12	7S	1E	Fall River	165M	27	
DB-62	MMC 213214	11 & 12	7S	1E	Fall River	465MAU	2428 FM	10 43
DB-63	MMC 213215	11 & 12	78	1E	Fall River	165M	29	,,,,,,,,,,,,,,,,,,,,,,,,,,,,,,,,,,,,,,,
DB-70	MMC 213216	11	7S	1E	Fall River	165M	R3730/EU	
DB-71	MMC 213217	11	7S	1E	Fall River		MA 531,72 :	· - ·
DB-72	MMC 213218	11	7S	1E	Fall River	165M-LL	144. G 32 () ; =	
DB-73	MMC 213219	11	7S	1 E	Fall River	165M	33	•
DB-78	MMC 213220	1	7S	ΙE	Fall River	165M	34	
DB-79	MMC 213221	I	78	1E	Fall River	165M	35	
DB-80	MMC 213222	1	78	ΙE	Fall River	1 65M	36	
DB-81	MMC 213223	1	78	1 E	Fall River	165M	37	
DB-82	MMC 213224	1	78	1 E	Fall River	165M	38	
DB-83	MMC 213225	1	7S -	1E	Fall River	165M	39	
DB-84	MMC 213226	1	7S	1E	Fall River	165M	40	
DB-85	MMC 213227	1	78	1E	Fall River	165M	41	
DB-86	MMC 213228	1	78	1E	Fall River	165M	42	
DB-87	MMC 213229	1	7 S	1 E	Fall River	165M	43	
DB-88	MMC 213230	1	7 S	1E	Fall River	165M	44	
DB-89	MMC 213231	1	7 S	1 E	Fall River	165M	45	
DB-90	MMC 213232	1	78	1E	Fall River	165M	46	
DB-91	MMC 213233	1	78	1E	Fall River	165M	47	
DB-92	MMC 213234	1	7 S	1 E	Fall River	165M	48	
DB-93	MMC 213235	1	7S	1E	Fall River	165M	49	
DMNE-230	MMC 215258	4	7 S	1E	Fall River	165M	486	
DMNE-231	MMC 215259	, 4	7 S	1E	Fall River	165M	487	
DMNE-232	MMC 215260	4	7 S	1E	Fall River	165M	488	
DMNE-233	MMC 215261	4	78	1E	Fall River	165M	489	
DMNE-234	MMC 214935	4	7S	1E	Fall River	165M	375	
DMNE-235	MMC 214936	4	7 S	1E	Fall River	165M	376	
DMNE-236	MMC 214937	4	7S	1E	Fall River	165M	377	
DMNE-237	MMC 214938	4	7 S	1E	Fall River	165M	378	
DMNE-238	MMC 214939	4	7 S	1E	Fall River	165M	379	
HECK-1	MMC 213170	12	7 S	lE	Fall River	165M	50	
HECK-2	MMC 213171	12	7S	ΙE	Fall River	165M	51	
HECK-3	MMC 213172	12	7S	1 E	Fall River	165M	52	
HECK-4	MMC 213173	12	7S	1E	Fall River	165M	53	
HECK-5	MMC 213174	12	7 S	1E	Fall River	165M	54	
HECK-6	MMC 213175	12	7S	1E	Fall River	165M	55	
HECK-7	MMC 213176	12	7S	ŀΕ	Fall River	165M	56	CLAI AMII RECI SURI
HECK-8	MMC 213177	12	7S	1E	Fall River	165M	57	CLAIMS AMT RE RECEIPT SURNAN
HECK-9	MMC 213178	12	7S	1E ·	Fall River	165M	58	CLAIMS FI AMT RECI RECEIPT N SURNAME
HECK-10	MMC 213179	12	7S	iΕ	Fall River	165M	59	SAME
HECK-11	MMC 213180	12	7S	ίE	Fall River	165M	60	≧N Jë
HECK-12	MMC 213181	12	7S	1E	Fall River	165M	61	SE PO
HECK-13	MMC 213182	12	7 S	1E	Fall River	165M	62	≅ % 2 9-
HECK-14	MMC 213183	12	7 S	1E	Fall River	165M	63	
HECK-15	MMC 213184	12	7S	1E	Fall River	165M	64	
HECK-16	MMC 213185	12	7 S	1 E	Fall River	165M	65	End
HECK-17	MMC 213186	12	7S	1E	Fall River	165M	66	됩니
HECK-18	MMC 213187	12	7 S	1E	Fall River	165M	67	55
HECK-19	MMC 213188	12	7S	1E	Fall River	165M	68	22112
TOTAL A	3 49 40 40 40 4							

1**E**

308

173M

Fall River

7S

KIM-9

MMC 220264

KIM-10	MMC 220265	1	7 S	1E	Fall River	173M	309
KIM-11	MMC 220266	1	7S	1E	Fall River	173M	310
KJM-12	MMC 220267	11	7S	1E	Fall River	173M	311
KIM-13	MMC 220268	11	7S	lE	Fall River	173M	962 7. OF INTERIOR
ĶIM-14	MMC 220269	11	7S	1E	Fall River	173M	313 Line Harrison
KIM-15	MMC 220270	11	7S	iΕ	Fall River	173M	
ĶIM-16	MMC 220271	11	7 S	1E	Fall River	173M	2012 316 24 57 10 43
ĶIM-17	MMC 220272	11	7 S	IE	Fall River	173M	316
KIM-18	MMC 220273	1	7 S	1E	Fall River	173M	317 REG 1977
KIM-19	MMC 220274	1	7 S	1E	Fall River	173M	HENSING STATE OFF
KIM-20	MMC 220275	ī	78	1E	Fall River	173M	119119
KIM-21	MMC 220276	12	7 S	1E	Fall River	173M	320
KIM-22	MMC 220277	12	78	iE	Fall River	173M	321
KIM-28	MMC 221182	1	7 S	1E	Fall River	173M	382
KIM-29	MMC 221183	1	78	1E	Fall River	173M	383
KIM-30	MMC 221184	1	7 S	1E	Fall River	173M	384
KIM-31	MMC 221185	1	78	16	Fall River	173M	385
KIM-32	MMC 221186	1	7S	1E	Fall River	173M	386
KIM-33	MMC 221187	i	7S	1E	Fall River	173M	387
KIM-34	MMC 221188	1	7 S	1E	Fall River	173M	388
KIM-35	MMC 221189	i	7\$	1E	Fall River	173M	389
KIM-36	MMC 221190	1	7 S	1E	Fall River	173M	390
KIM-37	MMC 221191	i	7\$	1E	Fall River	173M	391
KIM-38	MMC 221192	1	7S	1E	Fall River	173M	392
KIM-39	MMC 221193	1	7S	1E	Fall River	173M	393
K1M-40	MMC 221194	1	7S	1E	Fall River	173M	394
KIM-41	MMC 221195	1	7S	1E	Fall River	173M	395
KIM-42	MMC 221196	i	7S	1E	Fall River	173M	396
K4M-43	MMC 221197	i	7S	1E	Fall River	173M	397
KIM-44	MMC 221198	1	7S	IE	Fall River	173M	. 398
KIM-45	MMC 221299	1	7 S	1E	Fall River	173M	399
KIM-46	MMC 221200	12	78	1E	Fall River	173M	400
KIM-47	MMC 221201	12	78	1E	Fall River	173M	401
KIM-48	MMC 221202	1	7S	1E	Fall River	173M	402
KIM-49	MMC 221203	12	7S	ίΕ	Fall River	173M	403
KIM-50	MMC 221204	12	7 S	1E	Fall River	173M	404
KIM-51	MMC 221205	12	78	ΙE	Fall River	173M	405
KIM-52	MMC 221206	12	78	1E	Fall River	173M	406
KIM-53	MMC 221207	12	78	1E	Fall River	173M	407
KIM-54	MMC 221208	12	78	1E	Fall River	173M	408
KIM-55	MMC 221209	12	7 S	1E	Fall River	173M	409
KIM-56	MMC 221210	12	7S	1E	Fall River	173M	410
KIM-57	MMC 221211	12	7 S	1E	Fall River	173M	411
KIM-58	MMC 221212	12	78	1E	Fall River	173M	412
KIM-59	MMC 221213	12	78	1E	Fall River	173M	413
K1M-60	MMC 221214	12	7 S	1E	Fall River	173M	414
KIM-61	MMC 221215	12	7 S	1E	Fall River	173M	415 SURNAM FEE VERIF 221-223 AND ACCUPATE FEE 224-226 EE TO TO THE PEE VERIF
NE-524	MMC 217414	8	78	1E	Fall River	170M	221-223
NE-525	MMC 217415	8	7S	1E	Fall River	170M	224-226
NE-526	MMC 217416	8	78	iE	Fall River	170M	415 RECEIPT NO. 321-223 RECEIPT NO. 3224-226 RECEIPT NO. 327-229 R
NE-527	MMC 217417	8	7 S	1E	Fall River	170M	230-232
NE-528	MMC 217418	8	7 S	1E	Fall River	170M	233,234 0000
NE-674	MMC 218936	3	78	1E	Fall River	173M	140-142
NE-675	MMC 218937	3	7 S	1E	Fall River	173M	143-145
NE-676	MMC 218938	3	78	1E	Fall River	173M	146-148
NE-677	MMC 218939	10	7 S	1E	Fall River	173M	149-151
NE-678	MMC 218940	10	7S	IE	Fall River	173M	140-142 143-145 146-148 149-151 152-154

A-76

NE-679	MMC 218941	10	7 S	1E	Fall River	173M	155-157
NE-680	MMC 218942	11	7 S	IE	Fall River	173M	158-160
NE-681	MMC 218943	11	7 S	1E	Fall River	173M	161-163
NE-682	MMC 218944	11	7 S	1E	Fall River	173M	164-166
NE-683	MMC 218945	11	7S	1E	Fall River	173M	167-169
NE-684	MMC 218946	11	7 S	1E	Fall River	173M	170-172
NE-685	MMC 218947	11	7S	1E	Fall River	173M	173-175
NE-686	MMC 218948	11	7S	1E	Fall River	173M	176-178

Dated this 16th day of August, 2012

James A. Bonner **VP** Exploration

STATE OF COLORADO

SS

COUNTY OF ARAPAHOE

The foregoing was acknowledged before me by James A. Bonner on this 16th day of August, 2012.

Witness my hand and official seal.

NOTARY PUBLIC STATE OF COLORADO (Barbara C)

FEE VERIFICATION-2013 Maintenance Fees CLAIMS FILED

RECEIPT NO. 26 34 35 SURNAME/DATE S WHITNEY 10 15 112

Prepared by:

Edward M. Topham Neutron Energy, Inc. 5320 North 16th Street, No. 114 Phoenix, AZ 85016-3241 Telephone: (602) 795-1664

State of South Depote In SS County of Fall River
2) at Filed for Record 2) Day of Lugues 2006
at 1/3 or P M. And recorded in
Unita Helley
Register of Dgeds /

FEES Recording

Non Std _____

Key Number 2180 19 Return To: Neutron Ace

Memorandum of Mining Lease (Short Form)

THIS MEMORANDUM OF MINING LEASE (SHORT FORM) is made and entered into effective May 30, 2006; by and between CHRISTOPHER DEWITT VIEL and KELLY ANN VIEL (hereinafter "Lessor"), currently residing at 10572 West Fountain Avenue, Apartment No. 608, Milwaukee, WI 53224, and KELSEY BOLTZ (hereinafter "Lessee"), currently residing at 6606 North Hillside Drive, Paradise Valley, AZ 85253-4072 (both Lessor and Lessee being collectively referred to hereinafter as the "Parties").

WITNESSTH:

WHEREAS, the Parties hereto entered into a Mining Lease (hereinafter "Lease") effective July 25, 2006, covering lands more particularly described as follows (hereinafter as the "Leased Premises:):

Township 7 Sonth, Range 1 East, B.H.M. Section 10: N1/2 NW1/4

Containing 80.00 acres, more or less, Fall River County, South Dakota

WHEREAS, pursuant to said Lease and in consideration of the rentals, royalties, and mutual covenants contained therein, Kelsey Boltz was granted certain access and mining rights on and in the Leased Premises, for a period of ten (10) years, and so long thereafter as certain minerals (excluding coal, oil, gas, gasoline, sulphur, condensates and associated hydrocarbon substances) are produced from said Leased Premises; said Lease being in the possession of all Parties thereto.

NOW THEREFORE, this Memorandum of Mining Lease (Short Form), made in recordable form and duly recorded in the Office of the Clerk of Fall River County, South Dakota, shall, for all purposes, serve notice of the Lease and for all purposes hereinafter give notice of the effective date thereto;

This Memorandum is executed by EDWARD M. TOPHAM as Agent on behalf of the Lessee, Keisey Boltz, under authority granted to said Agent under that certain Agreement to Represent as Agent for Mining Interests executed by Kelsey Boltz in his favor, on January 1, 2006.

IN WITNESS WHEREOF this Memorandum is executed on this 1" day of August, 2006, by EDWARD M. TOPHAM.

FALL REVER COUNTYS
REGISTER OF MEDS
765-1739
905 MORTH REVER
6:71/2006 7:29PN 0001
0000046465
CORDING \$12.25

Doc SDF000033


Memorandum of Mining Lease - Laesch 0003: Page 1 of 2

KELSEY BOLTZ



Memorandum of Mining Lease - Laesch 8003: Page 2 of 2

	State of Jouth Daketa SS County of Fall River
	Filed For Record
	Day of hely 2006
Propaged by:	at 1:10 f M, and recorded in Book 168M Page 129
James E. Wann Rocky Mountain Land Services	Creta Kelhey
1738 West E. Street	Ragister of Deeds
Terrington, WY 82240	Recording // /xc
•	FEES Non Std
	Transfer
	Key Number 21276 Y
	Return To: Jumo
MEMORANDUM OF MINI (SHORT FORM)	12
THIS MEMORANDUM OF MINING LEASE (SHORT FORM) is made: Alien G. Wilson and Berbure B. Wilson, banband and wife, ("LESSORS" and Rocky Mountain Land Services, ('LESSEE'), whose address is 1738 W), whose address is P.O. Box 731, Hot Springs, SD 57747
WITNESSETH:	
WHEREAS, the Perties herete entered into a Mining Lense ("LEASE") of described as ("LEASED PREMISES"): TOWNSHIP # SOUTH - RANG! Section 7: NZNW/4	
Containing 30.00 gross acres, mor Fail River County, South Delasta	re er laus
WHEREAS, pursuant to said lease and in consideration of the rentals, roy. Mountain Land Services was granted certain access and mining rights on an and so long thereafter as certain minerals (excluding coal, oil, gas, casinghear hydrocarbon substances) are produced from said LEASED PREMISES; said	nd in the LEASED PREMISES for a period of ten (10) years of gas, gasoline, sulpher, condensates and associated
NOW THEREFORE, this MEMORANDUM OF MINING LEASE (SHOther Clerk's Office of Fall River County, South Dekota shall for all purposes a give notice of the effective data thereto;	RT FORM), made in recordable form and daily recorded in serve notice of the LEASE and for all purposes hereinafter
IN WITNESS WHEREOF this instrument is executed the day and year fir	nst above written.
allen S. Wilson	Bareara B. Thesan
Alien G. Wilson	Berbara B. Wilson
ACKNOWLEDGEM	LENT:
STATE OF SOUTH DAKOTA)	
) S.	Doc SDF00006
COUNTY OF FALL RIVER	400000
COUNTY OF FALL RIVER)	·
On this Let day of Seeme 2006, before m	no personally



P spared by: "
Ne 'ron Energy Inc.
9000 E. Nichols Ave., #225
Englewood, CO 80112

QUITCLAIM DEED AND ASSIGNMENT

NEUTRON ENERGY, INC., a Nevada corporation ("Neutron Energy"), whose address is 9000 East Nichols Avenue, Suite 225, Englewood, Colorado 80112, hereby quitclaims. assigns and conveys to POWERTECH (USA) INC., a South Dakota corporation ("Powertech"), whose address is 5575 DTC Parkway, Suite 140, Greenwood Village, Colorado 80111, and its successors and assigns forever, all right, title and interest of Neutron Energy, now existing and hereafter acquired, in, to and under the real property (the "Mineral Property") in Custer and Fall River Counties, South Dakota described in Exhibit A attached hereto and a part hereof, together with any and all water rights, easements, rights of way, rights of ingress and egress, rights under leases, rights under surface use and damage agreements, and all other rights, privileges and franchises, now existing and hereafter acquired, in anywise belonging, incident, appendant or appurtenant to the Mineral Property (together with the Mineral Property, the "Property"), RESERVING, HOWEVER, to Neutron Energy and its successors and assigns forever (i) the Net Proceeds Payment (the "NPP") described in Exhibit B attached hereto and a part hereof and (ii) the Rights to Elect Conveyance described in Exhibit C attached hereto and a part hereof.

This Quitclaim Deed and Assignment reserves to Neutron Energy and its successors and assigns forever only the NPP provided for in Exhibit B and the Rights to Elect Conveyance provided for in Exhibit C and does not reserve to Neutron Energy or its successors and assigns (i) any other right, title or interest in, to or under the Property; (ii) any other right to possess the Property, or (iii) any other right to explore, develop or mine the Property. Neutron Energy retains no duties, obligations or liabilities relating to the Property, all of which Powertech hereby assumes and agrees to perform. Powertech shall hold and operate the Property with due regard for the economic interests of both itself and Neutron Energy with respect to the Property.

At reasonable times and with reasonable advance written notice to Powertech, Neutron Energy may at its sole risk and expense enter the Property to make such inspections as are necessary or desirable to substantiate NPP payments.

All notices and other communications by one party to the other shall be in writing, and delivered personally or transmitted by prepaid first class mail, facsimile or email. Such notices and other communications shall be effective when actually received. Until notice of a change of address is given, such notices and other communications shall be addressed to Powertech and to Neutron Energy, respectively, as follows:

Powertech

5575 DTC Parkway, Suite 140 Greenwood Village, CO 80111

Attn: Jim Bonner, Vice President Exploration this

Facsimile: 303-790-3885

Email: jbonner@powertechuranium.com

STATE OF SOUTH DAKOTA,

JOK 47 OF KUNDEAGE

REGISTER OF DEEDS FEE \$7650 DEPUTY

615806.2

with a copy (which shall not constitute notice) to:

Dill Dill Carr Stonbraker & Hutchings, PC 455 Sherman Street, Suite 300 Denver, CO 80203

Attn: Leonard N. Waldbaum Facsimile: 303-777-3823

Email: lwaldbaum@dillanddill.com

Neutron Energy

9000 East Nichols Avenue, Suite 225 Englewood, CO 80112 Attn: Edward M. Topham, Chief Financial Officer

Facsimile: 303-531-0519

Email: etopham@neutronenergyinc.com

with copy (which shall not constitute notice) to:

Mark K. Adams Rodey, Dickason, Sloan, Akin & Robb, P.A. 315 Paseo de Peralta Santa Fe, NM 87501 Facsimile: 505-954-3942

Email: mkadams@rodey.com

All covenants, conditions and terms of this Quitclaim Deed and Assignment shall run with the Property and shall forever bind and inure to the benefit of the parties hereto and their respective successors and assigns forever. The only relationships between the parties hereto under this Quitclaim Deed and Assignment are those (i) of grantor/assignor and grantee/assignee, respectively, of the Property, and (ii) relating, respectively, to the NPP and to the Rights to Reelect Conveyance. This Quitclaim Deed and Assignment does not, and shall not be construed to, create, expressly or by implication, any partnership, joint enterprise, joint venture, principal and agent, or any other relationship permitting one party to bind or act for the other or making one party liable for any duties, obligations or liabilities of the other.

IN WITNESS WHEREOF, Neutron Energy has executed and delivered this Quitclaim Deed and Assignment effective as of _/-/2 , 2009,

and Powertech has accepted and agreed to the terms and conditions of this Quitclaim Deed and Assignment effective as of January 12/2 2009.

POWERTECH (USA) INC

Name: PAIRICE D. MILLER

State of Colorado)
County of <u>Oraphe</u>) ss.
On this the day of January, 2009, before me, January, the undersigned officer, personally appeared January, who acknowledged himself to be the forested of Neutron Energy, Inc., a Nevada corporation, and that he, as such head being authorized so to do, executed the foregoing instrument for the purposes therein contained, by signing the name of the corporation by himself as header.
In witness whereof I hereunto set my hand and official seal.
{SEAL} KIM M. KENNEDY NOTARY PUBLIC STATE OF COLORADO My Commission Expires 08/02/2012 My Commission Expires: My Commission Expires:
State of Colorada) County of (Depoler)
On this the Am day of January, 2009, before me, the undersigned officer, personally appeared Inc., who acknowledged himself to be the line headst of Powertech (USA) Inc., a South Dakota corporation, and that he, as such line headst, being duly authorized so to do, executed the foregoing instrument for the purposes therein contained, by signing the name of the corporation by himself as headst.
In witness whereof L hereunto set my hand and official seal. KIM M. KENNEDY NOTARY PUBLIC STATE OF COLORADC My Commission Expires 06/02/2012 My Commission Expires:

A-85

Exhibit A
Federal Mining Claims

Count	NEI No	BLM Serial No	Claim Date	County	Township	Range	Section	Quarter Sections	County Docket	Book	Page
1	DMNE-0110	SDMMC-213937	11/7/2005	Custer	6 South	1 East	20	NW%	35849	31	257
2	DMNE-0111	SDMMC-213938	11/7/2005	Custer	6 South	1 East	20	NW1/4	35850	31	258
3	DMNE-0112	SDMMC-213939	11/7/2005	Custer	6 South	1 East	20	NW%	35851	31	259
4	DMNE-0113	SDMMC-213940	11/7/2005	Custer	6 South	1 East	20	NW¼	35852	31	260
5	DMNE-0114	SDMMC-213941	11/7/2005	Custer	6 South	1 East	20	NW%	35853	31	261
6	DMNE-0133	SDMMC-213960	11/11/2005	Custer	6 South	1 East	20	SE¼	35873	31	280
6a	DMNE-0133	SDMMC-213960	11/11/2005	Custer	6 South	1 East	29	NE¾	35873	31	280
<i>-</i> ∙ 7	DMNE-0134	SDMMC-213961	11/10/2005	Custer	6 South	1 East	29	NE%	35874	31	281
8	DMNE-0136	SDMMC-213963	11/11/2005	Custer	6 South	1 East	20	SE¼	35876	31	283
8a	DMNE-0136	SDMMC-213963	11/11/2005	Custer	6 South	1 East	[^] 29	NE¼	35876	31	283
9	DMNE-0166	SDMMC-213993	11/16/2005	Custer	6 South	1 East	28	NW¼	35906	31	313
9a	DMNE-0166	SDMMC-213993	11/16/2005	Custer	6 South	1 East	21	SW¼	35906	31	313
10	DMNE-0199	SDMMC-214026	11/16/2005	Custer	6 South	1 East	28	SE%	35998	31	346
10a	DMNE-0199	SDMMC-214026	11/16/2005	Custer	6 South	1 East	33	NE¾	35998	31	346
11	DMNE-0200	SDMMC-214027	11/14/2005	Custer	6 South	1 East	27	SW%	35999	31	347
12	DMNE-0201	SDMMC-214028	11/16/2005	Custer	6 South	1 East	27	SW1/4	36000	31	348
13	DMNE-0202	SDMMC-214029	11/16/2005	Custer	6 South	1 East	27	SW1/4	36001	31	349
14	DMNE-0203	SDMMC-214030	11/16/2005	Custer	6 South	1 East	27	SW%	36002	31	350
15	DMNE-0204	SDMMC-214031	11/16/2005	Custer	6 South	1 East	34	NW%	36003	31	351
15a	DMNE-0204	SDMMC-214031	11/16/2005	Custer	6 South	1 East	27	SW%	36003	31	351
16	DMNE-0205	SDMMC-214032	11/14/2005	Custer	6 South	1 East	27	SE¼	36004	31	352
17	DMNE-0206	SDMMC-214033	11/14/2005	Custer	6 South	1 East	27	SE%	36005	31	353
18	DMNE-0207	SDMMC-214034	11/14/2005	Custer	6 South	1 East	27	SE%	36006	31	354
19	DMNE-0208	SDMMC-214035	11/14/2005	Custer	6 South	1 East	27	SE%	36007	31	355
20	DMNE-0230 -	SDMMC-215258	4/8/2006	Fall River	7 South	1 East	4	NW%	20817 CN	165-Misc	486
Z1	DMNE-0231	SDMMC-215259	4/8/2006	Fall River	7 South	1 East	4	NW%	20818 CN	165-Misc	487
22	DMNE-0232	SDMMC-215260	4/8/2006	Fall River	7 South	1 East	4	NW%	20819 CN	165-Misc	488
23	DMNE-0233	SDMMC-215261	4/8/2006	Fall River	7 South	1 East	4	NW¼	20820 CN	165-Misc	489
24	DMNE-0234	SDMMC-214935	1/20/2006	Fall River	7 South	1 East	4	NW¼ & SW¼	19750 CN	165-Misc	375
25	DMNE-0235	SDMMC-214936	1/20/2006	Fall River	7 South	1 East	4	SW%	19751 CN	165-Misc	376
26	DMNE-0236	SDMMC-214937	1/20/2006	Fall River	7 South	1 East	4	E½SW¼	19752 CN	165-Misc	377

Count	NEI No	BLM Serial No	Claim Date	County	Township	Range	Section	Quarter Sections	County Docket	Book	Page
27	DMNE-0237	SDMMC-214938	1/20/2006	Fall River	7 South	1 East	4	E%SW%	19753 CN	165-Misc	.378
28	DMNE-0238	SDMMC-214939	1/20/2006	Fall River	7 South	1 East	4	NW¼ & SW¼	19754 CN	165-Misc	379
29	John-0001	SDMMC-214834	12/16/2005	Custer	6 South	1 East	20	W1⁄2	36333	31	35 9
30	John-0002	SDMMC-214835	12/16/2005	Custer	6 South	1 East	20	w%	36335	31	360
31	John-0003	SDMMC-214836	12/16/2005	Custer	6 South	1 East	20	W½	36336	31	361
32	John-0004	SDMMC-214837	12/16/2005	Custer	6 South	1 East	20	W1⁄2	36337	31	362
33	John-0005	SDMMC-214838	12/16/2005	Custer	6 South	1 East	20	W½	36338	31	363
34	John-0006	SDMMC-214839	12/16/2005	Custer	6 South	1 East	19	SE¼	36339	31	364
34a	John-0006	SDMMC-214839	12/16/2005	Custer	6 South	1 East	20	SW%	36339	31	364
34b	John-0006	SDMMC-214839	12/16/2005	Custer	6 South	1 East	29	NW¾	36339	31	364
34c	John-0006	SDMMC-214839	12/16/2005	Custer	6 South	1 East	30	NE¾	36339	31	364
35	John-0007	SDMMC-214840	12/16/2005	Custer	6 South	1 East	20	NE% & NW%	36340	31	365
36	John-0008	SDMMC-214841	12/16/2005	Custer	6 South	1 East	20	NW¾	36341	31	366
37	John-0009	SDMMC-214842	12/15/2005	Custer	6 South	1 East	20	NE% & NW%	36342	31	367
38	John-0010	SDMMC-214843	12/15/2005	Custer	6 South	1 East	20	NE% & NW%	36343	31	368
39	John-0011	SDMMC-214844	12/15/2005	Custer	6 South	1 East	20	NE%, SE%, SW% &	36344	31	369
								NW%			
40	John-0012	SDMMC-214845	12/15/2005	Custer	6 South	1 East	20	SE% & SW%	36345	31	370
41	John-0013	SDMMC-214846	12/15/2005	Custer	6 South	1 East	20	SE% & SW%	36346	31	371
42	John-0014	SDMMC-214847	12/16/2005	Custer	6 South	1 East	20	SE% & SW%	36347	31	372
43	John-0015	SDMMC-214848	12/16/2005	Custer	6 South	1 East	20	SE% & SW%	36348	31	373
43b	John-0015	SDMMC-214848	12/16/2005	Custer	6 South	1 East	29	NE¼ & NW¾	36348	31	373
44	John-0016	SDMMC-214849	12/15/2005	Custer	6 South	1 East	20	NE%	36349 _.	31	374
45	John-0017	SDMMC-214850	12/15/2005	Custer	6 South	1 East	20	NE%	36350	31	375
46	John-0018	SDMMC-214851	12/15/2005	Custer	6 South	1 East	20	E%	36351	31	376
47	John-0019	SDMMC-214852	12/15/2005	Custer	6 South	1 East	20	NE%	36352	31	377
48	John-0020	SDMMC-214853	12/15/2005	Custer	6 South	1 East	20	SE% & NE%	36353	31	378
49	John-0021	SDMMC-214854	12/15/2005	Custer	6 South	1 East	20	SE¼	36354	31	379
50	John-0022	SDMMC-214855	12/15/2005	Custer	6 South	1 East	20	SE%	36355	31	380
51	John-0023	SDMMC-214856	12/16/2005	Custer	6 South	1 East	20	SE%	36356	31	381
52	John-0024	SDMMC-214857	12/16/2005	Custer	6 South	1 East	20	SE%	36357	31	382
52a	John-0024	SDMMC-214857	12/16/2005	Custer	6 South	1 East	29	NE¾	36357	31	382
53	John-0025	SDMMC-214858	12/10/2005	Custer	6 South	1 East	21	NW%	36358	31	383
53a	John-0025	SDMMC-214858	12/10/2005	Custer	6 South	1 East	20	NE¾	36358	31	383

Count	NEI No	BLM Serial No	Claim Date	County	Township	Range	Section	Quarter Sections	County Docket	Book	Page
54	John-0026	SDMMC-214859	12/10/2005	Custer	6 South	1 East	20	NE¾	36359	31	. 384
54a	John-0026	SDMMC-214859	12/10/2005	Custer	6 South	1 East	21	NW¾	36359	31	384
55	John-0027	SDMMC-214860	12/10/2005	Custer	6 South	1 East	20	NE%	36360	31	385
55a	John-0027	SDMMC-214860	12/10/2005	Custer	6 South	1 East	21	NW¾	36360	31	⁻ 385
56	John-0028	SDMMC-214861	12/10/2005	Custer	6 South	1 East	20	NE%	36361	31	386
5 6a	John-0028	SDMMC-214861	12/10/2005	Custer	6 South	1 East	21	NW%	36361	31	386
57	John-0029	SDMMC-214862	12/10/2005	Custer	6 South	1 East	21	NWX	36362	31	387
58	John-0030	SDMMC-214863	12/10/2005	Custer	6 South	1 East	21	NW%	36363	31	388
59	John-0031	SDMMC-214864	12/10/2005	Custer	6 South	1 East	21	NW%	36364	31	389
60	John-0032	SDMMC-214865	12/10/2005	Custer	6 South	1 East	21	NW%	36365	31	390
61	John-0033	SDMMC-214866	12/10/2005	Custer	6 South	1 East	21	NE% & NW%	36366	31	391
62	John-0034	SDMMC-214867	12/10/2005	Custer	6 South	1 East	21	NE14 & NW14	36367	31	392
63	John-0035	SDMMC-214868	12/10/2005	Custer	6 South	1 East	21	NE%, SE%, SW% & NW%	36368	31	393
64	John-0036	SDMMC-214869	12/10/2005	Custer	6 South	1 East	21	SE% & SW%	36369	31	394
65	John-0037	SDMMC-214870	12/10/2005	Custer	6 South	1 East	21	SE% & SW%	36370	31	395
66	John-0038	SDMMC-214871	12/10/2005	Custer	6 South	1 East	21	SE% & SW%	36371	31	396
67	John-0039	SDMMC-214872	12/10/2005	Custer	6 South	1 East	21	SE% & SW%	36372	31	397
67a	John-0039	SDMMC-214872	12/10/2005	Custer	6 South	1 East	28	NE% & NW%	36372	31	397
68	John-0041	SDMMC-214874	12/14/2005	Custer	6 South	1 East	17	SE% & SW%	36374	31	399
69	John-0042	SDMMC-214875	12/11/2005	Custer	6 South	1 East	17	SW%	36375	31	400
70	John-0043	SDMMC-214876	12/11/2005	Custer	6 South	1 East	17	SE%	36376	31	401
71	John-0044	SDMMC-214877	12/11/2005	Custer	6 South	1 East	17	SE%	36377	31	402
72	John-0045	SDMMC-214878	12/11/2005	Custer	6 South	1 East	17	SE¼	36378	31	403
73	NE-0042	SDMMC-213737	10/15/2005	Custer	6 South	1 East	20	SE¾	35629	· 31	242
73a	NE-0042	SDMMC-213737	10/15/2005	Custer	6 South	1 East	21	SW%	35629	31	242
74	NE-0043	SDMMC-213738	10/15/2005	Custer	6 South	1 East	21	SW%	35630	31	243
75	NE-0044	SDMMC-213739	10/15/2005	Custer	6 South	1 East	21	SW¼	35631	31	244
76	NE-0045	SDMMC-213740	10/15/2005	Custer	6 South	1 East	21	SW¼	35632	31	245
77	NE-0046	SDMMC-213741	10/15/2005	Custer	ნ South	1 East	21	SW%	35633	31	246
78	NE-0051	SDMMC-213742	10/15/2005	Custer	6 South	1 East	21	SE% & SW%	35634	31	247
79	NE-0052	SDMMC-213743	10/15/2005	Custer	6 South	1 East	20	SE%	35635	31	248
79a	NE-0052	SDMMC-213743	10/15/2005	Custer	6 South	1 East	21	SW¼	35635	31	248
80	NE-0053	SDMMC-213744	10/15/2005	Custer	6 South	1 East	20	SE¼	35636	31	249

Count	NEI No	BLM Serial No	Claim Date	County	Township	Range	Section	Quarter Sections	County Docket	Book	Page
80a	NE-0053	SDMMC-213744	10/15/2005	Custer	6 South	1 East	21	SW%	35636	31	. 249
81	NE-0054	SDMMC-213745	10/15/2005	Custer	6 South	1 East	20	SE¼	35637	31	250
81a	NE-0054	SDMMC-213745	10/15/2005	Custer	6 South	1 East	21	SW%	35637	31	250 .
82	NE-0055	SDMMC-213746	10/15/2005	Custer	6 South	1 East	20	SE¼	35638	31	251
82a	NE-0055	SDMMC-213746	10/15/2005	Custer	6 South	1 East	21	SW%	35638	31	251
83	NE-0056	SDMMC-213272	9/23/2005	Custer	6 South	1 East	21	N½	35298	31	216
84	NE-0057	SDMMC-213273	9/23/2005	Custer	6 South	1 East	21	N½	35299	31	217
85	NE-0065	SDMMC-213274	9/23/2005	Custer	6 South	1 East	21	NE¾	35300	31	218
86	NE-0066	SDMMC-213275	9/23/2005	Custer	6 South	1 East	21	NE¾	35301	31	219
87	NE-0069	SDMMC-213277	9/23/2005	Custer	6 South	1 East	21	NE¼	35303	31	221
. 88	NE-0070	SDMMC-213278	9/23/2005	Custer	6 South	1 East	21	NE%	35304	31	222
89	NE-0072	SDMMC-213280	9/23/2005	Custer	6 South	1 East	21	NE¾	35306	31	224
89a	NE-0072	SDMMC-213280	9/23/2005	Custer	6 South	1 East	22	NW¼	35306	31	224
90	NE-0073	SDMMC-213281	9/23/2005	Custer	6 South	1 East	21	NE%	35307	31	225
90a	NE-0073	SDMMC-213281	9/23/2005	Custer	6 South	1 East	22	NW%	35307	31	225
91	NE-0080	SDMMC-213288	9/23/2005	Custer	6 South	1 East	22	NE% & SE%	35314	31	232
92	NE-0081	SDMMC-213289	9/23/2005	Custer	6 South	1 East	22	NE% & SE%	35315	31	233
93	NE-0082	SDMMC-213290	9/23/2005	Custer	6 South	1 East	22	NE% & SE%	35316	31	234
94	NE-0083	SDMMC-213291	9/23/2005	Custer	6 South	1 East	23	SW¼ & NW¼	35317	31	235
94a	NE-0083	SDMMC-213291	9/23/2005	Custer	6 South	1 East	22	NE%, SE%	35317	31	235
95	NE-0084	SDMMC-213747	10/9/2005	Custer	6 South	1 East	17	NE% & NW%	35639	31	252
96	NE-0085	SDMMC-213748	10/9/2005	Custer	6 South	1 East	17	NE%	35640	31	253
97	NE-0086	SDMMC-213749	10/9/2005	Custer	6 South	1 East	17	N%NE%	35641	31	254
98	NE-0087	SDMMC-213750	10/9/2005	Custer	6 South	1 East	17	N%NE%	35642	31	255
99	NE-0088	SDMMC-213751	10/9/2005	Custer	6 South	1 East	17	N%NE%	35643	31	256
100	NE-0524	SDMMC-217414	4/9/2007	Fall River	7 South	1 East	8	SW¼	24402 CN	170-Misc	221
101	NE-0525	SDMMC-217415	4/9/2007	Fall River	7 South	1 East	8	SW%	24403 CN	170-Misc	thru 2 224 thru 2
102	NE-0526	SDMMC-217416	4/9/2007	Fall River	7 South	1 East	8	SW¼	24404 CN	170-Misc	
103	NE-0527	SDMMC-217417	4/9/2007	Fall River	7 South	1 East	8	SW%	24405 CN	170-Misc	
104	NE-0528	SDMMC-217418	4/9/2007	Fall River	7 South	1 East	8	SW%	24406 CN	170-Misc	233

												_
Count	NEI No	BLM Serial No	Claim Date	County	Township	Range	Section	Quarter Sections	County Docket	Book	Page	j
125	NE-0694	SDMMC-220604	6/23/2008	Custer	6 South	1 East	22	SE¼	46411	31	496	•

Exhibit A State Leases

Count	NEI No	State	Lease No	Lease Date	County	Township	Range	Section	Quarter Sections
1	SD-0001	SD	27SL061719	07/13/2005	Fall River	7 South	1 East	16	NE%SE%; NW%SE%; SE%SW%; NW%NW%; NE%; SW%SW%

Exhibit A Fee Leases

Count	200	a solution					. 1044
1	i	Donald J. Andersen & Lynda J. Andersen	02/22/2007	Township 7 South, Range 1 East Section 8: E½ & NW¼ Section 9: W½W½ & E½SW¼ Black Hills Meridian, Fall River County, South Dakota	720.00	100.00%	720.00
2	Dattilo-0001	Laura M. Southard Dattilo & Philip D. Dattilo	04/10/2007	Township 7 South, Range 1 East Section 9: E½NE¼ Black Hills Meridian, Fall River County, South Dakota	80.00	3.33%	2.6664
3	Goddard-0001	Susan Jean Goddard	04/05/2007	Township 7 South, Range 1 East Section 9: E½NE½ Black Hills Meridian, Fall River County, South Dakota	80.00	5.00%	4.00
4	Goddard-0002	Dale W. Goddard	04/05/2007	Township 7 South, Range 1 East Section 9: E½NE¾ Black Hills Meridian, Fall River County, South Dakota	80.00	5.00%	4.00
5	GoddardLT-0001	Goddard Living Trust	04/25/2007	Township 7 South, Range 1 East Section 9: E½NE½ Black Hills Meridian, Fall River County, South Dakota	80.00	30.00%	24.00

Const	JUDI No		A CONTRACTOR OF		1.10		
6	Hawthorne- 0001	Nancy Jo Hawthorne	08/12/2005	Township 6 South, Range 1 East Section 6: SE%SW% & S%SE% Section 7: E%E% Section 8: Lot 3-5, SW% & Lot 10 Section 17: NW%, S%NE% & N%SE% Section 18: NE%NE% & E%SE% Section 19: N%NE% Black Hills Meridian, Custer County, South	1,119.20	13.33%	149.23
7	Hawthorne- 0002	Laura Anne Hawthorne	08/12/2005	Dakota Township 6 South, Range 1 East Section 6: SE¼SW¼ & S½SE¼ Section 7: E½E½ Section 8: Lot 3-5, SW¼ & Lot 10 Section 17: NW¼, S½NE¼ & N½SE¼ Section 18: NE¾NE¼ & E½SE¼ Section 19: N½NE¼ Black Hills Meridian, Custer County, South Dakota	1,119.20	13.33%	149.23
8	Hawthorne- 0003	Anthony B. Hawthorne	08/12/2005	Township 6 South, Range 1 East Section 6: SE¼SW¼ & S½SE¼ Section 7: E½E½ Section 8: Lot 3-5, SW¼ & Lot 10 Section 17: NW¼, S½NE¼ & N½SE¼ Section 18: NE¼NE¼ & E½SE¼ Section 19: N½NE¾ Black Hills Meridian, Custer County, South Dakota	1,119.20	13.33%	149.23

				parameter than the same and the	**************************************		
9	Hawthorne- 0004	Juanita M. Schroeder	08/12/2005	Township 6 South, Range 1 East Section 6: SE%SW% & S%SE% Section 7: E%E% Section 8: Lot 3-5, SW% & Lot 10 Section 17: NW%, S%NE% & N%SE% Section 18: NE%NE% & E%SE% Section 19: N%NE%	1,119.20	13.33%	149.23
				Black Hills Meridian, Custer County, South Dakota	1	}	
10	Hawthorne- 0005	Ruth A. Snedeker	08/12/2005	Fownship 6 South, Range 1 East Section 6: SEXSWX & SXSEX Section 7: EXEX Section 8: Lot 3-5, SWX & Lot 10 Section 17: NWX, SXNEX & NXSEX Section 18: NEXNEX & EXSEX Section 19: NXNEX Black Hills Meridian, Custer County, South Dakota	1,119.20	33.33%	373.07
11	Hawthorne- 0006	Jesse L. Soske	08/12/2005	Township 6 South, Range 1 East Section 6: SE¼SW¼ & S½SE¼ Section 7: E½E½ Section 8: Lot 3-5, SW¼ & Lot 10 Section 17: NW¼, S¼NE¼ & N½SE¼ Section 18: NE¾NE¼ & E½SE¼ Section 19: N½NE¼ Black Hills Meridian, Custer County, South Dakota	1,119.20	13.33%	149.23

			and the second		* 5 1. 5	Section 1	
12	Jozwik-0001	Francis X. & Phyllis Jozwik	11/22/2005	Section 19: E½NW½, S½NE½, SE¾, E½SW¼ & Lots 3 & 4 Section 30: NE¾, E½W½ & Lots 1-4 Section 31: Lot 1 Black Hills Meridian, Custer County, South Dakota	979.09	25.00%	244.77
13	Jozwik-0002	Paul & Janet Jozwik	11/22/2005	Township 6 South, Range 1 East Section 19: E½NW¾, S½NE¾, SE¾, E½SW¾ & Lots 3 & 4 Section 30: NE¾, E½W½ & Lots 1-4 Section 31: Lot 1 Black Hills Meridian, Custer County, South Dakota	979.09	25.00%	244.77
14	Jozwik-0003	Robert N. & Alice H. Barnard	11/15/2005	Section 19: E½NW¾, S½NE¾, SE¾, E½SW¾ & Lots 3 & 4 Section 30: NE¾, E½W¼ & Lots 1-4 Section 31: Lot 1 Black Hills Meridian, Custer County, South Dakota	979.09	12.50%	122.39
15	Jozwik-0004	William N. & Joyce M. Barnard	11/08/2005	Section 19: E½NW¼, S½NE¼, SE¼, E½SW¼ & Lots 3 & 4 Section 30: NE¼, E½W½ & Lots 1-4 Section 31: Lot 1 Black Hills Meridian, Custer County, South	9 79 .0 9	12.50%	122.39

ar and the			1.00°	and the second s	www.		43
				Dakota			
16	Jozwik-0005	Paul Lowham	11/22/2005	Township 6 South, Range 1 East Section 19: E½NW¼, S½NE¾, SE¾, E½SW¼ & Lots 3 & 4 Section 30: NE¼, E½W½ & Lots 1-4 Section 31: Lot 1 Black Hills Meridian, Custer County, South Dakota	979.09	25.00%	244.77
17	Kundey-0001	Estate Of Lewis Carl Kundey	06/01/2006	Township 6 South, Range 1 East HES 532: Tract A & B Section 15: Lot 3-6 & SW% Section 22: Lot 1-4 & NW% Black Hills Meridian, Custer County, South Dakota	802.52	50.00%	401.26
18	Laesch-0001	Steven Laesch & Elizabeth Laesch	08/08/2005	Fownship 7 South, Range 1 East Section 10: N½NW¾ Black Hills Meridian, Fall River County, South Dakota	80.00	Believed to be 7.56%	6.05
19	Laesch-0002	Roger C. Laesch & Jeanette R. Laesch	07/25/2005	Township 7 South, Range 1 East Section 10: N½NW¾ Black Hills Meridian, Fall River County, South Dakota	80.00	3.33%	2.66

£:4	. A Table in Labor	nd a south	Tank and the same of the same	Literatives and the second second second	i de la la caracter de la caracter d	And the second	
20	Laesch-0003	Christopher Dewitt Viel & Kelly Ann Viel	07/25/2005	Township 7 South, Range 1 East Section 10: N½NW¾ Black Hills Meridian, Fall River County, South Dakota	80.00	Believed to be 2.52%	2.02
21	Laesch-0004	Rev. Norman Theodore Laesch & Joyce Laesch	07/25/2005 -	Township 7 South, Range 1 East Section 10: N½NW½ Black Hills Meridian, Fall River County, South Dakota	80.00	3.33%	2.66
22	Laesch-0005	Carol A. Laesch	07/26/2005	Township 7 South, Range 1 East Section 10: N½NW½ Black Hills Meridian, Fall River County, South Dakota	80. <u>0</u> 0	Believed to be 11.21%	8.96
23	Laesch-0006	Barbara Jacqueline S. Laesch Ellison	07/26/2005	Township 7 South, Range 1 East Section 10: N½NW½ Black Hills Meridian, Fall River County, South Dakota	80.00	Believed to be 7.56%	6.05
24	Laesch-0007	Frederick W. Laesch & Marilyn C. Laesch	07/25/2005	Township 7 South, Range 1 East Section 10: N¼NW¼ Black Hills Meridian, Fall River County, South Dakota	80.00	3.33%	2.66
25	Laesch-0008	Helen L. Keilberg & Carl Leroy Kellberg	07/25/2005	Township 7 South, Range 1 East Section 10: N½NW¾ Black Hills Meridian, Fall River County, South	80.00	5.00%	4.00

		No.	70.00	en e		out the state of the	
				Dakota			-
26	Laesch-0009	Rev. Richard W Mueller & Irene L. Mueller		Township 7 South, Range 1 East Section 10: N½NW¼ Black Hills Meridian, Fall River County, South Dakota	80.00	5.00%	4.00

27	Laesch-0010	William J. Laesch	07/25/2005	Township 7 South, Range 1 East	80.00	10.00%	8.00
				Section 10: N%NW%			'
				Black Hills Meridian, Fall River County, South Dakota			
28	Southard-0001	Mark L. Southard	04/05/2007	Township 7 South, Range 1 East	80.00	3.33%	2.6664
				Section 9: E½NE¾			
				Black Hills Meridian, Fall River County, South Dakota			
29	Southard-0002	Daniel R. Southard	04/24/2007	Township 7 South, Range 1 East	80.00	3.33%	2.6664
		,		Section 9: E%NE%			
				Black Hills Meridian, Fall River County, South Dakota			
30	Wilson-0001	Allen G. & Barbara B. Wilson	06/16/2005	Township 7 South, Range 1 East	80.00	50.00%	40.00
				Section: 10: N%NW%			
				Black Hills Meridian, Fall River County, South Dakota			

Exhibit A
Memorandums of Lease

De	Count	NEI No	Lessor	Effective Date	Where Recorded	Date Recorded Do	ocket Book	Page
December 2012	1	Andersen-0002	Donald J. Andersen & Lynda J. Andersen	07-Jan-08	Fall River County Registrar of Deeds	01-Feb-08 274	156 cn 173 M	240 to 241
	2	Dattilo-0001	Laura M. Southard Dattilo & Philip D. Dattilo	07-Jan-08	Fall River County Registrar of Deeds	01-Feb-08 274	157 cn 173 M	242 to 243
	3	Goddard-0001	Susan Jean Goddard	07-Jan-08	Fall River County Registrar of Deeds	01-Feb-08 274	158 cn 173 M	244 to 245
	4	Goddard-0002	Dale W. Goddard	07-Jan - 08	Fall River County Registrar of Deeds	01-Feb-08 274	159 cn 173 M	246 to 247
	5	GoddardLT-0001	Goddard Living Trust	07-Jan-08	Fall River County Registrar of Deeds	01-Feb-08 274	160 cn 173 M	248 to 249
	6	Hawthorne-0001	Nancy Jo Hawthorne	30-May-06	Custer County Registrar of Deeds	28-Aug-06 386	574 41 Mis	160
	7	Hawthorne-0002	Laura Anne Hawthorne	30-May-06	Custer County Registrar of Deeds	12-Jul-06 381	167 41 Mis	c 875
A-101	8	Hawthorne-0003	Anthony B. Hawthorne	30-May-06	Custer County Registrar of Deeds	12-Jul-06 381	170 41 Mis	878
	9	Hawthorne-0004	Juanita M. Schroeder	30-May-06	Custer County Registrar of Deeds	12-Jul-06 381	169 41 Mis	c 877
	10	Hawthorne-0005	Ruth A. Snedeker	30-May-06	Custer County Registrar of Deeds	12-Jul-06 381	166 41 Mis	c 874
	11	Hawthorne-0006	Jesse L. Soske	30-May-06	Custer County Registrar of Deeds	12-Jul-06 381	L68 41 Mis	c 876
	12	Jozwik-0001	Francis X. & Phyllis Jozwik	01-Aug-06	Custer County Registrar of Deeds	28-Aug-06 386	569 41 Mis	955
	13	Jozwik-0002	Paul & Janet Jozwik	01-Aug-06	Custer County Registrar of Deeds	28-Aug-06 386	570 41 Mis	956
	14	Jozwik-0003	Robert N. & Alice H. Barnard	01-Aug-06	Custer County Registrar of Deeds	28-Aug-06 386	571 41 Mis	c 957
	15	Jozwik-0004	William N. & Joyce M. Bamard	01-Aug-06	Custer County Registrar of Deeds	28-Aug-06 386	572 41 Mis	958
Attachment A	16	Jozwik-0005	Paul Lowham	01-Aug-06	Custer County Registrar of Deeds	28-Aug-06 386	573 41 Mis	959
	17	Kundey-0001	Estate Of Lewis Carl Kundey	01-Jun-06	Custer County Registrar of Deeds	12-Jul-06 331	L65 41 Mis	c 873
	18	Laesch-0001	Steven Laesch & Elizabeth Laesch	10-Jul-06	Fall River County Registrar of Deeds	10-Jul-06 212	279 cn 168 M	134 to 135
ent A	19	Laesch-0002	Roger C. Laesch & Jeanette R. Laesch	01-Jun-06	Fall River County Registrar of Deeds	10-Jul-06 212	281 cn 168 M	138 to 139

Exhibit A Memorandums of Lease

Dece	20	Laesch-0003	Christopher Dewitt Viel & Kelly Ann Viel	01-Aug-06	Fall River County Registrar of Deeds	21-Aug-06 21801 cn 168 M	205 to 206
December (21	Laesch-0004	Rev. Norman Theodore Laesch & Joyce Laesch	01-Jun-06	Fall River County Registrar of Deeds	10-Jul-06 21282 cn 168 M	140 to 142
2012	22	Laesch-0005	Carol A. Laesch	01-Jun-06	Fall River County Registrar of Deeds	10-Jul-06 21278 cn 168 M	132 to 133
	23	Laesch-0006	Barbara Jacqueline S. Laesch Ellison	30-May-06	Fall River County Registrar of Deeds	21-Aug-06 21802 cn 168 M	207 to 208
	24	Laesch-0007	Frederick W. Laesch & Marilyn C. Laesch	01-Jun-06	Fall River County Registrar of Deeds	10-Jul-06 21280 cn 168 M	136 to 137
	25	Laesch-0008	Helen L. Kellberg & Carl Leroy Kellberg	01-Jun-06	Fall River County Registrar of Deeds	10-Jul-06 21274 cn 168 M	125 to 126
	26	Laesch-0009	Rev. Richard W Meuller & Irene L. Meuller	01-Jun-06	Fall River County Registrar of Deeds	10-Jul-06 21275 cn 168 M	127 to 128
	27	Laesch-0010	William Laesch	01-Jun-06	Fall River County Registrar of Deeds	10-Jul-06 21277 cn 168 M	130 to 131
	28	Southard-0001	Mark L. Southard	07-Jan-08	Fall River County Registrar of Deeds	01-Feb-08 27462 cn 173 M	252 to 253
A-102	29	Southard-0002	Daniel R. Southard	07-Jan-08	Fall River County Registrar of Deeds	01-Feb-08 27463 cn 173 M	254 to 255
92	30	Wilson-0001	Allen G. & Barbara B. Wilson	30-May-06	Fall River County Registrar of Deeds	10-Jul-06 21276 cn 168 M	129

Exhibit A SUDAs

Count	NEI No	Grantor	Agreement Date	Quarter Sections	Interest	Surface Use (S) or Access (A)	Acreage
1	PetersonSon-0001	Peterson & Son, Inc.	7/9/2008	N/A	100.00%	А	N/A
	Sander-0001	Clayton Sander	11/04/2005	Township 6 South, Range 1 East Section 7: W½SW½ & E½SE½ Section 8: SE½SE½ Black Hills Meridian, Fall River County, South Dakota	100.00%	\$	200.00
3	Spencer-0001	Donald L. Spencer	10/08/2005	Township 6 South, Range 1 East Section 21: N½NE¾, SE¾NE¾ & NE¾SE¾ Section 22: N½S½ Black Hills Meridian, Fall River County, South Dakota	100.00%	S	320.00
4	Spencer-0002	Donald Spencer & Pat Spencer	04/07/2006	Township 7 South, Range 1 East Section 4: Lot 3 & SE¼NW¼ Black Hills Meridian, Fall River County, South Dakota	100.00%	S	79.34

EXHIBIT B

The Net Proceeds Payment

Neutron Energy reserves to itself and to its successors and assigns forever thirty percent (30%) of the Net Proceeds, as calculated and paid pursuant to this Exhibit B, from the sale of uranium and any other mineral or minerals recovered from the Property by leaching or solution mining or any other method ("Minerals"). Defined terms used in this Exhibit B have the same respective meanings as in the Mineral Deed and Assignment to which this Exhibit B is attached and of which this Exhibit B is a part (the "Deed"). "Net Proceeds" means all money and any other consideration received by Powertech from the sale of Minerals, less "Deemed Production Costs," as defined in this Exhibit B, and calculated as follows:

- 1) Powertech's Deemed Production Costs shall include without limitation the costs of mining, transporting, leaching, processing, managing and marketing Minerals (including without limitation the costs of processing uranium to yellow cake, transporting yellow cake from the processing facility to market, royalties, taxes, penalties for impurities, costs of assays and umpire services and deductions for metal losses), which Deemed Production Costs shall be \$40.50 per pound of uranium oxide sold until adjusted pursuant to paragraph 2) below. As soon as 6,265,000 pounds of uranium oxide have been produced from Powertech's main processing plant for the Edgemont Project, Deemed Production Costs shall be \$27.05 per pound of uranium oxide sold until adjusted pursuant to paragraph 2 below. This reduction in Deemed Production Costs reflects recovery of capital expenditures by Powertech.
- 2) Beginning with the first Net Proceeds payment ("NPP") due following the second anniversary of the first sale of Minerals, and on each such anniversary thereafter, Deemed Production Costs shall be adjusted upward or downward, as the case may be, by multiplying the applicable Deemed Production Costs per pound (\$40.50 or \$27.05) by a fraction, the numerator of which is the Implicit Price Deflator for Gross Domestic Product, as modified from time to time, and any replacement or substitute index (the "IPD"), published by the Bureau of Economic Analysis of the United States Department of Commerce or its successor agency most recently before the adjustment, and the denominator of which is the IPD for the last calendar quarter of 2008.
- 3) NPPs from the sale of Minerals shall be an amount equal to thirty percent (30%) of the product obtained by multiplying (X), which is the difference between (i) the amount of money and any other consideration received by Powertech from the sale of Minerals (deducting any amounts paid with respect to existing royalties of record and to applicable severance taxes) and sold during the calendar quarter for which such NPP is calculated, and (ii) the applicable Deemed Production Cost per pound (\$40.50 or \$27.05), multiplied by the number of pounds of uranium oxide produced from the

Property and sold during such calendar quarter, by (Y), which is the number of pounds of uranium oxide produced from the Property and sold during such calendar quarter.

Powertech shall (i) make NPPs to Neutron Energy by cashier's or certified check or wire transfer of immediately available funds to an account designated by Neutron Energy on or before the 45th day following the last day of each calendar quarter in which Minerals are sold and (ii) each time a NPP is made deliver to Neutron Energy a statement showing in detail how such NPP was calculated.

Powertech shall for a period of three years keep complete and accurate records of (i) all money and any other consideration received by it from the sale of uranium and any other Minerals, (ii) the number of pounds of uranium oxide produced from its main processing plant for the Edgemont Project, (iii) amounts paid with respect to existing royalties of record and severance taxes, and (iv) any other data required for the calculation of NPPs. Neutron Energy and its authorized representatives may from time to time and at reasonable times and upon reasonable prior written notice inspect and copy any such records.

If any interest conveyed to Powertech by the Deed is less than the entire and undivided 100% interest (exclusive of royalties), then the portion of any NPP attributable to such lesser interest shall be in the same proportion that such lesser interest bears to the entire and undivided 100% interest (exclusive of royalties).

Minerals, including but not limited to uranium bearing solutions, produced from the Property may be commingled with Minerals, including but not limited to uranium bearing solutions, from other properties without duty, obligation or liability to identify or segregate except to the extent necessary to calculate accurately NPPs. All determinations required to calculate NPPs shall be made by Powertech in accordance with reasonable weighing, sampling and assaying procedures generally accepted and used in the uranium mining industry.

For the purpose of determining NPPs, if Minerals are produced from the Property by leaching or solution methods and any well field pattern ("Pattern") crosses the boundary of the Property and includes other land, production of Minerals from such Pattern shall be allocated between the Property and such other land in the same proportion that calculated mineral reserves contained on the Property that are reasonably anticipated to be produced by the use of such Pattern are to all of the calculated mineral reserves that are reasonably anticipated to be produced by the use of such Pattern. All calculations of mineral reserves and anticipated production shall be made reasonably, in good faith, and using methods generally accepted and used in the uranium mining industry. It shall be conclusively presumed that Minerals produced from any Pattern are produced uniformly, both as to quantity and quality, within the boundaries of such Pattern. For the purposes of this paragraph, "Pattern" means the area within the grid of injection and production wells such that a single Pattern shall contain a production well and its immediately

surrounding injection wells but shall exclude any monitor wells outside the periphery of the Pattern.

Should Minerals be produced by underground or open pit rather than leaching or solution methods, NPPs for such Minerals shall be calculated by the same general method as is provided for above with respect to Minerals produced by leaching or solution methods, that is, by (i) deducting pre-determined and mutually agreed upon deemed production costs appropriate for the mining method used from the amount of all money and other consideration received by Powertech from the sale of Minerals produced by such method, and then making the calculation provided for in Paragraph 3 of this Exhibit B.

If Neutron Energy and Powertech (i) at any time disagree as to how any NPP should be calculated or as to any other matter(s) under or relating to the Deed and (ii) fail to resolve such disagreement within 45 business days by diligent and good faith negotiations, they shall attempt diligently and in good faith to resolve such disagreement by mediation administered by the American Arbitration Association ("AAA") under its Commercial Mediation Procedures. If Neutron Energy and Powertech fail to resolve such disagreement by such mediation within 60 business days after the selection of the mediator, such disagreement shall be resolved by binding arbitration administered by the AAA under its Commercial Arbitration Rules and judgment on the award of the arbitrator(s) may be entered in any court having jurisdiction thereof. The arbitrator(s) shall (i) determine, among other things, whether any issue submitted to arbitration is arbitratable and (ii) render his/her/their award within 30 business days after the appointment of the arbitrator or, if there is more than one arbitrator, within 30 business days after all of the arbitrators have been appointed.

EXHIBIT C

Rights to Elect Conveyance

If at any time within twenty (20) years from the date hereof Powertech --

- With respect to any part or parts of the Property, (a) decides (i) to abandon, (ii) not to renew, (iii) not to pay any fees, rentals or other amounts required to maintain the same in good standing and in full force and effect, or (iv) in any other way lets expire, lapse or terminate any right, title or interest, or (b) fails to take any action required to (i) prevent the abandonment, expiration, lapse or termination, or (ii) maintain in good standing and in full force or effect, then it shall, at least 90 days prior to the date such right, title or interest would end as a result of Powertech's decision or failure to act, give Neutron Energy written notice of its decision or failure to act and promptly thereafter provide Neutron Energy with any information and data in its possession or reasonably available to it relating to such right, title or interest, including but not limited to geological, engineering and economic information and data. Neutron Energy may at any time within 45 days after its receipt of all such information and data elect by written notice to Powertech to require Powertech to convey such part or parts of the Property to Neutron Energy, with all costs relating to such transfer to Neutron Energy to be paid by Neutron Energy, and Powertech shall do so within 10 business days after receiving such notice. If Neutron Energy does not so elect, Powertech shall permit such right, title or interest to end.
- Fails to hold, maintain and operate any part or parts of the Property as a diligent and prudent operator, Neutron Energy may give Powertech written notice of default(s). Such notice shall detail the alleged default(s) and identify the part or parts of the Property in which such alleged default(s) occurred. If after receiving such notice Powertech admits such default(s) in writing, it shall cure the default(s) within 60 business days of receiving such notice unless curing the default(s) diligently and in good faith would take longer than 60 business days, in which case Powertech shall within 60 business days start to cure the default(s) and thereafter proceed diligently and in good faith to cure the default(s). If Powertech admits its default(s) in writing but fails timely to cure the default(s), Neutron Energy may within 45 business days of the end of the time permitted hereby for cure elect by written notice to Powertech to require Powertech to convey the specified part or parts of the Property in which such default(s) occurred to Neutron Energy, with all costs relating to such transfer to Neutron Energy to be paid by Neutron Energy, and Powertech shall do so within 10 business days after receiving Neutron Energy's notice. If Powertech does not admit in writing such default(s) within 15 business days after receiving Neutron Energy's notice, Neutron Energy and Powertech shall follow the dispute resolution process set forth in the last paragraph of Exhibit B to the Deed. If the arbitrator(s) determine that Powertech has failed to hold and operate any part or parts of the Property as a

diligent and prudent operator, Neutron Energy may within 45 business days of the entry of the arbitration award elect by written notice to Powertech to require Powertech to convey the specific part or parts of the Property in which such default(s) occurred to Neutron Energy, and Powertech shall do so within 10 business days after receiving such notice.

AGREEMENT OF PURCHASE AND SALE

THIS AGREEMENT made as of the 20th day of February, 2006.

BETWEEN:

DENVER URANIUM COMPANY, LLC, a company duly organized and existing under the laws of the State of Colorado and having its place of business at 9910 East Costilla, Suite F & G, Centennial, Colorado 80112;

(hereinafter called the "Vendor")

OF THE FIRST PART

- and -

POWERTECH (USA) INC., a company duly incorporated under the laws of the State of South Dakota and having its registered office at C T Corporation System, 319 South Coteau Street, Pierre, South Dakota 57501;

(hereinafter called the "Purchaser")

OF THE SECOND PART

and -

POWERTECH INDUSTRIES INC., a company duly incorporated under the laws of the Province of British Columbia and having an office for business at Suite 203 - 409 Granville Street, Vancouver, BC V6C 1T2;

(hereinafter called "Pubco")

OF THE THIRD PART

and -

WALLACE M. MAYS, Engineering Consultant, of 9910 East Costilla, Suite F & G, Centennial, CO 80112;

(hereinafter called "Mays")

OF THE FOURTH PART

and -

RICHARD F. CLEMENT Jr., Geological Consultant, of 98 Ashley Lane, Corrales, NM 87048

(hereinafter called "Clement")

OF THE FIFTH PART

WITNESSETH that in consideration of the mutual covenants and agreements hereinafter contained and other good and valuable consideration (the receipt and sufficiency of which are hereby acknowledged), the parties hereto covenant and agree, each with the other, as follows:

ARTICLE 1 INTERPRETATION

1.1 Definitions

- "Accounts" means all of the trade accounts and other debts and accrued charges owed by the Vendor as at the Statement Date as reflected in the Financial Statements, together with those trade accounts and other debts and charges incurred in the ordinary course of the Business between the Statement Date and the Closing Date;
- "Accounts Receivable" means all of the trade accounts, notes, and other debts arising out of the operations of the Vendor as at the Closing Date, whether due or to become due as at or after the Closing Date;
- "Agreement" means this asset purchase agreement, including the preamble and the Schedules hereto, as it may from time to time be supplemented or amended and in effect;
- "Assets" means all of the material real property, personal property, choses in action. intangible or intellectual property. mineral interests, surface rights and all other assets of whatsoever nature owned or leased by the Vendor, or in which the Vendor has any right or interest or the right to acquire an interest, including the Leases and the Contracts and any and all licenses or permits necessary to hold, enjoy and make use thereof;
- "Assumed Liabilities" means all obligations of the Vendor arising up to and after the Time of Closing under the Contracts and the Leases and pursuant to its operations in the normal course all as more particularly described in Schedule "D" hereto and for greater certainty shall not include any amounts related to unpaid compensation or accrued vacation pay due to the Vendor's employees or officers, any amounts due and owing to the Members of the Vendor or any amount relating to income taxes due and payable by the Vendor;
- "Business" means the Vendor's business of searching out, acquiring, exploring and developing uranium resource interests;

Terms of sale withheld (pages 3 through 28 and 35 through 37).

9.10 Due Enquiry

Wherever any statement made herein is made "to the best of the knowledge of" or "to the knowledge of" a party hereto, such party shall have made all due enquiry in respect of the subject matter thereof.

9.11 Counterparts

This Agreement may be executed in any number of counterparts which may be delivered by facsimile transmission and each of which counterparts when so executed and delivered will be deemed to be an original and all of which will constitute one and the same document.

IN WITNESS WHEREOF the parties hereto have duly executed this Agreement as of the day and year first above written.

DENVER URANIUM-COMPANY, LLC.

By its authorized signatory)

Per Authorized Significary

POWERTECH INDUSTRIES INC.

By its authorized signatory:

Per: Authorized Signatory

WALL A CIE MANAGE

POWERTECH (USA), INC.

By its authorized signatory:

Authorized Signatory

RICHARD F. CLEMENT, JR.

SCHEDULE "A"

To the Asset Purchase Agreement made as of the 5th day of January, 2006 between Denver Uranium Company, LLC, as Vendor, Powertech (USA) Inc., as Purchaser, Powertech Industries Inc., Wallace Mays and Richard Clement

BUSINESS ASSETS

The Assets of the Company at October 31, 2005 consist of:

- 1. The Lease Agreements more particularly described in Schedule "B" hereto;
- 17 lode mining claims referred to as the Elbow # 1 to Elbow # 17 located and filed by Denver Uranium Company, LLC and situated in Section 25, T7S, R2E, BHM in Fall River County, in the State of South Dakota, U.S.A and comprising approximately 340 acres; and
- 2. The cash balances in the Company's Business Checking and Business Savings accounts at Wells Fargo Bank, N.A.. Denver, Colorado.

SCHEDULE "B"

To the Asset Purchase Agreement made as of the 5th day of January, 2006 between Denver Uranium Company, LLC, as Vendor, Powertech (USA) Inc., as Purchaser, Powertech Industries Inc., Wallace Mays and Richard Clement

LEASES

- 1. Lease entered into in 2005 between the Vendor, as Lessee, and Agnes Medsker, as Lessor, whereby the Lessor granted the Vendor a lease over the surface and/or minerals in certain lands described therein situated in Fall River County, South Dakota;
- 2. Lease entered into on October 19, 2005 between the Vendor, as Lessee, and Irene R. Anderson, as Lessor, whereby the Lessor granted the Vendor a lease over the surface and/or minerals in certain lands described therein situated in Fall River County, South Dakota;
- 3. Lease entered into on October 21, 2005 between the Vendor, as Lessee, and Clint E. Anderson, as Lessor, whereby the Lessor granted the Vendor a lease over the surface and/or minerals in certain lands described therein situated in Fall River County. South Dakota;
- 4. Those eleven (11) Leases entered into between the Vendor and the Lessors as all more particularly describes in Exhibit A to this Schedule "B".

EXHIBIT A TO SCHEDULE "B"

	Lessor	Lessee	Description	County	State	Dated	Effective	Recorded
1.	Lois J. Bakewell, Trustee of the Lois Bakewell Trust	Donver Uranium Co., LLC, a Colorado LLC	Township 6 South, Range 1 East, BHM 31: NE/4, E/2NW/4, Lots 2(36,99), 3(37.11), 4(37.33), E/2SW/4, SE/4 Custor County		South Dakota	9-7-05	8-7-05	
			Township 7 South, Range 1 East, BHM					
		•	6: Lots 3(39.51), 4(37.51)					
			Fall River County					
<u>. </u>	Everett Englebert, Jr. and Dawn Englebert,	Denver Uranium Co., LLC, a	Township 7 South, Range 1 East, BHM		South Dakota	9-13-05	9-13-05	
-	husband and wife	Colorado LLC	4: SE/4 (less 5.97 acres m/l for RR, Recorded Book 35, Page 346)				•	
			B: WIZNEIA, EIZNWIA					
			12: SE/4, S/2SW/4					
			Fall River County					
3,	Herman P. Hock, a widower	Denver Uranium Co., LLC, a	Township 7 South, Range 1 East, BHM		South Daketa	8-31-05	8-31-05	
	•	Colorado LLC	12: N/2, NW/ASW/A					
			Fall River County					
4.	Peterson & Son, Inc., c/o Wayne Peterson	Denver Uranium Co., LLC, n			South Dakate	9-14-05	9-14-05	
		Colorado LLC	8: S/2SW/4					
			9: Part of SE/4NE/4 (approx. 13 acres west of the Railroad), SE/4					
			10: NE/4, E/2SW/4, NW/4SW/4, SW/4SW/4 (less 3.97 acres in the					
			NE/4 comer of said SW/4SW/4), W/2SE/4, SE/4SE/4 11: SW/4SW/4, SE/4SW/4, SZSE/4					
	•		11: NONE4, SEIRSVIA, SIZSEA 14: NONE4, SWIANEH, NWIANWIA, EIZNWIA, SWIANWIA,					
			W2SWA, E2SWA, SEA					
			15; W/2SW/4, E/2SW/4, SE/4					
			10: S/2NW/4, N/2SW/4, S/2SE/4					
			17; NE/4, N/2NW/4					
			21: NE/4, E/2NW/4					
		•	22: N/2, N2/SE/4, SE/4SE/4					
		•	23: N2NE/4, NW/4, SW/4SW/4					
			Fall River County					

EXHIBIT A

	Lessor	Lessee	Description Co	eun ty	State	Dated	Effective	Recorded
S .	John A. Putnem	Denver Uranium Co., LLC, a Colorado LLC	Township 6 South, Range 1 East, BHM 28: SW/4 32: S/2 33: W/2 Custer County Township 7 South, Range 2 East, BHM 4: W/2W/2 Fall River County		South Dakota	8-15-05	8-15-05	
6.	Putnam & Putnam, Partnership	Denver Uranium Co., LLC, a Colorado LLC	Township 7 South, Rance 1 East, 8HM 5: Lota 1(39,19), 2(38.05), 3(38.91), 4(38.77), \$/2N/2, \$/2 Fall River County		South Dakots	8-15-05	8-15-05	
7.	Claylon J. Sonders	Donver Uranium Co., LLC, a Colorado LLC	Township 6 South, Range 1 East, BHM 27: W/2SW/4, E/2SW/4, W/2SE/4, E/2SE/4 28: SE/4SE/4 Custer County		South Dakota	8-8-05	8-8-05	-
2.	Donald Spencer and Pat Spencer, Irustiand and wife	Denver Uranium Co., LLC, a Colorado LLC	Township 6 South, Renge 1 East, BHM 33: SVZNE/4, SE/4 34: NE/4NE/4, N/2NW/4, NW/4NE/4, S/2N/2, S/2 35: Lots 1(38.63), 2(38.72), 3(38.83), 4(38.74), 5(38.86), 6(38.95), NE/4SW/4, E/2NW/4, NW/4NW/4, SW/4NW/4, NW/4SW/4 Custer County Township 7 South, Range 1 East, BHM 3: Lots 1(41.05), 2(40.75), 3(40.45), 4(40.15), S/2NE/4, SW/4NW/4, SE/4NW/4, W/2SW/4, E/2SW/4, N/2SE/4, SW/4SE/4 4: Lots 1(39.90), 2(40.75), 3(39.54, excepting 2.09 acres for highway purposes) 9: E/2NE/4 (less 13 acres m/4 in SE/4NE/4 high est of the Raikroad) 10: N/2NW/4, S/2NW/4 Fall River County	poses),	South Dakota	9-22-05	9-1-05	·
9.	Daniel Properties, LLC, Chris Daniel, Managing Member	Denver Uranium Co., LLC, a Colorado 1 LC	Township 7 South, Range 1 East, BHM 1: Lots 1(40.07), 2(40.19), 3(40.31), 4(40.43), S/2N/2, S/2 2: Lots 1(40.57), 2(40.75), 3(40.93), 4(41.11), S/2, S/2N/2 11: NE/A, N/2SE/A, NE/ANW/A, SE/ANW/4, NE/ASW/4 Fal River County		South Dakota	9-1-05	9-1-05	

EXHIBIT A

	Lessor	Lessee	Description	County	State	Dated	Effective	Recorded
lo.	Elaton Brothers Really Co., LLC, a Nebraska Limited Liability Company	Donver Uranium Co., LLC, a Colorado LLC	Township 6 South, Range 1 East, BHM 29: W/2SE/4, SW/4NE/4, N/2NW/4 30: SE/4 32: S/2NW/4, S/2NE/4, NW/4NE/4 Custer County		South Dakota	9-21-05	9-21-05	
11.	Chris Daniel and Arny Daniel, husband and wife	Denver Uranium Co., LLC, a Colorado LLC	<u>Township 6 South, Range 1 East, BHM</u> 35: Lots 7(38.07), 8(38.08), S/2SW/4 Custer County,		South Dakota	9-1-05	9-1-05	