

Prepared for:



Dominion Resources Services, Inc. 5000 Dominion Boulevard

Glen Allen, VA 23060

Prepared by



EA Engineering, Science, and Technology, Inc. 15 Loveton Circle Sparks, MD 21152

> 14391.01 28 March 2007

North Anna IFIM Study Plan

Prepared for:

Dominion Resources Services, Inc. 5000 Dominion Boulevard Glen Allen, VA 23060

Prepared by:

EA Engineering, Science, and Technology, Inc. 15 Loveton Circle Sparks, MD 21152

TABLE OF CONTENTS

				Page
LIST C	OF TA	BLES		111
1.	INTE	RODUCTION AND	PROJECT OVERVIEW	1
	1.1	Description of the	e North Anna Project	1
	1.2	Study Area		2
	1.3	•	view	
	1.4		IFIM Methodology	
2.	STU	DY PLAN COMPO	NENTS	6
	2.1	Introduction		6
	2.2		d River Reaches	·
	2.3		ects per Habitat Type/River Reach	
	2.4		reational Activities Selection	
	_,,	· ·		
			of North Anna and Pamunkey Rivers Biological	
			ies	
		2.4.2 Recommen	nded Species for IFIM Analysis	9
3.	FIEL	D DATA COLLEC	TION	11
•	3.1	Overview		11
	3.2		ing Methods	
	3.3		Suitability Codes and Indices	
	3.4		ntrols by Dominion	
4.	РНА	BSIM MODELING	G APPROACH	16
	4.1	Operating Scenario	os for Evaluation	. 16
	4.2	Hydraulic Modelin	ıg	18
	4.3	Habitat Modeling		19
	4.4		sults	
5.	RESI	ERVOIR STUDY		22
	5.1	Wetlands Assessm	ent	22
	5.2		mp Functionality Assessment	
6.	PRO	POSED SCHEDUL	E FOR IFIM ACTIVITIES	26
7.	LITE	RATURE CITED		27
A TT A	CID C	ENTE A. HADIELA	COUTABILITY CUBVES	

LIST OF FIGURES

<u>No.</u>	<u>Title</u>
1	General Site Area
2	North Anna River Gradient Photo and Graph
3	Flow Distribution Along the North Anna and Pamunke Rivers, 1979-2006
4	Schematic of Transect Sampling Methodology
5	Sample Instream Flow Data Sheet
6	Christopher Creek Wetland Community Study Area
7	Contrary Creek Wetland Community Study Area
8	Crafton Creek Wetland Community Study Area
9	Freshwater Creek Wetland Community Study Area
10	Gold Mine Creek Wetland Community Study Area

LIST OF TABLES

No.	<u>Title</u>
1	Frequency Distribution of Flows Along the North Anna and Pamunkey Rivers, 1979-2006
2	List of Fish Species Reported from the Pamunkey and North Anna Rivers
3	Coding System for Cover/Substrate Suitability Criteria
4	Cover/Substrate Suitability Criteria for IFIM Target Species
5.	Significant Months by Life Stage for Target Species of the North Anna Instream Flow Study
6	Approximate Number of Transects for Each of the Five Study Reaches
7	Braun-Blanquet Vegetative Cover Classes

1. INTRODUCTION AND PROJECT OVERVIEW

1.1 DESCRIPTION OF THE NORTH ANNA PROJECT

Dominion is evaluating the construction of two additional generating units within the property boundary of the existing North Anna Power Station, and has submitted an Early Site Permit (ESP) application to the Nuclear Regulatory Commission (NRC) for the proposed site. As presented in the ESP, a closed-cycle, dry and wet cooling tower system with make-up water supply from Lake Anna would be used for the new Unit 3, whereas closed-cycle cooling, using dry towers, would be used for Unit 4. Dry cooling towers use water-to-air finned-fan coolers to transfer heat through the finned tubes to the atmosphere. The wet cooling towers remove heat by spraying the water to a forced air or induced stream. Wet cooling towers are more efficient and require considerably less energy to operate than dry towers, but involve higher consumptive water loss. If constructed and operated as proposed, it has been noted that the new Unit 3 *could* reduce the amount of water released from the North Anna Dam in comparison to current operations. It has been suggested that the change in dam releases could have an impact on aquatic resources below the dam.

To address these concerns, Dominion has committed to perform an Instream Flow Incremental Methodology (IFIM) study, which is to be designed and monitored in cooperation and consultation with the resource agencies. As part of the Coastal Consistency Certification, Dominion has agreed to the inclusion of the following IFIM study requirement as an enforceable permit condition in the ESP should the NRC approve the Company's ESP application.

Dominion Nuclear North Anna, LLC (Dominion) shall conduct a comprehensive Instream Flow Incremental Methodology (IFIM) study, designed and monitored in cooperation and consultation with VDGIF and VDEQ, to address potential impacts of the proposed Units 3 and 4 upon the fishes and other aquatic resources of Lake Anna and downstream waters. Development of the Scope-Of-Work for the IFIM study shall begin in 2007, and the IFIM study shall be completed prior to issuance of a combined construction and operating license (COL) for this project. Dominion agrees to consult with VDGIF and VDEQ regarding analysis and interpretation of the results of that study, and to abide by surface water management, release, and instream flow conditions prescribed by VDGIF and VDEQ upon review of the completed IFIM study, and implemented through appropriate state or federal permits or licenses. The NRC herein agrees to include this proposed condition as an enforceable permit condition, should the agency approve the North Anna ESP application and ultimately issue a permit. (NRC transmission to E. Grecheck dated 14 November 2006).

1.2 STUDY AREA

The study area comprises approximately 70 miles of stream between the North Anna Dam and the head of tide in the Pamunkey River (Figure 1). This area is primarily rural in character. The first 34 miles below the North Anna Dam consist of the North Anna River. The remaining 36 miles consists of the Pamunkey River—formed by the confluence of the North and South Anna Rivers—down to the head of tide at the U.S. Route 360 bridge. This entire river reach is thought to be potentially affected by flow changes at the North Anna Dam.

The study area contains two major physiographic provinces: 1) the Piedmont, covering approximately the upper one-half of the North Anna River below the dam, and 2) the Coastal Plain, covering the entirety of the Pamunkey River above the tidal portion, and the lower approximate 10 miles of the North Anna River. Based on input from VDGIF and VDEQ during scoping meetings, these two physiographic regions, along with the Fall Zone separating them, will be considered three distinct study reaches within the overall study area. Additionally, because the flow regime approximately doubles below the confluence with the South Anna River, the Coastal Plain will be subdivided into two reaches representing the North Anna and Pamunkey Rivers. The stream gradient from the North Anna Dam to the Route 360 bridge is displayed in Figure 2.

Jenkins and Burkhead (1994) reviewed the general characteristics of these physiographic regions in Virginia. The approximate 15 miles of the North Anna River below the Dam lie within the Piedmont Lowlands subprovince. This area is characterized by low, rounded ridges and shallow ravines. Streams in the lower portion of this subprovince tend to be moderately slow with infrequent and short riffles. Substrates vary from sand, silt, clay, and detritus. Siltation is chronic. The average gradient in this portion of the North Anna River is 2.3 ft/mile (Figure 2).

Although sometimes called the Fall Line, the Fall Zone actually ranges between 4 and 11 miles long depending on which Virginia stream is considered. This is a geologic area, consisting of exposed metamorphic rock, which divides the Piedmont and Coastal Zone physiographic provinces. Stream gradients in the Fall Zone are usually substantially higher than in the adjacent Piedmont Province. Based on Figure 2, the gradient of the North Anna River Fall Zone ranges from approximately 11 to 18 ft/mile. Aquatic habitats vary, but riffles are more prevalent in the Fall Zone than in the adjacent provinces.

Downstream of the Fall Zone is the Coastal Plain, a region characterized by sluggish, slow moving, streams. Sand and mud substrates and woody debris are often present. Riffles and pools with gravel substrates may be present in the upper portion near the Fall Zone. The Pamunkey River from its formation at the confluence of the North and South Anna Rivers downstream to the U.S. Route 360 bridge lies entirely within the Coastal Plain physiographic province (Figure 1) as do the lower 10 miles of the North Anna River. The average gradient of this reach is 0.45 ft/mile.

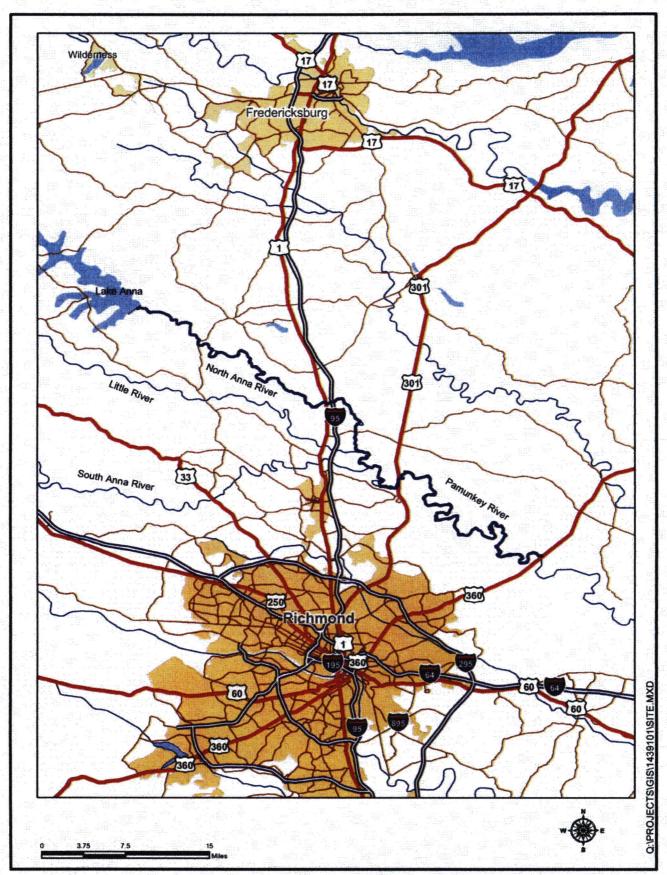


Figure 1. General Site Area.

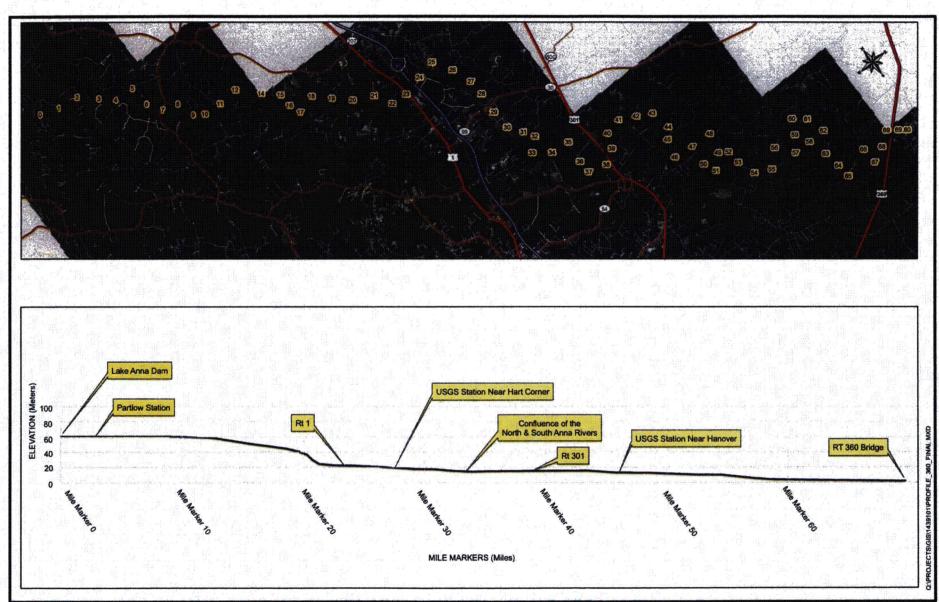


Figure 2. North Anna River Gradient Photo and Graph

1.3 HYDROLOGIC OVERVIEW

The North Anna River flows from Lake Anna and joins with the South Anna River to form the Pamunkey River, which then merges with the Mattaponi River to form the York River which flows into Chesapeake Bay. The tidal influence on the Pamunkey River extends upstream to about the Route 360 Bridge, which is located approximately 70 miles downstream of the North Anna Dam. Daily flows along the North Anna and Pamunkey Rivers and their major tributaries are well documented by four USGS gaging stations.

• North Anna River: USGS gage 01671020 near Hart Corner

• Little River: USGS gage 01671100 near Doswell

South Anna River: USGS gage 01672500 near Ashland

• Pamunkey River: USGS gage 01673000 near Hanover

The USGS station at Partlow, below the North Anna Dam, was discontinued in 1995. This station will be reactivated by the USGS during Spring 2007, to be available during this IFIM study. Drainage areas and distances downstream from the North Anna Dam of USGS gaging stations and major tributaries are provided in the following table.

Location	Distance Dstr. from Dam (mi)	Drainage Area at USGS Station (mi ²)
North Anna River		
Dam	0.0	343
Partlow	0.5	344
Hart Corner	29.1	463
Little River	31.0	107
South Anna River	34.6	394
Pamunkey River		
Hanover	46.4	1,081

An examination of the above table indicates that the drainage area of the North Anna River doubles with the addition of the Little River and South Anna River. The 343-mi² drainage area at the North Anna Dam contributes 74-percent of the drainage area downstream on the North Anna at Hart Corner, decreasing to 32-percent on the Pamunkey River at Hanover.

Historical flows are available through 2006 at the corresponding USGS stations, except for Partlow. The USGS gage at Partlow was discontinued in 1995, and a record of river flows based on dam release data is currently available through 2003. Frequency distributions of the USGS daily flow data are presented in Table 1 for the five USGS stations associated with the North Anna and Pamunkey Rivers. These flow distributions are presented for the 28-year 1979 to 2006 period (25 years at Partlow), representing the post construction period for the reservoir and Unit 1 and 2 operation. At Partlow, the existing reservoir operating rule is evident in the data. Currently a minimum release flow at the dam of 40 cfs is required when the reservoir elevation is at or above 248 ft msl. The required flow release decreases to 20 cfs when the reservoir elevation is less than

TABLE 1 FREQUENCY DISTRIBUTIOON OF FLOWS ALONG THE NORTH ANNA and PAMUNKEY RIVERS, 1979-2006

Less Than		• • • • • • • • • • • • • • • • • • • •	Flow (cfs)		
Percentile	N Anna at	N Anna at	Little River	S Anna at	Pamunkey at
(%)(a)	Partlow (b)	Hart Corner	nr Doswell	Ashland	Hanover
7.5/(-/					
1	20	37 .	0.6	15	55
5	40	46	2.0	27	80
10	40 ·	55	5.0	43	104
15	40	60	8.3	59	130
20	42	66	13	75	161
25	45	72 ·	17	92	200
30	47	78.	22	110	245
35	50	87	28	134	297
40	55	99	34	159	355
· 45	59	118	41	184	437
50	66 ·	162	49	214	. 526
55	92	217	58	244	617
60	167	251	67	278	706
65	178	279	77	311	808
70	197	324	90	355	937
75	254	400	103	409	1080
80	323	486	120	480	1300
85	407	630	145	594	1620
90	541	827	195	800	2310
95	1350	1580	328	1350	4150
		-			
Mean	287	398	95	381	1034
Max	10000	12704	3970	7680	20400
Obs	8866	10180	9827	8087	10186

a) The percentile corresponds to the occurrence of flows less than or equal to the tabulated flow

b) Partlow 1979 to 2003

248 ft msl. At Partlow, a 20 cfs flow is present at a frequency of less than 5-percent of the time (Table 1). Partlow flows less than or equal to 50 cfs, associated with the 40-cfs flow release at the dam, are present approximately 35-percent of the time. Flows in the North Anna River increase substantially moving downstream. As shown in Table 1, the annual median (50-percentile) flow on the North Anna River increases by a factor of 2.5 from 66 cfs at Partlow to 162 cfs at Hart Corner. The median flow further increases to 526 cfs on the Pamunkey River at Hanover. The median annual flow at Partlow is 41-percent of the median flow at Hart Corner and 12.5-percent of the median flow on the Pamunkey at Hanover. The 287 cfs annual mean flow at Partlow is 72-percent of the mean flow at Hart Corner and 28-percent of the 1,034-cfs mean flow on the Pamunkey River at Hanover.

Downstream flow increases along the North Anna and Pamunkey Rivers with increasing drainage area and tributary entrances. Figure 3 provides the 10-percentile, 30-percentile, and 50-percentile downstream flows interpolated between gaging stations for the 1979 to 2006 period. The doubling of the downstream flow with the addition of the Little River and the South Anna River is clearly evident.

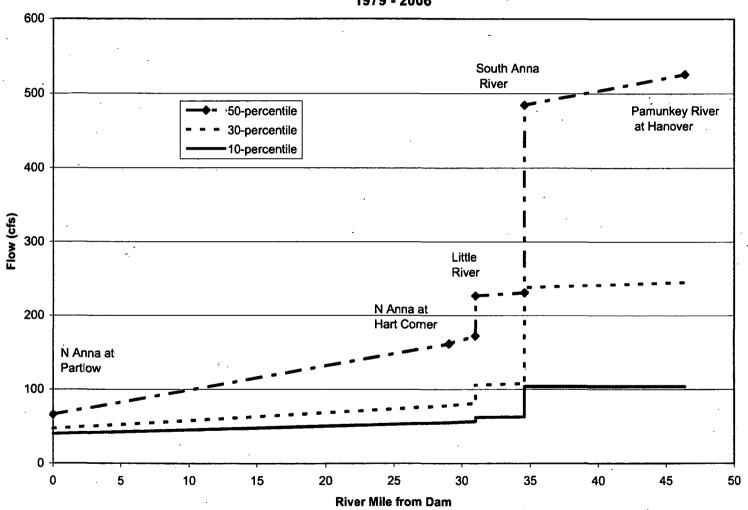
1.4 OVERVIEW OF THE IFIM METHODOLOGY

The IFIM was designed to support natural resource managers in making decisions regarding the consequences of different water management alternatives (Stalnaker et al. 1995; Bovee et al. 1998). Although many think of the IFIM as a "computer model," it is more properly described as a process consisting of sequential phases: 1) problem identification and diagnosis, 2) study planning, 3) study implementation (which often involves computer modeling), and 4) alternatives analysis/problem resolution. In the case of the North Anna study, the problem identification and diagnosis phases are largely complete. Based on discussions with Virginia's Department of Game and Inland Fisheries (VDGIF) and the Department of Environmental Quality (VDEQ), concerns have been raised regarding potential impacts to aquatic communities in the North Anna and Pamunkey rivers from flow alterations at the North Anna Dam resulting from operation of the proposed Unit 3 of the North Anna Power Station. The study planning phase is under way; this Study Plan provides a mechanism for final adjustment of the study approach by Dominion and/or agency personnel.

Following Study Plan approval, data collection will be initiated. Data collection is described below in more detail, but the general sequence of data collection activities will be:

- 1. Identification of mesohabitats (riffle, runs, pools) within each of three key regions—Piedmont, Fall Zone, and Coastal Plain—through the use of maps, video (from helicopter over flight), and site visits;
- 2. Selection of transects in each mesohabitat and physiographic region; that will require site visits and interaction with agency staff;

Figure 3 Flow Distribution Along the North Anna and Pamunkey Rivers, 1979 - 2006



- 3. Selection of IFIM focus species of fish and macroinvertebrates; compilation of habitat suitability criteria (HSC) for both organisms and recreation (canoeing);
- 4. Collection of field hydraulic and habitat data at selected transects at target flows of approximately 40, 140, and 250 cfs at North Anna Dam;
- 5. Implementation of the Physical Habitat Simulation System (PHABSIM) model which integrates instream microhabitat characteristics with microhabitat requirements of key species. The output is Weighted Usable Area (WUA) for each species and flow of interest.

The final phase of the IFIM process involves alternatives analysis/problem resolution. This phase is crucial to the IFIM process because, unlike most other instream flow methods, the IFIM process does not result in a single "best" flow value. Rather, the IFIM generates weighted usable area (WUA) estimates over a range of flows or for alternative flow time-series and these WUA estimates form the basis of negotiations among interested parties. The North Anna IFIM study will be reviewed by VDEQ, VDGIF, Virginia Department of Conservation and Recreation (VDCR), and Dominion with the objectives of (1) examining the incremental change in WUA resulting from altered releases that may occur with the operation of proposed Unit 3, and (2) confirming or establishing low flow limits at the North Anna Dam appropriate to the operation of proposed Unit 3.

2. STUDY PLAN COMPONENTS

2.1 INTRODUCTION

The IFIM process involves addressing key initial study components sequentially beginning in the problem identification phase and carrying through the project planning phase. These initial components include:

- selection of habitat types and river reaches,
- transect placement selection,
- evaluation of biological community and recreational potential of the study area, and
- selection of Habitat Suitability Criteria (HSC) for key species and recreation.

At least tentative decisions on some of these components have been arrived at among VDEQ, VDGIF, VDCR, and Dominion personnel. These components are expanded upon in the following chapter for final review by all parties. The subsequent study components of field data collection and PHABSIM modeling are addressed in Chapters 3 and 4.

2.2 HABITAT TYPES AND RIVER REACHES

The IFIM study area will extend downstream to the location where changes from baseline flow are expected to be *de minimus*, but, no farther downstream than where there is tidal influence. Low flow analysis for the period 1979-2006 indicates that the North Anna River (measured at Hart Corner) provides 53 percent of the flow in the Pamunkey River (Hanover) during the lower 10th percentile flow condition, and 79 percent of the flow during the7Q10 condition. Therefore, it is likely that changes to the baseline flow condition of the North Anna River could affect instream habitat downstream to the point where the Pamunkey River becomes tidally influenced. Based on the literature, Dominion believes the Pamunkey becomes tidally influenced at the Rt. 360 Bridge. The Rt. 360 Bridge is approximately 36 river miles (RM) downstream of the confluence of the North and South Anna rivers and approximately 70 RM downstream from the North Anna Dam.

An IFIM study should include representative habitat types within the defined "study area." The IFIM approach requires that a stream be divided into separate reaches for study where significant changes in channel morphology occur or where there is significant change in flow. For the North Anna River IFIM study, Dominion believes that there are four distinct reaches within the study area:

- Piedmont
- Fall zone
- Coastal Plain North Anna River
- Coastal Plain Pamunkey River

Significant changes in flow occur at locations where the Little River and the South Anna River enter the main channel. The locations of these features are summarized in the following table.

	River Mile (RM) below
Feature	North Anna Dam
North Anna Dam	0
Piedmont	0 – 15
Fall Zone	15 – 22
Little River	31
South Anna	35
Coastal Plain	22 – 70
Rt. 360 Bridge	70

The primary types of mesohabitats within each of these river reaches need to be identified to facilitate transect site selection. To accomplish the habitat mapping, a combination of existing institutional knowledge, aerial photographs, and site-specific data obtained through a "float" trip will be used. Agency participation in the float trip for the selection of transects and the determination of site access is requested. The float trip will be conducted at low or moderate flow (~40 cfs or 140 cfs, measured at the dam), and mesohabitats (e.g., riffles, runs, pools) will be defined based on:

- Gradient
- Water velocity and turbulence
- Streambed substrate
- Channel morphology

Based upon existing maps, video from the helicopter flyover, and the float-trip, the project team will produce maps of the defined study area that include the following features and will be used to help select specific transect locations for detailed study.

- Key riffle, run, pool areas
- Key habitat types (and their percentage contributions so that dominant habitats can be emphasized in the study)
- Off-channel features (wetlands, tributaries, withdrawals)
- Unique habitats

Final selection of transects will be dependent on visual inspection and agency approval. The placement of transects will be made based on several considerations:

- 1. Representativeness Transects will be located in areas representative of hydraulic/habitat conditions in each mesohabitat type. For the North Anna River, these include riffles, runs, and pools'
- 2. Access and Safety Transect sampling is not feasible in all areas of the North Anna River study area. Any area that is very difficult to access, and which is not

a critical area or is not representative of unique stream habitat will be avoided in the interest of safety.

2.3 NUMBER OF TRANSECTS PER HABITAT TYPE/RIVER REACH

After the river reaches and habitat types have been identified and mapped, transect locations for the actual collection of field hydraulic measurements will be determined. The goal is to locate transects in representative mesohabitat types. The number of transects should be weighted to either the degree of variability within mesohabitat type, or the abundance of a particular mesohabitat type (depending on the outcome of the previous task).

Preliminary recommendation of the number of transects in the four river reaches are provided in the following table. The number of transects will be refined after data from the helicopter fly-over and float trip are collected and analyzed. It is recognized that substrate differences in the Piedmont areas could affect the number of transects.

	Number of Transects									
River Reach	Riffle	Run	Pool	Total						
Piedmont – North Anna	5	4	1	10						
Fall Zone - North Anna	2	2	1	5						
Coastal Plain - North Anna		2	1	3						
Coastal Plain - Pamunkey		4*	1	5						
Total	7	12	4	23						

^{* 2} shallow runs and 2 deep runs

Institutional knowledge indicates that riffle and pool habitat is not significant in the Coastal Plain. However, the run habitat in the Coastal Plain will be characterized as deep run and shallow run to account for habitat variability.

This preliminary design yields a total of 23 transects. It is recognized that site access can be a very important issue within the study area and will have to be considered during transect site selection.

The selected transects will normally be represented with one-dimensional analysis. However, it is possible that a riffle transect, particularly in the Fall Zone, may be more appropriately represented as a 2-dimensional transect. If during the transect selection process, the agencies and Dominion jointly select a riffle transect that requires 2-D representation, then a 2-D habitat modeling component will be added for the selected transect.

2.4 SPECIES AND RECREATIONAL ACTIVITIES SELECTION

2.4.1 Overview of North Anna and Pamunkey Rivers Biological Communities

The study area contains a diverse assemblage of fish species owing to its Piedmont, Fall Zone, and Coastal Plain habitats. Jenkins and Burkhead (1994) provided records for 67 species of fish from either the North Anna River below the dam or the Pamunkey River, or both (Table 2). Species ranged from strictly freshwater, upper-watershed species such as mountain redbelly dace and rosyface shiner reported only in the North Anna River, to anadromous species such as American shad, hickory shad, and striped bass reported only in the Pamunkey River.

Dominion (2004) reported the results of fish sampling conducted in an approximately 20-mile reach of the North Anna River in 2002. A total of 1,474 fish among 27 species was recorded during three seasonal electrofishing surveys (Table 2). Dominant species included American eel, satinfin, rosefin, and comely shiners, margined madtom, and redbreast sunfish.

Dominion (2004) also reported the results of two benthic surveys in the North Anna River study reach, one in November 2001 and one in August 2003. The community was dominated by caddisflies, mayflies, riffle beetles, and midges. Unionid mussels were rare in these collections, but subsequent communications with VDGIF personnel identified records for several species in the study area whose status may be of concern to both federal and state resource agencies.

2.4.2 Recommended Species for IFIM Analysis

Bovee et al. (1998) pointed out that selection of target species for IFIM studies is an important part of the process, but also potentially difficult since ultimate habitat predictions may differ substantially among target species and life stages. A species/life stage preferring deep, slow water will be poorly served by flows that maximize habitat for a species/life stage that prefers shallow, fast water. Consequently, these authors recommend selection of a mix of species and life stages. This has been done for the North Anna IFIM study through various interactions between VDGIF and Dominion personnel, and final agreement was confirmed during a review meeting on 13 February 2007. The recommended target species, life stages, and sources of Habitat Suitability Criteria (HSC) for the North Anna River IFIM study are as follows:

Species/Guild	Life Stage	Potential HSC Sources
American shad	Juvenile	Stier and Crance (1985)
		[modified by Odom (2003)]
American shad	Spawning	Stier and Crance (1985)
Smallmouth bass	Juvenile	Groshen (1993)
Smallmouth bass	Adult	Groshen (1993)
Smallmouth bass	Spawning	Leonard & Orth (1986)
Redbreast sunfish	Spawning	EA (1994)

Species/Guild	Life Stage	Potential HSC Sources
Northern hogsucker	Adult	Aadland & Kuitunen (2006)
Northern hogsucker	Spawning	Aadland & Kuitunen (2006)
Shallow-Fast guild	All	Orth (2001)
Shallow-Slow guild	All	Orth (2001)
Deep-Fast guild	All	Orth (2001)
Deep-Slow guild	All	Orth (2001)
Benthic macroinvertebrates	NA	Gore et al. (2001)

Habitat Suitability Criteria for each species and life stage are presented in Attachment A to this Study Plan.

In addition to the fish and macroinvertebrate assessment, the effect of flow changes on recreation, i.e., canoeing, will be evaluated. Canoeing criteria, analogous to the HSC for biological species will be evaluated with the PHABSIM model. Criteria developed by EA (1991) for Novice and Mid-Level canoe experience are provided in Attachment A. In addition to the PHABSIM evaluation, a canoeing quality demonstration will be conducted at two flows. These flows will be approximately 40 cfs and 140 cfs at the North Anna Dam. The North Anna River reach for the canoeing demonstration will be selected in cooperation with the VDCR.

TABLE 2 LIST OF FISH SPECIES REPORTED FROM THE PAMUNKEY AND NORTH ANNA RIVERS

Jenkins and Burkhead Dominion (1994) Records (2004)Family Common Name Scientific name Pamunkey N. Anna N. Anna Petromyzontidae Lampreys Sea lamprey Petromyzon marinus X Х X Х American brook lamprey Lampetra appendix Least brook lamprey Lampetra aepyptera X X X Acipenseridae 4 Sturgeons Atlantic sturgeon Acipenser oxyrinchus X Lepisosteidae Gars Longnose gar Lepisosteus osseus Amiidae X X Bowfins · Bowfin Amia calva Anguilla rostrata X X 221 Anguillidae Freshwater eels American eel X Clupeidae Herrings Blueback herring Alosa aestivalis . X Alewife Alosa pseudoharengus Hickory shad X Alosa mediocris X American shad Alosa sapidissima X Gizzard shad Dorosoma cepedianum X X Threadfin shad Dorosoma petenense X Cyprinidae Carps and minnows Rosyside dace Clinostomus funduloides X X Satinfin shiner X X 195 Cyprinella analostana Cyprinus carpio X X Common carp Eastern silvery minnow Hybognathus regius X X X X Common shiner Luxilus cornutus X Rosefin shiner Lythrurus ardens 246 Nocomis micropogon X X 14 River chub Bluehead chub Nocomis leptocephalus X X 10 Х Golden shiner Notemigonus crysoleucas X Comely shiner Notropis amoenus X X 2 X X Swallowtail shiner 112 Notropis procne Spottail shiner Notropis hudsonius

TABLE 2 (Continued)

				Jenkins and (1994) I		Dominion (2004)	
	Family	Common Name	Scientific name	Pamunkey	N. Anna	N. Anna	
		Rosyface shiner	Notropis rubellus		X	1	
		Mountain redbelly dace	Phoximus oreas		X		
		Eastern blacknose dace	Rhinichthys atratulus	X			
		Fallfish	Semotilus corporalis	X	X	50 ·	
•		Creek chub	Semotilus atromaculatus	Х	X		
Catostomidae	Suckers	White sucker	Catostomus commersonii	<u> </u>	X		
		Creek chubsucker	Erimyzon oblongus	X	Х	11	
		Northern hog sucker	Hypentelium nigricans		Х	2	
	•	Shorthead redhorse	Moxostoma macrolepidotum	X	Х		
Ictaluridae	North American catfishes	Yellow bullhead	Ameiurus natalis	X	Х	7	
		Brown bullhead	Ameiurus nebulosus	Х	X		
		White catfish	Ictalurus catus	Х			
		Channel catfish	Ictalurus punctatus	Х	Х	1	
		Margined madtom	Noturus insignis	X	X	130	
		Tadpole madtom.	Noturus gyrinus	X		2	
Esocidae	Pikes	Chain pickerel	Esox niger	x	X	6	
		Redfin pickerel	Esox americana	Х	X		
Umbridae	Mudminnows	Eastern mudminnow	Umbra pygmaea		X		
Aphredoderidae	Pirate perches	Pirate perch	Aphredoderus sayanus	X	Х	1	
Fundulidae	Topminnows	Banded killifish	Fundulus diaphanus	x			
		Mummichog	Fudulus heteroclitus	Х			
Poeciliidae	Livebearers	Eastern mosquitofish	Gambusia holbrooki	X	Х	3	
						`	

TABLE 2 (Continued)

Jenkins and Burkhead Dominion (1994) Records (2004)Common Name Scientific name Pamunkey N. Anna N. Anna **Family** White perch Temperate basses Morone americana X Moronidae X Striped bass Morone saxatilis X X Sunfishes Mud sunfish Acantharchus pomotis Centrarchidae X X Rock bass Ambloplites rupestris X X Flier Centrarchus macropterus Bluespotted sunfish X X Enneacanthus gloriosus X $\overline{\mathbf{x}}$ Redbreast sunfish 360 Lepomis auritus X Х Pumpkinseed Lepomis gibbosus X Warmouth Lepomis gulosus X X 14 Bluegill Lepomis macrochirus Redear sunfish X Lepomis microlophus X X 9 Largemouth bass Micropterus salmoides $\overline{\mathbf{x}}$ Х Smallmouth bass Micropterus dolomieu X Spotted bass Micropterus punctulatus X X Black crappie Pomoxis nigromaculatus 28 X X Percidae Perches Tessellated darter Etheostoma olmstedi X X 13 Glassy darter Etheostoma vitreum Yellow perch X X Perca flavescens X Stripeback darter Percina notogramma Percina peltata X 13 Shield darter

Note: Common and scientific names of finfish follow Nelson et al. (2004).

Dominion (2002) data are electrofishing catch data from four locations in the Piedmont and Fall Zone portions of the North Anna River below the Dam.

3. FIELD DATA COLLECTION

3.1 OVERVIEW

After study reaches, mesohabitats, and transect locations have been fully delineated and agreed upon, as discussed in Section 2, collection of hydraulic and habitat data will be performed at each transect as described below.

3.2 HYDRAULIC SAMPLING METHODS

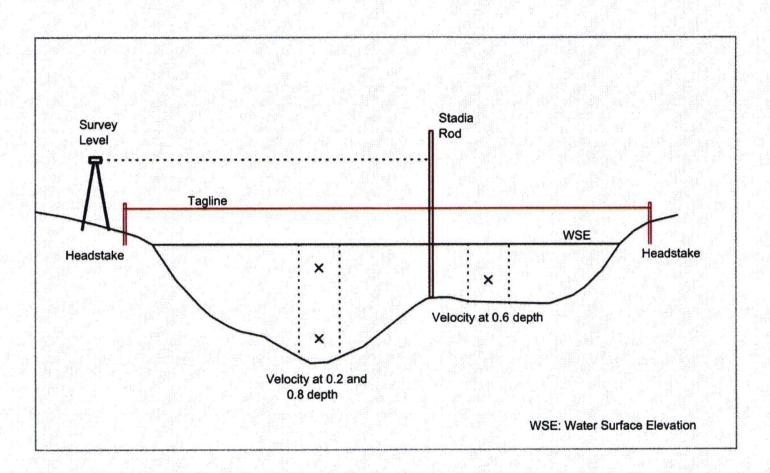
Field data collection is the step in the IFIM process where site-specific data are collected under a range of flow regimes to develop the hydraulic component of the PHABSIM model. These data will be used to calibrate the hydraulic portion of the PHABSIM model including flow and velocity as a function of water surface elevation (WSE).

Based on the cumulative frequency distribution of North Anna Dam flows under existing Unit 1 and 2 operations, the flow range of interest for the IFIM study is from approximately 20 cfs to 500 cfs at North Anna Dam. The existing minimum flow release at the North Anna Dam is 20 cfs. A 500 cfs flow at the dam is an upper 85-90 percentile flow (Table 1). The selected IFIM study transects will be characterized under three different flows. These flows will be approximately 40 cfs, 140 cfs, and 250 cfs measured at North Anna Dam. The 40 cfs and 140 cfs flows are representative of the capacity of the two hydroelectric units at North Anna Dam. A 140 cfs flow corresponds to an upper 55 to 60-percentile of historical flows at Partlow (Table 1). It is generally reported that PHABSIM can provide representative extrapolation of habitat/discharge relationships down to 0.4 times the lowest flow measured, and up to 2.5 times the highest flow measured. The expected simulated flow range for PHABSIM scenarios of 20 cfs to 500 cfs is within these limits.

Prior to the field data collection, a field sampling protocol manual will be developed. This manual will be used by the field staff to define data collection techniques and to record data in a format that easily translates to the electronic files required in the PHABSIM model. The general procedures that will be performed are identified in the following section and will be expanded in a field sampling manual. The sampling manual will ensure that data collected by different field crews meet the same quality standards.

All transects will be sampled using the same methodology. A schematic illustrating transect sampling methodology is provided in Figure 4. At each transect, two permanent headstakes will be established, one on each bank. These will be located above the high water elevation anticipated to be encountered during the study, but no lower than top of bank. The two headstakes will define a cross-sectional transect line perpendicular to the stream flow. The headstakes will not necessarily be used to secure the tagline for delimiting sampling locations along the transect. The tagline may be secured to a more permanent structure beyond, with the headstakes directly in line and marking the actual left/right bank transect end-points. A benchmark will be established at each transect and

Figure 4 Schematic of Transect Sampling Methodology



assigned an arbitrary 100-ft elevation. A headstake may serve as the benchmark if sufficiently secure. Sampling stations along each transect line will be established at appropriate intervals to ensure that at least 20 stations will be under water at low flow. Under normal conditions, the stations will be located along the transect using an equal distance increment. An unequal increment will be used if necessary to delineate sudden changes in depth or velocity.

It is anticipated that the majority of the transects will be wadable. However, if a non-wadable transect is selected for inclusion in the study, a second line will be secured slightly upstream of the tagline and used for positioning a small boat from which measurements can be collected.

Water column velocities will be measured using a Marsh McBirney electronic flow meter attached to a top setting wading rod. Use of an Acoustic Doppler Current Profiler (ADCP) unit was considered for measuring velocity and depth, but was not selected due to a concern with having multiple field techniques. ADCP units commonly have a minimum 1-ft operational depth, although minimum depth 0.5-ft units are now available. Due to the size of the North Anna River, ADCP measurements would most likely not be possible in the riffles or in near shore areas of runs and pools. Thus, deploying an ACDP may result in up to 50 percent of the transect data still being collected with traditional methods. The use of two different field methodologies thus raises a concern over input data consistency to PHABSIM.

Water surface elevations at each transect will be measured under three flow conditions (40 cfs, 140 cfs, and 250 cfs at North Anna Dam). However, the PHABSIM methodology does not require that depth and velocity data be measured at all three flows. Depth and velocity data will be measured at the lower two flows. For the third (higher) flow, depth and velocity data will not be collected at transects where it is judged to be unsafe to access the stream.

An example standardized instream flow data sheet is provided in Figure 5. Data collected at each transect includes transect-specific and station-specific information. Transect-specific data collected during the study includes:

- Date and time Date/time information documents when data were collected.
 Time of sampling can be very important, particularly when transect measurements are taken under conditions of gradually varying flow.
- Left and right bank headstake elevation The headstakes will serve as elevation
 control points. During each field visit surveying with an automatic level will be
 performed to verify the vertical datum used for water surface elevation. With the
 automatic level, a backsight will be made on the benchmark and foresights on the
 control points. These measurements will be used as a check to ensure that the
 transect benchmark has not changed in elevation.

EA ENGINEER SCHOOL, AND TECHNOLOGY	ING. D Y
Distance Bed (ft) Rod	ı —
	_

INSTREAM FLOW DATA SHEET (#4)

Transect

Reach

Project No.

	Station Depth and Velocity Data																
		Date		Date		Date	<u> </u>										
Distance	Bed	Vel.	Depth	Vel.	Depth	Vel.	Depth		Subs	trate		C	ove	,	0-	-	
<u>(ft)</u>	Rod	(fps)		(fps)	<u>(ft)</u>	(fps)	<u>(ft)</u>		ode	Sheet	ነ <mark>"</mark>	1	3 51	eet)] <u>c</u>	mments	_
											11	\dagger	H	十			-
		· · · · ·						╟╴	Н	\top	11	+	Н	\dagger			-
· · · · · ·			:				·		П	\top	11	\dagger	\Box	1			_
											11	\top	П				_
		15/11/11										T	П	Ī			_
											$ brack egin{smallmatrix} egi$						_
•													Ц				_
										Ŀ	1 [1	Ц	\perp			_
			. —]							\perp	1	┸	Ц	1			_
· ·				·							4	1	Ш				_
								_	\sqcup	-	┨┝	\bot	Н	\bot			
								-	\sqcup	_	┨├	╀	\sqcup	+	ļ		_
					<u></u>					+	┨├	+	\vdash	+		·	_
			· —			•			Н	\dashv	┨┝	+	H	+			-
		····						-	H	+	┨├	+	H	+			-
								لبا	Ш		JL	<u> </u>	L_I	L_	·		-

- Water surface elevation The water surface elevation near the left and right bank will be measured during each survey relative to the transect datum. A water surface elevation determination will also be made at the beginning and end of the data collection period to identify a gradually varying flow condition. This may include the deployment of a staff gage at the transect. Transect data will be judged acceptable if variation in flow is less than 10-percent.
- Stage of zero flow At transects influenced by a downstream hydraulic control, the location of the thalweg will be identified and a streambed elevation cross-section determined. The lowest elevation along the transect containing the thalweg is the stage at zero flow.

Station-specific data will be collected at a series of uniform intervals along the transect.

- Distance from headstake The lateral distance from the left bank headstake (looking downstream) will be measured to identify the position of each station measurement. The IFIM methodology requires that each transect data set use the same lateral distances.
- Stream bottom elevation The elevation of the streambed at each lateral position selected as a sampling station will be surveyed with an automatic level relative to the transect datum. The streambed elevation measurements will extend beyond the water surface to include the channel cross-section expected to be associated with the maximum flows simulated with PHABSIM. For the IFIM methodology, and assuming a stable cross-section, it is only necessary to perform these streambed elevation measurements a single time.
- Depth Depth will be measured at each station along the transect using a top-setting wading rod. These depths do not serve directly as model input. The modeled depths are based on the initial streambed profile and the water surface elevation determined relative to the transect datum. The depth data aids in the accurate placement of the top-setting wading rod to the same location during repeated visits to the site. This is particularly useful in streams with rough substrates where minor lateral position variation has noticeable differences in depth.
- Mean water column velocity The mean water column velocity will be measured at each station using a Marsh McBirney electronic flow meter attached to a top-setting wading rod. When depths are less than 2.5 ft, the mean water column velocity is located at 0.6 of the water depth. When depths exceed 2.5 ft, the mean water column velocity is the average of two readings measured at 0.2 and 0.8 of the water depth.
- Cover and substrate At each station location along the transect, a rectangular cell within the stream will be visualized that is as wide as the distance between stations and approximately 20-ft long (10-ft up and downstream). Within each

cell, streambed substrate and cover will be visually assessed and assigned to categories in accordance with the substrate criteria to be used within the PHABSIM model. Dominant substrate type, percent of cell area covered by dominate substrate, and sub dominant substrate type will be recorded. Cover and substrate are discussed further in Section 3.3.

Transect station comments – Station-specific comments regarding unique features
will be recorded. General comments such as immediate location of station (e.g.
back edge of bolder) or velocity patterns (e.g. under influence of velocity break)
help in understanding anomalies that sometimes arise when data are being
reviewed for model application.

To ensure consistent velocity/depth data sets, it is important that the field data be collected during steady conditions. Water surface elevations at the beginning and end of the sampling period will be recorded to identify potential changes in flow. These WSE measurements in conjunction with a post survey examination of USGS records will be used as an acceptance criterion. Transect data will be judged acceptable if variation in flow was less than 10-percent.

USGS flow data on field survey days will be used as a quality control check on measured flows and to document variable flow conditions. Real-time 15-minute USGS data are available at up to five gaging stations on the North Anna and Pamunkey Rivers and major tributaries. Interpolation between USGS gaging stations using drainage area scaling will allow the estimation of a stream flow at each transect during its data collection period.

3.3 COVER/SUBSTRATE SUITABILITY CODES AND INDICES

Cover and substrate are two of the four parameters that are integrated in PHABSIM to predict an instream location's suitability for a given species and life stage. Dominion proposes an 18-point coding system that has been used successfully in several prior instream flow studies. The coding system is based on a system used by the North Carolina Wildlife Resources Commission (NCWRC) and is designed to account for cover-substrate combinations that may be encountered in a natural stream (Table 3).

With the NCWRC system as a template, Dominion has compiled suitability criteria for the IFIM target species, based on several published sources. These criteria are listed in Table 4 for each target species and life stage, and will be incorporated into the PHABSIM model as described below.

During field data collection, cover/substrate codes will be assigned to each transect station in conjunction with collection of hydraulic data. At a given transect station, the predominant cover and substrate will be characterized and recorded. The lateral area to be examined will be that area that is one-half the distance to the transect stations to either side of the one in question. An area 10 ft upstream and 10 ft downstream of the station will be included in the cover/substrate coding for that station. Note that cover and substrate data need only be collected during one (the lowest) of the target flows.

TABLE 3 CODING SYSTEM FOR COVER/SUBSTRATE SUITABILITY CRITERIA

Code	Cover	Substrate
1	No Cover	silt or terrestrial vegetation
2	No Cover	sand (<0.1")
3	No Cover	gravel (0.1-3.0")
4	No Cover	cobble (3.0-12.0")
5	No Cover	small boulder (12-36")
6	No Cover	boulder, angled bedrock, or WD
7	No Cover	mud or flat bedrock
8	Overhead	vegetation and terrestrial vegetation
9	Overhead	vegetation and gravel
10	Overhead	vegetation and cobble
11	Overhead	vegetation and small boulder,
		boulder, angled bedrock, or WD
12	Instream	cobble
13	Instream	small boulder, boulder,
		angled bedrock, or WD
14	Proximal	cobble
15	Proximal	small boulder, boulder,
1 .	,	angled bedrock, or WD
16	Inst/Prox	gravel
17	Inst/Prox/Ovh	silt or sand
18	Aquatic Veg	macrophytes

TABLE 4 COVER/SUBSTRATE SUITABILITY CRITERIA FOR IFIM TARGET SPECIES

			America	n Shad	Sma	Redbreast Sunfish		
Code	Cover	Substrate	Juvenile Spawn		Juvenile Adult Spawn			Spawn
0000			(a)	(b)	(c)	(c)	(c)	(d)
1	No Cover	silt or terrestrial vegetation	0.10	0.10	0.20	0.10	0.00	0.10
2	No Cover	sand (<0.1")	0.30	0.50	0.20	0.10	0.00	0.70
3	No Cover	gravel (0.1-3.0")	0.75	1.00	0.40	0.15	0.80	0.80
4	No Cover	cobble (3.0-12.0")	1.00	1.00	0.70	1.00	1.00	0.70
5	No Cover	small boulder (12-36")	0.30	1.00	1.00	1.00	0.20	0.20
6	No Cover	boulder, angled bedrock, or WD	1.00	1.00	0.80	1.00	0.20	0.00
7	No Cover	mud or flat bedrock	0.20	0.50	0.60	0.50	0.00	0.00
8	Overhead	vegetation and terrestrial vegetation	0.50	0.55	0.35	0.30	0.50	0.20
9	Overhead	vegetation and gravel	0.75	1.00	0.45	0.33	0.90	0.60
10	Overhead	vegetation and cobble	1.00	1.00	0.60	1.00	1.00	0.40
11	Overhead	vegetation and small boulder,	1.00	1.00	0.90	1.00	0.60	1.00
		boulder, angled bedrock, or WD			<u> </u>		٠	·
12	Instream	cobble	1.00	1.00	0.85	1.00	1.00	1.00
13	Instream	small boulder, boulder,	1.00	1.00	0.95	1.00	0.60	0.70
		angled bedrock, or WD						
14	Proximal	cobble	1.00	1.00	0.85	1.00	1.00	0.90
15	Proximal	small boulder, boulder,	1.00	1.00	0.95	1.00	0.60	0.60
		angled bedrock, or WD				·	<u> </u>	
16	Inst/Prox	gravel	0.75	1.00	0.70	0.58	0.90	0.90
17	Inst/Prox/Ovh	silt or sand	0.10	0.75	0.60	0.55	0.50	0.85
18	Aquatic Veg	macrophytes	0.50	0.10	0.50	1.00	0.00	0.00

Suitability Criteria sources:
(a) Gore (2006)
(b) Stier and Crance (1985), modified
(c) Leonard et al. (1986)
(d) RMC (1992)

TABLE 4 (Continued)

		Substrate	Northern Hogsucker /		Fish Habitat Guilds				Benthic	
	.· ·				Shallow		Deep		Macroinvertebrates	
Code	Cover		Adult	Spawn	Slow	Fast	Slow	Fast	Pool	Riffle
			(c)	(c)						
1	No Cover	silt or terrestrial vegetation	0.10	0.00	1.00		0.10	0.10	0.25	0.10
2	No Cover	sand (<0.1")	0.40	0.00	1.00	,		0.30	0.95	0.20
3	No Cover	gravel (0.1-3.0")	0.90	1.00	0.50	0.75	0.50	0.75	1.00	0.50
4	No Cover	cobble (3.0-12.0")	1.00	0.50	0.45	1.00	0.80	1.00	1.00	1.00
5	No Cover	small boulder (12-36")	1.00	0.00	0.10			0.30	0.10	0.90
6	No Cover	boulder, angled bedrock, or WD	1.00	0.00	0.40			1.00	0.15	0.70
7	No Cover	mud or flat bedrock	1.00	0.00	0.40		•	0.20	0.40	0.10
8	Overhead	vegetation and terrestrial vegetation	0.55	0.50	0.50	0.50	1.00	0.50	0.25	0.50
9	Overhead	vegetation and gravel	0.95	1.00	1.00	0.75	0.75	0.75	1.00	0.75
- 10	Overhead	vegetation and cobble	1.00	0.75	0.30	1.00	0.90	1.00	1.00	1.00
11	Overhead	vegetation and small boulder, boulder, angled bedrock, or WD	1.00	0:50	0.10		0.50	1.00	0.50	0.50
12	Instream	cobble	1.00	0.75	0.30	1.00	0.95	. 1.00	1.00	1.00
13	Instream	small boulder, boulder, angled bedrock, or WD	1.00	0.50	0.25	-	0.47	1.00 1.00	0.50	0.50
14	Proximal	cobble	1.00	0.75	0.25	1.00	0.97	1.00	1.00	1.00
15	Proximal	small boulder, boulder, angled bedrock, or WD	1.00	0.50	0.25		0.47	1.00	0.50	0.50
16	Inst/Prox	gravel	0.95	1.00	1.00	0.75	0.70	0.75	1.00	0.80
17	Inst/Prox/Ovh	silt or sand	0.70	0.50	1.00		0.50	0.10	0.65	0.10
18	Aquatic Veg	macrophytes	1.00	0.00						

3.4 FLOW RELEASE CONTROLS BY DOMINION

Coordination between EA and Dominion will be necessary with regard to predicted rainfall and flow releases at the North Anna Dam. Not only will it be necessary to maintain steady releases during field data collection, but it will also be necessary to confirm that the effect of a given release has reached a given downstream reach or transect location. The study area comprises 70 stream miles, and there will be time lags between releases at the dam and arrival/stabilization at downstream locations. For example, assuming an average instream velocity of 0.5 feet per second (fps), it will take 4 days for a given dam release to reach the confluence with the South Anna River. Preliminary evaluations may suggest slower or faster mean velocities that will have to be taken into account in establishing the duration of releases necessary for a given reach.

During January 2007 when flows at the North Anna Dam were reduced to 40 cfs for the helicopter flyover, flows on the North Anna River at Hart Corner were initially above 300 cfs and it took approximately 2-days for the reduced flow to begin to stabilize downstream at Hanover.

4. PHABSIM MODELING APPROACH

The Physical Habitat Simulation system (PHABSIM) will be used for modeling habitat along the North Anna and Pamunkey Rivers. PHABSIM for Windows – Version 1.20 has been developed and supported by USGS-MESC at Fort Collins, Colorado. The habitat model integrates habitat suitability criteria (HSC) with the stream hydraulic characteristics to produce habitat indices for the target species, guilds or resource use. The development of the habitat suitability criteria for the target species, guilds, and uses was discussed in Section 2. The ultimate objective of an IFIM study is a comparison of usable habitat between a baseline condition and alternative hydraulic regimes. This comparison is made using a habitat index based on weighted usable area (WUA) determined for a range of stream flows.

4.1 OPERATING SCENARIOS FOR EVALUATION

PHABSIM will be applied to assess the impacts of consumptive use associated with the operation of the proposed North Anna Unit 3, compared to the existing Units 1 and 2 baseline. The proposed design of Unit 4 includes only dry cooling towers, such that when built, Unit 4 water usage would be negligible. Thus, the IFIM study will be based only on the proposed water usage for Unit 3. The Unit 3 design includes both wet and dry cooling towers. Operating Unit 3 with only wet cooling towers provides maximum energy conservation (EC). The dry cooling towers are designed to dissipate a minimum of one-third of the heat during summer conditions. Operating the dry cooling towers provides maximum water conservation (MWC). The decision to switch between EC and MWC operations would be based on the availability of water from Lake Anna for evaporation in the wet towers. This was modeled for the Early Site Permitting (ESP) application process using reservoir levels as an indicator of available water for determining when to switch between operating modes.

Based on input received during the ESP process¹, Dominion believes that the following alternative flow scenarios are appropriate for consideration during this study including the Unit 1 and 2 baseline condition.

- 1. Unit 1 and 2 existing baseline condition
- 2. Proposed Unit 3 normal operations (switching between EC and MWC)
- 3. Proposed Unit 3 operations using maximum water conservation (MWC)
- 4. Increased lake level scenario to provide flow augmentation (250.3 ft msl)

VDGIF has indicated that the maximum considered reservoir elevation increase to provide flow augmentation is 250.3 ft msl. The PHABSIM model will be executed using the HSC for the selected species, guilds, and uses at each transect and for a flow range appropriate for the transect location within the study area. The selection of transects in the Piedmont, Fall Zone, and Coastal Plain was discussed in Section 2. The simulated

¹ See the 7 July 2006 Coastal Consistency Determination letter from R. Fernald (VDGIF) to C. Ellis (VDEQ); and the 21 November 2006 Federal Consistency Certification Under the CZMA letter from R. Weeks (VDEQ) to P. Faggert (Dominion).

flow range is expected to be 20 cfs to 500 cfs at Partlow, just below the North Anna Dam. The flow range will increase at downstream transects as a result of increasing drainage area. Daily flows along the North Anna and Pamunkey Rivers and their major tributaries are well documented by USGS gaging stations.

- North Anna River: USGS gage 01671020 near Hart Corner, 463 mi²
- Little River: USGS gage 01671100 near Doswell, 107 mi²
- South Anna River: USGS gage 01672500 near Ashville, 394 mi²
- Pamunkey River: USGS gage 01673000 near Hanover, 1,081 mi²

The USGS station at Partlow, below the North Anna Dam, was discontinued in 1995. This station will be reactivated by the USGS during Spring 2007, to be available during the field study. A flow range associated with 20 cfs to 500 cfs at Partlow, below the North Anna Dam, will be estimated for all downstream transects based on historical USGS gaging data and drainage area scaling.

A North Anna Reservoir model has been developed by Bechtel that calculates weekly average releases at the North Anna Dam as a function of historical reservoir inflows, meteorological conditions and Unit operating conditions. The reservoir model will be executed for a 28-year period (1979 to 2006) for each alternative Unit 3 operating scenario. The reservoir model includes a temperature model of Lake Anna as input to the reservoir evaporation routine, and inclusion of meteorological data allows the determination of wet and dry cooling tower efficiency/water consumption.

The calculated 28-year weekly time-series of dam release flows will be used to develop a 28-year time-series of North Anna and Pamunkey River flows at each transect for each operating scenario. The existing baseline flow at each transect will be interpolated using drainage area scaling from the historical USGS data available for the study area. This will result in a flow time-series at each transect with increasing flows with downstream distance. The change in the weekly North Anna Dam release flow will be applied to the baseline flow time-series to create a 28-year flow time series for each operating scenario at each transect. The lag time for flow propagation through the study area is not important when using 7-day average flows because the averaging period is longer than the propagation time. For example, when the flow was reduced to 40 cfs at the dam for the January 2007 fly over, the flow response on the North Anna River at Hart Corner occurred within 0.5-1.2 days, and on the Pamunkey River near Hanover within 1.0-1.9 days.

Application of PHABSIM to the study area for the proposed Unit 3 operating scenarios involves several steps:

- Development of a hydraulic model within PHABSIM for each transect.
- PHABSIM is executed over a range of flows to develop a habitat (WUA)-discharge relationship for each transect and species (habitat modeling).
- The habitat-discharge relationships are applied to the flow time-series for each operating scenario to develop a habitat time-series for each transect and species.

- Appropriate weighting is performed between transects to obtain a habitat timeseries for each reach.
- The habitat results are summarized to illustrate the incremental effects between the alternative Unit 3 operating scenarios and the baseline condition.

These IFIM project steps are discussed in the following sections.

4.2 HYDRAULIC MODELING

PHABSIM will be used for the hydraulic modeling, which is performed in two steps:

Step 1. A water surface model is developed based on the cross-sectional areas and measured water surface elevations.

Step 2. A velocity model is developed to provide the lateral velocity distributions within each cross-section simulated in Step 1.

The development and calibration of the hydraulic model within PHABSIM will be based on the three field data sets obtained at each transect (Section 3).

PHABSIM has three options for water surface modeling:

- 1. STGQ water surface elevations based on a stage-discharge regression
- 2. MANSQ water surface elevations based on Manning's equation
- 3. WSP water surface elevations based on a step-backwater method

It is anticipated that the MANSQ model will be used for the North Anna River IFIM study because Manning's equation generally provides a more realistic extrapolation to simulation flows beyond the range of observed field data than the stage-discharge method (STGQ). The WSP method assumes that the transects are sequential along a river segment, and not independent transects as in the North Anna River IFIM study.

Calibration of the MANSQ model will be based on minimizing the error between predicted and observed water surface levels for the range of observed flows at each transect. MANSQ includes a power-law relationship that allows Manning's "n" to decrease slightly with increasing flow. An appropriate power-law coefficient is selected for each independent transect.

The second major step in hydraulic modeling with PHABSIM is simulating lateral velocity profiles at each transect. The VELSIM program within PHABSIM has several different empirical approaches to simulate velocity. When several velocity data sets are available, it is generally recommended to use the highest observed velocity data set to simulate all flows higher than the highest measured flow, and the lowest observed velocity data set to simulate flows lower than the lowest measured flow. The remaining flow range can be either modeled as a transition region (interpolated between velocity data stets) or the velocity data set can be changed based on break points in the channel

profile. VELSIM uses the observed velocity data set as a template from which to scale velocities at other flows. A velocity adjustment factor (VAF) is used to maintain mass-balance within the cross-section for varying flows. The validity of the velocity simulation is examined including removing velocity artifacts at stream margins, ensuring that varying VAF relationships are rational based on cross-section characteristics, and by comparing predicted velocities to alternative calibration data sets.

The resulting calibrated hydraulic model at transects within the study area will be executed for a range of flows corresponding to a 20 cfs to 500 cfs release at the North Anna Dam. The flow range will increase at downstream transects as a result of increasing drainage area. The appropriate flow range at each transect will be evident as a result of the 28-year existing conditions flow time-series developed in conjunction with the reservoir release modeling (Section 4.1). For each flow, the hydraulic model will be capable of predicting depth and velocity at individual cells along each transect for use in the habitat model.

2-D Modeling Option

A 2-D hydrologic model may be applied to specific riffle transects if specifically determined to be necessary based upon discussions between the agencies and Dominion. Hydraulic models that would be considered for this task include:

- River2D: developed by Steffler and Blackburn, University of Alberta
- FESWMS: Finite Element Surface Water Modeling System, developed by Federal Highway Administration

Both of these are 2-D finite-difference models that include sub-critical and super-critical flow capabilities. River2D can accurately model flows with surface slopes of up to 10-percent. FESWMS has the capability of embedding weir elements within the model grid that might be used to represent ledges.

4.3 HABITAT MODELING

Application of PHABSIM to the study area for habitat modeling involves several steps.

- PHABSIM is executed over a range of flows to develop a habitat-discharge relationship for each transect and species.
- The habitat-discharge relationships are applied to the flow time-series for each operating scenario to develop a habitat time-series for each transect and species.

PHABSIM will be executed for a range of flows corresponding to a 20 cfs to 500 cfs release at the North Anna Dam. The flow range will increase at downstream transects as a result of increasing drainage area. The appropriate flow range at each transect will be evident as a result of the 28-year existing conditions flow time-series developed in conjunction with the reservoir release modeling (Section 4.1). The weighted useable area (WUA) at each transect will use the multiplicative approach where the suitability index

for depth, velocity, and channel index are multiplied together. The multiplicative method produces a lower WUA than the geometric mean option. The execution of PHABSIM over a range of flows will result in approximately 299 habitat-discharge relationships (23 transects x 13 species/life stages). The resulting PHABSIM data base will form the basis for all subsequent analysis, although data for some transects and species/life stages may not be individually presented. Representative habitat-discharge relationships will be presented for key species and transects to illustrate the change in available habitat with flow regime.

The 28-year weekly flow time-series for each operating scenario will be processed in conjunction with the habitat-discharge relationships to develop a habitat (WUA) time-series for selected transects and species/life stages. For this processing, a WUA is determined for the selected transect and species/life stage from the habitat-discharge data base corresponding to each weekly time-series flow. The resulting WUA time-series is representative of the operating scenario flow time-series.

The WUA time-series at individual transects for each species can be combined within a mesohabitat (riffle, run, pool) and by reach to provide appropriate summary representations of the study area. Within each reach, the WUA for transects of the same mesohabitat will be combined with equal weighting unless observed transect characteristics provide differentiation within the mesohabitat. To perform a composite WUA representing a reach (Piedmont, Fall Zone, Coastal Plain) the WUA for each of the three mesohabitats will be combined using a weighting factor determined as part of the IFIM study. At this point in the IFIM processing there can be up to 52 WUA time-series (4 reaches x 13 species) for each alternative Unit 3 operating scenario. Additional processing to provide targeted summary statistics to illustrate project impacts and to form a basis of negotiations among interested parties is provided in the next section.

4.4 PRESENTATION OF RESULTS

For the IFIM study, results from the PHABSIM model will be used to compare the change in WUA between the "base case" Unit 1 and 2 scenario and the proposed scenarios that address Unit 3 operations. An initial review of the model results will be used to identify the species/life stages more sensitive to changes in river flow. This review will allow the IFIM analysis to focus on a smaller subset of species. Combining WUA transect results using weighting factors will be performed by reach (Piedmont, Fall Zone, Coastal Plain), but it is unlikely that the reaches will be combined into a single study area value. Incremental WUA differences between alternative scenarios are expected to be more significant on the North Anna, and particularly in the Piedmont, than downstream in the Coastal Plain. A single study area WUA value would mask changes taking place in individual reaches.

The incremental change in WUA between the baseline Unit 1 and 2 condition and proposed Unit 3 operation will be presented by reach (Piedmont, Fall Zone, Coastal Plain) for selected species/life stages. The PHABSIM modeling results including the 28-year WUA time-series for each reach and species can be summarized in multiple ways.

Habitat-Discharge Relationship

Tabular data for the habitat-discharge relationships for each transect/species will be provided. These data will assist in the selection of a subset of representative species/life stages.

Cumulative Frequency Distribution

Cumulative frequency distributions using the 28-year weekly WUA time series data provides an excellent overview of incremental differences between operation scenarios for a specified transect and species/life stage.

Monthly Analysis

The 28-year WUA time-series data can be summarized by month. Statistics including monthly mean and median values can be tabulated and presented as a percent change from the baseline Unit 1 and 2 values. Monthly analysis can also be performed to target individual species and biological critical periods. Months associated with life stages for the species included in the NAR are provided in Table 5.

A combination of analysis techniques including cumulative frequency distributions and statistical summaries for critical monthly/seasonal periods can be performed to address additional areas of concern as they are identified. This analysis may include:

- WUA analysis for selected flows
- WUA analysis between dry and normal years
- WUA analysis during biologically significant seasons

During the modeling phase of the IFIM study, multiple analyses will be performed on the PHABSIM model output in order to compare the change in WUA between the "base case". Unit 1 and 2 scenario and the proposed scenarios including Unit 3. These results will be summarized and presented using appropriate figures and tables in a manner deemed suitable to address potential impacts of the proposed Unit 3. During this process, Dominion will consult with VDGIF and VDEQ regarding analysis and interpretation of the results.

Table 5 Significant Months by Life Stage for Target Species of the North Anna Instream Flow Study

		Month											
Species	Life Stage	J	F	М	Α	М	J	J	A	S	0	N	D
American Shad	Juvenile Spawning			x	х	X X	×	x	х	х	x		
Smallmouth Bass	Juvenile Adult Spawning	X X	X X	X X	X X X	X X X	X X	X	X X	X X	X X	X X	××
Northern Hogsucker	Adult Spawning	х	x	X	X X	X X	X	×	х	×	×	×	×
Redbreast Sunfish	Spawning						×	. x					
Macroinvertebrates		×	×	X.	×	×	х	х	×	×	×	×	×
Guilds		х	х	х	х	х	Х	Х	x_	х	х	х	х

5. RESERVOIR STUDY

5.1 Wetlands Assessment

Various alterations to current lake level operating scenarios have been proposed by representatives of state agencies. Dominion has agreed to conduct a survey of portions of the reservoir to estimate potential impacts associated with raising the full-pool elevation of Lake Anna or increasing the frequency of lake levels below 250 ft msl.

Five coves within the Lake Anna Reservoir have been selected as possible study locations. Figures 6 through 10 depict the location of the selected coves and the study area boundaries within the coves. The selected coves are associated with the confluence of tributaries entering Lake Anna. These areas were selected for study because they are located at the interface between tributary streams and the current full-pool elevation of Lake Anna and support wetland areas. Wetlands in these and similar situations may be affected by proposed changes in lake level elevation in Lake Anna due to the operation of proposed Unit 3.

Existing Conditions Surveys

Field data will be collected to determine the existing conditions present within the study area. Elevation data will be collected using Light Detection and Ranging (LIDAR) and hydrographic surveys. Direct observations of wetland communities will also be made during field activities.

Surface Elevations

The water surface elevation and adjacent land area elevation will be determined using LIDAR. LIDAR data have been collected (January 2007) and will be processed as part of this study. The LIDAR data will be used to produce a digital elevation model (DEM) of the survey areas. This model will allow proposed alterations in water level elevation to be depicted geographically. The areal extent of changes in inundation, within the study area, caused by full-pool elevation changes may be quantified by using GIS techniques. Field observations of the vegetation community will be combined with the DEM to assign elevation ranges to the wetland communities.

Water Depths

Bathymetric surveys of the selected coves will be performed to determine the depths of inundation for the wetlands that are currently present within the study area. Transects for the bathymetric survey will be established perpendicular to the shoreline, spaced at 500-ft intervals. Coordinates for the start and end points of the transects will be created in the office prior to conducting the field activities.

The bathymetric survey will be performed in accordance with USACE Hydrographic Manual EM 1110-2-1003 specifications. Depths will be recorded using an Innerspace

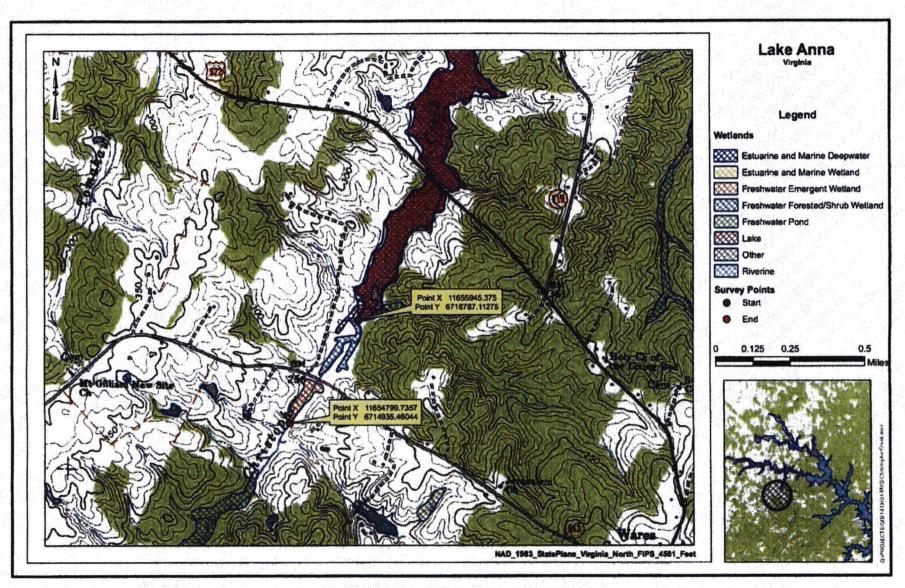


Figure 6 Christopher Creek Wetland Community Study Area

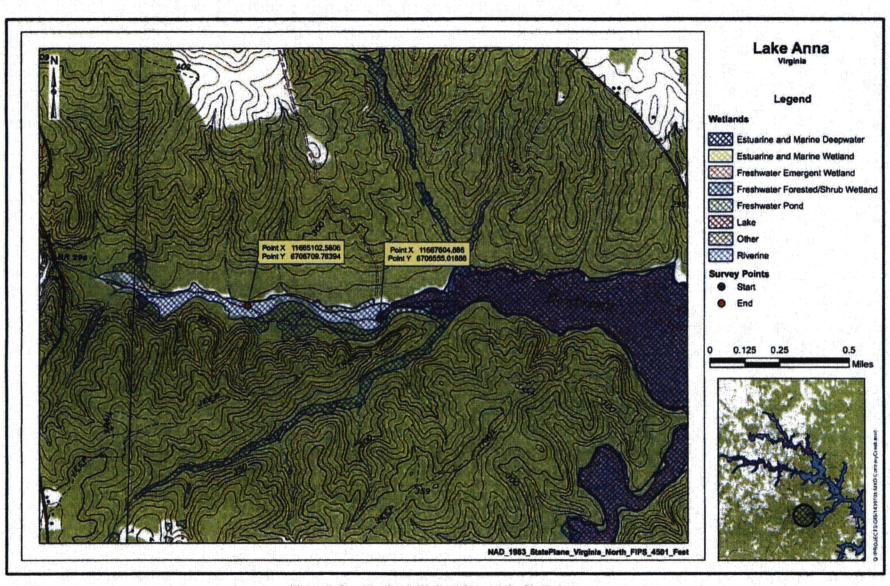


Figure 7 Contrary Creek Wetland Community Study Area

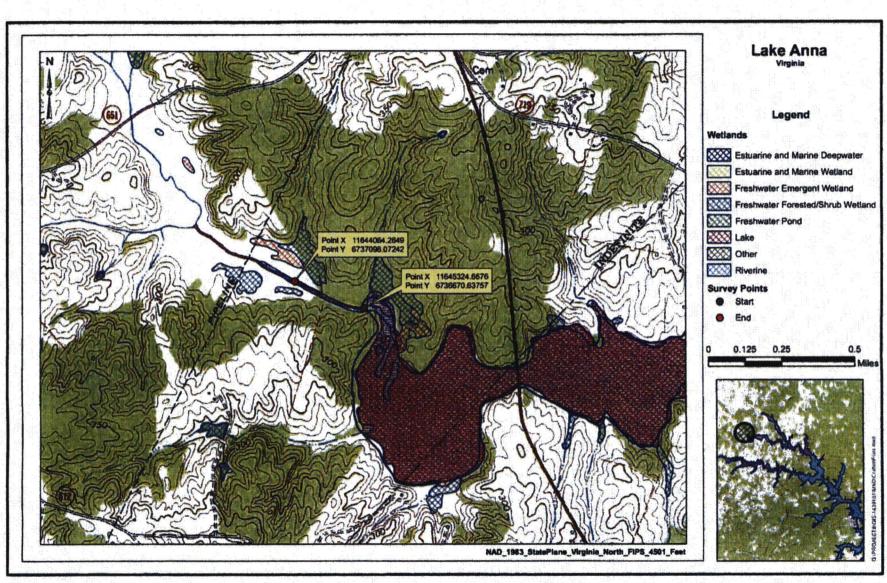


Figure 8 Crafton Creek Wetland Community Study Area

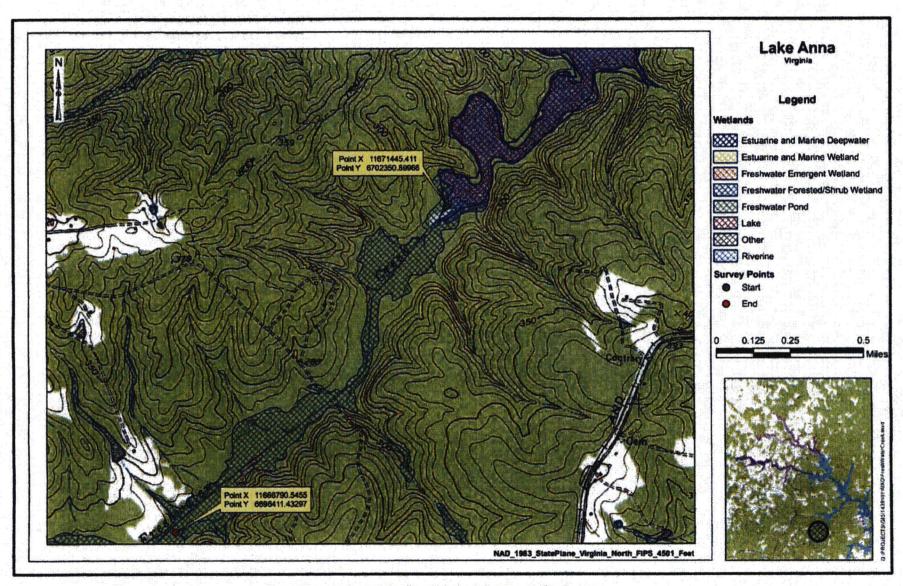


Figure 9 Freshwater Creek Wetland Community Study Area

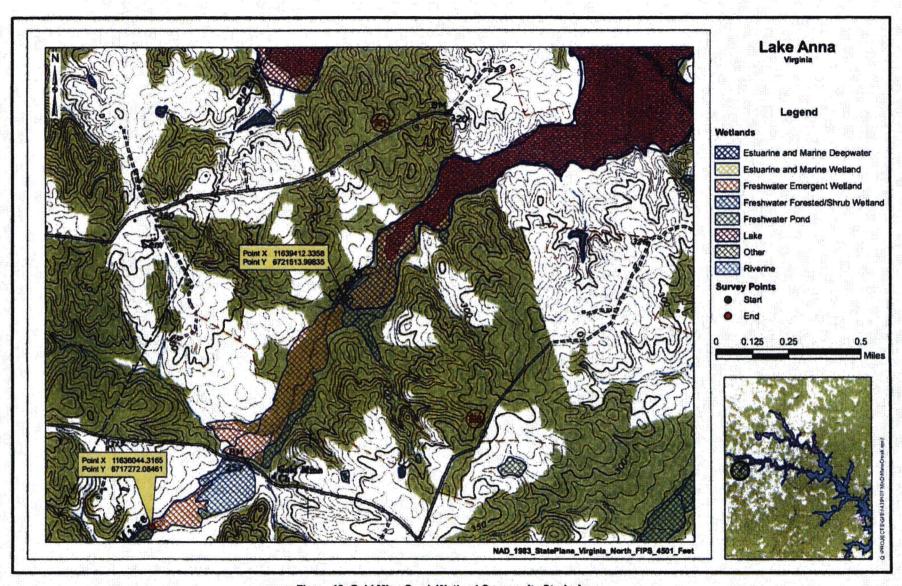


Figure 10 Gold Mine Creek Wetland Community Study Area

Technology Model 448 Depth Sounder; horizontal positions will be obtained using a Trimble AG124 differential global positioning system (DGPS). Horizontal positions and depths will be recorded every 1-2 seconds to a laptop computer using Innerspace Technology's software DLWG (data logger with guidance). Surveying will be completed aboard an EA open work boat. In accordance with specifications from the USACE Hydrographic Manual, depth readings on the Model 448 will be checked pre-survey, every two hours during the survey, and post-survey using a stadia rod to verify accurate readings.

In areas that will not accommodate the open work boat, the survey will be conducted on foot using a stadia rod. Depths will be recorded at five foot intervals along the transect. Geographic positions at each depth reading will be recorded manually using a Trimble® ProXR Global Positioning System (GPS).

This information collected during the bathymetric surveys will be used to correlate existing wetland plant communities to current inundation depths.

Wetland Communities

Transects will be established perpendicular to the shoreline to assess the wetland communities. The transects will be spaced approximately 1,000 ft apart and sampling will occur at 50 ft intervals along the vegetated portions of the transects. Sampling stations will be comprised of an area with a 6-ft radius centered on the transect. Transects will extend landward to elevation 252 msl. At each sampling point, observations of plant species present, their distribution, dominance, and condition will be recorded. A qualitative assessment of plant density will also be recorded. Data observations will be recorded with GPS positions. Table 6 presents the approximate number of transects proposed for each study reach.

Table 6. Approximate Number of Transects for Each of the Five Study Reaches

Creek Name	Approximate Number of Transects				
Christopher Creek	3				
Contrary Creek	. 3				
Crafton Creek	3				
Freshwater Creek	16				
Gold Mine	7				

The survey will be conducted from an open work boat and on foot. A Trimble[®] ProXR Global Positioning System (GPS) will be used to navigate to station locations. The coordinates for the sampling stations will be determined in the office and uploaded to the GPS unit prior to starting the field surveys.

Measurements of density will be recorded as 1 through 5, based upon the Braun-Blanquet method for assessing cover classes. A description of the cover class codes is presented in Table 7.

Table 7. Braun-Blanquet Vegetative Cover Classes

Code	Description	Cover class	
5	Any number of plants covering more than ¾ of the sample site	> 75%	
4	Any number of plants covering between ½ and ¾ of the sample site	50% - 75%	
3	Any number of plants covering ¼ to ½ of the sample site	25% - 50%	
2	Any number of plants covering between 1/5 and 1/4 of the sample site	5% - 25%	
1	Numerous individuals, but cover < 1/5 of the sample site, or scattered with cover up to 1/5 of the sample site	< 5%	

Presentation of Results

The range of elevations and inundation depth information will be combined with wetland community field observations to determine the existing wetland conditions within the study area. Hydrologic regimes will be assigned to the mapped wetland plant communities. Wetland plant community structure and observed tolerances for inundation, or lack of inundation, will be used to predict possible impacts associated with a change in lake elevation. Possible predictions may include:

- community shifts up or down slope
- changes in wetland plant species
- overall loss or gain of wetland areas

The surface area of possible impacts to wetlands associated with a proposed change in lake full-pool elevation will be calculated.

5.2 Dock and Boat Ramp Functionality Assessment

Proposed changes in lake elevation have the potential to impact the functionality of existing docks and boat ramps. As part of this study, Dominion will evaluate a sub-set of existing docks and boat ramps in the study area.

Up to five commercial, publicly accessible boat ramps and up to five commercial, publicly accessible boat docks will be assessed as part of this study. Distance measurements will be collected between the lake water surface and the top of the docks. The distance between the lake water surface and the existing bumper guards, if present,

will also be collected. Distance measurements will be recorded and the likely tolerance to a change in water surface elevation will be estimated.

As-built or other design drawings of boat ramps will be reviewed to assess the functionality of the ramps at water elevations from 248 to 251 ft msl. Water depth measurements at the end of the boat ramps will be collected. This assessment will be based on the extent of the paved ramp that is in the water to assure that at lower water elevations, the boat trailer tires will not extend beyond the limits of the paved ramp surface. The water depth at the ends of the boat ramps as a function of reservoir elevation will be evaluated to determine the potential for successfully launching boats of the sizes typically used in Lake Anna.

Limited interviews with owners and users of the docks and boat ramps within the study area will also occur. Of particular interest will be perceived impacts associated with historic events when lower than normal lake levels were experienced. The information gathered will be used to estimate the likelihood that structures will be able to function at altered lake elevations that may result from operation of the proposed Unit 3.

6. PROPOSED SCHEDULE FOR IFIM ACTIVITIES

This IFIM program is being conducted as part of regulatory requirements for obtaining regulatory permits from the Commonwealth of Virginia. To meet the requirements of the involved agencies, the field work for the IFIM study needs to be completed during the spring and summer period of 2007. More specifically, the proposed IFIM schedule is as follows:

13 Feb 07	Meet with resource agencies to discuss key IFIM issues
29 Mar 07	Submit IFIM study plan to agencies
18 April 07	Agencies approve IFIM study plan
Apr – Aug 07	IFIM field program implemented
14 Dec 07	Submit draft IFIM report to agencies
16 Jan 08	Presentation of IFIM results to agencies
15 Feb 08	Receive comments from agencies
16 Apr 08	Final IFIM report

It is understood that environmental conditions beyond Dominion's control could impact the amount of time needed to perform the IFIM study (e.g., extended high river flows, prolonged drought). In addition, results of the study could affect station design and/or operation. Consequently, Dominion would like to initiate the study as soon as possible so that the outcome can be given appropriate consideration during the facility design process.

7. LITERATURE CITED

- Aadland, Luther P., and Ann Kuitunen. 2006. Habitat Suitability Criteria for Streams, Fishes, and Mussels of Minnesota. Minnesota Department of Natural Resources. Report 162.
- Bovee, K., B. Lamb, J. Bartholow, C. Stalnaker, J. Taylor, and J. Henriksen. 1998. Stream Habitat Analysis Using the Instream Flow Incremental Methodology. U.S. Geological Survey, Biological Resources Division, Information and Technology Report USGS/BRD-1998-0004.
- Dominion. 2004. North Anna River Low Flow Monitoring, Final Report October 2001 to September 2003. Prepared by Dominion Electric Environmental Services, Environmental Biology.
- EA. 1994. Sinclair Hydroelectric Project Relicensing Technical Studies: Habitat Suitability Criteria. Prepared for Georgia Power.
- EA. 1991. James River Instream Flow Study. Henrico County Water Supply Withdrawal Final Report.
- Gore, J. 2006. Roanoke River Instream Flow Study, Clover Power Station. Final Report, January 31, 2006.
- Gore, J., J. Layzer, and J. Mead. 2001. Macroinvertebrate instream flow studies after 20 years; a role in stream management and restoration. *Regul. Rivers. Res. Mgmt* 17:527-542.
- Groshens, T. 1993. An Assessment of the Transferability of Habitat Suitability Criteria for Smallmouth Bass, Micropterus dolimieu. M.S. Thesis, Virginia Polytechnic Institute and State University, Blacksburg, Virginia.
- Jenkins, R. and N. Burkhead. 1994. Freshwater Fishes of Virginia. American Fisheries Society, Bethesda, MD.

- Leonard, P., D. Orth, and C. Goudreau. 1986. Development of a method for Recommending instream flows for fishes in the upper James River, Virginia. Bulletin 152, Virginia Water Resources Res. Center, Virginia Polytechnic Institute and State University.
- Nelson, J., E. Crossman, H. Espinosa-Perez, L. Findley, C. Gilbert, R. Lea, and J. Williams. 2004. Common and Scientific Names of Fishes from the United States, Canada, and Mexico. Sixth Edition. American Fisheries Society Special Publication 29, Bethesda, MD.
- Odom. 2003. Personal communication from M. Odom (US Fish and Wildlife Service) to J, Kauffman (DGIF) and Bob Graham (Dominion), 21 January 2003.
- RMC. 1992. Results of Instream Flow Study in the Bypasssed Reach at the Walters Hydroelectric Project, Pigeon River, North Carolina, Vol I and II.
- Stalnaker, C., B. Lamb, J. Henriksen, K. Bovee, and J. Bartholow. 1995. The Instream Flow Incremental Methodology: a primer for IFIM. *National Biological Service Biological Report 29*.
- Stier and Crance. 1985. Habitat Suitability Index Models and Instream Flow Suitability Curves: American Shad. U.S. Department of Interior. Fish and Wildlife Service. Biological Report 82(10.88), June 1985.

ATTACHMENT A

Habitat Suitability Curves

Figure A4Velocityand Depth SuitabilityCurves for Juvenile and Spawning American Shad

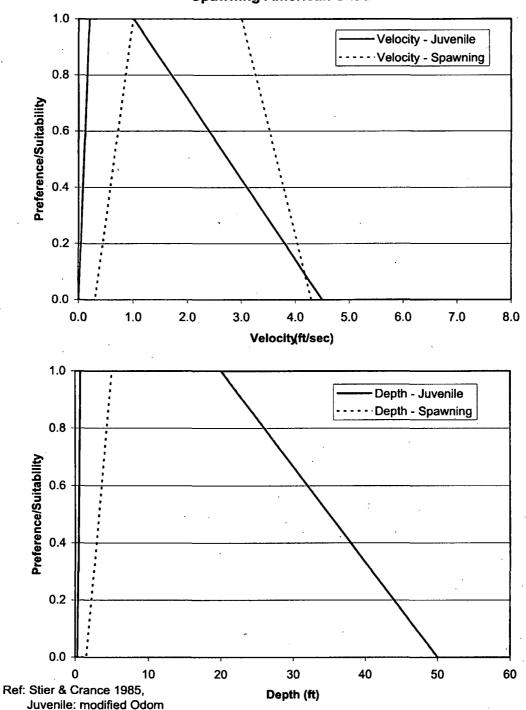
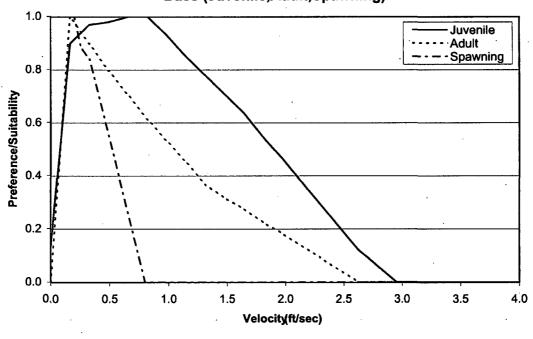
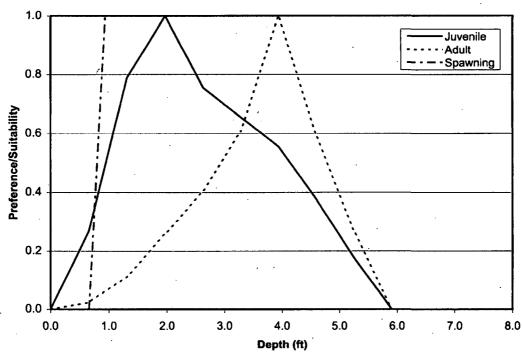


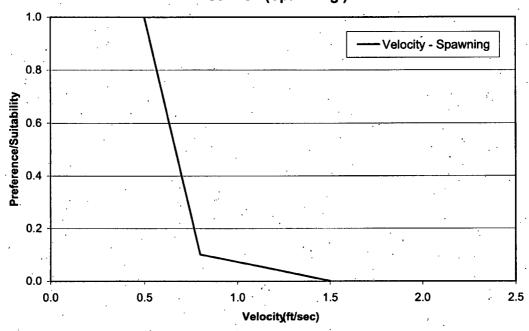
Figure A2Velocityand Depth SuitabilityCurves for Smallmouth Bass (Juvenile,Adult,Spawning)

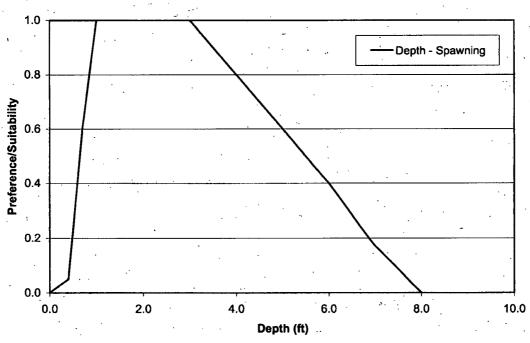




Ref: Groshen 1993, Spawning: Leonard & Orth 1986

Figure A3Velocityand Depth SuitabilityCurves for Redbreast Sunfish (Spawning)





Ref: EA 1994

Figure A4 Velocityand Depth SuitabilityCurves for Adult and Spawning Northern Hogsucker

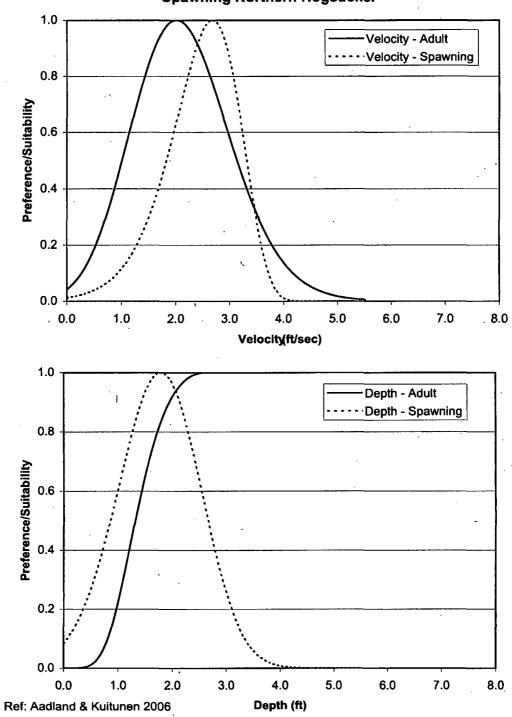
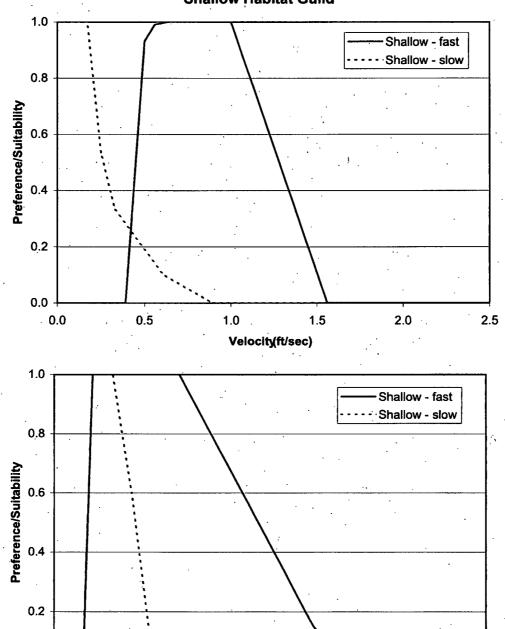


Figure A6Velocityand Depth SuitabilityCurves for the Shallow Habitat Guild



3.0

2.0

Depth (ft)

4.0

5.0

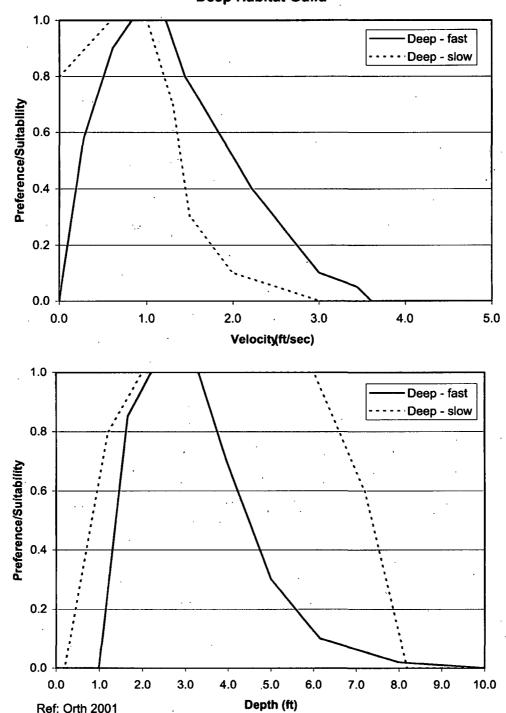
0.0

0.0

Ref: Orth 2001

1.0

Figure A6Velocityand Depth SuitabilityCurves for the Deep Habitat Guild



Ref: Orth 2001

Figure A7Velocityand Depth SuitabilityCurves for Benthic Macroinvertebrates Diversity

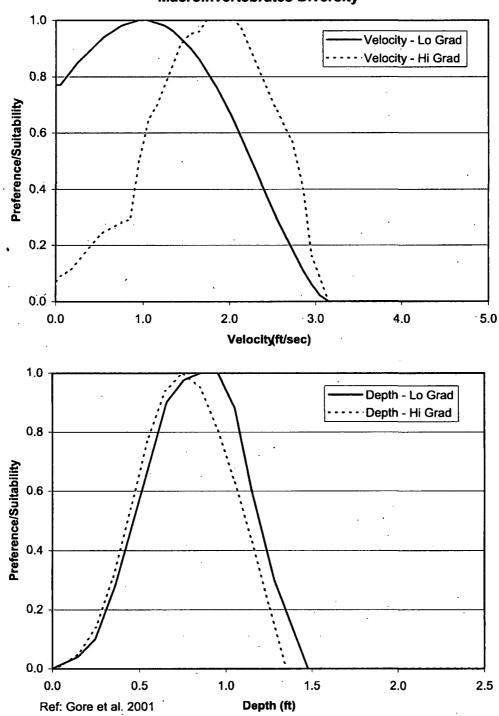
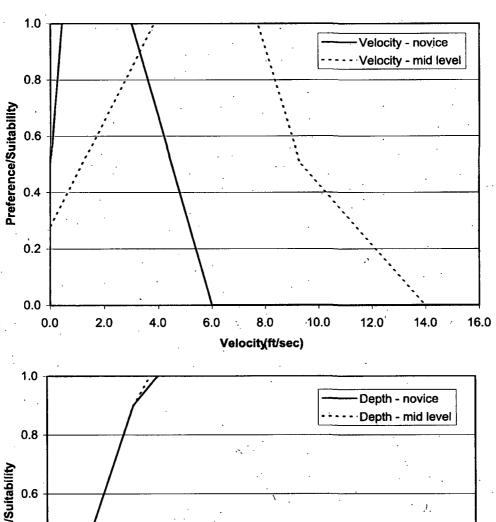


Figure A8Velocityand Depth SuitabilityCurves for Canoeing



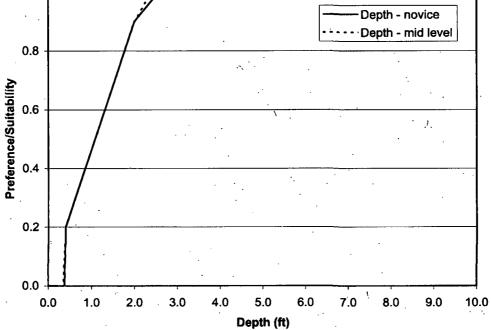
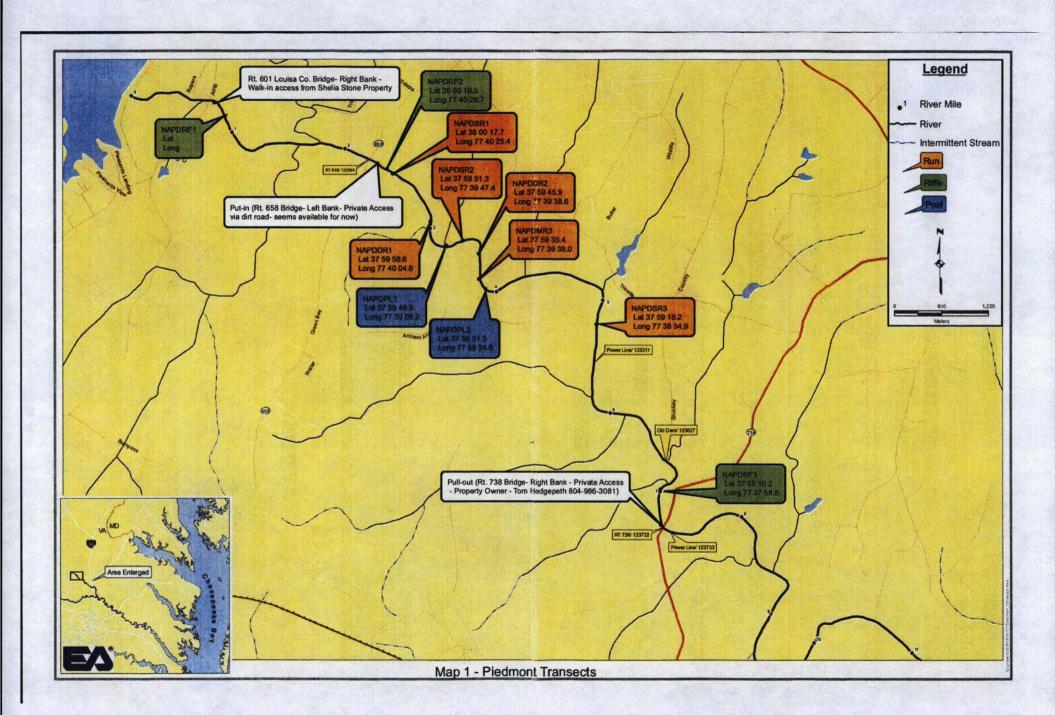
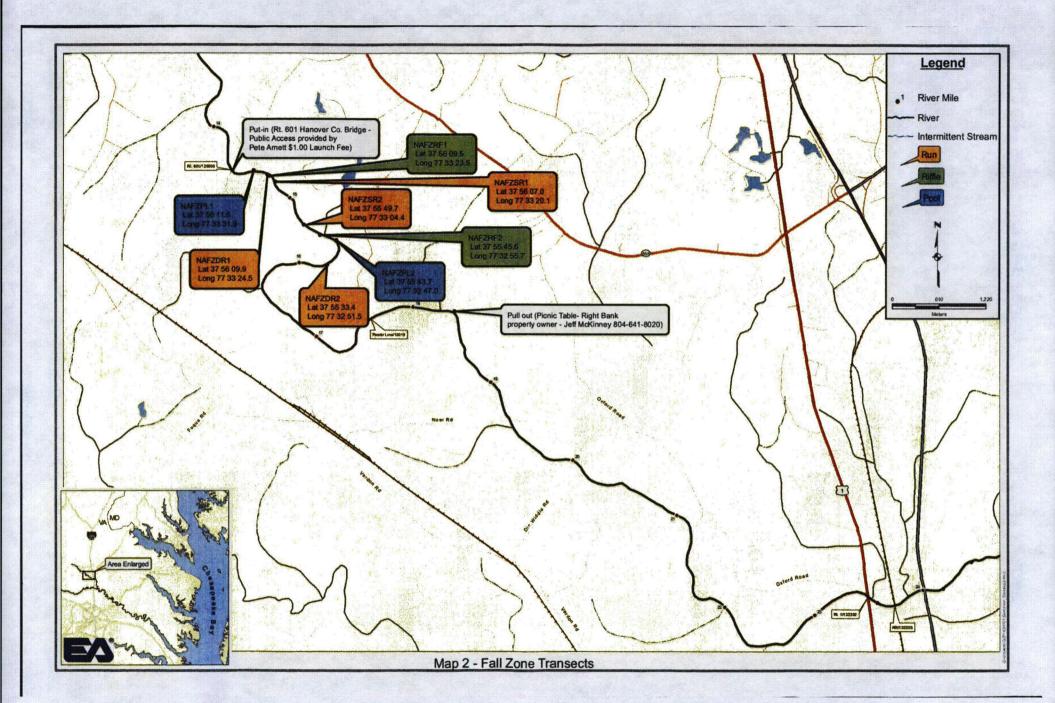
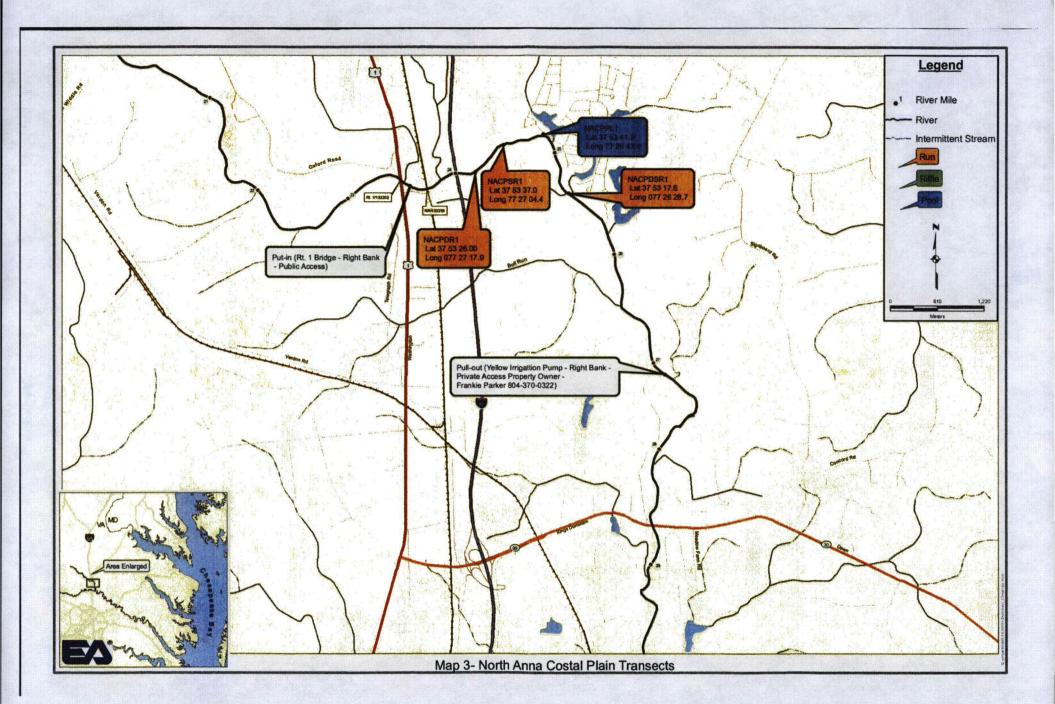


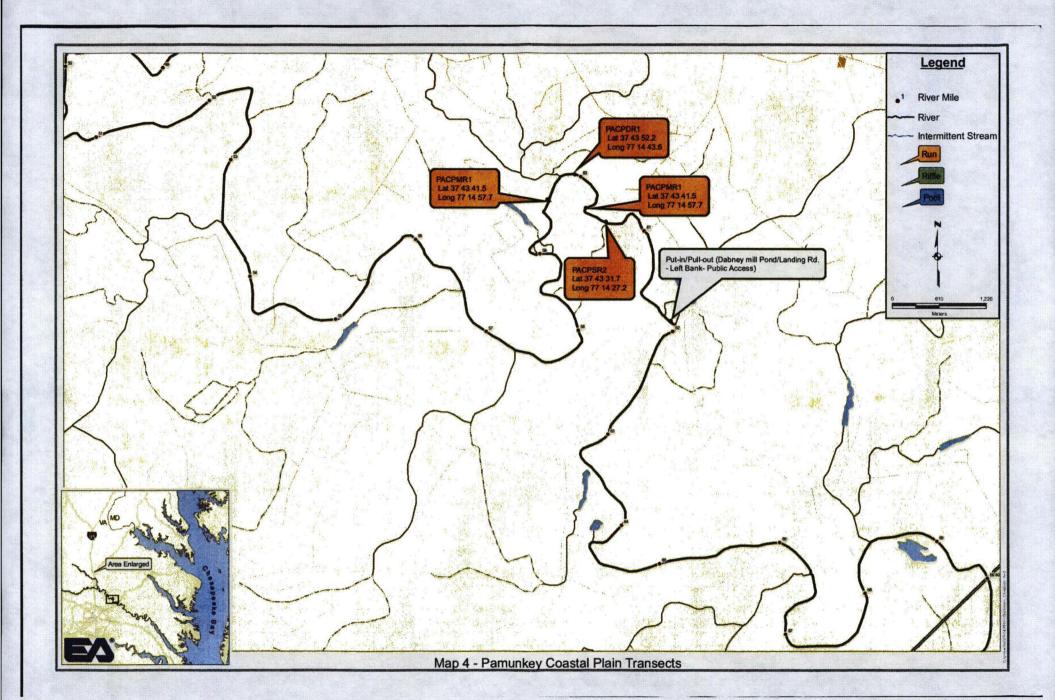
Table X. Final Transect Locations for North Anna/Pamumkey River IFIM Study Approved as of 26 June 2007

Reach/Access/Transect	Latitude	Longitude	Preliminary Name	Waypoint #
Pledmont				
Rt. 601Louisa Co. Bridge- Right Bank - Walk-in access from Shella Stone Property				
NAPDRF1	Need Coord	dinates		
Put-in (Rt.658 Bridge- Left Bank - Private Access via dirt road - seems available for now)	38°00'14.0"	077°40'38.4"		70
NAPDRF2	3800'19.5"	07740'28.7"	NAR2 (R2)	84
NAPDSR1	3800'17.7"	07740'25.4"		226
NAPDDR1	3759'58.6"	07740'04.6"	NP2DR1	244
NAPDPL1	3759'48.9"	07739'56.2"	NP3	228
NAPDSR2	3759'51.3"	07739'47.4"		229
NAPDDR2	3759'45.9"	07739'38.6"	NDRun1(DR2)	230
NAPDMR3	3759'35.4"	07739'38.0"		245
NAPDPL2	3759'31.5"	07739'34.6"	NP4 (P2)	246
NAPDSR3	3759'18.2"	07738'34.9" 07737'58.8"		247 232
NAPDRF3 Pull-out (Rt. 738 Bridge - Right Sank - Private Access -	3758'10.2"	0//3/ 50.0		202
Property Owner - Tom Hadgepath 804-986-3081)				
Fall Zone				
Put-in (Rt. 601 Hanover Co. Bridge - Public Access provided by Pete Arnett \$1.00 Launch Fee)	NT 10			
NAFZPL1	3756'11.6"	07733'31.9"	NA2RN1	126
NAFZDR1	3756'09.9"	07733'24.5"		237
NAFZRF1	3756'09.5"	07733'23.5"	NA2R1	236
NAFZSR1	3756'07.0"	07733'20.1"	WP129	238
NAFZSR2	3755'49.7"	07733'04.4"		240
NAFZRF2	3755'45.6"	07732'55.7"		241
NAFZPL2	3755'43.7"	07732'47.0"		242
NAFZDR2	3755'33.4"	07732'51.5"		243
Pull-out (Picinic Table - Right Bank Property Owner - Jeff McKinney 804-841-8020)	3755'15.7"	07731'43.2"		152
North Anna Coastal Plain				
Put-In (Rt.1 Bridge - Right Bank - Public Access)				
NACPDR1	3753'26.0"	07727'17.9"	NA3DR1	233
NACPSR1	3753'37.0"	07727'04.4"	NA3SR2	234
NACPPL1	3753'41.9"	07726'43.0"	NA3P2	235
NACPDSR1	3753'17.6"	07726'28.7"	NA3DR4	
Pull-out (Yellow Irrigation Pump - Right Bank - Private / Property Owner - Frankle Parker 804-370-0322)	3752'5.1"	07725'37.7"	NA3IN1	
Pamunkey Coastal Plain Put-in/Pull-out (Dabney Mill Pond/Landing Fid	3742'52.4"	07713'50.9"		DABNY
Left Bank - Public Access)				
PACPMR1	3743'41.5"	07714'57.7"		251
PACPDR1	3743'52.2"	07714'43.6"	NA4DR1	253
PACPMR1 PACPSR2	3743'38.4" 3743'31.7"	07714'37.2" 07714'27.2"	NA4SD2 NA4SR7	254 256
Transact Nomanclature				
Alver:				
NA-North Anna				
PA-Pamunkey				
Geographic Region: PD - Piedmont				
FZ - Fall Zone				
CP - Coastal Plain				
River Morphology:				
RF - Riffle				
SR - Shallow Run				
MR - Moderate Depth Run				
DR - Deep Run				
Number:				
Sequencial number of a given feature within				
that geograpic region of river.				















QUALITY. RELIABILITY. SERVICE. ALL IN THE FAMILY.



From lawn and garden tractors to compact tractors, excavators and the new RTV1100 utility vehicle, Kubota delivers the highest standards for quality and service. So, climb aboard the Kubota of your choice and join the family.







12555 James Madison Hwy. Orange, Virginia 22960

Haynes outdoors

800-252-3612 or 540-672-1111 www.haynesoutdoors.com

Kubota.

www.kubota.com



CKubola Tractor Corporation, 2005



Double Spring Estates "THE PERFECT ANSWER..."

Double Spring Estates

A new 16 lot community only 10 minutes to Lake Anna and just 2 miles to Louisa offering the best of both worlds.

Stunning designs, exceptional craftsmanship, and meticulous attention to detail. These are all standard characteristics of Wind River Homes.

We Take Pride...

in the quality of our construction and the integrity we have in building your new home

296 DAVIS HIGHWAY MINERAL, VA 23117

(540) 894.8523

Wind River Homes

Have Your Team Build Your Dream!

windriverhomes.net







From the Editors

Seems like it has been a very long winter so we are all ready for spring and summer to Weather here. hasn't been too bad and, as of this writing in March. and crocus tulips are already υp through the ground and reachina for the sun. The water in the lake is finally starting to come up to a decent level after a very dry period. Not as bad as the drought of '02 though (That was 2002 and not 1902!)

You will notice this issue of Lake Anna Connections includes a section that lists vacation rentals. We've found that there is a need for a consolidated list of vacation rentals featuring homes available on a weekly basis at Lake Anna. At this time, Dockside Realty is the first to provide us vacation rental information for listing in the Lake Anna Vacation Rentals section. We expect that other companies will join us during the coming months and we will develop a stand-alone publication of vacation rentals for Lake Anna. That way, readers can view available vacation rentals in one easy-to-follow publication.

This issue of Lake Anna Connections is

our eighth and we certainly appreciate all the help, support, guidance and recommen-

we dations have received since our first issue was published. The magazine continues to grow and we hope that you find it better each time. In this issue you will find a number articles on the area for you to enjoy. They include: "Belmont Distillery Blends Traditions

Sipping-Good Moonshine,"
"Father Knows Best (Christopher Run
Campground)," "Daytrips from the Lake
Offer Fun Adventures" and "Orange
County Nursing Home and Residents Stay
Active." Hope you like them!

Have a great spring and summer and we hope to see you all on the water. We would appreciate your thoughts and comments about this edition and any articles or content you would like to see in the future. You can e-mail us at hamilton@lakeannaconnections.com or call (540) 894-5285.

Martie Bie



Prominent Contracting L.L.C.



...And start enjoying it!



Your home is a place of escape and relaxation. So make it that refuge you always wanted.

Prominent Contracting provides unparalleled service and quality of work. Accept nothing less when customizing your home.

Richard Beacham, Owner

434-962-7763

richardbeacham@hotmail.com

Basements / Kitchen & Bath Remodeling / Home Additions / Custom Decks

Quality Custom Homes

"Choosing a builder for your new home is not an easy task. Our hope is that our commitment to quality & to customer satisfaction will help you decide to choose Lake Country Homes"



Derek Dequaine President









BUILT FOR TODAY A

Phone: 540/872-5401 Fax: 540/872-5471 www.lakecountryhomesinc.com



Docks and

Boat -Houses

Garages Additions

Porches

Carpentry

Seawalls

Licensed & Insured - References Avail. Customer Satisfaction is our Specialty Over 10 Years Experience



540.872.5562 Cell 540.894.3830

Mike's Rent-a-Hand

Lakota Spri LANDSCAPE & DESIGN

"Let us create your own personal oasis ."



Over 20 years experience in horticulture & arborculture

- Landscape Design Planting
- Stone Walls • Timber Steps
- Patios Walkways

- Water Features
 - · Outdoor Lighting · Ornamental Ponds

540.937.5822 • 540.272.7367 (Cell) lakotaspringslandscaping.com





& TOPSOIL

Vow Take Anna Location!



- Hardwood Mulch
- Pine Bark
- Cedar Mulch
- Compost
- Topsoil
- Landscaping Stone
- Sand
- O Decorative Grave
- Bluestone Gravel
- Nursery Coming Soon



11237 Dulin Lane, Mine Run, VA 5730 Courthouse Rd., Spotsylvania, VA 540.854.7703

540.895.0006

www.watsonsmulchtopsoil.com



🖣 LAKE ANNA CONNECTIONS | SPRING 2008 🛏



Table of Contents











4	Letter	from	the	Editors
•	LONG	11 0111	1110	Lullol.

Table of Contents/Masthead

Moonshine

42

48

62

84

88

90

22 **Important Numbers**

26 Christopher Run Camparound

36 **Orange County Nursing Home**

U.S. Post Office Numbers

Fire & Rescue Services

58 **Refuse & Recycling**

Day Trips from the Lake

72 Pop-Pop's Fishin' Line

82 | Fourth of July Events,

Lake Anna Vacation Rentals

Churches

Directory

LAKE ANNA CONNECTIONS A RESOURCE FOR ALL Established 2004

Published by: Bill & Martie Hamilton

104 Becky Court Bumpass, VA 23024

540-894-5285 540-894-9855 (Fax)

Hamilton@lakeannaconnections.com


Graphic Design: Amy Lloyd Designs Meredith Hancock

Copy Editing: Linda Salisbury – Tabby House

Contributors: Julie Franklin Pop-Pop Hamilton Linda Salisbury

Printing-by: Better Impressions Sterling, VA

Cover Photo: Bonnie Matthews




and trust your listing with the Realtor that will produce results for you.




Each Office Independently Owned & Operated

Libby Sandridge ABR o 540.895.9120 | c 540.223.0350 e-mail libbysandridge@remax.net www.homesatlakeanna.com











2970 River Road West, Goochland 3503 Lafayette Blvd. Fredericksburg 804.556.6454 540.891.5300

Free Design Layouts

Toll 1.800.289.5229 Free

GE, GE Monogram/Whirlpool, Kitchen Aid, Jenn Air, Viking, Maytag, Sub-Zero, Dacor, Thermador

DODSON HOMES, INC.



TAMMY DODSON-BALDWIN

Director of Sales & Marketing 540-349-5022 • 703-509-5003 (weekends) www.dodsonhomes.com www.dodsonpropertiesinc.com





We build EPA Energy Star rated CUSTOM homes on your lot. Choose from one of our many floorplans or bring your own! We supply the engineering, architectural, financing and construction services needed to build

The only expectations we want to meet are yours!

For more information about our homes please contact Tammy Dodson-Baldwin





Sales by Dodson Properties, Inc.

540-349-5822 www.dodsonpropertiesinc.com



Star rated home will save you up to 30%

on heating and cooling costs.

Sippin' Good MOONSHINE

Belmont Distillery Blends Traditions



Chuck and Jeanette Miller hold bottles from their distillery.

By Linda Salisbury

A piece of American history is being preserved at the Belmont Distillery near Culpeper. By using traditional recipes and vintage equipment, Chuck and Jeanette Miller recreate the moonshine and whiskey that drove law-abiding citizens to drink illegally when the nation went dry from 1920-1933. The Millers' modern operation legally makes whiskey that is sold all around the world, but it wasn't always that way for his family.

What sounds like scenes from a Prohibition-era movie is straight from Chuck's family history. Chuck's grandfather, Charles T. Miller, stored his moonshine whiskey under his Fredericksburg, Virginia, home and made illegal sales to senators and representatives in Washington, D.C. Once, as he was being chased across

the 14th Street Bridge, his Hudson Terraplane's window was shot out by

federal agents.

Chuck's grandmother, Mary, also had a special role to play in the bootlegging operation. When agents came to search their house, as they did rather regularly, she'd move her rocking chair over the trap door that led to a tunnel and an old cistern where the hooch was stored. She'd rock and crochet until the agents were done tearing the house apart, recalls Chuck with a laugh. His grandparents were never caught for their moonshine activities, although eventually they were nabbed for owing back taxes.

Family traditions continue. Chuck and his wife, Jeanette, have run the Belmont Farm Distillery on 124-acres just south of Culpeper for twenty years. For the last two years, they have been able to sell the family moonshine—Virginia Lightning—and Kopper Kettle (a sour mash whiskey similar to bourbon) in their gift shop but it took an act of the state legislature to do so. Virginia Lightning is made from his grandfather's recipe. So now tourists can visit the farm, tour the still, and purchase the Millers' special whiskeys.

While blue grass music plays in the background, Chuck and Jeanette greet visitors in the gift shop and show off the scrapbooks and book jackets that indicate some of the well-deserved publicity.


















National Geographic and the History Channel have both filmed the still. Author Patricia Cornwall landed in a helicopter so she could learn the operation firsthand for use in her book Point of Origin. And there's a picture of President Bill Clinton, who was presented with a bottle of Virginia Lightning in 1993 when he traveled Jefferson's inauguration route to the White House.

With appetites whetted to see the distillery, visitors follow Chuck or Jeanette into the room where moonshine and whiskey are made the old-fashioned way. Chuck says Belmont Distillery is also the only one that still grows, and grinds, its own corn, barley and wheat.

The copper still was made in New York City in 1933. The process involves 2,000 gallons of water, a ton of field corn, yeast, four days of fermentation (re-boiling twice). The moonshine comes out as 200 gallons of 150 proof, but must be reduced to 100 proof for sale. The moonshine made from corn remains clear and is bottled immediately—never touching wood. The bourbon (made with wheat, barley and corn) gets its warm color from wood. The wood chips from a former oak cask and apple tree are "toasted" on a grill, and put in a vat with the bourbon. The whiskey ages for two years in a cask before being bottled using the Millers' vintage equipment.

Every step is carefully thought out. The water used to make the whiskey





must be from limestone, but it goes through an extensive filtration process for just the right taste.

Chuck says the distillery makes about 10,000 gallons per year. Old-timers recognize the quality of the moonshine. "It sells really good in the mountains,"

he says.

The tour ends, as many tours do, back in the gift shop, where a number of antique implements are on display. One is Chuck's grandma's wood-burning stove on which she made waffles. A display case holds other artifacts found on Belmont Farm—the site of a Union winter camp in 1864 during the Battle of Cedar Mountain, says Jeanette. In addition to selling the moonshine and bourbon, the Millers sell pottery jugs, T-shirt and other items. They freely hand out recipes that have their moonshine





JUST 2 MILES OFF 208 ON LEWISTON ROAD • 4303 BOGGS DRIVE, BUMPASS, VA 23024

ingredient. Unfortunately, by law the Millers are not allowed to provide samples of the moonshine or whiskey.

The Millers aren't the only ones with family bootlegger stories to tell. "People come in with them all the time," says Jeanette. The private stills were popular during Prohibition and NASCAR got its start when drivers souped up their vehicles to outrun the law.

The Belmont Distillery, 13490 Cedar Run Road (off Route 522 six miles south of the routes 3 and 522 exit from U.S. 29 in Culpeper. It's open from Tuesday through Saturday, April through December, from 10 a.m. to 5 p.m.

Call 540-825-3207 for additional information.

Whether or not you like sipping


moonshine, a trip to the distillery offers insight into how whiskey has been made for generations.



16










"Highest in Customer Satisfaction with Stemblive Engines, Two Years in a Row"













CET MORE OUT OF YOUR ENGINE. NOT YOUR WALLET

METEUTY OPUMAX? THE UTIMATE INSENSIE LE POWER

- o More fuel-efficient then compareble two- and four-strokes.
- o Requires very little maintenance and no oil changes.
- · Available in 75 250 hp.

1**=**73@U2312



- 15 Years... Design Experience at Lake Anna
- 30 Years... Total Design Experience



B.Bishop Designs

Barbara O. Bishop

14940 Laurel Point, Spotsylvania, VA 22553 (540) 854-4560 Fax (540) 854-5058 Email: barbara@bbishopdesigns.com

Lake Anna Blinds & Shades

Barbara Bishop Wayman Bishop

(540) 854-4560 Fax (540) 854-5058 vadesigner@msn.com

Custom designed for your home... in your home. 30 years experience.

- Complete Range of Design Solutions and Products
- Specializing in Custom-Designed Window Treatments
- Kitchen and Bathroom Design, Tile, Carpeting
- Paint Color and Fabric Selections
- Furniture Design and Placement
- Upholstery/Re-Upholstery
- Space Planning
- Landscaping Plans
- Professional Installations
- Full range of Experienced and Reliable Vendors/Sub-Contractors
- Affordable Solutions
- Generous Discounts
- Life-time Guarantees
- Dozens of Satisfied Customers
- References Provided
- All Major Credit Cards Accepted







FULL STOCK!

"What Lake Anna Always Needed was a Full Line of Boating Products"

Electronics/ Navigational Aids Electrical Accessories Navigational Lighting and Gauges Steering Accessories Fuel Components, Lubes & Additives Engine Parts & Accessories Bilge Pumps & Sanitation Hardware & Paint

... and If we don't have it we'll get it - OVERNIGHT!

Repair & Maintenance
Trailer Accessories
Docking & Anchors
Ladders & Seating
Fishing Accessories
Watersport Accessories
Safety Products
General Accessoriies & Boat Covers
Full Line of Yamaha
Watercraft Products



Lake Country

MARINE

BOATING TO THE

Accated at Anna Point Marina 13703 Anna Point Ln., Mineral VA 23117

540.005.5575

www.lcmarine.com











Servicing Lake Anna & Surrounding Counties Insured & Registered Residential & Commercial Mowing, Trimming, Fertilizing, Seeding, Leaf Removal & Mulching

804.448.2987



Belmont Farm DISTILLERY

Virginia Lightning 50% ALC (100 Proof) Kopper Kettle


Kopper Kettle 43% ALC (86 Proof) Distilled & Bottled by Belmont Farms of VA, Inc.

CULPEPER, VA




Tours: April 1st to Dec. 20th Tues.-Sat. 10am to 5pm

virginiamoonshine.com 540.825.3207



SERVING YOUR HOMETOWN BANKING NEEDS



For convenience, personal help, and competitive services, call one of our four regional locations for hours and directions.

Fredericksburg 540-891-5474

Louisa Locations Courthouse & Main Office 540-967-2111

Mineral 540-894-5433

Or call toll free at 800-460-6191.



www.VirginiaCommunityBank.com

MEMBER FDIC





Important Numbers

Louisa

Animal Control-540.967.3477

Clerk of the Court-

540.967.5312

Health Department-

540.967.3703

Louisa County Library-

540.894.5853

Parks and Recreation-

540.967.4420

Planning and Zoning-

540.967.4583

Real Estate Assessment-

540.967.3450

Town of Louisa-

540.967.1400

Town of Mineral-

540.894.5100

Voter Registrar-

540.967.3427

Spotsylvania

Animal Control-

540.507.7450

Clerk of the Court-

540.582.7090

Health Department-

540.582.7155

Spotsylvania County Library-

540.582.6900

Parks and Recreation-

540.898.7529

Planning and Zoning-

540.582.7029

Real Estate Assessment-

540.582.7052

Voter Registrar-

540.582.7124

Orange

Animal Control- 540.672.1200

Clerk of the Courts - 540.672.4030

Health Department- 540.672.1291

Orange County Library- 540.672.3811

BOAT, RV & TRAILLER STORAGE



New AND Affordable

OPEN & COVERED STORAGE



24 Hr, Lighted Access • Electricity/Water Available • Security Fenced

540.872.3150 • 540.872.8925

Cedar Ki


Snoll Storage

www.cedarknollstorage.com 10630 Kentucky Springs Rd. (Just 5 Mins. from Marinas)




800-959-0090 YeOldeTownFlowerShop.com 540-894-4242









Pick up a copy today or visit our website at www.LakeAnnaInfo.net

great resource for lake information

& businesses in the area.

Interested in advertising? Call (540) 895-0100



Amaze yourself.~

Discover how 30 minutes is all it takes to reach your goals. Come to Curves and get a total body workout with our total support and proven results.

Over 10,000 locations worldwide.

540-895-0600

13711 Anna Point Lane, Lake Anna, VA 23117

curves.com

*Offer based on first visit enrollment, minimum 12 mo. c.d. program. Service fee paid at time of enrollment. Not valid with any other offer. Valid only at participating locations. ©2007 Curves International

Father Knows Best

Investing advice leads to lakefront campground



The beach at Christopher Run is a popular spot during the summer. (photo circa 1960)

By Linda Salisbury

Let's say you had a chance to buy forty acres of Louisa County farmland for \$800 and your spouse said no. Let's say you bought it anyway and about twenty years later Lake Anna was created and the acreage became waterfront. Would you take the profit and sell? Not if you are Sam and Jean Bazzanella, af Christopher owners owners of Christopher Run Campground, Louisa County's only campground on the lake. The history of the Christopher Run Campground is part of the history of the Lake Anna.

Jean had her reasons for rejecting the opportunity to buy the forty acres. The

couple's savings were just \$900 in 1957 when the Bazzanellas were in their first year of marriage. The money had been earmarked to finish their home on what is now Route 522, almost across the road from today's campground. Then one day, Ashton Mickey, owner of the nearby tract, stopped by. Ashton had remembered that years earlier, when Sam was a kid, he told Ashton that he would like to buy that property one day

Ashton, now elderly, announced he was leaving the state that day and wanted to sell the land before he got on the bus. Jean hesitated, but Sam prevailed. His parents, Italian immigrants, always said, "Invest in land." And it was prop-

26



Sam and Jean Bazzanella look over newspaper articles about Christopher Run Camparound.

erty that Sam knew well. He had walked across it for years on his way to catch the bus to Mineral School. The Bazzanellas quickly arranged for the papers to be drawn up, bought the land, and Ashton went on his way.

For years the Bazzanellas let the heavily wooded land be timbered, and continued farming the rest of their nearby acreage. Then came Lake Anna.

They remember well when the lake "was built" in the early seventies. Jean recalls Sunday drives in the family Jeep along the area cleared by VEPCO for the lakebed. They drove along the North Anna River to the dam and back, not sure how the lake would affect their property when there was water in it.

Hurricane Agnes filled the lake faster than expected, and the Bazzanellas and other property owners suddenly had waterfront.

Initially they had no plans to build a camparound. The waterfront through their property was used for their own pleasure. The Bazzenellas built a small white cottage on a point to enjoy with their girls, Sandra, Ginger and Kristy. They also put in a boat ramp, visible from the highway, for their own use. Soon they had uninvited company.

Boaters used the ramp and wanted to know if they could camp on the prop-







15 Years Experience in the Golf and Landscape Industry

Licensed and Insured

(H) 540-967-0833 (C) 540-894-3652







erty. They also asked what improvements the Bazzanellas planned for campers.

"That really got me going," said Jean. She installed a box for donations for using the ramp. The honor system didn't work. One day, after the Bazzanellas had counted more than thirty vehicles at the ramp, they checked the donations box and found just pennies in it. Jean said she decided that, "Not another soul would come in who wasn't going to pay me."

She put a chair in the shade near the road and collected a dollar from everyone. That was the beginning. The campground evolved from then on. The Bazzanellas found out what the state required and washrooms, electric, and sewer connections were installed. The campground and its "Trading Post" store officially opened in 1973.


Today there are 200 campsites. Some are for tents or campers, some are rented by the year to people with more permanent, larger trailers (one family has had a camper there for twenty-five years). A grassy field used for blue grass festivals is also a popular camping site for groups, such as Scouts, YMCA or church groups. The campground has six ramps, two pavilions, a playground, basketball and volleyball courts and a swimming beach.

This summer, in addition renting canoes and paddleboats, Christopher Run plans to offer pontoon boats and personal watercraft.

Christopher Run has had a long association with blue grass. For sixteen years it hosted festivals, but stopped in 2007 because of the complexities of all the arrangements. "Too much work," said Jean. However, because of ongoing demand, this year the campground will offer a blue grass jam session the first weekend of June.

The Bazzanellas personally have a

Christopher Run continued on page 30



hordacom. ADUATRAV® ARE RECOMMENDED FOROPERATORS IS YEARS OF AGE AND OLDER ALWAYS WEAR ALLS, COAST GLIARD-APPROVED PERSONAL FLOTATION DEVICE, NEOFFERE WET SUIT BOTTOM, FERNMAN AND OTHER APPROPRIATE SAFETY APPARED ALWAYS RICK WITH THE SAFETY (ANYARD AT TIZA-HD TO VOLR FIRERS). READ YOUR OWNERS MANUAL, THOROUGH Y AND ADDIE BY ALL LOCAL, STATE AND PEDERAL LAVA, ADDIR GENERAL OWNERS OF Horde dates eithings served to complete ording sably course to Application and approved bording sably course to Application containing and prevention of America. THE CAB BOX 947-FHECA® to data is Aquatica. (8) Horde Riches Cub of America, TM HFCA® and Pure Performance IM are indemnates of Horde Motor. O., List Recommended for experienced rides 16 years of age and dolds. Be a responsible ride. Permantee, ITV's can be trazed us to provide. For your sably always was a helmat, ge protection and precedure duthing, and rower for peaced surfaces or public mads. Keep in mind that inding local minimal windups or adonal. Honde accomments that all ATV rides state attaining course and east that now of smort all from only in



Christopher Run continued from page 28

long tradition of music. Sam has played "everything but banjo" and he and Jean have always loved attending blue grass festivals. Jean, who had learned piano as a child learned to play guitar from a

television but she knew there were a lot of guitar players. One day someone asked her to hold an upright bass for a moment, and she knew immediately she wanted to play it. She took lessons at James Bailey's music store in Louisa, and eventually became the bass player



Campers enjoy a Fourth of July parade at Christopher Run.


with Girls Nite Out, a popular allfemale touring group. She traveled with the group for twelve years. It has since disbanded

The family (Sam, Jean, their daughters and grandson) remains deeply involved in running the camparound. Fifteen employees assist them during the summer season.

Most holiday weekends are fully booked before the grounds open April 1, and many campers are repeat customers. As a destination resort, Christopher Run eight miles north of Mineral, attracts visitors from Canada and overseas, plus many bicyclists.

Sam's father's advice was sound. With thirty-five years of hard work and dedication, the investment in land has paid off.

For additional information visit www.christopherruncampground.com or phone (540) 894-4774.







Security **Systems** and More!

Residential Security Commercial Security Camera Systems Intercom Systems

Central Vacuum Systems Home Automation Driveway Alarm Systems Automated Gates


Honeywell

Local, Professional, Affordable, (540) 894-5758

Security & Products Dealer www.LakeAnnaSecurity.com

Showroom: 5580 Courthouse Road, Spotsylvania. VA 22551 We can monitor your alarm for \$15 / MONTH! Are you paying too much? We service all brands







Have A Blast...Rent A WÂVE RIDER

- Rent by Day or by Week
- FREE Delivery & Pick-up"
- FREE Tank of Gas & Oil
- Lowest Prices GUARANTEED!

lakeannajetski.com 540.205.9645

Chevrolet

12524 James Madison Hwy., Orange, Virginia

Before You Buy...

Visit The Dealer You Know & Trust!



'08 Impala




SILVERADO THE RIGHT TRUCK

- Large inventory of new Chevrolet Cars & Light Duty Trucks
- No processing fees No additional market adjustment prices
- Non-commissioned sales consultants
- Full service, well stocked parts department

Serving Central VA for Over 62 Years...

Family Owned & Operated 540-672-9500 800-327-3080

We Continue to Offer Exceptional Value In Sales & Dependable Service



We Do It All

- Docks
- Boathouses
- Rip Rap
- Boat Lifts
- Bulkheads
- Locally Owned and Operated

7515 Blockhouse Rd., Spotsylvania, VA 22553

540.273.9157



GRI. ABR. SRE

or http://lakeannacountry.com/ Remember…If It's About Real Estate, ask Kate



RE/MAX Lake & Country 5205 Courthouse Road, Spotsylvania, VA 22553 540.895.9120 ext. 19



KIOTI SCAG WOODS ECHO

Tractor Hill Equipment, LLC

New & Used Tractors • Lawn Mowers & Equip. • Service & Repairs


1770 Mansfield Road, Mineral, VA 23117

Phone: 540-894-8770 Fax: 540-894-8772

Cell: 540-748-0740 Email: bill@tractorhill.net

www.tractorhill.net

34



Custom Built
Boathouses, Docks,
Decks & Seawalls
804.448.9090
RA "Randu" Johnson

There's no Mortgage Crisis at Farm Credit.



For more than 90 years, our customers have relied on us as their local source of custom-tailored financing for:

■ Homes and Estates

lakerandu6@aol.com

- Large and Small Acreage
- Construction and Remodeling
- Refinancing
- Barns, Stables and Other Structures
- Livestock, Crops and Equipment



800-777-8908 www.colonialfarmcredit.com



Call for a free copy of Your Place, our 40 page guide to buying or building a house in the country.



Memories, Events fill days

Orange County Nursing Home and Residents Stay Active



Adele Goodwin, 92, reminences about Lake Anna

By Julie Franklin

36

Even though Adele Goodwin at age ninety-two is confined to a wheelchair, she still enjoys entertaining visitors in her spacious private room at the Orange County Nursing Home. She especially enjoys a visitor who can talk about the Lake Anna region and dairy farming.

The 168-bed Orange County Nursing Home and Home for Adults has been a fixture in the town of Orange since it opened in October 1970. It is owned by Orange County and managed by an appointed commission. The nursing facility has 134 beds in the nursing facility and there are thirty-four adult care residence beds.

A thirteen-year resident of OCNH, Adele is among the residents who come there from Orange, Louisa, Culpeper, Spotsylvania,



Kathy Gardner

"Working diligently to GET RESULTS!"



REMAX LAKE & COUNTRY

5205 Courthouse Rd., Suite C Spotsylvania,VA 22553

e-mail: kathygardner@hughes.net online at: www.lakeanna-propertiesforsale.com

540.535.6439 Cell

540.895.9120 Ext. 29 Office



Madison and Greene counties.

The facility is expanding and changing its name this spring to Senior Living at Dogwood Village. From her window large Adele keeps tabs on the construction of a new sixty-unit assisted living facility that is slated to open in March 2009. The senior living com-. feature plex will individual apartments of varying sizes with kitchenettes.

Adele's husband, Sam, was the first family member to become a resident of the facility, then she moved in when she

needed nursing and assisted living care.

Besides watching the construction progress, Adele stays mentally sharp by reading, watching her favorite game show, "Jeopardy," talking with visitors and participating in the facility's activities.

The homelike atmosphere is immediately noticeable. Visitors feel the warmth of a large, sunny lobby with a glass cage filled with multi-colored finches. It's hard to miss the large golden





SPECIALIZING IN WHOLE HOME RENOVATIONS

Design/Build • Additions Custom Homebuilder/ Remodeler Basement/Attic Finishing Kitchen/Bath Remodeling

(ATTENTION TO ALL DETAILS)


"I handle every job as if it were my own personal project." - Jeff Owen

804.264.1271

Call For a Tour of Our Model Home

- IEFF OWEN

Licensed/Insured • Contractor Class A#2705 037844A



retriever walking down the hall with its master, too. Staff members speak cordially and interact with smiling residents.

Another resident, Doris Waugh, is the driving force behind resident projects that include an annual spring community yard sale. According to Doris, the administrator "closes off the parking lot and we rent space to people in



the community." The resident-organized sale, supplemented by raffles, silent auctions and cakewalks, has raised several thousand dollars for the children's unit at the University of Virginia Hospital.

As if that isn't enough, Doris has competed several times in the Mrs. Virginia Wheelchair Pageant and has brought home second-place honors!

For all residents, life in a nursing home represents change from their earlier lives of work and/or raising a family.

Adele recalls her former life on a dairy farm near Lake Anna. She has stories to tell about raising animals for 4-H (which is how she met her husband of fifty years), and the later construc-

Nursing home continued on page 40

COUNTRY

Heating and Cooling, Inc.



Certified

American Standard

Only heating and air conditioning dealers with a total commitment to excellence in every aspect of their business from helping you select the system you need to installation and on-going service and supportcan display the Customer Care Dealer Badge

Quality Products Dependable Service

www.amstd-dealer.com/country5015 540.872.4379 Louisa 800.550.4379 Toll Free chchvac@gmail.com

18064 Jefferson Highway, Montpelier, VA 23192



... Senior Discount Available

American Standard

We Service Most Makes and Models"

GOLF CARTS? YEAH. WE GOT 'EM!





LAKE ANNA GOLF CARTS

Sales · Service · Repair Serving Lake Anna and **Surrounding Communities** 540-894-4455

www.lakeannagolfcarts.com

Little River Lawn Service



Residential & Commercial

Mowing, Trimming, Clean-up Mulch, Seeding, Fertilizing

> Bill Dunham, Owner Registered and Insured

540-872-5033 oll Free 1-866-449-6400

Locksmith Link



Louisa, VA 540-894-4198

Auto • Residential • Safes Commercial • Lockouts Computer Program Auto Keys Safecracker • Keyless Remotes

Fred Link CLS, RST, CJS

Nursing home continued from page 38

tion of the lake.

hundred One acres Goodwins' farm near Kirk O'Cliff Church on Route 612 was submerged when VEPCO created Lake Anna to cool the nuclear reactors at the North Anna plant. Adele's son, Robert, continues to run a dairy on the same far. She recalls that although many property owners took whatever VEPCO offered, she and Sam successfully took their case to condemnation court to get a better price. Adele appreciates beauty of the lake, but has never taken a boat ride on it

She was raised on a farm near Post Oak, and as a child raised her own chickens. She also learned to milk and proudly added her cup of milk to her father's bucket. Sam grew up on another Spotsylvania County farm.

Adele claims the secret to a good, long marriage is "not wanting to change." But, asked what she would change in the world now if she had the opportunity, she said, "Well, I guess I would have to change everything!"


Adele vividly recalls her membership Kirk O'Cliff Presbyterian Church. Although raised a Baptist, she joined her husband's church, where they raised four children. She fondly remembers the small church as having the "beauty of simplicity. She said the church originally was "on a high bank of the North Anna River," and was "taken down brick by brick" and moved to its present location about one hundred years ago."

Adele and other residents stay busy thanks to visitors and activities at the center. The activity calendar is full for both nursing and assisted-living residents. There are church services.



bingo, manicures, exercise, and outside entertainers. Among the events on the calendar is the recognition of staff. OCNH honors staff members each month for their service. Forty have worked at the facility for more than twenty years and sixteen have more than ten years of service.

Visitors and volunteers are important additions to quality of life of residents in a nursing facility, and Orange County Nursing Home encourages both. Contact Patty Talley, director of customer and consumer Relations. at (540) 672-2611 or visit the facility at 120 Dogwood Lane, Orange.



Orange County Nursing Home

の200年1-26

J&N CARPENTRY


Nathan Panther

540.872.2729 Office 540.894.3012 Cell

Locally Owned/Operated/ Class A Contractor

ADDITIONS GARAGES LOG HOMES . NEW HOMES

NEW CONSTRUCTION



U.S. Post Offices

Bumpass Post Office

Route 618 Bumpass, VA 23024 540.872.7095

Louisa Post Office

204 W. Main Street Louisa, VA 23093 540.967.0691

Mineral Post Office

420 Mineral Avenue Mineral, VA 23117 540.894.4410

Orange Post Office

129 W. Main Street Orange, VA 22960 540.672.3636 **Partlow Post Office**

2920 Partlow Road Partlow, VA 22534 804.448.2289

Spotsylvania Main Post Office

7420 Brock Road Spotsylvania, VA 22553 540-582-3752

Thornburg Main Office

5314 Mudd Tavern Road Thornburg, VA 22565 540-582-5622

Unionville Post Office

23209 Village Road Unionville, VA 22567 540.854.4927





THE DUNN TEAM

at ReMaxilake & Country

Listing Specialist BETTY DUNN (540) 273:8258

Class A Building Contractor VANCE DUNN (540) 273.8257


Buyer Specialist LIZWILSON (540) 226.6475

Administrative: MELISSA POTTER

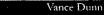
Call Us Today. We're at Your Service!

5755 Courthouse Road, Spotsylvania, VA 22553

www.lakeannahomes.com www.spotsylvania-homes.com 540.895.5855 TEAM OFFICE



- Custom New Homes
- Home Planning & Design
- · Customized Floor Plans
- Building Site Evaluation
- B.S. Building Construction Management, BYU



Class A Contractor

Office: (540) 895-5855 Cell: (540) 273-8257

www.lakeannahomes.com





Suzukl recommends that any ATV over 90cc for 16 years and older.

good times roll.









KAWASAKI & SUZUKI

TON HIGHWAY UNIONVILLE , VA 22567-2314

540.854.8800

EMAIL: VILLAGEFEED@VERIZON.NET

EDICATED ON RT, 20 IN UNIONVILLE, VA: JUSTICVER 1/4 MILE WEST OF THE INTERSECTION OF RT, 20 & RT, 522 IN GRANGE



NEW STORE

62-C Waterloo Street Warrenton, VA 20186 (phone) 540.347.2815 (fax) 540.347.4242

110-A Berry Hill Road Orange, VA 22960 (phone) 540.661.0000

(fax) 540.661.3530

A Full Retail Store Offering Sundance Spas Pool & Spa Chemicals

Inground & Above ground Cleaners Solar & Winter Covers Toys, Floats & Goggles Pool Equipment & Supplies



Services Available


Pool Openings & Closings Weekly/Vacation Service Pool Equipment Repair Liner Installation

571-A James Madison Hwy. Culpeper, VA 22701 (phone) 540.825.5645 (fax) 540.825.5433

E-mail: info@paynepools.com








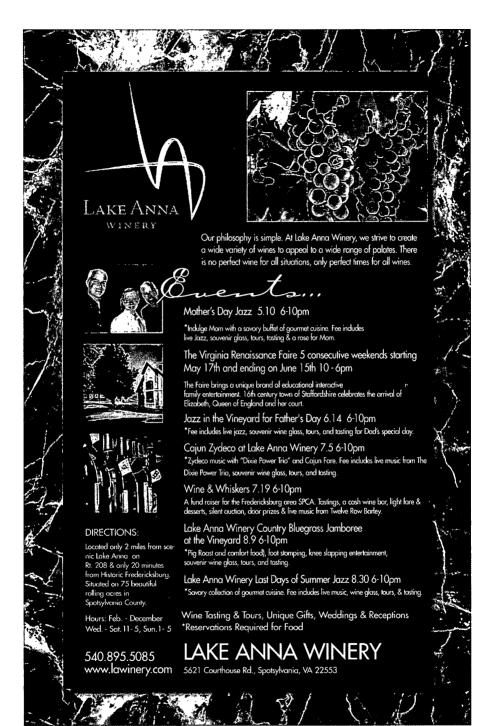




STINGRAY POWERBOATS







Fire and Rescue Services

Louisa County

Louisa Fire Department: Co. #1 300 East Main Street Louisa, VA 23093 540.967.1330

Mineral Fire Department: Co. #2 201 East First Street P.O.Box 274 Mineral, VA 23117 540.894.5660

Bumpass Fire Department: Co. #3 96 Belsches Road P.O. Box 158 Bumpass, VA 23024 540.872.5404

Mineral Rescue Squad 203 First Street P.O. Box 534 Mineral, VA 23117 540-894 4678

Lake Anna Rescue Squad 300 Bumpass Road P.O. Box 101 Bumpass, VA 23024 540.872.5274

Louisa Rescue Squad: Rescue Land P.O. Box 1777 Louisa, VA 23093 540.967.1800

Spotsylvania County

Courthouse Fire Department Company #1 9107 American Legion Drive Spotsylvania, VA 22553

Brokenburg Fire Department Company #2 11700 Volunteer Lane Spotsylvania, VA 22553 Partlow Fire Department Company #3 3221 Partlow Road Partlow, VA 22534

Belmont Fire Department Company #9 Belmont Road (Rt. 719) Spotsylvania, VA 22553

Courthouse Rescue Squad 8711 Courthouse Road Spotsylvania, VA 22553

Brokenburg Rescue Squad 11701 Volunteer Lane Spotsylvania, VA 22553

Belmont Rescue Squad Belmont Road (Rt. 719) Spotsylvania, VA 22553

Orange County

Mine Run Fire Department 31077 Old Plank Road Mine Run, VA 22568





AUTO · HOME · BUSINESS

- We Fit It Fast Free Estimates
- · Auto glass Repairs and replacements
- Mirrors-Windows-Patia Doors
- · Free Mobile service to your home or business
- Fast & Friendly Expert Installations
- All Major Insurance Accepted!
- A Full Service Glass Shop!
- Customer email: brinns@mail.alassdr.com

24-HOUR EMERGENCY SERVICE

Formerly Known as Cherrydale Glass Co.

www.glassdoctor.com









We fix your panes!



LOUISA - LAKE ANNA

540-894-0172

TOLL FREE

866-838-4527

ORANGE

540-661-1131

FREDERICKSBURG

540-834-4560

What's in your water?



TOTAL WATER MANAGEMENT FOR YOUR HOME OR BUSINESS

Featuring Kinectico non-electric water softeners, filters and drinking water systems

- Demand Operated
- · Chemical Free Solutions
- Adjusts Automatically
- No Electrical Components
- NSF Certified Products
- No Timers to Set
- Service Available On Most Major Brands

- · Leading Technology
- Minimum Maintenance
- 10-Year Warranty
- Free On-Site Water Analysis



www.kinetico.com


Check out our website at www.h-two-o.com

Orange Culpeper 540.672.1661

Mineral 540.872.0310

Charlottesville

540.829.0621 434.975.4426 Farmville 434.392.1818 Toll Free 877.975.4426



SERVING LAKE ANNA FOR OVER 20 YEARS

Your area's HAIRIDWOOD*LAMINATIE*

CERAMIC *CARPET & VINYL Specialists

540.972.2600 JKCARPETSING.COM







MFI Boat and Pontoon Trailers for Sale Painted and Galvanized

New Products From HI-TECH Aluminum I Beam Pontoon Trailers Catamaran Trailers Now Available

Dealers Wanted Nationwide for Both Mfars

kienterprisesllc.com 804.263.8171 trailerman1966@gol.com



Water Problems

... are our business



- Filters
- Water Tanks
- Trenching
- Well Abandonments
- Water Pumps
- Well Drilling Contracts
- Constant Water Pressure System
- On Site Water Test
- Whole House Water Treatment Systems

Owner Richard M. Hanley Serving Louisa & Surrounding Counties

540.872.03

Class B WWP 2705-11241 VA Certified Master Water Well Systems Provider 2719000090






3D /A\ \\/A\(C/A\

Look on page 84.

Service 7. Days. A. Week



Lumber & Treated Lumber Plumbing / Electric Paints & Tool Rental Complete Hardware Selection and The Usually Hard To Find


SHARP WORKSITE A

Serving Louisa County and Surrounding Areas

www.jspurcell.com

138 West Street, Louisa, Virginia





Frequently Asked Questions About Lake Anna Living

How do I know what houses and land are available? Where can I find a lot that doesn't cost a lot? What's the housing market like now and where is it going? When does remodeling make sense?


Where is a designer who will listen to my ideas? Do I want a custom home or something pre-planned? Where's the best place to build on my iot? How long will it take? How much will it cost?

> ARC. TEK HOMES

> ARC-TEK REALTY

9942 Kentucky Springs Road Mineral VA 23117 540 894-8304

For information and a gatlery of ArcTek Custom Homes, go to arctakontine.com
To learn more about real estate in the area, go to arctakonativ.com





Underground Sprinkler Systems, Landscaping, Erosion Control, Landscape Lighting, Sidewalks, Retaining Walls, Grading and Hardscaping (Sidewalks & Patios)

540.854.7000 evergreenservicesva.com

54



Ultra Touch Landscaping, Inc.





Sales | Parts | Service



Husqvarna Dealer Briggs & Stratton **Curtis Snowplows WR Long Implements Stone Pavers and Gravel**



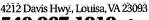




- Final Grading & Seeding • Cleaning & Brush Clean Up

Driveways & Rough Grading


- Sea Wall & Rip Rap
- Patio & Walkways



540.967.1919 phone 540.967.5501 fax

ultratouchlandscaping.com






Make a Splash wit



Proven BEST Sales & Service at Lake Anna
Now at









Ready for a distinctive change?

Building corragestyle homes in Orange, Louisa, Goochland, Flanover and Spotsylvania.

Over:25 years of design and build experience



Southern IMAGE Design Builders 540 872 5900



www.SouthernImageBuilders.com

Refuse & Recycling Centers

Louisa County Recycling Centers

540.967.0401 Mon. - Sat. 8 a.m. to 6 p.m. Sunday 10 a.m. to 6 p.m.

Buckner

1947 Fredericks Hall Road Rts. 609 and 618 Bumpass, VA 23024

School Bus Road

971 School Bus Road Rt 767 between Rts 33 and 22 Louisa, VA 23093

Wares Crossroads

5329 Zachary Taylor Highway Rt 522 just north of Rt 208 Mineral, Va 23117

Louisa County Landfill

Mon. - Sat. 8 a.m. to 4 p.m. 807 Morefield Rd Mineral, VA 23117 540.894.5390

Spotsylvania County

Hours are 7 a.m. to 7 p.m.

Belmont

Located at 7124 Belmont Road (Rt 719) adjacent to the Belmont Community Center and Belmont Fire and rescue Station.

Livingston Landfill

Route 602, Massey Road 540.895.5030



LLOYD'S

Real Estate and Appraisal Service

Farm Home Land

Certified General Appraiser & Real Estate Broker

"In Business since 1955"

(540)967-0168 or (800)632-0168

lloydsre.appraisals@verizon.net

Authors! Thinking about publishing?

We do editing, typesetting, cover and page design, and printing.

Novels, nonfiction, poetry, inspirational, family histories, children's and young adult.

Long runs or as few as 100 copies, color or black & white.

Tabby House

Call (540) 894-8868 or visit www.tabbyhouse.com.





SOUTHERN STATES

ORANGE MADISON COOP

For All Your Yard Needs!

Lawn & Garden Farm & Home Wild Bird Equine Petroleum Products

LOUISA

540.967.0225

ORANGE

540.672.2977

MADISON

540.948.5671

CHARLOTTESVILLE

540.967.2366

southernstates.com

Brands you trust. People who know.

The Fabric Hut & Gift Gallery

"Central Virginia's Favorite Store"

SPRING OPEN HOUSE

Fri & Sat May 2nd & 3rd 9-5

Register for \$ 100 gift certificate 20% off all purchases (except old glassware) Homemade Goodies

Just in Time for Mother's Day

103 E. Main Street, Louisa, VA 540-967-1630

WE'RE YOUR Neighbors, Friends and Business Partners

At Bank of Louisa, we know our customers & our community. Come see how easy it is open or transfer your account and return to service that is truly Community Banking!

and WE'RE HERE TO HELP.

24 Hour ATM

www.bankoflouisa.com



217 East Main Street 540.967.5900 540.967.1200 fax

Mon.-Thurs. 9am-5pm Fri.-Drive Thru open til 6pm Fri. 9am-6pm Sat.9am-12Noon

BankofLouisa.com

*Bank of Louisa, division of TransCommunity Bank, N.A.

State Farm®

Providing Insurance and Financial Services
Home Office, Bloomington, Illinois 61710



Agent

405 East Main Street, Louisa, VA 23093 Bus. 540 967 0465 Fax 540 967 2105 Toll Free 877 289 1692 Res. 540 967 0487 24 Hour Good Neighbor Service®









Just in time for planning your new home.

The newest Lindal Planbook is the perfect inspiration for your dreams both big and small. Enjoy exploring each unique home knowing every Lindal includes a lifetime structural warranty.

- 282-page hardcover book with 90+ floor plans
- Over 500 color photos & illustrations
- Invaluable home planning information

INDEPENDENTLY DISTRIBUTED BY:

Cedar Crest Enterprises, Inc. 1818 Page Road Powhatan, VA 23139 866-411-1620

www.lindal.com/cedarcrest



CEDAR HOMES





Gral a map and go


Daytrips from the lake offer fun adventures

Bv Julie Franklin

Whether your pleasure lies in the seventeenth or twenty-first century, you'll find rewarding day trips from Lake Anna. Within a few hours' drive, you'll find shopping, hiking, historical sites, vineyards, Civil War battlefields, art and antiques. You can plan trips along highways or quiet country roads where you can revel in the beauty of Central Virginia. Here are some trip ideas:

Start with history. Many Virginia

natives can recite chapter and verse the Commonwealth's history, beginning with settlement of the first English colony at Jamestown in 1607. Why not see it for yourself! Historic Jamestown makes a great daytrip with stops along the way. Here's one route that involves a great lunch stop. Make a dogleg around Richmond to reach Route. 460 E. at Petersburg. After driving about twenty miles, stop for lunch at Wakefield's Virginia Diner, a landmark



since 1929. Enjoy Brunswick stew and "real" Virginia ham biscuits. Back on the road, Route.31 takes you to the Jamestown-Scotland Ferry, a free fifteen-minute ride across the James River to Jamestown. The hours spent visiting the Archaearium, an amazing new museum, and archeological digs at Jamestown are well worth the drive. (Visit www.Roadfood.com and www.jamestown2007.org for more information.)

Visiting the Williamsburg area could likely turn into several trips. You can literally skip down Route 5 east of Richmond to Williamsburg and visit eleven ante-bellum plantations. Shirley was built c. 1738 by the John Carter family. Berkeley was the site of the first official Thanksgiving celebration in 1619 and is the birthplace of President

William Henry Harrison. Sherwood Forest Plantation, built in 1780, was the retirement home of John Tyler, who purchased it while he was president. (jamesriverplantations.org)

Other plantations within an easy drive of the lake include Montpelier in Orange County (home of the fourth president, James Madison), Belmont in Fredericksburg (home and studio of nineteenth-century artist Gari Melchers) and Belvedere (outside Fredericksburg), built in the 1760s by Col. Willaim Dangerfield on the shore of the Rappahannock River.

Nearby cities of Richmond, Fredericksburg, and Charlottesville have hidden gems to explore.

In Richmond, make a point to drive down Monument Avenue (after all, Richmond is called the "City of





13372 Shannon Hill Road, Louisa, VA 23093 540.894.5253 www.coopervineyards.com January - March Friday - Sunday 11-5 April - December Daily 11-5

Monuments), and spend an afternoon at the Virginia Museum of Fine Arts. trips to Other day should Richmond include the Louis Ginter Botanical Gardens (and lunch in the tea room) or to Maymont Park and Gardens, and maybe have lunch at the Strawberry Street Café in the historic Fan District Shockoe Bottom and Carytown offer lots of little restaurants and shops. Or you might like to visit the Edgar

Allan Poe museum, or the
Civil War Museum.
There are lots of walking paths near the
downtown.
When en
Charlottesville is the
destination, the
most popular places
to visit are

Monticello, home of Thomas Jefferson, Michie Tavern for lunch (State Route 53, off U.S. 29 S. from Charlottesville) and the University of Virginia, which Jefferson designed and founded. The Charlottesville area also is home to the McGuffey Art Center, the University of Virginia

There's opportunity here



We'd like to introduce ourselves. We're BB&T.

223 Mineral Avenue, Mineral, VA 23117 540-894-5411

BANKING INSURANCE INVESTMENTS

©2007 BB&T. BBT.com. Deposit products are offered through Branch Banking and Trust Company, a Member FDIC and 🙆 Equal Housing Lender. Only deposit products are FDIC insured.



Art Museum and two other homes of distinction: Ash Lawn, home of President James Monroe, and Poplar Forest, Thomas Jefferson's retreat home.

Two other magnificent homes not to miss in the Central Virginia area are Tuckahoe (built in 1733) Plantation in Goochland County, boyhood home of Thomas Jefferson, and Agecroft Hall in Richmond. Agecroft is older than Tuckahoe. It was constructed in England in the fifteenth century. In 1925, the home was sold at auction and Richmonder Thomas C. Williams had it moved piece by piece and reconstructed in Richmond's Windsor Farms.

Maybe outdoors activities are more to your liking. In Fredericksburg, touted as "the most haunted city per capita," you can choose a ghost tour. Or take a

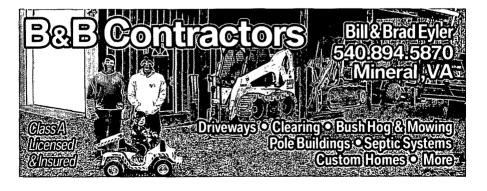
trolley or carriage to see historic sites.

From Scottsville, you can go rafting on the James River. It's an easy jump on the famed Appalachian Trail just west of the lake area. Lake Anna State Park has also trails and recreation for the entire family.

There many Civil and Revolutionary War battlefields near Lake Anna, including Trevilian Station, Spotsylvania Court House, Kelly's Ford and Brandy Station, Cedar Mountain, Wilderness, and Marye's Heights Fredericksburg. A great guide to the battlefields is found on www.nps.gov, the National Parks Service Web site.

No fewer than thirty-one wineries are located within about a two-hour drive of Louisa, including several in our own backyard.

Check www.virginiawines.org for a









Class "A" License 40.894.466

On-site Written Report by a Qualified Inspector





Representing Buvers and Sellers Since 1987

9942 Kentucky Springs Rd., Mineral, VA 23117

OLIVIA H. RYAN Broker/Owner

ABR, CRB, GRI, CHMS



(540) 894-0445 FAX (540) 894-4777

valere@mris.com www.valererealestate.com



complete listing, hours, tasting times and directions. Many vineyards host special events throughout the year.

On a pretty spring or summer day, take a road trip north on Route. 522. Culpeper offers terrific places to eat and lots of shops, including for antiques. Continue through Culpeper past beautiful farms and lovely estates to Sperryville, one of the most eclectic shopping destinations in the state. You could have lunch at the Thornton River Grill, or go on to Flint Hill and eat at The Public House or Griffin Tavern. Be sure, though, to stop at The School House stores in Sperryville and visit the shop named "Antique Tables Made Daily."

There are also attractions in our backvard. Guided tours are available of the North Anna Nuclear Power Station for school groups and there is an animated tour on line at the North Anna site. Louisa and Mineral have interesting historic museums, and you won't want to miss the James Madison Museum in Orange or the Exchange Hotel Museum in Gordonsville.

Families will also enjoy a day trip to Paramount Kings Dominion amusement park, where there is an African Safari tour in addition to exciting rides. The Virginia Discovery Museum in Charlottesville offers hands-on experiences for children, as do the Children's and the Virginia Science Museum in Richmond, Another attraction not to miss is the Metro Richmond Zoo in Chesterfield County.

Whatever your pleasure, Central Virginia ofters a wealth of daytrip destinations from the Lake Anna area. Browse through the Internet for ideas, or ask your neighbors for their best ideas.

AUTO I HOME I BUSINESS I BOAT I BONDS I LIFE L'HEALTH L'ANNUITIES I DISABILITÝ



Russell Greene 33-Years Experience Manning Woodward 28-Years Experience Justin Woodward 3-Years Experience Steve Miller

REPRESENTING Erie, Foremost, Progressive, Travelers, Loudoun Mutual, Mercury & Integon

REPRESENTING Erie Family Life, Ohio National, Indianapolis Life, Clarica, Anthem, Fortis, Qualchoice, American General, Southland Security Life of Denver

TOLL FREE 877.888.9511 | LOCAL 540.967.1111 | WOODWARD-INSURANCE.COM | LOUISA, VA



North Anna Nuclear Information Center

1022 Haley Drive, Mineral, VA 23117 540.894.2029

Take a guided tour of the Learning Center

Discover our interactive exhibits, movies and literature

Visiting Hours: Monday-Friday 9-4pm Closed Holidays



Established 1994

Licensed:

540-894-8155

www.HomeCareVa.com
Residential &
Commercial

Cleaning

Bonded Insured

\$15 OFF First

First Cleaning

Free In-Home Estimate





Pamela Brooks President

Real Estate Settlements

Title Insurance

Louisa Office

Serving Spotsylvania & Surrounding Counties

310 East Main St., P.O. Box 276, Louisa, Virginia, 23093 www.louisatitle.com e-mail: info@louisatitle.com

ph. 540-967-1656 fx. 540-967-2642



Meet the Artists



It's a real pleasure designing for Lake Anna Connections Thanks Bill & Martie!

Meredith Hancock, — Graphic Designer




I enjoy it too! Thanks Bill & Martie!


Amy Lloyd, Graphic Designer












"Over 30 Years Experience Specializing in Window Coverings and Home Furnishings."

PECOPATING ON A SHPESTRING

540-872-6970 www.DecoratingOnAShoestring.info





Boat Detailing • Boatel • Shore Store • 108 foot Launch Area Floating Fuel Docks • Boating Store • Covered Boat Storage

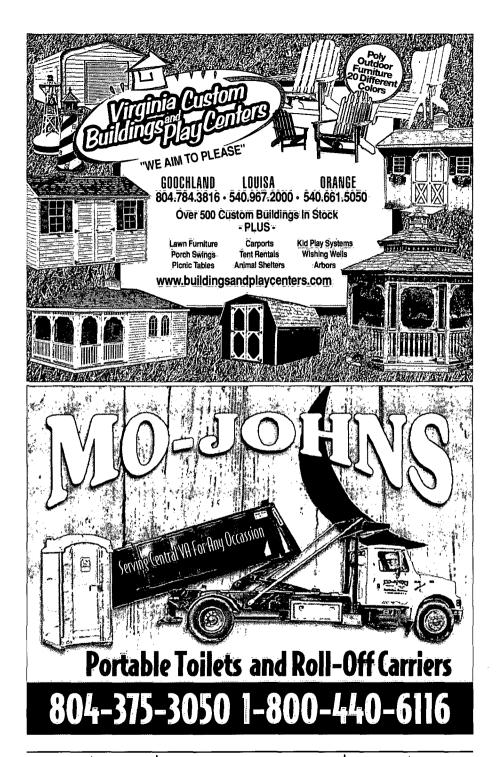
WATERCRAFT SALES & SERVICE PONTOON & WAVERUNNER RENTALS

Picnic Area • Pump Out Station • Fishing Guides • Wet Slips Waterfront Pavillion
 Fishing Tournaments





18721 Anna Point Lane, Mineral, VA 28117 www.aaaapoiat.com





Pop Pop's Fishin' Line

By Pop Pop Hamilton

Here we are with spring in the air and the lake warming up. That means it's time to go fishing! Do you have children at home or are the grandkids coming to visit for the weekend or for the summer? I hope you'll take them fishing,

particularly if it is the first time. Even if you aren't a fisherman or fisherwoman, it is a great opportunity to spend some quality time with the kids.

How old should a child be before you introduce them to the sport of fishing? Children as young as three years old

can have a wonderful time, particularly if you plan ahead to make it fun and pleasurable.

What about equipment? For the real young ones it makes sense to stop by your local retailer and pick up a "Snoopy" rod-and-reel combo or one of the Disney line of children's rods and reels. The kid-sized will be just right, and shouldn't hurt your wallet very much. For the older child, I suggest you make a minor investment and buy a little better set, such as a Zebco 33 or a Johnson Century spin cast outfit. These are very easy to use, generally come spooled with line, and may even have a few hooks and bobbers. Once you master their use, make sure that you show your youngster how to use it. It gives them a real sense of accomplishment. You may need to buy a few hooks, lead weights and bobbers or floats. Not a major investment on your part and the equipment will last many, many years. It also becomes their fishing pole and not Daddy's Mommy's. Fishing equipment is always a good birthday, Christmas or specialoccasion gift. I know I always like to get new gear. Here are tips for happy fishing with kids.

Make your first outing relatively short; don't plan to stay for an entire day. Remember, a child doesn't have a long attention span and can quickly become restless and bored. Make sure you take drinks and snacks, and maybe a little toy for the real young ones to might make the outing more enjoyable.

Don't expect the child to become a professional the first time out. Make sure that you take them some place



Northern Virginia Title & Escrow, Inc

The Most Professional Real Estate Settlement Service Available

- Attorney Owned & Operated
 - IRS Section 1031 Exchanges
 - Real Estate Settlements
- Title Insurance Construction Loans
 Settle at Lake Anna or Vienna Office

www.nvte.net

Lake Anna 540.895.0320



Well Drilling • Pump Installation & Service Water Filtration & Purification Systems Trenching & Grouting Services


540-872-0304

www.clearwaterdrilling.net









where they will catch fish. Start with pan fish, such as sunfish or bluegills, because they are easy to catch. You can find them along the shoreline at your common area boat dock or even at dock areas at the local marinas.

Children really enjoy using live bait. Dig up worms or buy some at the marina or convenience store. Small minnows are also a great bait to use and the little ones will like looking at them swim around in the bucket. Let him or her cast the bait into the water.

Fishing success is what you make of it. It doesn't matter if you catch any fish as long as you have a good time and share time, a laugh or even a cry. These are memories that you and your child or grandchild can share for the rest of your lives. Oh yeah, make sure you take the camera. Take lots of pictures so you can show them to the rest of the family and friends. Isn't that what grandparent's refrigerator is for?

Whatever you do, make sure you take your patience with you. Take the time, without becoming mad or impatient, to help and show the kids how to do things. If and when children make mistakes, and they will, remember how it was for you when you tried to learn something new. They will learn from their mistakes so make it a point to tell them how good they are getting at fishing.

If they are catching fish, but it is getting close to the time to go home, you need to tell them it's time to go so they will leave with wanting to come back and catch more. Keep that interest alive.


Safety is always a top concern. Children should wear a life vest any time they are around the water. The vest should be snug but not too






Pop Pop's granddaughter Molly Lloyd.

tight. Even if you are not in a boat, but are near the water, please make sure the children are wearing a vest. Don't forget the sunscreen as the hot sun can burn skin in a very short time on the lake. Generally the best times to fish are







early in the morning or late in the afternoon when it is a little cooler.


While your children may never go on the pro tour you have introduced them to an outdoor sport and activity. It takes them away from the TV, the video games and all the other things that keep them in the house. Get them outdoors to enjoy a sunrise or even a sunset. Take one of your child's friends along and teach them also. Remember that any person over the age of 16 years must have a current fishing license.

Our grandchildren are now old enough, ages 2 and 3 years and they will enjoy going fishin' with Pop Pop. I already have all the fishing gear they need and Leven think Grandma will let me buy even more. You can never have enough fishing equipment!

Enjoy!







"Espresso is to coffee as Vectra is to deck boats."

Lake Woods

MARINE & SERVICE PLAZA

Vectra Boat Dealer Honda - Mercury Mercruiser Dealer New & Used Boat Sales & Service

540.972.3740

3281 Germana Hwy., Locust Grove, VA 22508

1 Mile West of Lake of the Woods on Rt. 3



Semi-Private / Public Welcome 18-Hole / Par 72 Open 7 Days a Week

Excellent Course - Friendly Staff

540-967-1889

Practice Facility
Private Lessons

TANYARO



Memberships NOW AVAILABLE

V AVAILABL Clubhouse

Restaurant & Bar Area
Tennis Courts
Swimming Pool

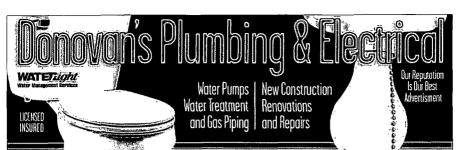
404 E. Main Street Louisa, VA

\$5 Off Green Fees
When You Mention This Ad



Call For Details

540-967-1117



540-894-4300 | **24-**Hr. Emergency Service Available | 540-894-4300



Animal Medical Center of Louisa

Dr. Kristine F. Jones Dr. John D. Bandes

540-967-3132

4494 Davis Hwy., Louisa, VA

Route 22 between Louisa and Mineral

12521 James Madison Hwy. Orange, VA 22960

RIDGEVIEW NEW HOLLAND



540.672.4900 www.ridgeviewnh.com

Louisa Lawn Care

Mowing • Trimming • Seeding • Mulching Fertilizing • Bush Hogging • Stump Removal Plant Trees • Take Dead Trees Down Gutter Cleaning and more...

Office 540.967.5490 Cell 540.748.5501



Remote Closings Available Professional and Courteous Service We Serve All Counties in Virginia

Serenity Settlements, LLC

2332 NEW BRIDGE ROAD, MINERAL, VA 23117

540.894.9631 Phone or 540.894.9308 Fax

—www.serenitysettlements.com_



BÒAT SALÈS TRAILER SALES RENTALS STORAGE 5 LAUNCH RAMPS PARTS SERVICE TACKLE SHOP LÍVÉ BÁIT PICNIC AREA GAZEBOS GRILLS FUEL AVAILABLE

www.SturgeonCreekMarina.com LAKE ANNA, VA

പിത്വന്ത്യത്തെ. EVITRUDE

MONDA

MERCURY

S107 Countions Rd Spotsyviania, VA, Hwy 2003, 12mil W of 1495, 6 mil N of Rt. 522



Ve build homes, not houses!

"Dream

Builders"

Licensed and Insured

Family Owned & Operated

References Available All Work Supervised by Owner Custom Remodeling

www.twsbuilders.com e-mail: tws_bldrs12@verizon.ner

Let Us Specialize In Your New Beginning.





OFFICE LOCATIONS:

17485 Richmond Turnpike Milford • 804-633-9778

18020 Jeff Davis Highway Ladysmith • 804-448-5161

At Lake Anna!

-Land and House Packages Available!

www.ghwatts.com

New Locations!

KELLER WILLIAMS OFFICE 302 Westwood Office Park Fredericksburg + 540-735-2088

MODEL HOME 19435 Jeff Davis Highway Ladysmith + 804-448-8144



Other Services:


- Excavating
- Drainfields
- Plumbing
- Service Work
- Concrete
- Additions
- Garages













8150 Leesburg Pike, Suite 901 Vienna, VA 22182 **703-790-0803 Phone 703-356-5639 Fax** 3020 Hamaker Ct., Suite 503 Fairfax, VA 22031 **703-698-1727 Phone 703-698-7043 Fax**

Let our professional staff help with all your eyewear needs.



Fireworks on Lake Anna

July 5th 9:15pm

Rain date is the following Saturday

The show will be held on Dike 2, which allows both the public and private sides of the lake to view it by boat.

LACA asks for donations so that the show can continue year after year.

If you would like to make a contribution, it would help insure that funds are available to keep offering the show at the lake. Most donations are between \$25 and \$100. LACA will send you a. "Fireworks Supporter" sticker as a token of appreciation for your support.

Please make checks out to LACA Fireworks Mail to:
LACA Fireworks

PO Box 17

Mineral, VA 23117



Springtime Boat Preparation

The following checklist will serve as a basic guide for performing the annual preparation on an outboard powered boat. Some items may not be applicable on your type of watercraft.

General

- Do a general all around inspection and cleaning of the deck, hull and topside using a mild detergent.
 - Apply a coat of good quality marine

wax.

Clean and polish all metal.

- Clean and inspect canvas, covers and bimini top.
- Clean and inspect bilges and through hull fittings.

Check all fittings are secure.

 Lubricate all hinges, latches, etc with the best corrosion inhibiting lubricant you can buy.

Hull

• Check for abrasions, scratches, gouges, etc., and repair them.

Check swim platform and ladder.

 Check transducers, pitot and through hull fittings.

Electrical Systems

 Check battery water level and recharge battery.

Check terminals for corrosion and

clean and lubricate.

• Discard wing nuts and use lock nuts and washers on terminals.

• Inspect all wiring for corrosion and insulation damage. Clean, repair or replace.

Test gauges and all electrical / electronic equipment for proper operation.
 Check for spare fuses.

Safety Equipment and Tools

- Sound signaling device such as whistle or horn.
- Distress signals hand held flares, smoke, aerial flares, etc. Check expiration



dates

 Check life jackets and throwable rings, cushions, etc.

Check fire extinguishers and recharge

/ replace if needed.

Check first aid kit and replace any used supplies.

Check compass and navigation lights.

 Check onboard toolbox to ensure the tools you may need are in it and stay there throughout the season.

Engines / Fuel Systems

 Change engine fuel filter and filter / water separator element.

Check and change engine zincs, if

needed.

Replace spark plugs.

- Check plug wires for wear and cracks.
 - Change and fill lower unit gear lube.
- Inspect fuel lines, primer bulb and connections for leaks.
- Lubricate and spray all moveable parts.


Check prop for dings and bends.

 Check steering and control cables or power steering system and fluid.

Check power trim and tilt system and fluid

ına nula.

 Add a quality fuel stabilizer to the fuel tank.



EASY RESERVATIONS

1.BOOKING YOUR RESERVATION

Whether you prefer the ease of booking your reservation online or the personability of a phone call, we are happy to provide you with easy and efficient means to make your vacation plans.

2. CONFIRMING YOUR RESERVATION.

Once your reservation has been placed, you will receive a lease agreement electronically or by mail. Your signed lease is due back to our office within 10 days of booking along with your initial payment, half of your balance

3. YOUR FINAL PAYMENT.

The remainder of your balance is due 45 days prior to your arrival.

CHECK-IN & CHECK OUT TIMES

1. CHECK-IN IS 4:00-5:00 PM

All efforts are made to have homes ready by check-in time. Please call for instructions.

2. CHECK-OUT IS 10:00 AM FOR ALL HOMES

Keys should be returned to your check-in office by 10:00 am. Departure instructions can be found in the Guest check-in package provided to each guest upon arrival. Directions to Dockside may be found on individual websites or calling the realty office.

84

GENERAL AMENITIES AND POLICIES OF VACATION RENTALS

PROVIDED EQUIPMENT

All properties are equipped with refrigerators, stoves, and are furnished with dishes, glasses, eating and cooking utensils, coffee pot, toaster, can opener, television, bed spreads and pillows. Each property is privately owned and furnished to reflect the tastes of the owner. Dockside Realty cannot be responsible for statistical or typographical errors or changes of equipment or furnishings made by owner.

AMENITIES

No linens in the rentals are provided. Tenants shall furnish detergents, paper products, trash bags, toiletries, and food items.

PETS

A pet fee must be paid. Pets are only allowed in pet friendly homes.

GRILLS All units have either propane or charcoal grills.

FAMILY GROUPS ONLY

The occupancy of all rental units is limited to family groups only. No sororities, fraternities or non-chaperoned groups allowed you must be 24 years of age or older to make a reservation. Photo id is required at check-in.

AVAINARIE REELEVENOM DOOGREEDE REALEVA



HOUSE NAME & LOCATION BUSBEE POINT · 4BRs, 4½BAs, 2 Master Bedrooms: 3Q, 2 Pyramid HOME INFORMATION TV/DVD/VCR/SAT/Stereo Washer/Dryer, Gas Grill, Gas Fireplace · No Smoking, No Pets, Deck Furniture Available **AMENITIES** Other Amenities: Game Room, On-Site Launch Ramp Screened Porch at Dock and House, Hot Tub, Outdoor Shower WATERFRONT DOCK ACCESS

PRIVATE SIDE

ANY QUESTIONS REGARDING THE RENTALS PLEASE FEEL FREE TO CALL DOCKSIDE REALTY AT 800,242,5253

Rates Weekly BREAKDOWN Memorial Day-Labor Day

\$2,950-\$3,150wk

\$2,275wk \$780-\$900wknd **NO**wknd



DEER BEACH LODGE/THE WATERS

- 5BRs, 4½BAs Beds: 2 Master Bedrooms 3Q, 2S, 2 Pyramids
- TV/DVD/SAT, Foosball, Washer/Dryer, Gas Grill, Media Room

• No Smoking, No Pets, Deck Furniture Available

Other Amenities: Beach, Swimming Area, Pool & Tennis Court in common Area
SLEEPS 14 WATERFRONT DOCK ACCESS PRIVATE SIDE

Memorial Day-Labor Day Off Season \$3,000-\$3,400vk NOwland \$1,600vk \$800-\$1Kwland



FRESHWATER

- 5BRs, 3½BAs Beds: 1Q, 2D, 3S, 1B, 1 Day Bed.
- TV/DVD/SAT/VCR/Stereo, Washer/Dryer, Charcoal Grill, Wood FP
- · No Smoking, Pets Welcome!, Deck Furniture Available

Other Amenities: Screened Porch, Foosball, Almost New Home

SLEEPS 15 WATERFRONT Memorial Day-Labor Day Off Season DOCK ACCESS PUBLIC SIDE \$1,900-2,100wk \$800-900wkmd \$1,200-1,500wk \$600-700wkmd



LONGWAY

- 4BRs, 2BAs Beds: 1K, 1Q, 2D, Trundle, 2 Sofa Beds
- TV/DVD/SAT/VCR, Washer/Dryer, Gas Grill
- No Smoking, No Pets, Deck Furniture Available

Other Amenities: Game Room w/Foosball & Pool Table, Large Eat-in-Kitchen

SLEEPS 12 WATERFRONT

Memorial Day-Labor Day

DOCK ACCESS

\$1,850-2,000 kk \$750-850 kmd

PRIVATE SIDE

Off Season

\$1,850-2,000wk \$750-850wkmd \$1,200-1,400wk \$600-650wkmd



CUCKOO'S NEST

- 3BRs, 3BAs, Beds: 1K, 2Q, 1Sofa Single, 1Queen Sofa
- TV/DVD/VCR/SAT, Washer/Dryer, Gas Grill
 No Smoking, No Pets, Deck Furniture Available

Other Amenities: Bia Deck, Open Floorplan, Loft Area

SLEEPS 9 WATERFRONT DOCK ACCESS

Memorial Day-Labor Day Off Season \$1,300-1,500vk \$500-600wkrd \$900-1,100vk \$350-420wkrd

PRIVATE SIDE



GET-AWAY/CUCKOO'S NEST

- 5BRs, 3½BAs Beds: 2K, 2Q, 3BB
- TV/DVD/SAT/VCR/Stereo, Washer/Dryer, Gas Grill, Gas FP
- No Smoking, No Pets, Deck Furniture Available

Other Amenities: Wet Bar, 2 Fridges, Air Hockey, Foosball, Ping Pong

SLEEPS 14 WATERFRONT Memorial Day-Labor Day

Off Season

DOCK ACCESS PRIVATE SIDE \$1,200-2,300wk \$650-750wkmd \$1,200-1,500wk \$450-550wkmd



MORGAN

- 4BRs. 2%BAs Beds: 1K. 2D. 2T. Trundle
- TV/SAT/VCR, Washer/Dryer, Gas Grill, Wood FP
- No Smoking, Pets Welcome, Deck Furniture Available

Other Amenities: Large Dining Area and Kitchen, Common Area

SLEEPS 12 WATERFRONT DOCK ACCESS

Memorial Day-Labor Day

Off Senson

\$1,400-1,500_{wk} 1

\$1,400wk

wk **NO**wland \$500-650wland

PUBLIC SIDE



LONGWAY

- 4BRs. 3BAs. Beds: 2K. 1D. 3S
- TV/DVD, Washer/Dryer, Gas Grill, Video Games, Game Table
- · No Smoking, Pets Welcomed, Deck Furniture Available, Launch Ramp

Other Amenities: Canoe, Screened Porch

SLEEPS 9 WATERFRONT

DOCK ACCESS PRIVATE SIDE

Memorial Day — Labor Day

\$1,800-1,950wk NOwland

Off Season \$1,000-1,400wk \$600-650wknd



A GOOD LIFE

- 3BRs, 2%BAs, Beds: 1Q, 1D, 1Pyramid
- TV/DVD/VCR/SAT Washer/Dryer, Gas Grill, Gas FP
- · No Smoking, No Pets, Deck Furniture Available

Other Amenities: Screened Porch, Foosball, Ping Pong, Big Deck

SLEEPS 8 WATERFRONT DOCK ACCESS PUBLIC SIDE Memorial Day - Labor Day \$1,400-1,550_wk \$600-700wkmd Off Secreon \$900-1,150_{wk} \$400-500wkmd



HIDEAWAY COVE/OAKRIDGE

- 3BRs, 3½BAs, Beds: 1Q, 1D, 3S, 2SB
- TV/DVD/SAT/Stereo Washer/Dryer, Gas Grill, Gas Fireplace
 No Smoking, Pets Welcomed, Deck Furniture Available

Other Amenities: Media Room, Treadmill, Wireless Internet Access

SLEEPS 12 WATERFRONT DOCK ACCESS PUBLIC SIDE

Memorial Day - Labor Day \$1,400-1,600wk \$560-660wknd

No Off Season



MILL POND COVE

- 3BRs, 2BAs, Beds: 1Q, 3S, 1D
- TV/DVD/SAT/VCR Washer/Dryer, Gas Grill, Wood FP
- No Smoking, Pets Welcomed, Deck Furniture Available

Other Amenities: Beach, Beautiful Views, Deep Water

SLEEPS 8 WATERFRONT DOCK ACCESS

Memorial Day — Labor Day Off Season \$800-1,050wk \$350-500wknd

\$1,300-1,400wk NOwland

PRIVATE SIDE



WYNDEMERE

- 4BRs, 3BAs, 2 Master Bedrooms: Beds, 2K, 1Q, 2S
- TV/SAT/VCR Washer/Dryer, Gas Grill, Wood FP
 No Smoking, Pets Welcomed, Deck Furniture Available
- Other Amenities: Pool Table, Open Floor Plan, Large Deck

SLEEPS 8 WATERFRONT Memorial Day - Labor Day Off Season

DOCK ACCESS **PUBLIC SIDE** \$1,600-1,750-sk NO-skind

\$1,000-1,300 kk \$500-550 kmd



OVERTON FORK

SLEEPS8

- 3BRs, 2BAs, Beds: 1Q, 4S, 1 Sofa Bed
- TV/SAT/Stereo, Washer/Dryer, Gas Grill, Wood Fireplace
 No Smoking, Pets Welcomed, Deck Furniture Available
- WATERFRONT

Other Amenities: Level yard, Open Floomlan, Private

Memorial Day — Labor Day \$1,400-1,550wk \$600-750wkmd

DOCK ACCESS

PRIVATE SIDE

Off Season \$1,000-1,150~k \$400-500~knd

Churches

Apostolic

Temple of Deliverance HCG Rt. 522 north of Dickinson Store Mineral 540-898-0522

True Apostolic Church of Christ Rt. 618, Mineral 540-894-5505

Assembly of God Central Virginia Assembly of God Rt. 522 804-556-2700

> Baptist Laurel Hill Baptist Church: Rt. 652, Mineral

Mt. Garland Baptist Church Rt. 609, Bumpass 804-358-6589

Rising Sun Baptist Church 6829 Fredericks Hall, Mineral 540-894-0657

St. John Baptist Church Rt. 522, Ware's Crossroads 540-895-5458

Watchtower Baptist Church Rt. 650, Bumpass 540-895-5571

Free Will Baptist
Lake Anna Free Will Baptist
2730 Arritt Road (Rt. 601)
Spotsylvania
540-967-3029

Independent-Fundamental Baptist

Glenora Baptist Church Rt. 522 north of Mineral 540-894-578

> Southern Baptist Elk Creek Baptist Rt. 652, Mineral

Goldmine Baptist Church
Rt. 613 between Rts. 669 & 628

Good Hope Baptist Church Rt. 208 at Rt. 601 Spotsylvania 540-895-5048

Memorial Baptist Church Courthouse Square, Louisa 540-967-0636

Mineral Baptist Church Rt. 52 north 540-894-4234

Mt. Hermon Baptist Church Rt 719, Spotsylvania 540-894-4266

Catholic Immaculate Conception Catholic Church Rt. 618 540-822-3922

St. Jude Catholic ChurchDavis Hwy, Mineral
540-894-4266

Disciples of Christ Bethel Christian Church Rt. 208

Bethpage Christian Church Rt. 618, Frederick Hall

Edgewood Christian Church Rt. 652 1 mile left off Rt. 208 east

> Gilboa Christian Church Rt. 33, Cuckoo 540-894-5620

> Louisa Christian Church 104 Elm Ave. Louisa, VA 23093 540-967-4884

Sharon Christian Church Rt. 601, Bumpass 540-854-4145

Episcopal
Church of the Incarnation
Rt. 522, Mineral
540-894-0136

St. James Episcopal Church Rt. 669 Louisa 540-967-1665

Lutheran

Good Shepherd Lutheran Church 14093 James Madison Highway 2 miles South of Orange on Rt 15 540-672-1749

Non-Denominational
Bethany Christian Church
2402 Bethany Church Road

Calvary Chapel of Louisa 101 Pottiesville Road, Bumpass 540-872-3500

Christ Temple Church-Full Gospel

2629 Mansfield Road 540-894-4813 Lake Anna P.H.C.- Full Gospel 804-448-5306

New Jerusalem Church 96 Fredericks Hall Road, Bumpass 540-967-9662

New Life Community Church 509 East Main Street, Louisa 540-967-4361

The Tried Way of the Cross Mineral

Presbyterian

Kirk O'Cliff Presbyterian Church Monrovia Road, Rt. 612, 1 mile east of Intersection Rt. 522 & 612, Spotsylvania 540-854-5525

> Louisa Presbyterian Church 212 Church St, Louisa Next to the Fairgrounds 540-967-3207 www.louisapres.com

Methodist

Louisa United Methodist Church 100 Main Street, Louisa 540-967-2657

Mineral United Methodist Church 301 Third Street, Mineral 540-967-2981

Mt. Pleasant United Methodist Church Corner of Rts. 625 & 624 540-967-2981

DIRECTORY LISTINGS

Animal / Pet Care

Lake Anna Pet Grooming

12822 Stagecoach Road Lake Anna, VA 23024 Phone: 240-988-8229

Email: patdee@verizon.net

Web: www.lakeannapetgrooming.com Bring your pet by car or boat for expert hand scissoring. Over 25 years experience.

See ad on page 69.

Personalized Home Services

40 Eveland Drive Bumpass, VA 23024 Phone: 540-872-2525 Cell: 540-894-3200 Fax: 540-872-2744

Email: msclean@louisa.net Catering to all pet needs, daily, weekly or longer. Able to give shots and meds. Collect mail, newspaper, water plants,

Reasonable rates. See ad on page 14.

Appliances

J T Lacy Appliances, Inc

2970 River Road West Goochland, VA 23063 or 3503 Lafayette Blvd

Fredericksburg, VA 22408 Phone: 804-556-6454 or 540-891-5300

Fax: 804-556-6487 or 540-891-5312 Email: lacyappliances@earthlink.net Web: www.jtlacyhomeappliances.com We have been serving Central Virginia for over 50

years. Shop our prices. We can save you money.

See ad on page 10.

Attractions

Belmont Farms Distillery

13490 Cedar Run Road Culpeper, VA 22701 Phone: 540-825-3207 Fax: 540-825-5418

Email: www.yirginiamoonshine.com

Belmont Distillery is the manufacturer of distilled spirits. Products are Virginia Lightning Whiskey and Kopper Kettle Virginia Whiskey. We are open for tours – Tuesday thru Saturday from 10am to 5 pm. April 1st thru December 20th. See ad on page 21.

Lake Anna Cruises

Phone: 540-854-0039

Email: lakeannacruises@aol.com

No Noise! No Fumes! With her ALL electric propulsion system, The Queen "B" cruises silently along the shoreline and coves of Lake Anna – a truly eco-friendly adventure for all ages. Eco-Tours, nature watch, sunset and special charters available by reservation.

See ad on page 22.

Louisa Arts Center

212 Fredericksburg Avenue Louisa, VA 23093

Phone: 540-967-2200 Web: www.louisaarts.org

Louisa Arts Center is now open with special programs and events. Art Education classes, Purcell Gallery and Cooke-Haley Theatre are just a part of this new venue. Studios and Gallery available for rent with a full catering kitchen on premises. Call or see our website for additional information. See ad on page 9.

North Anna Nuclear Information Center

1022 Haley Drive Mineral, VÁ 23117 Phone: 540-894-2029 Web: www.dom.com

Take a guided tour of the Learning Center. Discover our interactive exhibits, movies and literature. Free Admission. Monday – Friday 9am - 4 pm

See ad on page 67.

Sorbie Farm Alpacas

Mineral, VA 23117 Phone: 540-872-5251

Email: johnhanna@earthlink.net

Visit our farm to learn about alpacas and experience the affection of these gentle South American animals. Children welcome. Browse our farm store for garments made from soft hypo-allergenic alpaca fleece. Call to arrange a visit that you will long remember.



Great Publication! Very Impressive.

Jim McQuire



Auto Dealers & Repairs

Battlefield Automotive

10411 James Monroe Hwy Culpeper, VA 22701

Phone: 877-378-4313 or 877-512-1874

Web: www.battlefieldautomotive.com

Come visit our location to view our new and previously owned Ford, Mercury, Toyota, and Chevrolet vehicles. A one-stop location for all your automotive needs. Full sales and service for vehicles

See ad on inside back cover

Herndon Chevrolet, Inc.

12524 James Madison Highway PO Box 1340

Orange, VA 22960 Phone: 540-672-9500 or 1-800-327-3080

Fax: 540-672-9599

Email: orangehokie@yahoo.com chevynumber88@hotmail.com

Herndon Chevrolet -Quality Sales and Service in Orange and surrounding counties for over 62 years.

See ad on page 33.

Kip Killmon Ford

201 East Main Street Louisa, VA 23093 USA

Phone: 540-967-1350 or 1-800-841-4180

Web: www.kipkillmon.com

The "Home of the Nice Guys". Come by and see us for Ford cars, trucks and SUVs, both new and used.

See ad on page 20.

Banking

Bank of Louisa

217 East Main Street PO Box 1548

Louisa, VA 23093 Phone: 540-967-5900 Fax: 540-967-1200

Web: www.bankoflouisa.com

Bank of Louisa provides premium services and product from experienced bankers. Local decisions with personal attention. Building Community Wealth. Catering to your specific needs.

See ad on page 60.

BB&T Bank

223 Mineral Avenue PO Box 97 Mineral, VA 23117 Phone: 540-894-5411

Fax: 540-894-4374

Email: bdunnavant@bbandt.com

Web: www.bbt.com

"Banking Insurance Investments" We see banking as more than just business. It's the very life of a community. Whether you're seeking personal finance expertise or financial business planning, come to BB&T. We invest in people. See ad on page 64.

Virginia Community Bank

PO Box 888

Louisa, VA 23093

Phone: 540-967-2111 or 540-894-5433 Web: www.virginiacommunitybank.com Online banking and bill payment, loans for all

reasons, Rewards MasterCard ...visit us in Louisa, Mineral, Orange, Culpeper and Fredericksburg. And enjoy community banking at its finest.

See ad on page 21.

Beauty

House of Hair, Tanning & Day Spa

222 East Main Street PO Box 1098

Louisa, VA 23093 Phone: 540-967-0340

Louisa's Full Service Salon. "Take Time For Yourself". Relax and let us pamper you or get a great new look. Facials – Makeup – Updo's – Weddings / Special Occasions - Massage – Waxing - Nails. Bath & body Products

See ad on page 76.

Boarding Kennels

Mt Airy Boarding Kennels

1178 School Bus Road Louisa, VA 23093

Phone: 540-967-0539 Large Outdoor Runs. Natural Play Area. Shady Fenced Yard. Owners Live On-Site.

Give us a call or stop by to see us.

Boat & Watercraft Rentals

First Mates Watercraft Rentals

Anna Point Marina 13721 Anna Point Lane

Mineral, VA 23117 Phone: 540-895-0083

Now renting Polar Kraft Jon boats with live wells and new Yamaha 9.9HP 4-stroke engines. Enjoy that next fishing trip right out of Anna Point Marina. Luxury Pontoon & YAMA-HA VX110 Deluxe WaveRunners! Daily and Weekly Rentals.

See ad on page 75.

Boat & Watercraft Rentals. (continued)

Wave Rider Rentals

Phone: 540-205-9645 Email: max@lakeannajetski.com

Web: www.lakeannjetski.com

Rent by the day or by the week. We have free delivery and pick-up. Free tank of gas and oil. Guaranteed lowest prices. Give us a call!

See ad on page 33.

Boat Trailer Sales

Hi-Tech Marine Boat Trailers

Phone: 804-263-8171 Email: trailerman1966@aol.com Web: www.kjenterprisesllc.com

Don't Settle for Less - Buy the Best! We carry painted and galvanized trailers for boats and pontoons. All sizes. We now carry catamaran trailers! Give us a call and you won't be disappointed.

See ad on page 52.

Boat/Watercraft Sales & Service

Appoint Appoin

Phone: 800-442-4837 Web: www.paddleva.com

We are the largest canoe and kayak dealer in the US with over 2,000 in stock in our three locations. Give us a call or come and visit. See ad on page 10.

Avalon and / Southwind Boat Sales -**Dukes Creek Marina**

3831 Breaknock Road

Bumpass, VA 23024 Phone: 540-895-5065 – Service: 540-895-0655

Fax: 540-895-5060

Email: dukescreekmarina@aol.com Web: www.dukescreekmarina.com

Come in and see the beautiful Avalon pontoons and the Southwind Deck Boats, which are a division of Bennington Boats. We also provide full range of services for all watercraft. We are a full service marina.

See ad on pages 51 & 68.

Bennington Pontoon Boats -Anna Point Boat Sales, Inc.

13717 Anna Point Lane Mineral, VA 23117 Phone: 540-895-5656

Fax: 540-895-5901 Email: apboatsale@aol.com

Anna Point Boat Sales is Lake Anna's Premium

Benninaton Pontoon Boat Dealer. Sales. Service & Accessories See ad on page 80.

Boating Store at Anna Point Marina

13703 Anna Point Lane Mineral, VA 23117 Phone: 540-895-5575 Email: lcinfo@lcmarine.com Web: www.lcmarine.com

Come see our new Boating Store that carries a Full Line of Boating products for your boating and marine needs. If we don't have it in stock we can have it delivered the next day. Stop in and see us at Anna Point Marina.

See ad on page 19.

Cuckoo Marine

11319 Cross Country Road (Rt 522)

Mineral, VA 23117

Phone: 540-894-0147 or Cell: 804-833-9816

Fax: 540-894-0147

Email: drangerdown@aol.com Web: www.boatpartfinder.co,

Family owned for over 16 years. All makes and models welcome. We specialize in older motor repairs. All parts available. Storage available. We now do boat detailing and pressure washing. Come see us at our new location.

See ad on page 59.

Hurricane / SanPan / Sweetwater / AquaPatio **Lake Country Marine**

13703 Anna Point Lane Mineral, VA 23117 Phone: 540-895-5575 Email: lcinfo@lcmarine.com Web: www.lcmarine.com

Stop by our new location at Anna Point Marina and see the line of Hurricane Deck Boats and SanPan, Sweetwater and AquaPatio Pontoons. Full sales and service for your convenience.

See ad in the Center Spread.

JC Pontoon Boat Sales -Sturgeon Creek Marina

5107 Courthouse Road Spotsylvania, VA 22551 Phoné: 540-895-5095 Fax: 540-895-5818

Email: sturgeoncreek@hughes.net Web: www.sturgeoncreekmarina.com

JC offers the highest quality pontoon and tritoons on the market. Quality unsurpassed by any other manufacturer. Come in and see why

JC is the way to go! See ad on page 79.

Boat/Watercraft Sales & Service (continued)

Kawasaki & Palm Beach Boat Sales Lake Anna Marina

4303 Boggs Drive Bumpass, VA 23024 Phone: 540-895-5555 Fax: 540-895-5671

Web: www.lakeannamarina.com
Email: lakeannamarina@gmail.com

Complete Marine Sales and Service. Indoor and Outdoor Storage. Marine Store and Launch Facilities. Kawasaki Jet Ski, Mule Utility Vehicles, Palm Beach Pontoons and VIP Boats. New white sand beach. Se habla Español

See ad on page 16.

Lake Region Repair, Inc.

4476 Chopping Road PO Box 186

Mineral, VA 23117 Phone: 540-894-8580 Fax: 540-894-8561

Web: www.lakeregionrepair.com

Authorized Seadoo Sales & Service. A full service sales (new & used) and maintenance facility for all types of boats, inboard, outboard & jet motors; PWCs, trailers, ATV's, Utility Vehicles, Golf Carts; and small engine powered equipment. Customer site service and pickup & delivery available. See ad on page 32.

Louisa Boat & Motor

220 East Main Street Louisa, VA 23093 Phone: 540-967-0470 Fax: 540-967-3185

Email: louisaboat@earthllink.net Web: www.lakeanna-va.com

Family owned and operated since 1963. We service what we sell. Johnson & Yamaha

Motors and Polarcraft.

Malibu Boats Lake Country Marine

13703 Anna Point Lane Mineral, VA 23117 Phone: 540-895-5575 Email: lcinfo@lcmarine.com Web: www.lcmarine.com

Stop by our new location at Anna Point Marina and see the World's Premier Wakeboard Boats. See the ultimate in wakeboarding performance and family luxury, the 23 LSV that features an allnew hull design offering a perfect blend of the smoothest ride, precision handling, and highest performance wakeboarding on command. Full sales and service for your convenience.

See ad in Center Spread.

Mobile Jet Ski Repair

Phone: 540-223-5997 Email: max@lakeannajetskirepair.com

Web: www.lakeannajetskirepair.com
We come to YOU! Specializing in fiberglass
and mechanical repair. We can detail your
PWC. Loaner jet skis available. Quality
Repair and Honest Pricing. Pickup and

Delivery Available. See ad on page 35.

Piedmont Power Sports, Inc.

13160 James Madison Hwy Orange, VA 22960 Phone: 540-661-1314

Phone: 540-661-1314 Fax: 540-661-1317

Web: www.piedmontpowersports.com Honda Powersport Products, Lawnmowers, Generators, Waterpumps, ATVs, Motorcycles, MotoxBike and Newly added Personal Watercraft (PWC). All of your sales and Service Needs. Come see our 25,000 Sq Ft Showroom. See ad on page 29.

Stingray Runabout Boats -Anna Point Boat Sales, Inc.

13717 Anna Point Lane Mineral, VA 23117 Phone: 540-895-5656 Fax: 540-895-5901 Email: apboatsale@aol.com

Anna Point Boat Sales is Lake Anna's Premium

Stingray Runabout Boat Dealer.

See ad on page 46.

Sylvan Boat Sales Lake of the Woods Marine & Service Plaza, LTD.

3281 Germanna Highway Locust Grove, VA 22508 Phone: 540-972-3740 Fax: 540-423-1049

Email: lowmarine@worldnet.att.net

Web: www.lowmarine.com

New and used Boat Sales and Service. Serving the Lake Anna area for over 20 years. Mercury and Honda Certified Mechanics. Storage Available. Free Delivery all over Virginia.

See ad on page 23.

Tracker / Nitro / Tahoe -Anna Point Boat Sales, Inc.

13717 Anna Point Lane Mineral, VA 23117 Phone: 540-895-5656 Fax: 540-895-5901 Email: apboatsale@aol.com

Anna Point Boat Sales is Lake Anna's Premium Tracker Boats / Sun Tracker / Nitro / Tahoe

Dealer. Sales, Service & Accessories.

See ad on page 17.

Boat/Watercraft Sales & Service (continued)

Vectra Boat Sales Lake of the Woods Marine

& Service Plaza, LTD. 3281 Germanna Highway Locust Grove, VA 22508 Phone: 540-972-3740

Fax: 540-423-1049

Email: lowmarine@worldnet.att.net

Web: www.lowmarine.com

New and used Boat Sales and Service. Serving the Lake Anna area for over 20 years. Mercury and Honda Certified Mechanics. Storage Available. Free Delivery all over Virginia.

See ad on page 77.

Village Feed - Kawasaki / Suzuki

23436 Constitution Hwy Unionville, VA 22567 Phone: 540-854-8800 Fax: 540-854-8493

Email: villagefeed@verizon.net

We are a family owned and operated business and our main focus is to provide top quality products at a fair price with unsurpassed service. In addition to being a full line Kawasaki and Suzuki dealer, we also have a garden center, gift shop and feed store.

See ad on page 44.

Yamaha Watercraft Sales **Lake Country Marine**

13703 Anna Point Lane Mineral, VA 23117 Phone: 540-894-5575 Email: lcinfo@lcmarine.com Web:www.lcmarine.com

We carry a full-line of America's top quality Watercraft of Boats Yamaha' Full Service Center and WaveRunners. Accessories for your needs. Visit us at our new location at Anna Point Marina.

See ad in Center Spread.

Builders/Contractors

ARCTEK Homes

9942 Kentucky Springs Road Mineral, VA 23117 Phone: 540-894-8304 Fax: 540-894-8305

Web: www.arctekonline.com

A time will come when you'll want to live by the lake you love. When that time comes, ArcTek will be there. We'll help your dream turn dream to design and bring the design to life.

See ad on page 53.

B & B Contractors

2436 Johnson Road Mineral, VA 23117 Phone: 540-894-5870 Cell: 540-894-1507 Fax: 540-894-5870

Email: eylerlakeanna@aol.com

Family business will take care of your needs -Bobcat Services, Pole Buildings, and Bush Hog Mowing, Septic Systems. Custom Homes.

See ad on page 65.

Blue Heron Homes, LLC

Jim Usas

246 Windway Lane Lake Anna, VA 23117 Phone: 540-894-4662

Building Quality Custom Homes and Additions in the Lake Anna Area. Class "A" Builder with

References.

See ad on page 27.

Bradie Custom Construction

PO Box 191

Locust Grove, VA 22508 Phone: 703-966-9495 Fax: 540-785-4758 Email: custom6@verizon.net

My company specialized in additions, decks, gazebos, front porches, basements, kitchen remodels and much more. I have 20 years of

experience and am licensed and insured. See ad on page 9.

Butler Construction

13001 Lake Anna Village Drive Spotsylvania, VA 22551

Phone: 540-895-5612 Fax: 540-895-9617

Building dreams since 1968. Specializing in custom built single family homes. Family

owned and operated.

Cedar Crest Builders / Lindal Homes

1818 Page Road

Powhatan, VA 23139 Phone: 804-423-7161 or 1-866-411-1620

Fax: 804-423-7162

Email: dnegaard@cedarcrestbuilders.com

Web: www.cedarcrestbuilders.com

Lindal Cedar Home dealer, signature post & beam home designs, quality building materials

and detailed craftsmanship. See ad on page 61.

We love your publication.

Linda Garvelink





Builders/Contractors (continued)

Central Virginia Log Homes

Lee & Victoria Hayes

Authorized Sales Representatives

Kuhn Bros Log Homes Phone: 540-967-3668

Email: info@loghomepros.com Web: www.loghomepros.com

www.kuhnbros.com

We are the industry leader in kiln-dried loa homes. Visit us to learn more about our "No-Shop" Guarantee and Lifetime Warranty. To learn more, call or visit our Open Houses and seminars.

Dodson Homes, Inc.

Phone: 540-349-5022

or 703-509-5003 (weekends)

Fax: 540-349-0052

Email: tammydodson@dodsonpropertiesinc.com

Web: www.dodsonhomes.com www.dodsonpropertiesinc.com

The Only Expectations We Want To Meet Are Yours! We build EPA Energy Star rated CUSTOM homes on your lot. Your plans or ours. Please contact us today to discuss your needs and dreams! See ad on page 11.

EJDJ Construction LLC / Deb's Docks

259 David Road Mineral, VA 23117 Phone: 540-894-9374

Email: edidebi@msn.com

"No Job Too Small". New homes, additions, remodeling masonry, bush hog, trenching, docks, decks, boat houses, sea walls, etc. Local references. Licensed and Insured.

See ad on page 76.

G. H. Watts Construction

Milford, VA 22514 Phone 804-633-9778 Fax: 804-633-4803 Ladysmith, VA 22501 Phone: 804-448-5161

Fax: 804-448-5165 Web: www.ghwatts.com

We specialize in New Beginnings! It is our mission to build each G.H. Watts home with great pride and quality at an affordable price.

See ad on page 80.

J & N Carpentry - Nathan Panther

Mineral, VA

Phone: 540-872-2729 - Cell: 540-894-3012

Fax: 540-872-3980

Email: JandNCarp@ntelos.net

J&N Carpentry has over 20 years of experience in remodeling, building homes and log homes and additions. We put quality service & craftsmanship in every job. Class A Licensed and Insured. See ad on page 42.

JO Contractors

5704 Greendale Road Richmond, VA 23228 Phone: 804-264-1271 Fax: 804-264-5661

Design / Build. Custom Home Builder / Remodeler specializing in "Whole House Renovations." Additions, Basement / Attic Finishing. Kitchen / Bath Remodeling. Finishing. Kitchen / Bath Remodeling. Attention to ALL details. "I handle every job as if it were my own personal project." Call for a tour of our model home on the Lake.

See ad on page 38.

Ken's Custom Contracting

10378 Kentucky Springs road

Mineral, VA 23117 Phone: 540-894-5415 Fax: 540-894-5756 Email: kendavis@vabb.com

Web: www.kenscustomcontracting.com

Custom homebuilder based on Lake Anna for 23 years. Building custom homes, additions, remodeling, garages and decks. See our web site or email me.

Lake Country Homes

175 Covenant Way Bumpass, VA 23024 Phone: 540-872-5401 Fax: 540-872-5471

Web: www.lakecountryhomesinc.com

Built For Today And Tomorrow. "Choosing a Builder for your new home is not an easy task. Our hope is that our commitment to quality & to customer satisfaction will help you to decide to choose Lake Country Homes.

See ad on page 6.

Personalized Custom Creations

2176 South Blue Ridge Turnpike Somerset, VA 22972

Phone: 540-272-6150 Fax: 540-672-1501

Email: mcgheeklm3@aol.com

Web: www.personalizedcustomcreations.com We customize our homes to meet your needs, from traditional to Log homes.

See ad on page 30.

Prominent Contracting - Richard Beacham

359 Harper Drive Orange, VA 22960 Phone: 434-962-7763

Email: richardbeacham@hotmail.com

Beautiful and durable hardwood decks, patios, sidewalks, siding, and remodels. Let me remodel your basement, redo your Kitchen or Bath or even put a beautiful addition on to your existing home. Known for my attention to detail and competitive pricing.

Builders/Contractors (continued)

Southern Image Design Builders

40 Randolph Street Mineral, VA 23117 Phone: 540-872-5900 Fax: 540-872-3232

Email: soimage@aol.com

Web: www.southernimagebuilders.com

Offering the new homebuilder / buyer a superior crafted product which will increase in value. We specialize in helping you design your home for today's living as well as the future. The only Builder and Interior Design team in the area. See ad on page 58.

Spartan Homes, Inc.

5205 Courthouse Road Suite B Spotsylvania, VA 22551 Phone: 540-895-9966

Fax: 540-895-9967

Email: ecofsky@spartanhomesinc.com Web: www.spartanhomesinc.com

Over 40 years of professional new home construction experience working for you. Our Lot

or Yours. Your Plans or Ours. See ad on page 55.

T.W.S. Builders

3492 Germanna Highway Locust Grove, VA 22508 Phone: 540-895-0697

We build homes, not houses! Over 21 years experience, licensed and insured. Family owned and operated. "Dream Builders" See ad on page 79.

Vance G Dunn Properties, Inc.

5755 Courthouse Road Spotsylvania, VA 22551

Phone: 540-895-5855 Cell: 540-273-8257

Web: www.lakeannahomes.com

Distinctive Homes for Discerning Buyers. "If You Can Dream It, We Can Build It." Recipient of numerous awards for customer satisfaction and customer service. Call me today to discuss and plan your Lake Home.

See ad on page 43.

Voss Construction Corp.

6804 Virginia Circle Spotsylvania, VA 22553 Phone: 540-374-0400 Fax: 540-854-8700 Email: vossconst@aol.com Web: www.vossconstruction.com

Custom builder celebrating 16 years of build-

ing fine homes. See ad on page 63.

Wind River Homes, LLC

296 Davis Highway Mineral, VA 23117 Phone: 540-894-8523

Fax: 540-894-8378

Email: windriverhomes@verizon.net Web: www.windriverhomes.net

Builders of fine custom homes with the quality and craftsmanship you deserve. Your land or ours in Lake Anna, Louisa, Orange, Spotsylvania and Goochland.

See ad on page 3.

Carpet & Flooring

JK Carpets

PO Box 817 4062 Germanna Hwy Locust Grove, VA 22508 Phone: 540-972-2600 Ext 6

Fax: 540-972-1797 Email: jkcarpets@aol.com Web: www.jkcarpetsinc.com

Locally owned and operated. Give us a call for a free estimate. We are ready to provide you with quality floors, a great price and excellent service for any room in your home.

See ad on page 50.

Chimney Sweep Services

Ranny's Chimney Sweep

10016 Kentucky Springs Road Mineral, VA 23117

Phone: 540-894-0342 or 540-894-4467

Cell: 540-894-3416 (Emergency)

We clean your flues, fireplaces and oil stoves. Don't wait until it is too late to have it checked. We also can clean your gutters, do power washing, interior and exterior painting and staining. Licensed and insured with over 30 years experience.

See ad on page 13.

Cleaning Services

Home Care Services

Phone: 540-894-8155 Email: homecareva@aol.com Web: www.homecareva.com

We give you more time to do the fun things in life. Residential, commercial and new

construction cleaning.

See ad on page 67.



Cleaning Services (continued)

Mops and Pails Cleaning

Spotsylvania, VA Phone: 540-895-9031 Fax: 540-895-9857

Email: mopsandpails@aol.com

Web: www.mopsandpailscleaning.com

We have been in business since 1995 providing friendly and professional residential, commercial and rental property cleaning.

See ad on page 45.

Personalized Home Services / Mary Hoelman

40 Eveland Drive Bumpass, VA 23024 Phone: 540-872-2525 Cell: 540-894-3200 Fax: 540-872-2744

Email: msclean@louisa.net

Personalized to your needs. Lake Anna and Beyond. Year Round & Second Homes. Summer rentals are our specialty. Bonded and Insured. Also Notary.

See ad on page 14.

Coffee House

Solid Grounds Coffee House

121 West Main Street Louisa, VA 23093 Phone: 540-967-2887 Fax: 540-967-1778

Email: vacoffeehouse@aol.com

Espresso, fair trade coffees. Loose leaf organic teas. Wireless Internet. Soup, Quiche, Stuffed Croissants & Belgian Waffles. Live Croissants & Belgian Entertainment. Classy - Cool and Comfortable.

See ad on page 20.

Computer/Web Services

Blue Creek Technology

14177 Countyline Church Road Woodford, VÁ 22580

Phone: 804-448-3489 Fax: 804-448-3249 Cell: 540-842-4554

Web: www.bluecreektechnology.com Email: kphillips@bluecreektechnology.com We handle computer problems large or small around Lake Anna.

See ad on page 31.

Concrete/Masonry Products & Servicés

C3 Concrete LLC

Mineral, VA Phone: 540-872-5439 Fax: 540-872-5439

Web: www.c3concrete.com

C3 concrete specializes in custom stamped concrete for walkways, patios, pool decks and driveways. Trust C3 to provide quality and dependability. We built our reputation by standing behind our work.

Nitterhouse Masonry Products, LLC

859 Cleveland Avenue

Chambersburg, PA 17201 Phone: 804-641-6800 or 717-267-4500

Fax: 717-267-4585 Email: masonry@nitterhouse.com

Web: www.nitterhouse.com Producers of AB walls, lawn and garden products, interlocking pavers, patio pavers, tumbled pavers, etc, for beautiful hardscapes.

See ad on page 24.

Dentists

Dr. John Andre & Associates

Louisa Towne Center 208 Elm Street Louisa, VA 23093 Phone: 540-967-0777 Parkside Marketplace 10863 W Broad Street Glen Allen, VA 23060 Phone: 804-346-8330

Web: www.andredental.com Creating and maintaining beautiful smiles, one step at a time. Invisalign Premier Provider.

Se habla Español

Dr. Donald H Crockett

121 Louisa Avenue PO Box 100

Mineral, VA 23117

Phone: 540-894-5700 or 540-894-4297

Fax: 540-894-0355

Local dentist office that has been serving Louisa County for over 30 years. Professional Service

and we see emergency appointments.



Thanks for all your help... we get so many leads from the book, what a great source of advertising for us!!

- Nikki Atkins — 🗏



Dentists (continued)

Louisa Comprehensive Dental

Drs. Meyer, Lloyd and Williams 411 East Main Street Louisa, VA 23093 Phone: 540-967-5800

Fax: 540-967-5858

We will strive together in harmony with our patients and ourselves to provide optimum den-tal health that will last a lifetime in a caring and respectful atmosphere!

See ad on page 74.

Docks/Seawalls/Boat Lifts

Docks & Seawalls LLC

Mineral, VA 23117-4487 Phone: 540-872-0600 Fax: 540-872-5496

Specializing in Boat Houses. Licensed and Insured. Think quality at a reasonable price. Comments like "good job" are the norm. See ad on page 76.

Dockside Improvements

7515 Blockhouse Road Mineral, VA 23117 Phone: 540-273-9157 Cell: 540-273-9157

Specializing in Boathouses, Docks, Retaining Walls, Boat Lifts, PWC Lifts, and Floating Docks. Your design or ours. Basic to Custom. Call for a free quote. Locally owned and operated. See ad on page 33.

Mike's Rent-a-Hand Phone: 540-872-5562 Cell: 540-894-3830 Fax: 540-872-5562 Web: www.malllc.com

Licensed & Insured. Custom Decks, Seawalls, Docks & Boat Houses. Jobs You Don't Have Time For! Owner Supervised. Finishes Projects before starting another. References available.

See ad on page 6.

R. A. Johnson Construction, Co.

Phone: 804-448-9090 Email: lakerandy6@aol.com

Experience Counts! Custom builder of boathouses, docks and decks.

See ad on page 35.

ShoreMaster

Ray DeCarli Authorized Dealer

Phone: 540-894-3771 or 540-894-0229

Email: raydecarli@aol.com Web: www.shoremaster.com

Freestanding boatlifts, drive on PWC ports, float-

ina and fixed docks, rafts, slides and water toys. See ad on page 25.

Drywall

Todd Drywall

Phone: 540-895-0657 Email: todddrywall@aol.com

Remodeling, additions, basements, garages, entire house, repairs and stippling.

work at a fair price. See ad on page 69.

Electrical

Electric, Inc. PO Box 65

Partlow, VA 22534 Phone: 540-895-9145 Fax: 540-895-0018 Email: david@electricva.com Web: www.electricva.com

Electric, Inc is a Residential and Commercial Electrical Contractor that has been serving the Lake Anna area since 1982. Electric, Inc, where 100% customer satisfaction is guaranteed!

See ad on page 65.

Lakeside Electrical Contractors -Complete Electrical Service 4344 Davis Highway

Louisa, VA 23117 Phone: 540-967-3000 Fax: 540-967-3079

Email: jp@lakesideelectric.com

COMPLETE ELECTRICAL SERVICE including generator sales and service, underground cable fault location, landscape lights, service upgrades, yearly service agreements and more. When service counts, call 967-3000.

Lambert Custom Electric

295 Busbees Point Road Bumpass, VA 23024 Phone: 540-894-3222

From an addition to your entire house, Lambert

Custom Electric can handle the job.

See ad on page 42.

Electronics

Safe & Sound, Inc.

8104 Sudley Road Manassas, VA 20109 Phone: 703-368-1564

Fax: 703-368-1809 Email: rich.safeandsound@verizon.net Web: www.mysafeandsound.com

Electronics (continued)

The areas largest displays of marine audio and automotive electronics. Lifetime installation warranty. See ad on page 49.

Excavation/Clearing

Excavating Plus Corp.

5485 Yanceyville Road Louisa, VA 23093

Phone: 540-967-0580 or 540-308-0788

Fax: 540-967-1580

Email: excavatingplus@verizon.net

Web: www.excavatingplus.com

Complete site development. Conventional and alternative drainfields. Five-year warranty on drainfields. Quality Service at affordable rates. Licensed & Insured with over 20 years experience. See ad on page 27.

J B Vaughan, Jr. Excavation

1207 Carrs Bridge Road

Bumpass, VA 23Ö24 Phone: 540-894-4100 Fax: 540-894-8288

General excavation and beach

Concrete Work. See ad on page 38.

Financial Planning

One America

1123 Mitchell Pt Road Mineral, VA 23117 Phone: 540-894-1941 Fax: 540-894-0698

Email: joelk32@earthlink.net

IRAs, 401K Rollovers, Long Term Care Insurance / Life / Health / Group Benefit / Planning, Fixed and Variable Annuities and Educational Funding (529 Plans)

Fishing Guides

Lake Anna Striper Guide Service -Jim Hemby

Phone: 540-967-3313

Web: www.jimhemby.com Email: jim_hemby@hotmail.com

Lake Anna's premier guide service fishing exclusively for stripers. Specializing in live bait techniques. See ad on page 77.

Fitness Facilities

Curves

13711 Anna Point Lane Mineral, VA 23117

Phone: 540-895-0600 Fax: 540-895-0602

Email: sapope@aol.com

Curves is a thirty minute fitness and common sense weight loss program specifically designed for women.

See ad on page 25.

Florists

Ye Olde Towne Flower Shoppe

Roy Lee Payne PÓ Box 104 600 East First Street

Mineral, VA 23117 Phone: 540-894-4242 or 1-800-959-0090

Fax: 540-894-9092

Web: www.yeoldetownflowershop.com Professional and pleasant staff, friendly service, Fresh flowers, unique gifts and special

designs. Servicing all of Lake Anna. See ad on page 23.

Gifts & Home Décor

The Fabric Hut & Gift Gallery

103 East Main Street Louisa, VA 23093 Phone: 540-967-1630

Quality Gifts - Low Prices. For Weddings, Baby or Birthday. Fashion Accessories, Jewelry, Throws, Silk Flowers and Toys. Upholstery, Home-Dec and Fashion Fabrics.

See ad on page 60.

Glass Repair & Service

Glass Doctor

Louisa / Lake Anna / Orange / Fredericksburg Phone: 540-894-0172 / 540-661-1131 or 540-834-4560 / 1-866-838-4527

Web: www.glassdoctor.com

"We Fix Your Panes!" Auto - Home or Business. 24-Hour Emergency Service. Free Mobile Service to your home. We are Full Service Glass Shop. All Major Insurance Accepted. Give us a call today!

See ad on page 49.

Golf Carts & Service

Lake Anna Golf Carts

864 Carrs Bridge Road Lake Anna, VA 23024 Phone: 540-894-4455

Fax: 540-894-4455

Email: ken@lakeannagolfcarts.com

Web: www.lakeannagolfcarts.com Used / refurbished carts available with a wide variety of options. Serving the Lake Anna area with prompt service and repairs to most carts, gas or electric. Installation of custom accessories: rear seats, lights, hitches, lift kits, wheels and much more. Pick up and delivery.

See ad on page 40.

Golf Courses

Tanyard Country Club and Golf Course

PO Box 506 404 East Main Street Louisa, VA 23093 Phone: 540-967-1117 540-967-1889

Fax: 540-967-3175 Email: tanyardcc@aol.com Web: www.tanyardgolf.com

A full service Country Club with golf play open to the public. A great place to have fun and dine well. Social Memberships Available. Call for details. See ad on page 77.

Handyman Services

Ballvé Home Improvements

Phone: 540-895-5391 Email: bbbballve@hotmail.com

Additions, Kitchens and Baths, Operatina since 1980 in Northern Virginia. Handyman Services. Licensed. VA Class A. Insured with Erie and located in Bumpass.

See ad on page 28.

Ron's Tool Box

PO Box 336

Spotsylvania, VA 22553 Phone: 540-903-3719

Email: ronstoolboxlka@aol.com

Husband and Wife Team willing to do small iobs that no one else will do. Dock repairs, trim work, Tiki Bars, Outdoor Kitchens Kitchen & Bath remodeling, small ceramic jobs, painting, yard work, light tractor work, site supervision. We are your "Go To Team". See ad on page 67.

Heating & Cooling

Country Heating & Cooling, Inc

18064 Jefferson Highway Montpelier, VA 23192

Phone: (Louisa) 540-872-4379

or 1-800-550-4379 Fax: 540-872-4362

Email: chchvac@gmail.com Web: www.amstd-dealer.com/country5015 24 Hour Emergency Service. Residential and Light Commercial. Serving Louisa and Financing Surrounding Counties. Replacements or Upgrades Pending Credit Approval.

See ad on page 39.

Home Inspections

1st Class Home Inspections

Jim Usas

246 Windway Lane Lake Anna, VA 23117 Phone: 540-894-4662

Inspections performed by a Class "A" Builder. On Site Written Reports. Servicing the Lake

Anna area and Central Virginia.

See ad on page 66.

Insurance

Lake Anna Insurance Agency

9835 Courthouse Road Spotsylvania, VA 22553 Phone: 540-891-8292 Fax: 540-891-8295

Email: jburdge712@aol.com Web: www.lakeannainsurance.com We go the "EXTRA" mile for YOU!

One America

1123 Mitchell Pt Road Mineral, VA 23117 Phone: 540-894-1941 Fax: 540-894-0698

Email: joelk32@earthlink.net

Long-Term Care, Life, Disability and Health Insurance. Give me a call to discuss your needs.

State Farm Insurance - Byron Mehlhaff

405 East Main Street Louisa, VA 23093 Phone: 540-967-0465 Fax: 540-967-2105

Email: byron.mehlhaff@bv2j@statefarm.com We are people who make it our business to be

like a Good Neighbor. See ad on page 60.



Insurance (continued)

Woodward Insurance Agency

508 East Main Street PO Box 338 Louisa, VA 23093

Phone: 1-877-888-9511 or 540-967-1111

Web: www.woodward-insurance.com

At Woodward Insurance we have over 100 years of experience taking care of one family at a time.

See ad on page 67.

Interior Design Services

B. Bishop Designs / Lake Anna Blinds

Lake Anna

Phone: 540-854-4560 Fax: 540-854-5058

Email: Barbara@bbishopdesigns.com or

vadesigner@msn.com

Over thirty years experience. Member Interior Design Society. New home and remodeling interior designs. Window treatments. Complete range of design solutions and products to meet your every need.

See ad on page 18.

Decorating on a Shoestring

2820 Amy Drive Bumpass, VA 23024

Phone: 540-872-6970 or 703-404-2041

Fax: 703-430-0135 Email: ed.levy@comcast.net

Web: www.decoratingonashoestring.info

Over 30 years experience making homes beautiful. Creative design to fit your budget. From consulting to custom. We specialize in home furnishing and window coverings including Hunter Douglas window fashions.

See ad on page 69.

Lawn & Landscaping Services & Supplies

Bakers Lawn Care

Phone: 540-894-9408 Email: blc@firstva.com

Grass Cutting, Weed Trimming, Seeding / Fertilizing, Bush Hogging, Garden Tilling, Leaf Removal and also Firewood Available.

See ad on page 45.

Dirt Doctor Landscaping

4019 Breaknock Road Bumpass, VA 23024

Phone: 540-895-9484 or Cell: 540-295-6947

Email: dirtdoctorls@aol.com

"First Aid for Your Yard". Specializing in lawns,

grading and excavation. Bush Hogging, Weed Eating and Drain Field Repair. See ad on page 13.

Essential Lawn Care

Bumpass, VA 23024 Phone: 804-448-2987

Email: essentiallawncare@hotmail.com

A green and healthy lawn is an important part of home and business care. Why spend your summer doing lawn maintenance. Let us manage your lawn care needs.

See ad on page 21.

Evergreen Services Co., Inc.

Phone: 540-854-7000 Fax: 540-854-0172

Email: evergreenservices@hughes.net Web: www.evergreenservicesva.coom

Underground sprinkler systems, landscaping, lighting, sidewalks, retaining walls, grading

and hardscaping. See ad on page 54.

Lake Anna Lawn Services

13620 Elnora Brooks Lane Spotsylvania, VA 22553 Phone: 540-895-9606 Fax: 540-895-9608 Email: capope@aol.com

Offering lawn care services for Lake Anna area residents and businesses. Mowing, trim-ming, mulching and general yard cleanup. TruGreen ChemLawn – Complete Lawn Care

Needs. BONDED and INSURED.

See ad on page 28.

Lake Anna Nursery

71 Oak Grove Drive Mineral, VA 23117 Phone: 540-894-9488 Fax: 540-894-9489

Email: lakeannanursery@gmail.com Web: www.lakeannanursery.com

The only full service garden Center on Lake Anna. Landscape, Hardscape, Design and Installation.

Lake's Land Development Services, Inc.

Partlow, VA 22534 Phone: 540-582-6352 Email: lakes220@hotmail.com Web: www.lakesservices.com

Landscape and Hardscape Design and Construction. Let Lake's Design and Build

Your Dreams! See ad on page 14.

Lawn & Landscaping Services & Supplies (continued)

Lakota Springs Landscape & Design

20623 Clover Hill Road Remington, VA 22734

Phone: 540-272-7367 or 540-937-5822

Fax: 540-937-5822 (must call first to receive) Email: lakotasprings@wildblue.net Web: www.lakotaspringslandscape.com

Let our twenty-five plus years of professional experience in horticulture and hardscapes cre-

ate your own personal oasis.

See ad on page 6.

Little River Lawn Service

Bumpass, Virainia Phone: 540-872-5033 or Toll Free at 1-866-449-6400 Email: wmdunham@louisa.net

Servicing the Lake Anna area since 1998. Residential and commercial, mowing, trimming, clean up, mulch, seeding and fertilizing.

See ad on page 40.

Louisa Lawn Care

1462 School Bus Road Louisa, VA 23093

Phone: 540-967-5490 - Cell: 540-748-5501

Fax: 540-96705490 Email: LLC@cvalink.com

We specialize in ALL your lawn care needs, mowing, weed eating and trimming. Seeding, Lime, Fertilizer, Seeding, Bush-hogging, Stump Removal and we plant trees (up to 25 feet) or we take them down and we grind them up too! See ad on page 78.

Oxendine's Tree & Landscaping

Phone: 540-854-6193 or Cell - 540-522-6910

Email: joxendine@firstva.com

Proudly serving our customers since 1995. We are a full service tree and landscape company handling jobs from tree trimming to retaining walls and ALL jobs in between. Call us today. See ad on page 66.

Southern States -Orange-Madison Cooperative

3772 Davis Highway

Louisa, VA 23093 Phone: 540-967-0225 or 1-800-858-0225 Fax: 540-967-9711

Your local location for Feed, Seed, Fertilizer, Lawn and Garden Supplies, Soil Testing, Culvert Pipe, Soils, Mulches, Pet Supplies and Petroleum Products. Home Heating – Propane / Gasoline / Diesel with delivery available.

See ad on page 59.

Turf Groomers Lawn & Landscaping, Inc.

Phone: 540-967-0833

Cell: 540-894-3652

Lawn and Landscaping Services. More than fifteen years experience in the Golf and Landscape Industry. Licensed and Insured. See ad on page 27.

Locksmiths

Locksmith Link

Fred Link, CLS, RST, CJS Phone: 540-894-4198 Fax: 540-894-0656

Auto - Residential - Safes - Commercial -Lockouts - Computer Program Auto Keys -

Safecracker - Keyless Remotes

See ad on page 40.

Lumber & Building Material

Purcell Lumber

PO Box 426 Louisa, VA 23093

Phone: 540-967-0026 Fax: 540-967-2614

Web: www.jspurcell.com Lumber – Treated Lumber – Plumbing and Electrical Supplies - Complete Hardware Selection - Tool Rental and the usually Hard to Find. Cabinets & Countertops. WE DELIVER

ON TIME!

See ad on page 53.

Marinas

Anna Point Marina

13721 Anna Point Lane Mineral, VA 23117 Phone: 540-895-5900 Web: www.annapoint.com

We make boating easier! Services include a full-service boatel, floating fuel docks and 108 foot wide boat ramps. Visit our Shore Store for refreshments, live bait, tackle and fishing licenses. Fishing tournaments and fishing guide services. Under new ownership and management. See ad on page 70.

Dukes Creek Marina

3831 Breaknock Road Bumpass, VA 23024 Phone: 540-895-5065 Service- 540-895-0655 Fax: 540-895-5060

Email: dukescreekmarina@aol.com Web: www.dukescreekmarina.com

Boat Sales and Service. Campground, boat

Marinas (continued)

rentals and storage. Convenience store. Mechanic with over 30 years experience. We service all makes and models. See ad on pages 51 & 68.

Lake Anna Marina

4303 Boggs Drive Bumpass, VA 23024 Phone: 540-895-5555 Fax: 540-895-5671

Web: www.lakeannamarina.com Email: lakeannamarina@gmail.com

Complete Marine Sales and Service. Indoor and Outdoor Storage. Marine Store and Launch Facilities. Kawasaki Jet Ski, Mule Utility Vehicles, Palm Beach Pontoons and VIP Boats. New white sand beach. Se habla Español See ad on page 16.

Sturgeon Creek Marina

5107 Courthouse Road Spotsylvania, VA 22551 Phone: 540-895-5095 Fax: 540-895-5818

Email: sturgeoncreek@hughes.net Web: www.sturgeoncreekmarina.com Authorized Sales and Service. Evinrude and Honda Outboards. O Johnson, OMC and MerCruiser Sterndrives, JC Pontoons & Tritoons. Five Launch Ramps, Boat Rentals, On-water fueling and boat accessories. Fishing tackle and live bait.

See ad on page 79.

Media

Central Virginian

PO Box 464 89 Rescue Lane Louisa, VA 23093

Phone: 540-967-0368 or 1-800-969-0368

Fax: 540-967-3847

Web: www.thecentralvirginian.com

Your local hometown newspaper serving all of Lake Anna, Louisa & Fluvanna.

See ad on page 28.

LakeAnnaInfo.net

Phone: 540-895-0100 Web: www.lakeannainfo.net

Complete online resource and business directory and the home of the Lake Anna Guide.

See ad on page 25.

Mortgage Companies

Colonial Farm Credit - Louisa Branch

409 East Main Street Louisa, VA 23093 Phone: 540-967-2222 or 1-800-777-8908 x 13

Fax: 540-967-2983

Email: lslaughter@colonialfarmcredit.com

Web: www.colonialfarmcredit.com

The Experts in Rural Finance. Providina Financial Services for Farmers, Agribusiness, Landowners and Homeowners since 1916.

See ad on page 35.

Lake Anna Mortgage, LLC / Helen Comer

Serving the Commonwealth of Virginia PO Box 1148 Louisa, VA 23093

Phone: 540-967-5266 or 866-212-9737 pin 4020 Fax: 866-246-6658

Email: lakeannamortgage@aol.com Web: www.lakeannamortgage.com

Local Mortgage Broker providing Personalized Services. Reputable Lenders! Programs for all Credit levels! 100% Construction - Perm Loans! No PMI Options! Stated - NO Document Loans! Much More!

Mulch/Topsoil

Watson's Mulch & Topsoil

11237 Dulin Lane Mine Run, VA 22508 Phone: 540-854-7703 5730 Courthouse Road Spotsylvania, VA 22551 Phone: 540-895-0006

Email: ronnieleewatsonjr@aol.com Web: www.watsonsmulchtopsoil.com

Come see us at our additional and new location at Lake Anna. Hardwood Mulch, Pine Bark, Cedar Mulch, Compost, Topsoil, Landscaping Stone, Sand, Decorative & Bluestone Gravel. Nursery coming soon!

See ad on page 7.

Nurseries

Bees & Beetles, Inc.

1356 Pottiesville Road Bumpass, VA 23024 Phone: 540-872-5187

Web: www.beesandbeetles.com

Nursery, Garden Center and Gift Shop (featuring local artists and craftsman). Bedding plants, ground covers, shrubs, trees, herbs and Yard Décor, Landscape Design & Installation. Free Monthly Workshops.

Nurseries (continued)

Lake Anna Nursery 71 Oak Grove Drive

Mineral, VA 23117 Phone: 540-894-9488 Fax: 540-894-9489

Email: lakeannanursery@gmail.com Web: www.lakeannanursery.com

The only full service garden Center on Lake Anna. Landscape, Hardscape, Design and Installation.

Nursing Homes

Orange County Nursing Home and Home for Adults

120 Dogwood Lane Orange, VA 22960 Phone: 540-672-2611 Fax: 540-672-3187 Email: ptalley@ocnhva.org

A 168' bed' facility owned and operated by Orange County. Planning a new 60 Unit Assisted Living Facility to open in March of 2009. Please call for admission, volunteer or employment opportunities.

Opticians

Tyson's Corner Opticians 8150 Leesburg Pike Suite 901 Vienna, VA 22182 Phone: 703-790-0803

Fax: 703-356-5639

3020 Haymaker Court Suite 503

Fairfax, VA 22031 Phone: 703-698-1727 Fax: 703-698-7043

Email: tcopticians@earthlink.net

We service many Lake Anna residents. Let our professional staff help with all your eyewear needs.

See ad on page 81.

Painting

Taskmaster Diversified Painting

Phone: 434-262-8000 Fax: 540-967-3514

Email: taskmasterdp@verizon.net

Locally owned and operated out of Louisa County. Offering services in Interior and Exterior painting (staining / brush-rolled or sprayed), drywall repairs, carpentry repairs (non-structural) tile repairs, pressure washing, driveway sealing. Insured with references. driveway sealing. Ir Call for free estimates.

See our ad on page 74.

Pavina

Gator Paving Company

PO Box 3514

Fredericksburg, VA 22402 Phone: 540-834-0086 Fax: 54-710-0460

Email: gatorpave@yahoo.com

Web. www.gatorpaving.com Residential and commercial paving of driveways, parking lots, roadways, overlays of existing driveways, extensions, repairs, sealing and stamped asphalt known as "Streetprint". See ad on page 45.

Rhoades Paving, Inc.

5900 Woodberry Farm Road

Orange, VA 22960 Phone: 540-308-3329

Email: crhoades@rhoadespaving.com Web: www.rhoadespaving.com

Full service paving and maintenance company specializing in asphalt paving, tar & chip and seal coating. Guaranteed work and free estimates. See ad on page 31.

Pest Control

Ferrell's Termite & Pest Control, Inc PO Box 216 Bumpass, VA 23024 Phone: 540-872-2616 or 888-588-5044

Fax: 540-872-2725

Email: ferrellstermite@aol.com

Termite and Pest Control Service.

Moisture Control and Repair. See ad on page 73.

Plumbing & Electrical

The Cogar Company

Phone: 540-854-0601 Email: plumbkraze@aol.com Web: www.thecogarcompany.com

Forget the Rest - Call the Best. The Cogar Company Plumbing Services, Quality and

Craftsmanship with Pride.

Donovan's Plumbing & Electrical

PO Box 1299

Louisa, VA 23093 Phone: 540-894-4300

Complete plumbing, electrical, gas piping and water treatment services. Serving the Lake

Anna area for 17 years. See ad on page 78.

Plumbing & Electrical (continued)

Lake Ridge Plumbing Services

Jeffrey L Šeay Phone: 540-894-5500 or 1-877-813-5500

24hrs: 540-894-5501

Web: www.lakeridgeplumbingservices.com Local plumber. Fixture upgrades, sewer cleaning, well pump replacements, pressure tanks, hot water heaters, ejection pumps, damaged

water pipes. See ad on page 13.

Pressure Washing

Beaver Creek Pressure Cleaning Services

Daniel Hall

Phone: 804-994-1346

Email: bcpressure@embargmail.com

Is your home green? Is it supposed to be? Pressure washing to remove mold & mildew from your homes exterior will add value, curb appeal and more? Call today for a free estimate!

Printers

Better Impressions

45150 Business Court Suite 450

Sterling, VA 20166 Phone: 703-435-9600 Fax: 703-435-9603

Email: michael@betterimpressions.com From small to large print jobs, we have you

covered. Six color presses.

Publishing

Lake Anna Connections

104 Becky Court Bumpass, VA 23024 Phone: 540-894-5285 Fax: 540-894-9855

Email: hamilton@lakeannaconnections.com

Web: www.lakeannaconnections.com A free, twice yearly publication direct mailed to over 11,000 and additionally offered at

more than 125 locations. A resource for businesses and services around Lake Anna.

Tabby House

Phone: 540-894-8868 Web: www.tabbyhouse.com

Perform editing, typesetting, cover and page design and printing of your novels, non-fic-tion, inspirational, family histories, children

and young adult books. See ad on page 59.

Tabby House

The Wild Women of Lake Anna "A Bailey Fish Adventure" Phone: 540-894-8868

Email: baileyfish@qmail.com

Web: www.baileyfishadventures.com The first book of a five-book series for 8-12 ForeWord Magazine calls it a year olds. "well-crafted, fast paced novel...[with an] historical twist" Available at many stores or call the number above.

See ad on page 21.

Real Estate Agents

Kate Elim - Re/Max Lake & Country

5205 Courthouse Road, Suite C Lake Anna, VA 22551 Phone: 540-895-9120

Cell: 540-226-1964 Fax: 540-895-9122 Email: kelim@crosslink.net

Web: www.remaxlakeandcountry.com If it's about REAL ESTATE, ask KATE. Kate is SOLD on LAKE ANNA. Experience is what

you look for! Call her today! See ad on page 34.

Kathy Gardner - Re/Max Lake & Country

5205 Courthouse Road, Suite C Lake Anna, VA 22551 Phone: 540-895-9120 ext 29

Cell: 540-535-6439

Email: kathygardner@hughes.net

Web: www.lakeanna-propertiesforsale.com If you are looking to Buy or Sell at Lake Anna give me a call today. I Work Diligently for YOU to Get Results! I will dedicate myself to making the process of buying or selling your home as easy and satisfying as possible for you.

See ad on page 37.

Libby Sandridge - Re/Max Lake & Country

5205 Courthouse Road, Suite C Lake Anna, VA 22551 Phone: 540-895-9120 (Office)

540-967-0282 (Home) Cell: 540-223-0350 Fax: 540-895-9122 (Office) 540-967-2015 (Home)

Email: libbysandridge@remax.net Web: www.homesatlakeanna.com

When knowledge & personal responsibility counts, call Libby Sandridge, your personal accredited buyer's representative. My goal is what is best for you and committed to establishing a long-term relationship based on trust & experience.

See ad on page 9.

Real Estate Agents (continued)

Lil Conner - Re/Max Lake & Country

5205 Courthouse Road, Suite C Lake Anna, VA 22551

Phone: 540-226-4888 or 1-866-266-2643

Email: lilconner@earthlink.net Web: www.remax-lakeanna.com

Finding homes for people, selling homes for people. It's what I do; it's what I love.

See ad on page 41.

Linda Davitt **Phillips Team Realty**

10685 Spotsylvania Avenue Fredericksburg, VA 22408 Phone: 540-834-4499

Fax: 540-834-4470

Email: info@fredareahomes.com Web: www.fredareahomes.com

Whether Buying or Selling a home, our Team provides you with the Highest Level of Customer Service with Every Detail Attended To!

See our ad on page 69.

Realty Companies

Butler Realty

13001 Laké Anna Village Drive Spotsylvania, VA 22551

Phone: 540-895-5003 Fax: 540-895-5256

Email: butlerrealty1@netscape.net

Web: www.butlerrealty.net

Helping people buy, sell and invest in property located at and around Lake Anna. Family owned and operated.

Dockside Realty

4634 Courthouse Road Mineral, VA 23117 Phone: 540-895-9400 Fax: 540-895-9737

Email: dockside@docksiderealty.com

Web: www.docksiderealty.com

If you want to see property by boat, call Dockside -Your #1 Realtor on the shores of Lake Anna. Celebrating 12 years of outstanding service.

See ad on page 20.

The DUNN Team

5755 Courthouse Road Spotsylvania, VA 22551 Phone: 540-895-5855 Fax: 540-895-0593

Email: dunns@lakeannahomes.com Web: www.lakeannahomes.com

We are "Lake Living Specialists" with over 22 years of stress free moves. Resale Homes and Custom Homes with competitive prices. Customer Service and Quality - Second to None. See ad on page 43.

Kelly 'n Kelly Realty, Inc.

5540 Courthouse Road Spotsylvania, VA 22551 Phone: 540-895-5181 Fax: 540-895-5167 Email: knkr@comcast.net Web: www.kellynkelly.com

www.lakeannagetaway.com Experienced, knowledgeable, friendly agents ready to greet you at the KNK Office, along with great Customer Support – a combination

that can't be beat

Lake Anna Island Realty

2991 New Bridge Road Mineral, VA 23117 Phone: 540-894-4400 Fax: 540-894-8838 Web: www.laislandrealty.com

All of our Realtors are full-time residents of Lake Anna with many years of Real Estate

Sales Experience at the Lake. See ad on page 15.

Lake Anna Realty

1425 New Bridge Road Mineral, VA 23117 Phone: 540-894-8888 800-476-6629 Fax: 540-894-8625

Email: lakeanna@lakeannarealty.com

Web: www.lakeannarealty.com

Whether buying or selling, Lake Anna Realty is "Your First Step to Lake Living".

See ad on page 54.

Lloyd's Real Estate & Appraisal Service

PO Box 1266 Louisa, VA 23093

Phone: 540-967-0168 or 1-800-632-0168

Fax: 540-967-0112

Email: lloydsre.appraisals@verizon.net For all your Real Estate and Appraisal needs. Call a professional that has been in business

since 1'955. Lloyd's Real Estate. See ad on page 59.

Re/Max Lake & Country

5205 Courthouse Road, Suite C Lake Anna, VA 22551

Phone: 540-895-9120 or 1-866-266-2643

Fax: 540-895-9122

Web: www.remaxlakeandcountry.com

Lake Anna's Outstanding Agents, Producing

Outstanding Results. See ad on page 18.



106

Realty Companies (continued)

Valere Real Estate, Inc

9942 Kentucky Springs Road Mineral, VA 23117

Phone: 540-894-0445 Fax: 540-894-4777 Email: Valere@mris.com

Web: www.valererealestate.com

Dedicated to serving the community for vacation, residential and commercial real estate

needs since 1987. See ad on page 66.

Restaurants

Chelsea Jo's Restaurant

5152 Courthouse Road Spotsylvania, VA 22551 Phone: 540-895-5070 Fax: 540-894-4061

Email: harleymedic9@aol.com

Non-smoking dining room, smoking bar and deck. Full lunch and dinner menu. Spirits avail-able. Nightly Specials and Carry-Out Available. See our ad on page 31.

Obrigado

109 West Main Street PO Box 1960 Louisa, VA 23093 Phone: 540-967-9447 Fax: 540-967-1173

Mediterranean Inspired Cuisine. Full Bar / Off Premise Beer & Wine Sales. Private Banquet Room Available. Join us at OBQ next door. See ad on page 45.

Robinson's Tavern & Grill

32345 Constitution Hwy Locust Grove, VA 22508 Phone: 540-854-7474 Fax: 540-854-8335

Two Dining Rooms. Non Smoking Bar and Smoking Bar. Five Flat Screen TVs. Operated Ceiling Fans. Civil War Décor. Daily Lunch & Dinner Specials. Come join us for an unforgettable dining experience!

Sanitation

Mo-John's Sanitation

1936 Cartersville Road Cartersville, VA 23027 Phone: 804-375-3050 Web: www.mojohns.com Email: mojohnsss@hughes.net Roll-offs and Portable Toilets.

See ad on page 71.

Security Systems & Services

Lake Anna Security

PO Box 156

Mineral, VA 23117 Phone: 540-894-5758 Cell 540-894-3995 Fax: 540-894-5758

Email: tony@lakeannasecurity.com Web: www.lakeannasecurity.com

Local, Affordable, Professional. Residential, Small Businesses and Commercial: Security, Camera, Intercom, Fire Systems, Gates, Driveway Alert & Central Vacuum Systems.

See ad on page 31.

Septic Systems/Service

American Tank Cleaning Phone: 1-800-360-1269

540-226-3133 Fax: 540-872-4541

Health Department Approved. Quick Service with three trucks. State recommends pumping septic tanks every 3-5 years.

See ad on page 14.

J L Washington Septics, Inc.

7832 Grand Brooks Road Spotsylvania, VA 22551 Phone: 540-854-4539

or 540-845-3022 (Ask for Mike)

Fax: 540-854-5804

Over 20 years experience specializing in installation of septic systems using Advantex, Puraflo and Conventional Systems. Excavation needs including clearing, footers, basements and driveways. Family owned and operated and licensed and insured.

Lakeside Electrical - Septic Pumping Service

4344 Davis Highway Louisa, VA 231⁻17 Phone: 540-967-3000 Fax: 540-967-3079

Email: jp@lakesideelectric.com

Now offering complete pump and alarm services. Call 967-3000.

Y'all have truly built the nicest advertising page I have ever seen in my life. It can only be called outstanding... Thank You!





Spas & Pools

EnviroSmarte

2315 Seminole Lane Charlottesville, VA 22901

506 Shaw Road

Sterling, VA 20166 Phone: 1-800-581-8892 / 434-978-3764 or

703-481-3764 Fax: 419-831-7493 Email: info@envirosmarte.com Web: www.envirosmarte.com

Bullfrog Spas from EnviroSmarte, the ONLY spa with Jetpaks. ECOsmarte Water for Spas, Pools and Homes, Chemical and Salt-Free. THE BEST SPAS, WATER AND PRICE PERIOD!

Payne Pool's & Spa's

571 James Madison Hwy Culpeper, VA 22701

Phone: 540-825-5645 Culpeper Phone: 540-347-2815 Warrenton Phone: 540-661-0000 Orange Fax: 540-825-5433 Email: cathy@paynepools.com Web: www.paynepools.com

Our company provides service to in-ground pools owners. We sell chemicals, pool and spa accessories and parts. We also sell and service Sundance Spas. We sell Gas Logs & Fireplaces. This is our 35th year in business.

See ad on page 44.

Stone & Stucco Products/Finishes

Stone Stucco Solutions

33 McWhirt Loop Suite 104 PO Box 5697

Fredericksburg, VA 22406 Phone: 540-372-7744 Fax: 540-372-7746

Web: www.stonestuccosolutions.com Email: veronica@stonestuccosolutions.com We offer our customers the perfect marriage of products- Stone & Stucco. Fair prices and professional workmanship for every project – Big or Small

See ad on page 51.

Storage Buildings

Capitol Sheds

Phone: 888-828-9743 or 540-399-9001

Web: www.capitolsheds.com

You won't find a better-built building at a lower price. Largest Independent Storage Shed Dealer in Virginia. Handcrafted by the Amish. Register on our web site to win a \$1,000 gift certificate!

See ad on page 69.

Virginia Custom Buildings & Play Center Louisa Location

Phone: 540-967-2000 Orange Location Phone: 540-661-5050 Goochland Location Phone: 804-784-3816

Web: www.buildingsandplaycenters.com Dedicated, dependable, high quality and good service with a large inventory ready to serve you including lawn furniture, carports, play systems, porch swings, picnic tables, wishing wells, arbors and more. 20th Year Anniversary!

See ad on page 71.

Storage Facilities

Cedar Knoll Boat & RV Storage

10630 Kentucky Springs Road Mineral, VA 23117 Phone: 540-872-3150

Cell: 540-872-8925 Fax: 540-872-3150

Web: www.cedarknollstorage.com

Email: tomingrid2@aol.com Just 3.2 miles to Rt 208 Marinas Personalized Customer Service - All stored units personally visited daily – Motor, Boat and Trailer Repair available - Pick-up & Delivery to / from marinas available. Electr. Available. Lighted. New and Affordable. Electricity

See ad on page 22.

Cuckoo Self Storage

PO Box 395 5794 Jefferson Highway Mineral, VA 23117

Intersection of Routes 522 & 33

Phone: 540-894-8600

Web: www.cuckooselfstorage.com Fenced facility with code access, climate controlled, video surveillance, boat and RV parking, indoor restroom and moving supplies available.

Dickinsons Store Mini Storage L.L.C.

5072 Zachary Taylor Highway Mineral, VA 23117 Phone: 540-894-5769 Email: wdickins@louisa.net

Conveniently located on Routes 522 and 208

with 24-hour access.

Lake Anna Boat & Mini Storage

129 Oak Grove Drive Mineral, VA 23117 Phone: 540-894-8180 Fax: 540-894-8177

Email: chris@lakeannastorage.com Web: www.lakeannastorage.com

New units for 2007 with electricity. New sizes

Storage Facilities (continued)

range from 12 x 30 x 10 to 15 x 30 x 10 with a separate entrance door. See ad on page 46.

Surveyors

Bell Surveys, Inc.

30 Industrial Drive, Suite 1B

Louisa, VA 23093

Phone: 540-967-1514 Fax: 540-967-1361

Professional Land Surveyors. Land Planning &

Site Design.

See ad on page 74.

Title/Settlement Companies

Louisa Title Agency

310 East Main Street Louisa, VA 23093 Phone: 540-967-1656

Fax: 540-967-2642 Web: www.louisatitle.com

We combine settlement and title insurance services to streamline the closing process.

See ad on page 68.

Northern Virginia Title & Escrow, Inc.

5700 Fenton Road Spotsylvania, VA 22551 Phone: 540-895-0320 Fax: 540-895-0800

380 Maple Avenue, West Suite 102

Vienna, VA 22180 703-938-3200 703-938-0800

Email: twood@nvte.net Web: www.nvte.net

NVT&E is an attorney owned and operated Title Company committed to providing the highest quality settlement services available. See ad on page 73.

Serenity Settlements

2332 New Bridge Road Mineral, VA 23117 Phone: 540-894-9631

Fax: 540-894-9308

Email: chris@serenitysettlements.com Web: www.serenitysettlements.com

Serenity Settlemen'ts goal is complete satisfaction with your Real Estate Settlement. Remote closings, competitive rates and serving all counties in Virginia.

See ad on page 79.

Tractors & Mowers

Haynes Outdoors

12555 James Madison Highway

Orange, VA 22960

Phone: 800-252-3612 or 540-672-1111

Fax: 540-672-2103

Web: www.haynesoutdoors.com

We cater to the average homeowner all the way up to the large farm or commercial account. Kubota, Husqvarna, Land Pride and Arctic Cat.

See ad on inside cover.

Montana Tractors / Ultra Touch Landscaping, Inc.

4212 Davis Highway Louisa, VA 23093 Phone: 540-967-1919 Fax: 540-967-5501

Email: ultratrouchlandscaping@verizon.net Web: www.ultratouchlandscaping.com

Authorized Montana Tractor Dealer. Everything in landscaping! We are now a Gravely and Ariens Dealer. We can do the job or we can sell

you the equipment to do the job yourself.

See ad on page 55.

Ridgeview New Holland

12521 James Madison Highway

Orange, VA 22960 Phone: 540-672-4900 Fax: 540-672-5023

Email: newequip@ridgeviewnh.com

Web: www.ridgeviewnh.com

We are committed to helping you make the right choice in tractors and equipment. Count on us for help in financing and to provide service and parts support – second to none!

See ad on page 78.

Tractor Hill Equipment, LLC

1770 Mansfield Road Mineral, VA 23117 Phone: 540-894-8770 Fax: 540-894-8772

Cell: 540-748-0740 Email: bill@tractorhill.net Web: www.tractorhill.net

Kioti Tractor and Scags Mower dealer. Woods, Echo & EXmark. New & Used Tractors. Lawn Mowers & Equipment. Complete Service and

Repair on Premises. See ad on page 34.

Tree Service

Complete Tree Service

Harold McPeak

Phone: 1-800-215-1873 Web: www.cuttree4u.com

Serving Lake Anna. Topping and trimming. Complete removal of all debris. Stump grinding. Quality work. Fast Response. Competitive Rates.

Mountain Road Tree Service & Landscaping

Mountain Road Montpelier, VA

Phone: 804-475-9216 or 804-883-7525 Specializing in tree removal, stump grinding and small lot clearing. Landscaping, hardscape and lawn renewal. Family owned, operated and insured.

Veterinarians

Animal Medical Center of Louisa

Dr. Kristine F. Jones Dr. John D, Bandes 4494 Davis Highway Louisa, VA 23093 Phone: 540-967-3132

See ad on page 10.

Fax: 540-967-9224

The Animal Medical Center's knowledgeable staff provides caring medical services for your canine and feline friends. See ad on page 78.

Vineyards/Wineries

Cooper Vineyards

13372 Shannon Hill Road Louisa, VA 23093 Phone: 540-894-5253

Web: www.coopervineyards.com

Open year round; January – March – Weekends Only 11-5 April – December Thursday – Monday 11 - 5. Award winning 100% Virginia Wines.

See ad on page 64.

Lake Anna Winery

5621 Courthouse Road Spotsylvania, VA 22551 Phone: 540-895-5085 Fax: 540-895-9749 Web: www.lawinery.com

World Class wines at an affordable price. Come visit us and enjoy our beautiful country

setting. Picnics welcome. See ad on page 47.

Wakeboard Services

Freestyle Wakeboard Shop

Hunter's Landina

Lake Anna

Phone: 540-854-8790

Email: info@freestyleonline.com Web: www.freestyleonline.com

Closed during winter but opening May 1! We carry all your wakeboard needs from clothing, boards and wakeboard accessories. We also run a wakeboard school and accommodate your needs from private lessons to all day group lessons. See ad on back page.

Water Treatment & Services

Commonwealth H2O – Blue Ridae

3000 Berkmar Drive Charlottesville, VA 22901 (Showroom / Office) Phones: 434-975-4426

540-872-0310 / 540-672-1661 540-829-0621 / 877-975-4426

Fax: 434-978-1999 Email: pwitry@h-two-o.com Web: www.h-two-o.com

Water Conditional Equipment, sales, Installation and Service. Featuring Kinetico, non-electric, non-chemical systems. Call today for a free no obligation analysis. See ad on page 50.

Well Pumps/Well Drilling

ClearWater Drilling

PO Box 65

Bumpass, VA 23024 Phone: 540-872-0304 Fax: 540-872-9792

Email: clearwaterdrilling@nexet.net Web: www.clearwaterdrilling.net

Specializing in residential and commercial water well drilling, pump installation, service and repair. Water filtration systems.

See ad on page 73.

Hanley Well Pump Service


166 Dale Road Bumpass, VA 23024 Phone: 540-872-0307 Fax: 540-872-5293

Email: hanwellpump@aol.com

We solve all types of water problems. Quick response, high quality products and Customer Satisfaction.

See ad on page 52.





Your Source For Adrenaline Sports










wakeboards ~ wakeskates ~ surfers ~ swimwear sunglasses ~ sandals ~ life jackets


www.freestyleonline.com

Hunter's Landing Marina 6320 Belmont Rd. (Route 719) Mineral, VA 23117 540.854.8790



1 Look of Lake Anna's Finest Waterfront Homes





Bay WaterSportS A Division of BC Watersports

800-987-77

What's Making Your Wake?



We specialize in Lake Anna properties and would welcome the opportunity to help you with your real estate needs.
For a free brochure, call us:

1-800-348-1902

Kelly-AN Kelly

Realty, Inc.

5540 Courthouse Road Spotsylvania, VA 2255

E-mails knikt@comeast net

www.lakeannagetaway.com www.lakeannaknk.com <u>www.kell</u>ynkelly.com



Auto • Home • Life • Health

Get the right coverage...

Farm Bureau Insurance is your one-stop source for quality protection. In fact, we offer a wide range of Auto, Home and Life Insurance programs. Plus, we back them up with prompt, professional attention and fast, fair claims service. Call today and let us conduct a comprehensive no-obligation review of your total insurance needs. It's just that simple.



Brian Bickley
CIC, LUTC F, AFIS
Agent

(540) **786-7575** 4016 Plank Rd.

Fredericksburg, VA 22407



Phillip Fraze CLU, ChFC, LUTCF Agent



Jay Garnett

(540) **672-3447** 13438 James Madison Hwy. Orange, VA 22960



Jeff Feagans
CLU, LUTCF

(540)967-1370

407 A East Main St. Louisa, VA 23093

Helping You is what we do best.

LAKEANNA GUIDE 2008

Volume XIV

Lake Anna, Virginia

2008


Welcome to Lake Anna	6
What's Happening at Lake Anna	14
Familar Faces in New Place at Lake Anna Island	18
Cutalong - Coming Along	20
On the Waterfront: Some of Lake Anna's Finest Homes	25
Мар	34-35
Dining at Lake Anna	38
Get Hooked on Lake Anna Fishing	45
The Lake Anna Golf Scene	50
Lake Anna State Park Preview	52
Advertiser Directory	55
Advertiser Index	64



Publisher Ed Blount

Creative Director
Jennifer Armstrong

Account Manager Colleen Lamana




Cover Photo by Jennifer Armstrong

The Lake Anna Guide is published annually by Special Designs, Inc. 5753 Courthouse Road Spotsylvania, Virginia 22551 All rights reserved.

> Phone: 540.895.0100 Fax: 540.895.9758 www.lakeannainfo.net

Advertising rates available upon request.
While all reasonable efforts to verify times, dates, and facts have been made,
Special Designs accepts no responsibility for any inaccuracies.
© 2008 Special Designs








Wow, what a year! Lake Anna experienced a lot of change in 2007. Since its inception, Lake Anna has gone from a small hidden treasure in central Virginia to a burgeoning community and vacation destination. Each year, more people flock to Lake Anna – some for its lovely scenery, others for the outdoor activities – no matter what the reason for the interest of visiting, people have a plethora of reasons to stay. Lake Anna is a unique place in that you have the pace of small-town living and the growing opportunities of a much larger metropolis. With new developments and facilities closer than ever. Lake Anna residents will have more of the comforts of modern-day conveniences closer to home. Plans for golf courses, hotels, grocery stores, pharmacies, banks, and much more are in our sights.

The Lake Anna Island has started construction at the Route 208 bridge, the location of a new and exciting development named Lake Anna Grand Resort. The Cutalong Golf Course & Commercial Development project is moving closer to becoming a reality with a new layout that will create a hub of activity at the intersection of Route 208 & Route 652 and has recently signed an anchor! Lake Country Power & Sport have purchased Anna Point Marina and are now Lake Country Marine -- for boat sales, service, parts, accessories, rentals, and more.


This guide presents much of the best that the lake has to offer. In the following pages, you will find more details about these developments as well as many of the wonderful businesses in the area that help Lake Anna grow! Our accompanying online website has a large business directory, an online message board, more Lake Anna information, an events calendar, up-to-date real estate listings, and much more. Please log on to www.lakeannainfo.net to get started!

- The Lake Anna Guide





Your Source For Adrenaline Sports







WAKEBOARDS · SUMMER APPAREL

www.freestyleonline.com

Hunter's Landing Marina 6320 Belmont Road (Route 719) Mineral, VA 23117 (540) 854-8790

Wind River Homes



Builders of the Finest Homes

Model Open Mon. - Fri. 10 - 5 Sat. - Sun. by Appointment

> 296 Davis Highway Mineral, VA 23117

540-894-8523

www.windriverhomes.net

LAKE ANNA LAND SALE!



TWO GREAT SUBDIVISIONS LOCATED AT THE LOWER END OF LAKE ANNA WITH EASY ACCESS TO FREDERICKSBURG, RICHMOND & CHARLOTTESVILLE



CROSSING/FOREST

IT'S ALL ABOUT CHOICES - LOTS RANGING FROM 1½ TO 21 ACRES, SOME WITH LAKE ACCESS, LOTS WITH A POND, LOTS WITH MEANDERING STREAMS, AND PLENTY OF ROOM FOR HORSES WITH A THREE MILE HORSE TRAIL!


ERICA POLANEC (540) 894-1222





DICK LUKSTAT (540) 273-8419

Discover Lake Anna



Financing that's as unique as the property you want to buy.

- Home Mortgages Estate Properties
 - Large and Small Acreage Lots
 - Construction and Remodeling
 - Barns and Stables


409 E. Main Street Louisa

540-**967-2222**


www.colonialfarmcredit.com














Dream Big or Small.

Lindal Cedar Homes offers a wide variety of unique plan sizes and styles—from soaring dream homes to cozy lake getaways. Discover the beauty of Lindal's expert planning, solid post and beam construction, premium materials and an exclusive lifetime structural warranty. You'll discover the difference a truly personalized home can make, perfectly sized to fit your needs. Call or stop by and ask about our Planbook.

INDEPENDENTLY DISTRIBUTED BY:

Cedar Crest Enterprises, Inc. 1818 Page Road Powhatan, VA 23139 866 411-1620

http://www.lindal.com/cedarcrest/





BERT STEELE, CUSTOM HOME BUILDER HOME: 540-371-9480 CELL: 540-840-5115

Gustom Home Builder who pays close attention to details. We take great pride in our work & craitsmanship. Special care and attention is given to every home we build as it we were building for our own family.



17 Years of Experience

Other Plans Available

We Can Build From Your Plans or Ours


References Provided Upon Request

Assistance in Locating the Home Site of Your Dreams




JOSHUA

Exclusively represented by The Dunn Team at RE/MAX Lake & Country Office: (540) 895-5855 Cell: (540) 273-8258 www.lakeannahomes.com or www.spotsylvania-homes.com





THE SOURCE FOR ALL OF YOUR LAKE ANNA ADVENTURES



Virginia Gander Mountain Locations

Fredericksburg 3708 Plank Road Fredericksburg, VA 22407 (540) 548-1330 Richmond 10150 Lakeridge Parkway Ashland, VA 23005 (804) 550-2414 Winchester 251 Commonwealth Ct Winchester, VA 22602 (540) 868-9312

COMING MAY 2008 - Roanoke Gander Mountain

www.GanderMountain.com · 1-800-282-5993



Another year and another slew of projects underway at Lake Anna. The most noticeable new project early in 2008 in the first phase of the Lake Anna Yacht Club. The covered slips at the Louisa side of the Route 208 Bridge are now available. These slips offer a unique advantage to part-time residents and vacationers

in that you can own your own boat slip without having to purchase property. Property owners on the private side of Lake Anna can also own a slip at the Yacht Club to easily access the public side of the lake.

The Lake Anna Yacht Club promises its members "the ultimate club experience" with varying degrees of membership and perks to accentuate your time at Lake Anna. You can visit www.lakeannayachtclub.com for more informa-

tion or to find out how to reserve one of these docks today. The location is adjacent to the Lake Anna Plaza, which is a community with its own amenities that currently has maintenance-free, waterfront townhomes along the shoreline that offer panoramic views of the lake without having

the upkeep of a single family home.

The Lake Anna Yacht Club will be working in association with a new premier waterfront destination coming to the area called Lake Anna Grand Resort, also at the New

Bridge location. With plans for 36 hotel rooms and 60 luxury condo units, pre-sales are expected to start in the early summer of 2008. The planned resort will include an indoor swimming pool, restaurant, meeting & conference space, health club, spa, and much more.


DOMINION BIOLOGIST GEORGE BIRDSONG HELPS HUNDREDS OF FLY FISHERMEN ENJOY VIRGINIA'S CATCH.

Tie's part of a team of scientists from Dominion whose job is to preserve our state's natural resources. For example, at Back Greek in the Allegheny Highlands when Dominion built its hydroelectric station, the team worked with the Virginia Department of Game and Inland Fisheries to protect the local trout, plants and even insects. And today, it's one of Virginia's Elue Ribbon trout streams. The work is never-ending—at Back Greek and all over Virginia. But, then again, so is Dominion's commitment to the environment.

WHAT WE DO EVERY DAY, POWERS YOUR EVERY DAY.








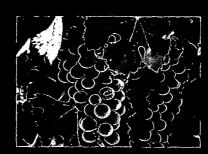


Bring Your Pet By Car or Boat!

By Appointment Only, Please

www.LakeAnnaPetGrooming.com





Our philosophy is simple. At Lake Anna Winery, we strive to create a wide variety of wines to appeal to a wide range of palates. There is no perfect wine for all situations, only perfect times for all wines.

DIRECTIONS:

Located only 2 miles from scenic Lake Anna on Rt. 208 & only 20 minutes from Historic Fredericksburg. Situated on 75 beautiful rolling acres in Spotsylvania County.

2008 Events

Mother's Day Jazz May 10

The Virginia Renaissance Faire May 17-18, May 24-26

May 31-June 1, June 7-8 & 14-15

Jazz in the Vineyard for Father's Day June 14

Cajun Zydeco July 5

Wine & Whiskers July 19

Lake Anna Country/Bluegrass Jamboree August 9

Last Days of Summer Jazz August 30

Octoberfest October 4

LAKE ANNA WINERY

5621 Courthouse Road, Spotsylvania, VA 22551

Hours: Wed. - Sat. 11-5, Sunday 1-5

www.lawinery.com

540-895-5085

Both the Lake Anna Grand Resort and the Lake Anna Yacht Club will create a commercial epicenter and add to Lake Anna's appeal.

With both of these new projects on the horizon, along with the Cutalong project (see page 20), it

looks to be an exciting time for Lake Anna.

The owners of Lake Country Marine have been steadily making improvements to their businesses

since their purchase of Anna Point Marina last year. The company now offers boat sales, service, rentals, storage, detailing, valet service, along with the full-service marina.


In 2008, Lake Country Marine will be launching a new storefront on Anna Point Lane called The Boating Store, which will have all kinds

of boating accessories and parts available in stock or, if unavailable, can be shipped to Lake Anna overnight, eliminating the need to travel outside the area for your boating needs.

Lake Country Marine is established as a


top boating dealer at the lake and now in addition to their existing lines, including Yamaha WaveRunners and Sport Boats, will now carry Hurricane, Aqua Patio, Sweetwater, and Malibu

Boats. Plus, they offer on-water delivery service with your purchase. Their service department features 5-star Yamaha Certified technicians and Lake Country Marine takes time with their customers to help them choose the right boat for them. Visit them on the web at www.LCMarine.com.













In 2007, Blount Realty owner Bill Blount retired from the Lake Anna real estate industry. A longtime mainstay in the area, Blount Realty was the first real estate office at Lake Anna. Bill's son, realtor B.J. Blount, took over the office and with a few new partners, has created Lake Anna Island Realty.

Once Blount decided to start a new company, he wanted to bring in other local realtors to form a great talent roster. Joining Blount in establishing Lake Anna Island Realty are Kathy Brodie, Dave Guna, and Dick & Jennie Lukstat.





The partners at Lake Anna Island Realty look forward to helping customers buy and sell residential property as well as getting involved in the commercial opportunities at the lake. "We hope to play a part in frontiering good, strong commercial development at Lake Anna," Brodie said.

The personal relationship with their clientele is also a priority. According to Dick Lukstat, "we have customers who have become lifelong friends."

The new team knows how important realtors are to their customers and vice adds Blount, "we versa, want to be known for our honesty and faithfulness to customers."



NO AUDIO OR

Adams and Anderson, LLC Present: - 25th Annual -

JULY 17, 18 & 19, 2008 พิลัเริจที่ park • minêrâl, va







(Saturday, 19th)



WALTON PARK

MINERAL.

DOVLE LAWSON & ODICKSHAFE "IBMA Vocal Group & Gospel Recorded (Thursday, 17th)



LARRY SPARKS & THE LONESOME RAMBLERS







THE LEWIS FAMILY



BILL EMERSON-WAYNE TAYLOR & THE SWEET DIXIE BAND (Thursday, 17th)



PAUL WILLIAMS & THE VICTORY TRIO (Thursday, 17th)



(Saturday, 19th)



THE JAMES KING BAND



CAROLINA SONSHINE (Saturday, 19th)



CHUCK WAGON GANG (Thursday, 17th)

HOT FOOD/CONCESSIONS

MUSIC RAIN OR SHINE • TENT PROVIDED

ROUGH CAMPING • \$25 PER WEEKEND

LIMITED CAMPER HOOK-UPS (water & electric)



THE MAGGIE VALLEY BOYS (Thursday, 17th)







ADVANCE AT GATE:

530.00

This Festival is Co-Sponsored by: MINERAL VOLUNTEER FIRE DEPT.



FOR TICKETS e details and free mailing list, contact: Adams and Anderson, LLC

Dahlonega, GA 30533 Phone: (706) 864-7203 For Camping Call: (540) 894-9811

SHOWTIMES: THURSDAY, 12 Noon'til 10:00 p.m. (Open stage 11:00 a.m.) ... RIDAY, 12 Noon 'til 10:00 p.m. (Open stage 11:00 a.m.) .

SATURDAY, 12 Noon 'til 10:00 p.m. (Open Stage 11:00 a.m.).\$30.00. ... \$35.00 3 DAY ADVANCE (Weekend Ticket Special)*\$75.00 Children Ages 6-13, \$15.00 per day, 3 days \$40.00 Children Under 6 FREE with Parent * ADVANCE TICKET ORDERS MUST BE RECEIVED BY JULY 7, 2008

40) 286-0214

BEST WESTERN CROSSROADS INN & SUITES Western 135 Wood Ridge Terrace, Gordonsville, VA 22942

	Ŀ	(54
- D.	 	

- Strictly Enforced -

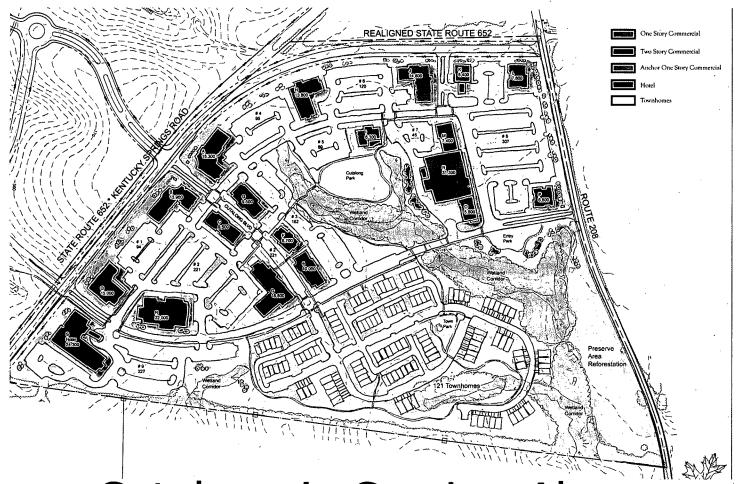
VE RESERVE THE RIGHT TO REFUSE ADMISSION TO ANYON PLEASE BRING LAWN CHAIRS. NO HIGH BACK OR LOUNGE CHAIRS.

verages or Pets Allo

NAME	
ADDRESS	
ату	. STATE ZIP
uir	
Please reserve	tickets at \$ each for

Real Estate Classifieds @ LakeAnnaInfo.net

See Property & Home Listings From Realtors & Owners in one convenient location!



Cutalong is Coming Along

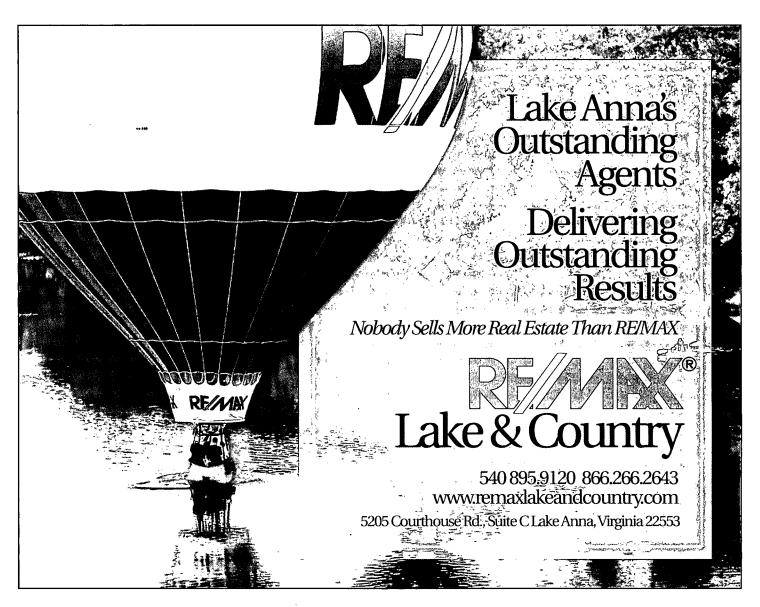
Newcomers to the Lake Anna area may have heard the name Cutalong, but most residents recognize the name of the golf course, commercial and residential complex that has been proposed over the last few years. Cutalong developer Matt Benes wants everyone to know that the project is on its way.

Why is it taking so long to get started? "Red tape and paperwork," Benes explains. "We need to get our CDA [Community Development Authority] bond and the bond market is tough right now. We are doing cost analysis to secure the bond, but before we can move forward, the CDA and Board of Supervisors has to approve our analysis."

The good news? A grocery anchor has been signed. The golf course is still moving forward. "We have our sewer permit with zero discharge," said Benes. "We are prophering \$100,000 to clean Contrary Creek," he said.

The complex would also see an adjustment in traffic at the intersection of Route 208 and Route 652, Cutalong's location. The developers have spent \$60,000 on engineering the realignment of the intersection, making Route 652 perpendicular to Route 208, removing the fork in the road that many use to travel to homes and businesses on the private side of the lake.

The plans for the development include 121 waterfront townhouses, the aforementioned




grocery store, other retail outlets, and a hotel in what is labeled as a "retail village". The plans for the property also include a park. The plans are to create an urbanistic facade with dual entrance to the shops along Cutalong Boulevard, allowing residents of the home sites to drive or walk to their favorite shops.


The Cutalong development will also include a waterfront clubhouse with pool, fitness center, tennis, and fine dining restaurant. This 1,000 acre community will truly be a one-stop destination that will draw both current residents and new tourists to the lake.

The developers have made every attempt to preserve the natural beauty of Lake Anna when designing the layout of the project. Each home at Cutalong will have a size limit, so as to not dominate the existing scenery.

Cutalong is planning to "offer a convenient, rustic getaway with all the comfort and amenities the urban dweller demands." Visit the Cutalong website at www.cutalong.com where you can also sign up to place your name and contact information on the "Priority Reservation List" to receive information about home sites and other opportunities as they are ready.

Lake Anna Info.net Lake Anna Guide 21






Locksmith Link



Louisa, Va 540-894-4198

FRED LINK, CLS, RST, CJS

Auto • Residential • Safes • Commercial Computer Program Auto Keys Lockouts • Safecracker • Keyless Remotes




turn to shine

www.dukescreekmarina.com

DUKES CREEK MARINA 3831 Breaknock Rd, Bumpass

(540) 895-5065

22






310 East Main Street P.O. Box 276 Louisa, VA 23093

540.967.1656

Fax: 540.967.2642

E-mail: info@louisatitle.com www.louisatitle.com








Ready for a distinctive change?

Building cottage-style homes in Orange, Louisa, Goochland, Hanover, and Spotsylvania.

Over 25 years of design and building experience.



Fouthern

IMAGE


Design Builders

540.872.5900

ww.SouthernImagebuilders.co

23





There's opportunity here

BB&T

Around here, it's "Hi, Bob"


instead of "Hi, Sir."



540-894-5411 223 Mineral Ave., Mineral, VA 23117

BANKING INSURANCE INVESTMENTS

©2008 8B&T. BBT.com



- Custom New Homes
- Home Planning & Design
- Customized Floor Plans
- Building Site Evaluation
- B.S. Building Construction Management, BYU

Vance Dunn Class A Contractor Office: (540) 895-5855

Cell: (540) 273-8257

www.lakeannahomes.com

UN THE Vaterfront

nese are just some of the mazing waterfront homes irrently for sale in the Lake nna area. Each has their wn distinct characteristics nd special amenities that

ake it a one-of-a-kind find.

hether you're in the arket for one of these ocial homes on the shore just like to appreciate the ew, the following pages were built for you.





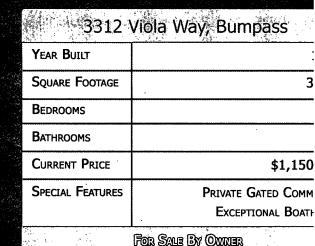




Plus Bonus Photo Tour!





This custom home built by Page Butler has water views room. An open floor plan boasts two floor-to-ceiling sto large 2-car garage. The homeowner is a dock builder a has built a tremendous boathouse with two covered boat lifts and tiki bar. More than 200' feet of waterfront to en



Call for Showing

private sandy beach.





2005

4,500
. 5
5 & 1/2
\$1,275,000

PRIVATE COVE &

1200' OF WATERFRONT


ED BY: LAKE ANNA ISLAND REASTY
((540)) 894-4400

www.LAislandRealty.com

FS

vs from nearly every room, this home nowcase of the beauty Lake Anna has des covered boat slip with lift at the ome's open floor plan features two

ome's open floor plan features two gym, and hot tub. An oversized 2-car enient for parking and storage. The built with superior craftsmanship throughout.





master bedrooms with luxury baths that o covered porches. Luxurious 10' celings & t cherry wood floors throughout add to the b this home. The lower level has a kitchen, re wet bar, great for entertaining. The home co a garage equipped to store your boat, alon

57 Stonewall Court, Mineral

\$1,40

EXPANSIVE

double-lift, covered boat dock with screene

SQUARE FOOTAGE	
BEDROOMS	
Ватнгоомѕ	

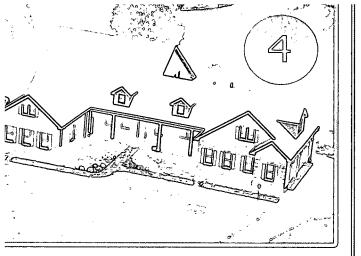
CURRENT PRICE

SPECIAL FEATURES

YEAR BUILT

Multiple Covered F
Listed By: The Dunn Team
(S40) 395-5355
www.lekeannehomes.com





651 Bearcastle Drive, Bumpass

1982

5,550


YEAR BUILT


SOUARE FOOTAGE

	· 1
BEDROOMS	. 4
BATHROOMS	4 Full Bath, 2 Half Bath
CURRENT PRICE	\$1,700,000
SPECIAL FEATURES	PANORAMIC VIEWS More than 700' of Shoreline

Listed By: Kelly Wikelly Real Estate 300 - 343 - 1902 www.kellynkelly.com

is contemporary 5,550 square foot Cape Cod has attracted oversized garages, with four bays in all. All with entertaining in mind with a natural sandy ach with pier and concrete ramp. Wonderful great m has unobstructed water view. Retro game room is great for indoor fun.





This upscale log home is on over 4.5 acres with 7 of waterfront. The spacious home has an open fit plan and nine skylights that let in plenty of light Massive boathouse has five electric lifts, tild bar, a spiral staircase that leads up to the sun deck. Thouse is completely furnished with a pool table a games galore for fun for everyone!

1979

2,927

\$1,600,000


LARGE ONE-OF-A-KIND BOATHOUSE

COMPLETELY FURNISHED

_i 11009	Lucks Road, Bumpass
YEAR BUILT	
SQUARE FOOTAGE	
BEDROOMS	
BATHROOMS	
CURRENT PRICE	\$1,60

SPECIAL FEATURES


Listed By: Lake Anna Island Ready (540) 894–4400 www.laislandReally.com








7, 00	THE WEST WEST
129 Be	rnie Circle, Mineral
YEAR BUILT	2007
SQUARE FOOTAGE	5,000
BEDROOMS	3 Master Suites
Ватнгоомѕ	4 & 1/2
CURRENT PRICE	· \$1,250,000
SPECIAL FEATURES	Outdoor Living Space Stone Facade & Waterfall
	Bye Laxe Anna Island Ready ((540)) 894–4400 ww.LaislendReeliy.com


The outdoor space is truly amazing in this 3-level waterfront home. Large master suites are spacious and the great room has 30' cathedral ceilings to give this home an open, airy feel. Windows along the back of the home open to many decks, waterfall, and swimming pool. Please take a look at the following pages for an extended tour of this home.













The outdoor kitchen, cabana, waterfall & pool flow as if carved from nature.

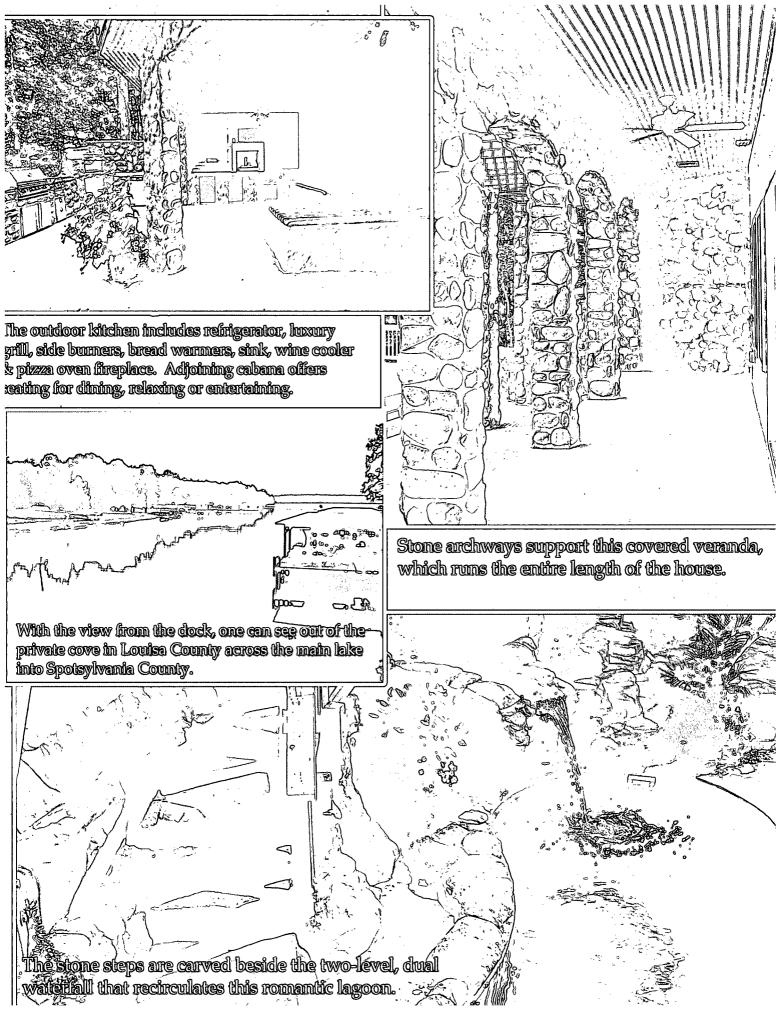


The patio, with private garden, leads to anched stone carport.





Custom-built cart path resembles giant boulders that lead to every level of Bay Castle Resort:
The builder designed this so that residents of all ages can have access to entire outdoor space.





Hand-carved logs are tied together with rope to create a unique railing. Hand-built acrylic panels were created & installed between logs to accentuate the view. Maple flooring is luxurious and easy to maintain.

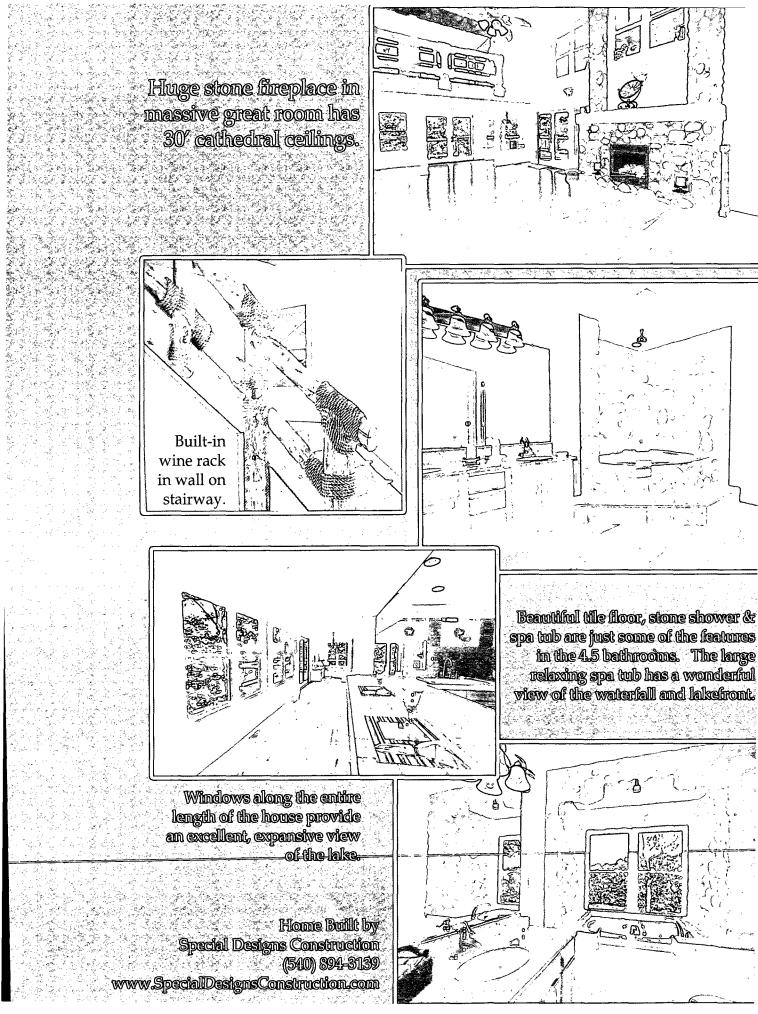




High-end
KitchenAid
appliances are
throughout the
deluxe kitchen
with a french-door
refrigerator &
bottom-drawer
freezer. Custom
tile countertop
extends out
creating a wraparound bar for
entertaining.

Breakfast nook provides extra seating for dining with incredible views of the water below.





LAKE ANNA MAP

ILOUISA

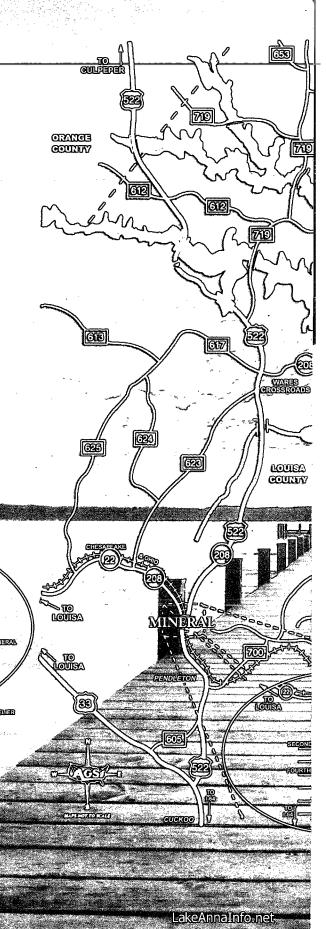
Lake Anna touches three counties: Louisa, Spotsylvania & Orange

17 Miles Long

More than 220 miles of Shoreline

Nearly 13,000 acres

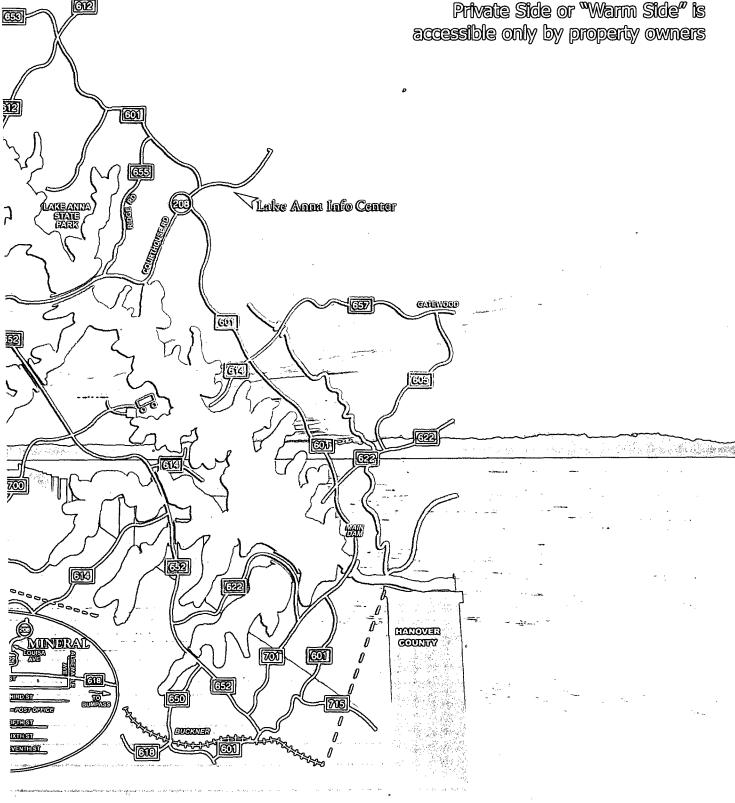
Centrally located between Fredericksburg, Charlottesville, Richmond, Northern Virginia & Washington, DC




LAKE ANNA MAP

Public Side or "Cold Side" of the Lake is approximately 9,000 acres

Private Side or "Warm Side" is








www.christopherruncampground.com

Full Service Campground

50 Wet Slip Marina
Convenience Store
Hot Showers
Playground
Cabins
Game Room • Live Bait


(540) 894-4744


Lake Anna's Premier Camping Destination



7149 Zachary Taylor Hwy • Mineral, VA 23117 • 6.5 Miles North of Mineral on Rt. 522

Lake Anna Guide LakeAnnaInfo.net





THINK WE CAN'T POSSIBLY MAKE IT ANY MORE ATTRACTIVE? THINK AGAIN.

All it takes is the simple addition of the industry's best 10-year limited warranty. That makes a unit designed for looks also designed to last. Considered along with a weatherproof top and a new noncorrosive basepan, the end result is Trane's most reliable air conditioner yet. It's a thing of beauty. Designed, tested and built to last.



www.trane.com

A & M Mechanical

15510 Montanus Drive, Suite F Culpeper, VA 22701

Serving Lake Anna's traditional & custom homes, installing new systems or replacing existing equipment. Also specializing in duct cleaning.

(540) 829-4000 or (540) 829-6000 Fax: (540) 829-1060



Phone - 540.895.4050 Fax - 540.895.9758 5753 Courthouse Road, Suite 3 Spotsylvania, VA 22551

lakeannadesign@comcast.net www.lakeannadesign.com



More dining choices are available now than ever before at Lake Anna. Here are just a few of our picks for restaurants in the area that offer different cuisines, atmospheres, and dining experiences.

Tavern on the Rail

81 Tavern Road, Just 5.5 miles outside Mineral (540) 872-7245 www.tavernontherail.com Hours: Thursday 5 - 9 p.m. Friday & Saturday 5 - 10 p.m. Reservations Suggested

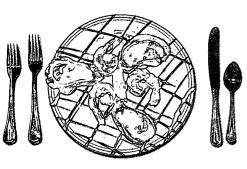
Nestled along the railroad in Mineral, Tavern on the Rail is a rustic retreat with an endearing oldfashioned decor. The kitchen at Tavern offers classic favorites, including premium steak and seafood, along with impressive homemade The menu also includes lighter fare sauces. including deluxe sandwiches and homemade desserts. The lower level includes a full bar and cozy booths that lead to the outdoor patio, suitable for dining during great weather. Tavern owners Melody and Ken Bowers have recently expanded their main dining room and have created a one-of-a-kind dining experience just minutes from Lake Anna.


Hubba's Place


6276 Courthouse Road, Spotsylvania (540) 895-9274 Hours: Tuesday - Friday 11 - 9 p.m. Saturday 11 - Midnight Sunday 11 - 8 pm Closed Mondays

Open Tuesday through Sunday for lunch and dinner, Hubba's Place is quickly building a following at their location on Route 208 in Spotsylvania. Between 8 and 11 a.m. on weekends, breakfast is served. Plus, each Saturday between 8 p.m. and Midnight is Karaoke Night! Beginning in 2008, Hubba's will be serving all varieties of fresh seafood and will even house its very own live lob-"Everything we do here is from ster tank. scratch," says owner Steve Walacavicz. "We pride ourselves on the freshness of our food and that it's the same every time." He also hopes to expand the building to add seating and additional parking for patrons in the near future.











Directions, information
& our full menu
available at
TavennOnTheRail.com




Hlows: Thusday 5–9 Hiday & Saturday 5–10

Reservations are suggested for diming in the main room on Pridays

& Saturdays.







UIICISCU JU 3

5152 Courthouse Road, Spotsylvania (540) 895-5070 Hours (starting April 1): Sunday - Thursday 11- 9 p.m. Friday & Saturday 11 - 10 p.m. Bar stays open according to patronage; closing no later than 2:00 a.m.

Chelsea Jo's is well known in the Lake Anna area for their daily dine-in specials. Tuesday is Mexican Night, Wednesday is Hamburger Night, Thursday is Italian Night and Friday offers the one pound spiced shrimp special. With a full lunch & dinner menu, customers can choose to dine in the non-smoking dining room, outdoor deck, or get their order to go.


Obrigado

109 West Main Street, Louisa (540) 967-9447 www.obrigadorestaurant.com Hours:

Lunch: Tuesday - Saturday 11 -3 Dinner: Wednesday - Saturday 5:30 - 9 Brunch: Sunday 10 - 2

Obrigado (pictured below) offers a Mediterranean influenced menu right on Main Street in Louisa. Live music can be enjoyed by customers every Friday night. In 2008 you can also visit OBQ next door for lunch Tuesday through Friday from 11-3 for wonderful homemade barbeque. Catering also available for your special events or meetings.





Lakeview Restaurant

6320 Belmont Road, Mineral
(540) 854-8333
www.gotolakeviewrestaurant.com
www.gotonowakezone.com
Hours: Monday - Saturday 11 - 10 p.m.
Sunday 9 - 10 p.m.
Sunday Breakfast Buffet: 9 - Noon

Lakeview Restaurant offers its diners a beautiful, wide view of Lake Anna from the dining room. All-You-Can-Eat steamed shrimp is available all the time, while Friday's Special is Alaskan Snow Crab Legs and Saturday's Special is Prime Rib. The No Wake Zone offers a full bar and outdoor seating overlooking the lake.

Roma's Italian Restaurant

406 E. Main Street, Louisa (540) 967-1666
Hours:


Sunday - Tuesday 11 - 9 p.m. Wednesday - Thursday 11 - 10 p.m. Friday & Saturday 11 -11 p.m. www.romalouisa.com


Roma's Italian Restaurant has been a staple in Louisa County for years. New sports bar, pool tables & conference rooms make this the perfect place to entertain. With recent expansions, it's a great time to see the improvements to this local classic.


Mineral Restaurant


42 Davis Highway, Mineral (540) 894-4927


Hours: 5:30 a.m. - 9 p.m. (7 days)
Traditional Diner in the Town of Mineral offers
traditional fare at low prices. Open early every
day with a full breakfast menu. Make sure you
try their pizza and steak & cheese sub!













New in 2008!




for all your boating parts & accessory needs If it's not in stock, we can order overnight!









S-STAR SYMMANA

CERVICE SERVICE Lake Country Marine 13703 Anna Point Lane Mineral, VA 23117

540-895-5575 www.lcmarine.com







Evergreen Irrigation & Landscape Services, Inc.

Underground Sprinkler Systems • Landscaping • Landscape Lighting Grading • Pewer Petthways • Reteithing Walls • Broston Control

Phone: 540.854.7000 Fox 540.854.0172

E-mail: kstaymates@hughes.net www.evergreenservleesva.com







Get Hooked on Lake Anna Fishing!

Fishing enthusiasts come from far and wide in search of Lake Anna's largemouth bass, crappie, striped bass, bluegill, catfish, walleyes, and white perch. Stockings of the lake started soon after its inception in 1972. Currently, the lake is abundant with freshwater species re-stocked annually by the Virginia Department of Game and Inland Fisheries.

Many guides recommend going out during off-peak times. Fishing during the winter will have less competition and much less disturbance from heavy boat traffic. Another alternative is night fishing, which during the summer, is a great way to avoid the high temperatures. If you can find a spot where the water is clear, the fish are more likely to show themselves during the night.

Jim Hemby, from the Lake Anna Striper Guide Service, recommends checking out the catches posted at the marinas around the lake. The marinas may also be able to tell you what baits have been working for their customers. Jim says "call a guide and ask his advice on how and where to fish the lake" or use the service for a day to pick up techniques and areas that will help find the fish that the lake is known for.





Complete Evilding Stone and Landscape Stone Supplier

Let one of our authorized contractors design and build a walkway, patio, outdoor fireplace, sea wall or retaining wall for you.

Building Stone : Flag-Stone : Wall Stone : Landscape Stone | Eldorado Stone : Stone Craft : Top Soil : Pavers

Retaining Walls . Building Sand . Mulch Now Open

Stone Center Manassas 10405 Nokesville Road Manassas, VA 20110 703.393.2828




Stone Center Fredericksburg 8241 Jefferson Davis Highway Fredericksburg, VA 22407 540.891.7866



Emest Grigsby is a local builder with more than 30 years of experience in the Lake Anna area.

Please call for more information: (540) 895-5607 Call: (540) 809-47727

Ernest Grigsby Construction







Lake Anna Island Realty

Your Bridge to Lake Anna Properties



Toll Free: (800) 476-6629 www.LAIslandRealty.com (540) 894-4400



Please contact one of our agents!

BI Blount Principal Broker (540) 872-1177

Kathy Brodic Supervising Broker (540) 394-7122

Jennie Lukstat Associate Broker (540) 273-7321

Dick Lukstat Realtor (540) 273-3419


Dave Guma Realtor (540) 903-9428 Erica Polanec Reallor (540) 394-1222

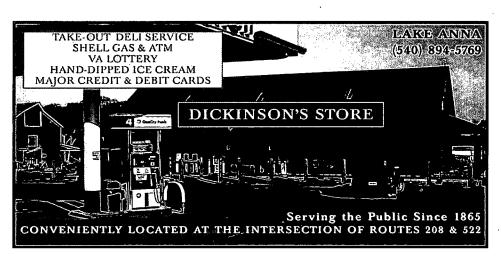
Kevin Simpson Realtor / Rental Agent (540) 894-6728













Mortgages Come in Many Flavors and Chase Has Them All

- 0 Points
- Low Rates
- Low Closing Costs
- Refinance
- CHASE New Construction
 - Home Equity Loans
 - Lot Loans
 - Double Wides


Ask About the Lake Anna Special!

New Lake Anna Office!

Gene Newman

Lake Anna, Virginia Chase Home Mortgage Finance

540.894.0471 Licensed in All States




"Over 30 Years Experience Specializing in Window Coverings and Home Furnishings."



540-872-6970 www.DecoratingOnAShoestring.info









Quality Custom Homes

"Choosing a builder for your new home is not an easy task. Our hope is that our commitment to quality & to customer satisfaction will help you decide to choose Lake Country Homes"

Derek Dequaine President













BUILT FOR TODAY AND TOMORROW

Phone: 540/872-5401 Fax: 540/872-5471 www.lakecountryhomesinc.com



Golf is a popular pastime for many in the Lake Anna area and golfers have many options for a great round locally. In the nearby town of Louisa, Tanyard Country Club is a member-owned private club that allows public play on the par 72 course that traverses rolling terrain with water and woods. The 18-hole course was redesigned in 1995 by Tom Clard of Ault, Clark and Associates. The Country Club also offers two Hydro tennis courts, swimming pool, exercise room, restaurant and bar. Catering is available to the general public and many great packages are available that will fit any budget. The clubhouse is available as a meeting space and the outdoor pavilion in the pecan grove provides picnic seating alongside the course. Please visit www.tanyardgolf.com for more information.

Approximately 25 miles from the lake, golfers can experience Pendleton Golf Club, designed by Thomas Walker, former lead designer at the Gary Player Design Company. The 18hole course stretches to over 7,000 yards as it meanders through the woods of Ruther Glen. The golf instructors have over 30 years experience teaching to a wide range of golfers at all skill levels. The pro shop has a large selection of top quality golf equipment, apparel, and accessories for everyone. Gift certificates are available and would make the perfect gift for any area golf enthusiast! Currently, the Pendleton Golf Club is offering guests a free greens fee on your first round on the course if you log on to their website at www.pendletongolfva.com/LA and view their other ongoing promotions.



- · New and Used Boat Sales
- Camping
- Boat Rentals
- Full Service Mechanics
- Boat Launching
- Convenience Store
- Dock Supplies
- Boat Storage
- Marine Service
- · Hunt Brothers Pizza

www.dukescreekmarina.com

540-895-5065

Service: 540-895-0655

3831 Breaknock Road Bumpass, VA 2<u>3024</u>



Tanyard is a member-owned private club which offers public play and catered golf outings on its newly upgraded 18-hole, par 72, championship length golf course. This player friendly course with its four sets of tee markers will challenge the low handicapper, but it is designed and built for the enjoyment of the novice as well.

Our Full Membership Includes:

Golf

Tennis

Restaurant

Bar

Swimming Pool













Membership and Inquiries (540) 967-1117 Tanyard Country Club, 404 E. Main Street / P.O. Box 506, Louisa, VA, 23093

PENDLETON GOLF CLUB

Ladysmith, VA

A New Destination for Golf

Approximately 25 miles east of the Lake

Circlenging, Affordable Colf Close to Home

Log onto www.pendletongolfva.com/LA to receive a free greens fee on your 1st round!




For your tee time call (804) 448-4727

Directions: Only 16 miles east of Lake Anna -Eastham Rd.* Left onto Greens Corner Rd./Arritt Rd./Lewistown Rd* Right onto Fairview Rd.

* Bear right onto Partlow Rd./Ladysmith Rd.* Right onto US 1* Pendleton 1 mile on Right

Lake Anna Guide

• Free Birthday Golf



Nestled on the shores of Lake Anna in Spotsylvania County, about 25 miles southwest of Fredericksburg, is a 2,058-acre state park that features a very popular swimming beach and concession/bathhouse complex. The guarded beach is opened seven days a week from Memorial Weekend through Labor Day Weekend. The new water view two-bedroom cabins are fully equipped with a working fireplace, a full kitchen and bath and roomy porches. Private docking space is provided for cabin guests that would like to bring their boats. Camping sites includes electric and water hook-ups, modern bathhouse and laundry facilities. While boating and fishing are two of the major attractions on the lake, many guests enjoy the thirteen miles of trails through hardwood forests. Spring, summer and fall display a variety of fauna, flora and wildlife. Park guests are invited to bring their bicycles or horses to experience 10 miles of multi-use trails through the park. Over all, the park provides eleven trails that total over 13 miles. The trails are on moderate terrain. Leashed pets are permitted, leash length not to exceed six feet. The park and trails are open from 8:00a.m. to sunset.

For the physically challenged visitors, the park offers an accessible-fishing facility on a 1.5 acre stocked pond located behind the visitor center. Pond fishing is opened everyday and can also be utilized by children age 15 and under. During the summer season, the park's Visitor Center is opened on the weekends. Guests of all ages can have fun learning through educational programs such as Panning for Gold, Goodwin Gold Mine Tours, Seining for Fish and Pontoon Boat Tours. Gold Prospecting Workshops are offered twice a year.

With all there is to do at Lake Anna State Park, it is no wonder that it is one of Virginia most popular parks. For more information, please call the park at (540) 854-5503 or visit the website at www.dcr.virginia.gov

Lake Anna State Park

Your Scenic Property on The Lake



- Fully Equipped Cabins with Docking Facilities
 - 13 Miles of Trails
 - Visitor Center
 - Boar Laurier
 - Concessions
 - Picnic Areas
 - Beach Area
 - Campin

Come Visit the Park 7 Days a Week 8:00 a.m.: til Sunset Year-Round



For an updated schedule of our programs or more information on Lake Anna State Park, call 540-854-5503

#Virginia State Parks Voted America's Best

www.dcr.virginia.gov

Make Lake Anna Your Home Away From Home

a Toni McQuair

703-795-2697

www.LakeAnnaRealEstate.com





BOAT, RV & TRAILER STORAGE



New AND Affordable

OPEN & COVERED STORAGE




24 Hr. Lighted Access · Electricity/Water Available · Security Fenced

540.872.3150 540.872.8925


Cedar Knoll Storage 10630 Kentucky Springs Rd. (Just 5 Mins. from Marinas)

REDUCE GLARE AND YOUR EN





ADVERTISER DIRECTORY














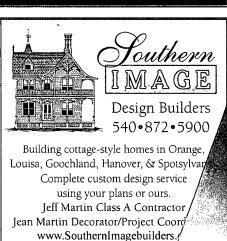












BUILDERS (continued)

Voss Construction

Our Homes Have Lake Appeal 540,374,0400

Celebrating 16 Years

of Building Fine Homes

vossconst@gol.com

www.voseconstruction.com

BUILDERS (continued)

Quality You Can See... Integrity You Can Depend On.

steele enterprises,

HOME: 540-371-9480

CELL: 540-\$40-5115

Exclusively represented by

The Donna Teann

ant RRIAMAX Lanke & Community

Office: (540) 895-5855

Cell: (540) 278-8258

www.ladseanmadnomes.com mww.sportsylvania-homes.com

540-395-9966 PHONE 540-895-9967 FAX





Spartan HOMES www.spartanhomesinc.com



MINERAL, VA & WINFIELD, PA (540) 894-9553

WWW.WESTWINDHOMEBUILDERS.COM



INC.

Westwind Homes & Development Co. Quality homes... Built for life...



TOLL-FREE: 877-894-9553

Sundance Homes



Charles Kozloski Builder/General Contractor Class A Licensed & Insured Telephone: 540-895-9275

Fax: 540-895-0182

www.sundancehomesbuilder.com

VANCE G. DUNN

PROPERTIES, INC.

Vance Dunn

Model Open Mon. - Fri. 10 - 5

Sat. - Sun. by Appointment

Mineral, VA 23117

540-894-8523

www.windriverhomes.net

Wind River

Builders of the Finest Homes

296 Davis Highway

CAMPGROUNDS



www.christopherruncampground.com

(540) 894-4744






ELD 957/025

138 West Street, Louisa, Virginia

Website: www.kirkocliff.org



Conveniently Located at the Intersection of Routes 208 & 522

DENTISTS

Donald H. Crockett, D.D.S.

Phone: 540-894-5700

121 Louisa Avenue P.O. Box 100 Mineral, VA

Serving the Area for More Than 30 Years


Class A Contractor Office: (540) 895-5855 Cell: (540) 273-8257 www.lalkeamalhomes.com

DOCKS

Lake Anna Yacht Club

Own a covered slip starting at \$30,000 with an electric lift.

800-476-6629





15510 Montanus Drive, Suite F Culpeper, VA 22701

(540) 829-4000 or (540) 829-6000 Fax: (540) 829-1060





Todd Druwaii

Over 30 Years of Experience Quality Work Dona with Pridal



(540) 303-0374 mobles@llswyhbbbof

GARAGE DOORS



www.skyline-door.com 1-877-894-9205

HOME DESIGN

Home Plans and Kitchen Designs

Ken Crandall 540-894-1754 Lake Anna, Virginia



Let's Design the Home of Your Dreams

kencrandall@yahoo.com - www.rbiznes.com

ELECTRICAL CONTRACTORS



Phone: 540.967.4782 Cell: 540.748.0197

GOLF COURSES



Ladysmith, VA

A New Destination for Golf
Just 16 miles east of the Lake

www.pendletongolfva.com/LA

(804) 448-4727



Fax - 540.895.9758 5753 Courthouse Road, Suite 3 Spotsylvania, VA 22551

lakeannadesign@comcast.net

EXCAVATION





404 East Main Street P.O. Box 506 Louisa, VA 23093

INSURANCE



Fredericksburg Office (540) **672-3447**

Louisa Office Orange Office (540)967-1370 (540)672-3447

ADVERTISER DIRECTORY

INSURANCE (continued)

L. Payton & Associates, LLC

Insurance & Financial Services

(540) 894-5121

All Lines of insurance

www.paytoninsurance.com

INTERIOR DECOR & DESIGN




"Over 30 Years Experience Specializing in Window Coverings and Home Furnishings."

HunterDouglas Service Dealer

540-872-6970 www.DecoratingOnAShoestring.info







Harold McPeak

COMPLETE TREE SERVICE

12435 Shaderock Lane Culpeper, VA 22701



1-800-215-1873 540-825-8824 www.cuttree4u.com



LOCKSMITH SERVICES

Locksmith Link



FRED LINK, CLS, RST, CJS

Auto • Residential • Safes • Commercial Computer Program Auto Keys Lockouts • Safecracker • Keyless Remotes

MARINAS



www.dukescreekmarina.com

540-895-5065 Service: 540-895-0655

dukescreekmarina@aol.com

3831 Breaknock Road Bumpass, VA 23024

MORTGAGE LENDERS

Gene Newman

Lake Anna, Virginia Chase Home Mortgage

540.894.0471



Ask About the Lake Anna Special!

Farm Credit Country Mortgages

- Home Mortgages Estate Properties
 - · Large and Small Acreage · Lots
 - · Construction and Remodeling
 - Barns and Stables

409 E. Main Street · Louisa

540**-967-2222**

www.colonialfarmcredit.com




ADVERTISER DIRECTORY


























59








"Unsurpassed Commitment"



Office: 800-242-LAKE Cell: 540-226-0035 Res: 540-872-2731 E-mail: davemoberly@aol.com www.docksiderealty.com

DOCKSIDE REALTY



For reservations, call Mary at (540) 894-3200 or e-mail: rockysrungetaway@wildblue.net

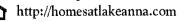
www.RockysRunGetaway.com




Remax Lake & Country Office: 540-895-9120 ext. 16

Cell: 540-223-0350 email: libbysandridge@remax.net

websites: http://onlakeanna.com





JENNIE LUKSTAT, ASSOCIATE BROKER DICK LUKSTAT, REALTOR 540-273-8419



LAKE ANNA ISLAND REALTY Visiti us at www.LankAdda-VAlcom



Kevín Simpson Realton/Rental Agent Lake Anna Island Realty

(540) 894-6728 - Cell Kevin@LAIslandReality.com





Elleen Heusser & Steve Smith

25 Years of Experience Buying & Selling Real Estate

> **ම්**ලික (ලකුලෙන elleen.hersse@longandfosten.com (630) 222-0293

Sleve Smith sleve.smfth@longandiosler.com (E30) 228-0297 Office: 1-866-814-0320

allean latte com or LakeAnnellomeSearch.com

Make Lake Anna Your Home Away From Home





an Toni McQuair 703-795-2697 www.lakeAmaRealEstate.com




"Butch" Weaver Kemper

1-800-242-5253 Office 540-894-0711 Residence 540 895-9737 Fax

email: kemperweaver@mris.com



DOCKSIDE REALTY YOUR REALTOR ON THE SHORES OF LAKE ANNA



Call for Reservations

- All Electric
- Eco Tours
- No Noise
- Nature Watch
- No Fumes
- Sunset Cruises





Stone Center Manassas 10405 Nokesville Road Manassas, VA 20110

703.393.2828

Stone Center Fredericksburg 8241 Jefferson Davis Highway Fredericksburg, VA 22407 540.891.7866

www.StoneCenterofVA.com


















(540) 895-9274







Residential & Commercial

Call Us Today! 540-253-5402

TRAVEL Call Ann Crandall at 540-894-1753 email: alcrandall@yahoo.com or

WINERIES

visit www.rbiznes.com



5621 Courthouse Road, Spotsylvania, VA

Hours: Wed. - Sat. 11-5, Sunday 1-5

www.lawinery.com

540-895-5085



FREE Estimates!

cellular: 571/95

email: tintinguinva@aol.com

TITLE AGENCIES



310 East Main Street P.O. Box 276 Louisa, VA 23093

540.967.1656

Fax: 540.967.2642

Email: info@louisatitle.com www.louisatitle.com

Northern Virginia Title & Escrow.

The Most Professional Real Estate Settlement Service Available

www.NVTE.net

Lake Anna Office

540-895-0320

Safe Boating Classes 2008 Schedule

March 15

April 19

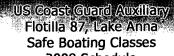
June 21

August 16

September 20

Reservations Required

http://a0540807.uscgaux.info



May 10

July 19

Please contact Jean at 540.894.0365

(Visit for details & more class options)



Specializing in Unique Custom Homes

Outdoor Spaces

Stonework

Driveways

Garages

Decks

Patios

(540) 894-3139


www.specialdesignsconstruction.com

















N Х A & C Tinting......36 Gator Paving......37 A & M Mechanical......37 Harold McPeak Tree Service......65 Eileen Heusser & Steve Smith.......48 Bay Watersports.....2 High Sea Cruises......66 BB&T......24 Hubba's Place......41 BBCR.......17 Ken, Greg & Dana Isaac.....10 Cedar Crest Builders......11 JB Vaughan Excavation......48

Cedar Knoll Boat Storage53	Jim Lillie, PC63
Chase Home Finance48	JO Contractors6
Chelsea Jo's Restaurant41	Kelly `N Kelly Real Estate3
Christopher Run Campground36	Ken Crandall Enterprises63
Colonial Farm Credit9	Kirk O'Cliff Baptist Church56
Dr. Donald Crockett, DDS56	Nancy Komatz, Realtor16
Dalton Painting63	L. Payton & Associates58
Decorating on a Shoestring48	Lake Anna Boat & Mini Storage49
Diamond Electric6	Lake Anna Connections54
Dickinson's Store48	Lake Anna Cruises22
Dirt Doctor Landscaping18	Lake Anna Design37
Dockside Realty67	Lake Anna Island Realty47
Dockside Rentals22	Lake Anna Mortgage22
Dominion15	Lake Anna Pet Grooming16
Donovan's Plumbing & Electrical65	Lake Anna Realty12
Dukes Creek Marina22, 44, 51	Lake Anna State Park53
The Dunn Team, Realfors7	Lake Anna Striper Guide45
Edge Hospitality68	Lake Anna Winery16
Evergreen Services44	Lake Country Homes49
Ernest Grigsby Construction46	Lake Country Marine42
Farm Bureau Insurance4	Lake's Land Development Services58
Ferrell's Termite & Pest Control63	Locksmith Link22
Linda Fosdick, Realtor9	Louisa Title Agency22
Freestyle8	Dick & Jennie Lukstat, Realtors60

Mineral Bluegrass Festival	19
Dave & Terri Moberly, Realtors	
Northern Virginia Title & Escrow	
Obrigado Restaurant	
Opportunity Homes	18
Pendleton Golf Club	
Purcell Lumber	63
Remax Lake & Country	21
Rocky's Run Getaway	
Rollin' Wheels	
Ryan's Pet Care & Lawn Service	59
Libby Sandridge, Realtor	
Kevin Simpson, Realtor	
Tom Scully, Accubanc Mortgage	
Skyline Garage Door	
Solar FX Tinting	
Southern Image	
Spartan Homes	
The Specialty Group	
Steele Enterprises	
Stone Center	
Sundance Homes	65
Tanyard Country Club	51
Tavern on the Rail Restaurant	
Todd Drywall	18
Vance G. Dunn Properties, Inc	
Virginia Community Bank	7
Virginia Land & Lakes	23
Voss Construction	
Butch Weaver, Realtor	
West Wind Home Builders	
Wind Diver Hemor	

Please let our advertisers know you found them in the Lake Anna Guide!

Toni McQuair, Realtor.....53





property today!

Quality Crafted Custom Homes



- New Homes
- **♦** Additions
- ◆ Garages



Sundance Homes



Charles Kozloski Builder/General Contractor Class A Licensed & Insured Telephone: 540-895-9275

Fax: 540-895-0182

www.sundancehomesbuilder.com

- · Our Plans or Yours
- Your Lot or Ours
- Assistance in Locating Homesites

DONOVAN'S PLUMBING & ELECTRICAL





Our reputation is our best advertisement!

Serving Louisa County & surrounding area for more than 15 years!

(540) 894-4300

Dwayne Donovan, Owner Licensed & Insured

We offer Complete Plumbing, Electrical, Gas Piping, and Water Treatment Systems





PLUS any other Tree Related Service (no leaf raking) (not to be confused with outdoor or handyman services)

Quality Work © Fast Response © Competitive Rates



Now accepting







Free Estimates OServing YOUR area and all of Northern Virginia

Harold McPeak

12435 Shaderock Lane, Culpeper, VA 22701

RESIDENTIAL SPECIALIST

1-800-215-1873@ 540-825-8824@ www.cuttree4u.com

References and Proof of Insurance available upon request.




...Be taken by tree companies with big new trucks & equipment or if they're in the yellow pages or if they have a lot of men.

All that means is that they have **A LOT** of expenses and someone is going to pay **DEARLY!**

We are professionals and use ropes to lower the pieces down to ensure safety in all phases of tree work.

Offering your 30 Years of honest, hard working experience






Choose a Cruise Line to Anywhere in the World


Visit The Caribbean, Alaska, Europe, Hawaii, South America,

Asia, New Zealand & Australia, Africa, the Arctic or Antarctic. email: alcrandall@yahoo.com or visit www.rbiznes.com





Lake Anna



Come Back to a Simpler Time and Place



#1 in Lake Anna Property Sales since 1996*

Homes · Land · Investment Properties · Vacation Rentals

www.docksiderealty.com


800-242-LAKE • 540-895-9400

Located in High Point Marina at the Route 208 Bridge





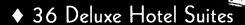
Edge Hospitality presents... a Premier Waterfront Resort











- ♦ 60 Condos (1, 2, or 3 bedroom luxury units)
- ♦ Indoor Swimming Pool
- ♦ Health Club & Spa
- ♦ Restaurant & Lobby Bar
- ♦ Meeting & Banquet Facilities

Lake Anna Grand Resort

ON ROUTE 208 AT NEW BRIDGE

Pre-Sales Early Summer 2008



For more information, please contact

Linda Fosdick, Realtor®, ABR, GRI, RSPS 🛄 🚖

Fax: 877-872-6556

Dockside Realty

Cell: 540-872-6556

www.DiscoverLakeAnna.com E-mail: Linda@DiscoverLakeAnna.com