INDEX

BOARD OF TRANSPORTATION MEETING

December 6, 2018

	Page No.
Call to Order	7275
Ethics Statement	7275
Approval – Minutes of the October 11, 2018 and November 8, 2018 Board Meetin	g 7275
Chairman's Remarks	7275
Approval – Resolution for J.Douglas Gaylon	7275
Approval – Resolution for Dr. Thomas McNish	7276
Secretary's Remarks	7276
Approval – Award of Highway Construction Contracts in November 2018 Letting	7278
Highway 421 Corridor	7279
Project Delivery	7279
Approval – Resolution to Establish Tolls for the Hatteras-Ocracoke Passenger Ferry by the North Carolina Department of Transportation	7279
Approval – Proposed Administrative Code for Logo/TODS Program for Public Comment	7279
Approval of Projects	7279
Delegated Authority Items	
Approval – Award of Highway Construction Contracts from the September/Octobe 2018 Letting	er 7281
Approval – Award of Contracts to Private Engineering Firms for Engineering Services	7292
Approval – Funds for Secondary Road Improvement Projects – Highway Fund and Highway Trust Fund	7306
Approval – Funds for Division-wide Small Construction, Statewide Contingency Projects	7307
Approval – Funds for Specific Spot Safety Improvement Projects	7309

Action Items

Approval – Additions and Abandonments to State Secondary Road System	7320
Approval – Aviation	7326
Approval – Strategic Transportation Investment Funds	7327
Approval – Funds for Specific Federal Aid Projects	7347
Approval – Revisions to the 2018-2027 STIP	7369
Approval – Municipal and Special Agreements	7395
Approval – Municipal Street System Changes	7406
Approval – Right of Way Resolutions and Ordinances	7407
Approval – Maintenance Allocations	7426
Approval – Submission of Comprehensive Transportation plans for Mutual Adoption by the Board of Transportation	7427
Committee Reports	7469
Other Business/Closing Comments – 2018 Ethics Compliance	7470
Adjournment	7476

BOARD OF TRANSPORATATION MEETING

December 6, 2018

Call to Order

Chairman Fox called the meeting of the Board of Transportation to order at 9:01 a.m. on Thursday, December 6, 2018, in Raleigh, North Carolina with the following members present: Moran, Overholt, Alford, Jordan, Molamphy, Wells, Bowles, Perkins, Lathrop, Pope, and Clarke.

Board Member Hunt, and Debnam called in to the meeting.

Vice-Chairwoman Szlosberg-Landis, Board members Zimmer, Tulloss, Taft, and Tarleton were absent.

Ethics Statement

Chairman Fox read the Ethics Statement advising all members of the Board that may have any conflict of interest or appearance of conflict to abstain from participation in that particular item and to file the proper paper work with the Secretary to the Board of Transportation.

Approval – October 11, 2018 and November 8, 2018 Board Meeting Minutes

Chairman Fox stated that the meeting minutes were distributed for review prior to the meeting. He clarified that the amendment to the Board's October 11, 2018 meeting minutes included a section of Item G along with a couple minor corrections. Chairman Fox asked for a motion to approve the amended minutes from October 11, 2018 and the meeting minutes from the November 8, 2018 Board of Transportation meeting. A motion was made by Board Member Moran and seconded by Board Member Alford. Members of the Board of Transportation unanimously approved both sets of meeting minutes as provided.

Chairman Fox Remarks

Chairman Fox welcomed all the guests.

Road and Bridge Naming Honorary Designations

Resolution for J. Douglas Galyon

Chairman Fox presented a resolution naming the designation of a section of I-840 from Joseph M Bryan Boulevard (I-73) to Battleground Avenue (US-220) as the J. Douglas Galyon Freeway. The resolution was unanimously approved upon a motion by Chairman Fox and seconded by Board Member Clarke. (A copy of the resolution is at the end of this document.

Resolution for Dr. Thomas M. McNish

Board Member Overholt presented a resolution naming the designation of a section of Wayah Road (SR-1310) from Old Murphy Road (SR-1442) to approximately five miles west as the Colonel Thomas M McNish MD Highway. The resolution was unanimously approved upon a motion by Board Member Overholt and seconded by Board Member Debnam. (A copy of the resolution is at the end of this document.)

Secretary's Remarks

Secretary Trogdon shared that our Statewide Transportation Operations Center (STOC) was recently honored with national recognition of its response to Hurricane Florence. The National Operations Center of Excellence recognized the STOC for "major incident planning and response," which is one of four categories for the awards. The STOC optimized traffic flow away from the coast to assist in an efficient evacuation. They were responsible for coordinating and communicating detour routes in response to road closures. This is the inaugural year of the National Operations Center of Excellence Awards.

Secretary Trogdon discussed the exciting month for both the Department and the North Carolina Turnpike Authority. After almost three decades of planning and work the Monroe Expressway opened to citizens last week. The Secretary articulated that motorists may now drive from Mecklenburg County to Union County on 18 miles of state-of-the-art infrastructure. He shared that the Monroe Expressway will not only connect citizens from Union County to Mecklenburg County, but will connect goods and services more efficiently throughout the region. Secretary Trogdon was told by Dr. Rhett Brown, the President of Wingate University, that educational opportunities within the region will be greatly enhanced by the opening of the Monroe Expressway. He elaborated that Wingate University students will be able to more easily access medical and technical facilities in Mecklenburg County as part of their medical degree and certification programs. Secretary Trogdon acknowledged Beau Memory and all staff with the North Carolina Turnpike Authority. He said their hard work and dedication have moved the project across the finish line and delivered a facility that the region greatly needs.

Secretary Trogdon shared that he met with members of the North Carolina Metropolitan Mayors Coalition at their annual meeting in Asheville. He stated that it was great hearing how the Department's progress in the past two years is being perceived by members of the Coalition. While there, he shared that he participated in discussion pertaining to their needs and heard suggestions on how the Department may improve its programs. He stated that the Department's processes for delivering transportation solutions are driven by local input. Because of this, he shared that it is important that local elected officials from municipalities large and small are engaged in the transportation planning process. Member Mayors were very excited and supportive of the Department expanding "virtual public meetings" capabilities. The Secretary stated that at the end of the day the Department's mission is the build facilities that people want, need, and will use.

Secretary Trogdon discussed his visit to the Smith Reynolds Airport in Winston-Salem. The event, put on by the local chamber of commerce and airport authority, was to highlight the innovation and growth that is occurring at the airport. All of the state's 72 general aviation airports are integral pieces of their local economies; they provide much needed tax revenue and can be gateways for economic development in their respective regions. The Secretary stated that we will continue to support Smith Reynolds as they complete their vision of how this facility will support their long-term economic competitiveness.

Secretary Trogdon reminded everyone that we are a little more than a month away from our inaugural North Carolina Department of Transportation (NCDOT)_Transportation Summit. He stated that we have assembled a fantastic lineup of speakers and panelists that will help us discuss the future of transportation. He mentioned that there are very limited seats left and, if you haven't registered yet; please do so immediately.

Extra Mile Awards

Secretary Trogdon presented the Extra Mile award to Jason Westbrook. The Secretary shared the following information; on September 15th, Jason was assisting Sampson County maintenance with installing barricades and high-water signs in response to Hurricane Florence. Jason had arrived at an area where the water was crossing 701. They were getting ready to put barricades out to close the road when he noticed that a small vehicle was in the water and it had appeared to have stalled out. Jason made it to the vehicle and assisted getting the citizen out of his vehicle and to safety. Secretary Trogdon thanked Jason, for going above and beyond to assist a stranded motorist.

Secretary Trogdon presented the Extra Mile award to Austin Brown, Tim Marley, and Keith Davis. The Secretary shared the following information; on September 16th these three employees were also working in Sampson County in response to Hurricane Florence. While placing barricades they were informed by a motorist that a car had been swept off the road by rising water. The three men immediately ran to help rescue the stranded citizen. Their ability to perform as a team and perform a swift water rescue likely saved someone's life. Secretary Trogdon thanked Austin, Tim, and Keith for the great job they did.

Secretary Trogdon presented the Extra Mile award to Hakeem Brown. The Secretary shared the following information; on Thursday, September 20th Hakeem Brown was supporting local law enforcement in Bladen County in response to Hurricane Florence. He became aware of a nearby nearly submerged vehicle with passengers inside. Inspector Brown quickly responded and with the assistance of another first responder removed both passengers from the vehicle before it became fully submerged. Secretary Trogdon thanked Hakeem for his selfless actions and stated that during disasters such as hurricanes, it's easy to praise the DOT for repairing and reopening roads. But the untold stories of the heroism of our employees are just as important and deserve to be widely celebrated.

Secretary Trogdon presented the Extra Mile award to Bryant Adams. The Secretary shared the following information; on August 29th Bryant Adams was working in Johnston County when he witnessed a major accident on I-40. A flatbed truck loaded with lumber had struck several vehicles causing a chain reaction crash. As a result, two of the vehicles had caught on fire. He immediately grabbed his fire extinguisher to go assist the driver in the burning vehicles. As he got to the first burning car he realized that the victim in the car was severely injured and that he needed immediate help. Bryant made a "split second" decision to remove the injured motorist from the burning vehicle, while disregarding his personal safety. With the help of other citizens Bryant was successful in removing several other injured motorists from immediate danger from the burning vehicles. Secretary Trogdon thanked Bryant for his courage and acknowledged how his actions saved the lives of several people that day.

DELEGATED AUTHORITY ITEMS

Approval – Award of Highway Construction Contracts in November 2018 Letting

Chairman Fox stated that items C, D, E, H, and L are delegated to the Secretary and require no formal action by the Board. He shared that for Item C: Projects were awarded by the

Secretary to the low bidder on all projects.

Highway 421 Corridor

Stan Kelly, President of the Piedmont Triad Partnership provided a presentation on the Highway 421 Corridor.

Project Delivery

Chris Werner, Technical Services Director provided an update on new developments along with a general status update related to the Department's project delivery.

Approval – Ferry Program

Chairman Fox reminded members of the Board that they received a presentation during yesterday's work session about the Hatteras-Ocracoke passenger ferry. During the November meeting the Multi-Modal Committee received information as well.

Chairman Fox stated if there are no additional items of discussion he would accept a motion from the Board to approve the proposed resolution titled, A Resolution to Establish Tolls for the Hatteras-Ocracoke Passenger Ferry by the North Carolina Board of Transportation. The Board unanimously approved the resolution as provided upon a motion made by Board Member Moran and seconded by Board Member Overholt.

Approval - Proposed Administrative Code for Logo/TODS Program for Public Comment

Chairman Fox reminded members of the Board that they received an email with detailed information explaining the Logo/TODS information. Additionally, information was provided in yesterday's work session. Chairman Fox stated if there are no additional items of discussion he would accept a motion from the Board to approve the proposed administrative code for Logo/TODS program for public comment. The Board unanimously approved to submit the Proposed Administrative Code for Logo/TODS Program for Public Comment upon a motion made by Board Member Clarke and seconded by Board Member Perkins. (A copy of the action item is at the end of the document)

Approval of Projects

A motion was made by Board Member Moran and seconded by Board Member Overholt to approve all projects for items G, I (I-1 and I-1A), K, M, N, O, R, S and T (excluding items C, D, E, H, and L as they are delegated authority items and require no formal board action).

Board Member Alford abstained from voting on project items K-1, and K-5.

NCDOT Board of Transportation Agenda

ITEM C

November 2018

According to Executive Order No. 2 and G.S. 143B-350(g), the Board is requested to concur with staff recommendations and delegate authority to the Secretary to award the following highway construction projects.

NORTH CAROLINA DEPARTMENT OF TRANSPORTATION

DIVISION OF HIGHWAYS

RALEIGH N.C.

NOVEMBER 20, 2018 DIVISION 00003

C204271

2019CPT.03.02.10671, 2019CPT.03.02.20671 STATE FUNDED

ONSLOW

PROPOSAL LENGTH 36.510 MILES

TYPE OF WORK MILLING, RESURFACING, AND SHOULDER RECONSTRUCTION.

LOCATION 1 SECTION OF US-17 AND 25 SECTIONS OF SECONDARY ROADS.

EST CONST PROGRESS.... FY-2019..49% OF BID

FY-2020..51% OF BID

RPN 003 3 BIDDER(S) DBE GOAL 7.00 %

ESTIMATE 8,600,731.09

DATE AVAILABLE JAN 08 2019

INTER COMPLETION MAY 10 2019 COMPLETE ALL WORK REQUIRED ON MAP #1

FINAL COMPLETION MAY 15 2020

\$ TOTALS % DIFF
ONSLOW GRADING & PAVING INC JACKSONVILLE, NC 8,657,315.46 +0.7
BARNHILL CONTRACTING COMPANY ROCKY MOUNT, NC 8,904,098.75 +3.5
ROSE BROTHERS PAVING CO INC AHOSKIE, NC 9,974,938.87 +16.0

NORTH CAROLINA DEPARTMENT OF TRANSPORTATION

DIVISION OF HIGHWAYS

RALEIGH N.C.

NOVEMBER 20, 2018

DIVISION 00005

C204263 17BP.5.R.96 STATE FUNDED WAKE B-4833

PROPOSAL LENGTH 0.259 MILES

TYPE OF WORK GRADING, DRAINAGE, PAVING, AND STRUCTURE.

LOCATION BRIDGE NO 376 OVER LITTLE BLACK CREEK ON SR-1761 (WIMBERLY ROAD).

EST CONST PROGRESS.... FY-2019..100% OF BID

RPN 004 5 BIDDER(S) DBE GOAL 7.00 %

ESTIMATE 1,164,138.53

DATE AVAILABLE DEC 31 2018 THRU MAY 01 2019

INTER COMPLETION COMPLETE ALL WORK EXCEPT PLANTING, REFORESTATION OR PERMANENT

VEGETATION ESTABLISHMENT 180 DAYS AFTER START DATE

FINAL COMPLETION 360 DAY(S) AFTER START DATE

	\$ TOTALS	% DIFF
NATIONAL BRIDGE BUILDERS LLC KERNERSVILLE, NC	1,080,185.80	-7.2
DANE CONSTRUCTION INC MOORESVILLE, NC	1,104,839.50	-5.1
FSC II LLC DBA FRED SMITH COMPANY RALEIGH, NC	1,215,121.00	+4.4
UNITED CONTRACTORS, INC. DBA UNITED CONTRACTORS INC. OF IOWA JC	1,344,753.69	+15.5
S T WOOTEN CORPORATION WILSON, NC	1,395,208.94	+19.8

HIGHWAY LETTING NORTH CAROLINA DEPARTMENT OF TRANSPORTATION

DIVISION OF HIGHWAYS

RALEIGH N.C.

NOVEMBER 20, 2018 DIVISION 00005

C204267 2020CPT.05.08.20731.1 STATE FUNDED PERSON

PROPOSAL LENGTH 25.610 MILES

TYPE OF WORK MILLING, RESURFACING, AND SHOULDER GRADING.

LOCATION 15 SECTIONS OF SECONDARY ROADS.

EST CONST PROGRESS.... FY-2019..69% OF BID

FY-2020..31% OF BID

RPN 005 2 BIDDER(S) DBE GOAL 9.00 %

ESTIMATE 4,555,795.98

DATE AVAILABLE DEC 31 2018
FINAL COMPLETION NOV 30 2019

\$ TOTALS % DIFF

CAROLINA SUNROCK LLC RALEIGH, NC 4,123,554.26 -9.5 ADAMS CONSTRUCTION COMPANY ROANOKE, VA 4,986,765.00 +9.5

NORTH CAROLINA DEPARTMENT OF TRANSPORTATION

DIVISION OF HIGHWAYS

RALEIGH N.C.

NOVEMBER 20, 2018

DIVISION 00005

C204197 35516.3.GV1 NHP-0540(043) JOHNSTON, WAKE R-2828

PROPOSAL LENGTH 8.617 MILES

TYPE OF WORK DESIGN BUILD.

LOCATION NC-540 - TRIANGLE EXPRESSWAY SOUTHEAST EXTENSION FROM EAST OF US-401

(FAYETTEVILLE RD) TO EAST OF I-40.

EST CONST PROGRESS.... FY-2019..11% OF BID

FY-2020...29% OF BID FY-2021...28% OF BID FY-2022...19% OF BID FY-2023...12% OF BID FY-2024...01% OF BID

RPN 009 3 BIDDER(S) DBE GOAL 10.00 %

ESTIMATE 355,208,000.00

DATE AVAILABLE DEC 31 2018

INTER COMPLETION SEP 01 2023 COMPLETE ALL WORK REQUIRED OF ITS/AET INFRASTRUCTURE ONE

HUNDRED TWENTY (120) DAYS PRIOR TO PROJECT'S COMPLETION DATE

FINAL COMPLETION JAN 01 2024

QUALITY ADJUSTED PRICE RANKING							
PROPOSAL	. — •	QUALITY CREDIT %	ACTUAL CONT AMT (PRICE PROP)	ACT % DIFF	QUALITY VALUE	CONT AWARD BASIS (ADJ PRICE)	ADJ % DIFF
THE LANE-BLYTHE CONSTRUCTION JV	96.40	22.00	403,200,000.00	+13.5	88,704,000.00	314,496,000.00	-11.5
THE ARCHER-UNITED JV	92.30	18.58	402,282,800.00	+13.3	74,744,144.24	327,538,655.76	-7.8
ZACHRY-S.T. WOOTEN-WRIGHT	86.70	13.91	399,348,360.00	+12.4	55,549,356.88	343,799,003.12	-3.2

PROPOSAL PROPOSED COMPLETION

DATE

THE LANE-BLYTHE CONSTRUCTION JV NOV 24 2022
THE ARCHER-UNITED JV OCT 03 2023
ZACHRY-S.T. WOOTEN-WRIGHT BROTHERS JV JUN 29 2023

NORTH CAROLINA DEPARTMENT OF TRANSPORTATION

DIVISION OF HIGHWAYS

RALEIGH N.C.

NOVEMBER 20, 2018

DIVISION 00009

C204175 45901.3.1 NHPIM-0040(073) FORSYTH I-5952

PROPOSAL LENGTH 6.226 MILES

TYPE OF WORK DRAINAGE, CONC MEDIAN BARRIER, AND PAVEMENT REHABILITATION.

LOCATION I-40 FROM SR-1101 (HARPER RD) IN CLEMMONS TO EAST OF US-421/ I-40 BUS IN

WINSTON-SALEM.

EST CONST PROGRESS.... FY-2019..30% OF BID

FY-2020..62% OF BID FY-2021..08% OF BID

RPN 006 2 BIDDER(S) DBE GOAL 6.00 %

ESTIMATE 16,230,913.60

DATE AVAILABLE MAR 01 2019
FINAL COMPLETION OCT 01 2020

\$ TOTALS % DIFF

SHARPE BROTHERS A DIVISION OF VECELLIO & GROGAN INC GREENSBOF 17,558,977.21 +8.2 APAC - ATLANTIC INC THOMPSON ARTHUR DIVISION GREENSBORO, NC 21,736,932.75 +33.9

NORTH CAROLINA DEPARTMENT OF TRANSPORTATION

DIVISION OF HIGHWAYS

RALEIGH N.C.

NOVEMBER 20, 2018

DIVISION 00010

C204259 15BPR.43, 39922.3.1 STATE FUNDED STANLY

B-4974

PROPOSAL LENGTH 0.327 MILES

TYPE OF WORK DESIGN BUILD.

LOCATION BRIDGES 830050 AND 830051 OVER THE PEE DEE RIVER ON NC-24/NC-27/NC-73.

EST CONST PROGRESS.... FY-2019..27% OF BID

FY-2020..44% OF BID FY-2021..26% OF BID FY-2022..03% OF BID

RPN 010 3 BIDDER(S) DBE GOAL 0.00%

ESTIMATE 17,784,950.00

DATE AVAILABLE JAN 03 2019

INTER COMPLETION MAY 20 2019 COMPLETE DEFINED BRIDGE REHABILITATION WORK ON BRIDGE 830050

PRIOR TO PLACING TRAFFIC IN A TWO-LANE, TWO-WAY PATTERN

FINAL COMPLETION SEP 01 2021

		QUAL	ITY ADJUSTED P	RICE RAN	IKING		
PROPOSAL		QUALITY CREDIT %	ACTUAL CONT AMT (PRICE PROP)	ACT % DIFF	QUALITY VALUE	CONT AWARD BASIS (ADJ PRICE)	ADJ % DIFF
PCL CIVIL CONSTRUCTORS INC	90.50	10.25	20,154,128.00	+13.3	2,065,798.12	18,088,329.88	+1.7
* IMPROPER BID BOND F	ORM						
* INCORRECT CONTRAC	T NUMBER	₹					
LEE CONSTRUCTION COMPANY OF THE	79.00	4.50	29,901,550.00	+68.1	1,345,569.75	28,555,980.25	+60.6
CROWDER CONSTRUCTION	77.00	3.50	37,652,150.00	+111.7	1,317,825.25	36,334,324.75	+104.3

^{*} IMPROPER BID BOND FORM

PROPOSAL PROPOSED COMPLETION DATE

ADI

PCL CIVIL CONSTRUCTORS INC

APR 30 2021

LEE CONSTRUCTION COMPANY OF THE CAROL

AUG 15 2021

^{*} TITLE NOT MARKED THROUGH ON CORP SIGNATUR

HIGHWAY LETTING NORTH CAROLINA DEPARTMENT OF TRANSPORTATION DIVISION OF HIGHWAYS RALEIGH N.C.

NOVEMBER 20, 2018
PROPOSAL PROPOS

PROPOSED COMPLETION DATE

CROWDER CONSTRUCTION COMPANY

SEP 01 2021

NORTH CAROLINA DEPARTMENT OF TRANSPORTATION

DIVISION OF HIGHWAYS

RALEIGH N.C.

NOVEMBER 20, 2018

DIVISION 00012

C204262 45342.3.14

HSIP-0279(10)

GASTON

W-5212N

PROPOSAL LENGTH 7.850 MILES

TYPE OF WORK GRADING, DRAINAGE, PAVING, CULVERTS, AND RESURFACING.

LOCATION NC-279 FROM SR-1438 TO NC-275.

EST CONST PROGRESS.... FY-2019..38% OF BID

FY-2020..53% OF BID FY-2021..09% OF BID

RPN 007 2 BIDDER(S) DBE GOAL 12.00 %

ESTIMATE 13,612,479.31

DATE AVAILABLE JAN 02 2019

INTER COMPLETION NOV 01 2020 COMPLETE ALL WORK EXCEPT PLANTING, REFORESTATION OR

PERMANENT VEGETATION ESTABLISHMENT

FINAL COMPLETION APR 30 2021

\$ TOTALS % DIFF

SLOAN CONSTRUCTION A DIVISION OF REEVES CONSTRUCTION CO DUNC. 15,853,698.43 +16.5

BLYTHE CONSTRUCTION INC CHARLOTTE, NC 18,149,579.52 +33.3

NORTH CAROLINA DEPARTMENT OF TRANSPORTATION

DIVISION OF HIGHWAYS

RALEIGH N.C.

NOVEMBER 20, 2018

DIVISION 00013

C204232 15BPR.28 STATE FUNDED MADISON, MITCHELL

PROPOSAL LENGTH 0.350 MILES

TYPE OF WORK BRIDGE PRESERVATION.

LOCATION SR-1151 OVER FRENCH BROAD RIVER, SR-1346 OVER BIG LAUREL CREEK, AND NC-226

OVER NORTH TOE RIVER.

EST CONST PROGRESS.... FY-2019..42% OF BID

FY-2020..53% OF BID FY-2021..05% OF BID

RPN 008 7 BIDDER(S) DBE GOAL 0.00%

ESTIMATE 4,893,846.30

DATE AVAILABLE DEC 31 2018
FINAL COMPLETION SEP 01 2020

	\$ TOTALS	% DIFF
SOUTHERN ROAD & BRIDGE LLC TARPON SPRINGS, FL	3,458,720.75	-29.3
AMERICAN CONTRACTING & SERVICES INC JEFFERSONVILLE, IN	3,493,408.50	-28.6
GLF CONSTRUCTION CORPORATION MIAMI, FL	3,516,326.50	-28.1
LANFORD BROTHERS CO INC ROANOKE, VA	3,530,618.81	-27.9
BUCKEYE BRIDGE LLC CANTON, NC	3,590,816.00	-26.6
NHM CONSTRUCTORS LLC ASHEVILLE, NC	4,470,426.70	-8.7
PROSHOT CONCRETE INC FLORENCE, AL	6,038,243.01	+23.4

NORTH CAROLINA DEPARTMENT OF TRANSPORTATION

DIVISION OF HIGHWAYS

RALEIGH N.C.

NOVEMBER 20, 2018

DIVISION 00014

C204130

17BP.14.R.154, 50192.3.1

STATE FUNDED

MACON

R-5734A

PROPOSAL LENGTH 1.113 MILES

TYPE OF WORK GRADING, DRAINAGE, PAVING, SIGNAL, CULVERT, AND STRUCTURE.

LOCATION US-23/441 FROM US-64 TO SR-1652 (WIDE HORIZON DR)/SR-1152 (BELDEN CIR) & BRIDGE

NO. 314 OVER CARTOOGECHAYE CREEK.

EST CONST PROGRESS.... FY-2019..38% OF BID

FY-2020..53% OF BID FY-2021..09% OF BID

RPN 002 3 BIDDER(S) DBE GOAL 7.00 %

ESTIMATE 11,678,325.14

DATE AVAILABLE JAN 02 2019

INTER COMPLETION NOV 01 2020 COMPLETE ALL WORK EXCEPT PLANTING, REFORESTATION, OR

PERMANENT VEGETATION ESTABLISHMENT

OCT 01 2019 COMPLETE ALL WORK REQUIRED FOR STEPS #1 THRU #4 FOR

17PB.14.R.154

FINAL COMPLETION APR 30 2021

ESTIMATE TOTAL 433,729,179.95

LETTING TOTAL 488,119,384.91 +12.5

NCDOT December 2018 Board of Transportation Agenda

According to Executive Order No. 2 and G. S. 143B-350 (g) the Board is requested to concur with staff recommendations and delegate authority to the Secretary to award contracts to private firms for engineering services.

Professional Services Management

Chief Operating Officer

Chief Engineer

Deputy Chief Engineer

Facilities Management

The following is a supplemental contract to a previous contract approved by the Board with the same engineering firm. This supplemental contract was necessary due to approved additional work that was unknown at the inception and is required of the firm to complete the project. Our staff has completed the actions in accordance with the policies and procedures adopted by the Board on May 7, 2009. This is for information only.

STATEWIDE

Project: 51208 Statewide

Roadway Lighting Project

Scope of Work: Inspection Services
Estimated Construction Cost: \$32,303,412.00

Firm: LJB Inc, Miamisburg, OH

Original Engineering Fee: \$1,500,000.00 Supplemental Fee: \$750,000.00

Supplemental Work: Inspection Services

SPSF Utilization: 100%

Design-Build

The Secretary of Transportation awarded a Design-Build contract in October 2018 to widen I-440 / US 1 from south of SR 1313 (Walnut Street) to SR 1728 (Wade Avenue), a distance of approximately 6.5 miles, providing a six-lane divided facility with reconfigured interchanges, in Wake County. The project will also provide grade separations on Beryl Road, Norfolk Southern Railway / North Carolina Railroad / CSX Railroad and NC 54 (Hillsborough Street) at SR 1664 (Blue Ridge Road). In accordance with the policies and procedures adopted by the Board, a Design-Build team who was not awarded the project can request payment of a stipend to recover part of the expense of preparation of their proposal. We have received a request for payment of the stipend from the following firms. These are for information only.

Project: (35869.3.1 & 35868.3.4) (U-2719 / U-4437)
Firm: Archer Western Construction LLC, Raleigh, NC

Stipend Amount: \$125,000.00

SPSF Utilization: 0%

Project: (35869.3.1 & 35868.3.4) (U-2719 / U-4437)
Firm: Granite Construction Company, Watsonville, CA

Stipend Amount: \$125,000.00

SPSF Utilization: 0%

Materials &Tests Unit

The following is a supplemental contract to a previous contract approved by the Board with the same engineering firm. This supplemental contract was necessary due to approved additional work that was unknown at the inception and is required of the firm to complete the project. Our staff has completed the actions in accordance with the policies and procedures adopted by the Board on May 7, 2009. This is for information only.

STATEWIDE

Description of work: 2017 Inspection, Testing, and Analysis of Materials

and Pavements LSC

Firm: Brannan Inspection Services Inc, Selma, NC

Original Engineering Fee: \$850,000.00 Supplemental Fee: \$1,000,000.00

SPSF Utilization: 0%

Divisions

Divisions 1-4, and 6

The following are supplemental contracts to previous contracts approved by the Board with the same engineering firms. These supplemental contracts were necessary due to approved additional work that was unknown at the inception and is required of the firms to complete the project. Our staff has completed the actions in accordance with the policies and procedures adopted by the Board on May 7, 2009. This is for information only.

DIVISIONS 1-4, and 6

Description of Work: 2015 Eastern Region Highway Divisions (Divisions 1,

2, 3, 4, and 6) Planning and Design LSC

Firm: Atkins North America Inc, Raleigh, NC

Original Engineering Fee: \$3,000,000.00 Previous Supplemental Fee: \$4,000,000.00

Supplemental Fee: Time extension only (6 months)

2, 3, 4, and 6) Planning and Design LSC

Firm: Calyx Engineers and Consultants Inc, Raleigh, NC

Original Engineering Fee: \$3,000,000.00 Previous Supplemental Fee: \$7,000,000.00

Supplemental Fee: \$1,000,000.00 & Time extension (6 months)

SPSF Utilization: Carolina Land Acquisitions Inc

1% / \$10,000.00

DBE/WBE/SPSF Utilization: Ecological Engineering LLP

5% / \$50,000.00

SPSF Utilization: Hinde Engineering Inc

2% / \$20,000.00

DBE/WBE/SPSF Utilization: Planning Communities, LLC

2% / \$20,000.00

SPSF Utilization: Ramey Kemp & Associates, Inc.

2% / \$20,000.00

SPSF Utilization: Commonwealth Heritage Group Inc

1% / \$10,000.00

Description of Work: 2015 Eastern Region Highway Divisions (Divisions 1,

2, 3, 4, and 6) Planning and Design LSC

Firm: CDM Smith Inc, Raleigh, NC

Original Engineering Fee: \$3,000,000.00 Previous Supplemental Fee: \$5,000,000.00

Supplemental Fee: Time extension only (6 months)

SPSF Utilization: N/A

Description of Work: 2015 Eastern Region Highway Divisions (Divisions 1,

2, 3, 4, and 6) Planning and Design LSC

Firm: HDR Engineering Inc of the Carolinas, Chicago, IL

Original Engineering Fee: \$3,000,000.00 Previous Supplemental Fee: \$8,000,000.00

Supplemental Fee: Time extension only (6 months)

SPSF Utilization: N/A

Description of Work: 2015 Eastern Region Highway Divisions (Divisions 1,

2, 3, 4, and 6) Planning and Design LSC

Firm: HNTB of North Carolina PC, Raleigh, NC

Original Engineering Fee: \$3,000,000.00 Previous Supplemental Fee: \$14,000,000.00

Supplemental Fee: Time extension only (6 months)

SPSF Utilization: N/A

Description of Work: 2015 Eastern Region Highway Divisions (Divisions 1,

2, 3, 4, and 6) Planning and Design LSC

Firm: H. W. Lochner, Inc., Raleigh, NC

Original Engineering Fee: \$3,000,000.00 Previous Supplemental Fee: \$2,000,000.00

Supplemental Fee: Time extension only (6 months)

2, 3, 4, and 6) Planning and Design LSC

Firm: Kimley-Horn & Associates Inc, Raleigh, NC

Original Engineering Fee: \$3,000,000.00 Previous Supplemental Fee: \$5,000,000.00

DBE/WBE/SPSF Utilization:

SPSF:

Firm:

Supplemental Fee: \$1,000,000.00 and Time extension (6 months)

DBE/WBE/SPSF Utilization: CH Engineering PLLC

8% / \$80,000.00 Three Oaks Engineering 6% / \$60,000.00

SPSF Utilization: Carolina Land Acquisitions Inc

5% / \$50,000.00

DBE/MBE/SPSF Utilization: Vistabution LLC

5% / \$50,000.00

DBE/WBE/SPSF Utilization: New South Associates Inc

2% / \$20,000.00 SpanishSpeaking, LLC

2% / \$20,000.00

Description of Work: 2015 Eastern Region Highway Divisions (Divisions 1,

2, 3, 4, and 6) Planning and Design LSC

Firm: Michael Baker Engineering, Inc., Cary, NC

Original Engineering Fee: \$3,000,000.00 Previous Supplemental Fee: \$15,000,000.00

Supplemental Fee: Time extension only (6 months)

SPSF Utilization: N/A

Description of Work: 2015 Eastern Region Highway Divisions (Divisions 1,

2, 3, 4, and 6) Planning and Design LSC Mott MacDonald I&E LLC, Pittsburgh, PA

Original Engineering Fee: \$3,000,000.00 Previous Supplemental Fee: \$2,000,000.00

Supplemental Fee: Time extension only (6 months)

SPSF Utilization: N/A

Description of Work: 2015 Eastern Region Highway Divisions (Divisions 1,

2, 3, 4, and 6) Planning and Design LSC

Firm: Parsons Transportation Group, Raleigh, NC

Original Engineering Fee: \$3,000,000.00
Previous Supplemental Fee: \$2,000,000.00

Supplemental Fee: Time extension only (6 months)

SPSF Utilization: N/A

Description of Work: 2015 Eastern Region Highway Divisions (Divisions 1,

2, 3, 4, and 6) Planning and Design LSC

Firm: RS&H Architects-Engineers-Planners, Inc., Charlotte,

NC

Original Engineering Fee: \$3,000,000.00
Previous Supplemental Fee: \$7,000,000.00

Supplemental Fee: Time extension only (6 months)

2, 3, 4, and 6) Planning and Design LSC

Firm: Rummel Klepper & Kahl LLP, Raleigh, NC

Original Engineering Fee: \$3,000,000.00 Previous Supplemental Fee: \$12,000,000.00

Supplemental Fee: Time extension only (6 months)

SPSF Utilization: N/A

Description of Work: 2015 Eastern Region Highway Divisions (Divisions 1,

2, 3, 4, and 6) Planning and Design LSC

Firm: Sepi Engineering & Construction Inc., Raleigh, NC

Original Engineering Fee: \$3,000,000.00 Previous Supplemental Fee: \$8,000,000.00

Supplemental Fee: Time extension only (6 months)

SPSF Utilization: N/A

Description of Work: 2015 Eastern Region Highway Divisions (Divisions 1,

2, 3, 4, and 6) Planning and Design LSC

Firm: Stantec Consulting Services Inc, Raleigh, NC

Original Engineering Fee: \$3,000,000.00 Previous Supplemental Fee: \$12,000,000.00

Supplemental Fee: Time extension only (6 months)

SPSF Utilization: N/A

Description of Work: 2015 Eastern Region Highway Divisions (Divisions 1,

2, 3, 4, and 6) Planning and Design LSC

Firm: STV Engineers, Inc., Charlotte, NC

Original Engineering Fee: \$3,000,000.00 Previous Supplemental Fee: \$3,000,000.00

Supplemental Fee: \$1,000,000.00 and Time extension (6 months)

DBE/WBE/SPSF Utilization: Falcon Engineering Inc 5% / \$50,000.00

Description of Work: 2015 Eastern Region Highway Divisions (Divisions 1,

2, 3, 4, and 6) Planning and Design LSC

Firm: Summit Design and Engineering Services PLLC,

Hillsborough, NC

Original Engineering Fee: \$3,000,000.00 Previous Supplemental Fee: \$4,000,000.00

Supplemental Fee: Time extension only (6 months)

SPSF Utilization: N/A

Description of Work: 2015 Eastern Region Highway Divisions (Divisions 1,

2, 3, 4, and 6) Planning and Design LSC

Firm: TGS Engineers, Shelby, NC

Original Engineering Fee: \$3,000,000.00 Previous Supplemental Fee: \$2,000,000.00

Supplemental Fee: Time extension only (6 months)

2, 3, 4, and 6) Planning and Design LSC

Firm: The Louis Berger Group Inc, Morristown, NJ

Original Engineering Fee: \$3,000,000.00 Previous Supplemental Fee: \$2,000,000.00

Supplemental Fee: Time extension only (6 months)

SPSF Utilization: N/A

Description of Work: 2015 Eastern Region Highway Divisions (Divisions 1,

2, 3, 4, and 6) Planning and Design LSC

Firm: VHB Engineering NC, P.C., Watertown, MA

Original Engineering Fee: \$3,000,000.00 Previous Supplemental Fee: \$8,000,000.00

Supplemental Fee: Time extension only (6 months)

SPSF Utilization: N/A

Description of Work: 2015 Eastern Region Highway Divisions (Divisions 1,

2, 3, 4, and 6) Planning and Design LSC Wetherill Engineering, Inc., Raleigh, NC

Firm: Wetherill Engine Original Engineering Fee: \$3,000,000.00

Previous Supplemental Fee: \$12,000,000.00

Supplemental Fee: Time extension only (6 months)

SPSF Utilization: N/A

Division 14

The following is a supplemental contract to a previous contract approved by the Board with the same engineering firm. This supplemental contract was necessary due to approved additional work that was unknown at the inception and is required of the firm to complete the project. Our staff has completed the actions in accordance with the policies and procedures adopted by the Board on May 7, 2009. This is for information only.

DIVISION 14

Description of work: 2018 Western Divisions' Planning & Design

Engineering Services Consultant (P&DSC) and

General Engineering Services Consultant (GESC) LSC

Firm: HNTB of North Carolina PC, Raleigh, NC

Original Engineering Fee: \$6,000,000.00 Supplemental Fee: \$3,000,000.00

DBE/WBE/SPSF Utilization: CH Engineering PLLC

5% / \$150,000.00 Hinde Engineering Inc.

SPSF Utilization: Hinde Engineering Inc

5% / \$150,000.00

DBE/MBE/SPSF Utilization: MA Engineering Consultants Inc

5% / \$150,000.00

SPSF Utilization: MI Engineering PLLC

5% / \$150,000.00

Divisions - Statewide

The following are supplemental contracts to previous contracts approved by the Board with the same engineering firms. These supplemental contracts were necessary due to approved additional work that was unknown at the inception and is required of the firms to complete the project. Our staff has completed the actions in accordance with the policies and procedures adopted by the Board on May 7, 2009. This is for information only.

STATEWIDE

Description of work: 2017 Statewide On-Call Construction Engineering &

Inspection Services LSC

Firm: Summit Design and Engineering Services PLLC,

Hillsborough, NC

Original Engineering Fee: \$15,000,000.00
Previous Supplemental Fee: \$10,000,000.00
Supplemental Fee: \$10,000,000.00

SPSF Utilization: 100%

Description of work: 2017 Statewide On-Call Construction Engineering &

Inspection Services LSC

Firm: Volkert Inc, Birmingham, AL

Original Engineering Fee: \$15,000,000.00 Supplemental Fee: \$10,000,000.00

SPSF Utilization: 0%

Technical Services

Roadway Design Unit

The following are supplemental contracts to previous contracts approved by the Board with the same engineering firms. These supplemental contracts were necessary due to approved additional work that was unknown at the inception and is required of the firms to complete the project. Our staff has completed the actions in accordance with the policies and procedures adopted by the Board on May 7, 2009. This is for information only.

STATEWIDE

Description of work: 2016 Planning and Design LSC

Firm: AECOM Technical Services of North Carolina Inc,

Chicago, IL

Original Engineering Fee: \$8,000,000.00

Supplemental Fee: \$3,000,000.00 and Time extension (6 months)
SPSF Utilization: Summit Design and Engineering Services PLLC

2.5% / \$75,000.00

SPSF Utilization: Mattern & Craig Inc

1% / \$30,000.00

DBE/WBE/SPSF Utilization: CH Engineering PLLC

1.5% / \$45,000.00

Description of work: 2016 Planning and Design LSC

Firm: Atkins North America Inc., Raleigh, NC

Original Engineering Fee: \$5,000,000.00

Previous Supplemental Fee: \$3,000,000.00 and Time extension (6 months)

Supplemental Fee: \$3,000,000.00

SPSF Utilization: Hinde Engineering Inc

3% / \$90,000.00

MI Engineering PLLC SPSF Utilization: 3% / \$90,000.00

DBE/WBE/SPSF Utilization: Planning Communities, LLC

5% / \$150,000.00

Description of work: 2016 Planning and Design LSC

Calyx Engineers and Consultants Inc, Raleigh, NC Firm:

Original Engineering Fee: \$8,000,000.00

Supplemental Fee: Time extension only (6 months)

SPSF Utilization: N/A

Description of work: 2016 Planning and Design LSC

Firm: Dewberry Engineers Inc, Raleigh, NC

\$8,000,000,00 Original Engineering Fee:

Supplemental Fee: Time extension only (6 months)

SPSF Utilization: N/A

Description of work: 2016 Planning and Design LSC

Firm: DRMP Inc, Charlotte, NC

Original Engineering Fee: \$3,000,000.00

Supplemental Fee: \$2,000,000.00 and Time extension (6 months)

SPSF Utilization: Hinde Engineering Inc

2% / \$40,000.00

SPSF Utilization: Patriot Transportation Engineering PLLC

5% / \$100,000.00

DBE/WBE/SPSF Utilization: Planning Communities, LLC

> 7% / \$140,000.00 SpanishSpeaking, LLC

SPSF Utilization: 1% / \$20,000.00

> Sungate Design Group PA 6% / \$120,000.00

DBE/MBE/SPSF Utilization: Tech Engineering Group PLLC

2% / \$40,000.00

DBE/WBE/SPSF Utilization: Three Oaks Engineering

8% / \$160,000.00

Description of work: 2016 Planning and Design LSC

Firm: HDR Engineering Inc of the Carolinas, Chicago, IL

Original Engineering Fee: \$8,000,000.00

Supplemental Fee: Time extension only (6 months)

SPSF Utilization: N/A

SPSF Utilization:

Description of work: 2016 Planning and Design LSC

Firm: HNTB of North Carolina PC, Raleigh, NC

Original Engineering Fee: \$8,000,000.00

Supplemental Fee: Time extension only (6 months)

SPSF Utilization: N/A

Description of work: 2016 Planning and Design LSC

Firm: Johnson Mirmiran & Thompson Inc, Hunt Valley, MD

Original Engineering Fee: \$3,000,000.00

Supplemental Fee: \$2,000,000.00 and Time extension (6 months)

SPSF Utilization: MI Engineering PLLC

12% / \$240,000.00

SPSF Utilization: Ramey Kemp & Associates, Inc.

4% / \$80,000.00

DBE/WBE/SPSF Utilization: Southeastern Right of Way LLC

2% / \$40,000.00

DBE/MBE/SPSF Utilization: Neighborhood Solutions LLC

2% / \$40,000.00

DBE/MBE/SPSF Utilization: Baseline Mobility Group Inc

2% / \$40,000.00

SPSF Utilization: LJB Inc

4% / \$80,000.00

Description of work: 2016 Planning and Design LSC

Firm: KCI Associates of North Carolina PA, Baltimore, MD

Original Engineering Fee: \$5,000,000.00

Supplemental Fee: \$3,000,000.00 and Time extension (6 months)

DBE/WBE/SPSF Utilization: Planning Communities, LLC

20% / \$600,000.00

SPSF Utilization: Sungate Design Group PA

15% / \$450,000.00

Description of work: 2016 Planning and Design LSC

Firm: Kimley-Horn & Associates Inc, Raleigh, NC

Original Engineering Fee: \$8,000,000.00

Supplemental Fee: \$3,000,000.00 and Time extension (6 months)

DBE/WBE/SPSF Utilization: CH Engineering PLLC

10% / \$300,000.00

DBE/WBE/SPSF Utilization: Falcon Engineering Inc

5% / \$150,000.00

DBE/WBE/SPSF Utilization: Wetherill Engineering, Inc.

8% / \$240,000.00

SPSF Utilization: Patriot Transportation Engineering PLLC

4% / \$120,000.00

DBE/MBE/SPSF Utilization: Neighborhood Solutions LLC

2% / \$60,000.00

SPSF Utilization: SpanishSpeaking, LLC

1% / \$30,000.00

Description of work: 2016 Planning and Design LSC Firm: H. W. Lochner, Inc., Raleigh, NC

Original Engineering Fee: \$8,000,000.00

Supplemental Fee: Time extension only (6 months)

SPSF Utilization: N/A

SPSF Utilization:

Description of work: 2016 Planning and Design LSC Firm: Mead & Hunt Inc, Raleigh, NC

Original Engineering Fee: \$3,000,000.00

Supplemental Fee: \$2,000,000.00 and Time extension (6 months)

DBE/MBE/SPSF Utilization: John Davenport Engineering Inc

13% / \$260,000.00 EEE Consulting Inc 4% / \$80,000.00

DBE/MBE/SPSF Utilization: Neighborhood Solutions LLC

5% / \$100,000.00

Description of work: 2016 Planning and Design LSC

Firm: Moffatt & Nichol Incorporated, Raleigh, NC

Original Engineering Fee: \$5,000,000.00

Supplemental Fee: \$3,000,000.00 and Time extension (6 months)

SPSF Utilization: Clearbox Forecast Group PLLC

1% / \$30,000.00

DBE/MBE/SPSF Utilization: John Davenport Engineering Inc

4.5% / \$135,000.00 Joyner Keeny PLLC

SPSF Utilization: Joyner Keeny PLLC

2.5% / \$75,000.00 Falcon Engineering Inc

DBE/MBE/SPSF Utilization: Vistabution LLC

4% / \$120,000.00

2% / \$60,000.00

Description of work: 2016 Planning and Design LSC

Firm: Mott MacDonald I&E LLC, Pittsburgh, PA

Original Engineering Fee: \$5,000,000.00

Supplemental Fee: Time extension only (6 months)

SPSF Utilization: N/A

DBE/WBE/SPSF Utilization:

Description of work: 2016 Planning and Design LSC

Firm: Rummel Klepper & Kahl LLP, Raleigh, NC

Original Engineering Fee: \$8,000,000.00

Supplemental Fee: \$3,000,000.00 and Time extension (6 months)

DBE/MBE/SPSF Utilization: Accelerate Engineering PLLC

1% / \$30,000.00

SPSF Utilization: Patriot Transportation Engineering PLLC

1% / \$30,000.00

DBE/WBE/SPSF Utilization: Falcon Engineering Inc

4% / \$120,000.00

DBE/MBE/SPSF Utilization: MM/I and Associates LLC

1% / \$30,000.00

Description of work: 2016 Planning and Design LSC

Firm: RS&H Architects-Engineers-Planners, Inc., Charlotte,

NC

Original Engineering Fee: \$8,000,000.00

Supplemental Fee: \$3,000,000.00 and Time extension (6 months)

SPSF Utilization: Carolina Ecosystems Inc

2.5% / \$75,000.00

DBE/WBE/SPSF Utilization: Planning Communities, LLC

2.5% / \$75,000.00

SPSF Utilization: Commonwealth Heritage Group Inc

2% / \$60,000.00

SPSF Utilization: Progressive Design Group, Inc.

4% / \$120,000.00

SPSF Utilization: Clearbox Forecast Group PLLC

1% / \$30,000.00

SPSF Utilization Angler Environmental

2% / \$60,000.00

Description of work: 2016 Planning and Design LSC

Firm: Simpson Engineers & Associates PC, Cary, NC

Original Engineering Fee: \$5,000,000.00

Supplemental Fee: Time extension only (6 months)

DBE/MBE/SPSF Utilization: N/A

Description of work: 2016 Planning and Design LSC

Firm: Stantec Consulting Services Inc, Raleigh, NC

Original Engineering Fee: \$5,000,000.00

Supplemental Fee: Time extension only (6 months)

SPSF Utilization: N/A

Description of work: 2016 Planning and Design LSC

Firm: Stewart, Philadelphia, PA

Original Engineering Fee: \$5,000,000.00

Supplemental Fee: \$3,000,000.00 and Time extension (6 months)
SPSF Utilization: Patriot Transportation Engineering PLLC

8% / \$240,000.00

DBE/WBE/SPSF Utilization: Ecological Engineering LLP

15% / \$450.000.00

SPSF Utilization: Ramey Kemp & Associates, Inc.

6% / \$180,000.00

DBE/WBE/SPSF Utilization: Planning Communities, LLC

4% / \$120,000.00 ML Engineering PLLC

SPSF Utilization: MI Engineering PLLC

3% / \$90,000.00

SPSF Utilization: Municipal Engineering Services Company PA

2% / \$60,000.00

Description of work: 2016 Planning and Design LSC Firm: STV Engineers, Inc., Charlotte, NC

Original Engineering Fee: \$8,000,000.00

Supplemental Fee: Time extension only (6 months)

Description of work: 2016 Planning and Design LSC

Firm: Summit Design and Engineering Services PLLC,

Hillsborough, NC

Original Engineering Fee: \$3,000,000.00

Supplemental Fee: Time extension only (6 months)

SPSF Utilization: N/A

Description of work: 2016 Planning and Design LSC Firm: TGS Engineers, Shelby, NC

Original Engineering Fee: \$8,000,000.00

Supplemental Fee: Time extension only (6 months)

SPSF Utilization: N/A

Description of work: 2016 Planning and Design LSC

Firm: Three Oaks Engineering, Durham, NC

Original Engineering Fee: \$5,000,000.00

Supplemental Fee: \$3,000,000.00 and Time extension (6 months)

DBE/WBE/SPSF Utilization: 100%

Description of work: 2016 Planning and Design LSC

Firm: VHB Engineering NC, P.C., Watertown, MA

Original Engineering Fee: \$8,000,000.00

Supplemental Fee: Time extension only (6 months)

SPSF Utilization: N/A

Description of work: 2016 Planning and Design LSC Firm: WSP USA Inc, Raleigh, NC

Original Engineering Fee: \$5,000,000.00

Supplemental Fee: \$3,000,000.00 and Time extension (6 months)

SPSF Utilization: Carolina Ecosystems Inc

3% / \$90.000.00

SPSF Utilization: Utility Coordination Consultants

3% / \$90,000.00

SPSF Utilization: EEE Consulting Inc

2% / \$60,000.00

DBE/WBE/SPSF Utilization: Morton & Morton Design Services PLLC

1% / \$30,000.00

SPSF Utilization: SpanishSpeaking, LLC

1% / \$30,000.00

Turnpike Authority

Turnpike Authority

The following is a supplemental contract to a previous contract approved by the Board with the same engineering firm. This supplemental contract was necessary due to approved additional work that was unknown at the inception and is required of the firm to complete the project. Our staff has completed the actions in accordance with the policies and procedures adopted by the Board on May 7, 2009. This is for information only.

STATEWIDE

Description of work: 2015-2018 Traffic & Revenue Services LSC Firm: Stantec Consulting Services Inc, Raleigh, NC

Original Engineering Fee: \$3,000,000.00
Previous Supplemental Fee: \$2,000,000.00
Supplemental Fee: \$2,000,000.00

SPSF Utilization: Patriot Transportation Engineering PLLC

3% / \$60,000.00

Turnpike Authority

The following is a supplemental contract to a previous contract approved by the Board with the same engineering firm. This supplemental contract was necessary due to approved additional work that was unknown at the inception and is required of the firm to complete the project. Our staff has completed the actions in accordance with the policies and procedures adopted by the Board on May 7, 2009. This is for information only.

STATEWIDE

Description of work: 2015-2018 Toll Operation Services LSC Firm: Atkins North America Inc, Raleigh, NC

Original Engineering Fee: \$3,000,000.00
Previous Supplemental Fee: \$3,000,000.00
Supplemental Fee: \$2,500,000.00

SPSF Utilization: 0%

Turnpike Authority

The following is a supplemental contract to a previous contract approved by the Board with the same engineering firm. This supplemental contract was necessary due to approved additional work that was unknown at the inception and is required of the firm to complete the project. Our staff has completed the actions in accordance with the policies and procedures adopted by the Board on May 7, 2009. This is for information only.

STATEWIDE

Description of work: On-Call General Professional and Engineering

Services for oversight of Public Private Partnership

and other Innovatively Delivered Projects

Firm: RS&H Architects-Engineers-Planners, Inc., Charlotte,

NC

Original Engineering Fee: \$2,000,000.00 Supplemental Fee: \$2,000,000.00

DBE/WBE Utilization: B Reese Advisory LLC

5% / \$100,000.00

SPSF Utilization: Forge Communications LLC

5% / \$100,000.00

END of ITEM D.

NCDOT DECEMBER 2018 BOARD OF TRANSPORTATION AGENDA Secondary Road Improvement Projects (Highway and Trust Funds)

According to G.S. 143B-350(g), the Board is requested to concur with staff recommendations and delegate authority to the Secretary to approve funds for Secondary Road Improvement projects

Div / County	SR No. / Road Name	Description	Amount
Div 7 Rockingham	SR 2019 Jarrell Road	Grade, Base, Drain, & Pave Establish Funds 7C.079242	\$380,000.00
Div 11 Caldwell	Countywide	Countywide Spot Stabilization, Paved Road Improvements, Safety Projects Increase Funds WBS 11C.014020	\$3,475.30
Div 14 Clay	SR 1199 Emily Lane	Grade, Base, Drain & Pave Establish Funds WBS 14C.022056	\$80,000.00

2 Project to Establish Funds \$460,000.00
1 Projects to Increase Funds \$3,475.30

According to Executive Order No. 2 and G.S. 143B-350(g), the Board is requested to concur with staff recommendation and delegate authority to the Secretary to approve funds for specific Division-wide Small Construction / Statewide Contingency projects.

County	Description	Туре	Amount
Div 2 Beaufort	WBS 49032 was established (02/18) for widening, resurfacing, shoulder reconstruction, pavement markings & markers on NC-306	High Impact / Low Cost	(\$200,000.00)
	from NC 33 to the Beaufort/Pamlico Co. line Reduce funds	TOTAL	(\$200,000.00)
Div 2 Jones	WBS 49031 was established (02/18) for widening, resurfacing, and shoulder reconstruction on SR 1116 (White Oak River	High Impact / Low Cost	(\$92,808.78)
	Rd) from SR 1117 to SR 1115 Reduce funds	TOTAL	(\$92,808.78)
Div 3 Duplin	Relocate two Wendell Murphy Freeway signs, including new supports, along I-40	Contingency	\$12,000.00
	WBS 48440	TOTAL	\$12,000.00
Div 4	Town of Manual Oliver Operations	0	
Wayne	Town of Mount Olive – Construct a connector road between NC-55 and Talton St and turn lanes on NC-55	Small Construction Public Access Contingency	\$95,000.00 \$75,000.00 \$750,000.00
	WBS 80093	TOTAL	\$920,000.00
Div 7 Rockingham	WBS 47426 was established (06/17) for widening, turn lanes, and resurfacing on US-158 and SR 2350 (Hudson Rd) at Bethany	Contingency	\$16,239.56
	Charter School Increase & close	TOTAL	\$16,239.56
Div 9	Replace two sections of concrete median		
Forsyth	barrier on I-40 between US-52 and Old Lexington Rd in Winston-Salem	Small Construction	\$125,000.00
	WBS 48439	TOTAL	\$125,000.00

County	Description	Туре	Amount
Div 12 Catawba	City of Claremont – WBS 45858 was established (06/16) to grade, drain, base, & pave approximately 1,400 ft of industrial access road for new industrial facility; Project Longbow Increase funds	Contingency	\$141,000.00
Div 14 Cherokee	WBS 47415 was established (06/17) to extend existing turn lanes at US-64 & NC-294 and US-64 at crossover just west of Murphy Increase funds	Small Construction TOTAL	\$29,806.72

Deletion:

Div 2, Beaufort County – WBS 46386.2.1 was established (09/15) as a Scope revision to expand a project on SR 1306 (15th St) from US-17 Business (Carolina Ave) to Brown St & widen to multi-lanes; associated with TIP project U-5860; ROW currently unavailable

Summary: Number of Divisions 7

Number of Projects 8

Small Construction Commitment\$249,806.72Public Access Commitment\$75.000.00Contingency Commitment\$919,239.56Economic Development Commitment\$0.00High Impact/Low Cost Commitment(\$292,808.78)

TOTAL: \$951,237.50

Town/ County Division PROJ. CATEGORY	Project Description	Estimated Cost
Bertie Co. Div. 1 SS-4901BJ	WBS 48284.3.1 NC 308 (Governors Road) between the Lewiston Town Limits and SR 1134 (Griffins Quarter Road). Initial Spot Safety construction funds are needed for rumble strip installation and pavement marking revisions. File 01-18-53520C	\$38,000.00
Bertie Co. Div. 1 SS-4901BK	WBS 48285.3.1 US 13/17 between the Roanoke River Bridge and SR 1521 (Cedar Landing Road). Initial Spot Safety construction funds are needed for widening, rumble strip installation, and pavement marking revisions. File 01-18-53585C	\$400,000.00
Jones Co. Div. 2 SS-4902CY	WBS 48287.3.1 NC 41 at SR 1002 (Wyse Fork Road/Ten Mile Fork Road). Initial Spot Safety construction funds are needed for actuated flasher installation and Stop Sign upgrades. File 02-18-53676C	\$35,000.00
Kinston/ Lenoir Co. Div. 2 SS-4902CX	WBS 48286.3.1 US 70 Bus./258 Bus. (Vernon Avenue) at SR 1570 (College Street); US 70 Bus./258 Bus. (Vernon Avenue) at Carey Road; and US 70 Bus./258 Bus. (Vernon Avenue) at Greenbrier Road. Initial Spot Safety construction funds are needed for traffic signal revisions. File 02-18-52800C	\$150,000.00
Greenville/ Pitt Co. Div. 2 SS-4902CZ	WBS 48288.3.1 US 264 (Greenville Boulevard) at SR 1523 (Whichard Road). Initial Spot Safety construction funds are needed for offset right turn lane construction. File 02-18-51509C	\$135,000.00

Town/ County Division PROJ. CATEGORY	Project Description	Estimated Cost
Pitt Co. Div. 2 SS-4902DA	WBS 48289.3.1 US 264 Alternate at SR 1139 (Moye-Turnage Road). Initial Spot Safety construction funds are needed for intersection improvements. File 02-18-51660C	\$253,000.00
Greenville/ Pitt Co. Div. 2 SS-4902DB	WBS 48445.3.1 SR 1707 (Charles Boulevard) 630' south of SR 1703 (14th Street). Initial Spot Safety construction funds are needed for Rectangular Rapid Flashing Beacons installation at existing crosswalk. File 02-18-54508C	\$30,000.00
Brunswick Co. Div. 3 SS-4903DX	WBS 48295.3.1 NC 904 (Seaside Road) and NC 179/SR 1163 (Old Georgetown Road). Initial Spot Safety construction funds are needed for traffic signal revisions. File 03-18-48386C	\$16,000.00
Brunswick Co. Div. 3 SS-4903DZ	WBS 48297.3.1 SR 1115 (Stone Chimney Road/Old Ferry Connection) and SR 1119 (Stanley Road). Initial Spot Safety construction funds are needed for Stop Sign upgrades. File 03-18-53711C	\$5,000.00
New Hanover Co. Div. 3 SS-4903DU	WBS 48290.3.1 US 17 Business (3rd Street) at Castle Street. Initial Spot Safety construction funds are needed for traffic signal revisions and High Visibility Crosswalk installation. File 03-18-48960C	\$133,000.00

Town/ County Division PROJ. CATEGORY	Project Description	Estimated Cost
Wilmington/ New Hanover Co. Div. 3 SS-4903DW	WBS 48294.3.1 US 17-76 (Dawson Street) and US 421 (3rd Street). Initial Spot Safety construction funds are needed for traffic signal revisions. File 03-18-52326C	\$12,000.00
Sampson Co. Div. 3 SS-4903DV	WBS 48291.3.1 US 13 at SR 1472 (Wrench Road). Initial Spot Safety construction funds are needed for actuated flashing beacon installation. File 03-18-53721C	\$77,000.00
Sampson Co. Div. 3 SS-4903DY	WBS 48296.2.1 SR 1918 (Matthis Road) at SR 1919 (Old Warsaw Road). Initial Spot Safety right of way and utilities funds are needed for actuated flasher installation with warning signs and sight distance improvements. File 03-17-47761R	\$36,000.00
Sampson Co. Div. 3 SS-4903DY	WBS 48296.3.1 SR 1918 (Matthis Road) at SR 1919 (Old Warsaw Road). Initial Spot Safety construction funds are needed for actuated flasher installation with warning signs and sight distance improvements. File 03-17-47761C	\$92,000.00
Clayton/ Johnston Co. Div. 4 SM-5704B	WBS 48441.3.1 US 70 Business at SR 1553 (Shotwell Road). Initial Spot Mobility construction funds are needed for right turn lane construction. File 04-18-52127C	\$229,000.00

Town/ County Division PROJ. CATEGORY	Project Description	Estimated Cost
Clayton/ Johnston Co. Div. 4 SM-5704B	WBS 48441.1.1 US 70 Business at SR 1553 (Shotwell Road). Initial Spot Mobility preliminary engineering funds are needed for right turn lane construction. File 04-18-52127P	\$50,000.00
Clayton/ Johnston Co. Div. 4 SM-5704B	WBS 48441.2.1 US 70 Business at SR 1553 (Shotwell Road). Initial Spot Mobility right of way and utilities funds are needed for right turn lane construction. File 04-18-52127R	\$471,000.00
Johnston Co. Div. 4 SS-4904ES	WBS 48298.3.1 SR 1934 (Old Beulah Road) at SR 2127/2149 (Shoeheel Road). Initial Spot Safety construction funds are needed for Stop Ahead sign and pavement marking installation, and channelization island installation. File 04-18-53496C	\$2,500.00
Johnston Co. Div. 4 SS-4904ET	WBS 48299.3.1 SR 1700 (Covered Bridge Road) at SR 1720 (Applewhite Road/Thanksgiving Fire Road). Initial Spot Safety construction funds are needed for All-Way Stop installation. File 04-18-53494C	\$35,000.00
Nash Co. Div. 4 SS-4904EU	WBS 48300.3.1 NC 58 at NC 97. Initial Spot Safety construction funds are needed for left turn lane construction and traffic signal revisions. File 04-18-52619C	\$145,000.00

Town/ County Division PROJ. CATEGORY	Project Description	Estimated Cost
Nash Co. Div. 4 SS-4904EU	WBS 48300.2.1 NC 58 at NC 97. Initial Spot Safety construction funds are needed for left turn lane right of way and utilities and traffic signal revisions. File 04-18-52619R	\$40,000.00
Durham/ Durham Co. Div. 5 SS-4905FM	WBS 48301.3.1 NC 55 (Apex Highway) at I-40 Eastbound Exit Ramp (Exit 278)/Park Forty Plaza. Initial Spot Safety construction funds are needed for traffic signal revisions. File 05-18-53851C	\$25,000.00
Vance Co. Div. 5 SS-4905FN	WBS 48302.3.1 SR 1501 (Allison Cooper Road) at Fishing Creek Bridge. Initial Spot Safety construction funds are needed for bridge guardrail installation. File 05-18-53853C	\$25,000.00
Wake Co. Div. 5 SM-5705U	WBS 48442.1.1 NC 50 at SR 2711 (Buffaloe Road). Initial Spot Mobility preliminary engineering funds are needed for traffic signal installation. File 05-18-53889P	\$5,000.00
Wake Co. Div. 5 SM-5705U	WBS 48442.3.1 NC 50 at SR 2711 (Buffaloe Road). Initial Spot Mobility construction funds are needed for traffic signal installation. File 05-18-53889C	\$75,000.00

Town/ County Division PROJ. CATEGORY	Project Description	Estimated Cost
Angier/ Harnett Co. Div. 6 SS-4906DX	WBS 48303.2.1 NC 55 (Raleigh Street) at SR 1441 (W. Williams Street). Initial Spot Safety right of way and utilities funds are needed for concrete island installation. File 06-18-52382R	\$10,000.00
Angier/ Harnett Co. Div. 6 SS-4906DX	WBS 48303.3.1 NC 55 (Raleigh Street) at SR 1441 (W. Williams Street). Initial Spot Safety construction funds are needed for concrete island installation. File 06-18-52382C	\$64,500.00
Alamance Co. Div. 7 SS-4907CK	WBS 48306.3.1 NC 62 at SR 2029/SR 2030. Initial Spot Safety construction funds are needed for All-Way Stop installation and overhead flasher revisions. File 07-18-863C	\$110,000.00
Greensboro/ Guilford Co. Div. 7 SS-4907CI	WBS 48304.3.1 US 29 at Lakeview Memorial Park Cemetery Entrance. Initial Spot Safety construction funds are needed for directional crossover construction. File 07-18-835C	\$300,000.00
Guilford Co. Div. 7 SS-4907CJ	WBS 48305.3.1 SR 2819 (McLeansville Road) and bridge 4000156 over Reedy Fork Creek. Initial Spot Safety construction funds are needed for bridge guardrail installation. File 07-18-839C	\$41,000.00

Town/ County Division PROJ. CATEGORY	Project Description	Estimated Cost
Moore Co. Div. 8 SS-4908BZ	WBS 48307.3.1 SR 1803 (Vass Carthage Road) at SR 1802 (Niagara Carthage Road). Initial Spot Safety construction funds are needed for All- Way Stop installation. File 08-18-51364C	\$10,000.00
Davidson Co. Div. 9 SS-4909CG	WBS 48309.3.1 SR 1232 (Odell Owen Road) approximately 441 feet north of SR 1230. Initial Spot Safety construction funds are needed for guardrail installation. File 09-18-861C	\$26,000.00
Davidson Co. Div. 9 SS-4909CI	WBS 48311.2.1 SR 2097 (Mount Zion Church Road) at SR 2183 (Denton Road). Initial Spot Safety right of way and utilities funds are needed for post mounted Vehicle Entering when Flashing sign and flasher installation. File 09-18-921R	\$26,000.00
Davidson Co. Div. 9 SS-4909CI	WBS 48311.3.1 SR 2097 (Mount Zion Church Road) at SR 2183 (Denton Road). Initial Spot Safety construction funds are needed for post mounted Vehicle Entering when Flashing sign and flasher installation. File 09-18-921C	\$60,000.00
Winston- Salem/ Forsyth Co. Div. 9 SM-5709E	WBS 48443.3.1 SR 3210 (Transou Road) at SR 1525 (Yadkinville Road). Initial Spot Mobility construction funds are needed for right turn lane construction and traffic signal revisions. File 09-18-534C	\$245,000.00

Town/ County Division PROJ. CATEGORY	Project Description	Estimated Cost
Winston- Salem/ Forsyth Co. Div. 9 SM-5709E	WBS 48443.1.1 SR 3210 (Transou Road) at SR 1525 (Yadkinville Road). Initial Spot Mobility preliminary engineering funds are needed for right turn lane construction and traffic signal revisions. File 09-18-534P	\$30,000.00
Winston- Salem/ Forsyth Co. Div. 9 SM-5709E	WBS 48443.2.1 SR 3210 (Transou Road) at SR 1525 (Yadkinville Road). Initial Spot Mobility right of way and utilities funds are needed for right turn lane construction and traffic signal revisions. File 09-18-534R	\$75,000.00
Kernersville/ Forsyth Co. Div. 9 SS-4909CH	WBS 48310.3.1 SR 2643 (Union Cross Road) at SR 2640 (Shields Road/Whicker Road). Initial Spot Safety construction funds are needed for traffic signal revisions. File 09-18-3897C	\$45,000.00
Kernersville/ Forsyth Co. Div. 9 SS-4909CH	WBS 48310.2.1 SR 2643 (Union Cross Road) at SR 2640 (Shields Road/Whicker Road). Initial Spot Safety right of way and utilities funds are needed for traffic signal revisions File 09-18-3897R	\$65,000.00
Rowan Co. Div. 9 SS-4909CF	WBS 48308.3.1 SR 1503 (Grace Church Road) at SR 1506 (Shue Road). Initial Spot Safety construction funds are needed for post mounted Vehicle Entering when Flashing sign and flasher installation. File 09-18-870C	\$60,000.00

Town/ County Division PROJ. CATEGORY	Project Description	Estimated Cost
Rowan Co. Div. 9 SS-4909CF	WBS 48308.2.1 SR 1503 (Grace Church Road) at SR 1506 (Shue Road). Initial Spot Safety right of way and utilities funds are needed for post mounted Vehicle Entering when Flashing sign and flasher installation. File 09-18-870R	\$26,000.00
Pineville/ Matthews/ Monroe/ Mecklenburg/ Union Cos. Div. 10 SM-5710D	WBS 47843.3.1 US 74 signal system between US 601 (South) and Fowlers Secrest Road/Williams Road; NC 51, Polk Street, Carolina Place Parkway and Park Road (Pineville signal system); and John Street, NC 51 and US 74 corridors (Matthews signal system). \$580,000.00 in Spot Mobility construction funds has previously been approved for traffic signal system improvements. Additional funds are needed due to scope change. Scope needs to be revised to include additional traffic signal system improvements on numerous routes in Division 10. File 10-17-242-2	\$50,000.00
Pineville/ Matthews/ Monroe/ Mecklenburg/ Union Cos. Div. 10 SM-5710D	WBS 47843.1.1 US 74 signal system between US 601 (South) and Fowlers Secrest Road/Williams Road; NC 51, Polk Street, Carolina Place Parkway and Park Road (Pineville signal system); and John Street, NC 51 and US 74 corridors (Matthews signal system). \$120,000 in Spot Mobility preliminary engineering funds has previously been approved for traffic signal system improvements. \$120,000.00 in Spot Mobility preliminary engineering funds has previously been approved for traffic signal system improvements. All funds will not be needed, therefore, reduce funds. File 10-17-242-1	-\$50,000.00
Gastonia/ Gaston Co. Div. 12 SS-4912CV	WBS 48314.3.1 SR 2329 (Redbud Drive)/ SR 2446 (Hoffman Road) at SR 1255 (E. Hudson Boulevard). Initial Spot Safety construction funds are needed for Be Prepared to Stop warning signs and flashers installation, radius revisions, and pavement marking upgrades. File 12-18-223C	\$197,000.00

Town/ County Division PROJ. CATEGORY	Project Description	Estimated Cost
Gastonia/ Gaston Co. Div. 12 SS-4912CV	WBS 48314.2.1 SR 2329 (Redbud Drive)/ SR 2446 (Hoffman Road) at SR 1255 (E. Hudson Boulevard). Initial Spot Safety right of way and utilities funds are needed for Be Prepared to Stop warning signs and flashers installation, radius revisions, and pavement marking upgrades. File 12-18-223R	\$3,000.00
Mooresville/ Iredell Co. Div. 12 SS-4912CU	WBS 48313.3.1 NC 150 at SR 1164/SR 2397 (Oakridge Farm Hwy at Selma Drive/Overhead Bridge Road). Initial Spot Safety construction funds are needed for advance Vehicle When Entering flashing signs and beacons installation. File 12-18-224C	\$21,000.00
Mooresville/ Iredell Co. Div. 12 SS-4912CU	WBS 48313.2.1 NC 150 at SR 1164/SR 2397 (Oakridge Farm Hwy at Selma Drive/Overhead Bridge Road). Initial Spot Safety right of way and utilities funds are needed for advance Vehicle When Entering flashing signs and beacons installation. File 12-18-224R	\$1,000.00
Lincoln Co. Div. 12 SM-5712E	WBS 48444.3.1 NC 73 and NC 16 Business. Initial Spot Mobility construction funds are needed for intersection improvements and traffic signal revisions. File 12-18-219C	\$150,000.00
Lincoln Co. Div. 12 SM-5712E	WBS 48444.1.1 NC 73 and NC 16 Business. Initial Spot Mobility preliminary engineering funds are needed for intersection improvements and traffic signal revisions. File 12-18-219P	\$60,000.00

According to Executive Order No. 2 and G.S. 143B-350(g) the Board is requested to concur with staff recommendations and delegate authority to the Secretary to approve Funds for Specific Spot Safety and Spot Mobility Improvement Projects

Town/ Project Estimated County Description Cost

PROJ.
CATEGORY

Burke Co. WBS 48315.3.1 \$35,000.00

Div. 13 NC 126 from SR 1308 to SR 1281, near Nebo.

SS-4913CW Initial Spot Safety construction funds are needed for guardrail

installation. File 13-18-215C

Burke Co. WBS 48315.2.1 \$1,000.00

Div. 13 NC 126 from SR 1308 to SR 1281, near Nebo.

SS-4913CW Initial Spot Safety right of way and utilities funds are needed for

guardrail installation. File 13-18-215R

Clay/ WBS 48316.3.1 \$280,000.00

Macon Cos. US 64 from SR 1349 (western intersection) in Clay County to Div. 14 0.1 mile west of SR 1448. Initial Spot Safety construction funds SS-4914DO are needed for rumblestripes, rumblestrips, and long life

pavement marking installation.

File 14-18-210C

Clay/ WBS 48316.2.1 \$2,000.00

Macon Cos. US 64 from SR 1349 (western intersection) in Clay County to 0.1 mile west of SR 1448. Initial Spot Safety right of way and utilities funds are needed for rumblestripes, rumblestrips, and

long life pavement marking installation.

File 14-18-210R

ITEM L SUMMARY 53 PROJECTS \$4,458,000.00

Additions to the State Highway System:

Additions to the State Highway System:					
County	Pet. No.	Length Added (Miles)	Description	Date of Report	
Division 2	51710	0.00	E . 100 4470 W . D . (. D . 1	4/00/40	
Carteret	51743	0.03	Extend SR 1170, West Beaufort Road	1/23/18	
Pitt	51744	0.10	Davis Farm Cox Farm Road	7/2/18	
Pitt	51745	0.38 0.05	Wellington West Derbyshire Lane Hardaway Place	7/12/18	
Pitt	51754	0.56	Sugg Parkway	5/8/18	
Division 3				0/=//0	
Onslow	51746	0.49	Rockford Forest McCall Drive	9/7/18	
Pender	51747	0.61 0.10	Holly Hill Estates Holly Hill Road S. Kingfisher Lane	9/10/18	
Division 4 Johnston	51748	0.23 0.07	Taft Woods East Extend SR 3258, Rockport Drive Mosswood Court	10/3/18	
Division 7 Guilford	51749	0.26	Galewood Acres Galewood Drive	10/18/18	
Guilford	51750	0.17	Kellam's Creek Kellam's Creek Court	9/24/18	
Guilford	51751	0.16	Stonebridge South Stoneway Court	9/12/18	
Division 8					
Lee	51752	0.09	Mount Joy Place (Naugle) Mount Joy Place	7/30/18	
Lee	51753	0.40	Quail Ridge Lark Lane	8/15/18	
Randolph	51755	0.30	Patriot Woods Patriot Woods Drive	9/6/18	

Additions to the State Highway System:

Additions to the of	iato mgmuay	Oyotom.		Data of
County	Pet. No.	Length Added (Miles)	Description	Date of Report
Division 10 Cabarrus	51756	0.20	Bill McGee Road	10/8/18
Division 12 Iredell	51757	0.83 0.12	Anniston Walking Horse Trail Overlook Ridge Lane	10/17/18
Iredell	51758	1.00 0.13 0.22	Bells Crossing S. San Augustin Drive Abbeville Lane Campanile Drive	7/15/18
Iredell	51759	0.04	The Harbour Windy Run Lane	10/31/18
Division 13 Burke	51760	0.07	Lakeridge Lakeridge Court	10/29/18

Abandonments from the State Highway System:

Abandoninone nom the state riighway system.				Data of
County	Pet. No.	Length Abandoned (Miles)	Description	Date of Report
Division 2 Beaufort	51761	0.50	All of SR 1169, Sawyer Road	9/27/18
Division 3 Onslow	51762	0.07	All of SR 1384, Water Plant Road	10/5/18
Division 10 Cabarrus	51763	0.03	Portion of SR 1446, Quay Road	10/22/18
Cabarrus	51764	0.17	Portion of SR 1170 Crozier Branch Road	10/8/2018

Number of roads petitioned for addition – 24 Number of roads petitioned for abandonment - 4 Summary:

Minutes Corrections:

Requested Action County

None None

Public Transportation Program

Town/County Division

Project Description

Estimated Cost

There will be no items presented for approval at the December 6, 2018, Board of Transportation meeting.

ITEM I - 1 SUMMARY - NO PROJECTS

Rail Program

Town/County Division

Project Description

Estimated Cost

There will be no items presented for approval at the December 6, 2018 Board of Transportation meeting.

ITEM I-2 SUMMARY - NO PROJECTS

Division of Bicycle and Pedestrian Transportation

Town/County Division

Project Description

Estimated Cost

There will be no items presented for approval at the December 6, 2018, Board of Transportation meeting.

ITEM I - 3 SUMMARY - NO PROJECTS

Aviation Program

Division Airport County

Project Description

Division 8
Raleigh Executive
Jetport
Lee County

Parking Lot and Access Road (Construction)

This project will reconstruct old failing terminal area parking and airfield access road pavements. [PR# 4049]

ITEM I-4 SUMMARY - 1 PROJECT - (TOTAL STATE and FEDERAL COST) \$904,500.

^{*} Project selection and approval for award. Costs are estimated. Only eligible costs within the project scope of work will be reimbursed.

Town/ County Division PROJ. CATEGORY	Project Description	Estimated Cost
Bertie Co. Div. 1 R-5809 DIVISION	WBS 46976.1.1 NC 45 from Hertford County Line to Washington County Line. \$819,333.00 has previously been approved for preliminary engineering. Additional funds are requested for planning and design.	\$500,000.00
Northampton Co. Div. 1 R-5757 DIVISION	WBS 44709.1.1 NC 305 from Seaboard Town Limits to Hertford County Line. \$737,952.00 has previously been approved for preliminary engineering. Additional funds are requested for planning and design.	\$600,000.00
Tyrrell Co. Div. 1 B-5936 STATEWIDE	WBS 46478.3.1 Bridge # 7 over Alligator River on US 64. \$18,250,000.00 has previously been approved for construction. Additional funds are needed to cover expenditures that have or will exceed the previously authorized budget.	\$500,000.00
Carteret Co. Div. 2 U-5876 STATEWIDE	WBS 44678.1.1 US 70 (Arendell Street) from 4th street to SR 1175 (Radio Island Road). \$300,000.00 has previously been approved for preliminary engineering. Additional funds are requested.	\$1,000,000.00
Lenoir Co. Div. 2 R-5703 REGIONAL	WBS 46375.2.1 NC 148 (Harvey Parkway) from NC 58 to NC 11. \$6,690,000.00 has previously been approved for full right of way. Additional funds are needed to cover expenditures that have or will exceed the previously authorized budget.	\$750,000.00

Town/ County Division PROJ. CATEGORY	Project Description	Estimated Cost
Brunswick/ New Hanover Cos. Div. 3 R-2633B STATEWIDE	WBS 34491.2.3 US 17 (Wilmington Bypass) from US 74-76 east of Malmo in Brunswick County to US 421 north of Wilmington in New Hanover County. \$32,050,000.00 has previously been approved for right of way and utilities. Additional funds are requested for legal settlements. This is a Strategic Transportation Investments Transition project. This project has previously been identified as a Trust Fund Urban Loop project.	\$3,300,000.00
Brunswick Co. Div. 3 U-5932 STATEWIDE	WBS 45942.1.1 US 17 at NC 211. \$1,000,000.00 has previously been approved for preliminary engineering. Additional funds are requested.	\$300,000.00
Brunswick Co. Div. 3 U-6104 REGIONAL	WBS 48350.1.1 US 17 (Shallotte Bypass) at US 17 Business South (Main Street). \$10,000.00 has previously been approved for preliminary engineering. Additional funds are requested for planning and design.	\$750,000.00
New Hanover Co. Div. 3 U-4902B REGIONAL	WBS 40238.1.2 US 17 Business (Market Street) from CSX Railroad to Cinema Drive and from Jacksonville Street to north of US 117/NC 132 (College Road). \$1,750,000.00 has previously been approved for preliminary engineering. Additional funds are requested.	\$800,000.00
New Hanover Co. Div. 3 U-4902C STATEWIDE	WBS 40238.1.3 US 17 Business (Market Street) from north of US 117 / NC 132 (College Road) to Station Road. \$3,500,000.00 has previously been approved for preliminary engineering. Additional funds are requested.	\$650,000.00

Town/ County Division PROJ. CATEGORY	Project Description	Estimated Cost
New Hanover Co. Div. 3 U-4902D STATEWIDE	WBS 40238.1.4 US 17 Business (Market Street) from SR 1403 (Middle Sound Loop Road) to SR 2290 (Mendenhall Drive)/ SR 2734 (Marsh Oaks Drive). \$2,500,000.00 has previously been approved for preliminary engineering. Additional funds are requested.	\$775,000.00
New Hanover Co. Div. 3 U-5710A STATEWIDE	WBS 50115.2.2 New location from SR 1409 (Military Cutoff Road) at Drysdale Drive to US 74 (Eastwood Road). Initial funds are requested for full right of way and utilities.	\$6,422,000.00
New Hanover Co. Div. 3 U-5729 REGIONAL/ STATEWIDE	WBS 54020.1.1 US 421 (Carolina Beach Road) from US 421 (Burnett Avenue) to US 117 (Shipyard Boulevard) in Wilmington. \$1,600,000.00 has previously been approved for preliminary engineering. Additional funds are requested using Statewide Tier funding.	\$200,000.00
New Hanover Co. Div. 3 U-5863 REGIONAL	WBS 46388.1.1 NC 133 from I-140/US 17, Wilmington Bypass to SR 1310 (Division Drive). \$1,000,000.00 has previously been approved for preliminary engineering. Additional funds are requested.	\$300,000.00
New Hanover Co. Div. 3 U-5881 STATEWIDE	WBS 44695.1.1 NC 132 (College Road) from SR 2048 (Gordon Road) to SR 1272 (New Centre Drive). \$750,000.00 has previously been approved for preliminary engineering. Additional funds are requested.	\$250,000.00

Town/ County Division PROJ. CATEGORY	Project Description	Estimated Cost
New Hanover Co. Div. 3 U-6128 REGIONAL	WBS 48351.1.1 US 76 (Oleander Drive) at Greenville Loop Road and Greenville Avenue. \$10,000.00 has previously been approved for preliminary engineering. Additional funds are requested for planning and design.	\$250,000.00
Onslow Co. Div. 3 R-5885 REGIONAL	WBS 48353.1.1 NC 24 (West Corbett Avenue) from Belgrade-Swansboro Road to Front Street. \$10,000.00 has previously been approved for preliminary engineering. Additional funds are requested for planning and design.	\$1,000,000.00
Onslow Co. Div. 3 U-5728 REGIONAL	WBS 54019.1.1 US 17 Business (Marine Boulevard) at SR 1308 (Bell Fork Road) in Jacksonville. \$551,711.00 has previously been approved for preliminary engineering. Additional funds are requested.	\$150,000.00
Onslow Co. Div. 3 U-5735 REGIONAL	WBS 54025.1.1 US 17 (Wilmington Highway) at SR 1130 (Old Maple Hurst Road). Construct interchange. \$1,400,000.00 has previously been approved for preliminary engineering. Additional funds are requested.	\$500,000.00
Onslow Co. Div. 3 U-5736 REGIONAL	WBS 54026.1.1 NC 53 (Western Boulevard) from US 17 (Marine Boulevard) to NC 24 (Lejuene Boulevard). \$2,000,000.00 has previously been approved for preliminary engineering. Additional funds are requested.	\$500,000.00

Town/ County Division PROJ. CATEGORY	Project Description	Estimated Cost
Onslow Co. Div. 3 U-5739 REGIONAL	WBS 54028.1.1 US 258 (Richlands Highway) from SR 1212 (Pony Farm Road) to SR 1213 (Blue Creek Road). \$1,500,000.00 has previously been approved for preliminary engineering. Additional funds are requested.	\$500,000.00
Onslow Co. Div. 3 U-5787 DIVISION	WBS 44359.1.1 SR 2715 (Trade Street) from NC 53 (Western Boulevard) to McDaniel Drive. \$500,000.00 has previously been approved for preliminary engineering. Additional funds are requested.	\$300,000.00
Onslow Co. Div. 3 U-5878 DIVISION	WBS 44694.1.1 Commerce Drive, from Commerce Drive to SR 1406 (Piney Green Road). \$750,000.00 has previously been approved for preliminary engineering. Additional funds are requested.	\$500,000.00
Onslow Co. Div. 3 U-5949 REGIONAL	WBS 46896.1.1 NC 210 from US 17 to South of SR 1518 (Old Folkstone Road). \$1,000,000.00 has previously been approved for preliminary engineering. Additional funds are requested.	\$150,000.00
Onslow Co. Div. 3 U-5951 REGIONAL	WBS 45870.1.1 US 17 at US 17 Business (Marine Boulevard). \$750,000.00 has previously been approved for preliminary engineering. Additional funds are requested.	\$600,000.00

Town/ County Division PROJ. CATEGORY	Project Description	Estimated Cost
Onslow Co. Div. 3 U-6148 REGIONAL	WBS 48352.1.1 US 258 / NC 24 at SR 1329 (Rhodestown Fire Department Road). \$10,000.00 has previously been approved for preliminary engineering. Additional funds are requested for planning and design.	\$250,000.00
New Hanover/ Pender Cos. Div. 3 R-3300 STATEWIDE	WBS 40237.1.1 US 17 Hampstead Bypass from US 17 to US 17 north of Hampstead. \$4,033,500.00 has previously been approved for preliminary engineering. Additional funds are requested. This project has previously been identified as a Trust Fund Intrastate System project.	\$3,250,000.00
Pender Co. Div. 3 R-5877 REGIONAL	WBS 48354.1.1 US 17 at NC 210 (Surf City). \$10,000.00 has previously been approved for preliminary engineering. Additional funds are requested for planning and design.	\$250,000.00
Pender Co. Div. 3 R-5899 REGIONAL	WBS 48355.1.1 NC 210 at SR 1560 (Watts Landing Road). \$10,000.00 has previously been approved for preliminary engineering. Additional funds are requested for planning and design.	\$250,000.00
Pender Co. Div. 3 R-5900 REGIONAL	WBS 48356.1.1 NC 50 / NC 210 at SR 1534 (Belt Road). \$10,000.00 has previously been approved for preliminary engineering. Additional funds are requested for planning and design.	\$250,000.00

Town/ County Division PROJ. CATEGORY	Project Description	Estimated Cost
Pender Co. Div. 3 U-5732 REGIONAL	WBS 54023.1.1 US 17 from SR 1582 (Washington Acres Road) to SR 1563 (Sloop Point Loop Road). Convert to superstreet. \$2,500,000.00 has previously been approved for preliminary engineering. Additional funds are requested.	\$2,650,000.00
Sampson Co. Div. 3 U-6126 REGIONAL	WBS 48328.1.1 NC 24 (Southwest Boulevard/MLK JR. Boulevard) at Butler Road/Tram Road. \$10,000.00 has previously been approved for preliminary engineering. Additional funds are requested for planning and design.	\$250,000.00
Edgecombe/ Nash Cos. Div. 4 P-5711A STATEWIDE	WBS 44908.3.2 CSX A Line Intermodal Terminal. Initial funds are requested for construction.	\$50,000,000.00
Edgecombe Co. Div. 4 U-4424 DIVISION	WBS 39062.1.2 NC 111 (Wilson Street) from US 64 Alternate (Western Boulevard) to NC 122 (McNair Road). \$315,000.00 has previously been approved for preliminary engineering. Additional funds are requested.	\$720,000.00
Wayne Co. Div. 4 R-2554BA STATEWIDE	WBS 34461.2.7 US 70 (Goldsboro Bypass) from east of SR 1300 (Salem Church Road) to east of SR 1556 (Wayne Memorial Drive). \$12,187,000.00 has previously been approved for right of way and utilities. Funds need to be decreased (\$1,372,748.43). WBS will be closed.	-\$1,372,748.43

Town/ County Division PROJ. CATEGORY	Project Description	Estimated Cost
Durham Co. Div. 5 P-5602EC STATEWIDE	WBS 46393.1.31 Blackwell / Mangum grade separation. Initial funds are requested for preliminary engineering.	\$100,000.00
Durham Co. Div. 5 U-5745 REGIONAL	WBS 50166.3.1 NC 751 (Hope Valley Road) at SR 1183 (University Drive) intersection in Durham. \$1,815,000.00 has previously been approved for construction. \$1,000,000.00 of Regional Strategic Transportation Investments funds will be replaced with Build NC Bonds funds.	\$0.00
Durham Co. Div. 5 U-5745 REGIONAL	WBS 50166.1.1 NC 751 (Hope Valley Road) at SR 1183 (University Drive) intersection in Durham. \$400,500.00 has previously been approved for preliminary engineering. \$356,000.00 of Regional Strategic Transportation Investments funds will be replaced with Build NC Bonds funds.	\$0.00
Franklin Co. Div. 5 R-3608 REGIONAL	WBS 46957.1.1 US 401 / NC 39 from NC 56 / NC 581 (Nash Street) to SR 1229 (Main Street). \$250,000.00 has previously been approved for preliminary engineering. Additional funds are requested for planning and design.	\$600,000.00
Franklin Co. Div. 5 U-6024 DIVISION	WBS 47151.1.1 US 401 / NC 39 from Burke Boulevard to NS 56 / NC 581 (Nash Street) in Louisburg. \$250,000.00 has previously been approved for preliminary engineering. Additional funds are requested for planning and design.	\$500,000.00

Town/ County Division PROJ. CATEGORY	Project Description	Estimated Cost
Wake Co. Div. 5 P-5602EA STATEWIDE	WBS 46393.1.29 Wolfpack Lane grade separation. Initial funds are requested for preliminary engineering.	\$150,000.00
Wake Co. Div. 5 P-5602EB STATEWIDE	WBS 46393.1.30 Jones Sausage Road grade separation. Initial funds are requested for preliminary engineering.	\$100,000.00
Wake Co. Div. 5 U-5302 REGIONAL	WBS 48000.1.1 US 401 from south of SR 1006 (Old Stage Road) to south of SR 2538 (Mechanical Boulevard) in Garner. \$795,000.00 has previously been approved for preliminary engineering. Additional funds are requested to complete final design.	\$350,000.00
Wake Co. Div. 5 U-5811 DIVISION	WBS 44384.1.1 SR 1002 (Aviation Parkway) from NC 54 to I-40 in Morrisville. \$500,000.00 has previously been approved for preliminary engineering. Additional funds are requested for preliminary engineering.	\$1,500,000.00
Wake Co. Div. 5 U-5826 DIVISION	WBS 44398.2.1 SR 2000 (Falls of Neuse Road) from I-540 to SR 2006 (Durant Road). Initial funds are requested for full right of way and utilities.	\$1,000,000.00

Town/ County Division PROJ. CATEGORY	Project Description	Estimated Cost
Wake Co. Div. 5 U-5891 REGIONAL	WBS 44706.1.1 NC 50 (Creedmoor Road) from I-540 to north of NC 98. \$300,000.00 has previously been approved for preliminary engineering. Additional funds are requested for planning and design.	\$2,000,000.00
Alamance Co. Div. 7 P-5602GA STATEWIDE	WBS 46393.1.26 Buckhorn road grade separation. Initial funds are requested for preliminary engineering.	\$100,000.00
Greensboro/ Guilford Co. Div. 7 U-2525B STATEWIDE	WBS 34821.2.SU3 Greensboro Eastern Loop from north of US 70 to US 29 north of Greensboro. \$3,000,000.00 has previously been approved for utilities. Funds need to be decreased (\$1,836,259.49). This is a Strategic Transportation Investments Transition project. WBS will be closed.	-\$1,836,259.49
Guilford Co. Div. 7 U-5896 DIVISION	WBS 44674.2.1 US 29 / US 70 / Business 85 at SR 1009 (South Main Street) in High Point. Funds are requested for advanced acquisition of Specific Parcel 605 (Property of John A. Herke and wife Margaret) for \$577,875.00.	\$577,875.00
Carrboro/ Orange Co. Div. 7 U-2803 DIVISION	WBS 34860.2.1 SR 1919 (Smith Level Road) from Rock Haven Road to Bridge 88 over Morgan Creek. \$3,602,826.00 has previously been approved for right of way and utilities. Funds need to be decreased (\$2,082,585.54). This project has previously been identified as a Trust Fund Specific State Funds Construction project. WBS will be closed.	-\$2,082,585.54

Town/ County Division PROJ. CATEGORY	Project Description	Estimated Cost
Statewide Div. 7 M-0488L REGIONAL	WBS 46404.1.12 Greensboro Western Loop MapAct lawsuit. \$200,000.00 has previously been approved for preliminary engineering / legal services. Funds need to be decreased (\$200,000.00). WBS will be closed.	-\$200,000.00
Guilford/ Randolph Cos. Div. 7/08 U-5864A DIVISION	WBS 46389.1.2 SR 1595 / SR 4053 (Surret Drive) from I-85 in Trinity to SR 1300 (West Fairfield Road) in High Point. \$400,000.00 has previously been approved for preliminary engineering. Additional funds are needed to cover expenditures that have exceeded the previously authorized budget. WBS will be closed.	\$111,337.44
Lee Co. Div. 8 AV-5856 DIVISION	WBS 47209.1.1 Sanford-Lee County Regional Airport (TTA), corporate hangar apron expansion. Initial funds are requested for preliminary engineering.	\$350,000.00
Lee Co. Div. 8 R-3830 DIVISION	WBS 38887.2.2 NC 42 / SR 1579 from US 421 in Sanford to SR 1538 (East Harrington Avenue) in Broadway. Initial funds are requested for utilities.	\$6,000,000.00
Moore Co. Div. 8 AV-5855 DIVISION	WBS 47208.1.1 Moore County Airport (SOP), construct hangar taxiways and internal airfield service road. Initial funds are requested for preliminary engineering.	\$300,000.00

Town/ County Division PROJ. CATEGORY	Project Description	Estimated Cost
Forsyth Co. Div. 9 AV-5832 DIVISION	WBS 47185.1.1 Smith Reynolds Airport (INT). Construct new taxilane. Initial funds are requested for preliminary engineering.	\$250,100.00
Forsyth Co. Div. 9 AV-5832 DIVISION	WBS 47185.4.1 Smith Reynolds Airport (INT). Construct new taxilane. Initial funds are requested for project mitigation for taxilane.	\$4,300,937.00
Cabarrus/ Mecklenburg Cos. Div. 10 R-5706 REGIONAL	WBS 46378.1.1 NC 73 (Davidson Highway) from SR 2693 (Davidson-Concord Road) to US 29. \$750,000.00 has previously been approved for preliminary engineering. Additional funds are requested for design.	\$600,000.00
Cabarrus Co. Div. 10 U-6098 DIVISION	WBS 47896.3.1 Various, extend left turn lane at NC 73 and SR 1430. Construct right and left turn at access road on NC 73. Construct roundabout at SR 1620 and SR 1621 (Barr Road). Construct 200 feet southbound on-ramp right turn lane at I-85 and extend storage to northbound off ramp. Initial funds are requested for construction.	\$1,700,000.00
Mecklenburg Co. Div. 10 I-5860 STATEWIDE	WBS 53063.1.1 I-85 from SR 2472 W. Mallard Creek Church Road) to 0.8 mile north of SR 2467 (Mallard Creek Road). \$560,000.00 has previously been approved for preliminary engineering. Funds need to be decreased (\$560,000.00). Project will be accomplished under project I-5826. WBS will be closed.	-\$560,000.00

Town/ County Division PROJ. CATEGORY	Project Description	Estimated Cost
Mecklenburg Co. Div. 10 P-5602JA STATEWIDE	WBS 46393.1.27 Old Dowd Road grade separation. Initial funds are requested for preliminary engineering.	\$30,000.00
Mecklenburg Co. Div. 10 P-5602JB STATEWIDE	WBS 46393.1.28 Orr Road grade separation. Initial funds are requested for preliminary engineering.	\$75,000.00
Mecklenburg Co. Div. 10 R-2632AB REGIONAL	WBS 38824.1.2 NC 73 from NC 115 to SR 2693 (Davidson-Concord Road). \$343,768.00 has previously been approved for preliminary engineering. Additional funds are requested for design.	\$400,000.00
Union Co. Div. 10 P-5704 REGIONAL	WBS 46398.3.1 CSX SF Line, Milepost 311.8 to Milepost 316.9. 10,000 feet track siding extension at Stouts in Union County. Initial funds are requested for construction. This is a Cash Flow project with \$3,500,000.00 in SFY 19 and \$4,700,000.00 in SFY 20.	\$8,200,000.00
Union Co. Div. 10 U-5703 STATEWIDE	WBS 50129.2.1 US 74 (Roosevelt Boulevard) and SR 1514 (Rocky River Road) intersection. \$400,000.00 has previously been approved for full right of way and utilities. Additional funds are requested.	\$800,000.00

Town/ County Division PROJ. CATEGORY	Project Description	Estimated Cost
Union Co. Div. 10 U-5703B STATEWIDE	WBS 50129.1.3 US 74 (Roosevelt Boulevard), realign James Hamilton Road to intersect with SR 1514 (Rocky River Road) at Myers Road. Initial funds are requested for preliminary engineering.	\$10,000.00
Alleghany Co. Div. 11 R-4060 REGIONAL	WBS 34605.2.RU1 US 21 (Sparta Western Loop) from SR 1172 (Grandview Drive) to US 21. \$130,000.00 has previously been approved for utilities. Funds need to be decreased (\$85,605.84). WBS will be closed.	-\$85,605.84
Surry Co. Div. 11 I-6050 STATEWIDE	WBS 47998.1.1 I-74 & I-77 interchange/ramps. Initial funds are requested for preliminary engineering.	\$10,000.00
Yadkin Co. Div. 11 U-5809 DIVISION	WBS 44382.2.1 US 601 (State Street) from US 421 to SR 1146 (Lee Avenue). Initial funds are requested for full right of way and utilities.	\$1,700,000.00
Mount Holly/ Gaston Co. Div. 12 U-3633 REGIONAL	WBS 37649.2.RU2 NC 273 (South Main Street) from Tuckaseege Road (at Beatty Drive) to Highland Street. \$60,567.00 has previously been approved for utilities. Funds need to be decreased (\$59,417.31). WBS will be closed.	-\$59,417.31

Town/ County Division PROJ. CATEGORY	Project Description	Estimated Cost
Iredell Co. Div. 12 R-5100A DIVISION	WBS 41890.1.2 SR 1109 (Williamson Road) from I-77 to SR 1100 (Brawley School Road). Initial funds are requested for preliminary engineering.	\$500,000.00
Rutherford Co. Div. 13 U-5833 DIVISION	WBS 50225.1.1 SR 2241 (Oak Street) from SR 2159 (Pine Ridge Road) to US 74. \$624,978.00 has previously been approved for preliminary engineering. \$624,978.44 of Division Strategic Transportation Investments funds will be replaced with Build NC Bonds funds. Additional funds of \$49,022.00 of Build NC Bonds funds are requested.	\$49,022.00
Rutherford Co. Div. 13 U-5833 DIVISION	WBS 50225.3.1 SR 2241 (Oak Street) from SR 2159 (Pine Ridge Road) to US 74. \$4,459,810.00 has previously been approved for construction. \$4,000,000.00 of Division Strategic Transportation Investments funds will be replaced with Build NC Bonds funds.	\$0.00
Cherokee Co. Div. 14 R-5735 DIVISION	WBS 50193.1.1 US 19 / US 74 / US 64 / US 129 from the end of 4-lane divided section to SR 1556 (Martins Creek Road). \$1,678,393.00 has previously been approved for preliminary engineering. Additional funds are requested.	\$2,500,000.00
Cherokee/ Clay Cos. Div. 14 R-5847 DIVISION	WBS 47090.1.1 US 64 Business west of Hayesville to east of NC 141. Widen to four lanes divided. \$1,400,000.00 has previously been approved for preliminary engineering. Additional funds are requested.	\$450,000.00

Town/ County Division PROJ. CATEGORY	Project Description	Estimated Cost
Clay Co. Div. 14 R-5742 DIVISION	WBS 46325.1.D1 NC 175 from Georgia State Line to US 64, upgrade roadway. \$1,608,893.00 has previously been approved for preliminary engineering. Additional funds are requested.	\$340,000.00
Clay Co. Div. 14 R-5742 DIVISION	WBS 46325.2.1 NC 175 from Georgia State Line to US 64, upgrade roadway. \$2,200,000.00 has previously been approved for full right of way and utilities. Additional funds are requested.	\$550,000.00
Clay Co. Div. 14 R-5863 DIVISION	WBS 47516.1.1 US 64 Business from Main Street to US 64. \$700,000.00 has previously been approved for preliminary engineering. Additional funds are requested.	\$150,000.00
Graham Co. Div. 14 R-2822B REGIONAL	WBS 34508.1.2 NC 143 from west Buffalo Creek to NC 143 Business. \$605,000.00 has previously been approved for preliminary engineering. Additional funds are requested.	\$400,000.00
Graham/ Swain Cos. Div. 14 R-5839 DIVISION	WBS 47109.1.1 NC 28 (Fontana Road) from NC 143 to US 129. Upgrade roadway. \$250,000.00 has previously been approved for preliminary engineering. Additional funds are requested.	\$680,000.00

Town/ County Division PROJ. CATEGORY	Project Description	Estimated Cost
Haywood Co. Div. 14 U-5839 DIVISION	WBS 50230.1.1 US 276 (Russ Avenue) from US 23/74 to US 23 Business (Main Street). \$2,443,401.00 has previously been approved for preliminary engineering. Additional funds are requested.	\$300,000.00
Henderson Co. Div. 14 U-5840 DIVISION	WBS 50231.3.1 SR 1547 (Old Airport Road) from US 25 to Mills Gap Road. \$4,100,000.00 has previously been approved for construction. \$4,100,000.00 of Division Strategic Transportation Investments funds will be replaced with Build NC Bonds funds. Additional funds of \$2,900,000.00 of Build NC Bonds funds are requested per the latest estimate.	\$2,900,000.00
Henderson Co. Div. 14 U-5840 DIVISION	WBS 50231.1.D1 SR 1547 (Old Airport Road) from US 25 to Mills Gap Road. \$1,130,000.00 has previously been approved for preliminary engineering. \$1,101,000.00 of Division Strategic Transportation Investments funds will be replaced with Build NC Bond funds. Additional funds of \$52,367.95 are requested.	\$52,367.95
Henderson Co. Div. 14 U-5886 DIVISION	WBS 44710.1.1 SR 1170 (White Street) from SR 1171 (Willow Road) to US 176 (Spartanburg Highway). \$720,000.00 has previously been approved for preliminary engineering. Additional funds are requested.	\$750,000.00
Jackson Co. Div. 14 R-5841A DIVISION	WBS 47084.1.2 NC 107 from NC 281 to Tuckaseegee Lake. \$100,000.00 has previously been approved for preliminary engineering. Additional funds are requested.	\$480,000.00

Town/ County Division PROJ. CATEGORY	Project Description	Estimated Cost
Jackson Co. Div. 14 R-5841B DIVISION	WBS 47084.1.3 NC 107 from 1000 feet North of the Lake Tuckaseegee Dam to approximately 1mile North of SR 1157 (Pine Creek Road). \$500,000.00 has previously been approved for preliminary engineering. Additional funds are requested.	\$810,000.00
Macon Co. Div. 14 R-5734A DIVISION	WBS 50192.1.1 US 23/ US 441 from US 64 to SR 1652 (Wide Horizon Drive) / SR 1152 (Belden Circle). \$1,781,319.00 has previously been approved for preliminary engineering. Additional funds are requested.	\$110,000.00
Macon Co. Div. 14 R-5734B REGIONAL	WBS 50192.1.2 US 23 / US 441 from SR 1652 (Wide Horizon Drive) / SR 1152 (Belden Circle) to SR 1649 (Prentiss Bridge Road). \$545,000.00 has previously been approved for preliminary engineering. Additional funds are requested.	\$430,000.00
Polk Co. Div. 14 I-4729A REGIONAL	WBS 34243.2.2 I-26 / US 74 / NC 108 interchange. \$940,000.00 has previously been approved for full right of way and utilities. Additional funds are requested.	\$800,000.00
Polk Co. Div. 14 I-4729B REGIONAL	WBS 34243.1.5 Construct improvements on NC 108 at exit 67. \$780,000.00 has previously been approved for preliminary engineering. Additional funds are requested.	\$300,000.00

NCDOT December 2018 Board of Transportation Agenda Approval of Strategic Transportation Investments Funds

Town/ County Division PROJ. CATEGORY	Project Description	Estimated Cost
Polk Co. Div. 14 R-5840 DIVISION	WBS 47083.1.1 NC 9 from US 74 to NC 108. Add paved shoulders. \$625,000.00 has previously been approved for preliminary engineering. Additional funds are requested.	\$390,000.00
Swain/ Jackson Cos. Div. 14 R-4751 REGIONAL	WBS 40115.1.2 US 19 from SR 1152 (Hughes Branch Road) in Bryson City to SR 1195 (US 19A). \$1,170,000.00 has previously been approved for preliminary engineering. Additional funds are requested.	\$130,000.00
Transylvania Co. Div. 14 R-5763 DIVISION	WBS 44638.1.1 SR 1540 (Wilson Road) from SR 1504 (Old US 64) to US 276. \$1,420,000.00 has previously been approved for preliminary engineering. Additional funds are requested.	\$350,000.00
Transylvania Co. Div. 14 R-5799 REGIONAL	WBS 44984.1.1 Intersections of US 64, US 276 and NC 280. \$705,000.00 has previously been approved for preliminary engineering. Additional funds are requested.	\$820,000.00
Statewide R-9999 STATEWIDE	WBS 34634.4.6 Mitigation for Little Tenn 0204. Initial funds are requested to purchase private mitigation bank credits.	\$2,511,600.00

NCDOT December 2018 Board of Transportation Agenda Approval of Strategic Transportation Investments Funds

Town/ County Division PROJ. CATEGORY	Project Description	1	Estimated Cost
Statewide R-9999WM STATEWIDE/ REGIONAL/ DIVISION	WBS 34634.4.7 Mitigation for Pasquotank 0205. Initipurchase private mitigation bank cre (\$5,727,247.20) / 30% Regional (\$4,2 (\$4,295,435.40) Tier funding.	edits using 40% Statewide	\$14,318,118.00
Statewide R-9999WM STATEWIDE/ REGIONAL/ DIVISION	WBS 34634.4.8 Mitigation for Watauga 0103. Initia purchase private mitigation bank cre (\$2,588,659.20) / 30% Regional (\$1,941,494.40) Tier funding.	edits using 40% Statewide	\$6,471,648.00
Statewide R-9999WM STATEWIDE/ REGIONAL/ DIVISION	WBS 34634.4.9 Mitigation for Cape Fear 0005. Initial purchase private mitigation bank cres (\$4,067,199.20) / 30% Regional (\$3,050,399.40) Tier funding.	edits using 40% Statewide	\$10,167,998.00
STATEWIDE STATEWIDE STATEWIDE STATEWIDE	FRATEGIC TRANSPORTATION	23 PROJECTS	\$66,564,592.08
REGIONAL STR	RATEGIC TRANSPORTATION	35 PROJECTS	\$24,834,976.85
DIVISION STRA	ATEGIC TRANSPORTATION	36 PROJECTS	\$30,189,053.85
	ATEWIDE STRATEGIC FION INVESTMENTS	1 PROJECT	\$200,000.00
	EGIONAL/DIVISION STRATEGIC FION INVESTMENTS	3 PROJECTS	\$30,957,764.00
STRATEGIC TE	RANSPORTATION INVESTMENTS	98 PROJECTS	\$152,746,386.78

Division 1

Enhancement

Town/ County/PROJ CATEGORY	Project Description	Estimated Cost
Northampton Co. ER-5600AA STATEWIDE	46305.3.58, STP-0095(055) I-95 Northampton Welcome Center. Funds are needed for landscape renovations.	\$470,000.00 Cost \$376,000.00 Fed. \$94,000.00 State
	Urban	
Pasquotank Co. U-5942 REGIONAL	45861.2.1, STBG-0111(025) Elizabeth City Signal System Upgrades. Funds are needed for utilities.	\$80,000.00 Cost \$64,000.00 Fed. \$16,000.00 State
	Bridge	
Martin Co. B-5503 DIVISION	55003.3.3, BRSTP-0125(006) Replace Bridge #53 over Collie Creek on SR 1142 (Prison Camp Road). Funds are needed for construction to replace bridge.	\$2,050,000.00 Cost \$1,640,000.00 Fed. \$410,000.00 State
	Rural	
Martin Co. R-4705 DIVISION	38932.2.2, STP-1142(011) SR 1142 (Prison Camp Road) from NC 903 to SR 1182 (East College Road). Funds are needed for full right of way and utilities.	\$5,500,000.00 Cost \$4,400,000.00 Fed. \$1,100,000.00 State

Division 2

Bridge

Town/ County/PROJ CATEGORY	Project Description	Estimated Cost
Pitt Co. B-4605 DIVISION	38430.2.1, BRZ-1777(007) Replace Bridge #5 over Chicod Creek on SR 1777. Funds are needed for full right of way and utilities.	\$10,000.00 Cost \$8,000.00 Fed. \$2,000.00 State

Division 3

Urban

Town/ County/PROJ CATEGORY	Project Description	Estimated Cost
New Hanover Co. U-3338C REGIONAL	34932.1.4, STP-1175(011) SR 1175 (Kerr Avenue) at the US 74 (Martin Luther King, Jr. Parkway) interchange in Wilmington. \$1,000,000.00 has previously been approved for preliminary engineering. Additional funds are needed as requested.	\$750,000.00 Cost \$600,000.00 Fed. \$150,000.00 State
New Hanover Co. U-5702A STATEWIDE	50113.1.2, NHP-0132(011) NC 132 (College Road) from SR 1272 (New Centre Drive) to US 117 (Shipyard Boulevard) in Wilmington. \$1,000,000.00 has previously been approved for preliminary engineering. Additional funds are needed as requested.	\$200,000.00 Cost \$160,000.00 Fed. \$40,000.00 State
New Hanover Co. U-5704 STATEWIDE	50114.1.FS1, NHPP-0076(012) NC 132 (College Road) at US 76 (Oleander Drive) in Wilmington. \$800,000.00 has previously been approved for preliminary engineering. Additional funds are needed as requested.	\$300,000.00 Cost \$240,000.00 Fed. \$60,000.00 State
New Hanover Co. U-5710 STATEWIDE	50115.1.FS1, NHPP-0074(159) US 74 (Eastwood Road) at SR 1409 (Military Cuttoff Road). \$1,700,000.00 has previously been approved for preliminary engineering. Additional funds are needed as requested.	\$1,000,000.00 Cost \$800,000.00 Fed. \$200,000.00 State
	Bridge	
Brunswick Co. B-5629 DIVISION	45584.1.1, BRZ-1515(011) Replace Bridge #40 over Mills Creek on SR 1515. \$100,000.00 has previously been approved for preliminary engineering. Additional funds are needed as requested.	\$100,000.00 Cost \$80,000.00 Fed. \$20,000.00 State
Duplin Co. B-5632 DIVISION	45587.1.2, BRZ-1828(001) Replace Bridge #187 over Back Swamp on SR 1828. Funds are needed for preliminary engineering.	\$100,000.00 Cost \$80,000.00 Fed. \$20,000.00 State

Division 3 (Continued)

Bridge

Town/

Project

Fstimated

County/PROJ	Description	Cost
Duplin Co. B-5647 DIVISION	45602.1.2, BRZ-1135(011) Replace Bridge #52 over Rock Fish Creek on SR 1135. Funds are needed for preliminary engineering.	\$100,000.00 Cost \$80,000.00 Fed. \$20,000.00 State
Sampson Co. B-5310 DIVISION	46024.1.2, BRZ-1817(001) Replace Bridge #188 over Ward Swamp on SR 1817. Funds are needed for preliminary engineering.	\$100,000.00 Cost \$80,000.00 Fed. \$20,000.00 State
	Safety	
Onslow Co. W-5602 REGIONAL	50139.3.1, HSIP-0172(013) NC 172 from the Camp Lejeune gate to NC 210. Funds are needed for construction based on the estimate from the 12-Month Tentative Letting List published October 12, 2018.	\$10,631,958.00 Cost \$8,785,566.00 Fed. \$1,846,392.00 State
	Rural	
Brunswick Co. R-5021 DIVISION	41582.1.1, STP-0211(021) NC 211 from SR 1500 (Midway Road) to NC 87. \$8,000,000.00 has previously been approved for preliminary engineering. Additional funds are needed as requested.	\$2,500,000.00 Cost \$2,000,000.00 Fed. \$500,000.00 State

Division 4

Bridge

Town/ County/PROJ CATEGORY	Project Description	Estimated Cost
Wilson Co. B-5998 DIVISION	48193.2.1, BRZ-1339(006) Replace Bridge #92 over Town Swamp on SR 1339. Funds are needed for full right of way and utilities.	\$53,000.00 Cost \$42,400.00 Fed. \$10,600.00 State
	Safety	
Halifax Co. W-5704M REGIONAL	44850.3.13, HSIP-0043(030) NC 43 / NC 561 at SR 1329 (Evans Road) and SR 1333 (Lynch Road). Funds are needed for construction to install all-way stop.	\$15,000.00 Cost \$13,500.00 Fed. \$1,500.00 State

Division 5

Interstate

Town/ County/PROJ CATEGORY	Project Description	Estimated Cost
Wake Co. I-5870 STATEWIDE	46307.1.1, NHP-0440(023) I-440 / US 1 Improvement project from west of Ridge Road to east of US 70 (Glenwood Avenue) in Raleigh. \$2,000,000.00 has previously been approved for preliminary engineering. Additional funds are needed as requested.	\$1,000,000.00 Cost \$800,000.00 Fed. \$200,000.00 State
Wake Co. I-5873 REGIONAL	53074.3.1, NHP-0040(084) I-40 at the NC 54 interchange in Raleigh. Funds are needed for construction to improve interchange.	\$4,100,000.00 Cost \$3,280,000.00 Fed. \$820,000.00 State
	Congestion Mitigation	
Wake Co. C-5604ID EXEMPT	43714.1.16, CMAQ-0503(035) Higgins Greenway Phase 3, approximately 0.8 miles of greenway toward downtown Cary. Funds are needed for preliminary engineering.	\$15,000.00 Cost \$10,500.00 Fed. \$4,500.00 Local
Wake Co. C-5604OB EXEMPT	43714.3.4, CMAQ-0520(056) Raleigh Bike Share System. \$1,381,682.00 has previously been approved for construction. Additional funds are needed for the installation of bike racks and equipment.	\$97,388.00 Cost \$77,910.00 Fed. \$19,478.00 Local

Division 5 (Continued)

Urban

Town/ County/PROJ CATEGORY	Project Description	Estimated Cost
Wake Co. U-5927A DIVISION	44796.3.2, STPDA-2768(003) North Judd Parkway - SR 2768 / SR 5056 (North Judd Parkway North East) from SR 3736 (Old Honeycutt Road) to SR 5056 and SR 1402 (East Broad Street). \$1,686,300.00 has previously been approved for construction. Additional funds are needed per the supplemental local agreement to widen roadway to multi-lanes.	\$2,276,000.00 Cost \$1,138,000.00 Fed. \$138,000.00 State \$1,000,000.00 Local
Wake Co. U-6094 DIVISION	47899.1.1, STPDA-0520(121) SR 1152 (Holly Springs Road) from east of NC 55 to Flint Point Lane in Holly Springs. Funds are needed for preliminary engineering.	\$25,000.00 Cost \$20,000.00 Fed. \$5,000.00 Local
	Safety	
Divisionwide W-5705Z STATEWIDE	44851.1.26, HSIP-00SS(023) Upgrade guardrail end units along various Interstate and National Highway System routes in Highway Division 5. Funds are needed for preliminary engineering.	\$5,000.00 Cost \$4,500.00 Fed. \$500.00 State
Wake Co. W-5705Y DIVISION	44851.1.25, HSIP-1313(007) SR 1313 (Walnut Street) at SR 1349 (Dillard Drive) in Cary. Funds are needed for preliminary engineering.	\$25,000.00 Cost \$22,500.00 Fed. \$2,500.00 State
Municipal Bridge		
Wake Co. B-5556 DIVISION	50148.3.1, BRSTP-0520(053) Replace Bridge #490 over Walnut Creek on Lake Dam Road in Raleigh. \$1,307,240.00 has previously been approved for construction. Additional funds are needed as requested to replace bridge.	\$360,000.00 Cost \$288,000.00 Fed. \$72,000.00 Local

Division 5 (Continued)

Rural

Town/ County/PROJ CATEGORY	Project Description	Estimated Cost
Wake Co. R-2721 STATEWIDE	37673.1.TA2, STP-0540(019) Future NC 540 - Southern Wake Freeway / Triangle Expressway Southeast Extension (Raleigh Outer Loop) from NC 55 South to US 401 South. \$3,566,964.00 has previously been approved for preliminary engineering. Additional funds are needed to cover expenditures that have or will exceed the previously authorized budget.	\$7,200,560.00 Cost \$5,760,448.00 Fed. \$1,440,112.00 State
Wake Co. R-2828 STATEWIDE	35516.1.TA1, STP-0540(027) Future NC 540 - Southern Wake Freeway / Triangle Expressway Southeast Extension (Raleigh Outer Loop) from US 401 to I-40. \$2,643,283.00 has previously been approved for preliminary engineering. Additional funds are needed as requested.	\$2,000,000.00 Cost \$1,600,000.00 Fed. \$400,000.00 State
Wake Co. R-2828 STATEWIDE	35516.1.TA2, STP-0540(020) Future NC 540 - Southern Wake Freeway / Triangle Expressway Southeast Extension (Raleigh Outer Loop) from US 401 to I-40. \$7,735,734.00 has previously been approved for preliminary engineering. Additional funds are needed to cover expenditures that have or will exceed the previously authorized budget.	\$2,983,568.00 Cost \$2,386,854.00 Fed. \$596,714.00 State
Wake Co. R-2829 STATEWIDE	35517.1.TA1, STP-0540(021) Future NC 540 - Eastern Wake Freeway / Triangle Expressway Southeast Extension (Raleigh Outer Loop) from I-40 to the US 64 / US 264 Bypass south of Garner. \$7,346,062.00 has previously been approved for preliminary engineering. Additional funds are needed as requested.	\$2,000,000.00 Cost \$1,600,000.00 Fed. \$400,000.00 State

Division 5 (Continued)

Bicycle and Pedestrian

Town/ County/PROJ CATEGORY	Project Description	Estimated Cost
Wake Co. EB-5894 DIVISION	47291.1.1, TAP-0505(094) Black Creek Greenway Phases I, II and V from West Dynasty Drive to Old Reedy Creek Road in Cary. \$4,000.00 has previously been approved for preliminary engineering. Additional funds are needed as requested.	\$5,000.00 Cost \$4,000.00 Fed. \$1,000.00 Local
Wake Co. U-5530OA DIVISION	44111.3.15, STPDA-0505(085) Sidewalk Overpass Project along SR 1348 (Trailwood Drive) to fill sidewalk gaps between Thistledown Drive / SR 1572 (Main Campus Drive) and Canine Tech Way / SR 1355 (Lineberry Drive) and across I-40. \$595,200.00 has previously been approved for construction. Additional funds are needed as requested to install sidewalks.	\$528,000.00 Cost \$264,000.00 Fed. \$264,000.00 Local

Division 6

Safety

Town/ County/PROJ CATEGORY	Project Description	Estimated Cost
Cumberland Co. W-5601FN DIVISION	50138.3.171, HSIP-1108(019) SR 1108 (Lakewood Drive) at SR 3670 (Middleton Court) and SR 3671 (Lullwater Drive). Funds are needed for construction to widen turn lanes.	\$552,500.00 Cost \$497,250.00 Fed. \$55,250.00 State
	Rail Program	
Robeson Co. Z-5700FD DIVISION	44803.1.26, RR-1006(050) Railway-Highway Grade Crossing Safety Project at SR 1006 (Morgan J Road / Great Marsh Church Road) and CSX Crossing 629 584M in Rennert. \$20,000.00 has previously been approved for preliminary engineering. Additional funds are needed as requested.	\$10,000.00 Cost \$9,000.00 Fed. \$1,000.00 State

Division 7

Congestion Mitigation

Town/ County/PROJ CATEGORY	Project Description	Estimated Cost
Orange Co. C-5181 EXEMPT	46289.1.1, CMS-0702(021) Jones Creek Greenway Project to fill gaps between the Carrboro Upper Bolin Trail and Twin Creeks Greenway, and to implement a program to support on-vehicle trips to Morris Grove Elementary School. \$80,000.00 has previously been approved for preliminary engineering. Additional funds are needed as requested.	\$84,000.00 Cost \$67,200.00 Fed. \$16,800.00 Local
	Bridge	
Caswell Co. B-5725 DIVISION	45681.1.2, BRZ-1710(008) Replace Bridge #7 over Hyco Creek on SR 1710. Funds are needed for preliminary engineering.	\$100,000.00 Cost \$80,000.00 Fed. \$20,000.00 State
Guilford Co. B-5723 DIVISION	45679.1.2, BRZ-1158(013) Replace Bridge #54 over Richland Creek on SR 1158. Funds are needed for preliminary engineering.	\$100,000.00 Cost \$80,000.00 Fed. \$20,000.00 State
	Rail Program	
Guilford Co. Z-5700GC DIVISION	44803.1.41, RR-0710(038) Railway-Highway Grade Crossing Safety Project at Ogden Street and Norfolk Southern Crossing 713 784A in High Point. Funds are needed for preliminary engineering.	\$40,000.00 Cost \$36,000.00 Fed. \$4,000.00 State

Division 7 (Continued)

Bicycle and Pedestrian

Town/ County/PROJ CATEGORY	Project Description	Estimated Cost
Alamance Co. EB-5884 DIVISION	47280.1.1, TAP-0087(042) NC 87 (South Main Street) from SR 2183 (Ivey Road) to SR 2100 (East Gilbreath Street). Funds are needed for preliminary engineering.	\$55,200.00 Cost \$44,160.00 Fed. \$11,040.00 Local
Orange Co. EB-5721 DIVISION	50417.1.1, TAP-0708(107) Orange County Bicycle Route 1 - from Cleland Drive to Willow Drive in Chapel Hill. \$71,200.00 has previously been approved for preliminary engineering. Additional funds are needed as requested.	\$31,000.00 Cost \$24,800.00 Fed. \$6,200.00 Local

Division 9

Congestion Mitigation

Town/ County/PROJ CATEGORY	Project Description	Estimated Cost
Rowan Co. C-4908G EXEMPT	44008.3.10, CMS-0914(022) Salisbury Mall Area Sidewalks - along US 70 (Statesville Boulevard) and US 601 (Jake Alexander Boulevard). Funds are needed for construction to install sidewalks.	\$388,000.00 Cost \$310,400.00 Fed. \$77,600.00 Local
	Safety	
Forsyth Co. W-5709H DIVISION	44855.1.8, HSIP-4000(001) SR 4000 (University Parkway) at Cherry Street in Winston-Salem. Funds are needed for preliminary engineering.	\$100,000.00 Cost \$90,000.00 Fed. \$10,000.00 State
Rowan Co. W-5709E REGIONAL	44855.1.5, HSIP-0153(007) NC 153 (Rice Street) at SR 1197 (Cannon Farm Road) in China Grove. \$100,000.00 has previously been approved for preliminary engineering. Additional funds are needed as requested.	\$150,000.00 Cost \$135,000.00 Fed. \$15,000.00 State

Division 10

Interstate

Estimated

Town/

Project

County/PROJ	Description	Cost
Mecklenburg Co. I-5715 STATEWIDE	50128.1.FS1, NHPP-077-1(220)29 I-77 at the NC 73 interchange. \$500,000.00 has previously been approved for preliminary engineering. Additional funds are needed as requested.	\$4,000,000.00 Cost \$3,200,000.00 Fed. \$800,000.00 State
Mecklenburg Co. I-5746 STATEWIDE	52024.1.1, NHPP-0277(018) I-277 / US 74 from I-77 to Brevard Street. \$200,000.00 has previously been approved for preliminary engineering. Additional funds are needed as requested.	\$1,900,000.00 Cost \$1,520,000.00 Fed. \$380,000.00 State
Mecklenburg Co. I-5827 STATEWIDE	50470.3.1, NHPIM-0485(050) I-485 from Idlewild Road to US 74. \$3,300,000.00 has previously been approved for construction. Additional funds are needed as requested for pavement rehabilitation.	\$450,000.00 Cost \$360,000.00 Fed. \$90,000.00 State
	Congestion Mitigation	
Mecklenburg Co. C-5613H EXEMPT	43735.2.12, CMAQ-1001(082) Lakeview Road Improvements - SR 2112 (Lakeview Road) at SR 2110 (Reames Road) and along Lakeview Road from Beatties Ford Road to Reames Road in Charlotte. Funds are needed for full right of way and utilities.	\$2,777,778.00 Cost \$1,000,000.00 Fed. \$1,777,778.00 Local

Division 10 (Continued)

Bridge

Town/ County/PROJ CATEGORY	Project Description	Estimated Cost
Union Co. B-5376 DIVISION	46091.1.FD1, BRZ-1681(003) Replace Bridge #21 over Stewarts Creek on SR 1681. \$100,000.00 has previously been approved for preliminary engineering. Additional funds are needed as requested.	\$100,000.00 Cost \$80,000.00 Fed. \$20,000.00 State
Union Co. B-5377 DIVISION	46092.3.3, BRZ-2170(006) Replace Bridge #157 over Pole Cat Creek on SR 2170. Funds are needed for construction to replace bridge.	\$675,000.00 Cost \$540,000.00 Fed. \$135,000.00 State
	Safety	
Stanly Co. W-5710T DIVISION	44856.3.20, HSIP-1494(003) SR 1494 (West Main Street) from US 52 to Railroad Street in Albemarle. Funds are needed for construction to install pedestrian crossings.	\$30,000.00 Cost \$27,000.00 Fed. \$3,000.00 State
Union Co. W-5710K REGIONAL	44856.2.11, HSIP-0200(007) NC 200 (Lancaster Highway) and SR 1128 (McWhorter Road / Tom Starnes Road). Funds are needed for full right of way and utilities.	\$75,000.00 Cost \$67,500.00 Fed. \$7,500.00 State
Union Co. W-5710L REGIONAL	44856.2.12, HSIP-0016(062) NC 16 (Providence Road) and Gray Byrum Road near Waxhaw. Funds are needed for full right of way and utilities.	\$100,000.00 Cost \$90,000.00 Fed. \$10,000.00 State

Division 11

Urban

Town/ County/PROJ CATEGORY	Project Description	Estimated Cost
Caldwell Co. U-4700CA REGIONAL	35993.2.5, NHP-0321(037) US 321 at SR 1160 (Mount Herman Road). Funds are needed for full right of way and utilities.	\$420,000.00 Cost \$336,000.00 Fed. \$84,000.00 State
Caldwell Co.	35993.2.9, NHP-0321(046)	\$500,000.00 Cost
U-4700CB	US 321 at SR 1809 / 1952 (Pine Mountain Road). Funds are	\$400,000.00 Fed.
STATEWIDE	needed for full right of way and utilities.	\$100,000.00 State
Caldwell Co.	35993.2.10, NHP-0321(045)	\$550,000.00 Cost
U-4700CC	US 321 at SR 1108 (Mission Road). Funds are needed for	\$440,000.00 Fed.
STATEWIDE	full right of way and utilities.	\$110,000.00 State

Division 12

Congestion Mitigation

Town/ County/PROJ CATEGORY	Project Description	Estimated Cost
Gaston Co. C-5606A EXEMPT	43728.1.2, CMAQ-2093(001) Belmont Mount Holly Sidewalk Project - SR 2093 (Belmont Mount Holly Road) between the existing sidewalks at the Circle K Gas Station and Margaret Avenue. \$22,307.00 has previously been approved for preliminary engineering. Additional funds are needed as requested.	\$31,142.00 Cost \$24,602.00 Fed. \$6,540.00 Local
	Enhancement	
Gaston Co. ER-5600LB DIVISION	46305.3.55, STBG-0085(049) I-85 at the US 274 interchange. Funds are needed for construction for landscaping.	\$89,600.00 Cost \$71,680.00 Fed. \$17,920.00 State
	Bridge	
Lincoln Co. B-6042 REGIONAL	48327.1.1, NHPB-0150(047) Replace Bridge #26 over the Seaboard Air Line Railway on NC 150. Funds are needed for preliminary engineering.	\$100,000.00 Cost \$80,000.00 Fed. \$20,000.00 State
	Safety	
Catawba Co. W-5712W STATEWIDE	44858.3.23, HSIP-0040(081) US 321 from the Lincoln-Gaston County Line to I-40 and including the I-40 interchange in Catawba County. Funds are needed for construction to upgrade guardrail end units.	\$250,000.00 Cost \$225,000.00 Fed. \$25,000.00 State
Cleveland Co. W-5712P STATEWIDE	44858.3.16, HSIP-0085(048) I-85 from the South Carolina Line to Exit 17 and also US 74 from I-85 to Harmon Road. Funds are needed for construction to upgrade guardrail end units.	\$250,000.00 Cost \$225,000.00 Fed. \$25,000.00 State

Division 13

Interstate

Town/ County/PROJ CATEGORY	Project Description	Estimated Cost
Buncombe Co. I-4700 STATEWIDE	36030.1.2, IMNHF-026-1(086)9 I-26 from NC 280 (Exit 40) to I-40 in Asheville. \$1,060,000.00 has previously been approved for preliminary engineering. Additional funds are needed as requested for planning and environmental studies.	\$4,200,000.00 Cost \$3,360,000.00 Fed. \$840,000.00 State
Buncombe Co. I-4700A STATEWIDE	36030.1.FS4, NHPP-026-1(198)3 I-26 from NC 280 (Exit 40) to NC 146 / Long Shoals Road (Exit 37). \$750,000.00 has previously been approved for preliminary engineering. Additional funds are needed as requested.	\$1,200,000.00 Cost \$960,000.00 Fed. \$240,000.00 State
Buncombe Co. I-4700B STATEWIDE	36030.1.FS3, NHPP-026-1(199)6 I-26 from NC 146 / Long Shoals Road (Exit 37) to I-40. \$750,000.00 has previously been approved for preliminary engineering. Additional funds are needed as requested.	\$3,500,000.00 Cost \$2,800,000.00 Fed. \$700,000.00 State
Burke Co. I-5008 REGIONAL	41497.2.1, IMF-0401(184)111 I-40 at SR 1734 / SR 1826 (Exit 111). Funds are needed for full right of way and utilities.	\$4,595,000.00 Cost \$3,676,000.00 Fed. \$919,000.00 State
Burke Co. I-5874 REGIONAL	53075.2.1, NHP-0040(045) I-40 at SR 1142 / Jamestown Road (Exit 100). Funds are needed for full right of way and utilities.	\$1,740,000.00 Cost \$1,392,000.00 Fed. \$348,000.00 State
	National Highway	
Burke Co. I-5875 REGIONAL	53076.2.1, NHP-0040(046) I-40 at SR 1712 (Drexel Road). Funds are needed for full right of way and utilities.	\$3,620,000.00 Cost \$2,896,000.00 Fed. \$724,000.00 State

Division 13 (Continued)

Safety

Project

Town/

County/PROJ CATEGORY	Description	Cost
Rutherford Co. W-5713R REGIONAL	44861.3.18, HSIP-0221(049) US 221 Alternate from the South Carolina Line to SR 2018 (Old Main Street) near Cliffside. Funds are needed for construction to install guardrails.	\$785,000.00 Cost \$706,500.00 Fed. \$78,500.00 State
	Bicycle and Pedestrian	
Burke Co. EB-5827 DIVISION	45972.1.1, STBGDA-000S(916) Fonta Flora Trail Extension - from Laurel Ridge Court and North Powerhouse Road to the proposed Trailhead at Harris Whisnant Road and Cobb Road in Burke County. Funds are needed for preliminary engineering.	\$300,000.00 Cost \$240,000.00 Fed. \$60,000.00 Local

Estimated

Division 14

Interstate

Town/ County/PROJ CATEGORY	Project Description	Estimated Cost
Henderson Co. I-4400 STATEWIDE	34232.1.1, NHF-26-1(62)23 I-26 from NC 225 (US 25 Connector) to NC 280. \$8,583,193.54 has previously been approved for preliminary engineering. Additional funds are needed as requested for planning and environmental studies.	\$4,000,000.00 Cost \$3,200,000.00 Fed. \$800,000.00 State
Henderson Co. I-4400BA STATEWIDE	34232.1.5, NHP-0026(016) I-26 at the US 64 (Exit 49) interchange. \$1,000,000.00 has previously been approved for preliminary engineering. Additional funds are needed as requested.	\$1,800,000.00 Cost \$1,440,000.00 Fed. \$360,000.00 State
Henderson Co. I-4400C REGIONAL	34232.1.FS4, NHPP-026-1(200)13 I-26 from US 25 Business (Exit 44) to NC 280 (Exit 40). \$750,000.00 has previously been approved for preliminary engineering. Additional funds are needed as requested.	\$2,200,000.00 Cost \$1,760,000.00 Fed. \$440,000.00 State
	Enhancement	
Cherokee Co. ER-5600NB REGIONAL	46305.3.57, STBG-0074(219) US 74 Site Development in Murphy. Funds are needed for construction for landscaping.	\$320,000.00 Cost \$256,000.00 Fed. \$64,000.00 State
	Urban	
Haywood Co. U-6055 EXEMPT	47166.3.1, STBGDA-0110(013) NC 110 (Pisgah Drive) at Locust Street. Funds are needed for construction to improve intersection.	\$800,000.00 Cost \$640,000.00 Fed. \$160,000.00 State
Haywood Co. U-6055 EXEMPT	47166.2.1, STBGDA-0110(013) NC 110 (Pisgah Drive) at Locust Street. \$221,000.00 has previously been approved for right of way and utilities. Additional funds are needed as requested.	\$550,000.00 Cost \$440,000.00 Fed. \$110,000.00 State

Division 14 (Continued)

Rural

Town/ County/PROJ CATEGORY	Project Description	Estimated Cost
Cherokee Co. R-5803 REGIONAL	44999.1.1, NHP-0074(196) US 74 at the end of the divided highway in Cherokee County to the beginning of the divided highway in Almond. \$545,000.00 has previously been approved for preliminary engineering. Additional funds are needed as requested.	\$900,000.00 Cost \$720,000.00 Fed. \$180,000.00 State
Divisionwide R-5794C DIVISION	44910.3.5, TAP-1420(009) ADA ramps (Americans with Disabilities Act) for areas with a population < 5,000. \$735,000.00 has previously been approved for construction. Additional funds are needed as requested to construct concrete curb ramps and retrofitting existing ramps.	\$170,000.00 Cost \$136,000.00 Fed. \$34,000.00 State
Henderson Co. R-2588B DIVISION	34473.1.3, STP-0191(014) NC 191 from SR 1381 (Mountain Road) to NC 280 just south of Mills River. \$1,560,000.00 has previously been approved for preliminary engineering. Additional funds are needed as requested.	\$2,000,000.00 Cost \$1,600,000.00 Fed. \$400,000.00 State
Jackson Co. R-5600 REGIONAL	45818.1.FR1, STP-0107(013) NC 107 from NC 116 to US 23 Business and US 23 Business from SR 1432 (Skyland Drive) to Municipal Drive in Sylva. \$2,550,000.00 has previously been approved for preliminary engineering. Additional funds are needed as requested.	\$150,000.00 Cost \$120,000.00 Fed. \$30,000.00 State
Swain Co. A-0009 EXEMPT	32572.1.FS10, APD-0074(178) Future US 74 Corridor "K" from US 19 / US 74 / US 129 in Andrews to NC 28 east of Almond. \$500,000.00 has previously been approved for preliminary engineering. Additional funds are needed as requested.	\$450,000.00 Cost \$450,000.00 Fed.
	Bicycle and Pedestrian	
Haywood Co. EB-5926 DIVISION	47631.1.1, STBGDA-0019(060) US 19 (Soco Road) from US 276 to Fie Top Road in Maggie Valley. Funds are needed for preliminary engineering.	\$175,000.00 Cost \$140,000.00 Fed. \$35,000.00 Local

Statewide

Rail Program

Town/ County/PROJ CATEGORY	Project Description	Estimated Cost
Statewide Z-5800 DIVISION REGIONAL STATEWIDE	44806.1.1, RR-00SS(024) Railway-Highway Grade Crossing Safety Projects at various locations across North Carolina. Funds are needed for preliminary engineering.	\$500,000.00 Cost \$450,000.00 Fed. \$50,000.00 State

ITEM M SUMMARY - 81 PROJECT(S) - (TOTAL FEDERAL AND STATE) \$92,087,758.00

HIGHWAY PROGRAM STIP ADDITIONS

DI.	VI	S	വ	N	9

* EB-5952 FORSYTH PROJ.CATEGORY DIVISION	FAIRLAWN DRIVE, NC 67 (REYNOLDA ROAD) TO SR 1528 (SILAS CREEK PKWY) IN WINSTON-SALEM. CONSTRUCT SIDEWALK. PROJECT ADDED AT REQUEST OF MPO.	ENGINEERING RIGHT-OF-WAY CONSTRUCTION	FY 2019 - FY 2019 - FY 2019 - FY 2019 - FY 2020 - FY 2020 -	\$79,000 \$20,000 \$198,000 \$50,000 \$593,000 \$148,000 \$1,088,000	(STBG) (L) (STBG) (L) (STBGDA) (L)
* EB-5953 FORSYTH PROJ.CATEGORY DIVISION	SR 4000 (UNIVERSITY PARKWAY), SR-1686 (SHATTALON DRIVE) TO ROBIN WOOD LANE IN WINSTON-SALEM. CONSTRUCT SIDEWALK. PROJECT ADDED AT REQUEST OF MPO.	ENGINEERING CONSTRUCTION	FY 2019 - FY 2019 - FY 2019 - FY 2019 -	\$76,000 \$19,000 \$508,000 \$127,000 \$730,000	(STBG) (L) (STBG) (L)
* EB-5954 FORSYTH PROJ.CATEGORY DIVISION	GRIFFITH ROAD, KIMWELL DRIVE TO BURKE MILL ROAD IN WINSTON-SALEM. CONSTRUCT SIDEWALK. PROJECT ADDED AT REQUEST OF MPO.	ENGINEERING RIGHT-OF-WAY CONSTRUCTION	FY 2019 - FY 2019 - FY 2019 - FY 2019 - FY 2019 - FY 2019 -	\$181,000 \$45,000 \$34,000 \$8,000 \$1,296,000 \$324,000 \$1,888,000	(STBG) (L) (STBG) (L) (STBG) (L)
* EB-5955 FORSYTH PROJ.CATEGORY DIVISION	SR 1348 (ROBINHOOD ROAD), SPEAKS FARM ROAD TO MUDDY CREEK GREENWAY IN WINSTON-SALEM. CONSTRUCT SIDEWALK. PROJECT ADDED AT REQUEST OF MPO.	ENGINEERING RIGHT-OF-WAY CONSTRUCTION	FY 2019 - FY 2019 - FY 2019 - FY 2019 - FY 2019 - FY 2019 -	\$56,000 \$14,000 \$53,000 \$13,000 \$376,000 \$94,000 \$606,000	(STBG) (L) (STBG) (L) (STBG) (L)
* EB-5956 FORSYTH PROJ.CATEGORY DIVISION	SR 1992 (SULLIVANTOWN ROAD), US 311 AT HARLEY DRIVE TO WALKERTOWN HIGH/MIDDLE SCHOOL IN WALKERTOWN. INSTALL BICYCLE AND PEDESTRIAN FACILITIES AND CONSTRUCT SIDEWALK. **PROJECT ADDED AT REQUEST OF MPO.**	ENGINEERING RIGHT-OF-WAY CONSTRUCTION	FY 2019 - FY 2019 - FY 2019 - FY 2019 - FY 2019 - FY 2019 -	\$56,000 \$14,000 \$8,000 \$2,000 \$440,000 \$110,000 \$630,000	

^{*} INDICATES FEDERAL AMENDMENT

HIGHWAY PROGRAM STIP ADDITIONS

	W	121	O	N	a
u	v	0	v	IV	J

* EB-5957 FORSYTH PROJ.CATEGORY DIVISION	SR 2648 (OLD WINSTON ROAD), EXISTING SIDEWALK ACROSS FROM SEVENTH DAY ADVENTIST CHURCH PARKING LOT TO HOPKINS ROAD IN KERNERSVILLE. CONSTRUCT SIDEWALK ON SOUTH SIDE. PROJECT ADDED AT REQUEST OF MPO.	ENGINEERING RIGHT-OF-WAY CONSTRUCTION	FY 2019 - FY 2019 - FY 2020 - FY 2020 - FY 2021 - FY 2021 -	\$29,000 \$7,000 \$29,000 \$7,000 \$186,000 \$46,000 \$304,000	(STBG) (L) (STBG) (L) (STBGDA) (L)
* EB-5958 FORSYTH PROJ.CATEGORY DIVISION	BERMUDA RUN, TWINS WAY (NEAR INTERSECTION WITH US-158) WEST TO PEDESTRIAN TUNNEL UNDER I-40 IN BERMUDA RUN. CONSTRUCT PORTION OF BLUE HERON TRAIL. PROJECT ADDED AT REQUEST OF MPO.	ENGINEERING CONSTRUCTION	FY 2019 - FY 2019 - FY 2019 - FY 2019 - FY 2019 - FY 2019 -	\$189,000 \$47,000 \$1,263,000 \$217,000 \$2,000 \$371,000 \$2,089,000	(STBG) (L) (STBG) (STBGDA) (TAPDA) (L)
* EB-5959 FORSYTH PROJ.CATEGORY DIVISION	SR 3000 (IDOLS ROAD), SR 1103 (MIDDLEBROOK DRIVE) TO TANGLEWOOD PARK ROAD IN CLEMMONS. CONSTRUCT SIDEWALK. PROJECT ADDED AT REQUEST OF MPO.	ENGINEERING CONSTRUCTION	FY 2019 - FY 2019 - FY 2020 - FY 2020 - FY 2020 -	\$88,000 \$22,000 \$202,000 \$516,000 \$179,000 \$1,007,000	(STBGDA) (L) (STBG) (STBGDA) (L)
* U-6154 FORSYTH PROJ.CATEGORY DIVISION	SR 1308 (LEWISVILLE-VIENNA ROAD), AT SR 1348 (ROBINHOOD ROAD) IN LEWISVILLE. CONVERT EXISTING SIGNALIZED INTERSECTION TO A SINGLE LANE ROUNDABOUT. PROJECT ADDED AT REQUEST OF MPO.	ENGINEERING RIGHT-OF-WAY CONSTRUCTION	FY 2019 - FY 2019 - FY 2020 - FY 2020 - FY 2021 - FY 2021 -	\$96,000 \$24,000 \$200,000 \$50,000 \$720,000 \$180,000 \$1,270,000	(STBG) (L) (STBG) (L) (STBGDA) (L)
* U-6155 FORSYTH PROJ.CATEGORY DIVISION	SR 1725 (UNIVERSITY PKWY), AT INTERSECTION WITH COLISEUM DRIVE IN WINSTON-SALEM. CONSTRUCT INTERSECTION IMPROVEMENTS FOR PEDESTRIAN SAFETY. PROJECT ADDED AT REQUEST OF MPO.	ENGINEERING CONSTRUCTION	FY 2019 - FY 2019 - FY 2019 - FY 2019 - FY 2019 -	\$60,000 \$15,000 \$65,000 \$50,000 \$60,000 \$250,000	(STBG) (L) (STBG) (HSIP) (L)

^{*} INDICATES FEDERAL AMENDMENT

HIGHWAY PROGRAM STIP ADDITIONS

	V	2		N	1	n
ப	v		w	IV		u

* U-5703B	US 74 (ROOSEVELT BLVD), REALIGN JAMES HAMILTON	RIGHT-OF-WAY	FY 2019 -	\$500,000	(T)
UNION	ROAD TO INTERSECT WITH SR 1514 (ROCKY RIVER	CONSTRUCTION	FY 2020 -	\$650,000	(T)
PROJ.CATEGORY	ROAD) AT MYERS ROAD.			\$1,150,000	
STATEWIDE	ADD RIGHT-OF-WAY IN FY 19 NOT PREVIOUSLY				

DIVISION 11

STATEWIDE

PROGRAMMED.

* I-6050	I-74 & I-77, I-74 & I-77 INTERCHANGES/RAMPS.	CONSTRUCTION	FY 2019 -	\$1,000,000	(NHPIM)
SURRY	PROJECT ADDED AT REQUEST OF DIVISION.			\$1,000,000	
PROJ.CATEGORY					

DIVISION 13

* EB-5547B	BLACK MOUNTAIN RIVERWALK GREENWAY,	ENGINEERING	FY 2019 -	\$110,000	(STBGDA)
BUNCOMBE	CONSTRUCT MULTI-USE PATH FROM BLACK		FY 2019 -	\$28,000	(L)
PROJ.CATEGORY	MOUNTAIN AVENUE TO THE INTO THE OAKS TRAIL.	CONSTRUCTION	FY 2020 -	\$600,000	(STBGDA)
DIVISION	ADD CONSTRUCTION IN FY 20 NOT PREVIOUSLY		FY 2020	\$150,000	(L)
	PROGRAMMED AT REQUEST OF MPO			\$888,000	

STIP MODIFICATIONS

DIVISION 1

R-5740	SR 1329 (WOODVILLE ROAD), SR 1331 (RED BANK	BUILD NC CONST	FY 2019 -	\$429,000	(T)
PERQUIMANS	ROAD) TO SR 1300 (NEW HOPE ROAD). UPGRADE		FY 2020 -	\$429,000	(T)
PROJ.CATEGORY	ROADWAY.		FY 2021 -	\$429,000	(T)
DIVISION	PROJECT TO UTILIZE BUILD NC BONDS		FY 2022 -	\$429,000	(T)
			FY 2023 -	\$429,000	(T)
			FY 2024 -	\$429,000	(T)
			FY 2025 -	\$429,000	(T)
			FY 2026 -	\$429,000	(T)
			FY 2027 -	\$429,000	(T)
			FY 2028 -	\$429,000	(T)
			FY 2029 -	\$429,000	(T)
			POST YR-	\$1,716,000	(T)
		CONSTRUCTION	FY 2019 -	\$800,000	(T)
				\$7,235,000	·

^{*} INDICATES FEDERAL AMENDMENT

DIVISION 2

R-3403B CRAVEN PROJ.CATEGORY REGIONAL	US 17, SR 1433 (ANTIOCH ROAD) TO NC 43 <u>COST INCREASE EXCEEDING \$2 MILLION AND 25%</u> <u>THRESHOLDS.</u>	RIGHT-OF-WAY UTILITIES BUILD NC CONST CONSTRUCTION	FY 2020 - FY 2021 - FY 2021 - FY 2022 - FY 2023 - FY 2025 - FY 2026 - FY 2027 - FY 2028 - FY 2029 - POST YR- FY 2022 - FY 2023 - FY 2024 - FY 2024 - FY 2025 - FY 2026 -	\$3,400,000 \$3,400,000 \$450,000 \$1,373,000 \$1,373,000 \$1,373,000 \$1,373,000 \$1,373,000 \$1,373,000 \$1,373,000 \$1,373,000 \$1,373,000 \$1,373,000 \$6,340,000 \$6,340,000 \$6,340,000 \$6,340,000 \$6,340,000 \$6,340,000 \$59,995,000	
R-4463A CRAVEN PROJ.CATEGORY REGIONAL	NC 43 CONNECTOR, US 17 TO SOUTH OF US 70. PROJECT TO UTILIZE BUILD NC BONDS	RIGHT-OF-WAY UTILITIES BUILD NC CONST	FY 2019 - FY 2019 - FY 2020 - FY 2021 - FY 2023 - FY 2024 - FY 2025 - FY 2026 - FY 2027 - FY 2028 - FY 2029 - POST YR- FY 2019 -	\$1,225,000 \$500,000 \$472,000 \$472,000 \$472,000 \$472,000 \$472,000 \$472,000 \$472,000 \$472,000 \$472,000 \$472,000 \$472,000 \$472,000 \$472,000 \$472,000 \$472,000 \$472,000 \$472,000 \$472,000 \$472,000	
R-5777C CRAVEN PROJ.CATEGORY STATEWIDE	US 70, THURMAN ROAD TO HAVELOCK BYPASS. UPGRADE ROADWAY TO FREEWAY AND CONSTRUCT SERVICE ROADS. ACCELERATE RIGHT-OF-WAY FROM PY TO FY 20 AND CONSTRUCTION FROM PY TO FY 20 TO EXPEDITE DELIVERY OF NEW STI PROJECT DUE TO RECENT AWARD OF FEDERAL INFRA GRANT.	RIGHT-OF-WAY UTILITIES CONSTRUCTION	FY 2022 - FY 2023 -	\$28,500,000 \$1,100,000 \$6,175,000 \$39,108,000 \$39,108,000 \$39,109,000 \$153,100,000	(T) (T) (T) (T) (T)

^{*} INDICATES FEDERAL AMENDMENT

	STIP MODIFICATION	NS		
DIVISION 2 R-5813 LENOIR PROJ.CATEGORY REGIONAL	US 70, SR 1227 (JIM SUTTON ROAD)/SR 1252 (WILLIE MEASLEY ROAD). CONSTRUCT AT GRADE INTERSECTION TO INTERCHANGE <u>COST INCREASE EXCEEDING \$2 MILLION AND 25% THRESHOLDS.</u>	RIGHT-OF-WAY UTILITIES CONSTRUCTION	FY 2022 - \$14,930,000 (T) FY 2022 - \$2,191,000 (T) FY 2024 - \$8,208,000 (T) FY 2025 - \$8,208,000 (T) FY 2026 - \$8,208,000 (T) FY 2027 - \$8,208,000 (T) \$49,953,000	
* U-2817 PITT PROJ.CATEGORY DIVISION	SR 1700 (EVANS STREET/ OLD TAR ROAD), SR 1711 (WORTHINGTON ROAD) IN WINTERVILLE TO US 264 ALTERNATE (GREENVILLE BOULEVARD) IN GREENVILLE. WIDEN TO MULTI-LANES. COST INCREASE EXCEEDING \$2 MILLION AND 25% THRESHOLDS.	RIGHT-OF-WAY UTILITIES CONSTRUCTION	FY 2019 - \$22,500,000 (STBG) FY 2020 - \$22,500,000 (STBG) FY 2019 - \$1,150,000 (STBG) FY 2020 - \$1,150,000 (STBG) FY 2021 - \$8,575,000 (STBG) FY 2022 - \$8,575,000 (STBG) FY 2023 - \$8,575,000 (STBG) FY 2024 - \$8,575,000 (STBG) \$81,600,000	
U-5860 BEAUFORT PROJ.CATEGORY DIVISION	SR 1306 (15TH STREET), US 17 BUSINESS (CAROLINA AVENUE) TO BROWN STREET. WIDEN TO MULTI-LANES. TO ALLOW ADDITIONAL TIME FOR PLANNING AND DESIGN, DELAY RIGHT-OF-WAY FROM FY 18 TO FY 24 AND CONSTRUCTION FROM FY 19 TO FY 26.	RIGHT-OF-WAY CONSTRUCTION	FY 2024 - \$5,885,000 (T) FY 2026 - \$3,203,000 (T) FY 2027 - \$3,203,000 (T) FY 2028 - \$3,203,000 (T) \$15,494,000	
DIVISION 3 AV-5739 BRUNSWICK PROJ.CATEGORY DIVISION	CAPE FEAR REGIONAL (SUT), APPROACH CLEARING AT RUNWAY 5 AND RUNWAY 23. TO ALLOW ADDITIONAL TIME FOR PLANNING AND DESIGN, DELAY CONSTRUCTION FROM FY 16 TO FY 19.	CONSTRUCTION	FY 2019 - \$170,000 (T) \$170,000	
* B-5981 DUPLIN	US 117 NBL, REPLACE BRIDGE 300016 OVER CSX RAILROAD. BRIDGE PRESERVATION OF BRIDGE 300017	RIGHT-OF-WAY CONSTRUCTION	FY 2021 - \$443,000 (STBG) FY 2022 - \$5,052,000 (STBG)	

OVER CSX.

SCHEDULE.

MODIFY PROJECT SCOPE, FUNDING AMOUNTS, AND

PROJ.CATEGORY

STATEWIDE

7373 5

\$5,495,000

^{*} INDICATES FEDERAL AMENDMENT

DI	V	2	Ю	N	3
$\boldsymbol{\omega}$	v	•	v	IV	J

* U-3338C NEW HANOVER PROJ.CATEGORY REGIONAL	SR 1175 (KERR AVENUE), SR 1175 (KERR AVENUE) INTERCHANGE AT US 74 (MLK, JR. PARKWAY). <u>COST INCREASE EXCEEDING \$2 MILLION AND 25%</u> <u>THRESHOLDS.</u>	RIGHT-OF-WAY CONSTRUCTION	FY 2019 - \$3,912,000 FY 2020 - \$20,500,000 \$24,412,000	(STBG) (STBG)
U-5932 BRUNSWICK PROJ.CATEGORY STATEWIDE	US 17, NC 211. CONVERT INTERSECTION TO INTERCHANGE. <u>COST INCREASE EXCEEDING \$2 MILLION AND 25% THRESHOLDS.</u>	RIGHT-OF-WAY UTILITIES CONSTRUCTION	FY 2022 - \$10,000,000 FY 2023 - \$10,000,000 FY 2022 - \$5,200,000 FY 2023 - \$5,200,000 FY 2024 - \$6,667,000 FY 2025 - \$6,666,000 \$50,400,000	(T) (T) (T) (T) (T) (T)
DIVISION 4 B-5947 NASH PROJ.CATEGORY REGIONAL	NC 581, REPLACE BRIDGE 630091 OVER TAR RIVER. <u>ACCELERATE RIGHT-OF-WAY FROM FY 25 TO FY 20</u> <u>AND CONSTRUCTION FROM FY 26 TO FY 21.</u>	RIGHT-OF-WAY CONSTRUCTION	FY 2020 - \$400,000 FY 2021 - \$2,667,000 FY 2022 - \$2,667,000 FY 2023 - \$2,667,000 \$8,401,000	(T) (T) (T) (T)
P-5711A EDGECOMBE PROJ.CATEGORY STATEWIDE	CSX A LINE, CCX INTERMODAL TERMINAL AND TRACK IMPROVEMENTS. MODIFY PROJECT SCOPE AND FUNDING AMOUNTS.	CONSTRUCTION	FY 2019 - \$50,000,000 FY 2020 - \$43,100,000 \$93,100,000	(T) (T)
R-3825B JOHNSTON PROJ.CATEGORY DIVISION	NC 42, EAST OF SR 1902 (GLEN LAUREL ROAD) TO SR 1003 (BUFFALOE ROAD). <u>COST INCREASE EXCEEDING \$2 MILLION AND 25% THRESHOLDS.</u>	CONSTRUCTION	FY 2019 - \$22,200,000 FY 2020 - \$22,200,000 FY 2021 - \$22,200,000 \$66,600,000	(T) (T) (T)

^{*} INDICATES FEDERAL AMENDMENT

DI	1	2	Ю	N	1
ப	v		w	IV	4

U-3609B WAYNE PROJ.CATEGORY REGIONAL	US 13 (BERKELEY BOULEVARD), SR 1003 (NEW HOPE ROAD) TO SR1572 (SAULSTON ROAD). TO ALLOW ADDITIONAL TIME FOR PLANNING AND DESIGN DELAY RIGHT-OF-WAY FROM FY 19 TO FY 20.	RIGHT-OF-WAY UTILITIES CONSTRUCTION	FY 2020 - FY 2021 - FY 2022 - FY 2023 - FY 2025 - FY 2026 - FY 2027 - FY 2029 - POST YR- FY 2020 - FY 2021 - FY 2021 - FY 2022 - FY 2023 - FY 2024 -	\$515,000 \$515,000 \$515,000 \$515,000 \$515,000 \$515,000 \$515,000 \$515,000 \$515,000 \$1,750,000 \$1,750,000 \$1,750,000 \$5,875,000 \$5,875,000 \$5,875,000 \$5,875,000	
DIVISION 5 C-5183B DURHAM PROJ.CATEGORY EXEMPT	SR 1945 (S. ALSTON AVE.), SR 1171 (RIDDLE RD.) TO CAPPS ST. TO ALLOW ADDITIONAL TIME FOR RIGHT OF WAY, UTILITIES AND FINAL DESIGN DELAY CONSTRUCTION FROM FY 18 TO FY 19, AT REQUEST OF MPO.	CONSTRUCTION	FY 2019 - FY 2019	\$644,360 \$161,090 \$805,450	(CMAQ) (L)
* EB-5895 WAKE PROJ.CATEGORY DIVISION	NC 55 (EAST WILLIAMS STREET), SR 1301 (SUNSET LAKE ROAD) TO NC 55 IN HOLLY SPRINGS. CONSTRUCT SIDEWALK. TO REFLECT CURRENT PROJECT DELIVERY SCOPE AND SCHEDULE, ADD RIGHT OF WAY IN FY 19 AND DELAY CONSTRUCTION FROM FY 19 TO FY 20 AT THE REQUEST OF TOWN AND MPO.	RIGHT-OF-WAY CONSTRUCTION	FY 2019 - FY 2019 - FY 2020 - FY 2020 -	\$80,000 \$20,000 \$400,000 \$100,000 \$600,000	(TAP) (L) (TAP) (L)

^{*} INDICATES FEDERAL AMENDMENT

D	IV	IS	0	N	5

* I-5870 WAKE PROJ.CATEGORY STATEWIDE	I-440 / US 1, WEST OF RIDGE ROAD TO EAST OF US 70 (GLENWOOD AVENUE) IN RALEIGH. CONSTRUCT NEW INTERCHANGE AT RIDGE ROAD TO CONNECT WITH CRABTREE VALLEY AVENUE, REALIGN I-440 / US 1 INTERCHANGE WITH US 70 (GLENWOOD AVENUE), REALIGN AND WIDEN CRABTREE VALLEY AVENUE BETWEEN SR 3009 (EDWARDS MILL ROAD) AND RIDGE ROAD, AND REPLACE BRIDGE 910494 OVER CRABTREE CREEK ON SR 1670 (BLUE RIDGE ROAD). COST INCREASE EXCEEDING \$2 MILLION AND 25% THRESHOLDS.	RIGHT-OF-WAY UTILITIES CONSTRUCTION	FY 2022 - \$115,000,000 (T) FY 2022 - \$1,200,000 (T) FY 2022 - \$5,325,000 (T) FY 2023 - \$25,294,000 (T) FY 2024 - \$25,294,000 (T) FY 2025 - \$50,587,000 (T) \$222,700,000
* P-5717 DURHAM PROJ.CATEGORY REGIONAL	NORFOLK SOUTHERN H LINE, CROSSING 734742W AT SR 1121 (CORNWALLIS ROAD) IN DURHAM. CONSTRUCT GRADE SEPARATION. COST INCREASE EXCEEDING \$2 MILLION AND 25% THRESHOLDS.	RIGHT-OF-WAY CONSTRUCTION	FY 2019 - \$2,500,000 (T) FY 2020 - \$15,600,000 (T) FY 2020 - \$500,000 (O) \$18,600,000
R-5705B HARNETT WAKE PROJ.CATEGORY REGIONAL	NC 55, NC 210 TO SR 4809 (JICARILLA LANE). PART ON NEW LOCATION. MODIFY PROJECT SCOPE AND FUNDING AMOUNTS. COST INCREASE EXCEEDING \$2 MILLION AND 25% THRESHOLDS.	RIGHT-OF-WAY UTILITIES CONSTRUCTION	FY 2020 - \$2,685,000 (T) FY 2020 - \$355,000 (T) FY 2022 - \$12,466,000 (T) FY 2023 - \$12,466,000 (T) FY 2024 - \$12,466,000 (T) \$40,438,000
R-5705C WAKE	NC 55, SR 4809 (JICARILLA LANE) TO NC 42 IN FUQUAY- VARINA. <u>MODIFY PROJECT SCOPE AND FUNDING AMOUNTS.</u>	RIGHT-OF-WAY UTILITIES CONSTRUCTION	POST YR- POST YR- POST YR- \$990,000 (T) \$17,900,000 (T) \$25,600,000
* U-2901B WAKE PROJ.CATEGORY REGIONAL	NC 55 (WILLIAMS STREET), US 1 TO NORTH OF SR 1160 (OLIVE CHAPEL ROAD). CONVERT EXISTING MULTILANES TO MEDIAN DIVIDED SECTION AND WIDEN REMAINING 2-LANE SECTIONS TO MULTILANES. COST INCREASE EXCEEDING \$2 MILLION AND 25% THRESHOLDS.	RIGHT-OF-WAY UTILITIES CONSTRUCTION	FY 2019 - \$770,000 (T) FY 2019 - \$93,000 (T) FY 2021 - \$23,100,000 (T) \$23,963,000

^{*} INDICATES FEDERAL AMENDMENT

ח	W	2	Ю	N	5

U-4916 VANCE PROJ.CATEGORY TRANSITION	SR 1165 (BECKFORD DRIVE), HARRISON STREET TO NORTH PARK DRIVE IN HENDERSON. WIDEN TO THREE LANES WITH CURB AND GUTTER, STORM DRAINAGE, AND SIDEWALKS. TO ALLOW CITY ADDITIONAL TIME TO COMPLETE FINAL DESIGN, DELAY CONSTRUCTION FROM FY 18 TO FY 19.	CONSTRUCTION	FY 2019 - FY 2019	\$679,000 \$170,000 \$849,000	(HP) (L)
U-5302 WAKE PROJ.CATEGORY REGIONAL	US 401, SOUTH OF SR 1006 (OLD STAGE ROAD) TO SOUTH OF SR 2538 (MECHANICAL BOULEVARD) / GARNER STATION BOULEVARD IN GARNER. CONVERT TO SUPERSTREET. REVISE TERMINI AT REQUEST OF DIVISION TO REFLECT CURRENT DOCUMENT SCOPE.	RIGHT-OF-WAY BUILD NC CONST	FY 2019 - FY 2020 - FY 2021 - FY 2023 - FY 2024 - FY 2025 - FY 2026 - FY 2027 - FY 2028 - FY 2029 - POST YR- FY 2020 -		(T) (T) (T) (T) (T) (T) (T) (T) (T)
* U-5745 DURHAM PROJ.CATEGORY REGIONAL	NC 751 (HOPE VALLEY ROAD), SR 1183 (UNIVERSITY DRIVE) INTERSECTION IN DURHAM. CONSTRUCT ROUNDABOUT. **PROJECT TO UTILIZE BUILD NC BONDS**	BUILD NC CONST	FY 2019 - FY 2020 - FY 2021 - FY 2022 - FY 2023 - FY 2025 - FY 2026 - FY 2027 - FY 2028 - FY 2029 - POST YR-	\$15,775,000 \$86,000 \$86,000 \$86,000 \$86,000 \$86,000 \$86,000 \$86,000 \$86,000 \$86,000 \$86,000 \$1,290,000	(T) (T) (T) (T) (T) (T) (T) (T)
U-5747A WAKE PROJ.CATEGORY DIVISION	SR 1635 (MCCRIMMON PARKWAY), SR 1613 (DAVIS DRIVE) TO NORTH OF SR 1637 (CHURCH STREET) IN MORRISVILLE. WIDEN TO 4-LANE DIVIDED FACILITY. TO ALLOW ADDITIONAL TIME FOR PLANNING AND DESIGN DELAY RIGHT-OF-WAY FROM FY 19 TO FY 20.	RIGHT-OF-WAY UTILITIES CONSTRUCTION	FY 2020 - FY 2020 - FY 2021 - FY 2022 - FY 2023 -	\$2,000,000 \$500,000 \$3,500,000 \$3,500,000 \$3,500,000 \$13,000,000	(T) (T) (T) (T)

^{*} INDICATES FEDERAL AMENDMENT

	1	2	Ю	N	5
ப	ıvı		w	IV	3

U-5747B WAKE PROJ.CATEGORY REGIONAL	NC 54, SR 1635 (MCCRIMMON PARKWAY) IN MORRISVILLE. CONVERT AT-GRADE INTERSECTION TO GRADE SEPARATION, INCLUDING GRADE SEPARATION OF NORTH CAROLINA RAILROAD. TO ALLOW ADDITIONAL TIME FOR PLANNING AND DESIGN DELAY RIGHT-OF-WAY FROM FY 19 TO FY 20.	RIGHT-OF-WAY UTILITIES CONSTRUCTION	FY 2020 - \$515,000 (T) FY 2021 - \$515,000 (T) FY 2022 - \$515,000 (T) FY 2023 - \$515,000 (T) FY 2024 - \$515,000 (T) FY 2026 - \$515,000 (T) FY 2026 - \$515,000 (T) FY 2027 - \$515,000 (T) FY 2028 - \$515,000 (T) FY 2029 - \$515,000 (T) FY 2020 - \$1,800,000 (T) FY 2020 - \$500,000 (T) FY 2021 - \$4,134,000 (T) FY 2022 - \$4,134,000 (T) FY 2023 - \$4,134,000 (T)	T) T
DIVISION 6 * EB-5800 CUMBERLAND PROJ.CATEGORY DIVISION	SR 2251 (OWEN DRIVE), US 301 TO SR 1007 (ALL AMERICAN EXPRESSWAY). CONSTRUCT SIDEWALK ON EAST SIDE. TO ALLOW ADDITIONAL TIME FOR PLANNING AND DESIGN, DELAY CONSTRUCTION FROM FY 18 TO FY 19.	CONSTRUCTION	FY 2019 - \$441,000 (T FY 2019 - \$110,000 (L \$551,000	TAP) L)
* I-5850B ROBESON PROJ.CATEGORY STATEWIDE	I-95, PAVEMENT REHABILITATION <u>COST INCREASE EXCEEDING \$2 MILLION AND 25%</u> <u>THRESHOLDS.</u>	CONSTRUCTION	FY 2019 - \$14,000,000 (N	NHPIM)
I-5938B ROBESON PROJ.CATEGORY STATEWIDE	I-74, PAVEMENT REHABILITATION COST INCREASE EXCEEDING \$2 MILLION AND 25% THRESHOLDS.	CONSTRUCTION	FY 2019 - \$16,700,000 (N \$16,700,000	NHPIM)

^{*} INDICATES FEDERAL AMENDMENT

DIVISION 6 R-5705A HARNETT PROJ.CATEGORY DIVISION	NC 55, JUST SOUTH OF SR 1532 (OAK GROVE CHURCH ROAD) TO NC 210. PART ON NEW LOCATION. MODIFY PROJECT SCOPE AND FUNDING AMOUNTS. COST INCREASE EXCEEDING \$2 MILLION AND 25% THRESHOLDS.	RIGHT-OF-WAY UTILITIES CONSTRUCTION	FY 2020 - \$3,253,000 FY 2020 - \$1,159,000 FY 2022 - \$11,900,000 FY 2023 - \$11,900,000 FY 2024 - \$11,900,000 \$40,112,000	(T) (T) (T) (T)
R-5819 COLUMBUS PROJ.CATEGORY REGIONAL	US 74/US 76, SR 1740 (OLD LAKE ROAD). CONVERT ATGRADE INTERSECTION TO OVERPASS. <u>COST INCREASE EXCEEDING \$2 MILLION AND 25%</u> <u>THRESHOLDS.</u>	UTILITIES CONSTRUCTION	FY 2020 - \$35,000 FY 2022 - \$5,350,000 FY 2023 - \$5,350,000 \$10,735,000	(T) (T) (T)
R-5820 COLUMBUS PROJ.CATEGORY REGIONAL	US 74/US 76, SR 1735 (CHAUNCEY TOWN ROAD). CONVERT AT-GRADE INTERSECTION TO INTERCHANGE. COST INCREASE EXCEEDING \$2 MILLION AND 25% THRESHOLDS.	UTILITIES CONSTRUCTION	FY 2020 - \$47,000 FY 2022 - \$6,533,000 FY 2023 - \$6,534,000 FY 2024 - \$6,534,000 \$19,647,000	(T) (T) (T) (T)
DIVISION 7 C-5650 ORANGE PROJ.CATEGORY DIVISION	SR 1919 (SMITH LEVEL ROAD / S. GREENSBORO ST), PUBLIC WORKS DRIVE TO N. END OF OLD PITTSBORO ROAD IN CARRBORO. CONSTRUCT 3,100 LF SIDEWALK ON ONE SIDE. TO REFLECT CURRENT TOWN DELIVERY SCHEDULE, DELAY ENGINEERING FROM FY 18 TO FY 19, RIGHT-OF- WAY FROM FY 18 TO FY 20 AND CONSTRUCTION FROM FY 18 TO FY 21.	ENGINEERING RIGHT-OF-WAY CONSTRUCTION	FY 2019 - \$84,000 FY 2019 - \$21,000 FY 2020 - \$100,000 FY 2020 - \$25,000 FY 2021 - \$440,000 FY 2021 - \$530,000 FY 2021 - \$748,000 \$1,948,000	(STBGDA) (L) (STBGDA) (L) (CMAQ) (STBGDA) (L)
C-5700 GUILFORD PROJ.CATEGORY EXEMPT	OAKDALE ROAD, EXISTING SIDEWALK EAST OF EAST MAIN STREET TO CHIMNEY COURT IN JAMESTOWN. EXTEND SIDEWALK. TOWN NEEDS ADDITIONAL TIME FOR PLANNING AND DESIGN. DELAY CONSTRUCTION FROM FY 18 TO FY	CONSTRUCTION	FY 2019 - \$136,000 FY 2019 - \$34,000 \$170,000	(CMAQ) (L)

19.

^{*} INDICATES FEDERAL AMENDMENT

ח	W	2	O	N	7

EB-5721 ORANGE PROJ.CATEGORY DIVISION	ORANGE COUNTY BICYCLE ROUTE 1, CLELAND DRIVE TO WILLOW DRIVE IN CHAPEL HILL. UPGRADE EXISTING OFF-ROAD PATH AND CONSTRUCT NEW SECTION OF PATH. TO REFLECT CURRENT TOWN DELIVERY SCHEDULE, DELAY CONSTRUCTION FROM FY 18 TO FY 19 AT REQUEST OF MPO.	CONSTRUCTION	FY 2019 - FY 2019	\$375,000 \$94,000 \$469,000	(TAP) (L)
EB-5879 ALAMANCE PROJ.CATEGORY DIVISION	US 70 (NORTH CHURCH STREET), SR 1716 (GRAHAM-HOPEDALE ROAD) TO SR 1719 (SELLARS MILL ROAD) IN BURLINGTON. CONSTRUCT SIDEWALK. TO REFLECT CURRENT CITY DELIVERY SCHEDULE, DELAY ENGINEERING, RIGHT-OF-WAY AND CONSTRUCTION FROM FY 18 TO FY 19.	ENGINEERING RIGHT-OF-WAY CONSTRUCTION	FY 2019 - FY 2019 - FY 2019 - FY 2019 - FY 2019 - FY 2019 -	\$13,000 \$3,000 \$22,000 \$6,000 \$53,000 \$110,000	(TAP) (L) (TAP) (L) (TAP) (L)
* EB-5880 ORANGE PROJ.CATEGORY DIVISION	SR 1005 (JONES FERRY ROAD), DAVIE ROAD TO SR 1010 (WEST MAIN STREET) IN CARRBORO. CONSTRUCT SIDEWALK ON NORTH SIDE. TO REFLECT CURRENT TOWN DELIVERY SCHEDULE, DELAY ENGINEERING FROM FY 18 TO FY 22, RIGHT OF WAY FROM FY 20 TO FY 23 AND CONSTRUCTION FROM FY 21 TO FY 24.	ENGINEERING RIGHT-OF-WAY CONSTRUCTION	FY 2022 - FY 2022 - FY 2023 - FY 2023 - FY 2024 - FY 2024 -	\$71,000 \$18,000 \$25,000 \$6,000 \$353,000 \$88,000 \$561,000	(TAP) (L) (TAP) (L) (TAP) (L)
* EB-5886A ORANGE PROJ.CATEGORY DIVISION	SR 1780 (ESTES DRIVE), SR 1772 (NORTH GREENSBORO STREET) TO SOUTH OF NORFOLK-SOUTHERN RR TRACKS IN CARRBORO TO REFLECT CURRENT TOWN DELIVERY SCHEDULE, DELAY ENGINEERING FROM FY 18 TO FY 20, RIGHT OF WAY FROM FY 20 TO FY 21 AND CONSTRUCTION FROM FY 21 TO FY 22.	ENGINEERING RIGHT-OF-WAY CONSTRUCTION	FY 2020 - FY 2020 - FY 2021 - FY 2021 - FY 2022 - FY 2022 -	\$136,000 \$34,000 \$37,000 \$9,000 \$678,000 \$170,000 \$1,064,000	(TAP) (L) (TAP) (L) (TAP) (L)
* EB-5890 ORANGE PROJ.CATEGORY DIVISION	BARNES STREET, KING STREET TO SR 1005 (JONES FERRY ROAD) IN CARRBORO. CONSTRUCT SIDEWALK. TO REFLECT CURRENT TOWN DELIVERY SCHEDULE, DELAY ENGINEERING FROM FY 19 TO FY 22, RIGHT OF WAY FROM FY 21 TO FY 23 AND CONSTRUCTION FROM FY 22 TO FY 24.	ENGINEERING RIGHT-OF-WAY CONSTRUCTION	FY 2022 - FY 2022 - FY 2023 - FY 2023 - FY 2024 - FY 2024 -	\$37,000 \$9,000 \$13,000 \$3,000 \$184,000 \$46,000 \$292,000	(TAP) (L) (TAP) (L) (TAP) (L)

^{*} INDICATES FEDERAL AMENDMENT

DIVISION 7
I-5898
ROCKINGHAM
PROJ.CATEGO
DECIONAL

FUTURE I-73 / US 220, US 311 / NC 135 INTERCHANGE. WIDEN BRIDGE 780074 AND UPGRADE INTERCHANGE. TO REFLECT CURRENT PROJECT DELIVERY

UTILITIES CONSTRUCTION

FY 2019 -FY 2019 -FY 2020 - \$1,875,000 (T)

\$300,000 (T) \$30,000 (T)

ORY REGIONAL

SCHEDULE, DELAY RIGHT-OF-WAY FROM FY 18 TO FY 19.

\$2,205,000

^ U-258TBA
GUILFORD
PROJ.CATEGO

US 70, SR3045 (MOUNT HOPE CHURCH ROAD) TO SR 3175 (BIRCH CREEK ROAD)

RIGHT-OF-WAY FY 2019 -FY 2019 -

\$1,597,000 (T) \$473,000 (T)

ORY DIVISION

COST INCREASE EXCEEDING \$2 MILLION AND 25% THRESHOLDS.

UTILITIES BUILD NC CONST FY 2020 -

RIGHT-OF-WAY

\$429,000 (T) FY 2021 -\$429,000 (T)

FY 2022 -\$429,000 (T) FY 2023 -\$429,000 (T) \$429,000 FY 2024 -(T) FY 2025 -\$429,000 (T) \$429,000 FY 2026 -(T) FY 2027 -\$429,000 (T) FY 2028 -\$429,000 (T) FY 2029 -\$429,000 (T)

POST YR-\$2,145,000 (T)

CONSTRUCTION FY 2020 -\$5,900,000 (T) \$14,405,000

U-5543 **DURHAM ORANGE**

VARIOUS, VARIABLE MESSAGE SIGNS FOR TRAFFIC MANAGEMENT ON MAJOR CORRIDORS IN CHAPEL HILL.

CONSTRUCTION

FY 2019 -\$786,000 (STBGDA) FY 2019 -\$197,000 (L)

\$983,000

PROJ.CATEGORY

EXEMPT

TOWN NEEDS ADDITIONAL TIME FOR PLANNING AND DESIGN. DELAY CONSTRUCTION FROM FY 18 TO FY

19.

U-5841 **GUILFORD PROJ.CATEGORY**

DIVISION

FRIENDLY AVENUE, WEST OF GREEN VALLEY ROAD TO LINDELL ROAD IN GREENSBORO. WIDENING AND INTERSECTION IMPROVEMENTS.

TO CONFORM TO CURRENTLY PROGRAMMED FUNDING SOURCE, DELAY RIGHT-OF-WAY FROM FY 19 TO FY 20 AND CONSTRUCTION FROM FY 20 TO FY 21 (NOTE: NO CHANGE TO PROJECT DELIVERY

SCHEDULE).

RIGHT-OF-WAY FY 2020 -\$250,000 (T) UTILITIES FY 2020 -\$100,000 (T) CONSTRUCTION FY 2021 -\$1,250,000 (T) \$1,600,000

^{*} INDICATES FEDERAL AMENDMENT

DIV	ISION	8
+ FD	E070 A	

* EB-5872A SCOTLAND PROJ.CATEGORY DIVISION	SR 1108 (WEST BOULEVARD), SR 1105 (TURNPIKE ROAD) TO GLASGOW DRIVE AND EAST OF US 15 / US 401 / US 501 TO SUNSET DRIVE IN LAURINBURG. ADD RIGHT OF WAY IN FY 20 AT THE REQUEST OF RPO.	RIGHT-OF-WAY CONSTRUCTION	FY 2020 - FY 2020 - FY 2020 - FY 2020 -	\$133,000 \$33,000 \$348,000 \$88,000 \$602,000	(TAP) (L) (TAP) (L)
* R-2527 MONTGOMERY PROJ.CATEGORY REGIONAL	NC 24 / NC 27, NC 73 TO TROY BYPASS. WIDEN TO MULTILANES. PROJECT TO UTILIZE BUILD NC BONDS	RIGHT-OF-WAY UTILITIES CONSTRUCTION	FY 2022 - S FY 2023 - S FY 2024 - S		
* U-5727 LEE PROJ.CATEGORY REGIONAL	US 1 / US 15 / US 501, SOUTH OF SR 1198 (BRYAN DRIVE) TO SR 1237 (CARTHAGE STREET) IN SANFORD. UPGRADE TO SUPERSTREET AND RELOCATE NC 78 (TRAMWAY ROAD). REVISE TERMINI AND SCOPE AT REQUEST OF DIVISION TO CONFORM TO CURRENT PROJECT CONFIGURATION.	RIGHT-OF-WAY CONSTRUCTION	FY 2019 - FY 2020 - FY 2021 - FY 2022 -	\$3,600,000 \$8,816,000 \$8,816,000 \$8,816,000 \$30,048,000	(NHP) (NHP) (NHP) (NHP)
U-5975 LEE PROJ.CATEGORY REGIONAL	US 1 / US 15 / US 501, US 15 / US 501 (WHITE HILL ROAD) / SR 1179 (ROCKY FORK CHURCH ROAD0 TO SOUTH OF SR 1198 (BRYAN DRIVE). UPGRADE TO SUPERSTREET. REVISE N. TERMINUS AT DIV. REQUEST. TO ALLOW ADDITIONAL TIME TO COORDINATE DESIGN, DELAY RIGHT OF WAY FROM FY 19 TO FY 20. TO CONFORM TO CURRENTLY PROGRAMMED FUNDING SOURCE, DELAY CONSTRUCTION FROM FY 20 TO FY 21 (NOTE: NO CHANGE IN LETTING SCHEDULE).	RIGHT-OF-WAY UTILITIES CONSTRUCTION	FY 2020 - FY 2021	\$22,957,000 \$2,755,000 \$12,746,000 \$38,458,000	(T) (T) (T)

^{*} INDICATES FEDERAL AMENDMENT

	1	0	Ю	N I	0
UI	v	2	w	N	9

B-4626	NC 8 / NC 49, REPLACE BRIDGE 790003 AND APPLY	RIGHT-OF-WAY	FY 2019 -	\$300,000	(STBG)
ROWAN	DECK PRESERVATION TREATEMENT TO BRIDGE	UTILITIES	FY 2019 -	\$300,000	(STBG)
PROJ.CATEGORY	790008 OVER YADKIN RIVER AND WINSTON-SALEM	CONSTRUCTION	FY 2020	\$6,165,000	(STBG)
STATEWIDE	SOUTHBOUND RAILROAD.			\$6,765,000	

TO ALLOW ADDITIONAL TIME TO COMPLETE THE RIGH-OF-WAY PLANS, DELAY RIGHT-OF-WAY FROM FY 18 TO FY 19, AT REQUEST OF STRUCTURE

MANAGEMENT UNIT.

EB-4020C BRUSHY FORK GREENWAY, LOWERY STREET TO CONSTRUCTION FY 2020 -\$300,000 (STBG) **FORSYTH** REYNOLDS PARK ROAD FY 2020 -\$700,000 (STBGDA)

PROJ.CATEGORY TO REFLECT CURRENT CITY DELIVERY SCHEDULE, TRANSITION DELAY CONSTRUCTION FROM FY 19 TO FY 20 AT

REQUEST OF MPO.

EB-5619 GRANTS CREEK GREENWAY, KELSEY SCOTT PARK TO ROWAN CATAWBA COLLEGE. CONSTRUCT MULTIUSE PATH. PROJ.CATEGORY PROJECT SPLIT INTO SEGMENTS AT REQUEST OF DIVISION MPO AND CITY TO FACILITATE DELIVERY - SEE FOLLOWING ENTRIES FOR FUNDING AND SCHEDULES.

EB-5619A GRANTS CREEK GREENWAY, VICINITY OF CONSTRUCTION FY 2019 -ROWAN FORESTDALE DRIVE TO CATAWBA COLLEGE IN FY 2019 -**PROJ.CATEGORY** SALISBURY. CONSTRUCT LOW-WATER BRIDGE GREENWAY CONNECTION. DIVISION

PROJECT BREAK CREATED AT REQUEST OF MPO AND CITY. ACCELERATE CONSTRUCTION FY 20 TO FY

19 TO FACILITATE DELIVERY.

RIGHT-OF-WAY EB-5619B GRANTS CREEK GREENWAY, KELSEY SCOTT PARK TO FY 2019 -\$40,000 (TAPDA) ROWAN VICINITY OF FORESTDALE DRIVE IN SALISBURY. FY 2019 -\$10,000 (L) CONSTRUCT MULTIUSE PATH. FY 2020 -PROJ.CATEGORY CONSTRUCTION \$660,000 (TAPDA) FY 2020 -\$165,000 (L)

DIVISION PROJECT BREAK CREATED AT REQUEST OF MPO

AND CITY TO FACILITATE DELIVERY.

* INDICATES FEDERAL AMENDMENT

7383 15

FY 2020 -

\$175,000 (L)

\$134,800 (TAPDA)

\$33,700 (L)

\$168,500

\$875,000

\$1,175,000

DIVISION 9

EB-5722 FORSYTH PROJ.CATEGORY DIVISION	NC 67 (SILAS CREEK PARKWAY), BOLTON STREET TO LOCKLAND AVENUE IN WINSTON-SALEM. CONSTRUCT SIDEWALK ON NORTH SIDE TO CONNECT EXISTING SECTIONS. ADD RIGHT OF WAY IN FY 19 NOT PREVIOUSLY PROGRAMMED, AT REQUEST OF MPO. TO REFLECT CURRENT TOWN DELIVERY SCHEDULE, DELAY ENGINEERING FROM FY18 TO FY 19.	ENGINEERING RIGHT-OF-WAY CONSTRUCTION	FY 2019 - FY 2019 - FY 2019 - FY 2019 - FY 2019 - FY 2020 - FY 2020 -	\$296,000 \$36,000 \$83,000 \$728,000 \$182,000 \$360,000 \$90,000 \$1,775,000	(STBG) (TAP) (L) (STBG) (L) (TAP) (L)
* EB-5810 FORSYTH PROJ.CATEGORY DIVISION	VARIOUS, BARBARA JANE AVENUE, BYERLY ROAD, AND BARRY STREET IN WINSTON-SALEM. CONSTRUCT SIDEWALKS. ADD ENGINEERING IN FY 19 NOT PREVIOUSLY PROGRAMMED AND DELAY CONSTRUCTION FROM FY 18 TO FY 20, BOTH AT REQUEST OF MPO TO REFLECT CURRENT TOWN DELIVERY SCHEDULE.	ENGINEERING CONSTRUCTION	FY 2019 - FY 2019 - FY 2020 - FY 2020 -	\$48,000 \$12,000 \$176,000 \$44,000 \$280,000	(STBG) (L) (TAP) (L)
* I-5952 FORSYTH PROJ.CATEGORY STATEWIDE	I-40, SR 1101 (HARPER ROAD) IN CLEMMONS TO EAST OF US 421 / BUSINESS 40 IN WINSTON-SALEM. PAVEMENT REHABILITATION. PROJECT BREAK CREATED AT REQUEST OF DIVISION				

I-5952A i-40, BRIDGE REHABILITATION.
FORSYTH NEW PROJECT BREAK CREAT

PROJ.CATEGORY

THRESHOLDS.

<u>NEW PROJECT BREAK CREATED WITH</u>

CONSTRUCTION IN FY 20 AT REQUEST OF DIVISION

OFFICE. SEE 1-5952A ENTRY FOR DETAILS. COST INCREASE EXCEEDING \$2 MILLION AND 25%

STATEWIDE OFFICE FOR SEPARATE LETTING OF BRIDGE

COMPONENT

* INDICATES FEDERAL AMENDMENT

7384

CONSTRUCTION FY 2020 - \$2,516,000 (NHPIM)

\$2,516,000

STIP MODIFICATIONS						
* R-2577A FORSYTH PROJ.CATEGORY REGIONAL	US 158, MULTI-LANES NORTH OF US 421 / I-40 BUSINESS TO SR 1965 (BELEWS CREEK ROAD) COST INCREASE EXCEEDING \$2 MILLION AND 25% THRESHOLDS.	RIGHT-OF-WAY UTILITIES BUILD NC CONST	FY 2020 - \$7,800,000 FY 2022 - \$469,000 FY 2022 - \$2,574,000 FY 2023 - \$2,574,000 FY 2025 - \$2,574,000 FY 2026 - \$2,574,000 FY 2027 - \$2,574,000 FY 2028 - \$2,574,000 FY 2029 - \$2,574,000 FY 2029 - \$2,574,000 FY 2029 - \$7,700,000 FY 2023 - \$7,700,000 \$62,279,000	(T) (T) (T) (T) (T) (T) (T) (T) (T) (T)		
DIVISION 10 C-5225B MECKLENBURG PROJ.CATEGORY EXEMPT	CHARLOTTE, TOBY CREEK GREENWAY, ROCKLAND DRIVE TO BLUE ROCK DRIVE. TO ALLOW ADDITIONAL TIME FOR DESIGN DELAY CONSTRUCTION FROM FY 18 TO FY 19	CONSTRUCTION	FY 2019 - \$1,240,000 FY 2019 - \$360,000 \$1,600,000	(CMAQ) (L)		
C-5538 MECKLENBURG PROJ.CATEGORY DIVISION	CHARLOTTE, INTERSECTION OF TUCKASEEGEE-BERRYHILL-THRIFT ROADS IN CHARLOTTE. CONSTRUCT A TRAFFIC CIRCLE. TO ALLOW ADDITIONAL TIME FOR PLANNING AND DESIGN DELAY CONSTRUCTION FROM FY 18 TO FY 19	CONSTRUCTION	FY 2019 - \$1,797,000 FY 2019 - \$1,053,000 FY 2019 - \$826,000 \$3,676,000	(CMAQ) (STBGDA) (L)		
C-5557 CABARRUS PROJ.CATEGORY EXEMPT	CONCORD, CITY OF CONCORD'S NE SUBSET SIDEWALKS. INSTALL SIDEWALKS AT VARIOUS LOCATIONS. TO ALLOW ADDITIONAL TIME FOR PLANNING AND DESIGN DELAY CONSTRUCTION FROM FY 18 TO FY 19	CONSTRUCTION	FY 2019 - \$420,000 FY 2019 - \$105,000 \$525,000	(CMAQ) (L)		
EB-5775 MECKLENBURG	CORNELIUS, SOUTH PRONG ROCKY RIVER GREENWAY (SOUTH STREET - MAIN STREET).	CONSTRUCTION	FY 2019 - \$840,000 FY 2019 - \$628,000	(STBGDA) (TAPDA)		

CONSTRUCT GREENWAY.

AND UPDATE FUNDING

<u>TO ALLOW ADDITIONAL TIME FOR PLANNING AND DESIGN DELAY CONSTRUCTION FROM FY 18 TO FY 19</u>

PROJ.CATEGORY

DIVISION

7385

FY 2019 -

\$367,000 (L)

\$1,835,000

^{*} INDICATES FEDERAL AMENDMENT

* EB-5844 CABARRUS PROJ.CATEGORY DIVISION	KANNAPOLIS, LITTLE TEXAS ROAD, LANE STREET TO DALE EARNHARDT BOULEVARD. CONSTRUCT SIDEWALK AND CURB AND GUTTER. TO ALLOW ADDITIONAL TIME FOR PLANNING DELAY PRELIMINARY ENGINEERING FROM FY 18 TO FY 19 AT REQUEST OF MPO	ENGINEERING RIGHT-OF-WAY CONSTRUCTION	FY 2019 - \$320,000 FY 2019 - \$80,000 FY 2019 - \$320,000 FY 2019 - \$80,000 FY 2020 - \$131,000 FY 2020 - \$320,000 FY 2020 - \$330,000 FY 2020 - \$33,000 \$2,564,000	(L) (TAP) (L) (CMAQ) (TAP) (L)
EB-5931 UNION PROJ.CATEGORY DIVISION	INDIAN TRAIL, NORTH INDIAN TRAIL ROAD. SOUTH FORK ROAD TO LIBERTY LANE. CONSTRUCT COMPLETE STREET. TO ALLOW ADDITIONAL TIME FOR PLANNING AND DESIGN DELAY CONSTRUCTION FROM FY 18 TO FY 19	CONSTRUCTION	FY 2019 - \$2,510,000 FY 2019 - \$1,351,000 \$3,861,000	_ (L)
I-5797 MECKLENBURG PROJ.CATEGORY STATEWIDE	I-85, CONCRETE PAVEMENT JOINT SOUTH OF NC 16 TO CONCRETE PAVEMENT JOINT AT US 29/NC40 CONNECTOR. RESTRIPE PAVEMENT. TO ALLOW ADDITIONAL TIME FOR PLANNING AND DESIGN DELAY CONSTRUCTION FROM FY 18 TO FY 19	CONSTRUCTION	FY 2019 - \$100,000 \$100,000	_ ` ′
I-5837 MECKLENBURG PROJ.CATEGORY STATEWIDE	I-85, GASTON COUNTY LINE TO 0.7 MILES NORTH OF GASTON COUNTY LINE. INCLUDES RAMPS FROM GASTON COUNTY LINE TO GLENWOOD AVENUE. PAVEMENT REHABILITATION. TO ALLOW ADDITIONAL TIME FOR PLANNING AND DESIGN DELAY CONSTRUCTION FROM FY 19 TO FY 20	CONSTRUCTION	FY 2020 - \$1,800,000 \$1,800,000	- ' '
* I-5902 MECKLENBURG PROJ.CATEGORY STATEWIDE	I-485, SR 1786 TO NC 27. BRIDGE REHABILITATION. <u>ACCELERATE CONSTRUCTION FROM FY 22 TO FY 20</u> <u>AT DIVISION REQUEST</u>	CONSTRUCTION	FY 2020 - \$900,000 \$900,000	_ ` /
* I-5905 MECKLENBURG PROJ.CATEGORY STATEWIDE	I-85, 0.2 MILE WEST OF NC 16 (BROOKSHIRE BOULEVARD) TO CONCRETE PAVEMENT JOINT AT US 29/NC 49 CONNECTOR. PAVEMENT REHABILITATION. ACCELERATE CONSTRUCTION FROM FY 23 TO FY 20 AT REQUEST OF DIVISION	CONSTRUCTION	FY 2020 - <u>\$14,000,000</u> \$14,000,000	- ' '

^{*} INDICATES FEDERAL AMENDMENT

D	IVI	SI	0	N	1	n

U-5108 MECKLENBURG PROJ.CATEGORY TRANSITION	NORTHCROSS DRIVE EXTENSION, NC 73 IN HUNTERSVILLE TO WESTMORELAND ROAD IN CORNELIUS. CONSTRUCT ROAD ON NEW LOCATION. TO ALLOW ADDITIONAL TIME FOR PLANNING DELAY RIGHT-OF-WAY FROM FY 18 TO FY 19	RIGHT-OF-WAY CONSTRUCTION	FY 2019 - \$955,000 FY 2019 - \$500,000 FY 2019 - \$489,000 FY 2020 - \$1,000,000 FY 2020 - \$2,023,000 \$9,732,000	(BA) (L) (STBG) (BA) (L)
* U-6032 CABARRUS MECKLENBURG PROJ.CATEGORY DIVISION	SR 2464 (ODELL SCHOOL ROAD), I-485 TO CONCORD MILLS BOULEVARD. WIDEN TO MULTI-LANES DIVIDED. COST INCREASE EXCEEDING \$2 MILLION AND 25% THRESHOLDS.	RIGHT-OF-WAY UTILITIES CONSTRUCTION	FY 2020 - \$86,000 FY 2021 - \$86,000 FY 2022 - \$86,000 FY 2023 - \$86,000 FY 2025 - \$86,000 FY 2026 - \$86,000 FY 2027 - \$86,000 FY 2027 - \$86,000 FY 2029 - \$86,000 FY 2029 - \$86,000 FY 2020 - \$1,400,000 FY 2020 - \$500,000 FY 2021 - \$8,333,000 FY 2022 - \$8,333,000 FY 2023 - \$8,334,000 \$28,190,000	(T) (T) (T) (T) (T) (T) (T) (T) (T) (T)
* R-3603A ALEXANDER CATAWBA PROJ.CATEGORY DIVISION	NC 127, SR 1400 (CLONINGER MILL ROAD) TO SR 1156 (RICHEY ROAD). COST INCREASE EXCEEDING \$2 MILLION AND 25% THRESHOLDS.	RIGHT-OF-WAY UTILITIES CONSTRUCTION	FY 2021 - \$3,400,000 FY 2021 - \$100,000 FY 2023 - \$12,967,000 FY 2025 - \$12,967,000 \$42,400,000	(T) (T) (T) (T)

^{*} INDICATES FEDERAL AMENDMENT

			\sim		40
D	ıvı	5	w	N	12

R-5100A IREDELL PROJ.CATEGORY DIVISION	SR 1109 (WILLIAMSON ROAD), I-77 TO SR 1100 (BRAWLEY SCHOOL ROAD). WIDEN TO MULTI-LANES. PROJECT TO UTILIZE BUILD NC BONDS	RIGHT-OF-WAY UTILITIES CONSTRUCTION		\$600,000 \$600,000 \$600,000 \$600,000 \$600,000 \$600,000 \$600,000 \$600,000 \$600,000 \$1,000,000 \$500,000 \$10,100,000 \$10,100,000 \$10,100,000 \$10,200,000	
* U-2221C CLEVELAND	NC 180, SR 2052 TO NC 150. <u>COST INCREASE EXCEEDING \$2 MILLION AND 25%</u> <u>THRESHOLDS.</u>	RIGHT-OF-WAY UTILITIES CONSTRUCTION	FY 2023 - FY 2023 - FY 2025 -	\$7,600,000 \$900,000 \$14,800,000 \$23,300,000	(T) (T) (T)
* W-5212DIV CATAWBA IREDELL PROJ.CATEGORY DIVISION	VARIOUS, DIVISION 12 RUMBLE STRIPS, GUARDRAIL, SAFETY AND LIGHTING IMPROVEMENTS AT SELECTED LOCATIONS IN THE DIVISION CATEGORY. ADD RIGHT-OF-WAY IN FY 19 AND FY 20 AND CONSTRUCTION IN FY 19 AND FY 20 NOT PREVIOUSLY PROGRAMMED.	RIGHT-OF-WAY CONSTRUCTION	FY 2019 - FY 2020 - FY 2019 - FY 2020 -	\$50,000 \$50,000 \$2,500,000 \$2,500,000 \$5,100,000	(HSIP) (HSIP) (HSIP) (HSIP)
DIVISION 13 B-5876 RUTHERFORD PROJ.CATEGORY STATEWIDE	US 74, REPLACE BRIDGE 800083 AND BRIDGE 800084 OVER SECOND BROAD RIVER. ACCELERATE RIGHT-OF-WAY FROM FY 20 TO FY 19 AND CONSTRUCTION FROM FY 21 TO FY 20 AFTER PRESCREENING AND SCOPING WITH FIRM. PROJECT	RIGHT-OF-WAY CONSTRUCTION	FY 2019 - FY 2020 - FY 2021 -	\$440,000 \$4,400,000 \$4,400,000 \$9,240,000	(STBG) (STBG) (STBG)

IS NO LONGER COMBINED WITH B-5871

^{*} INDICATES FEDERAL AMENDMENT

	STIP WIDDII ICATIO	NO			
DIVISION 13					
EB-5547A BUNCOMBE PROJ.CATEGORY DIVISION	BLACK MOUNTAIN RIVERWALK GREENWAY, CONSTRUCT MULTI-USE PATH FROM EXISTING FLAT CREEK GREENWAY TRAILHEAD NORTH OF US 70 TO BLACK MOUNTAIN AVENUE.	ENGINEERING RIGHT-OF-WAY	FY 2018 - FY 2018 - FY 2019 - FY 2019 -	\$487,000 \$122,000 \$80,000 \$20,000	(L)
	TO ALLOW ADDITIONAL TIME FOR PLANNING AND DESIGN DELAY RIGHT-OF-WAY FROM FY 18 TO FY 19 AND CONSTRUCTION FROM FY 19 TO FY 20	CONSTRUCTION	FY 2020 - FY 2020 - FY 2020 -	\$2,300,000 \$334,000 \$659,000 \$4,002,000	(STBG) (STBGDA) (L)
* EB-5925 BUNCOMBE	BEAVERDAM CREEK GREENWAY, NC 251 TO US 25. CONSTRUCT MULTI-USE PATH.	ENGINEERING	FY 2019 - FY 2019 -	\$600,000 \$150,000	(STBGDA)
PROJ.CATEGORY DIVISION	ADD PRELIMINARY ENGINEERING IN FY 19 NOT PREVIOUSLY PROGRAMMED AND TO ALLOW TIME FOR PLANNING AND DESIGN DELAY CONSTRUCTION FROM FY 2018 TO FY 2020 AT REQUEST OF MPO	CONSTRUCTION	FY 2020 - FY 2020	\$1,600,000 \$400,000 \$2,750,000	(STBGDA) (L)
* U-5019A BUNCOMBE PROJ.CATEGORY DIVISION	RIVERWAY MULTI-MODAL NETWORK, TOWN BRANCH GREENWAY <u>DELAY CONSTRUCTION FROM FY 20 TO FY 21 AT</u> <u>REQUEST OF MPO.</u>	CONSTRUCTION	FY 2021 - FY 2021	\$3,420,000 \$855,000 \$4,275,000	(STBGDA) (L)
* U-5019B BUNCOMBE PROJ.CATEGORY DIVISION	RIVERWAY MULTI-MODAL NETWORK, FRENCH BROAD RIVER WEST GREENWAY, FRENCH BROAD RIVER PARK TO HAYWOOD ROAD. ACCELERATE CONSTRUCTION FROM FY 21 TO FY 19 AT REQUEST OF MPO.	CONSTRUCTION	FY 2019 - FY 2019	\$4,000,000 \$1,000,000 \$5,000,000	(STBGDA) (L)
U-5833 RUTHERFORD PROJ.CATEGORY	SR 2241 (OAK STREET), SR 2159 (PINE RIDGE ROAD) TO US 74. WIDEN EXISTINGO ROADWAY. PROJECT TO UTILIZE BUILD NC BONDS	BUILD NC CONST	FY 2019 - FY 2020 - FY 2021 -	\$429,000 \$429,000 \$429,000	(T) (T) (T)
DIVISION	PROSECT TO OTHERE BUILDING BUNDS		FY 2022 - FY 2023 -	\$429,000 \$429,000	(T) (T)
			FY 2024 - FY 2025 - FY 2026 -	\$429,000 \$429,000 \$429,000	(T) (T) (T)
			FY 2027 - FY 2028 -	\$429,000 \$429,000	(T) (T)
			FY 2029 - POST YR-	\$429,000 \$1,716,000	(T) (T)
		CONSTRUCTION	FY 2019 -	\$300,000	(T)

7389

\$6,735,000

^{*} INDICATES FEDERAL AMENDMENT

DIVISION 13 U-5834 BUNCOMBE PROJ.CATEGORY DIVISION	SR 3116 (MILLS GAP ROAD), US 25 (HENDERSONVILLE ROAD) TO SR 3157 (WESTON ROAD). UPGRADE EXISTING ROADWAY. TO ALLOW ADDITIONAL TIME FOR PLANNING DELAY RIGHT-OF-WAY FROM FY 18 TO FY 19	RIGHT-OF-WAY CONSTRUCTION	FY 2019 - \$6,167,000 FY 2020 - \$6,167,000 FY 2021 - \$6,166,000 FY 2021 - \$3,000,000 \$21,500,000	(T) (T) (T) (T)
* W-5213DIV BUNCOMBE PROJ.CATEGORY DIVISION	VARIOUS, DIVISION 13 RUMBLE STRIPS, GUARDRAIL, SAFETY AND LIGHTING IMPROVEMENTS AT SELECTED LOCATIONS IN THE DIVISION CATEGORY. ADD RIGHT-OF-WAY IN FY 19 AND FY 20 AND CONSTRUCTION IN FY 19 AND FY 20 NOT PREVIOUSLY PROGRAMMED.	RIGHT-OF-WAY CONSTRUCTION	FY 2019 - \$50,000 FY 2020 - \$50,000 FY 2019 - \$700,000 FY 2020 - \$700,000 \$1,500,000	(HSIP) (HSIP) (HSIP) (HSIP)
* A-0011C CLAY PROJ.CATEGORY EXEMPT	NC 69, GEORGIA STATE LINE TO US 64 (HAYESVILLE BYPASS). WIDEN TO FOUR-LANES <u>COST INCREASE EXCEEDING \$2 MILLION AND 25%</u> <u>THRESHOLDS.</u>	RIGHT-OF-WAY CONSTRUCTION	FY 2018 - \$8,300,000 FY 2020 - \$18,750,000 FY 2021 - \$18,750,000 \$45,800,000	(APD) (APD) (APD)
B-6031 JACKSON PROJ.CATEGORY DIVISION	SR 1300 (PUMPKINTOWN ROAD), REPLACE BRIDGE 490069 OVER SAVANNAH CREEK. <u>TO ALLOW ADDITIONAL TIME FOR PLANNING AND</u> <u>DESIGN DELAY CONSTRUCTION FROM FY 20 TO FY 21</u> <u>AT REQUEST OF DIVISION</u>	RIGHT-OF-WAY CONSTRUCTION	FY 2019 - \$80,000 FY 2021 - \$800,000 \$880,000	(STBGOFF) (STBGOFF)
B-6032 JACKSON PROJ.CATEGORY DIVISION	SR 1397 (THOMAS VALLEY ROAD), REPLACE BRIDGE 490144 OVER NATIONS CREEK. <u>TO ALLOW ADDITIONAL TIME FOR PLANNING AND</u> <u>DESIGN DELAY CONSTRUCTION FROM FY 20 TO FY 21</u> <u>AT REQUEST OF DIVISION</u>	RIGHT-OF-WAY CONSTRUCTION	FY 2019 - \$50,000 FY 2021 - \$500,000 \$550,000	(STBGOFF) (STBGOFF)
B-6033 JACKSON PROJ.CATEGORY DIVISION	SR 1445 (LEE BUMGARNER ROAD), REPLACE BRIDGE 490129 OVER SCOTT CREEK. <u>TO ALLOW ADDITIONAL TIME FOR PLANNING AND</u> <u>DESIGN DELAY CONSTRUCTION FROM FY 20 TO FY 21</u> <u>AT REQUEST OF DIVISION</u>	RIGHT-OF-WAY CONSTRUCTION	FY 2019 - \$120,000 FY 2021 - \$1,200,000 \$1,320,000	(STBGOFF)

^{*} INDICATES FEDERAL AMENDMENT

DIVISION 14 B-6034 JACKSON PROJ.CATEGORY DIVISION	SR 1300 (PUMPKINTOWN ROAD), REPLACE BRIDGE 490065 OVER SAVANNAH CREEK. TO ALLOW ADDITIONAL TIME FOR PLANNING AND DESIGN DELAY CONSTRUCTION FROM FY 20 TO FY 21 AT REQUEST OF DIVISION	RIGHT-OF-WAY CONSTRUCTION	FY 2019 - FY 2021 -	\$80,000 \$800,000 \$880,000	(STBGOFF) (STBGOFF)
B-6035 JACKSON PROJ.CATEGORY DIVISION	SR 1738 (HOOPER CEMETERY ROAD), REPLACE BRIDGE 490203 OVER CANEY FORK. TO ALLOW ADDITIONAL TIME FOR PLANNING AND DESIGN DELAY CONSTRUCTION FROM FY 20 TO FY 21 AT REQUEST OF DIVISION	RIGHT-OF-WAY CONSTRUCTION	FY 2019 - FY 2021 -	\$70,000 \$700,000 \$770,000	(STBGOFF) (STBGOFF)
B-6036 JACKSON PROJ.CATEGORY DIVISION	SR 1737 (CANEY FORK ROAD), REPLACE BRIDGE 490081 OVER JOHNS CREEK. <u>TO ALLOW ADDITIONAL TIME FOR PLANNING AND</u> <u>DESIGN DELAY CONSTRUCTION FROM FY 20 TO FY 21</u> <u>AT REQUEST OF DIVISION</u>	RIGHT-OF-WAY CONSTRUCTION	FY 2019 - FY 2021 -	\$70,000 \$700,000 \$770,000	(STBGOFF) (STBGOFF)
* I-5922 HAYWOOD PROJ.CATEGORY STATEWIDE	I-40, TENNESSEE STATE LINE TO MILEMARKER 7. PAVEMENT REHABILITATION. ACCELERATE CONSTRUCTION FROM FY 22 TO FY 19 AT REQUEST OF DIVISION	CONSTRUCTION	FY 2019 - FY 2020 -	\$2,673,000 \$2,673,000 \$5,346,000	(STBGIM) (STBGIM)
* I-5923 HAYWOOD PROJ.CATEGORY STATEWIDE	I-40, MILEMARKER 7 TO MILEMARKER 15. PAVEMENT REHABILITATION. ACCELERATE CONSTRUCTION FROM FY 22 TO FY 19 AT REQUEST OF DIVISION	CONSTRUCTION	FY 2019 - FY 2020 -	\$2,344,000 \$2,344,000 \$4,688,000	(STBGIM) (STBGIM)
* R-2588B HENDERSON PROJ.CATEGORY DIVISION	NC 191, SR 1381 (MOUNTAIN ROAD) TO NC 280 SOUTH OF MILLS RIVER. <u>ACCELERATE CONSTRUCTION FROM FY 22 TO FY 21</u> <u>PER DIVISION</u>	RIGHT-OF-WAY UTILITIES CONSTRUCTION		\$2,250,000 \$500,000	(STBG) (STBG) (STBG) (STBG) (STBG) (STBG)

7391 23

\$48,500,000

^{*} INDICATES FEDERAL AMENDMENT

DIVISION 14 R-4751 SWAIN PROJ.CATEGORY REGIONAL	US 19, SR 1152 (HUGHES BRANCH ROAD) IN BRYSON CITY TO SR 1195 (US 19A). MODERNIZE ROADWAY. TO ALLOW ADDITIONAL TIME FOR PLANNING DELAY RIGHT-OF-WAY FROM FY 19 TO FY 20	RIGHT-OF-WAY UTILITIES CONSTRUCTION	FY 2020 - FY 2020 - FY 2021 -	\$400,000 \$100,000 \$8,500,000 \$9,000,000	(T) (T) (T)
* R-5799 TRANSYLVANIA PROJ.CATEGORY REGIONAL	US 64, US 276, NC 280, US 64, US 276, NC 280 AND US 64. CONSTRUCT INTERSECTION IMPROVEMENTS. <u>COST INCREASE EXCEEDING \$2 MILLION AND 25% THRESHOLDS.</u>	RIGHT-OF-WAY UTILITIES CONSTRUCTION	FY 2020 - FY 2020 - FY 2021 -	\$7,100,000 \$100,000 \$6,400,000 \$13,600,000	(T) (T) (T)
U-5840 HENDERSON PROJ.CATEGORY DIVISION	SR 1547 (OLD AIRPORT ROAD), US 25 TO MILLS GAP ROAD. WIDEN ROADWAY. PROJECT TO UTILIZE BUILD NC BONDS	BUILD NC CONST	FY 2019 - FY 2020 - FY 2021 - FY 2022 - FY 2023 - FY 2025 - FY 2026 - FY 2027 - FY 2028 - FY 2029 - POST YR- FY 2019 -	\$600,000 \$600,000 \$600,000 \$600,000 \$600,000 \$600,000 \$600,000 \$600,000 \$600,000 \$2,400,000 \$9,200,000	(T) (T) (T) (T) (T) (T) (T) (T) (T) (T)
* SR-5001 STATEWIDE PROJ.CATEGORY DIVISION	VARIOUS, SAFE ROUTES TO SCHOOL PROGRAM. PROJECTS TO IMPROVE SAFETY, REDUCE TRAFFIC, FUEL CONSUMPTION AND AIR POLLUTION IN VICINITY OF SCHOOLS. ADD CONSTRUCTION IN FY 19 NOT PREVIOUSLY PROGRAMMED.	CONSTRUCTION	2019	\$500,000 \$500,000	(SRTS)

^{*} INDICATES FEDERAL AMENDMENT

HIGHWAY PROGRAM STIP DELETIONS

	11		Ю	N I	4
U	ıvı	Э	w	IV	- 1

* F-5702D NC 12, CONSTRUCT TRANSIT SHELTERS/BENCHES CONSTRUCTION FY 2018 - \$110,000 (O) \$110.000

AND TRANSIT VEHICLES HYDE **PROJ.CATEGORY**

DELETE, WORK TO BE ACCOMPLISHED UNDER DIVISION OTHER STATE FUNDS.

DIVISION 2

* B-6045 FY 2022 -SR 1302 (JANERIO ROAD), REPLACE BRIDGE 680057 **RIGHT-OF-WAY** \$600,000 (STBGOFF)

PAMLICO OVER DAWSON CREEK. CONSTRUCTION FY 2023 -\$6,000,000 (STBGOFF)

PROJ.CATEGORY \$6,600,000 DELETE, WORK TO BE ACCOMPLISHED UNDER

DIVISION PROJECT B-5995.

DIVISION 4

P-5711B CSX A LINE, DOUBLE TRACK IMPROVEMENTS FROM CONSTRUCTION FY 2018 - \$19,695,000 (T)

EDGECOMBE MILEPOST A105 TO A117 FY 2019 - \$19,695,000 (T)

NASH DELETE, WORK TO BE ACCOMPLISHED UNDER \$39,390,000

PROJ.CATEGORY PROJECT P-5711A.

STATEWIDE

DIVISION 7

* EL-4828B MORGAN CREEK GREENWAY, PHASE 2 CONSTRUCTION FY 2018 -\$730,000 (TAPDA)

ORANGE FY 2018 -\$182,000 (L) DELETE PROJECT BREAK AT THE REQUEST OF TOWN \$912,000

ORANGE AND DIVISION OFFICE.

PROJ.CATEGORY TRANSITION

DIVISION 9

* C-5216 SR 3346 (SOUTH MAIN STREET), EXTEND SIDEWALKS **ENGINEERING** FY 2018 -\$107,000 (CMAQ) ON SOUTH MAIN STREET AND PROVIDE WIDE PAVED FY 2018 -DAVIDSON \$27,000 (L)

PROJ.CATEGORY SHOULDERS ON ANNA LEWIS DRIVE AND EMERGENCY CONSTRUCTION FY 2019 -\$481,000 (CMAQ) FY 2019 -\$120,000 (L)

EXEMPT DRIVE TO PROVIDE BICYCLE ACCESS TO LEXINGTON MEMORIAL HOSPITAL IN LEXINGTON.

DELETE AT REQUEST OF MPO; PROJECT DECLINED

BY CITY.

* INDICATES FEDERAL AMENDMENT

7393 25

\$735,000

HIGHWAY PROGRAM STIP DELETIONS

CONSTRUCTION

FY 2019 -

FY 2019 -

\$152,000 (CMAQ)

\$38,000 (L)

\$190,000

\$242,000

DIVISION 9

EXEMPT

PROJ.CATEGORY

* C-5217 VARIOUS, BIKE AND PEDESTRIAN IMPROVEMENTS IN DAVIDSON VICINITY OF SCHOOL. BISECKER AND MIZE ROADS.

PROVIDE WIDE PAVED SHOULDERS AND CONSTRUCT SIDE-WALKS ON CORNELIA STREET AND HILLSIDE

DRIVE IN LEXINGTON.

DELETE AT REQUEST OF MPO; PROJECT DECLINED

BY CITY.

DIVISION 10

* C-5502 LITTLE TEXAS ROAD, LITTLE TEXAS ROAD IN CABARRUS KANNAPOLIS, FOREST PARK DRIVE TO EXISTING PROJ.CATEGORY SIDEWALK SOUTH OF MISSION TRIPP STREET.

EXEMPT CONSTRUCT 800 FEET OF SIDEWALK.

DELETE, WORK TO BE ACCOMPLISHED UNDER

PROJECT EB-5844

DIVISION 14

* C-5151 EASTERN BAND OF CHEROKEE INDIANS (EBCI), GREAT CONSTRUCTION FY 2018 - \$177,000 (CMAQ)
HAYWOOD SMOKIES NATIONAL PARK. CONSTRUCT A MIXED-USE FY 2018 - \$65,000 (L)

SWAIN PATHWAY.

PROJ.CATEGORY DELETE AT THE REQUEST OF DIVISION.

EXEMPT

ITEM N SUMMARY

ADDITIONS 13 PROJECTS \$12,900,000

MODIFICATIONS 96 PROJECTS

DELETIONS 8 PROJECTS \$48,179,000

117 PROJECTS (\$35,279,000)

^{*} INDICATES FEDERAL AMENDMENT

SUMMARY: There are a total of 28 agreements for approval by the Board of Transportation.

Division 1

Dare County R-5014 41162.3.1 This Project consists of improvements on SR 1217 (Colington Road) from the dead end road to US 158 (Croatan Highway) in Kill Devil Hills. This Utility

Construction Agreement (UCA) is for the adjustment and/or relocation of water lines. The County is responsible for actual costs of the relocation work. The estimated

reimbursement is \$463,064.47.

Division 2

Contentnea Metropolitan Sewer District
Pitt County

R-2250 34411.3.7 This Design-Build Project consists of improvements on US 264 (Greenville Southwest Bypass) from south of SR 1149 (Old NC 11) to existing US 264. This Utility Construction Agreement (UCA) is for Betterments. The District has requested an upgrade of the existing 14" sanitary sewer force main to a proposed 20". The District shall reimburse the Department a lump sum payment of \$82,965.63 for the utility work.

NC Wildlife Resources Commission Jones County 48240 This Project consists of the construction of pedestrian facilities, boardwalk and sidewalk along NC 58 to provide access to Brock's Mill Pond in Jones County. The Commission shall perform the work. The Department shall participate in the construction costs of the project up to a maximum amount of \$69,525. Costs which exceed this amount shall be borne by the Commission.

Division 3

City of Wilmington New Hanover County U-5534N 44096.1.15 44096.2.15 44096.3.15 This Project consists of construction of a bus pull-out and loading area along Shipyard Boulevard including sidewalk at Rutledge Drive to Vance Street in Wilmington. This Supplemental Agreement is to increase funding for the Project. The Department's original participation was \$240,000 in STP-DA funds. The Department shall reimburse the Municipality an additional \$80,000 (80%) of approved eligible costs from STBGP-DA funds. The Municipality will provide \$20,000 (20%) as a local match. The Municipality is responsible for all phases of the Project and all costs that exceed the total available funding.

Division 5

Town of Morrisville Wake County C-5168 46233.1.1 46233.2.1 46233.3.1

Town of Wake Forest Wake County U-5515 55056.1.1 55056.2.F1 55056.3.1

Town of Holly Springs Wake County U-5118JB 42379.3.35 This Project consists of the design and construction of a greenway trail connecting residential neighborhoods to retail and employment areas in Morrisville. This Supplemental Agreement is to increase the funding for the Project. The Department's original participation was \$4,203,816 in CMAQ and TAP funds. The Department agrees to reimburse the Municipality an additional \$129,786 (50%) in TAP funds. The Municipality's original participation was \$1,655,680. The Municipality will provide \$129,786 (50%) as their additional local match. The total estimated cost of the Project is \$6,119,068. Any costs that exceed the total available funding will be the responsibility of the Municipality.

This Project consists of improvements to SR 1930 (Stadium Drive), from US 1 to SR 1954 (North Wingate Street) in Wake Forest, including widening, sidewalk, bicycle lanes and pedestrian/transit amenities in Wake Forest. This Supplemental Agreement is to add new funding to the Project. The Department's original participation was \$3,562,400 in STP-DA funds and \$100,000 in High Impact/Low Cost State funds. The Department agrees to reimburse the Municipality an additional \$3,038,750 (50%) of STBG-DA funds. The Municipality's original participation was \$890,600. The Municipality will provide \$3,038,750 (50%) as their additional local match. The total estimated cost of the Project is \$10,630,500. Any costs that exceed the total available funding will be the responsibility of the Municipality.

This Project consists of the construction of a superstreet on NC 55 Bypass at Sportsmanship Way in Holly Springs. This Supplemental Agreement is to increase the funding for the Project. The Department's original participation was \$1,200,000 in STP-DA funds. The Department agrees to reimburse the Municipality an additional \$577,967 (50%) of STBG-DA funds. The Municipality's original match was \$300,000. The Municipality will provide \$577,967 (50%) as their additional local match. The total estimated cost of the Project is \$2,655,934. Any costs that exceed the total available funding will be the responsibility of the Municipality.

Division 5, con't.

City of Durham and Durham-Chapel Hill-Carrboro Metropolitan Planning Organization (MPO) Durham County M-0528CC 48232.3.3

City of Durham and Durham-Chapel Hill-Carrboro Metropolitan Planning Organization (MPO) Durham County M-0528CD 48232.3.4

City of Durham Durham County EB-5514 50030.3.1

US Department of Transportation (USDOT) Wake County U-4437 35868.3.4 This Project consists of the development of a web-based interactive mapping application tool for the MPO congestion management process to update the Comprehensive Transportation Plan and monitor the Metropolitan Transportation Plan performance measures. The Department shall reimburse 100% of eligible expenses incurred by the MPO up to a maximum amount of \$150,000. The Municipality shall provide all costs that exceed the total available funding.

This Project consists of the development and update of the MPO-automated and electronic TIP Funding spatial database and application portal that will link the Comprehensive Transportation Plan and monitor the Metropolitan Transportation Plan performance measures. The Department shall reimburse 100% of eligible expenses incurred by the MPO up to a maximum amount of \$150,000. The Municipality shall provide all costs that exceed the total available funding.

This Project consists of the construction of bicycle lanes and/or sidewalks along University Dr (SR 2220, NC 751, SR 1183) from SR 2220 (Old Chapel Hill Rd) to SR 1158 (W Cornwallis Rd). This Supplemental Agreement is to increase the funding for the Project. The Department's original participation was \$1,025,000 using \$820,000 in STP-EB federal funds and \$205,000 as state match. The Department agrees to reimburse the Municipality an additional \$905,611 with \$724,489 (80%) of STBG federal funds and \$181,122 (20%) as a state match. The total estimated cost of the Project is \$1,930,611. Any costs that exceed the total available funding will be the responsibility of the Municipality.

This Cooperative Agreement with US Department of Transportation (USDOT) using FY 17 TIGER funds will partially finance a contract for the Department to construct a railroad grade separation and improvements at the intersection of Blue Ridge Road and Hillsborough Street in Raleigh. The USDOT shall participate in the amount of \$19,900,000 using TIGER funds and the Department will utilize \$37,198,674 in other federal funds, for a total federal share of \$57,098,674 (80%). The Department will provide \$14,274,669 (20%) in State funds as a match, for a total project amount of \$71,373,343.

Division 6

Fayetteville Public Works Commission Cumberland County W-5206AA This Project consists of construction, design, signal revisions, and right of way and easement acquisition for a right turn lane into a proposed business located on NC Highway 59 in Fayetteville. The Municipality will relocate sewer and water lines and the Department will participate in the actual construction costs of the utility work. The estimated cost is \$24,000.

Fayetteville Public Works Commission Cumberland County U-2519CA 34817.3.13 This Project consists of construction of the Fayetteville Outer Loop from South of US 401 to South of SR 1400 (Cliffdale Road). This Utility Agreement is to design the preliminary construction plans for a Betterment of the water line from 16" to 24" as part of the utility work for the Project. The lump sum cost to the Municipality is \$29,522.12.

Division 7

City of High Point Guilford County C-5609L 43731.2.10 43731.3.10 This Project consists of the installation of sidewalk in six (6) locations within the city limits of High Point. The six (6) locations include 1)James Road between E Hartley Drive (SR 4143) and Oakview Road, 2) Eastchester Drive (SR68) between Hickswood Road (SR 1523) and Ramsay Street, 3) N Main Street (SR 1009) between south of Dayton Avenue and Old Winston Road, 4) Fairfield Road (SR 610 and SR 1300) between Plaza Lane and Brentwood Street, 5) Eastchester Drive (SR 68) between N Main Street (SR 1009) and Johnson Street and 6) Eastchester Drive (SR 68) between E Hartley Drive (SR 4143)/University Parkway and Centennial Street. The Department shall reimburse 80% of eligible expenses incurred by the Municipality up to a maximum amount of \$1,564,080. The Municipality shall provide the 20% match (\$391,020) and all costs that exceed the total available funding.

Division 8

Town of Mount Gilead Montgomery County EB-5899 47257.1.1 47257.3.3 This Project consists of the construction of a 5' sidewalk on one side of NC 731 to connect with Stanback Park in Mount Gilead. The Department shall reimburse the Municipality 80% (\$108,000) of approved eligible costs from TAP funds. The Municipality will provide 20% (\$27,000) as a local match. The Municipality is responsible for all phases of the Project and all costs that exceed the total available funding.

Division 9

City of Winston-Salem Forsyth County 9.1034SM 9.2034SM

City of Winston-Salem Forsyth County 9.1034SM 9.2034SM

City of Salisbury Rowan County U-3459 53500.3.STR01T4 This Municipal Operations Agreement (Schedule C) provides for the municipal operation of State-owned traffic signals at certain intersections on the State Highway System within or near the City of Winston-Salem. The Department shall pay the Municipality an annual approved amount for the traffic signals operation, maintenance, and administrative costs as per the Agreement.

This Municipal Operations Agreement (Schedule D) provides for the municipal operation of the computerized traffic control system, including timing plans, electric traffic signals and other traffic control devices on the State Highway System Streets located within or near the City of Winston-Salem. The Department shall pay the Municipality an annual approved cost for the traffic control system operation, maintenance, and administrative costs as per the Agreement.

The Project will relocate a portion of Klumac Road (SR 2541), under the mainline track of NSR/NCRR, to tie into existing Klumac Road (SR 2541) south of Kentucky Street and eliminate the need for the at-grade crossing on Klumac Road (SR 2541). At the request of the Municipality, NCDOT has agreed to construct sidewalks on the newly constructed Klumac Road. The Municipality has agreed to accept ownership and maintenance responsibilities for sidewalks on the newly relocated portion of Klumac Road from US 29 (Main Street) to south of Kentucky Street where it ties into the existing Klumac Road (SR 2541) and the remaining portion of old Klumac Road (SR 2541) from US 29 to south of Kentucky Street where it ties into the relocated Klumac Road, at no expense or liability whatsoever to NCDOT. The Municipality shall reimburse NCDOT thirty percent (30%), estimated to be \$35,000.00, of the actual cost of constructing the sidewalks. Upon completion of the Project, the remaining portion of old Klumac Road (SR 2541) from US 29 (Main Street) to south of Kentucky Street, where it ties into the new Klumac Road, shall be owned and maintained by the Municipality, at no expense to the Department. The relocated portion of Klumac Road shall be owned and maintained by the Department, at no expense to the Municipality. This agenda item supersedes the item that

was approved by the BOT on June 7, 2012.

Division 10

City of Charlotte Mecklenburg County M-0528BN 48232.2.14 This Project consists of the UNC Charlotte Adjacent Arterials Multimodal Solutions Study. The Municipality is responsible for the Project. The Department shall reimburse eligible costs up to \$40,000 (80%) in SPR funding and \$10,000 (20%) in state funding. The Municipality shall be responsible for all costs that exceed the total available funding of \$50,000.

City of Albemarle Stanly County R-2530B 34446.3.4 This Project consists of improvements on NC 24-27 from Bird Avenue in Albemarle to west of the Pee Dee River. This Utility Construction Agreement (UCA) is for the adjustment and/or relocation of water and sewer lines. The Municipality shall be responsible for actual costs of the relocation work. The estimated cost is \$1,181,029.25.

City of Charlotte Mecklenburg County M-0522 47433.1.13 This Project consists of a feasibility study for improvements to Providence Road (NC 16) from Alexander Road/Rea Road in Mecklenburg County to the Rea Road Extension in Union County. The Department shall perform the study. The Municipality shall participate in 20% of the costs of the project in the amount of \$64,204.

Montgomery County Stanly County R-2530B 34446.3.4 This Project consists of improvements on NC 24-27 from NC 740 in Albemarle to east of the Pee Dee River. This Utility Construction Agreement (UCA) is for the adjustment and/or relocation of water lines. The County is responsible for actual costs of the relocation work. The estimated reimbursement is \$59,025.

Norfolk Southern Railway Company (NS) Mecklenburg County This Amendment #1 to the Charlotte Maintenance Facility Access Project Construction and Maintenance Agreement executed on March 7, 2016 is being executed to clarify the section on "Ownership" to match the original intent that NS is the owner of all railroad signal equipment installed by NS, regardless of location. There will be no additional cost to the Department.

Norfolk Southern Railway Company (NS) Mecklenburg County U-5873 46425 This Rail Agreement provides for the review of engineering plans developed by the Department for the construction of improvements at the intersection of Crossing # 721 712S, MP O 20.81 (NC 115 - N. Main Street) and (SR 6037 - Potts Street) in the Town of Davidson. Improvements may include, but not limited to, paving, grading, and drainage. The Department will reimburse NS 100% of the cost of work performed by NS under this Agreement. The estimated cost to the Department is \$30,000.

Division 10, con't.

CSX Transportation, Inc. (CSXT) Union County P-5704 46398

On October 2, 2009, the Department and CSXT entered into a Railroad Master Construction Agreement which detailed the terms and conditions by which CSXT would construct various rail safety improvements within the State of North Carolina. This Addendum #10 to the Master Construction Agreement provides for the construction of a two-mile passing siding track in Indian Trail from east of Wesley Chapel Stouts Road near MP SF-312.5 to east of Indian Trail Road near MP SF- 315.31. The proposed passing siding improves the capacity and efficiency of the direct rail link between the Port of Wilmington and the Charlotte market. The Department has performed the design work and obtained the permits, under the terms of the Preliminary Engineering Agreement. CSXT shall perform all of the construction work for the project within the existing right-of-way. The Department shall reimburse CSXT 100% of the actual eligible costs. The estimated cost to the Department is \$8,200,000. This Addendum #10 was previously approved by the Board on April 6, 2017 with a total estimated cost to the Department of \$5,500,000. CSXT, at no cost to the Department, shall maintain the siding track once constructed.

Division 11

Town of Blowing Rock Watauga County EB-5924 47629.3 44607 This Project consists of the construction of section 2 of the recreational Greenway Trail heading into Blowing Rock at the parking area adjacent to Tanger Outlet and running up to the North end of the Chestnut Ridge property. The Municipality is responsible for all phases of the Project. The Department shall reimburse approved eligible costs from the Federal Lands Access Program (FLAP) funds allocation, not to exceed \$1,791,988. The non-federal match for the FLAP funds is \$145,000 from Contingency Funds and the Municipality will be responsible for providing \$285,495 and all costs that exceed the total available funding of \$2,222,483.

Town of Yadkinville Yadkin County U-5809 44382.3.1

This Project consists of improvements on US 601 (State Street) from US 421 to SR 1146 (Lee Road). This Utility Construction Agreement (UCA) is for the adjustment and/or relocation of water and sewer lines. The Municipality is responsible for actual costs of the relocation work. The estimated reimbursement is \$489,324.

Division 14

Clay County A-0011C 32574.3.8 This Project consists of improvements on NC 69 from the Georgia State Line to US 64. The Department shall prepare the environmental and/or planning document, project plans and specifications, acquire any needed right of way and construct the project. The County shall relocate and adjust any municipally-owned utilities. At the request of the County, the Department shall include in its contract the construction of pedestrian facilities within the project limits. The County shall reimburse the Department 30% of the actual cost of the work. The estimated reimbursement from the County is \$46,170.

SUMMARY: There are a total of 12 agreements for informational purposes only.

Division 3

Town of Ocean Isle Beach Brunswick County 3603.3.30 This Project consists of landscaping for a roundabout at the intersection of Highway 179, Highway 904 (Causeway Drive) and SR 1184 (Ocean Isle Beach Road SW) in Ocean Isle Beach. The Department shall install the landscape plantings. The Municipality shall maintain the plantings after a one-year establishment period.

Division 5

Win Duke LLC Durham County 36249.3959 This Project consists of the modification of the existing traffic signal at the intersection of US 501 (North Duke Street) at Frasier Street. The Department will review the traffic signal plans and inspect the traffic signal installation. The Developer shall reimburse the Department 100% of the actual cost of all work performed by the Department. The estimated cost is \$5,000.

Shelbourne Healthcare Development Group Wake County 36249.3960

This Project consists of the upgrade of the existing traffic signal on Regency Parkway at Elderlee Drive in Cary. The Department will review the traffic signal plans and inspect the traffic signal installation. The Developer shall reimburse the Department 100% of the actual cost of all work performed by the Department. The estimated cost is \$5,000.

G3 Properties, LLC Wake County 36249.3961

This Project consists of the upgrade of the traffic signal on US 64 at Liles Dean Lane. The Department will review the traffic signal plans and inspect the traffic signal installation. The Developer shall reimburse the Department 100% of the actual cost of all work performed by the Department. The estimated cost is \$5,000.

Trinity Group Investments Franklin County 36249.3965 This Project consists of the upgrade of the traffic signal on US 1 at Bert Winston Road and installation of a new traffic signal on US 1 at Northbound (U-Turn Movement). The Department will review the traffic signal plans and inspect the traffic signal installation. The Developer shall reimburse the Department 100% of the actual cost of all work performed by the Department. The estimated cost is \$7,500.

Division 8

Town of Aberdeen Moore County 36249.3879 This Agreement is to provide de-icing salt to the Municipality for the safe and efficient utilization of transportation systems. The Municipality shall reimburse the Department 100% of the actual cost of the material. The estimated reimbursement to the Department is \$93.73 per ton.

Division 10

The Silverman Group Cabarrus County U-4910B 40373.1.F3 40373.2.F2 40373.3.2 This Project consists of the construction of roadway improvements and the installation of traffic signals to facilitate traffic flow association with the Developer's proposed logistics warehouse site (SL 1000 Derita Road). The Developer shall reimburse the Department 100% of the Department's work. The estimated reimbursement is \$339,300.

Division 13

City of Asheville Buncombe County 47875 This Project consists of turn lane improvements from SR 3503 (Overlook Road) onto US 25 (Hendersonville Highway) and a right turn lane from US 25 (Hendersonville Highway) onto SR 3503 (Overlook Road). The Department shall perform the work. At the request of the Municipality, additional work by the Department will include bus shelter improvements. The Municipality shall reimburse the Department 100% for the additional work. The estimated reimbursement is \$2,200.

City of Asheville Buncombe County U-5190 45251.1.1 45251.2.1 45251.3.1 This Project consists of construction of sidewalk on New Leicester Highway from the city limits to Patton Avenue. This Supplemental Agreement modifies the Project funding source with no change in the amount of funding. The Department shall reimburse \$2,199,000 (80%) of eligible expenses from STP funds and \$705,000 (80%) from STP-DA funds allocation. The Municipality shall provide the 20% (\$726,000) non-federal match and all costs that exceed the total estimated cost of \$3,630,000.

City of Asheville Buncombe County U-5189 45250.3.1 This Project consists of construction of sidewalk along US 25 (Hendersonville Road) within the Asheville city limits from existing sidewalk near I-40 south to NC 146 (Long Shoals Road. This Supplemental Agreement is to extend the completion date for the Project to January 31, 2019, in lieu of May 30, 2018.

Division 14

Town of Lake Santeetlah Graham County 36249.3958 This Project consists of patching on various streets within the town limits. The Department shall perform the work. The Municipality shall reimburse the Department 100% for the work. The estimated reimbursement is \$10,470.

City of Hendersonville Henderson County 36249.3963 This Project consists of the installation of a Rectangular Rapid Flashing Beacon (RRFB) at the intersection of US 64 and Valley Street in Hendersonville. The Municipality shall reimburse the Department 100% for the work. The estimated reimbursement is \$14,000.

Approval of Municipal Street System Changes Deletions to the State Highway System

Division	County	Municipality	Road	Termini	Length
7	Alamance 2018_11_M001	City of Mebane	SR 2205; Burgess Road	To delete Burgess Road	0.140
10	Union 2018_11_M001	City of Monroe	SR 3668; Aeropointe Parkway	To delete Aeropointe Parkway	0.298
				Total Miles =	0.438

<u>No.</u>		Enacted Page No.
1	Preliminary Right of Way Plans	R - 1 & R - 2
2	Final Right of Way Plans	R - 3 & R - 4
3	Revisions of Final Right of Way Plans	R - 5 & R - 6
4	Conveyance ROW Residue (HB 501)	R - 7 - R - 9
5	Approval of Conveyance of Highway Right of Way Residues	R-10
6	Approval of Conveyance of Surplus Highway Right of Way	R-11
7	Approval of Revision in Control of Access	R-12
6	Advance Acquisition of Highway Right of Way	R - 13
7	Release of Interest	R - 14
8	Award of Contracts to Private Firms for Engineering Services ROW	R-15 – R-18

Preliminary Right of Way Plans

The Preliminary Right of Way Plans for the below projects, including Secondary Roads

and Industrial Access Roads, provide for the construction, design, drainage and control of

access as shown on the respective plans.

Based upon the recommendations of the Manager of the Right of Way Unit, the Board

finds that such rights of way as shown on these preliminary plans and drawings, including

existing public dedicated right of way, are for a public use and are necessary for the

construction of said projects.

The rights of way for the location, construction, relocation, and control of access of

highways embraced in the below projects shall be as shown in detail on the preliminary right of

ways plans and drawings for said projects on file in the Right of Way Branch in the Department

of Transportation in Raleigh.

The Board finds such right of way acquisition to be necessary and hereby authorizes the

Right of Way Branch to acquire right of way on the below projects either by negotiation or by

condemnation through the Attorney General's Office.

(Division 1)

Pasquotank County; I.D. No. U-5942; Project No. 45861.2.1:

Elizabeth City – Signal System (Utilities)

(Division 2)

Pitt County; I.D. No. B-4605; Project No. 38430.2.1:

Bridge No. 5 over Chicod Creek on SR 1777

Greene; I.D. No. R-5812; Project No. 46981.2.1:

US 13 Bypass from NC 58 (Kingold Boulevard) to NC 91

(Division 3)

Onslow County; I.D. No. U-4007E; Project No. 35008.3.8:

US 17 at NC 53 (Western Boulevard) and SR 1406 (Piney Green Road)

(Division 5)

Wake County; I.D. No. U-5302; Project No. 48000.2.1:

US 401 from South of SR 1006 (Old Stage Road) to South of SR 2538 (Mechanical

Boulevard) in Garner

Preliminary Right of Way Plans (continued)

(Division 8)

Moore County; I.D. No. U-5814; Project No. 44387.2.1:

US 15/501 / NC 211 from US 1 (Sandhills Boulevard) to Brucewood Road in Aberdeen and Southern Pines

Moore County; I.D. No. U-5815B; Project No. 54041.2.4:

US 1 (Sandhills Boulevard) from Knight Street in Aberdeen to Old US 1 in Southern Pines, SR 1112 (Roseland Road)

(Division 9)

Forsyth County; I.D. No. U-6003; Project No. 47138.2.1:

New Route from SR 1969 (Piney Grove Road) to NC 150 (North Main Street) in Kernersville

(Division 10)

Union County; I.D. No. W-5710K; Project No. 44856.2.11:

NC 200 (Lancaster Highway) and SR 1128 (McWhorter Road) – Tom Starnes Road

Mecklenburg County; I.D. No. C-5613H; Project No. 43735.2.12:

Intersection of SR 2112 (Lakeview Road) and SR 2110 (Reames Road) and Lake View Road from Beatties Ford Road to Reames Road in Charlotte

Union County; I.D. No. W-5710L; Project No. 44856.2.12

NC 16 (Providence Road) and Gray Byrum near Waxhaw

(Division 12)

Lincoln County; I.D. No. R-5712; Project No. 50208.2.1:

NC 16 Business at intersection of NC 16 Business and SR 1439 (Unity Church Road)/ SR 1387 (Triangle Circle)

(Division 13)

Burke County; I.D. No. I-5875; Project No. 53076.2.1:

I-40 at SR 1712 (Drexel Road)

Burke County; I.D. No. I-5874; Project No. 53075.2.1:

I-40 at SR 1142 (Jamestown Road) Exit 100

Burke County; I.D. No. I-5008; Project No. 41497.2.1:

I-40 at SR 1734 / SR 1826 (Exit 111)

Final Right of Way Plans

Right of way acquisition in accordance with the preliminary right of way plans on file in the Right of Way Unit has been determined to be necessary for public use and was authorized by the Board. Certain changes in the right of way have necessitated alteration of the preliminary right of way plans. Final plans have been prepared and provide for the construction, design, drainage and control of access for these projects. The Board finds that such rights of way and control of access as shown on the final plans are for a public use and are necessary for construction. The sections of roads which were shown on the preliminary plans as sections of roads to be abandoned are hereby abandoned and removed from the State Highway System for Maintenance upon the completion and acceptance of the project.

The rights of way for the location, design and construction of highways embraced in the following projects shall be as shown in detail on the final plans for said projects as follows:

(Division 2)

Project No. 45834.2.2; Pitt County; I.D. No. U-5606:

Paving, drainage, grading, signals and retaining walls on SR 1598 / SR 1620 (Dickinson Ave) from NC 11 (Memorial Dr) to SR 1610 (Reade Circle) with the right of way indicated upon the final plans for said project.

(Division 3)

Project No. 40238.2.4; New Hanover County; I.D. No. U-4902D:

Grading, drainage, paving and signals in Wilmington – US 17 Business (Market Street) from SR 1403 (Middle Sound Loop Road) to SR 2290 (Mendenhall Drive) / SR 2734 (Marsh Oaks Drive) with the right of way indicated upon the final plans for said project.

Project No. 50139.2.1; Onslow County; I.D. No. W-5602:

Drainage, paving and grading on NC 172 Camp Lejeune Gate to NC 210. Convert two lane roadway to three lane roadway with a two-way left turn lane with the right of way indicated upon the final plans for said project.

(Division 5/7)

Project No. 38664.2.FD1; Durham/Orange Counties; I.D. No. EB-4707A:

Drainage, paving and grading on SR 1838 / SR 2220 (Old Durham Road) from US 15 / US 501 in Orange County to SR 1113 (Pope Road) in Durham County with the right of way indicated upon the final plans for said project.

Final Right of Way Plans (continued)

(Division 11)

Project No. 46103.2.1; Alleghany County; I.D. No. B-5388:

Drainage, paving, grading and structure on Bridge No. 21 over Little River on NC 18 with the right of way indicated upon the final plans for said project.

(Division 13)

Project No. 50225.2.1; Rutherford County; I.D. No. U-5833:

Grading, drainage, paving, signals and retaining wall on SR 2241 (Oak Street) from SR 2159 (Pine Ridge Road) to US 74 with the right of way indicated upon the final plans for said project.

(Division 14)

Project No. 50231.2.1; Henderson County; I.D. No. U-5840:

Drainage, Paving and grading on SR 1547 (Old Airport Road) from US 25 to Mills Gap Road. Widen Roadway with the right of way indicated upon the final plans for said project.

Revisions of the Final Right of Way Plans

Right of way acquisition in accordance with the final right of way plans for the following projects has been determined to be necessary and authorized by the Board. Plans are on file at the Office of the Secretary to the Board of Transportation as an addendum to the minutes of the meetings hereinafter indicated.

Certain changes in right of way, construction and drainage easements, and control of access have been necessitated by alterations in the construction plans of these projects.

Amended plan sheets for these projects have been prepared which provide for changes of certain right of way areas, construction and drainage easements and control of access.

The Board finds that the revised areas of right of way, construction and drainage easements and control of access, as shown on the amended plan sheets hereinafter set out, are for a public purpose and are necessary for the construction of projects.

The right of way, construction and drainage easements and control of access are hereby revised as shown on the plan sheets incorporated herein as an addendum, said projects, date of original final approval, and revised right of way, easements and access being as follows:

(Division 3)

Project No. 40191.2.1; I.D. No. U-4751; New Hanover County:

Final Right of Way plans approved on the minutes of the October 5, 2017 Board of Transportation Meeting. Revised additional right of way, easements or control of access shown on plan sheet(s) 6 as presented at the December 6, 2018 Board of Transportation Meeting.

(Division 4)

Project No. 39930.2.2; I.D. No. U-4762; Edgecombe County:

Final Right of Way plans approved on the minutes of the March 8, 2018 Board of Transportation Meeting. Revised additional right of way, easements or control of access shown on plan sheet(s) 4 & 5 as presented at the December 6,2018 Board of Transportation Meeting.

(Division 5)

Project No. 34745.2.8; I.D. No. U-0071; Durham County:

Final Right of Way plans approved on the minutes of the November 6, 2014 Board of Transportation Meeting. Revised additional right of way, easements or control of access shown on plan sheet(s) 6 as presented at the December 6,2018 Board of Transportation Meeting.

Revisions of the Final Right of Way Plans (continued)

(Division 12)

Project No. 34522.2.FR6; I.D. No. R-3100A; Catawba County:

Final Right of Way plans approved on the minutes of the April 6, 2017 Board of Transportation Meeting. Revised additional right of way, easements or control of access shown on plan sheet(s) 15 as presented at the December 6,2018 Board of Transportation Meeting.

Approval of Conveyance of Highway Right of Way Residues by Real Estate Agent and/ or Auctioneer per House Bill 501 Pilot Program

It is hereby resolved, based upon the recommendation of the Manager of the Right of Way Unit, that the following highway right of way conveyances are approved:

(Division 2)

Project 34440.2.6, R2510B Parcel 013, US 17 from south of SR 1149 Price Road and US 17 to north of SR 1509 Springs Road Beaufort County

Conveyance of an approximate 2.289-acre landlocked B-class residue area to Saravanan Bala for the highest offer amount of **\$2,500.00**; commission \$200.00

Project 34440.2., R-2510A Parcel 063, US 17 from south of SR 1127 Possum Track Road to SR 1149 Price Road Beaufort County

Conveyance of an approximate 0.348-acre landlocked C-class residue area to Saravanan Bala for the highest offer amount of **\$2,000.00**; commission \$160.00

Project 34440.2.6, R-2510A Parcel 108, US 17 from south of SR 1127 Possum Track Road to SR 1149 Price Road Beaufort County

Conveyance of an approximate 0.576-acre landlocked C-class residue area to Saravanan Bala for the highest offer amount of **\$2,500.00**; commission \$200.00

(Division 4)

Project 34459.2.7, R-2552C Parcel 016-018 US 70 Clayton Bypass from east of SR 1560 to US 70 east of Clayton Johnston County

Conveyance of an approximate 0.791-acre landlocked B-class residue area to Neptali Dominguez and Veronica Martinez for the highest offer amount of **\$10,000.00**; commission \$600.00

Project 34363.2.8, R-1030D Parcel 006, US 117 Bypass from south of US 301 to US 264 Bypass Wilson County

Conveyance of an approximate 0.640-acre landlocked C-class residue area to Wilson Mini Storage, LLC for the highest offer amount of **\$2,000.00**; commission \$120.00

Project 34459.2.5, R-2552B Parcel 014, US 70 Clayton Bypass from east of NC 42 to east of SR 1560 Ranch Road Johnston County

Conveyance of an approximate 1.090-acre A-class residue area to Steven Cogar for the highest offer amount of **\$22,000.00**; commission \$1,320.00

Approval of Conveyance of Highway Right of Way Residues by Real Estate Agent and/ or Auctioneer per House Bill 501 Pilot Program (continued)

(Division 4) (continued)

Project 8.1330504, R-1030BA Parcel 015, US 117 Bypass from south of SR 1002 to south of SR 1342

Wayne County

Conveyance of an approximate 24.040-acre landlocked B-class residue area to Janet L Thomas for the highest offer amount of **\$5,000.00**; commission \$300.00

(Division 6)

Project 34866.2.2, U-2810B Parcel 063, SR 1003 Camden Road from NC 162 Hope Mills Bypass to east of Oakland Ave.

Cumberland County

Conveyance of an approximate 0.110-acre landlocked C-class residue area to Everett Johnson for the highest offer amount of **\$150.00**; commission \$15.00

Project 34886.2.2, X-2000C Parcels 031 & 032, US 24 extension Fayetteville Outer Loop from east of NC 87/NC 210 to west of US 401 Cumberland County

Conveyance of an approximate combined 0.570-acre consisting of a landlocked B-class and a landlocked C-class residue area to Jimmy Santos for the highest offer amount of \$1,550.00; commission \$155.00

Project 34994.2.2, U-3849 Parcel 058, SR 1363 Elk Road from SR 1132 Legion Road to US 301/I-95 Business

Cumberland County

Conveyance of an approximate 0.127-acre landlocked B-class residue area to John Darrah for the highest offer amount of **\$800.00**; commission \$80.00

Project 34866.2.2, U-2810B Parcel 069, SR 1003 Camden Road from NC 162 Hope Mills Bypass to east of Oakland Ave.

Cumberland County

Conveyance of an approximate 0.540-acre landlocked C-class residue area to Melissa Brown for the highest offer amount of **\$7.50**; commission \$0.75

Project 34866.2.2, U-2810B Parcel 029, SR 1003 Camden Road from NC 162 Hope Mills Bypass to east of Oakland Ave.

Cumberland County

Conveyance of an approximate 0.113-acre landlocked C-class residue area to Jimmy Santos for the highest offer amount of **\$130.00**; commission \$13.00

Approval of Conveyance of Highway Right of Way Residues by Real Estate Agent and/ or Auctioneer per House Bill 501 Pilot Program (continued)

(Division 7)

Project 8.2493501, B-2834 Parcel 003, Bridge #101 over Horsepen Creek on SR 2182

Guilford County

Conveyance of an approximate 2.390-acre A-class residue area to Stephen Boskovic for the highest offer amount of \$10,000.00; commission \$600.00

(Division 12)

Project 34517.2.2, R-2911A Parcel 049, US 70 from SR 2318 near Statesville to the **Rowan County line**

Iredell County

Conveyance of an approximate 0.168-acre landlocked C-class residue area to Joshua Nowlin for the highest offer amount of **\$113.00**; commission \$13.00

Project 8.1821403, R-1017AB Parcel 081, US 64/NC 90 from west of the Alexander County line to west of I-40 at Statesville **Iredell County**

Conveyance of an approximate 0.430-acre landlocked C-class residue area to Joshua Nowlin for the highest offer amount of \$270.00; commission \$27.00

Project 34517.2.2, R-2911A Parcels 093 & 094, US 70 from SR 2318 near Statesville to the Rowan County line

Iredell County

Conveyance of an approximate 2.584-acre landlocked B-class residue area to Michael Sullivan for the highest offer amount of **\$8,673.00**; commission \$867.30

Project 34517.2.2, R-2911A Parcel 026, US 70 from SR 2318 near Statesville to the **Rowan County line**

Iredell County

Conveyance of an approximate 0.970-acre landlocked C-class residue area to Michael Sullivan for the highest offer amount of **\$1,628.00**; commission \$162.80

Project 34517.2.2, R-2911A Parcel 062, US 70 from SR 2318 near Statesville to the **Rowan County line**

Iredell County

Conveyance of an approximate 1.088-acre landlocked B-class residue area to Hammad Raza for the highest offer amount of \$2,250.00; commission \$225.00

Project 34517.2.2, R-2911A Parcel 020, US 70 from SR 2318 near Statesville to the **Rowan County line**

Iredell County

Conveyance of an approximate 1.006-acre landlocked B-class residue area to Hammad Raza for the highest offer amount of **\$7,600.00**; commission \$760.00

CONVEYANCE ROW RESIDUE (HB 501) 19 PROJECT(S)

\$ 79,171.50

Approval of Conveyance of Highway Right of Way Residues

It is hereby resolved, based upon the recommendation of the Manager of the Right of

Way Unit, that the following highway right of way conveyances are approved:

(Division 7)

Project 34802.2.3, Parcels U-2412B 080, 081, 082, SR 1486/ SR 1421 (Greensboro/ High Point Road) from SR 4228 (Vickrey Chapel Road) to SR 1424 (Hilltop Road) Guilford County

Conveyance of an approximate 0.194-acre residue area to G.L. Wilson Building Company for the high bid amount of \$2,500.00.

(Division 9)

Project 40278.2.1, U-4909 024, SR 2643 (Union Cross Road) Forsyth County

Conveyance of an approximate 0.346-acre residue area to Mark Franklin Icenhower for the high bid amount of \$10,000.00.

(Division 10)

Project 8.U671619, Parcel 922, I-485 (Charlotte Outer Loop) from South of NC 218 to North of NC 51

Mecklenburg County

Conveyance of an approximate 1.560-acre residue area to the Town of Mint Hill for no monetary consideration. The Town of Mint Hill intends to use this property for the expansion of their Veteran's Memorial Park. If the land use changes to anything other than for the park's use, the property shall revert back to the Department. If any portion of the property is needed for future transportation uses, the Town of Mint Hill will convey back the Department the portion needed for transportation uses at no cost.

CONVEYANCE ROW RESIDUE

3 PROJECT(S)

\$ 12,500.00

Approval of Conveyance of Surplus Highway Right of Way

It is hereby resolved, based upon the recommendation of the Manager of the Right of

Way Unit that the following highway right of way conveyances are approved:

(Division 10)

Project 8.1636613, SR 2623 (Trailer Drive) and SR 2635 Mecklenburg County

Abandonment of an approximate 0.385-acre permanent easement area to C.A.T. Industrial Properties, LLC for no monetary consideration.

Approval of Revision in Control of Access

It is hereby resolved, based upon the recommendation of the Manager of the Right of

Way Unit that the following highway right of way conveyances are approved:

(Division 7)

Project 8.1500602, Parcel U-2003B 007, US 15-501 (Fordham Blvd) at SR 1902 (Manning Drive) in Chapel Hill Orange County

Grant of a revision in the existing control of access to the University of North Carolina for an approximate 130-foot break on US 15-501 (Fordham Blvd) at SR 1902 (Manning Drive) in Chapel Hill for no monetary consideration.

Advance Acquisition of Highway Right of Way

Upon recommendation of the Manager of the Right of Way Unit, the Board has been requested to authorize the acquisition of the following properties through negotiation or condemnation for purposes of highway construction in order to prevent undue hardship on property owners or to protect the right of way corridor from development prior to regular project approval. The Board finds such acquisitions to be necessary, and hereby authorizes the Right of Way Branch to acquire said properties either by negotiation or by condemnation through the Office of the Attorney General.

Division 5

Property of Capital Properties of Raleigh II, LLC I.D. No. U-5825, Parcel #903 WBS 44396.1.1, F. A. Project N/A, County of Wake

Division 8

Property of Joseph R. Cothran I.D. No. R-5709, Parcel #900 WBS 50205.1.1, F. A. Project N/A, County of Hoke/Moore

Division 9

Property of Busick Brothers Masonry, Inc. (Williams Printing, Inc. Tenant) I.D. No. U-5899, Parcel 900 WBS 44689.1.1, F. A. Project N/A County of Forsyth

Release of Interest to Morehead Street Investors, LLC

It is hereby resolved, based upon the recommendation of the Manager of the Right of Way Unit that the following highway right of way conveyances are approved:

(Division 10)

The Department's Rail Division has been requested by Morehead Street Investors, LLC to Quitclaim any interest the Department may have acquired in the original Right of Way of Piedmont and Northern Co. Railroad as the tracts were originally located near West Hill Street in Charlotte, Mecklenburg County. Since there is no record of any conveyance to the Department from Piedmont and Northern Co. Railroad in the Mecklenburg County Registry, the Department is seeking authority to Quitclaim any interest it may have acquired to Morehead Street Investors, LLC. This is also to request authority for Manager of Right of Way to execute appropriate instrument.

Award of Contracts to Private Firms for Engineering Services Right of Way Branch

STATEWIDE:

After careful evaluation of the workload and schedules of the work that can be accomplished by our staff, it was determined necessary to employ private firms to perform asbestos inspections, abatement, and structure clearings for our Department to obligate available funds. Our staff was authorized to proceed with the actions required to employ private firms in accordance with the rules and regulations adopted by the Board on April 7, 2005.

STATEWIDE

(1) Projects: Various

Firm: 4 Seasons Site & Demolition Inc., Wilmington, NC

Engineering Fee: \$3,000,000.00

DBE Utilization: 0%

(2) Projects: Various

Firm: A1 Consulting Group, Inc., Morrisville, NC

Engineering Fee: \$3,000,000.00

DBE Utilization: 100%

(3) Projects: Various

Firm: Abatemaster, Inc., Winston-Salem, NC

Engineering Fee: \$3,000,000.00

DBE Utilization: 100%

(4) Projects: Various

Firm: Abatement Technology and Construction Solutions,

Tobaccoville, NC

Engineering Fee: \$3,000,000.00

DBE Utilization: 0%

(5) Projects: Various

Firm: Carolina Construction Worx, Inc., Raleigh, NC

Engineering Fee: \$3,000,000.00

DBE Utilization: 0%

(6) Projects: Various

Firm: Carolina Envirotech Inc., Mooresville, NC

Engineering Fee: \$3,000,000.00

DBE Utilization: 0%

Award of Contracts to Private Firms for Engineering Services Right of Way Branch (continued)

(7) Projects: Various

Firm: Clement Construction Corporation,

Winston-Salem, NC

Engineering Fee: \$3,000,000.00

DBE Utilization: 100%

(8) Projects: Various

Firm: Contaminant Control, Inc., Fayetteville, NC

Engineering Fee: \$3,000,000.00

DBE Utilization: 0%

(9) Projects: Various

Firm: D.H. Griffin Wrecking Co., Inc., Greensboro, NC

Engineering Fee: \$3,000,000.00

DBE Utilization: 0%

(10) Projects: Various

Firm: Double D Trucking, Inc., Winston-Salem, NC

Engineering Fee: \$3,000,000.00

DBE Utilization: 100%

(11) Projects: Various

Firm: Elevated Environmental Corporation, Reidsville, NC

Engineering Fee: \$3,000,000.00

DBE Utilization: 0%

(12) Projects: Various

Firm: Enpuricon, Inc., Apex, NC

Engineering Fee: \$3,000,000.00

DBE Utilization: 0%

(13) Projects: Various

Firm: High Point Builders, LLC., Archdale, NC

Engineering Fee: \$3,000,000.00

DBE Utilization: 0%

(14) Projects: Various

Firm: Janezic Building Group, LLC., Raleigh, NC

Engineering Fee: \$3,000,000.00

DBE Utilization: 0%

Award of Contracts to Private Firms for Engineering Services Right of Way Branch (continued)

(15) Projects: Various

Firm: KTF Contractor Services, LLC., Winston-Salem, NC

Engineering Fee: \$3,000,000.00

DBE Utilization: 0%

(16) Projects: Various

Firm: M.B.H Enterprises, Inc., Rural Hall, NC

Engineering Fee: \$3,000,000.00

DBE Utilization: 0%

(17) Projects: Various

Firm: Marley Trucking & Demolition, Inc., Asheboro, NC

Engineering Fee: \$3,000,000.00

DBE Utilization: 100%

(18) Projects: Various

Firm: Mitch Contracting Company, Inc., Fairview, NC

Engineering Fee: \$3,000,000.00

DBE Utilization: 0%

(19) Projects: Various

Firm: Nehemiah Builders, Inc., Raleigh, NC

Engineering Fee: \$3,000,000.00

DBE Utilization: 100%

(20) Projects: Various

Firm: NEO Corporation, Canton, NC

Engineering Fee: \$3,000,000.00

DBE Utilization: 0%

(21) Projects: Various

Firm: Premier Design Builders, Inc., Kernersville, NC

Engineering Fee: \$3,000,000.00

DBE Utilization: 100%

(22) Projects: Various

Firm: T & T Abatement, Toast, NC

Engineering Fee: \$3,000,000.00

DBE Utilization: 100%

Award of Contracts to Private Firms for Engineering Services Right of Way Branch (continued)

(23) Projects: Various

Firm: Tierney Commercial Construction, LLC.,

Greenville, NC

Engineering Fee: \$3,000,000.00

DBE Utilization: 0%

(24) Projects: Various

Firm: Vistabution, LLC, Raleigh, NC

Engineering Fee: \$3,000,000.00

DBE Utilization: 100%

(25) Projects: Various

Firm: W & W Trucking & Demolition Services, LLC.,

Winston-Salem, NC

Engineering Fee: \$3,000,000.00

DBE Utilization: 100%

(26) Projects: Various

Firm: W.C. Black and Sons, Inc., Charlotte, NC

Engineering Fee: \$3,000,000.00

DBE Utilization: 0%

APPROVAL OF CONTRACTS PRIVATE FIRMS 26 PROJECTS \$78,000,000.00

R-ITEM SUMMARY 80 PROJECT(S) TOTAL:\$ 78,091,671.50

NORTH CAROLINA BOARD OF TRANSPORTATION RECOMMENDED SUPPLEMENTAL ALLOCATION OF HIGHWAY MAINTENANCE APPROPRIATIONS FISCAL YEAR 2018-2019

There will be no Item S submitted to the Board for approval at the December 2018 Board meeting.

November 19, 2018

٠,

MEMORANDUM TO: Board of Transportation

FROM: Transportation Planning Division

SUBJECT: Submission of the Martin County Comprehensive Transportation Plan for

Mutual Adoption by the Board of Transportation

The Transportation Planning Division has worked cooperatively with the Martin County on the development of a Comprehensive Transportation Plan (CTP). The plan was adopted by Martin County on July 11, 2018, the Town of Bear Grass on April 12, 2018, the Town of Everetts on June 7, 2018, the Town of Hamilton on May 3, 2018, the Town of Hassell on June 12, 2018, the Town of Jamesville on May 14, 2018, the Town of Oak City on May 7, 2018, the Town of Parmele on May 1, 2018, the Town of Robersonville on May 8, 2018, and the Town of Williamston on May 7, 2018. It was endorsed by the Mid-East RPO on October 8, 2018.

The plan is based on an analysis of existing and projected travel and land use, public involvement and field investigations of recommended improvements. It is located on the web at:

https://connect.ncdot.gov/projects/planning/Pages/CTP-Details.aspx?study_id=Martin County

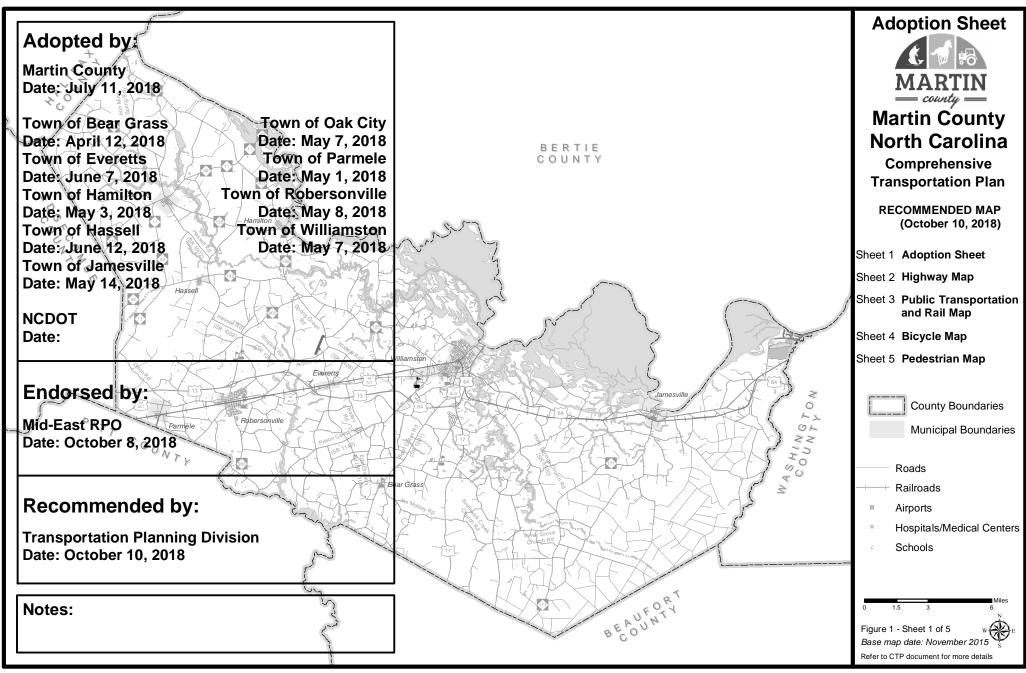
The Transportation Planning Division recommends the mutual adoption of the Martin County Comprehensive Transportation Plan as shown on the attached map, with a recommendation date of October 10, 2018.

Sincerely.

Jamal Alavi, P.E.

Director, Transportation Planning Division

Attachment



NORTH CAROLINA BOARD OF TRANSPORTATION

There will be no Item V submitted to the Board for approval at the December 5-6, 2018, Board meeting.



RESOLUTION FOR DR. THOMAS M. McNISH

WHEREAS, Dr. Thomas M. McNish and his family have long had ties to Macon County, North Carolina; and

WHEREAS, Dr. McNish distinguished himself as a pilot in the United States Air Force during the Vietnam War by having flow 45 combat missions before being shot down over North Vietnam and being taken prison of war in 1966; and

WHEREAS, Dr. McNish's internment as a prisoner of war lasted six and one-half years before he was repatriated during Operation Homecoming on March 4, 1973; and

WHEREAS, Dr. McNish's bravery in combat earned him numerous medals including the Silver Star with two oak leaf clusters, the Legion of Merit, the Distinguished Flying Cross, the Bronze Star with "V" device for valor, the Meritorious Service Medal, the Air Medal with four oak leaf clusters, the Air Force Commendation Medal, the Air Force Achievement Medal, the Presidential Unit Citation, the Purple Heart with one oak leaf cluster, the Prisoner of War Medal, the Distinguished Unit Citation, the Vietnam Cross of Gallantry and the Vietnam Service Medal with fifteen campaign stars; and

WHEREAS, Dr. McNish, having survived his ordeal as a prisoner of war, returned to the United States and completed medial school at Emory University School of medicine in 1978; and

WHEREAS, Dr. McNish has had a distinguished career in the United States Air force as hospital commander, aviation accident investigator and has advanced the science of G-force effects on flight crew members; and

WHEREAS, Dr. McNish's life contributions exemplify the United States Air Force's motto of: "Integrity First, Service Before Self, and Excellence in All We Do"; and

WHEREAS, dedicating a portion of the Wayah Road in Macon County in the vicinity of Dr. McNish's family home place located upon Wayah Road would be a small token of appreciation for a man who has served our nation so admirably; and

WHEREAS, the Macon County Board of Commissioners desires to honor Dr. Thomas M. McNish for his sacrifice, bravery, fortitude, service and dedication to his country and his community.

NOW, THEREFORE, BE IT RESOLVED:

That the North Carolina Board of Transportation names a section of Wayah Road (SR-1310) from Old Murphy Road (SR-1442) to approximately five miles west as the *Colonel Thomas M McNish MD Highway*.

That appropriate signs will be erected at a suitable time.

Adopted this the 6th day of December 2018 by the North Carolina Board of Transportation.

Muchael 5. Zax
Chairman 7430

Secretary of Transportation



RESOLUTION FOR I. DOUGLAS GALYON

WHEREAS, I. Douglas Galyon has been a resident of the City of Greensboro and Guildford County since 1943 and graduated from Greensboro Senior High School in 1948; and

WHEREAS, Mr. Galyon attended Duke University and graduated Guildford College in 1953; and

WHEREAS, Mr. Galyon is a veteran of the United States Marin Corps; and

WHEREAS, Mr. Galyon has served and led in over 40 civic organizations that fostered the economic opportunities and the well-being of the citizens of the City of Greensboro, Guildford County and the State of North Carolina; and

WHEREAS, Mr. Galyon has served on both the Greensboro City Council and the Guildford County Board of Commissioners; and

WHEREAS, Mr. Galyon served 17 years on the North Carolina Board of Transportation, nine of which he served as Chairman; and

WHEREAS, Mr. Galyon promoted environmental responsible development as a leader in the community and leader of the State Board of Transportation; and

WHEREAS, Mr. Galyon has received multiple awards and honorary designations by the civic organizations he has served over the years for his contributions to Greensboro, Guildford County and North Carolina; and

WHEREAS, Mr. Galyon is a member of the North Carolina Order of the Long Leaf Pine and exemplifies the toast of the Old North State; and

WHEREAS, the City Council of Greensboro requests to name a section of the Greensboro Urban Loop after J. Douglas Galyon.

NOW, THEREFORE, BE IT RESOLVED:

That the North Carolina Board of Transportation names a section of I-840 from Joseph M Bryan Boulevard (I-73) to Battleground Avenue (US-220) as the J. Douglas Galyon Freeway.

That appropriate signs will be erected at a suitable time.

Adopted this the 6th day of December 2018 by the North Carolina Board of Transportation.

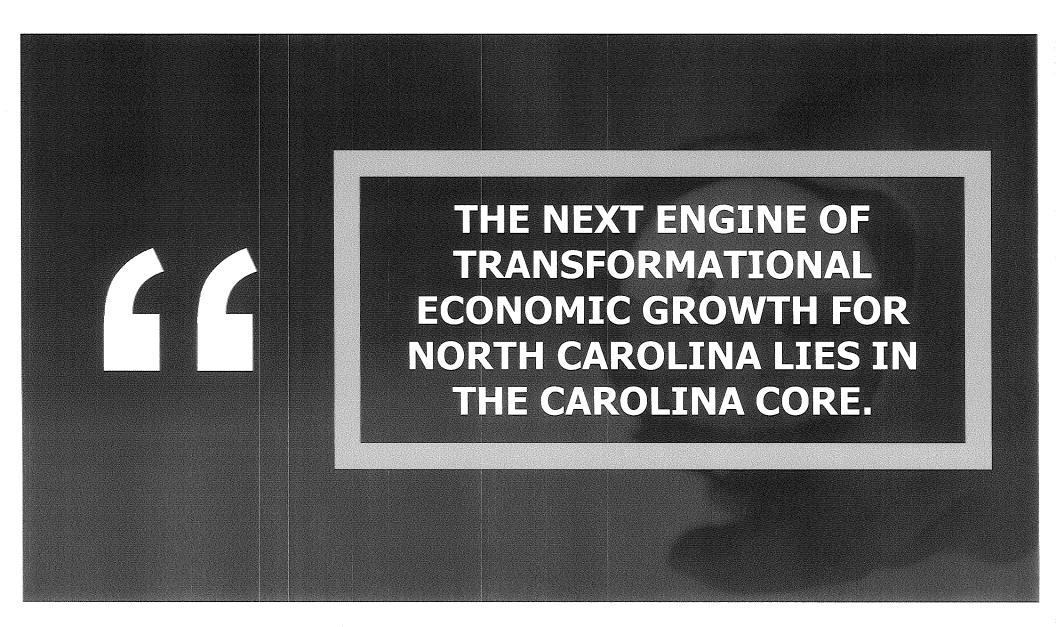
muchael 5. Chairman


cretary of Transportation

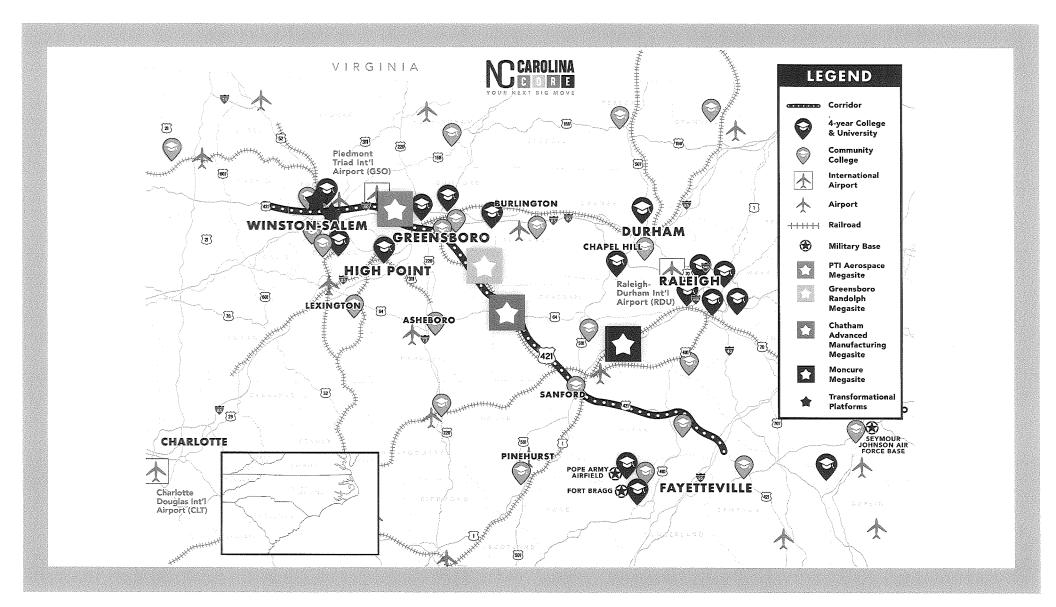
CAROLINA CAROLINA CAROLINA CAROLINA POUR NEXT BIG MOVE

nccarolinacore.com

#CarolinaCore








COMPETITIVE ASSETS Infrastructure Workforce Sites Leadership


STRATEGIC PRIORITIES **Industry Focus** Talent Alignment Branding + A Win for One Marketing is a Win for All







Financial Services



TALENT ALIGNMENT

GROWING, SKILLED WORKFORCE

100,000 COLLEGE STUDENTS

EDUCATIONAL ATTAINMENT

1,600

SECTOR TRAINING PROGRAMS

25,000
DEGREES & CREDENTIALS





A WIN FOR ONE IS A WIN FOR ALL

Workforce
Infrastructure
Sites
Leadership
Industry Focus
Talent Alignment
Branding/Marketing

CAROLINA
U G O R E
Y O U R N E X T B I G M O V E

WIN



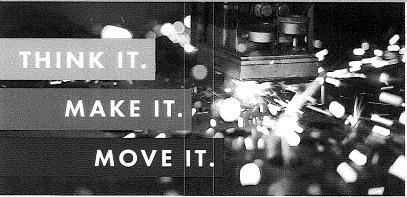
SIGNIFICANT MOMENTUM

2,500+ NEW JOBS SINCE AUGUST 2018

GOAL

50,000+ NEW JOBS BY 2038





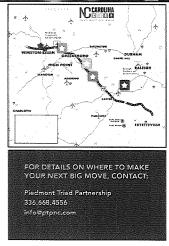
YOUR NEXT BIG MOVE

We are a corridor between Winston-Salem and Fayetteville at the heart of North Carolina with four new megasites of 7,200 acres of certified land that offer advanced manufacturers room to grow, as well as many other industrial sites, urban research parks and mixed-use developments.

We are ready for the future with a skilled workforce born of a rich manufacturing heritage and fueled by the innovation mindset of more than 30 colleges and universities in the region.


We are in the middle of a state that is consistently ranked as one of the best places to do business in the nation with low costs, competitive incentives and first-rate infrastructure to access the world.


WE ARE THE CAROLINA CORE.





CAROLINA
COR O RE
YOUR NEXT BIG MOVE





PROUD TO BE PART OF THE

CAROLINA C O R E

NCCAROLINACORE.COM

YOU ARE ENTERING A PROUD PART OF THE


CAROLINA G G R E

NCCAROLINACORE.COM

NCDOT + The Carolina Core Delivering on the Vision!

Priorities

- Highway Signage
- Interstate Designation
- Smart Highway
- Site Development and Interchange Support:
 - PTI Airport
 - > Greensboro-Randolph Megasite
 - Chatham Megasite
 - Moncure Megasite
 - Whitaker Park



GAROLINA CGORE THANK YOU #CarolinaCore



NORTH CAROLINA

Department of Transportation



















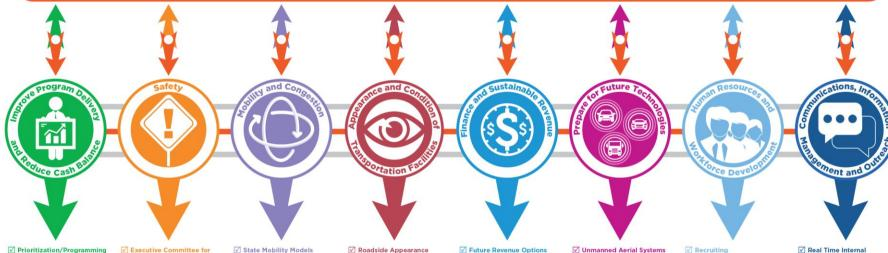
Project Delivery

Chris Werner, Director, Technical Services Division December 6, 2018

NCDOT Priorities and Work Groups

Better Transportation Service for North Carolina

Our Mission: Connecting people, products and places safely and efficiently with customer focus, accountability and environmental sensitivity to enhance the economy and vitality of North Carolina.

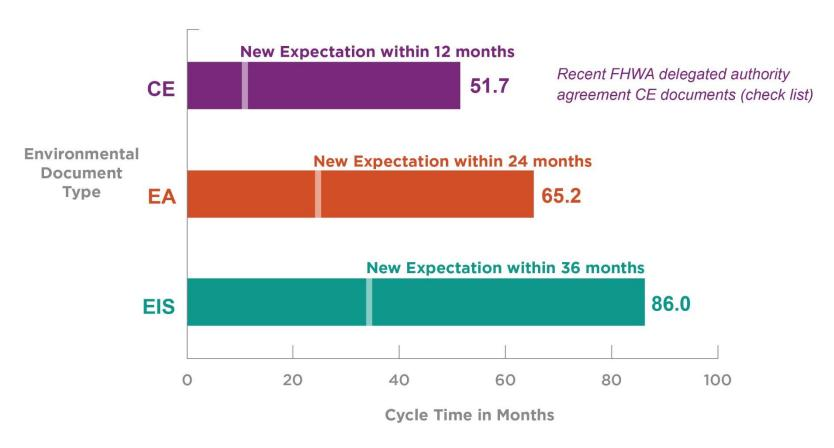


- Scoping, Scheduling
- **☑** Project Development
- ☑ Procurements
- ☑ Right-of-Way
- ✓ Operations and Maintenance
- Revenue and Cash Model
- **☑** Executive Committee for
- ✓ Vision Zero
- ☑ Technology Pilots
- ✓ Planning and Policy
- Highway Safety
 - Rural Mobility and Economic Development
 - Mobility Modernization Fund Implementation
 - ✓ Mobility Performance Data
- - ✓ Bridge and Structures
 - ☑ Pavements; Signals/ITS
 - - Budgeting and Performance Plans
- ✓ Future Revenue Options for Sustained Transportation
- - ☑ Debt Capacity Instruments
- ☑ Connected and Automated Vehicle Policy
- ☑ Connected and Automated Vehicle Infrastructure and Data
- ✓ Industry Technology **Advisory Group**
- ☑ University Center for Transportation Innovation
- ☑ Decision Support and Operations Control Data, Integration, Infrastructure. and Analysis Systems Technology

- **☑** Small Business Development
- ☑ Benefits/Compensation Reform and Modernization
- ✓ Scholarships/Internships/ Apprenticeships
- Performance Measures and Dashboarding
- ✓ Real Time External Performance Measure and Dashboarding
- ✓ External Communications and Outreach of DOT Services—Planning Project Development. Construction, Operation, All Hazard Response, Transportation Permits. Vehicle and Driver Services
- ☑ Real Time Data Collection, Analysis, Storage, and Reporting Across all Modes, Units, Facilities and Operations to Obtain and Sustain Full Time Situational Awareness

7450

Discoveries and Expectations



(CE) Categorical exclusion

(EA) Environmental assessments

(EIS) Environmental impact statement

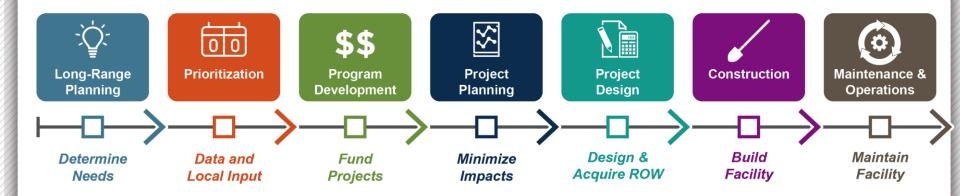
Need for Improved Program Delivery

Disruptions and challenges:

- State/Federal expectations
- Staffing
- Department Reorganization
- STI
- Innovation and Technology
- Accountability
- Secretary's expectations

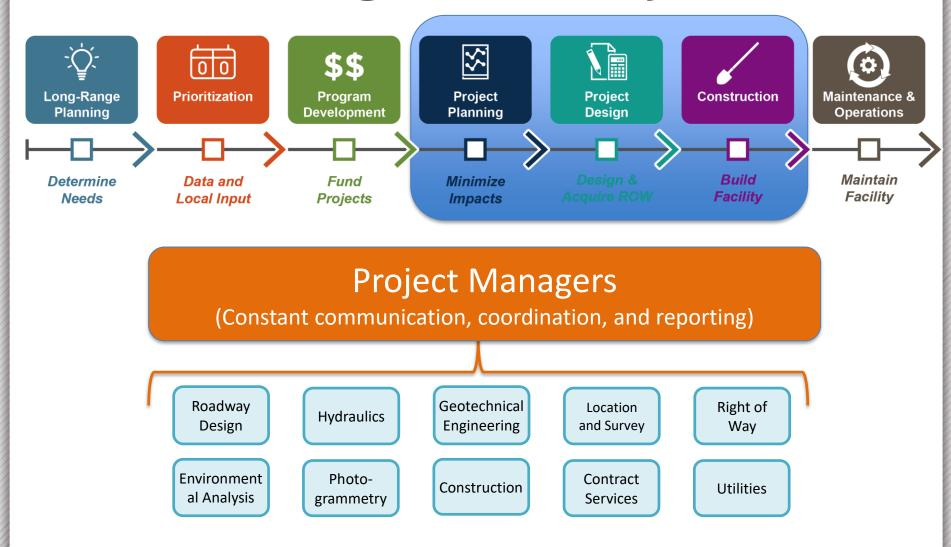
7452

Program Delivery

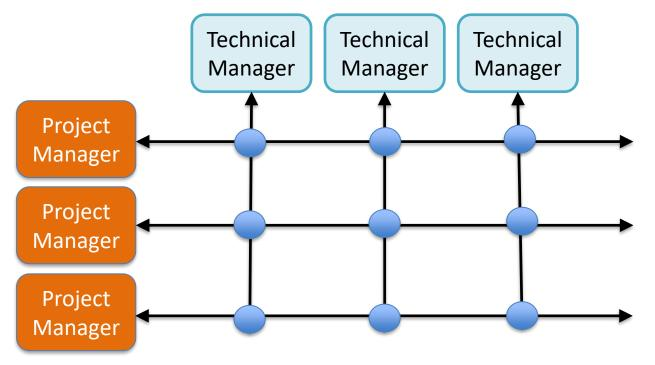


7453

Program Delivery

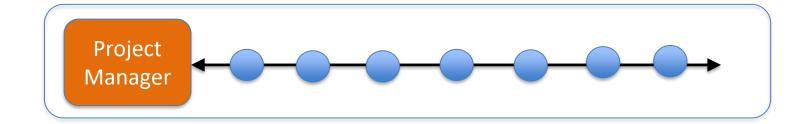


Project Management Unit and Matrix Organization



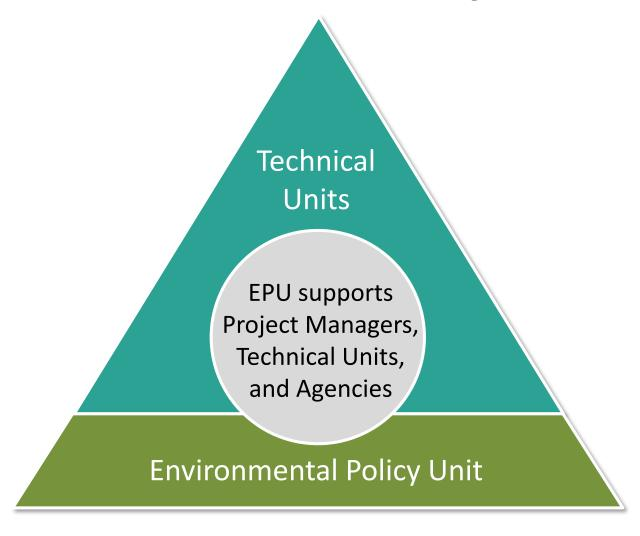
- Project Manager focused on scope, schedule, budget, quality
- Technical Manager provides technical staff for project team
- OREPTE SENTE A TEAM MEMBER FROM a Technical Unit assigned to a project

Project Team

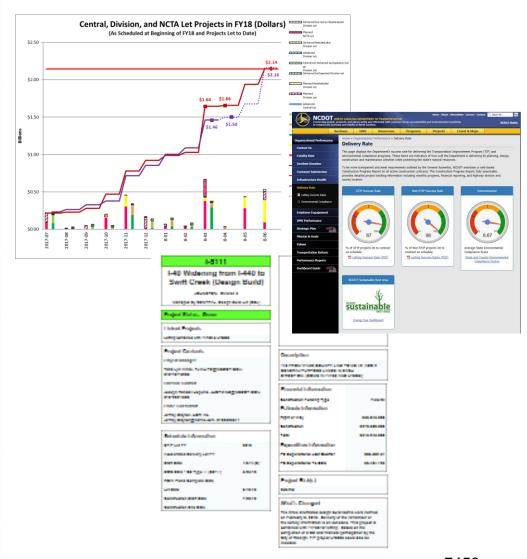


- Project Manager leads the Team, coordinates technical studies and responsible for project decisions
- Team members are specialists in engineering, environmental and other areas
- Consultants support project managers and technical units
- OREPresents a team member from a Techpigal Unit assigned to a project

Environmental Policy Unit



Reviews, Oversight, and Controls



- Internal
 - Focus on program delivery
 - Constant status review scope, schedule and budget
 - Opportunity to accelerate projects
 - Involvement at all levels
 - Systematic
- External
 - Legislative requirements

Integrated Project Delivery (IPD)

The efficient delivery of projects

- within our new organizational structure
- using newly defined roles and responsibilities
- based on
 - existing requirements
 - updated processes
 - guidance of best business practices

Why IPD?

- Types of project have changed due to STI
- Project Manager role & matrix organization
- Guidance documents out of date
- Increased use of consultants
- Federal desire to deliver projects
- Secretary's expectations to deliver projects
- Integrate long-range planning to environmental documentation phase

Our Approach to IPD

- Working with nationally recognized experts
- Document and evaluate existing business practices
- Research and assess best practices across the country
- Identify strategic opportunities for improvement
- Develop an implementation plan
- Support implementation activities



Associated Initiatives



7462

Contact Information

Christopher M. Werner, PE
Director of Technical Services
NC Department of Transportation

919 707 2540 office cmwerner@ncdot.gov

Supplemental Information for the Board

What is NEPA?

- National Environmental Policy Act of 1969
- Requires <u>federal agencies</u> to take a <u>hard look</u> at the human and natural resource <u>impacts of their actions</u>
- Types of NEPA Documentation
 - Categorical Exclusion (CE)minor actions with minimal impacts
 - Environmental Assessment (EA)
 projects with unknown impacts that require a closer look
 - Environmental Impact Statement (EIS)
 major projects with known significant impacts

What is SEPA?

- North Carolina (State) Environmental Policy Act of 1971
- Requires <u>state agencies</u> to follow a process similar to NEPA to review the human and natural resource impacts of their actions
- NCDOT must adhere to Minimum Criteria to determine which document to prepare
 - Minimum Criteria Determination Checklist (MCDC)
 minor actions with minimal impacts
 - Environmental Assessment (EA)
 projects with unknown impacts that require a closer look
 - Environmental Impact Statement (EIS)
 major projects with knowasignificant impacts



STATE OF NORTH CAROLINA DEPARTMENT OF TRANSPORTATION

ROY COOPER GOVERNOR

JAMES H. TROGDON, III SECRETARY

A Resolution to Establish Tolls for the Hatteras-Ocracoke Passenger Ferry by the North Carolina Board of Transportation

WHEREAS, in 2013, the North Carolina General Assembly mandated that new ferry acquisitions be funded through Strategic Transportation Initiative funding and by revenue-raising initiatives such as tolling, advertising, and concessions; and

WHEREAS, N.C. Gen. Stat. § 136-82 mandates that the Board of Transportation shall establish tolls on the passenger-only Hatteras-Ocracoke ferry route.

WHEREAS, Hyde and Dare County Commissioners have expressed their support by resolution for passenger ferries going to and from Hatteras and Ocracoke islands.

WHEREAS, the North Carolina Department of Transportation ("NCDOT") anticipates commencement of the operation of a passenger-only Hatteras-Ocracoke ferry route in the spring of 2019

WHEREAS, NCDOT desires to vary toll rates based on fluctuation in demand and the need to promote this service but under no circumstances will the toll exceed \$15 per passenger for a roundtrip ticket.

NOW THEREFORE, be it resolved that the North Carolina Board of Transportation hereby establishes a variable toll of no more than \$15 per passenger for a roundtrip ticket on the passenger-only Hatteras-Ocracoke for the Hatteras/Ocracoke passenger ferry.

ADOPTED this day, of December, 20 18

Chairman, Board of Transportation

Apartment of Transportation Secretary,



North Carolina Board of Transportation 1 South Wilmington Street Raleigh, North Carolina 27601 December 5, 2018

Logo/TODS Administrative Code

Per GS 150B-21.3A, passed during the 2013 legislative session, all administrative code/rules adopted pursuant to G.S. 150B Article 2A will be reviewed every 10 years to make sure the rules are still necessary, within the agency's authority, and address programs that still exist. Rules, as a result of the review, that were deemed necessary with public interest are required to be readopted. NCDOT completed the reviews this year and the agency is now in the process of readopting applicable rules.

Currently, NCDOT is readopting rules in 19A NCAC Chapter Two – Division of Highways. The Secretary of Transportation is the rule-making authority for all rules except those pertaining to the Logo Program and TODS Program. The Board of Transportation is the rule-making authority for these rules, of which four need to be readopted.

State Traffic Engineer Kevin Lacy, P.E. is recommending that the rules be readopted without substantive changes. The readoption process requires that the proposed rules be posted on the agency web site and included in the NC Register and that the agency take public comments for 60 days. Staff is requesting Board approval to submit the proposed rules to the Office of Administrative Hearings and begin the public comment period.

At the end of the public comment period, any comments submitted will be reviewed and staff will present final recommended rule language to the Board for approval. The anticipated date for that action will be the April Board meeting. Following Board approval in the spring, the rules will be submitted to the Rules Review Commission for approval.

TODS Signing Program

LOGO Signing Program

Committee Reports

Highway Committee – Vice Committee Chair Pope provided a summary of the committee's meeting topic, *Fair Share in Development and Transportation Improvements* to the full board.

Road Naming Committee - Committee Chair Fox provided a summary of the committee's meeting topics, L. Bobby Brown – Bridge on I-40 over the Cape Fear River, New Hanover and Brunswick Counties, Division 3 (Alford), Wake Forest University National Championship, Golf, Division I, Division 9 (Wells), MV Kinnakeet and MV Chicamacomico Ferry Renamings to MV Avon and MV Salvo, Dare County (Moran), and the Road Bridge and Ferry Naming Committee Policy. The policy will be distributed to the full Board for review in January and the board will be asked to vote on the policy at their February meeting.

FAST Committee – Committee Chair Lathrop provided a summary of the committee's meeting topic, Criteria for Evaluating Potential Revenue Sources, Burt Tasaico, Director of Strategic Initiatives and Program Support to the full board.

Advanced Technologies Committee – Vice Committee Chair Jordan provided a summary of the committee's meeting topic, Preparing for Future Technologies Work Group Update to the full Board.

Workforce Committee – Vice Committee Chair Alford provided a summary of the committee's meeting topics, Recruitment Update provided by Darryl Bass, HR Director and Bobby Lewis, Chief Operating Officer and an update on the Fellows Program made by Al Austin, HBCU Outreach Director.

Multi-Modal Committee – Vice Committee Chair Clarke provided a summary of the committee's meeting topics, Funding Items (Public Transportation), Multi-Modal Transportation Update by Julie White (Deputy Secretary), and a presentation titled, Multi-Modalism presented by Erin Wynia from the North Carolina League of Municipalities and Ellen Reckhow from the North Carolina Association of County Commissioners to the full board. Additionally, the committee's approval of the PTD Program Item I-1A.

Additions to the Transit 2018-2027 STIP

STIP#	TRANSIT PARTNER	DESCRIPTION	матсн	FUND	FY18 (000)	FY19 (000)	FY20 (000)	FY21 (000)	FY22 (000)	FY23 (000)	FY24 (000)	FY25 (000)	FY26 (000)	FY27 (000)
TA- 6714	City of Greensboro	Electric Replacement Buses and Charging Stations	FBUS	5339		1900								
			Local	L		335								
TA- 6715	City of Durham	Electric Bus Purchase- Replacement	FBUS	5339		2125								
			Local	L		375								

M	od	ifi	~~	+i	^	n	c

STIP#	TRANSIT PARTNER	DESCRIPTION	MATCH	FUND	FY18 (000)	FY19 (000)	FY20 (000)	FY21 (000)	FY22 (000)	FY23 (000)	FY24 (000)	FY25 (000)	FY26 (000)	FY27 (000)
TA- 6696	Durham, Chapel-Hill, Carrboro	Replacement Vehicle	5307	CMAQ		400								
			Local	L		100								
TM- 5138	City of Asheville (ART)	Buncombe County Black Mountain Trailblazer Service. JARC Operating Assistance	FUZ	5307	83	191								
			JARC	JARC		39								
			Local	L	83	230								
TP- 5158	Chapel Hill Transit	ADA Bus Stop Review and Design	FEDP	5310		20								
			Local	L		20								

TD- 5280	Goldsboro Wayne Transportati on Authority	Goldsboro Main Street Revitalization through Transportatio n Investment	Tiger Disc	Tiger	5000				
			Local	L	1756				

Changing number to TP-5158 from TP-5157.

Item I-1A, (6) Projects, Total Federal and State funds \$9,738,000

Other Business/Closing Comments

2018 Ethics Compliance

Background

Per Kathy Edwards, Associate General Counsel at the State Board of Elections and Ethics Enforcement Office,

"The Ethics Act requires that potential conflicts be disclosed by the Board chair and included in the Board minutes. G.S. 163-159(c). The practice has been that once an evaluation notes a potential conflict, then the chair reads the particular paragraph at the next meeting of the board and that information is included in the minutes. The Ethics Commission's former practice was to also attach the evaluations of all members to the minutes, but that is not required by G.S. 163-159(c)."

Action

To comply with this, each member present read the required information into the record at the meeting. For members unable to attend the meeting, their ethics information is provided in the record as well.

Mr. Michael Alford

We did not find an actual conflict of interest but found the potential for a conflict of interest. The potential conflict identified does not prohibit service on this entity.

Mr. Alford will fill the role of a representative of the 3rd Transportation Division on the Board. Mr. Alford disclosed that he owns interests in a number of public companies, including Norfolk Southern Corporation. As such, has the potential for a conflict of interest and should exercise appropriate caution in the performance of his public duties should issues involving these entities come before the Board for official action.

Mr. Samuel Bowles

We did not find an actual conflict of interest or the likelihood of a conflict of interest.

Mr. Bowles will fill the role of a member who represents the 10th Transportation District.

Mr. Walter Debnam

We did not find an actual conflict of interest but found the potential for a conflict of interest. The potential conflict identified does not prohibit service on this entity.

Mr. Debnam fills the role of a 14th transportation division member on the Board. He is a self-employed Realtor. He and his spouse own parcels of real estate in Jackson County which could be involved in right-of-way matters. In addition, he and his spouse own threshold amounts of interest in two real estate-related non-publicly owned companies. As such, Mr. Debnam has the potential for a conflict of interest and should exercise appropriate caution in the performance of his public duties should issues involving any entity in which he has a financial interest or his real estate holdings come before the Board for official action or otherwise seek to conduct business with the Board.

Mr. Michael Fox, Chairman

We did not find an actual conflict of interest but found the potential for a conflict of interest. The potential conflict identified does not prohibit service on this entity.

Mr. Fox fills the role of a 7th transportation division member on the Board and currently serves as the Board Chair. He is an attorney with the law firm of Tuggle Duggins. He has disclosed that the law firm has represented clients with issues involving the Department of Transportation. Additionally, he and his spouse own parcels of real estate that could be involved in right-of-way

matters. As such, Mr. Fox has the potential for a conflict of interest and should exercise appropriate caution in the performance of his public duties should issues involving the law firm of Tuggle Duggins and/or its clients or his real estate holdings come before the Board for official action or otherwise seek to conduct business with the Board.

Mr. Anthony Lathrop

We did not find an actual conflict of interest but found the potential for a conflict of interest. The potential conflict identified does not prohibit service on this entity.

Mr. Lathrop fills the role of an At-Large member with government and finance expertise on the Board. He is an Attorney with the law firm of Moore & Van Allen PLLC. He has disclosed that employees of the law firm are registered lobbyists and that the law firm has represented clients with issues involving the State of North Carolina. As such, Mr. Lathrop has the potential for a conflict of interest and should exercise appropriate caution in the performance of his public duties should issues involving the law firm of Moore & Van Allen PLLC and/or its clients or the lobbying interests of the registered lobbyist employees of the law firm come before the Board for official action or otherwise seek to conduct business with the Board.

Mr. Patrick Molamphy

We did not find an actual conflict of interest but found the potential for a conflict of interest. The potential conflict identified does not prohibit service on this entity.

Mr. Molamphy fills the role of the 8th transportation division member on the Board. He is a self-employed owner of an insurance company. He and/or his spouse own parcels of real estate that could be involved in right-of-way matters. In addition, he owns threshold amounts of interest in several real estate-related non-publicly owned companies. As such, Mr. Molamphy has the potential for a conflict of interest and should exercise appropriate caution in the performance of his public duties should issues involving any entity in which he has a financial interest or his real estate holdings come before the Board for official action or otherwise seek to conduct business with the Board.

Mr. Hugh Overholt

We did not find an actual conflict of interest but found the potential for a conflict of interest. The potential conflict identified does not prohibit service on this entity.

Mr. Overholt represents Division 2 on the Board. He has disclosed that he is an attorney with the law firm of Ward and Smith, P.A. He and his spouse own real estate in North Carolina. With these financial interests, he has the potential for a conflict of interest. Therefore, Mr. Overholt should exercise appropriate caution in the performance of his public duties should issues involving the business of his firm or his real estate holdings come before the Board.

Mrs. Nina Szlosberg-Landis

We did not find an actual conflict of interest but found the potential for a conflict of interest. The potential conflict identified does not prohibit service on this entity.

Ms. Szlosberg-Landis fills the role of an At-Large member with expertise in environmental issues on the Board. She and her spouse own parcels of real estate in Wake, New Hanover and Durham County which could be involved in right-of-way matters. As such, Ms. Szlosberg-Landis has the potential for a conflict of interest and should exercise appropriate caution in the performance of her public duties should issues involving her real estate holdings come before the Board for official action.

Mr. Thomas Taft Jr.

We did not find an actual conflict of interest but found the potential for a conflict of interest. The potential conflict identified does not prohibit service on this entity.

Mr. Taft will fill the role of a representative of District 2 on the Board. He works for Consolidated Management of Greenville, a real estate development company, and owns North Carolina real estate which could be involved in right-of-way matters. As such, Mr. Taft has the potential for a conflict of interest and should exercise appropriate caution in the performance of his public duties should issues involving his real estate holdings come before the Board for official action.

Mr. Augustus Tulloss

We did not find an actual conflict of interest but found the potential for a conflict of interest. The potential conflict identified does not prohibit service on this entity.

Mr. Tulloss fills the role of the 4th transportation division member on the Board. He is President/CEO of Gus H. Tulloss Insurance. He owns parcels of real estate that could be involved in right-of-way matters. As such, Mr. Tulloss has the potential for a conflict of interest and should exercise appropriate caution in the performance of his public duties should issues involving his real estate holdings come before the Board for official action.

Members listed below represent those that filed a "no-change" form from 2017 and therefore were not re-evaluated in 2018.

Mr. Landon Zimmer

We did not find an actual conflict of interest but found the potential for a conflict of interest. The potential conflict identified does not prohibit service on this entity.

Mr. Zimmer fills the role of the representative for State Ports and Aviation (formerly Division 3) on the Board. He is In-House Counsel for Zimmer Management Company and Partner/Attorney with Zimmer and Zimmer, LLP. He owns North Carolina real estate which could be involved in right-of-way matters. In addition, he owns threshold amounts of interest in multiple LLCs that own North Carolina real estate which could be involved in right-of-way matters. As such, Mr. Zimmer has the potential for a conflict of interest and should exercise appropriate caution in the performance of his public duties should Zimmer Management Company, Zimmer and Zimmer, LLP, his clients, his real estate holdings or any entity in which he has a financial interest come before the Board for official action.

Ms. Valerie Jordan

We did not find an actual conflict of interest but found the potential for a conflict of interest. The potential conflict identified does not prohibit service on this entity.

Ms. Jordan fills the role of a representative of Division 5 on the Board. She is a Partner Account Manager with Cisco Systems, Inc., and owns North Carolina real estate which could be involved in right-of-way matters. As such, Ms. Jordan has the potential for a conflict of interest and should exercise appropriate caution in the performance of her public duties should issues involving her real estate holdings come before the Board for official action.

and should exercise appropriate caution in the performance of his public duties should issues involving any entity in which he has a financial interest, clients of his law firm, or his real estate holdings come before the Board for official action.

Mr. Michael Wells

We did not find an actual conflict of interest but found the potential for a conflict of interest. The potential conflict identified does not prohibit service on this entity.

Mr. Wells fills the role of a representative of Division 9 on the Board. He is a Partner with Wells Law. In addition, he and his spouse own North Carolina real estate which could be involved in right-of-way matters. As such, Mr. Wells has the potential for a conflict of interest and should exercise appropriate caution in the performance of his public duties should issues involving Wells Law, his clients or his real estate holdings come before the Board for official action.

Mr. Cullie Tarleton

We did not find an actual conflict of interest but found the potential for a conflict of interest. The potential conflict identified does not prohibit service on this entity.

Former Representative Tarleton fills the role of representative of Division 11 on the Board. He is retired. He and his spouse own North Carolina real estate which could be involved in right-of-way matters. As such, former Representative Tarleton has the potential for a conflict of interest and should exercise appropriate caution in the performance of his public duties should his real estate holdings come before the Board for official action.

Mr. John Pope

We did not find an actual conflict of interest but found the potential for a conflict of interest. The potential conflict identified does not prohibit service on this entity.

Mr. Pope fills the role of a representative of Division 12 on the Board. He is President of CT Management, Inc., a trucking management company. He owns multiple parcels of real estate which could be involved in right-of-way matters. In addition, he is the President or Chairman of multiple transportation-related companies. As such, Mr. Pope has the potential for a conflict of interest and should exercise appropriate caution in the performance of his public duties should issues involving any entity in which he has a financial interest or his real estate holdings come before the Board for official action.

Mr. Grady Hunt

We did not find an actual conflict of interest but found the potential for a conflict of interest. The potential conflict identified does not prohibit service on this entity.

Mr. Hunt fills the role of the division 6 representative (formerly an At-Large member) residing in a rural area of the State with broad knowledge of, and experience in, transportation issues affecting rural areas. He is a Partner/Owner in the law firm of Locklear, Jacobs, Hunt & Brooks.

He and his spouse own North Carolina real estate which could be involved in right-of-way matters. In addition, he owns threshold amounts of interest in a non-publicly owned company that owns North Carolina real estate which could be involved in right-of-way matters. As such, Mr. Hunt has the potential for a conflict of interest and should exercise appropriate caution in the performance of his public duties should Locklear, Jacobs, Hunt & Brooks, his clients, his real estate holdings or any entity in which he has a financial interest come before the Board for official action.

Mr. Andrew Perkins

We did not find an actual conflict of interest but found the potential for a conflict of interest. The potential conflict identified does not prohibit service on this entity.

Mr. Perkins fills the role of an At-Large member with mass transit expertise. Mr. Perkins owns real estate in Forsyth County that could be involved in right-of-way issues before the Board. He should exercise appropriate caution in the performance of his public duties should issues involving his property come before the Board for official action. This would include recusing himself to the extent that those interests would influence or could reasonably appear to influence his actions.

Mr. William Clarke

We did not find an actual conflict of interest but found the potential for a conflict of interest. The potential conflict identified does not prohibit service on this entity.

Mr. Clarke will fill the role of a representative of Division 13 on the Board. He is an attorney with Roberts & Stevens, P.A. He and his spouse own North Carolina real estate which could be involved in right-of-way matters. In addition, he owns threshold amounts of interest in non-publicly owned entities that own North Carolina real estate which could be involved in right-of-way matters. As such, Mr. Clarke has the potential for a conflict of interest and should exercise appropriate caution in the performance of his public duties should Roberts & Stevens, P.A., his clients, his real estate holdings or any entity in which he has a financial interest come before the Board for official action.

Mr. Allen Moran

We did not find an actual conflict of interest but found the potential for a conflict of interest. The potential conflict identified does not prohibit service on this entity.

Mr. Moran will fill the role of a representative of Division 1 on the Board. He is a police officer with Dare County. His spouse owns North Carolina real estate which could be involved in right-of-way matters. In addition, both he and his spouse receive real estate commissions from Village Realty Holdings. As such, Mr. Moran has the potential for a conflict of interest and should exercise appropriate caution in the performance of his public duties should issues regarding his real estate holdings or any entity in which he has a financial interest come before the Board for official action.

The Chairman reminded Board Members that we will be attending the Transportation Summit at the Raleigh Convention Center on January 9th and 10th. The Board meeting will be held at 8:00am on January 10th at the convention center in room 402.

Adjournment

There being no further business of the Board, Chairman Fox accepted a motion from Board Member (Tulloss, seconded by Board Member Clarke to adjourn the meeting at 10:45 am.

NCSTAL SOLVER TO SERVICE AND AND ADDRESS OF THE PARTY OF

Chairman Fox

North Carolina Board of Transportation

Attest: Eyclutt Smith

Secretary to the Board of Transportation Dated

this day ______ December 2018.