AGENDA - COUNCIL MEETING - TUESDAY - NOVEMBER 27, 2007 - 1:30 P. M. COUNCIL CHAMBER - SECOND FLOOR - CITY HALL 901 BAGBY - HOUSTON, TEXAS

PRAYER AND PLEDGE OF ALLEGIANCE - Council Member Khan

1:30 P. M. - ROLL CALL

ADOPT MINUTES OF PREVIOUS MEETING

2:00 P. M. - PUBLIC SPEAKERS - Pursuant to City Council Rule 8, City Council will hear from members of the public; the names and subject matters of persons who had requested to speak at the time of posting of this Agenda are attached; the names and subject matters of persons who subsequently request to speak may be obtained in the City Secretary's Office

5:00 P. M. - RECESS

RECONVENE

WEDNESDAY - NOVEMBER 28, 2007 - 9:00 A. M.

DESCRIPTIONS OR CAPTIONS OF AGENDA ITEMS WILL BE READ BY THE CITY SECRETARY PRIOR TO COMMENCEMENT

MAYOR'S REPORT

CONSENT AGENDA NUMBERS 1 through 66

MISCELLANEOUS - NUMBERS 1 through 5

 RECOMMENDATION from Director Department of Public Works & Engineering for approval of additional allocation of funds for additional computational analysis service from TEXAS TRANSPORTATION INSTITUTE for video surveillance at railroad crossings, WBS N-000650-0037-3 - \$65,100.00 - Limited Use Roadway & Mobility Capital Fund No. 4034 DISTRICTS B - JOHNSON; D - EDWARDS; E - WISEMAN; H - GARCIA and I - ALVARADO

MISCELLANEOUS - continued

- ORDINANCE appropriating \$157,961.00 out of Water & Sewer System Consolidated Construction Fund and \$331,459.00 out of Metro Project Commercial Paper Series E Fund as an additional appropriation for San Felipe Pavement Improvements from Fountainview to Chimney Rock, WBS N-000750-0002-4; approving and authorizing first amendment to construction contract between the City of Houston and JFT CONSTRUCTION, INC (approved by Ordinance No. 2006-510) - <u>DISTRICT G - HOLM</u>
- a. RECOMMENDATION from Director Department of Public Works & Engineering for approval of Change Order No. 3 in the amount of \$372,140.72 on contract with JFT CONSTRUCTION, INC for San Felipe Pavement Improvement from Fountainview Street to Chimney Rock Drive, WBS N-000750-0002-4 - DISTRICT G - HOLM
- RECOMMENDATION from Director Department of Convention & Entertainment Facilities for the designation of a residential parking permit area in the Super Neighborhood of the Greater Heights <u>DISTRICT H - GARCIA</u>
- RECOMMENDATION from Director Department of Convention & Entertainment Facilities for the designation of three residential parking permit areas in the Super Neighborhood of the Greater Third Ward - <u>DISTRICT D - EDWARDS</u>
- 5. RECOMMENDATION from Director Solid Waste Management to rename the Northwest Service Center to the THOMAS M. BUCHANAN NORTHWEST SERVICE CENTER and the Southeast Service Center to the CHARLES R. IDLEBIRD SOUTHEAST SERVICE CENTER DISTRICTS A LAWRENCE and I ALVARADO

ACCEPT WORK - NUMBERS 6 through 14

- 6. ORDINANCE appropriating \$1,962,279.08 out of HAS-SUB Lien Bond 1998B AMT Construction (8006) Fund, and approving and authorizing compromise and settlement agreement between the City of Houston and EMCOR GOWAN, INC f/k/a GOWAN, INC and YORK INTERNATIONAL, INC to settle a claim; a joint venture to settle a claim arising out of activities financed by the Fund, WBS A-000091-0004-4-01 <u>DISTRICT B JOHNSON</u>
- a. RECOMMENDATION from Director Houston Airport System and the City Attorney for approval of final contract amount of \$16,115,483.67 and acceptance of work on contract with EMCOR GOWAN, INC f/k/a GOWAN, INC and YORK INTERNATIONAL, INC for Central Plant Equipment Pre-purchase at George Bush Intercontinental Airport/Houston, Project 424D, WBS A-000091-0004-4-01, Contract No. 50637 4.97% over the original contract amount DISTRICT B JOHNSON
- RECOMMENDATION from Director Department of Public Works & Engineering for approval of final contract amount of \$1,750,595.02 and acceptance of work on contract with TOTAL CONTRACTING LIMITED for On-Call Drainage System Repair (Work Order Contract); WBS M-000243-0002-4 4.11% under the original contract amount DISTRICTS B JOHNSON; C CLUTTERBUCK; D EDWARDS; E WISEMAN; G HOLM and I ALVARADO
- RECOMMENDATION from Director Department of Public Works & Engineering for approval of final contract amount of \$4,302,309.19 and acceptance of work on contract with INSITUFORM TECHNOLOGIES, INC for Sanitary Sewer Rehabilitation by Cured-In-Place Pipe Method, WBS R-000266-00A6-4 2.84% under the original contract amount DISTRICTS A LAWRENCE; B JOHNSON; C CLUTTERBUCK; D EDWARDS; F KHAN; G HOLM; H GARCIA and I ALVARADO

ACCEPT WORK - continued

- RECOMMENDATION from Director Department of Public Works & Engineering for approval of final contract amount of \$3,614,204.94 and acceptance of work on contract with INSITUFORM TECHNOLOGIES, INC for Sanitary Sewer Rehabilitation by Sliplining and Pipe Bursting Methods, WBS R-000266-00A8-4 - 0.58% over the original contract amount - <u>DISTRICTS A - LAWRENCE</u>; B - JOHNSON; D - EDWARDS; E - WISEMAN; H - GARCIA and I - ALVARADO
- 10. RECOMMENDATION from Director Department of Public Works & Engineering for approval of final contract amount of \$689,185.66 and acceptance of work on contract with CHIEF ENVIRONMENTAL SURVEYS, INC for Sanitary Sewer Cleaning and Television Inspection in Support of Rehabilitation, WBS R-000266-00B9-4 2.19% under the original contract amount <u>DISTRICTS A LAWRENCE</u>; B <u>JOHNSON</u>; C <u>CLUTTERBUCK</u>; D EDWARDS; E WISEMAN; F KHAN and I ALVARADO
- 11. RECOMMENDATION from Director Department of Public Works & Engineering for approval of final contract amount of \$677,256.55 and acceptance of work on contract with CHIEF ENVIRONMENTAL SURVEYS, INC for Sanitary Sewer Cleaning and Television Inspection in Support of Rehabilitation, WBS R-000266-00C7-4 3.88% under the original contract amount DISTRICTS A LAWRENCE; C CLUTTERBUCK; D EDWARDS; G HOLM; H GARCIA and I ALVARADO
- 12. RECOMMENDATION from Director Department of Public Works & Engineering for approval of final contract amount of \$689,650.19 and acceptance of work on contract with CHIEF ENVIRONMENTAL SURVEYS, INC for Sanitary Sewer Cleaning and Television Inspection in Support of Rehabilitation, WBS R-000266-00C8-4 2.18% under the original contract amount DISTRICTS A LAWRENCE; B JOHNSON; C CLUTTERBUCK; E WISEMAN; G HOLM; H GARCIA and I ALVARADO
- 13. RECOMMENDATION from Director Department of Public Works & Engineering for approval of final contract amount of \$740,244.84 and acceptance of work on contract with CHIEF ENVIRONMENTAL SURVEYS, INC for Sanitary Sewer Cleaning and Television Inspection in Support of Rehabilitation, WBS R-000266-00C9-4 5.00% over the original contract amount
- 14. RECOMMENDATION from Director Department of Public Works & Engineering for approval of final contract amount of \$1,352,198.21 and acceptance of work on contract with D. L. ELLIOTT ENTERPRISES, INC for On-Call Water Main and Sanitary Sewer Extensions, WBS S-000801-00P4-4 9.85% under the original contract amount

PROPERTY - NUMBER 15

15. RECOMMENDATION from Director Department of Public Works & Engineering, reviewed and approved by the Joint Referral Committee, on request from Creative Consultants, on behalf of John C. Bybee Estate (Clinton Bybee, Administrator), for abandonment and sale of Hall Road, from the east right-of-way line of Monroe Road east ±900 feet, in exchange for the conveyance to the City of right-of-way for and construction of a 60-foot-wide road connecting the remainder of Hall Road south to the Beltway 8 right-of-way, ±42,724 square feet of right of way along the west side of Monroe Road for the widening of Monroe Road, and a 10-foot-wide water line easement, all out of the Robert Cameron Survey, A-211, Parcels SY8-023, AY8-059A, AY8-059B and KY8-102 - **DISTRICT E - WISEMAN**

PURCHASING AND TABULATION OF BIDS - NUMBERS 16 through 23

- 16. ORDINANCE appropriating \$7,208,642.03 out of Police Consolidated Construction Fund, awarding construction contract to **PRIME CONTRACTORS**, **INC** for Mounted Patrol Facility Relocation, WBS G-000117-0001-4; setting a deadline for the proposer's execution of the contract and delivery of all bonds, insurance and other required contract documents to the City; holding the proposer in default if it fails to meet the deadlines; providing funding for engineering testing, construction management services, office furniture, civic art program, and contingencies relating to construction of facilities financed by Police Consolidated Construction Fund
- a. **JIMENEZ CONTRACT SERVICES, LTD.** for Office Furniture through the State of Texas Building and Procurement Commission's Contract for Police Department \$83,453.03
- 17. **EPI-USE AMERICA, INC** for EPI-USE Software Tools from the General Services Administration Schedule 70 Contract through the Cooperative Purchasing Program under Section 211 of the Government Act 2000 for the Information Technology Department \$105,213.00 General Fund
- 18. **POWERLOGICS, INC** for Telecommunication Radio Tower and Equipment Shelters from the General Services Administration (GSA) Schedule 70 contract through the Cooperative Purchasing Program under Section 211 of the Government Act 2000 for the Mayor's Office of Public Safety and Homeland Security \$1,978,588.96 Grant Fund
- 19. AMEND MOTION #2005-198, 3/2/05, as amended by Motion #2007-1009, 10/10/07, TO EXTEND expiration date from March 2, 2008 to March 1, 2010, and TO INCREASE the award amount from \$749,701.96 to \$1,249,701.96 for Barcoded Traffic and Non-Traffic Citations for the Municipal Courts, awarded to WORKFLOW ONE (formerly THE RELIZON COMPANY)
- 20. **AAR INCORPORATED** for Asbestos Abatement, Demolition, and Site Clean-up Services for Police Department \$123,905.00 and contingencies for a total amount not to exceed \$130,100.25 Dangerous Building Fund **DISTRICTS B JOHNSON; H GARCIA and I ALVARADO**
- 21. ORDINANCE appropriating \$431,340.00 out of Equipment Acquisition Consolidated Fund for Purchase of Software and Professional Services from the General Services Administration Schedule 70 Contract through the Cooperative Purchasing Program for the Houston Police Department
- a. **INFORMATION BUILDERS, INC** for Software and Professional Services from the General Services Administration Schedule (GSA) 70 Contract through the Cooperative Purchasing Program under Section 211 of the Government Act 2000 for the Houston Police Department
- 22. ORDINANCE appropriating \$220,721.90 out of Equipment Acquisition Consolidated Fund for Purchase of Thermolay Pothole Patch Bodies for Public Works & Engineering Department
- a. BERGKAMP, INC for Thermolay Pothole Patch Bodies through the Interlocal Agreement for Cooperative Purchasing with Houston-Galveston Area Council for Department of Public Works & Engineering
- 23. **RANGE KLEEN MFG., INC** for Fat Trapper Containers and Bags for Department of Public Works & Engineering \$63,600.00 Enterprise Fund

RESOLUTIONS AND ORDINANCES - NUMBERS 24 through 66

- 24. RESOLUTION appointing **GARY W. STEIN** to serve as the City's representative on the **BOARD OF DIRECTORS of the HARRIS COUNTY APPRAISAL DISTRICT** for a two-year term commencing on January 1, 2008 and ending on December 31, 2009
- 25. ORDINANCE **AMENDING CHAPTER 16 OF THE CODE OF ORDINANCES**, **HOUSTON**, **TEXAS**, relating to the creation of a Juvenile Case Manager Fund; containing other provisions relating to the foregoing subject; providing for severability
- 26. ORDINANCE **AMENDING ARTICLE VIII OF CHAPTER 26 OF THE CODE OF ORDINANCES**, **HOUSTON**, **TEXAS**, relating to Off-Street Parking and Loading Requirements in the South Main/Texas Medical Center Area; containing other provisions relating to the foregoing subject; providing for severability **DISTRICT D EDWARDS**
- 27. ORDINANCE consenting to the addition of 10.335 acres of land to **CHIMNEY HILL MUNICIPAL UTILITY DISTRICT**, for inclusion in its district
- 28. ORDINANCE consenting to the addition of 21.64 acres of land to **CINCO SOUTHWEST MUNICIPAL UTILITY DISTRICT NO. 2**, for inclusion in its district
- 29. ORDINANCE consenting to the addition of 27.0650 acres of land to **GRANT ROAD PUBLIC UTILITY DISTRICT**, for inclusion in its district
- 30. ORDINANCE consenting to the addition of 4.92 acres of land to **HARRIS COUNTY MUNICIPAL UTILITY DISTRICT NO. 109**, for inclusion in its district
- 31. ORDINANCE consenting to the addition of 27.1410 acres of land to **HARRIS COUNTY MUNICIPAL UTILITY DISTRICT NO. 172**, for inclusion in its district
- 32. ORDINANCE consenting to the addition of 2.434 acres of land to **HARRIS COUNTY MUNICIPAL UTILITY DISTRICT NO. 216**, for inclusion in its district
- 33. ORDINANCE consenting to the addition of 3.22 acres of land to HARRIS COUNTY MUNICIPAL UTILITY DISTRICT NO. 391, for inclusion in its district
- 34. ORDINANCE consenting to the addition of 63.94 acres of land to **HARRIS COUNTY WATER CONTROL AND IMPROVEMENT DISTRICT NO. 96**, for inclusion in its district
- 35. ORDINANCE consenting to the addition of 1.822 acres of land to **HARRIS COUNTY WATER CONTROL AND IMPROVEMENT DISTRICT NO. 155**, for inclusion in its district
- 36. ORDINANCE establishing the north and south sides of the 600 block of Highland Street within the City of Houston as a special minimum lot size requirement area pursuant to Chapter 42 of the Code of Ordinances, Houston, Texas **DISTRICT H GARCIA**
- 37. ORDINANCE establishing the north and south sides of the 1600 block of Kipling Street within the City of Houston as a special minimum lot size requirement area pursuant to Chapter 42 of the Code Ordinances, Houston, Texas **DISTRICT D EDWARDS**
- 38. ORDINANCE establishing the south side of the 2300 block of McClendon Street within the City of Houston as a special minimum lot size requirement area pursuant to Chapter 42 of the Code of Ordinances, Houston, Texas **DISTRICT C CLUTTERBUCK**

RESOLUTIONS AND ORDINANCES - continued

- 39. ORDINANCE establishing City of Houston Election Precincts and designating polling places for the City of Houston Run-Off Election to be held on December 8, 2007
- 40. ORDINANCE relating to the rescheduling or postponement of certain City Council meetings
- 41. ORDINANCE approving and authorizing agreement between the City of Houston and **CHINESE COMMUNITY CENTER**, **INC** to provide \$500,000.00 in Community Development Block Grant Funds for the Renovation of a public facility located at 9800 Town Park Drive, Houston, Texas **DISTRICT F KHAN**
- 42. ORDINANCE approving and authorizing first amendment to Loan Agreement between the City of Houston and SSFP REED ROAD V LP <u>DISTRICT D EDWARDS</u>
- 42-1 ORDINANCE approving and authorizing Compromise and Settlement Agreement between **MARIO GALLEGOS** and the City of Houston to settle a suit, Cause No. 2005-76353, 190th Judicial District Court, Harris County, Texas
- 43. ORDINANCE approving and authorizing contract between the City of Houston and **CLARENCE A. WEST**, Attorney at Law, for Legal Services to include the representation of the City of Houston in connection with Access Line Reviews of certain telecommunications providers ("CTPs"); providing a maximum contract amount \$175,000.00 General Fund
- 44. ORDINANCE approving and authorizing contract between the City of Houston and SMYSER KAPLAN & VESELKA, L.L.P. for Legal Services relating to the representation of the City of Houston in Civil Action No. H-07-02944; RTM Media, LLC v. City of Houston; in the United States District Court for the Southern District of Texas; Cause No. 906556; Do Thanh Tran and Ana Alexia Tran V. City of Houston; in the Harris County Civil Court at Law No. 4, Harris County, Texas; and Cause No. 2007-66446; City of Houston v. Do Thanh Tran, et al.; in the 333rd District Court of Harris County, Texas; providing a maximum contract amount \$225,000.00 General Fund
- 45. ORDINANCE approving and authorizing Legal Services Engagement Letter Agreements between the City of Houston and ANDREWS KURTH LLP and FULBRIGHT & JAWORSKI L.L.P. for Legal Services associated with the restructuring of the Combined Utility System (CUS) Variable Bond Series 2004C Debt from Taxable to Tax-exempt Status; providing a maximum contract amount Not to exceed \$595,000.00 Enterprise Fund
- 46. ORDINANCE amending Ordinance Number 2003-0529 to increase the maximum contract amount for contract between the City and **DELOITTE & TOUCHE LLP** for Professional Auditing Services (#55019) \$1,795,000.00 General Fund
- 47. ORDINANCE awarding contract to **WINGO SERVICE COMPANY**, **INC** for Water Meter Instrumentation, Calibration and Repair Services for the Public Works and Engineering Department; providing a maximum contract amount 3 years with two one-year options \$253,500.00 Enterprise Fund
- 48. ORDINANCE approving and authorizing first amendment to contract between the City of Houston and GHX POWER SYSTEMS, INC (Formerly known as TOTAL POWER SYSTEMS, INC) for Pump, Submersible-Large Repair Services for Public Works & Engineering Department approved and authorized by Ordinance No. 2003-802

RESOLUTIONS AND ORDINANCES - continued

- 49. ORDINANCE approving and authorizing first amendment to contract between the City of Houston and **PUMPS OF HOUSTON, INC** for Pump, Submersible-Large Repair Services for Public Works & Engineering Department approved and authorized by Ordinance No. 2003-801
- 50. ORDINANCE approving and authorizing contract between the City of Houston and the **HOUSTON ARTS ALLIANCE** for civic art and conservation administration services on behalf of the General Services Department; providing a maximum contract amount \$1,617,636.05 Civic Art Funds
- 51. ORDINANCE approving and authorizing contract between the City of Houston and the **HOUSTON ARTS ALLIANCE** for city-wide art consulting services on behalf of the General Services Department \$48,750.00 General Fund
- 52. ORDINANCE appropriating \$132,275.00 out of Fire Consolidated Construction Fund, awarding construction manager at Risk Contract to GILBANE BUILDING COMPANY for Fire Station No. 37, WBS C-000147-0002-4, and Fire Station No. 90, WBS C-000065-0002-4; providing funding for Civic Art Program financed by the Fire Consolidated Construction Fund DISTRICTS A LAWRENCE and C CLUTTERBUCK
- 53. ORDINANCE appropriating \$254,375.00 out of Public Library Consolidated Construction Fund, awarding construction manager at Risk Contract to **TEAL CONSTRUCTION COMPANY** for Bracewell Library, WBS E-000114-0001-4; Kendall Library, WBS E-000094-0001-4 and Oak Forest Library, WBS E-000073-0001-4; providing funding for Civic Art Program financed by the Public Library Consolidated Construction Fund **DISTRICTS A LAWRENCE; E WISEMAN** and **G HOLM**
- 54. ORDINANCE appropriating \$50,000.00 out of Fire Consolidated Construction Fund; \$80,000.00 out of Police Consolidated Construction Fund; \$30,000.00 out of Solid Waste Consolidated Construction Fund; \$40,000.00 out of General Improvements Consolidated Construction Fund; and approving and authorizing Professional Consulting Services Agreement for Asbestos and Lead Program and General Environmental Services between the City of Houston and SKA CONSULTING, L.P., WBS C-000170-0010-4, G-000122-0001-4, L-000052-0001-4, D-000073-0011-4
- 55. ORDINANCE appropriating \$100,000.00 out of Parks Consolidated Construction Fund; \$20,000.00 out of Fire Consolidated Construction Fund; and \$80,000.00 out of General Improvements Consolidated Construction Fund; approving and authorizing Professional Consulting Services Agreement for Asbestos and Lead Program and General Environmental Services between the City of Houston and **BROWN AND CALDWELL**, WBS F-000509-0050-4, C-000170-0010-4, and D-000073-0009-4
- 56. ORDINANCE appropriating \$100,000.00 out of General Improvements Consolidated Construction Fund; and \$100,000.00 out of Parks Consolidated Construction Fund; approving and authorizing Professional Consulting Services Agreement for Asbestos and Lead Program and General Environmental Services Contract between the City of Houston and ENVIRONMENTAL RESOURCE CONSULTANTS, INC, WBS D-000073-0012-4 and F-000509-0040-4
- 57. ORDINANCE appropriating \$50,000.00 out of Water & Sewer System Consolidated Construction Fund; \$75,000.00 out of Solid Waste Consolidated Construction Fund; \$25,000.00 out of General Improvements Consolidated Construction Fund; \$50,000.00 out of Parks Consolidated Construction Fund; and approving and authorizing Professional Consulting Services Agreement for Asbestos and Lead Program and General Environmental Services between the City of Houston and MALCOLM PIRNIE, INC, WBS R-000268-0060-4, L-000052-0001-4, D-000073-0008-4, F-000676-0001-4

RESOLUTIONS AND ORDINANCES - continued

- 58. ORDINANCE appropriating \$1,370,000.00 out of General Improvements Consolidated Construction Fund, and \$2,513,000.00 out of Public Health Consolidated Construction Fund; awarding construction contract to **THE GONZALEZ GROUP**, **LP**. for Renovation of Kashmere Multi-Service Center, WBS H-000053-0001-4; setting a deadline for the bidder's execution of the contract and delivery of all bonds, insurance, and other required contract documents to the City; holding the bidder in default if it fails to meet the deadlines; providing funding for engineering and testing services, air quality monitoring, civic art program, construction management, and contingencies relating to construction of facilities financed out of the General Improvements Consolidated Construction Fund and Public Health Consolidated Construction Fund **DISTRICT B JOHNSON**
- 59. ORDINANCE approving and authorizing Untreated Water Supply Contract between the City of Houston and HARRIS COUNTY
- 60. ORDINANCE finding and declaring public convenience and necessity for the acquisition of Fee Simple Title or easements for rights-of-way in connection with the public improvement project known as the Kirby Drive Storm Sewer Relief Project, Segment 4 (from Robinhood Street to Interstate 59); authorizing the acquisition of certain real property interests within the right-of-way alignment and payment of the costs of such purchases and/or condemnations of such real property and associated costs for Appraisal Fees, Title Policies/Services, Recording Fees, Court Costs, and Expert Witness Fees in connection with the acquisition of Fee Simple or easements in, over, upon, under, and across 15 parcels of land situated in the A.C. Reynolds Survey, Abstract No. 61, Harris County, Texas, and being more specifically situated within Blocks 1, 4, 9, 12, 13, and 20 of West Houston Addition Subdivision, according to the plat thereof as recorded in Volume 60, Page 184 of the Harris County Map Records, Blocks 5 and 8 of Sunset Court Addition according to the plat thereof as recorded in Volume 725, Page 596 of the Harris County Deed Records, Block 3 of the Mellon Addition a Subdivision according to the plat thereof as recorded in Volume 572, Page 276 of the Harris County Deed Records, and Block 2 of Monona Court Subdivision according to the plat therefore as recorded in Volume 7, Page 69 of the Harris County Map Records in Harris County, Texas
- 61. ORDINANCE appropriating \$270,000.00 out of Water & Sewer System Consolidated Construction Fund and approving and authorizing Professional Construction Management and Inspection Services contract between the City of Houston and ATSER, L.P. for 69th Street Wastewater Treatment Plant Improvement Package 1, WBS R-000509-0010-4 <u>DISTRICT I ALVARADO</u>
- 62. ORDINANCE appropriating \$2,187,100.00 out of Water & Sewer System Consolidated Construction Fund, awarding contract to **R.K. WHEATON, INC** for Water Line Replacement in Spring Oaks, WBS S-000035-00L4-4; setting a deadline for the bidder's execution of the contract and delivery of all bonds, insurance, and other required contract documents to the City; holding the bidder in default if it fails to meet the deadlines; providing funding for engineering testing, project management, construction management and contingencies relating to construction of facilities financed by the Water & Sewer System Consolidated Construction Fund **DISTRICT A LAWRENCE**
- 63. ORDINANCE appropriating \$11,189,867.03 out of Street & Bridge Consolidated Construction Fund, \$342,932.97 out of Water & Sewer System Consolidated Construction Fund, awarding contract to **JFT CONSTRUCTION, INC** for Neighborhood Street Reconstruction Project No. 448, WBS N-000380-0001-4, S-000500-0062-4; setting a deadline for the bidder's execution of the contract and delivery of all bonds, insurance, and other required contract documents to the City; holding the bidder in default if it fails to meet the deadlines; providing funding for engineering, testing, project management, construction management, and contingencies relating to construction of facilities financed by the Street & Bridge Consolidated Construction Fund & Water & Sewer System Consolidated Construction Fund **DISTRICTS D EDWARDS and E WISEMAN**

RESOLUTIONS AND ORDINANCES - continued

- 64. ORDINANCE No. 2007-1256, passed second reading November 14, 2007
 ORDINANCE granting to **FOWLER'S TRANSFER**, **a Texas sole proprietorship**, the right, privilege and franchise to collect, haul and transport Solid Waste and Industrial Waste from commercial properties located within the City of Houston, Texas, pursuant to Chapter 39, Code of Ordinances, Houston, Texas; providing for related terms and conditions; and making certain findings related thereto **THIRD AND FINAL READING**
- 65. ORDINANCE No. 2007-1257, passed second reading November 14, 2007 ORDINANCE granting to **COOPERS-SANITECH**, **INC**, a **Texas corporation**, the right, privilege and franchise to collect, haul and transport Solid Waste and Industrial Waste from commercial properties located within the City of Houston, Texas, pursuant to Chapter 39, Code of Ordinances, Houston, Texas; providing for related terms and conditions; and making certain findings related thereto **THIRD AND FINAL READING**
- 66. ORDINANCE No. 2007-1258, passed second reading November 14, 2007
 ORDINANCE granting to **RUSTIN TRANSPORTATION COMPANY**, **L.P.**, **a Texas Limited Partnership**, the right, privilege and franchise to collect, haul and transport Solid Waste and Industrial Waste from commercial properties located within the City of Houston, Texas, pursuant to Chapter 39, Code of Ordinances, Houston, Texas; providing for related terms and conditions; and making certain findings related thereto **THIRD AND FINAL READING**

END OF CONSENT AGENDA

CONSIDERATION OF MATTERS REMOVED FROM THE CONSENT AGENDA

NON CONSENT AGENDA - NUMBER 67

MISCELLANEOUS

67. **SET DATE FOR PUBLIC HEARINGS** relative to proposed amendments to Project and Financing Plans for Tax Increment Reinvestment Zone No. 3 (Main Street/Market Square Zone) and Tax Increment Reinvestment Zone No. 14 (Fourth Ward Zone)

SUGGESTED DATE FOR HEARINGS - 9:00 A.M. - WEDNESDAY - DECEMBER 5, 2007

MATTERS HELD - NUMBERS 68 through 71

- 68. RECOMMENDATION from City Attorney to allocate an additional \$120,000.00 to contract for litigation support services between the City of Houston and BECK REDDEN AND SECREST, L.L.P. CIP Cost Recovery Fund TAGGED BY COUNCIL MEMBER GREEN
 This was Item 5 on Agenda of November 14, 2007
- 69. MOTION by Council Member Khan/Seconded by Council Member Alvarado to adopt recommendation from the Mayor's Office of Government Affairs for renewal of membership in the TEXAS MUNICIPAL LEAGUE 1 Year \$72,558.00 General Fund TAGGED BY COUNCIL MEMBER LAWRENCE

This was Item 7 on Agenda of November 14, 2007

MATTERS HELD - continued

70. RECOMMENDATION from Director General Services Department to declare the following properties surplus - <u>DISTRICTS B - JOHNSON; C - CLUTTERBUCK; E - WISEMAN; F - KHAN; H - GARCIA and I - ALVARADO</u>:

8600 Block of West Airport Former Water Facility 9002 Stella Link Former Water Facility 12500 Block of Frazier River Former Water Facility Former Water Facility 11451 New Brook Drive 1400 Block of Hussion (east) Former Water Facility 1400 Block of Hussion (west) Former Water Facility 1400 Block of Milby Former Water Facility 1400 Block of Miller Former Water Facility **Edwards Drive** Former Wastewater Facility

6331 Micollet Former Wastewater Facility

7800 Block of Tidwell Road
Unused Remaining Right of Way
5000 Block of Hirsch
Unused Remaining Right of Way
Unused Remaining Right of Way

Old Galveston Road/Beltway 8 Former Public Utility Site
803 Ennis Former Maintenance Facility

TAGGED BY COUNCIL MEMBER BROWN

This was Item 10 on Agenda of November 14, 2007

71. ORDINANCE AMENDING CHAPTER 11 OF THE CODE OF ORDINANCES, HOUSTON, TEXAS, relating to fire alarm systems and various fees; containing findings and other provisions relating to the foregoing subject; providing for a collection fee; providing an effective date; providing for severability - TAGGED BY COUNCIL MEMBER LAWRENCE

This was Item 23 on Agenda of November 14, 2007

MATTERS TO BE PRESENTED BY COUNCIL MEMBERS - Council Member Wiseman first

ALL ORDINANCES ARE TO BE CONSIDERED ON AN EMERGENCY BASIS AND TO BE PASSED ON ONE READING UNLESS OTHERWISE NOTED, ARTICLE VII, SECTION 7, CITY CHARTER

NOTE - WHENEVER ANY AGENDA ITEM, WHETHER OR NOT ON THE CONSENT AGENDA, IS NOT READY FOR COUNCIL ACTION AT THE TIME IT IS REACHED ON THE AGENDA, THAT ITEM SHALL BE PLACED AT THE END OF THE AGENDA FOR ACTION BY COUNCIL WHEN ALL OTHER AGENDA ITEMS HAVE BEEN CONSIDERED

CITY COUNCIL RESERVES THE RIGHT TO TAKE UP AGENDA ITEMS OUT OF THE ORDER IN WHICH THEY ARE POSTED IN THIS AGENDA. ALSO, AN ITEM THAT HAS BEEN TAGGED UNDER CITY COUNCIL RULE 4 (HOUSTON CITY CODE §2-2) OR DELAYED TO ANOTHER DAY MAY BE NEVERTHELESS CONSIDERED LATER AT THE SAME CITY COUNCIL MEETING

NOTICE OF MEETING

OF THE

CITY COUNCIL OF THE CITY OF HOUSTON

NOTICE is hereby given that a Regular Meeting of the City Council of the City of Houston will be held TUESDAY, NOVEMBER 27, 2007 at 1:30 p.m. and WEDNESDAY, NOVEMBER 28, 2007 at 9:00 a.m. with the reading of the descriptions, captions or titles of the agenda items by the City Secretary to begin not earlier than 60 minutes before the scheduled commencement, in the Council Chamber, Second Floor, City Hall, 901 Bagby, for the purpose of conducting the regular business and affairs of the City of Houston listed on the attached Agenda.

WITNESS my official signature this the 21st day of NOVEMBER, 2007.

City Secretary	

CERTIFICATE

I certify that the attached notice of meeting was po	osted	on the	Bulletin Board of the C	City Hall
of the City of Houston, Texas, on NOVEMBER 21, 2007 a	at	:	p.m.	
by				
for Anna Rus City Secret				

CITY COUNCIL CHAMBER – CITY HALL 2nd FLOOR – TUESDAY NOVEMBER 27, 2007 -2:00 P.M.

NON-AGENDA

3MIN.	3MIN.	3MIN

- MS. VIVIAN RASHARD 4400 W. Airport, No. 705 77045 713-729-8879 Red Light Cameras
- MS. SHARON ALEXANDER 4331 Oxford 77022 713-691-5871 Bus related
- MR. WILLIAM BARKER 9966 Kirkdale 77089 832-519-4332 The City
- MR. CURTIS MORTON 13426 Ticonderogea 77044 281-459-3964 Officer said okay to park later got ticket
- MR. ALEX JIMENEZ 2501 Tanglewilde 77063 832-272-6044 Surcharges and Police Department
- MR. STEVEN WILLIAMS No address No phone Dan, Patrick, KSEV Radio, Murders of Jews G. I.'s
- MR. LARRY LOVE 1146 Pennygent Lane Channelview TX 77530 281-452-4546 Issues in the Community

SUBJECT: Additional allocation Institute for video surveillance				Category	Page 1 of 1	Agenda Item #
FROM (Department or other	point of ori	gin):	Origination	Date	Agenda	Date
Department of Public Works an	**	-		6-07	-	NV 2 8 7007
DIRECTOR'S SIGNATURE:	, ,	n L	Council Dis	strict affected:	846	
Michael S. Marcotte, P. E., DE	ululs,	Mut 11908	В	,D,E,H,I		
For additional information				lentification of p	rior autho	orizing
Raymond D. Chong, P.E., PTO	E (713) 837-	-0125	Council act			
Deputy Director				06 – Motion #200 05 – Motion #20		
RECOMMENDATION: (Sur		111.				
Approve additional allocation o						F&A Budget:
Amount and Source of Funding: \$65,100.00 Limited Use Roadway & Mobility Capital Fund No. 4034. Previous funding of \$310,300 from Community Development Block Grant, Fund 132 and \$23,000 from						
Central Service Revolving Fund, Fund 116.						
		Viet Vi	11/8/01			
SPECIFIC EXPLANATION: On December 20, 2004, the city purchased design and installation services for a video observation system from the Texas Transportation Institute in the amount of \$23,000.00 to establish a pilot program aimed at monitoring railroad crossings near selected schools. Trains were stopping on tracks located in close proximity to the schools for extended periods of time resulting in unsafe conditions for students walking to and from the campuses and extended emergency response times due to blocked intersections. The video equipment allows the Houston Police Department to better enforce train compliance with applicable City ordinances.						
On April 13, 2005, via Motion I services, additional design servi Motion No. 2006-0359, City Co Transportation Institute.	ces and addi	tional installation servi	ces for the video sur	rveillance system	. On May	10, 2006, via
The Texas Transportation Institute administered the original design and installation of this system and has collected data since the system was activated in June of 2005. As data on the train activity has now been collected for two years, additional computational analyses and reports of train activity are required to aid HPD in enforcing the related City ordinances. The scope of this purchase order is for the Texas Transportation Institute to provide data analysis service and reports for an additional period of 12 months at a cost of \$65,100.00.						
Gary Norman	Jack Whaley, P.E. (Houston Transtar)					
Mark McAvoy						
LaVerne Hollins-McGlothe	en	NACTIONS (TO	IVONIZA MION		~ * * * * * * * * * * * * * * * * * * *	
		REQUIRED AUT	HORIZATION	Cuic	C ID# 20R	XC16
F&A Director:	Other A	uthorization:	Raymond	D. Chong, P.E.,		ly
(1 rattic &	Transportation I	ועונאועונעווע	

Location	Map	RR	District
6100 Bellfort @ Mykawa	533 R	BNSF	D
5800 Griggs @ Mykawa	534 K	BNSF	E
6300 Martin Luther King	534 N	BNSF	E
Dixie @ Mykawa	534 T	BNSF	E
4000 Leeland @ Cullen	494 Y	BNSF	
8500 Manchester	535 A	PTRA	1
900 S. 75 th @ Griggs	535 A	BNSF	I
6900 Lockwood	454 Q	UP	В
1900 Bringhurst	494 J	UP	H
900 Pleasantville	495 K	UP	В
6200 Irvington @ Frisco St	453 Q	PTRA	H
1400 block of Shepherd	492 G	UP	H
500 Houston Ave	493 F	UP	H
1919 Runnels	493 M	UP/BN	I
6600 Airport @ Mykawa	533 R	BNSF	E
Almeda Genoa	574R	BNSF	E
Telephone/Lawndale @Griggs	534H/535A	BNSF/BNSF	I/I
Market St (McReynolds Middle School)	494G	BNSF	В
		· .	

Mayor via City Secretary TO:

REQUEST FOR COUNCIL ACTION

SUBJECT: A mendment and additional appropriation to contingencies and approval of Change Order No. 3 for Improvement from Fountainview Street to Chimney Rock Dri 0002-4.			Felipe Pavement		ige of 2	Agenda Item #	
FROM (Department or o	other point of origin):	-	ation Date		Agen	da Date	
Department of Public W	orks and Engineering		11-1-07		esserie.	NOV 8 8 2007	
DIRECTOR'S SIGNATH	RE:	Counc	il District affected:			JM	
Michael S. Marcotte, P.E	L, DEE		G				
For additional informat J. Timothy Lincoln, P.E.	ion contact:						
Senior Assistant Director	Phone: (713) 837-7074	Ord.#	2006-510 da	ated 0	5/24/0	6	
RECOMMENDATION: (Summary) Approve an ordinance authorizing contract amendment to increase maximum contingency from 5% to 11.26% and appropriate requested funds. Pass a motion to approve Change Order No. 3 in the amount of \$372,140.72. *Trought and Source of Funding: Total additional appropriation of \$489,420.00. \$157,261.00 from Water and Sewer System Consolidated Construction Fund No. 8500 (R-000500 F& A Budget: Michael Construction Fund No. 4027.0)							
Original appropriation of \$6,324,766.70 with \$4,550,807.70 from the Series E Commercial Paper Metro Fund No. 49M and \$1,773,959.00 from Water and Sewer System Consolidated Construction Fund No. 755.							
SPECIFIC EXPLANATIO	N:						
PROJECT NOTICE/JUSTIFICATION: This project was part of the Street Traffic Control Improvement Program and is required to improve traffic flow/circulation and reduce traffic congestion and hazards in service area. DESCRIPTION/SCOPE: This project consists of reconstruction of San Felipe Street from Fountainview Street to Chimney Rock Drive with underground utilities, sidewalks and street lighting and an extension of a 36" water transmission line. Dannenbaum Engineering Corporation designed the project with 307 calendar days allowed for construction. The project was							
LOCATION: The project	ion, Inc. with an original Contract Am is generally bounded by Woodway the west. The project is located in K	on the n	orth, Westheimer on	the sc	outh, C	himney Rock on the	
PREVIOUS CHANGE OR	DERS: Previously approved Change	Orders	are as follows:				
No. 1 Sanitary No. 1 Sescription (1) Perform cleaning & television inspection of existing 12" & 21" Sanitary sewers. (2) Supply and install 6' diameter sanitary sewer manhole complete in place. (3) Remove existing pavement markings, and (4) Supply and install water service connections.							
	REQUIRED AUTHORIZA	ATION			UIC ID) # 20JM04 M)	
F&A Director:	Other Authorization: Jeff Taylor, Deputy Director		Other Authorization Daniel W. Krueger, F	P.E., I			
	Public Utilities Division		Engineering and Con	struct	ion Div	vision	

Public Utilities Division
S:\constr\Admin\CONST\Projects\N-0750-02-3-SanFelipe\ C.O. #3\RCA-revised

	SUBJECT: Amendment and additional appropriation to increase the amount of contingencies and approval of Change Order No. 3 for San Felipe Pavement Improvement from Fountainview Street to Chimney Rock Drive. WBS No. N-000750-0002-4.	Initials	Page 2 of 2
--	---	----------	----------------

<u>Change Orders (Cont.)</u> <u>Amount</u> No. 2 \$115,975.85

Description

(1) Supply and install grated trench drain (2) Supply and install high early strength concrete at intersections (3) Remove and replace asphalt and base material (4) Supply and install junction box (5) Install 6" thick retaining wall and (6) Perform 8", 12", 16" wet connections.

The total cost of Change Order No. 3 is \$372,140.72 out of which \$32,720.73 will be covered using the original 5% contingency, and is necessary to:

- 1. Install manhole drops (4" to 8").
- 2. Supply and install 6" Type "A" Hot Mix Asphaltic Concrete (HMAC) and 2" Type "D" Hot Mix Asphaltic Concrete (HMAC).
- 3. Remove and replace 18" storm sewer with 24" storm sewer (complete in place).
- 5 Increase contract quantities for required unit price items for completion per original design.

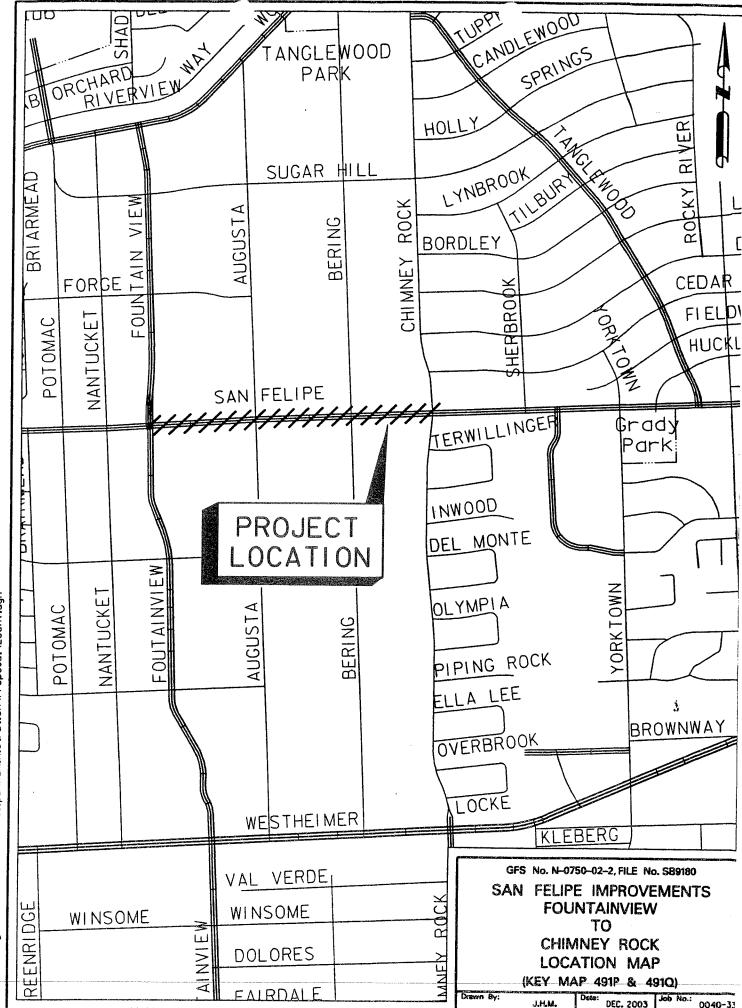
The HMAC was required to provide temporary driveways and to provide a level surface at construction phase transitions for the safety of the traveling public.

The requested appropriation amount of \$489,420.00 will cover the entire cost of Change Order No. 3 and overrun, and will leave a contingency balance of \$150,000.00 for further Change Orders, should they become necessary.

Approval of this amendment will increase the revised Contract amount to \$6,180,574.69 or 14.03% over the original Contract amount.

MSM:DWK:JTL:JAK:JM:ha

c: Velma Laws
Michael K. Ho, P.E
Craig Foster
Susan Bandy
Waynette Chan
Gary Norman
File No.: SB9180



N FILE:g:\1110\0040-33\San Felipe\Administration\Proposal\LOCAT.dgn

PESICN FILE.

Document 00666

CHANGE ORDER No. 3

PROJECT:

San Felipe Street Pavement Improvement from Fountainview Street to Chimney Rock Drive

CONTRACT No .:

62132

PROJECT No.:

N-0750-02-3 (N-0750-02)

TO:

JFT Construction, Inc.

P.O. Box 631054

Contractor and

Address for Written Notice

Houston, TX 77263

1.01 DESCRIPTION OF CHANGES

CONTRACT CHANGE

Amount

Time

ITEM 1 SCOPE:

Install manhole drops (4" to 8")

enocifications coetion

\$3,664.59

1 Day

JUSTIFICATION:

In accordance with contract specifications section 02082(1.02) A.5, on manhole drops, a manhole drop is

required at each of the following locations: Sta.991+78, Sta.

998+08 & Sta.1004+65.

There is no pay item under the contract for manhole drops.

Reference RFI #14, RFI #66 and RFP #6.

Unit Item No

Unit Item Description

Unit Add/Deduct

Qty

Unit Price

Add/Deduct

Amount

169

Install Manhole Drops (4" to 8")

EA 3.00

\$1,221.53

\$3,664.59

ITEM 2 SCOPE:

Supply and install 6" Type "A" HMAC and 2" Type "D"

HMAC

\$82,339.88

7 Days

HIVIAC

PROJECT No.: N-0750-02-3 (N-0750-02)

CHANGE ORDER No. 3

JUSTIFICATION:

Under traffic control plan for the project, two lanes are maintained in each direction- west bound and east bound. In the traffic flow plan under phase III, west bound traffic will ride on new pavement constructed under phase II. The inner lane of east bound traffic will traverse both new and existing pavement.

There is a difference in levels between existing pavement and the new pavement-See attached sketch and photographs.

The new pavement is lower than existing by as much as 12" in some areas. There is need to slope the interface between existing pavement and new pavement so as to carry traffic in a safe manner. In some places, due to this level differential, the sloped interface will extend more than one lane to achieve a safe driving grade.

The design engineer has revised specification for the temporary riding surface for this portion of sloped interface such that maximum interface grade shall be 12% and that the temporary riding surface shall be 6" black base with 2" type D asphalt finish.

The original specification for riding temporary surface, asphalt over compacted existing earth, installed under the previous phase has proved to require frequent maintenance and repairs which has negatively impacted on traffic flow and the quality of riding surface.

There is no pay item under the original contract to perform this work.

Reference RFI #47 & #47A and RFP #15

Unit item No	Unit Item Description	Unit	Add/Deduct Qty	Unit Price	Add/Deduct Amount	
170	Supply and install 6" Type "A" HMAC and 2" Type "D" HMAC	TON	719.00	\$114.52	\$82,339.88	
ITEM 3 SCOPE:	Extension of contract time				\$0.00	18 Days
JUSTIFICATION:	JUSTIFICATION: There was excessive wet weather in January, at the project area.					
	From January 14, 2007, with 26, and 29, it rained daily to the The work scheduled for this concrete pavement work. The	e end perio	of January. od was eart	h work and		

Reference RFI #53

period.

00666-2

make meaningful construction progress during this 15 day

Print Date: 05/23/2007

STANDARD DOC	JUMENI				CHANGE	: OKVER
PROJECT No.: N-075	50-02-3 (N-0750-02)			CH.	ANGE ORDER No.	3
Unit Item No	Unit Item Description	Unit	Add/Deduct Qty	Unit Price	Add/Deduct Amount	
171	Extension of time	DAY	-	\$0.00	\$0.00	
ITEM 4 SCOPE:	Remove and replace 18" storr (complete in place)	n sew	er with 24" S	Storm Sewer	\$51,561.25	5 Days
JUSTIFICATION:	The construction drawings in sewer under the pavement on remain in place (Sta 1001+55 However, the actual size has conformance with current d sewer and inlet leads with at least proposed that the 18" storm. There is no pay item in the storm sewer.	San to Sta been esign east 2 sewe	Felipe Street. 1004+80). determined guidelines 4-inch insider be upgrader	to be 18". In "use storm e diameter" it ed to 24".		
	Reference RFI #13					
Unit Item No	Unit Item Description	Unit	Add/Deduct Qty	Unit Price	Add/Deduct Amount	
172	Remove and dispose of 18" storm sewer. Supply and install 24" Storm Sewer	LF	325.00	\$158.65	\$51,561.25	

ITEM 5 SCOPE:

Bonus for Early Completion in compliance with Document 0700, Article 9.1.4

\$(60,000.00)

0 Days

PROJECT No.: N-0750-02-3 (N-0750-02)

CHANGE ORDER No. 3

JUSTIFICATION:

Time elapsed on this project is 70.45%.

The project is 61.56% in place (inclusive \$200,000

mobilization).

Original contract completion date is 07/09/2007. The contractor has been granted additional 28 days through change order #1 and change order #2.

The contractor's current updated construction schedule (updated end of April, 2007) indicates that the new proposed completion date is August 6, 2007.

The contractor has the following work remaining as of May 20, 2007: 1000 feet of 36" water line installation, 50% street pavement, all driveways on south side of San Felipe and construction of the Median.

The contractor will not complete the above outstanding works by the original completion date or within 30 days there after. 25 days out of the 30 days bonus for early completion may be used to offset additional change orders.

Unit Item No	Unit Item Description	Unit	Add/Deduct Qty	Unit Price	Add/Deduct Amount
141	Bonus for Early Completion	Day	(25.00)	\$2,400.00	\$(60,000.00)

ITEM 6 SCOPE:

Perform work based on the following additional quantities

with

\$294,575.00

0 Days

JUSTIFICATION:

The following are bid item adjustments in compliance with Document 0700, Article 9.1.4

Reference RFI #58, 66,14,30,4,50,53

Unit Add/Deduct Unit Item No **Unit Item Description Unit Price** Add/Deduct Qty Amount 3 Temporary Striping for Traffic Control: 4" 10200.00 LF \$1.00 \$10,200.00 Solid white Stripe 7 Low Profile Barriers for Traffic control LF 3500.00 \$6.00 \$21,000.00 8 21" Tubular markers EA 81.00 \$100.00 \$8,100.00 49 LF 1000.00 \$5.00 Concrete Pavement Expansion Joints \$5,000.00 7-inch Concrete Driveway, including 50 SY 379.00 \$70.00 \$26,530.00 Excavation and removal 51 Temporary Asphaltic Pavement Including SY 3595.00 \$32.00 \$115,040.00 Installation of Materials, Compaction, Maintenance and Removal 75 24-inch diameter storm sewer leads LF 122.00 \$160.00 \$19,520.00 76 30-inch diameter storm sewer leads LF 20.00 \$200.00 \$4,000.00 88 Adjust Existing Manhole Frame and Cover EΑ 24.00 \$900.00 \$21,600.00 to grade

00666-4

Print Date: 05/23/2007

CITY OF HOUSTON

CHANGE ORDER

Date

STANDARD DOCUMENT PROJECT No.: N-0750-02-3 (N-0750-02) CHANGE ORDER No. 3 125 3" Air Inlet/Vacuum Release Valve with EΑ 1.00 \$50,000.00 \$50,000.00 24" Access Manway in 4' diameter Manhole 132 Extra Hand Excavation 143.00 \$95.00 \$13,585.00 TOTALS: \$372,140.72 31 Days 1.02 ACCEPTANCE BY CONTRACTOR Contractor agrees to perform change(s) included in this Change Order for the price and time indicated. The prices for changes include all costs associated with this Change Order. Contractor Signature and Title ACCEPTANCE BY THE CITY 1.03 Project Manager Deputy Director Date

City Engineer

Mayor - City of Houston

CC:

File No. (N-0750-02)

Chief Engineer

Assistant Director

PROJECT No.: N-0750-02-3 (N-0750-02)

CHANGE ORDER No. 3

EXECUTIVE SUMMARY

1.01	CONTRACT PRICE SUMMARY	DOLLAR AMOUNT	PERCENT
A.	Original Contract Price	\$5,420,146.70	100.00%
B.	Previous Change Orders	\$238,287.27	4.40%
C.	This Change Order	\$372,140.72	6.87%
D.	Contract Price	\$6,030,574.69	111.26%

1.02	CONTRACT TIME SUMMARY	DURATION	COMPLETION DATE
A.	Original Contract Time	307 Days	Tuesday, July 10, 2007
B.	Previous Change Orders	28 Days	Tuesday, August 7, 2007
C.	This Change Order	31 Days	Friday, September 7, 2007
D.	Contract Time	366 Days	Friday, September 7, 2007

1.03 TOTAL VALUE OF INCREASES OUTSIDE OF GENERAL SCOPE OF WORK

A. Including this Change Order, the following table is provided to track conditions related to Paragraph 7.1.2.3 of Document 00700 - General Conditions.

CHANGE ORDER No.	AMOUNT ADDED	PERCENT OF ORIGINAL CONTRACT PRICE
1	\$122,311.42	2.26%
2	\$115,975.85	2.14%
3	\$372,140.72	6.87%
TOTALS	\$610,427.99	11.26%

Print Date: 05/23/2007

	DECLIEST FOR COUNCIL A	CTION		
TO: Mayor via City Secretary	REQUEST FOR COUNCIL A	CHON	RCA #	ŧ
SUBJECT: Designation of residenti	ial parking permit area in the	Category #	Page 1 of	Agenda Item#
1200 block of Oxford in the Super N			4	2
Heights.				
FROM: (Department or other point of	<u>of origin):</u>	Origination I) ate	Agenda Date
Dawn R. Ullrich, Director	at a large and Fig. a 1941 a	Nov 2		NOV 2 8 200
Department of Convention and Ente	mainment Facilities	November 16, 2007		
DIRECTOR'S SIGNATURE:		Council Districts affected:		
Dawn	Merih		Н	·
For additional information contact: Liliana Rambo	DI 742.052.0402	Date and identification of prior authorizing		
Liliana Rambo Maria Irshad	Phone: 713-853-8193 Phone: 713-853-8270	Council Action: August 14, 2001 ORD #2001-0759		
RECOMMENDATION: (Summary)	Fnone: / 13-653-62/U	<u> </u>	UKD#	2001-0759
That City Council adopt a motion aut of Oxford in the Greater Heights Sup	horizing the designation of a respect Neighborhood.	sidential parkir	ng permit area	in the 1200 block
Amount of Funding:		***************************************	F &A Budge	: t:
Not Applicable	*		<u> </u>	
SOURCE OF FUNDING: [] Ge	eneral Fund [] Grant Fund	[] Ente	erprise Fund	4
[] Other (Specify)				
SPECIFIC EXPLANATION:				
In August 2001, City Council approv	ed amendments to Chapter 45	(now Chapter	26) of the Co	nde of Ordinances
authorizing the designation of resid	dential parking permit areas in	neighborhoo	ds where exc	cessive commuter
parking is deemed a problem for resi				
It is recommended that the following	r proposed area be decimated	a racidantial	- 	4
street parking at the times of day and	days of the week specified in the	he attachment	parking penni will require a	valid permit. The
Convention and Entertainment Faci	ilities Department (Parking Ma	nagement Div	vision), and F	Public Works and
Engineering (Traffic Engineering Bra	anch) reviewed the applications	s. The requir	ed public hea	ring was held on
October 18, 2007, and all outstanding	g issues have been satisfactorily	resolved.	•	J
The findings and related regulations	for the proposed areas are attac	:hed		
 1200 block of Oxford, both sides 		, ica.		
The designation will be effective 60				
residents of on-street parking regular Parking Management will issue perm				
regulations.	ins within the permit areas and	, alter 60 day	s, emoice me	a posted parking
The maps attached show the propose	ed locations and previously appr	oved areas in	the vicinity, if	any.
cc: Marty Stein, Agenda Director Richard Smith, Public Works (Traffic Engineering)				
Arturo Michel, City Attorney				
•				
	REQUIRED AUTHORIZATION	ON		
F&A Director	Other Authorization	Other /	Authorization	
	Other Mathematica		Authorization	

Designation of Residential Parking Permit Areas: Findings

Application 021307-15-108

Permit Area and Restrictions Proposed by Applicant:

1200 Oxford, between E. 13th and E 12th, both sides, proposed restrictions from 7 am to 5 pm on Monday through Friday.

Findings:

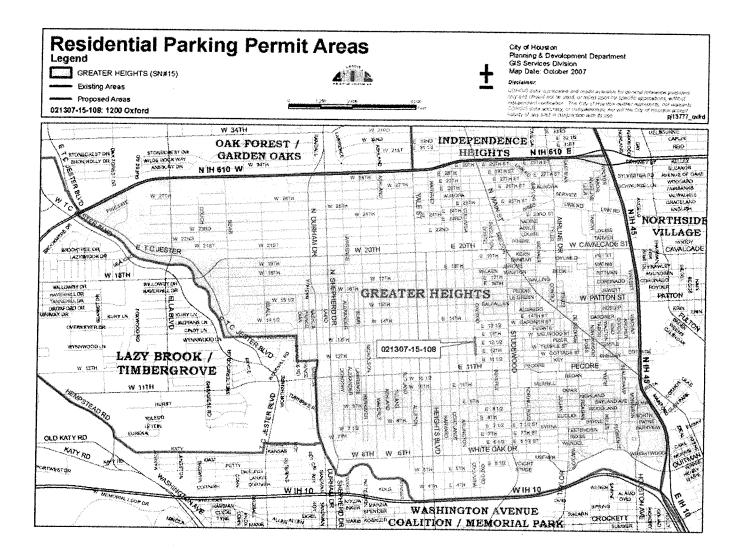
Testimony from the Parking Management Division, approval by the Public Works and Engineering – Traffic Engineering Division, and the public at the October 18, 2007 hearing leads the Parking Official to find:


- A parking problem exists between the hours of 7 am and 5 pm, Monday through Friday.
- More than 60 percent of the 18 available parking spots were occupied. More than 25 percent of cars parked curbside were commuter vehicles generated by students from Reagan High School.
- Excessive commuter parking on the block creates traffic congestion and reduces safety and residential quality.
- Neighborhood support is demonstrated by 85 percent of residents (out of 20 households affected) signing the petition in favor of the permit area.
- No oral testimony in opposition was received at the 10/18/07 hearing.
- Designating a parking permit area is the most cost-effective way to resolve the parking problem.

Parking Official Recommendation:

Designate a Residential Parking Permit Area on the both sides of the 1200 block of Oxford with regulations requiring a valid residential parking permit to park curbside from 7 am to 5 pm, Monday through Friday.

10/30/2007 Page 2 of 4





	REQUEST FOR COUNCIL A	CTION		
TO: Mayor via City Secretary			RCA #	
SUBJECT: Designation of residential Super Neighborhood of the Greater		Category # Page 1 of Ager		Agenda Item#
FROM: (Department or other point of Dawn R. Ullrich, Director	f origin):	Origination Date Agenda Dat		Agenda Date
/Department of Convention and Enter	tainment Facilities	November 16, 2	007	NOV 2 8 2007
DIRECTOR'S SIGNATURE:		Council Districts		
Dawn Wel	lik		D	
For additional information contact:		Date and identifi		
Liliana Rambo	Phone: 713-853-8193	Council Action:		14, 2001
Maria Irshad	Phone: 713-853-8270		ORD#	2001-0759
RECOMMENDATION: (Summary) That City Council adopt a motion aut Neighborhood of the Greater Third V		e residential parki	ng permit :	areas in the Super
Amount of Funding:		F	&A Budge	:t:
Not Applicable			****	
SOURCE OF FUNDING: [] Get	neral Fund [] Grant Fund	[] Enterpi	rise Fund	
[] Other (Specify)				
SPECIFIC EXPLANATION:				
In August 2001, City Council approve authorizing the designation of resid parking is deemed a problem for resid It is recommended that the following on-street parking at the times of day The Convention and Entertainment F Engineering (Traffic Engineering Bra October 18, 2007, and all outstanding	lential parking permit areas in dents. To date, 78 permit areas three proposed areas be desig and days of the week specifie facilities Department (Parking lanch) reviewed the application	n neighborhoods is have been desig gnated residential d in the attachme Management Divis is. The required	where exc nated. parking pe nt will requ sion), and	essive commuter ermit areas, where uire a valid permit. Public Works and
 The findings and related regulations f 2800-2900 block of Eagle, both si 2800-2900 block of Ruth, both sic 2800-2900 block of Rosewood, both 	des les	ched.		
The designation will be effective 60 residents of on-street parking regular Parking Management will issue permanegulations.	ations, post signs and review	resident vehicle p	oarking per	rmit applications.
The maps attached show the propose	ed locations and previously app	roved areas in the	vicinity, if	any.
Marty Stein, Agenda Director Richard Smith, Public Works (Traffic Engineering) Arturo Michel, City Attorney				
	REQUIRED AUTHORIZAT	ION		
F&A Director	Other Authorization	Other Auth	norization	
I WA BITOURI	Out.	Other Aut	, or industry	

Designation of Residential Parking Permit Areas: Findings

Application 020607-67-0107

Permit Area and Restrictions Proposed by Applicant:

2800-2900 Eagle, between Ennis and Delano, both sides, proposed restrictions from 8 am to 7 pm on Monday through Friday.

Findings:


Testimony from the Parking Management Division, approval by the Public Works and Engineering – Traffic Engineering Division, and the public at the October 18, 2007 hearing leads the Parking Official to find:

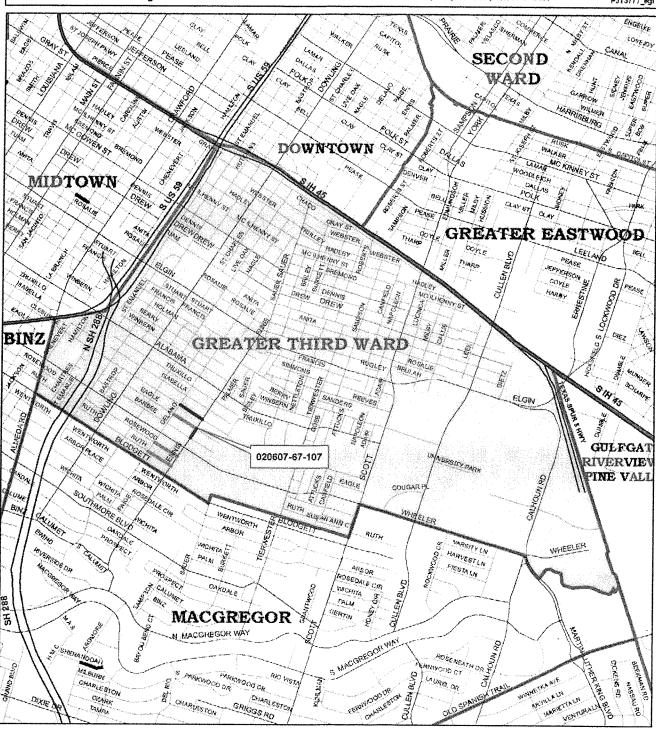
- A parking problem exists between the hours of 9 am and 8 pm, Monday through Friday.
- More than 60 percent of the 23 available parking spots were occupied. More than 25 percent of cars
 parked curbside were commuter vehicles generated by commuters from Texas Southern University.
- Excessive commuter parking on the block creates traffic congestion and reduces safety and residential quality.
- Neighborhood support is demonstrated by 100 percent of residents (out of 22 households affected) signing the petition in favor of the permit area.
- No oral testimony in opposition was received at the 10/18/07 hearing.
- The parking restriction times are consistent with other blocks affected by commuter parking from Texas Southern University.
- Designating a parking permit area is the most cost-effective way to resolve the parking problem.

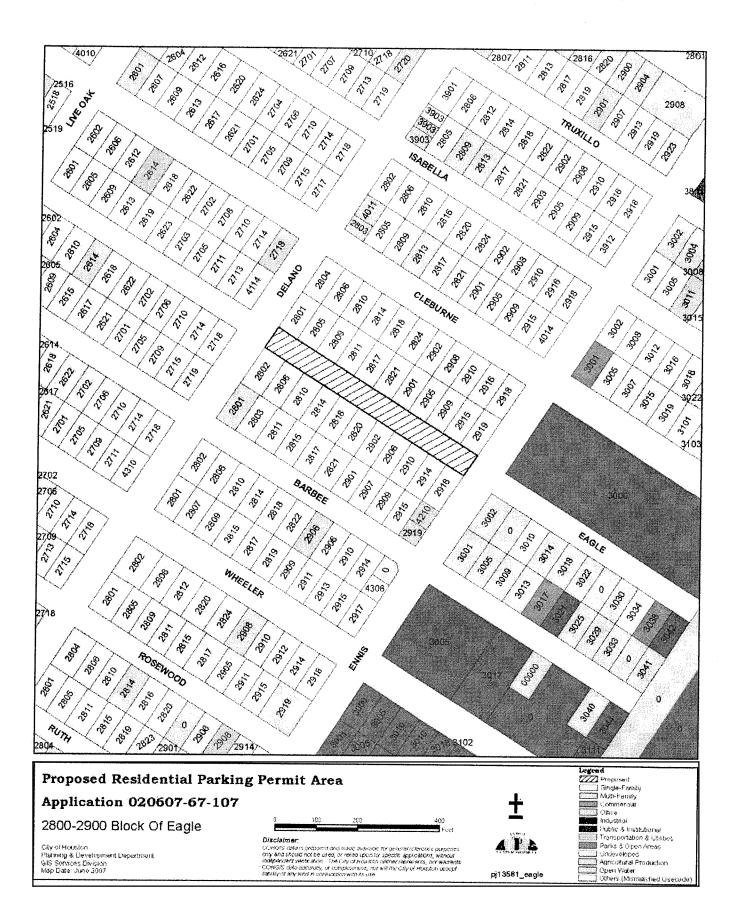
Parking Official Recommendation:

Designate a Residential Parking Permit Area on the both sides of 2800-2900 block of Eagle with regulations requiring a valid residential parking permit to park curbside from 9 am to 8 pm, Monday through Friday.

10/30/2007







REQUEST FOR COUNCIL ACT	ION		
TO: Mayor via City Secretary	RCA #		
SUBJECT: Renaming the Northwest and Southeast Service Centers in honor of two distinguished retired SWMD Employees	Category #	Page 1 of <u>1</u>	Agenda Item#5
FROM: (Department or other point of origin): Department of Solid Waste Management	November 15, 2007		Agenda Date NOV 2 8 2007
Harry J. Hayes, Director of Solid Waste Management	Council Districts A, I	affected:	
For additional information contact: Harry J. Hayes, Director Annette Goldberg Phone: 713-837-9103 Phone: 713-837-9150	Date and identification of prior authorizing Council Action:		
RECOMMENDATION: (Summary) Adopt Council Motion to rename the Northwest and Southeast Service Centers Department employees, Thomas M. Buchanan and Charles R. Idlebird.	s in honor of two	retired Solid	Waste Managemen
Amount and Source of Funding: No funding required		F &A Budget:	
SPECIFIC EXPLANATION:		I	
In accordance with the Mayor's Executive Order 1-47, the Director reques Management facilities: Northwest Service Center, 1245 Judiway, District A, as the Thomas M. Bud Southeast Service Center, 1502 Central, District I, as the Charles R. Idlebir	chanan Northwe	st Service Cent	

Letters of support from the District Council Members, neighborhood civic associations and other stakeholders are attached. Required 30-day public notice was given for both name changes, and no opposing comments were received.

Mr. Thomas M. Buchanan served the City of Houston and the Solid Waste Management Department in many capacities from 1982 to 2007. He became the Director of Solid Waste Management on January 17, 2001 and served in that capacity until he retired on July 31, 2007. Mr. Buchanan, known to all as "Buck," served Houston's citizens with passion, and he was a great leader for the Solid Waste Management workforce. His legacy to the City and Department is enormous. Early in his career as Assistant Director for Fleet Management, he worked to professionalize the maintenance workforce and instituted modern preventive maintenance procedures. Later he created the City's first Recycling Program and challenged the status quo of acceptable solid waste operations standards, which resulted in landfill cost savings in the range of hundreds of thousands of dollars. His leadership and foresight as the City's Debris Manager resulted in a remarkably efficient clean up after the devastating Tropical Storm Allison, and the coordinated effort achieved in the aftermath of Hurricanes Katrina and Rita. As proof of Mr. Buchanan's impact on operations, his managerial effectiveness allowed the Solid Waste Management Department to outbid private haulers and win the City 'contract' to collect 85,000 homes that had been under private service since the 1990's. Thomas M. Buchanan distinguished himself as a friend, co-worker, manager and leader during his 25 years of service. The Solid Waste Management Department is honored to name the Northwest Service Center "The Thomas M. Buchanan Northwest Service Center."

Mr. Charles R. Idlebird served the City of Houston over five decades, from the 1960's into the 21st Century. He was hired in 1965 as a Day Laborer and quickly distinguished himself as a 'can do' employee. Rising through the ranks, he served as District Supervisor from 1974 to 1978, and then was named Superintendent (Division Manager) of the Southeast Service Center, where he spent the next 25 years serving the citizens of Southeast Houston. As Division Manager, Mr. Idlebird led the collection operations for one-quarter of the City's service area. He established a strong reputation as a customer- and employee-friendly manager who could bring out the best in every one on his team. He was well respected by the community and held in the highest esteem by not only his employees, but his senior leaders as well. Mr. Idlebird's leadership allowed solid waste collection to carry on through some of the most critical events in the Department's history, including Hurricane Alicia in 1983; a garbage work stoppage in 1986; and Tropical Storm Allison in 2001. Mr. Idlebird was instrumental in helping the department convert collection operations as equipment options evolved. Starting with open-bed trucks in the 1960s, he managed the change to rear-loader operations in the 1970s and early 1980s, then to side-loaders in the late 1980s and 1990s, and finally to the Department's current automated collection system. Throughout his career, Mr. Idlebird has always been the consummate professional, dedicating countless hours and weekends to ensure that his operation was performing at peak. He was an excellent steward of the City resources entrusted to his care and above all, distinguished himself as a friend, co-worker, manager and leader during his 37 years of service. The Solid Waste Management Department is honored to name the Southeast Service Center the "Charles R. Idlebird Southeast Service Center."

F&A Director:	Other Authorization:	Other Authorization:



CITY OF HOUSTON

Interoffice

Correspondence Toni Lawrence District A

To:

Mayor Bill White

From:

City Council

Council Member Toni Lawrence

Date:

October 22, 2007

Subject: Renaming the Northwest Service Center

as the Thomas M. Buchanan Service

Center.

Mayor White,

I strongly support the renaming of the SWMD Northwest Service Center at 1245 Judiway as the Thomas M. Buchanan Service Center. Mr. Buchanan served the City of Houston selflessly for 25 years and the renaming will honor the leadership and commitment he showed while leading a department of 500 employees that served almost 300,000 households. Buck was praised by Mayor White for his organizational and management skills and noted his leadership in developing, organizing and carrying out debris removal plans following natural disasters such as Hurricane Rita in 2005 and Tropical Storm Allison in 2001. Following Allison, the Department under Buchanan's direction maintained its regular collections schedule while simultaneously collecting one year's worth of debris volume in 2 months.

Regards,

Toni Lawrence

Houston City Council-Member, District A



November 15, 2007

City of Houston Harry J. Hayes, Director Attn: Annette Goldberg Solid Waste Management Department 611 Walker, 12th Floor Houston, TX 77002

Dear Mr. Hayes,

It is with great respect and consideration that I submit this letter of support for the renaming of the Southeast Service Center as the Charles R. Idlebird Center. Mr. Idlebird's exceptional service to the City of Houston merits this honor and recognition.

Please feel free to contact my office if I can be of further assistance regarding this letter of support.

Sincerely,

Carol Alvarado Council Member, District I October 8, 2007

The Honorable Bill White

City Hall Annex

900 Bagby

Houston, Texas 77022

To:

The Honorable Mayor Bill White

Re:

Re-Naming the Lawndale Solid Waste Service Center

Dear Mayor:

I am president of the Harrisburg Civic Club in the southeast side of Houston. Our community has had a very positive working relationship with the Solid Waste Management's Lawndale Service Center and its former manager, Mr. Charles Idlebird. We appreciate the quality of service Mr. Idlebird and his staff have provided us over the years. I fully support the re-naming of this center in Mr. Idlebird's honor.

Sincerely,

Cloredia Hawkins

President of the Harrisburg Civic Club

October 8, 2007

To: The Honorable Mayor Bill White

Re: Re-Naming the Lawndale Solid Waste Service Center

Dear Mayor:

I am president of the Harrisburg/Manchester/Magnolia Park Super Neighborhood # 65, #82 in the southeast side of Houston. Our community has had a very positive working relationship with the Solid Waste Management's Lawndale Service Center and its former manager, Mr. Charles Idlebird. We appreciate the quality of service Mr. Idlebird and his staff have provided us over the years. I fully support the re-naming of this center in Mr. Idlebird's honor.

Sincerely,

Dixie Picha

President of the Harrisburg/Manchester/Magnolia Park

Super Neighborhood #65 #82

Life Picho

October 6, 2007

The Honorable Bill White

City Hall Annex

900 Bagby

Houston, Texas 77022

To:

The Honorable Mayor Bill White

Re:

Re-Naming the Lawndale Solid Waste Service Center

Dear Mayor:

I am president of the Manchester Civic Club in the southeast side of Houston. Our community has had a very positive working relationship with the Solid Waste Management's Lawndale Service Center and its former manager, Mr. Charles Idlebird. We appreciate the quality of service Mr. Idlebird and his staff have provided us over the years. I fully support the re-naming of this center in Mr. Idlebird's honor.

Sincerely,

-Gloria Ramon

President of the Manchester Civic Club



September 28, 2007

Honorable Mayor Bill White Honorable Members of Houston City Council P.O. Box 1562 Houston, TX 77002

Dear Mayor White and Members of City Council:

This letter is written in support of an initiative of the Department of Solid Waste Management to rename its Northwest Service Center in honor of former director Thomas "Buck" Buchanan.

Mr. Buchanan served the city for more than twenty-five years. He earned the respect and admiration of both his employees and the citizens of Houston. His work ethic was legendary. He had a gift of bringing out the best of everyone around him and by following his example the employees of the Solid Waste Management Department deliver excellent city services.

It is appropriate to rename a Service Center in honor of Buck's life of service.

Sincerely,

Robin Blut

Executive Director

Robin Blut



October 12, 2007

City of Houston Solid Waste Management Department ATTN: Mr. Harry Hayes, Director P. O. Box 1561 Houston, TX 77251

Dear Mr. Hayes,

It is my understanding that the City of Houston is considering renaming an existing building after Mr. Thomas (Buck) Buchanan, a long-time employee, and retired Director, of the city's Solid Waste Management Department. The purpose of this communication is to express my total support, and the support of Allied Waste Services, for this project.

Mr. Buchanan always represented the City of Houston in a most professional and honorable manner; and no one will be more surprised by this honor than Buck. In my humble opinion, that speaks volumes about the man's character and his approach to life, all of which spilled over to the folks he encountered every day.

Buck Buchanan's service to the city was exemplary. The City of Houston now has an opportunity to make an appropriate expression of gratitude.

Sincerely, Allied Waste Services

Raymond

Raymond Franks Manager Business Development Houston District





WASTE MANAGEMENT, INC.

1001 Fannin Street Suite 4000 Houston, Texas 77002 (713) 394-5036 (713) 394-2145 Fax

November 5, 2007

The Honorable Bill White Mayor of Houston P.O. Box 1562 Houston, TX 77251

Dear Mayor White,

Re: Thomas Buchanan

Charles Idlebird

I appreciate the opportunity to submit this letter to support naming the Southeast and Northwest Service Centers for Charles "Papa Bird" Idlebird and Thomas "Buck" Buchanan. These fine individuals served the City of Houston for a combined 63 years, and I have had the pleasure of working with these icons for eight of those years.

The wealth of knowledge and experience these men have contributed is truly immeasurable. We have all benefited from the technologies that they have helped develop and implement in order to improve trash collection and disposal in our City. The City of Houston is a national leader in the solid waste industry and much of the credit for the many successful programs such as city-wide automated collection and an efficient transfer station and disposal system should go to these two men.

I am delighted to have the opportunity to express my gratitude for their accomplishments and achievements which have been of great benefit to the citizens of this great City. Naming these centers after these distinguished public servants as a token of appreciation would certainly be in order, and I support the recommendation.

Sincerely,

Everett Bass Vice President

Public Sector Services & Community Relations

Waste Management

xc: Harry Hayes, Director

ulred Bass

Solid Waste Management Department



November 1, 2007

Harry Hayes Director, Solid Waste Management City of Houston 611 Walker, 12th Floor Houston, Texas 77002

RE: Support Letter for Renaming Support Center

Dear Harry,

It is without reservations that on behalf of all the employees of Republic Services, I support the renaming of the City of Houston Northwest Support Center in honor of Thomas (Buck) Buchanan. I have had the pleasure of knowing and working with Buck since early 2000. Buck and I have negotiated contracts together, attended meetings together, and even picked up waste at numerous volunteer gatherings.

The City could not make a more correct and thoughtful decision than to name a service center after a person that has done so much for the City of Houston and given so much of his life, both professionally and personally, to the City.

Congratulations to Buck and to the City for this prestigious honor.

Sincerely,

William C. Linthicum

Area President

Republic Services, Inc.

Chairman

Houston Clean City Commission (Keep Houston Beautiful)

PUBLIC NOTICE OF PROPOSED NAME CHANGE OF CITY OF HOUSTON BUILDING

The City of Houston asks for comments by the public regarding its proposal to rename the Northwest Service Center as the:

Thomas M. Buchanan Center

Comments may be made in writing by delivering comments in person to:

City of Houston
Harry J. Hayes, Director
Attn: Annette Goldberg
Solid Waste Management Department
611 Walker, 12th Floor
Houston, TX 77002

emailing comments to:

annette.goldberg@cityofhouston.net

mailing comments to:

City of Houston Harry J. Hayes, Director Attn: Annette Goldberg Solid Waste Management Department 611 Walker, 12th Floor Houston, TX 77002

All comments must be received by the City November 15, 2007.

PUBLIC NOTICE OF PROPOSED NAME CHANGE OF CITY OF HOUSTON BUILDING

The City of Houston asks for comments by the public regarding its proposal to rename the Southeast Service Center as the:

Charles Idlebird

Comments may be made in writing by delivering comments in person to:

City of Houston
Harry J. Hayes, Director
Attn: Annette Goldberg
Solid Waste Management Department
611 Walker, 12th Floor
Houston, TX 77002

emailing comments to:

annette.goldberg@cityofhouston.net

mailing comments to:

City of Houston
Harry J. Hayes, Director
Attn: Annette Goldberg
Solid Waste Management Department
611 Walker, 12th Floor
Houston, TX 77002

All comments must be received by the City November 15, 2007.

REQUEST FOR COUNCIL ACTION

y	<u>*</u>				
SUBJECT: That Council adopt execution of a Compromise & SCity of Houston and EMCOR GOYORK International, Inc. ("York"), of \$1,962,279.08 and pass a magnificant Pre-purchase at Geoperic 424D, WBS# A-000091	Settlement Agreement ("CSA") bowan, Inc. f/k/a Gowan, Inc. ("Goto settle a claim and appropriat notion to accept work on the Corge Bush Intercontinental Airpo	petween the owan"), and ing the sum entral Plant ort/Houston,	Category # 6 & 7	Page 1 of <u>2</u>	Agenda Item
FROM (Department or other p	oint of origin):	Origination	n Date	Agenda D	ate
Legal Department	:	11/10	,/07	NOV	/ 2 8 2007
DIRECTOR'S SIGNATURE:		Council Di	strict affecte B	d:	
For additional information cor Malinda York Crouch - Legal Eric R. Potts - HAS ACC John S. Kahl - HAS	htact: Phone: 713.247.2015 Phone: 281.233.1999 Phone: 281.233.1941	Council ac	dentification tion: (O) 1999-07	•	thorizing
RECOMMENDATION: (Summa That Council adopt an ordinance ("CSA") between the City of House ("York"), to settle a claim and app	e approving and authorizing the ston and EMCOR Gowan, Inc. f.	/k/a Gowan,	Inc. ("Gowan"), and York I	ntemational, Inc.

AMOUNT OF FUNDING

\$1,962,279.08

amount.

A.0091.24

F&A Budget:

SOURCE OF FUNDING:

[] General Fund

[] Grant Fund

[] Enterprise Fund

[X] Other (Specify) HAS-Sub Lien Bond 1998B AMT Construction (8006)

SPECIFIC EXPLANATION:

FOR SETTLEMENT PURPOSES ONLY

Plant Equipment Pre-purchase to install and retrofit chillers at George Bush Intercontinental Airport/Houston, Project 424D, CIP No. A-0091, approving the final contract amount of \$16,115,483.67 or 4.97% more than the original contract

The Contractor, Gowan, Inc., ("Gowan"), has completed all the work required under their contract dated July 27, 1999 in the amount of \$15,352,000.00 for Central Plant Pre-purchase at George Bush Intercontinental Airport/Houston. During construction, Othon, Inc. inspected this project. The inspector was Mr. Jeff Jackson.

Gowan presented a claim for damages for alleged delays in the construction for Gowan and its subcontractors, including its subcontractor, York International, Inc., ("York"), to the City Engineer in the amount of \$6,864,676.28. The City Engineer awarded \$1,852,278.08 to Gowan, but Gowan refused to accept the award and filed a lawsuit on the claim. Gowan has offered to settle this claim for \$1,962,279.08 (the amount of the Engineer's Decision plus \$110,000.00). After thoroughly investigating the claim, the Legal Department and the Houston Airport System recommend that Council adopt an ordinance approving and authorizing a CSA between Gowan, York and the City of Houston to settle the claim and that Council appropriate the sum of \$1,962,279.08 to fund the CSA. The Legal Department has prepared the documents necessary to settle the claim.

	REQUIRED AUTHORIZATION			NOT
F&A Director: Budgets	Other Authorization:	Other	Kuthorization: Kae	

F&A 011.A REV. 3/94 7530-0100403-00 Richard M. Vacar, A.A.E.

Date '	Subject: That Council adopt an ordinance approving and authorizing the execution of a Compromise & Settlement Agreement ("CSA") between the City of Houston and EMCOR Gowan, Inc. ("Gowan"), and York International, Inc. ("York"), to settle a claim and appropriating the sum of \$1,962,279.08 and pass a motion to accept work on the Central Plant Equipment Pre-purchase at George Bush Intercontinental Airport/Houston, Project 424D, WBS# A-000091-0004-4-01, Contract No. 50637.	Originator's Initials	Page 2_ of2
--------	--	--------------------------	----------------

The final amount of the contract, including Change Orders Nos. 1-3 in the amount of \$763,483.67 and excluding the CSA will be \$16,115,483.67 which is 4.97% more than the original contract. The changes were for modification of the chilled water supply and return, modification of the evaporators and furnishing of an extended warranty on four chillers.

Gowan did not meet its 0.65% M/WBE goal. According to the Office of Affirmative Action and Contract Compliance, Gowan's final participation was 0.59%. The Office of Affirmative Action and Contract Compliance awarded Gowan a "Satisfactory" rating.

cc: Ms. Marty Stein

Mr. Anthony W. Hall, Jr.

Ms. Susan T. Taylor

Ms. Velma Laws

Mr. Richard M. Vacar

Mr. Eric R. Potts

Mr. David Arthur

Ms. Kathy Elek

Mr. Frank D. Crouch

Mr. John S. Kahl

Mr. Adil Godiwalla

Mr. Dara N. Umrigar

Ms. Janice Phillips

Mr. J. Goodwille Pierre

1100				
To:	Mayor via City Secretary	REQUEST FOR COUNCIL ACTION	V	
SU	BJECT: Accept Work for On-Call Drainage	e System Repair (Work Order Contract);	Page	Agenda Item #
WE	3S No. M-000243-0002-4.		1 of 2	n
FR	OM (Department or other point of origin)	: Origination Date		Agenda Date
Dej	partment of Public Works and Engineering	11/7/0	7	NOV 2 8 2007
DIR	RECTOR'S SIGNATURE:	Council District af	fected:	· A · · · · · · · · · · · · · · · · · ·
Mic	MullSont 1029 vs chael S. Marcotte, P.E. DER	B,C,D,E,G,	ملانمد آ	
	additional information contact:	Date and identifica	ition of prior	authorizing
<		Council action:		
J. T	imothy Lincoln, P.E.	Ord. #2005-1403 da	ited 12/20/20	05
Sen	ior Assistant Director Phone:	(713) 837-7074		
REC	COMMENDATION: (Summary) Pass a motion	on to approve the final Contract Amount of	of \$1,750,595	.02 or 4.11% under
the	original Contract Amount, accept the Work	and authorize final payment.		

Amount and Source of Funding: No additional funding required.

Total appropriation of \$1,998,447.50 from the Storm Water Fund, Fund No. 227

SPECIFIC EXPLANATION: This Contract provides for negotiated work orders to address storm drainage issues Citywide. Approximately \$1,000,000.00 of the total Fund No. 227 allocation was provided for in the FY06 budget. Funding for the remaining allocated amount was submitted as part of the FY 07 budget.

PROJECT NOTICE/JUSTIFICATION: This project provided on-call services on a Work Order basis to do repairs on the City's storm sewer system as generated by citizen complaint or by Right-of-Way Maintenance Division.

<u>DESCRIPTION/SCOPE:</u> This project consisted of all on-call projects to make various repairs to the drainage system Citywide. The Contract duration for this project was 365 calendar days. The project was awarded to Total Contracting Limited with an original Contract Amount of \$1,825,650.00.

LOCATION: The project locations were determined as drainage issues were identified and Work Orders were assigned.

CONTRACT COMPLETION AND COST: The Contractor, Total Contracting Limited, has completed the Work under the subject Contract. The project was completed within the Contract Time. The final cost of the project, including overrun and underrun of estimated bid quantities and previously approved Change Order Nos. 1, 2 & 3 is \$1,750,595.02, a decrease of \$75,054.98 or 4.11% under the original Contract Amount.

The decreased cost is a result of differences between planned and measured quantities. This decrease is primarily due to underrun in Bid Item No. 6 – Remove and replace concrete median/Island, Bid Item No. 18 – 36" RCP (ASTM C-76, class III) storm sewer pipe; Bid Item No. 19 - 42" RCP (ASTM C-76, class III) storm sewer pipe; Bid Item No. 21 - 54" RCM (ASTM C-76, class III) storm sewer pipe; Bid Item No. 22 - 60" RCM (ASTM C-76, class III) storm sewer pipe; Bid Item No. 25 – 24" CMP storm sewer Outfall as per HCFCD Standard drawing; Bid Item No. 31 – 60" CMP storm sewer Outfall as per HCFCD Standard drawing; Bid Item No. 34 – Foundation (filter & crushed); Bid Item No. 37 – Type C1 inlet cast-in-place or Precast; Bid Item No. 38 – Molding existing "Type C1" inlet with Type C-2 inlet extension; Bid Item No. 39 – Type C-2 inlet cast-in-place or Precast; Bid Item No. 40 - Type E inlet with ring and cover; Bid Item No. 41 – Extra depth Type B-B inlet; Bid Item No. 42 – Extra depth Type C1 inlet; Bid Item No. 43 – Cut, fill and abandon existing pipe; Bid Item No. 48 – Timber bent for storm sewer Outfall as per HCFCD Standard drawing which were not necessary to complete the Work.

\	attain as per rior ob standard draft	ing which were not necessary to comp	ficte the WOIK.
	REQUIRED A	UTHORIZATION	CUIC ID# 20JM06
F&A Budget:	Other Authorization:	Daniel W. Krueger, P.E., Depo	•

Date: SUBJECT: Accept Work for On-Call Drainage System Repair Originator's Page (Work Order Contract); WBS No. M-000243-0002-4. **Initials** 2 of 2 M/WBE PARTICIPATION: The M/WBE goal for this project was 17%. According to Affirmative Action and Contract Compliance Division, the participation was 14.61%. Contractor's M/WBE performance evaluation was rated unsatisfactory. MSM:DWK:JTL(J)K:JM:ha Michael Ho, P.E c: Velma Laws Susan Bandy Craig Foster File No. SM5050

TOTAL CONTRACTING LIMITED

LIST OF WORK ORDERS M-000243-0002-4

.O. Io	Locations	Status	Council District
1 Valley Forest		Complete	В
2	Skyscraper Shadows	Cancelled	N/A
3	Parkwood	Complete	D
4	Saint Street	Complete	С
5	Briar Hollow	Complete	G
6	Green Lee	Cancelled	N/A
7	Post Oak/ lafayette	Complete	G
8	Cedar Lake	Complete	E
9	Memorial Dr. Sink Hole	Complete	G
10	Market Street	Complete	E
11	Kingwood(Revised)	Complete	Е
12	McHenry	Complete	l l

Summary of MWDBE Activities

Project Description/#: On-Call Drainage System Re	epair. M-000243-0002-4. C61627/#4600004141	MM/DDC Cool of guard of posterior 470/
Prime Contractor: Total Contracting Limited	Change Ordons, \$175.054.00)	MWDBE Goal at award of contract: 17%
Amount of Contract: \$1,825,650.00	Change Orders: \$(75,054.98)	Final Contract Amount: \$1,750,595.02
Amount of MWDBE goal with change order:	\$297,601.15	MWDBE actual participation: 14.61%
Original MWDBEs listed on RCA		List of original MWDBE, that
& Letter of Intent	MWDBEs Used:	were not used:
Bedo Construction Products, Inc.	Bedo Construction Products, Inc.	
Two-Way Barricade Equipment Sales & Rentals, Inc.	Two-Way Barricade Equipment Sales & Rentals, Inc.	
was not achieved and why the original MWDBE	ercentage of shortage. Briefly state the reason give s listed in the RCA were not used: 05.02 from \$1,825,650.00. Because of this, Total Contr	
or as many flagmen as originally planned.	3.02 Holl \$1,023,030.00. Decause of this, Total Conti	acting Elithed did not use as much pipe
or as many hagmen as originally planned.		
Briefly state reason given by MWDBE why they	were not used or not used to the full amount origin	ally projected:
	Approved by:	
(SEA) (M) (A) :		
June Non		May 10, 2007
Jean Abercrombie Contract Compliance Officer	Joseph Kurian, Division Manager Contract Compliance Section	Date

REQUEST FOR COUNCIL ACTION

SUBJECT: Accept Work for Sanit	tary Sewer Rehabilitation by C	ured-In-	Page	Agenda Item
Place Pipe Method WBS# R-000266-00A	.6-4		1 of 1	* 8
FROM (Department or other poin	nt of origin):	Origination		Agenda Date
Department of Public Works and E	Department of Public Works and Engineering		5-07	NOV 2 8 2007
DIRECTOR'S SIGNATURE	30>	Council District affected:		
Michael S. Marcotte, P.E., DEE, D	irector	A, B, C, D, F, G, H and I		
For additional information conta	ct:	Date and ide	entification of prio	r authorizing
Joseph G. Majdalani, P.E. Sr. Assistant Director Ph	one: (713) 641-9182	Ordinance N	o. 2004-544 dated,	06/02/2004
Pass a motion to approve the final caccept the work, and authorize final	contract amount of \$4,302,309.	19, which is 2	.84% under the orig	ginal contract amount,
Amount and Source of Funding: Original appropriation of \$4,782,15 System Consolidated Construction	55.00 for construction and cont	<i>u</i> , , ,	Water and Sewer	F&A Budget:
SPECIFIC EXPLANATION:				
PROJECT NOTICE/JUSTIFICA place pipe method to deteriorated so			ided sanitary sewer	rehabilitation by cured-in-
DESCRIPTION/SCOPE: This pro awarded to Insituform Technologies 07/06/2004 and the project had 730	s, Inc. with an original contrac	t amount of \$4		
LOCATION: The project was located	ated at various locations within	Council Distri	icts A, B, C, D, F, C	G, H and I.
contract. The contract was complet \$125,872.85 or 2.84% under the oranticipated.	ed within the required time.	The final cost	of the project is \$4.	,302,309.19, a decrease of
M/WDBE PARTICIPATION: The Compliance Division, the actual par Action.	e M/WDBE goal for this proje ticipation was 20.34%. The cor	ect was 17%. Antractor was aw	According to Affirm rarded a "Outstanding	native Action and Contract ng" rating from Affirmative
MSM:JT:JGM:RK:FOS:mf Attachments				
	cheel He DE C	Zantas		
C: Velma Laws Mic Project File 4258-14	chael Ho, P.E. Craig I REQUIRED AUTHOR		CU	JIC ID# 20JGM218
F&A Director:	Other Authorization:		Other Authorizati	on: NOT
			Jeff Taylor, Deputy	Director

4258-14		Sanitary Sewer Rehabilitation by Cured-In-Place		
		Pipe Method (LDS)		
WBS No.	R-000266-00A6-4	Insituform Technologies, Inc.		
WORK ORDER	KEY MAP	Subdivision	BASIN	CD
19	450U	RULAND PLACE	IA027	А
1	373W	IMPERIAL VALLEY	IV118/IVU01	В
1add	373W	IMPERIAL VALLEY	IV118/IVU01	В
10	412D	GREENRIDGE NORTH	IV120	В
15	373S	GREENBRIAR NORTH	NG114	В
16	455H	CHATWOOD PLACE	FBP07	В
21	451C	IRVINGTON	NW137	В
14add	451C	IRVINGTON	NW137	В
17	532J	GLENBURNIE	SW201	С
18	531R	MEYER PARK	SWU02	С
2	571X,W	BRIARGATE	GRP01/GR016	D
12	572N	SOUTHMONT ANNEX	WEP02	D
12add	572N	SOUTHMONT ANNEX	WEP02	D
13	493N	FAIRVIEW	AS087	D
20	493Y	WASHINGTON TERRACE	SB163/SB125	D
24	611B	QUAIL BRIDGE	SBP12	D
23	531A	SHARPSTOWN INDUSTRIAL PARK	SW082	F
11	488Z	ASHFORD PARK	IV120	G
3	452N,S	SHEPARD FOREST	IA044	Н
4	452T,S	LAZYBROOK	IA044	Н
5	452T	LAZYBROOK	IA044	Н
9	493A,493B	NORHILL	II117	Н
6	534G	PINE VALLEY	SBP19	ı
6 add	534G	PINE VALLEY	SBP19	1
7	534G	PINE VALLEY	SBP19	1
8	534M	ROE	SBP15	11
14	534M	PARKHOLLOW PLACE SHOPPING CENTER	SB078	ı
22	535T	GLENBROOK VALLEY	SBP12	[[
25	534G	BROOKLINE	SBP19	l l
26	535P	PARK PLACE COUNTRY CLUB	SB027	I
				1

REQUEST FOR COUNCIL ACTION

Sliplining and Pipe Bu	F: Accept Work for Sanitary Sewer Rehabilitation by Sliplining and Pipe Bursting Methods WBS# R-000266-00A8-4		Agenda Item #		
FROM (Department or other poin	t of origin):	Origination Date	Agenda Date		
Department of Public Works and E	ngineering	11/17/07	NOV 2 8 2007		
DIRECTOR'S SIGNATURE: Michael S. Marcotte, P.E., DEE, D	302	Council District affected:			
Michael S. Marcotte, P.E., DEE, D	irector	A, B, D, E, H and I			
For additional information contact	ct:	Date and identification of p Council action:	rior authorizing		
Joseph G. Majdalani, P.E. Sr. Assistant Director Pho					
RECOMMENDATION: (Summary Pass a motion to approve the final caccept the work, and authorize final	ontract amount of \$3,614,204.9	94, which is 0.58% over the or	iginal contract amount,		
Amount and Source of Funding: Original appropriation of \$3,916,93 Consolidated Construction Fund No.	6.00 for construction and conti		F&A Budget:		
SPECIFIC EXPLANATION:					
PROJECT NOTICE/JUSTIFICA sliplining and pipe bursting method		-	•		
DESCRIPTION/SCOPE: This property was awarded to Insituform To date was 08/02/2004 and the project	echnologies, Inc. with an origin	al contract amount of \$3,593,3			
LOCATION: The project was loca	ted at various locations within	Council Districts A, B, D, E, F	I and I.		
contract. The contract was complet \$20,806.79 or 0.58% over the origin	red within the required time. T	he final cost of the project is \$	63,614,204.94, an increase of		
MWDBE PARTICIPATION: The Compliance Division, the actual p Affirmative Action. JIMUL JS MSM:JT:JGM:RK:FOS:mf Attachments					
c: Velma Laws Michael Ho	o, P.E. Craig Foster				
Proiect File 4257-49	REQUIRED AUT	THORIZATION	CyIC ID# 20JGM217		
F&A Director:	Other Authorization:	Other Authorization:	for NOT		
		Jeff Taylor, Deputy Dire	ector		

4257-49		COUNCIL DISTRICTS		
WORK ORDER	KEY MAP	SUBDIVISION	BASIN	CD
16	410R	Woodland Trails North Sec 3	WO126	Α
17	410R	Woodland Trails North Sec 7	WO126	A
18	411N	Woodland Trails North Sec 1	WO126	A
7	373W	Imperial Valley	IV112	В
8	373S	Imperial Valley	IV112	В
9	373W	Imperial Valley Sec 5	IV112	В
10	373W	Imperial Valley Sec 5	IV112	В
12	373W	Greenridge North Sec R/P	IV119	В
4	572R	Canterbury Village	ASO19	D
5	572R	Canterbury Village	ASO19	D
6	572R	Canterbury Village	ASO19	D
19	493N	Fairview	ASO87	D
20	493N	Weston	ASO87	D
21	493P	Fairgrounds Extn	ASO87	D
23	493P	Baker W/R SSBB	ASO87	D
24	574J	King Estates Sec 1	CH011	D
11	576E,J	Sun Valley Sec 2	WC006	E
27	338C	Hidden Echo	CB008	E
1	453W	Houston Heights	II119	H
2	493A	Houston Heights	II119	H
3	493A	Houston Heights	II119	Н
13	373W	Greenridge North T/H Sec 10 W/R	IV119	H
14	373W	Greenridge North Sec 9 R/P	IV119	Н
15	373W	Greenridge North Sec 9 R/P	IV119	Н
25	493H	A.C. Allen	11111	Н
22	493P	Baker W/R SSBB	ASO87	<u> </u>
2		A STATE OF THE STA	100 100 100 100 100 100 100 100 100 100	

REQUEST FOR COUNCIL ACTION

SUBJECT: Accept Work for Sani Inspection in Support WBS# R-000266-00E	of Rehabilitation	sion		Page 1 of 1	Agenda Item #	
FROM (Department or other poi	nt of origin):	Origination	Date	Agenda Date		
Department of Public Works and E	Engineering	-	6/07	-	2 8 2007	
DIRECTOR'S SIGNATURE: Michael S. Marcotte, P.E., DEE, D	///yus- pirector	Council District affected: A, B, C, D, E, F and I				
For additional information conta Joseph G. Majdalani, P.E. Sr. Assistant Director	one: (713) 641-9182	Date and identification of prior authorizing Council action: Ordinance No. 2004-1156 dated, 11/09/2004				
RECOMMENDATION: (Summary Pass a motion to approve the final caccept the work, and authorize final	contract amount of \$689,185.66	, which is 2.1	9% under the origin	al contract	amount,	
Amount and Source of Funding: No additional funding required. Original appropriation of \$758,951.00 for construction and contingencies from Water and Sewer System Consolidated Construction Fund No. 755.						
SPECIFIC EXPLANATION:						
PROJECT NOTICE/JUSTIFICA of rehabilitation to deteriorated sew	TION: Under this project the correr collection systems throughou	ntractor provid t the City.	ed cleaning and telev	vision inspe	ection in support	
DESCRIPTION/SCOPE: This pro The project was awarded to Chief E with an original contract amount of days for completion.	Environmental Surveys, Inc., who	o subsequentl	y changed their nam	e to Chief	Solutions, Inc.	
LOCATION : The project was loca	ted at various locations within (Council Distri	cts A, B, C, D, E, F	and I.		
CONTRACT COMPLETION AN completed within the required time. original contract amount. Fewer ser	D COST: The contractor has The final cost of the project is	completed the	e work under the co	ontract Tl	he contract was .19% under the	
M/WDBE PARTICIPATION: No	M/WDBE participation goal wa	ns established	for this project.			
MSM:JT:JGM:RK:FOS:mf Attachments						
	chael Ho, P.E. Craig Fo	oster			,	
Project File 4277-23	REQUIRED AUTHORI	ZATION	CU	IC ID# 29.	JGM200	
F&A Director:	Other Authorization:		Other Authorization	ay/or	MOT	

F&A 011.A REV. 3/94 7530-0100403-00

E\FORMS\RCA\RCAAWARD.GEN (Rev. 04/18/2001)

4277- 23		Sanitary Sewer Cleaning and Television		
		Inspection in Support of Rehabilitation		
WBS No.	R-000266-00B9-4	Chief Environmental Surveys, Inc.		
WORK ORDER	KEY MAP	Subdivision	BASIN	CD
2	451G-451K	ROSSLYN	NW168	A
3	451E-F-G	ROSSLYN	NW168	Α
14	450C	HAHLS SUBURBAN FARM	NW143	A
17	411U	INWOOD FOREST	NW165	Α
11	454C,D,G,H	BUCKINGHAM PLACE	FB011	В
15	372V	ESPLANADE	IV123	В
25	455G	LAKE FOREST	FBP07	В
23	532H	SOUTHGATE	AS035	С
28	530Y	FONDREN SW NORTHFIELD	SW045	С
10	533Y	SUNNYSIDE EXTENSION SOUTH	CH018	D
13	493X	ALMEDA PLACE	SB127	D
19	534T	SOUTH PARK	SB109	D
24	533M	BELMONT	SB169	D
26	533G	SOUTHWOOD OAKS	SB194	D
27	571Y	RIDGE GATE	GRP06	D
12	536S	MEADOW CREEK VILLAGE	SBP09	E
21	528C	ASHFORD POINT	UB225	F
22	531A,531F	SHARPSTOWN INDUSTRIAL PARK	SW082	F
	534H	GULF AND BASCO	SBP02	ı
	534H	OAK ACRES	SBP02	ı
5	535E	PATRICIA MANOR	SBP02	ı
,	535E	PATRICIAN MANOR	SBP02	T I
	534G	PINE VALLEY	SBP02	ı
*****	534M	OAK ACRES	SBP02	ı
	535J, 535K	GLOVERDALE	SBP02	ı
6	493Y,493U	HOLMAN	SB159	ı
8	495H	SONGWOOD	NE008	
0	494S	EASTWOOD	SB142	

TO:	Mayor	via City	Secretary
-----	-------	----------	-----------

REQUEST FOR COUNCIL ACTION

			T	·	
SUBJECT: Accept Work for Sani Inspection in Support WBS# R-000266-000			Page 1 of 1	Agenda Item	
FROM (Department or other poin	nt of origin):	Origination	Date	Agenda	Date
Department of Public Works and E	Engineering	"/	16/07	NOV	2 8 2007
DIRECTOR'S SIGNATURE Michael S. Marcotte, P.E., DEE, D	DIRECTOR'S SIGNATURE (1) 4 0 Co				
For additional information conta Joseph G. Majdalani, P.E. Sr. Assistant Director	ct: one: (713) 641-9182	Council act	entification of prio ion: o. 2004-1157 dated		
RECOMMENDATION: (Summary) Pass a motion to approve the final contract amount of \$677,256.55, which is 3.88% under the original contract amount, accept the work, and authorize final payment.					
Amount and Source of Funding: No additional funding required. Original appropriation of \$758,951.00 for construction and contingencies from Water and Sewer System Consolidated Construction Fund No. 755.					get:
 SPECIFIC EXPLANATION: PROJECT NOTICE/JUSTIFICATION: Under this project the contractor provided cleaning and television inspection in support of rehabilitation to deteriorated sewer collection systems throughout the City. DESCRIPTION/SCOPE: This project consisted of sanitary sewer cleaning and television inspection in support of rehabilitation. 					
The project was awarded to Chief E with an original contract amount of days for completion.	Environmental Surveys, Inc., wh	o subsequentl	ly changed their nan	ne to Chief	Solutions, Inc.
LOCATION : The project was loca	ated at various locations within	Council Distri	icts A, C, D, G, H as	nd I.	
CONTRACT COMPLETION AND COST: The contractor has completed the work under the contract. The contract was completed within the required time. The final cost of the project is \$677,256.55, a decrease of \$27,370.63 or 3.88% under the original contract amount. Fewer sewer point repairs were actually made than anticipated.					
M/WDBE PARTICIPATION: No	M/WDBE participation goal w	as established	for this project.		
MSM:JT:JGM:RK:FOS:mf Attachments					
	chael Ho, P.E. Craig F	oster			
Project File 4277-24	REQUIRED AUTHOR	IZATION	CU	IC ID# 20	JGM201
F&A Director:	Other Authorization:		Other Authorization Jeff Taylor, Deputy Public Utilities Div	Zy/or Director	MOT

F&A 011.A REV. 3/94 7530-0100403-00

I:\FORMS\RCA\RCAAWARD.GEN (Rev. 04/18/2001)

CAPTION

RECOMMENDATION from Director, Department of Public Works and Engineering, for approval of final cost of \$677,256.55 and acceptance of work on contract with CHIEF SOLUTIONS, INC. for SANITARY SEWER CLEANING AND TELEVISION INSPECTION IN SUPPORT OF REHABILITATION, WBS# R-000266-00C7-4 (WWFile# 4277-24) — 3.88% under the original contract amount — Water & Sewer System Consolidated Construction Fund, Fund No. 755 (SAP Fund No. 8500)

4277-24		Sanitary Sewer Cleaning and Television		
	<u> </u>	Inspection in Support of Rehabilitation		
WBS No.	R-000266-00C7-4	Chief Environmental Surveys, Inc.		
WORK ORDER	KEY MAP	Subdivision	BASIN	CD
6	451Y	WESTVIEW	IA004	A
10	450D	NORTHWEST CROSSING	NW142	A
11	489C	CNN PARK	WDP11	Α
16	411Q	INWOOD ESTATES	NW166	Α
15	491Y	LAMAR TERRACE	SW220	С
1	533M,533Q	FOSTER PLACE	NE011	D
2	571X,571U	MAYFAIR PARK	NE011	D
13	489C,489G	MEMORIAL GROVE	WD082	G
17	490W	TANGLEWILDE	KB322	G
4	494U	FULLERTON PLACE	11013	Н
5	492D	HOUSTON HEIGHTS	II127	Н
14	492M	MEMORIALS HEIGHTS	IIP21	Н
3	535N	SANTA ROSA	NE011	ı
7	495T	MAGNOLIA PARK	IB008	l l
8	495S	MAGNOLIA PARK	IB008	l.
9	496E	SONGWOOD	NE007	Į.

REQUEST FOR COUNCIL ACTION

SUBJECT: Accept Work for Sanitary Sewer Cleaning and Television Inspection in Support of Rehabilitation WBS# R-000266-00C8-4			Page 1 of 1	Agenda Item	
FROM (Department or other po	int of origin):	Origination	Date	Agenda	Date
Department of Public Works and	Engineering	11 -	16-07	Nov	2 8 2007
DIRECTOR'S SIGNATURE: Mull S	Director	Council District affected: A, B, C, E, G, H and I			
For additional information contact: Date and identification of prior authorizing Council action:				ing	
Joseph G. Majdalani, P.E. Sr. Assistant Director Ph	one: (713) 641-9182	Ordinance N	o. 2004-1158 dated	, 11/09/20	04
RECOMMENDATION: (Summary) Pass a motion to approve the final contract amount of \$689,650.19, which is 2.18% under the original contract amount, accept the work, and authorize final payment.					
Amount and Source of Funding: No additional funding required. Original appropriation of \$759,362.00 for construction and contingencies from Water and Sewer System Consolidated Construction Fund No. 755.					iget:
SPECIFIC EXPLANATION:					
PROJECT NOTICE/JUSTIFICA of rehabilitation to deteriorated ser		•	led cleaning and tele	vision insp	ection in support
DESCRIPTION/SCOPE: This project consisted of sanitary sewer cleaning and television inspection in support of rehabilitation. The project was awarded to Chief Environmental Surveys, Inc., who subsequently changed their name to Chief Solutions, Inc., with an original contract amount of \$705,011.05. The Notice to Proceed date was May 2, 2005 and the project had 455 calendar days for completion.					
LOCATION: The project was loc	cated at various locations within	Council Distr	icts A, B, C, E, G, F	I and I.	
CONTRACT COMPLETION AND COST: The contractor has completed the work under the contract. The contract was completed within the time allowed by Change Order No. 1, which extended the contract time by 60 days due to delays from Hurricane Rita. The final cost of the project is \$689,650.19, a decrease of \$15,360.86 or 2.18% under the original contract amount. Fewer sewer point repairs were actually made than anticipated.					
M/WDBE PARTICIPATION: No	o M/WDBE participation goal w	as established	for this project.		
MSM:JT:JGM:RK:FOS:mf Attachments					
c: Velma Laws M	Iichael Ho, P.E. Craig I	Foster			
Project File 4277-25	REQUIRED AUTHOR		CU	IC ID# 20	JGM202
F&A Director:	Other Authorization:		Other Authorization Jeff Taylor, Deputy Public Vitilities Div	Director	MOT

4277-25		Sanitary Sewer Cleaning and Television Inspection		
		in Support of Rehabilitation		
GFS No.	R-000266-00C8-4	Chief Environmental Surveys, Inc.		
WORK ORDER	KEY MAP	Subdivision	BASIN	СД
6	451S	GLENVIEW	IA015	Α
13	451Z,452W	WESTVIEW TERRACE	IA004	Α
3	414V,W,Z	SCENIC EOODS	FB006	В
9	454W,454X	PORTER & BAKER	II019	В
14	413X	FAIR MEADOW	11049	В
15	456U	WYNNEWOOD ACRES	NEP02	В
16	455C	TIMMERMAN PLACE	FBP05	В
22	530X	WOODBRIDGE	SW063	c
23	570C	FONDREN CENTER	SW050	С
19	535V	MEADOWCREEK VILLAGE	SB018	E
24	576E	SUN VALLEY, REDFORD PARK	WCP06	E
26	338R	LAKEWOOD VILLAGE MOBILE HOME	CB001	E
27	339F	LAKEWOOD VILLAGE	CBU01	E
12	489P	LAKESIDE	WD027	G
17	491T	WESTHAVEN ESTATES	SW029	G
20	491Q	BRIARCROFT	SW224	G
7	494D	HARBOR HOMESITE	IB026	Н
3	453Q	LINDALE	11023	Н
25	454W	CRANE STREET WOODS	11020	Н
1	535B,535F	HARRISBURG	SB070	1
2	535B	HEMLOCK PLACE	SB070	ı
1	535X	GLENBROOK VALLEY	SB039	1
5	455C	SMILEY PLACE	FB015	
10	496A	SONGWOOD	NE008	1
11	496G	GREENS BAYOU PARK	NEP07	ı
8	494T	YOUNG MENS	SB155	l l
21	372Q	NORTHBOROUGH	NB106	1

REQUEST FOR COUNCIL ACTION

	,			·	
SUBJECT: Accept Work for Sani Inspection in Support WBS# R-000266-000	of Rehabilitation	ision		Page 1 of 1	Agenda Item
FROM (Department or other poir	nt of origin):	Origination	Date	Agenda	Date
Department of Public Works and E	11/	6/07	NO	/ 2 8 2007	
DIRECTOR'S SIGNATURE: Michael S. Marcotte, P.E., DEE, D		trict affected:	nd I		
For additional information conta	ct:	Date and id Council act	entification of prio	r authoriz	ing
Joseph G. Majdalani, P.E. Sr. Assistant Director Pho	one: (713) 641-9182	Ordinance N	o. 2004-1072 dated.	, 10/20/20	04
RECOMMENDATION: (Summary) Pass a motion to approve the final contract amount of \$740,244.84, which is 5.00% over the original contract amount, accept the work, and authorize final payment.					
Amount and Source of Funding: No additional funding required. Original appropriation of \$759,362.00 for construction and contingencies from Water and Sewer System Consolidated Construction Fund No. 755.					lget:
SPECIFIC EXPLANATION:					
PROJECT NOTICE/JUSTIFICATION: Under this project the contractor provided cleaning and television inspection in support of rehabilitation to deteriorated sewer collection systems throughout the City.					
DESCRIPTION/SCOPE: This propert was awarded to Chief E with an original contract amount of days for completion.	Environmental Surveys, Inc., wl	no subsequent	ly changed their nam	ne to Chief	Solutions, Inc.,
LOCATION : The project was located	ated at various locations within	Council Distr	icts A, B, C, D, E, F	, G, H and	1 I.
CONTRACT COMPLETION AND COST: The contractor has completed the work under the contract. The contract was completed within the time allowed by Change Order No. 1, which extended the contract time by 60 days due to the delays from Hurricane Rita. The final cost of the project is \$740,244.84, an increase of \$35,233.79 or 5.00% over the original contract amount. More cleaning and televising was performed than anticipated.					
M/WDBE PARTICIPATION: No	M/WDBE participation goal w	as established	for this project.		
MSM:JT:JGM:RK:FOS:mf Attachments					
c: Velma Laws Mi	chael Ho, P.E. Craig F	oster	•		
Project File 4277-26	REQUIRED AUTHOR		CU	IC ID# 20	JGM203
F&A Director:	Other Authorization:		Other Authorization Jeff Taylor, Deputy Public Utilities Div	Director	Mot

F&A 011.A REV. 3/94 7530-0100403-00

I:\FORMS\RCA\RCAAWARD.GEN (Rev. 04/18/2001)

4277-26		Sanitary Sewer Cleaning and Television		
		Inspection in Support of Rehabilitation		
WBS No.	. R-000266-00C9-4	Chief Solutions, Inc. Dba Chief Environmental S	Surveys,Inc.	
WORK				
ORDER	KEY MAP	Subdivision	BASIN	CD
7	411N,J	INWOOD WEST	WO134	A
9	411T	BAYOU BEND	NW161	A
10	411S	CHATEAU FOREST	NW162	A
11	411S	WOODLAND TRAILS	NW162	А
5	414V,414Z	FONTAINE PLACE	FB007	В
15	570D	FONDREN SW NORTHFIELD	SW049	С
16	530Z	FONDREN SW BRAESGATE	SW046	С
	533L,533M	SOUTHLAND TERRACE	SBP05	D
13	SBP31	RIVERSIDE EXTN	SBP31	D
22	617M	STERLING KNOLL	MC002	E
23	576F	FREEWAY MANOR	WCU01	E
18	529R	WESTWOOD CENTER	KB303	F
12	489V	WALNUT BEND	WD091	G
17	489M	MEMORIAL PINES	WD034	G
19	491L	SOUH POST OAK	SW228	G
2	453U,Y	IRVINGTON	II135	H
14	453G	CROSSTIMBERS GARDEN	11027	Н
24	453Q	BELT JUNCTION CITY	II141	<u>H</u>
25	453C	THATCHERS GARDENS	11042	Н
1	494X	KIRBY WAY	SB147	
ļ	494X	KIRBY WAY	SB147	
3	535A	HARRISBURG	SBP13	
20	535F	GLOVERDALE	SB063	
21	535B	HARRISBURG	SB073	1

REQUEST FOR COUNCIL ACTION TO: Mayor via City Secretary SUBJECT Accept Work for On-Call Water Main and Sanitary Sewer Category #7 Page Agenda Item # Extensions. WBS. No. S-000801-00P4-4. 1 of 1 FROM (Department or other point of origin): Origination Agenda Date Date NOV 2 8 2007 Department of Public Works and Engineering 11-16-07 DIRECTOR'S SIGNATURE Council Districts affected: Michael S. Marcotte, P.E., DEE, Director All For additional information contact: Date and Identification of prior authorizing **Council Action:** Ord. # 2004-1036 dated 10/06/2004 J. Timothy Lincoln, P.E. Senior Assistant Director **RECOMMENDATION:** (Summary) Pass a motion to approve the final Contract Amount of \$1,352,198.21 which is 9.85% under the original Contract Amount, accept the Work, and authorize final payment. Amount and Source of Funding: No additional funding required. F&A Budget: Original appropriation of \$1,735,000.00 for construction and contingencies from Water and Sewer System Consolidated Construction Fund, Fund No. 755. SPECIFIC EXPLANATION: PROJECT NOTICE/JUSTIFICATION: This project provided for the construction of the extension of water and wastewater lines to meet the capacity needs in various City neighborhoods. The project will improve water quality by increasing the potable water circulation. DESCRIPTION/SCOPE: This project consisted of water main and sanitary sewer extensions throughout the City. This was an oncall construction contract for the extension of small diameter water lines and sanitary sewers in neighborhoods where the systems were inadequate and these extensions were made on as need basis. Plans and Work Orders were prepared when these extensions were requested by Public Utility Division. Sander Engineering Corporation prepared the project with 730 calendar days allowed for construction. The project was awarded to D. L. Elliott Enterprises, Inc. with an original Contract Amount of \$1,500,000.00 and the Adjustment Factor of 1.385. **LOCATION:** The project is located throughout the City. **CONTRACT COMPLETION AND COST:** The Contractor, D. L. Elliott Enterprises, Inc. has completed the Work under the subject contract. The project was completed within the Contract Time. The final cost of the project including, overrun and underrun of estimated bid quantities and previously approved Change Order Nos. 1 through 3 is \$1,352,198.21, a decrease of \$147,801,79 or 9.85% under the original Contract Amount. The decreased cost is a result of differences between planned and measured quantities and an underrun in Unit Price Item Nos. 93 through 127, Unit Price Item Nos. 151 through 190, and Unit Price Item Nos. 193 through 226, which were not necessary to complete the Work. Fewer extensions were required than originally estimated. M/WBE PARTICIPATION: The M/WBE goal for this project was 17%. According to Affirmative Action and Contract Compliance Division, the actual participation was 17.94 %. The Contractor achieved a "Satisfactory" rating for MWDBE Compliance. $MSM:JTL: \Delta R:PK:mq \\ S:\constr\Admin\CONST\Projects\10660-04 \ Sm \ Diam \ On-Call\23.0 \ Closeouts\RCA\RCA_CL-2-rev3.DOC$ Daniel W. Krueger, P.E. Velma Laws Michael Ho, P.E Craig Foster File No. 10660-4 - Closeout REQUIRED AUTHORIZATION CUIC ID# 20MZQ010 Other Authorization F&A Director: Other Authorization: MOT Daniel W. Krueger, P.E., Deputy Director Jeff Taylor, Deputy Director Engineering and Construction Division Public Utilities Division

TO: Mayor via City Secretary	DEOLECT FOR COMMO			
SUBJECT: Request for the all from the east right-of-way line exchange for the conveyance construction of a 60-foot-wide Hall Road south to the Beltway of right-of-way along the we widening of Monroe Road, and	REQUEST FOR COUNCE bandonment and sale of Hall Road, to of Monroe Road east ±900 feet, in to the City of right-of-way for and to road connecting the remainder of to 8 right-of-way, ±42,724 square feet est side of Monroe Road for the a 10-foot-wide water line easement, Survey, A-211. Parcels SY8-023, Y8-102	Category # 7	Page 1 of 2	Agenda Item#
FROM (Department or other	point of origin):	Origination Dat	_	Agenda Date
Department of Public Works and	d Engineering	11/19	107	NOV 2 8 2007
DIRECTOR'S SIGNATURE:		Council District	affected: E	
Michael S. Marcotte, P.E., DEE		Key Map : 575Y	PSM	
For additional information con		Date and identif	ication of pri	or authorizing
	(DLPC)	Council Action:	Touchout of part	or marmor izzing
Nancy P. Collins Senior Assistant Director-Real F	Phone: (713) 837-0881			•
RECOMMENDATION: (Summary) It is recommended City Council approve a council motion authorizing the abandonment and sale of Hall Road, from the east right-of-way line of Monroe Road east ±900 feet, in exchange for the conveyance to the City of right-of-way for and construction of a 60-foot-wide road connecting the remainder of Hall Road south to the Beltway 8 right-of-way, ±42,724 square feet of right-of-way along the west side of Monroe Road for the widening of Monroe Road, and a 10-foot-wide water line easement, all out of the Robert Cameron Survey, A-211. Parcels SY8-023, AY8-059A, AY8-059B, and KY8-102				
Amount and Source of Funding: Not Applic	able		F & A Budg	et:
SPECIFIC EXPLANATION: Creative Consultants, 1517 Monarch Oaks, Houston, Texas 77055, on behalf of John C. Bybee Estate (Clinton Bybee, Administrator), requested the abandonment and sale of Hall Road, from the east right-of-way line of Monroe Road east ±900 feet, in exchange for the conveyance to the City of right-of-way for and construction of a 60-foot-wide road connecting the remainder of Hall Road south to the Beltway 8 right-of-way, ±42,724 square feet of right-of-way along the west side of Monroe Road for the widening of Monroe Road, and a 10-foot-wide water line easement, all out of the Robert Cameron Survey, A-211. Signs notifying the public of the pending street abandonment application were posted for at least thirty days. John C. Bybee Estate, the abutting property owner, plans to sell its abutting property to Target Corporation for the construction of a new Target store at the Intersection of Monroe Road and Beltway 8.				
This transaction is Part One of a two-step process in which the applicant will first receive a City Council authorized council motion acknowledging the concept of the subject request. Upon the applicant satisfactorily completing all transaction requirements including those enumerated below, the Department of Public Works and Engineering will forward a subsequent recommendation to City Council requesting passage of an ordinance effecting the abandonment and sale. The Joint Referral Committee reviewed and approved this request. Therefore, it is recommended:				
1. The City abandon and sell Hall Road, from the east right-of-way line of Monroe Road east ±900 feet, in exchange for the conveyance to the City of right-of-way for and construction of a 60-foot-wide road connecting the remainder of Hall Road south to the Beltway 8 right-of-way, ±42,724 square feet of right-of-way along the west side of Monroe Road for the widening of Monroe Road, and a 10-foot-wide water line easement, all out of the Robert Cameron Survey, A-211;				
2. The applicant be required to furnish the Department of Public Works and Engineering with a durable, reproducible (Mylar) survey plat and field notes of the affected property;				
psm\sy8-023.rc1.doc	REQUIRED AUTHORIZ	ATION	CUIC #20P	SM8900
F&A Director:	r	ther Authopizatio	n:	
		X	1./	
		ndrow E John D	1/2e	-
	A	ndrew F. Icken, Delanning and Develo	puny Director opment Service	es Division

Date:	Subject: Request for the abandonment and sale of Hall Road, from the east right-of-way line of Monroe Road east ±900 feet, in exchange for the conveyance to the City of right-of-way for and construction of a 60-foot-wide road connecting the remainder of Hall Road south to the Beltway 8 right-of-	Originator's Initials	Page
	way, ±42,724 square feet of right-of-way along the west side of Monroe Road for the widening of Monroe Road, and a 10-foot-wide water line easement, all out of the Robert Cameron Survey, A-211. Parcels SY8-023, AY8-059A, AY8-059B, and KY8-102		

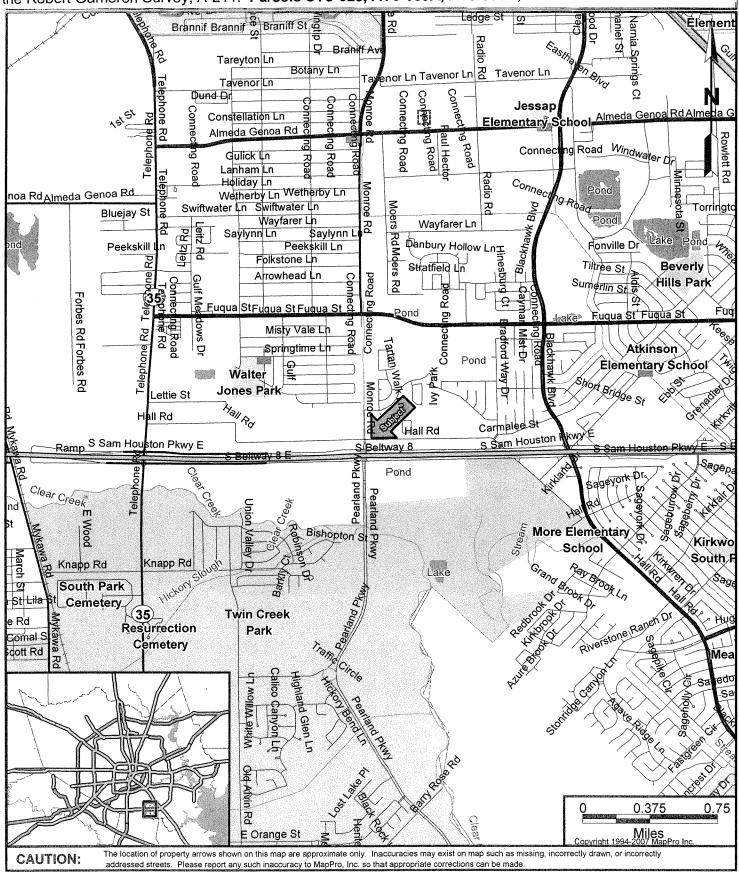
- 3. The applicant be required to (a) cut, plug, and abandon the existing 12-inch water main in Hall Road, from Monroe Road east ±900 feet to the proposed terminus of Hall Road and (b) construct a new 12-inch water main to be looped from the proposed terminus of Hall Road and connect to the existing water main located at the intersection of Hall Road and Monroe Road. All of the foregoing items must be completed at no cost to the City and under the proper permits;
- 4. The applicant be required to: cut, plug, and abandon or convert to private service the existing 60-inch storm sewer in a portion of Hall Road being abandoned and sold, at no cost to the City and under the proper permits. The applicant will construct a 24-inch storm sewer in the entire portion of Hall Road being abandoned and sold and convey to the City a 20-foot-wide drainage easement centered over this storm sewer by separate instrument and not as part of this transaction;
- 5. The applicant be required to construct the new 60-foot-wide portion of Hall Road connecting the remainder of Hall Road south to the Beltway 8 right-of-way, at no cost to the City and under the proper permits. No credit for the construction of this road will be applied against the cost of the abandonment and sale as the City will receive no added enhancement/benefit from the replacement segment of this road. The transition from this new portion of Hall Road onto and off of the Beltway 8 feeder road must be such that there is no disruption of traffic on the feeder road and be approved by the City and TxDOT.
- 6. The applicant be required to prepare drawings that show all public utilities (water and storm sewer) and the right-of-way that are to be abandoned, relocated, and/or constructed as part of this project and submit drawings to the Office of the City Engineer for plan review and approval. A copy of the council motion shall be attached to the plan set when it is submitted for plan review;
- 7. In the interest of expediting the abandonment and sale process, the applicant may choose to provide the City with a Letter of Credit (LOC), subject to the City's concurrence, covering the estimated construction cost for work required in Items 3, 4, and 5 above in lieu of performing such work prior to finalization of the ordinance for this transaction. Should this option be selected, the applicant will be required to provide a LOC showing the City of Houston as beneficiary and in the amount of the estimated construction cost approved by the City. The LOC will be for a specific time period which may be less than but not longer than twelve months from the effective date of the ordinance for the transaction. Upon the applicant's satisfactory completion of the construction-related work as evidenced by written inspection clearance/approval by the Office of the City Engineer, PWE, at the applicant's request the City will release the LOC;
- 8. The applicant be required to obtain a letter of no objection from each of the privately owned utility companies for the street being abandoned and sold;
- 9. The Legal Department be authorized to prepare the necessary transaction documents; and
- 10.Inasmuch as the value of the property interest is not expected to exceed \$25,000.00, that the value be established by staff appraisal, according to City policy.

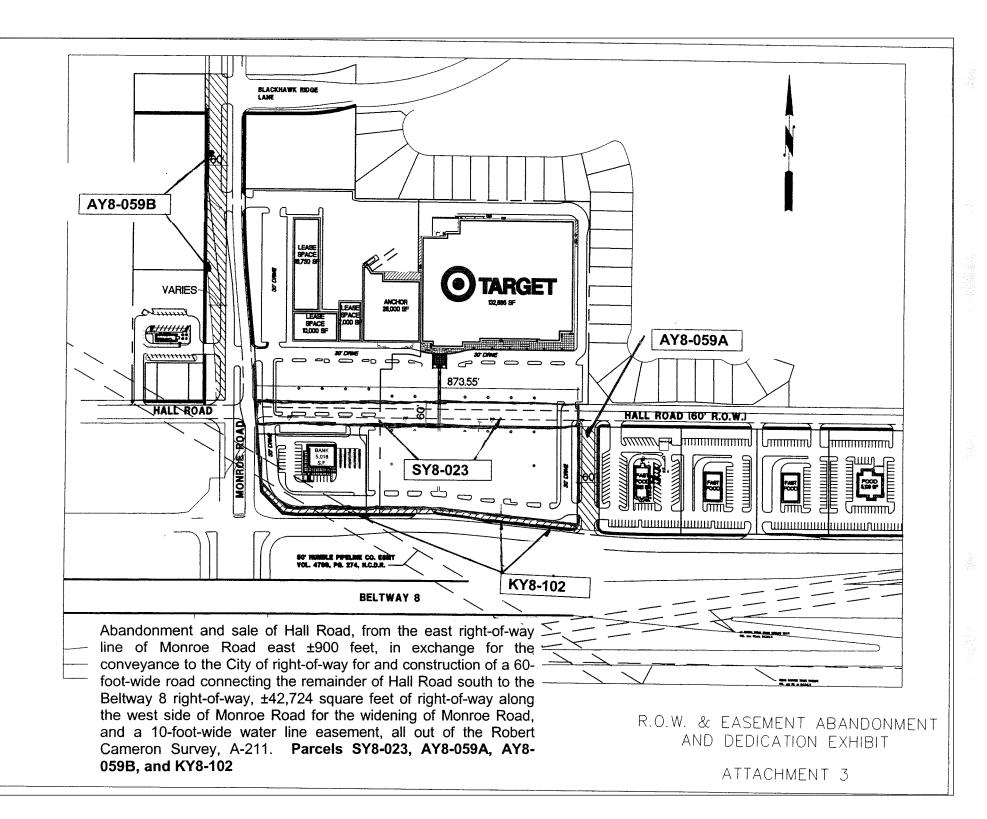
MSM:NPC:psm

c: Phil Boriskie
Raymond D. Chong, P.E., PTOE
Marlene Gafrick
Daniel W. Krueger, P.E.
Arturo G. Michel
Marty Stein
Jeff Taylor

Date: 10/24/2007

Abandonment and sale of Hall Road, from the east right-of-way line of Monroe Road east ±900 feet, in exchange for the conveyance to the City of right-of-way for and construction of a 60-foot-wide road connecting the remainder of Hall Road south to the Beltway 8 right-of-way, ±42,724 square feet of right-of-way along the west side of Monroe Road for the widening of Monroe Road, and a 10-foot-wide water line easement, all out of the Robert Cameron Survey, A-211. **Parcels SY8-023, AY8-059A, AY8-059B, and KY8-102**





TD: Mayor via City Secretary REQUEST FOR COUNCIL ACTION SUBJECT: Award Construction Contract and Approve Purchase of Office Page Agenda Furniture 1 of 2 Item Prime Contractors, Inc. Mounted Patrol Facility Relocation WBS No. G-000117-0001-4 FROM (Department or other point of origin): Agenda Date **Origination Date** General Services Department Navember 5,2007 DIRECTOR'S SIGNATURE: Council District(s) affected: ssa Z. Dadoush, P.E. For additional information contact: Date and identification of prior authorizing Jacquelyn L. Nisby Phone: 713-247-1814 Council action: RECOMMENDATION: Award construction contract to Prime Contractors, Inc., authorize issuance of a purchase order with Teknion/Jimenez Contract Services, Ltd. and appropriate funds for the project. **Amount and Source of Funding** \$7,208,642.03 Police Consolidated Construction Fund (4504) SPECIFIC EXPLANATION: The General Services Department (GSD) recommends that City Council award a construction contract to Prime Contractors, Inc., on the negotiated amount of \$6,496,000,00 to provide construction services for the Houston Police Department (HPD) Mounted Patrol Facility Relocation, Prime Contractors, Inc. initially proposed \$6,200,000.00 for the project. However, GSD increased the original scope of work to enhance the function of the facility, which increased the contract amount by \$296,000.00. It is further recommended that City Council authorize the issuance of a purchase order with Jimenez Contract Services, Ltd. for office furniture in the amount of \$83,453.03. On March 16 and March 23, 2007, GSD advertised a Request for Competitive Sealed Proposals containing selection criteria that ranked respondents on price, experience, references, subcontractors and schedule. The proposals were due on April 12, 2007 and two firms responded. GSD formed a selection committee to evaluate the respondents and Prime Contractors, Inc. received the most points and offers the best value to the City based on the advertised criteria. PROJECT LOCATION: 5005 Little York (414U) PROJECT DESCRIPTION: This project will construct a new 28,800 SF facility for HPD's Mounted Patrol and Canine Training Unit, currently located at 300 N. Post Oak Lane. The new facility will include office space; stables for 46 horses; hay storage; kennels and food storage for eight dogs; locker rooms; a roll-call room and an officer's break room. The contract duration for this project is 365 days. 3D / International, Inc. is the design consultant and construction manager for the project. PROPOSAL: The following two proposals were received on April 12, 2007, and are ranked as follows: **Proposers** Prime Contractors, Inc. DT Construction, LP REQUIRED AUTHORIZATION CUIC ID # 25VTN22 Other Authorization: Other Authorization: MÕI Wendy Teas Héger, AIA, Harold L. Hurtt,

Chief of Police

Houston Police Department

Chief of Design and Construction Division

General Services Department

1901

	1 2 2			sandari A.	<u> </u>	
Date:	SUBJECT:	Prime Contrac	ol Facility Relocation		Originator's Initials VTN	Page 2 of 2
414/4 55	1	1 141 4 24		······		

AWARD: It is recommended that City Council award the construction contract to Prime Contractors, Inc. and appropriate funds for the project, including additional appropriations of \$87,585.00 for engineering testing services under the existing contract with Tolunay-Wong Engineers, Inc., and \$103,124.00 for construction management services under the existing contract with 3D / International, Inc., and authorize the issuance of a purchase order through the State of Texas Building and Procurement Commission's Contract with Jimenez Contract Services, Ltd. for office furniture in the amount of \$83,453.03.

FUNDING SUMMARY:

¢ 6 406 000 00

Ф	6,496,000.00	Construction Contract Services
\$.	324,800.00	5% Contingency (of Total Construction Cost)
\$	6,820,800.00	Total Contract Services
\$	113,680.00	Civic Art (1.75% of Total Construction Cost)
\$	87,585.00	Engineering Testing
\$	103,124.00	Construction Management Services
\$	83,453.03	Office Furniture
\$	7,208,642.03	Total Appropriation

Camatau attau Cautu 10

CONSTRUCTION GOALS: An MBE goal of 13%, SBE goal of 5%, and WBE goal of 5% have been established for this contract. The contractor has submitted the following certified firms to achieve the goals.

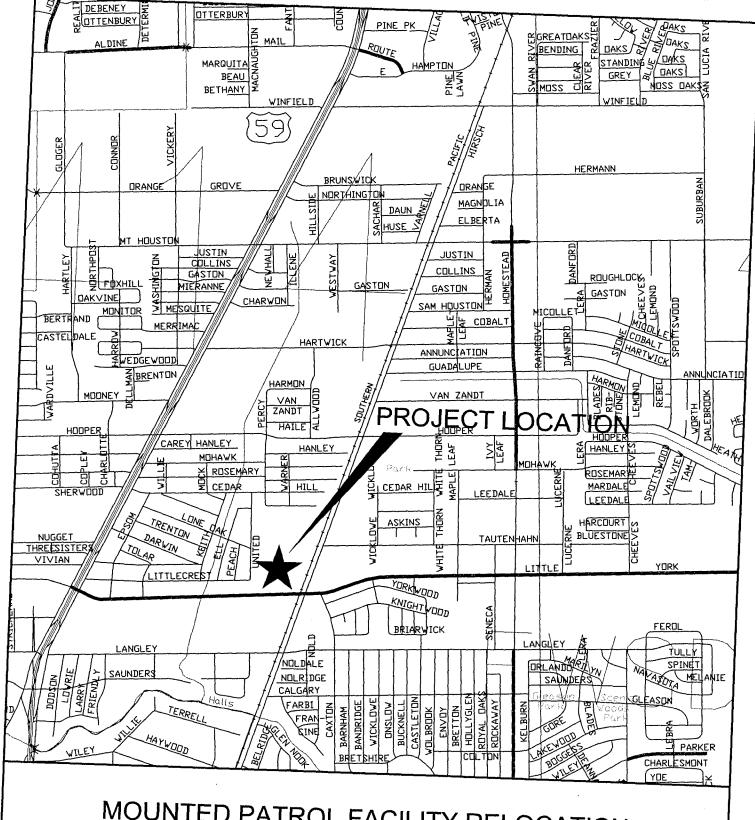
Firm (MBE) TAG Electric Company, Inc.	Scope of Work Electrical	<u>Amount</u> \$852,024.00	<u>% Of Contract</u> 13.12%
Firm (SBE) A & L Services, Inc.	Scope of Work Plumbing	<u>Amount</u> \$620,000.00	% Of Contract 9.54%
Firm (WBE) El Dorado Paving Company, Inc.	Scope of Work Paving	<u>Amount</u> \$325,000.00	% Of Contract 5.00%

IZD:WTH:RAV:JLN:VTN:mg

Firm (MRF)

c: Marty Stein, Issa Z. Dadoush, P.E., Wendy Teas Heger, AIA, Kirk Munden, Jacquelyn L. Nisby, Gabriel Mussio, Joseph Kurian, Kim Nguyen, File

&A 011.A REV. 3/94



MOUNTED PATROL FACILITY RELOCATION

5005 LITTLE YORK PROJECT NUMBER: G-000117-0001-4

COUNCIL DISTRICT (ETJ)

MAP NOT TO SCALE

KEY MAP COORDINATE: 414U

<u> </u>				
REQUEST FOR COUNTO: Mayor via City Secretary	CIL ACTION		RC4	\# 7670
Subject: Purchase of EPI-USE Software Tools from the Ger Services Administration Schedule 70 Contract through the Purchasing Program for the Information Technology Depar	Cooperative	Category # 4 & 5	Page 1 of 1	Agenda Item
FROM (Department or other point of origin):	Origination I	Date	Agenda Date	
Calvin D. Wells				
City Purchasing Agent	November	12, 2007	NOV 2	8 2007
Finance and Administration Department				
DIRECTOR'S SIGNATURE Solution and information contact:	Council Distr	rict(s) affected		
For additional information contact:		ntification of r	rior authorizi	no
Earl M. Lambert Phone: (832) 393-0038	Date and Identification of prior authorizing Council Action:			
Ray DuRousseau Phone: (713) 247-1735				
RECOMMENDATION: (Summary)				
Approve the purchase of EPI-USE software tools from the Cooperative Purchasing Program under Section 211 of the \$105,213.00 for the Information Technology Department.				
			F & A Budge	.+
Award Amount: \$105,213.00			I a A Buuge	
\$105,213.00 General Fund (1000)				
SPECIFIC EXPLANATION:		***************************************		
Government Act of 2000 in the total amount of \$105,213.0 that authorization be given to issue a purchase order to the software tools allow City personnel to copy sample do automatically compares payroll results between two SAP time results stored within the SAP Human Resources (Hill workbench for proactive balancing of HR and Financial transfinancial and 3rd Party Postings, and Tax Reporting.	e GSA contra ata from a p systems, allo R) clusters, a	actor, EPI-US production s ws detailed nd provide	SE America, ystem to te reporting on automated re	Inc. These est systems, payroll and econciliation
The scope of work requires the contractor to provide soft (PRM) tools: Data Sync Manager, Variance Monitor, Qu contractor will be required to provide five-day on-site consul	ery Manager	, and Pay	Recon. Addi	
The Information Technology personnel will utilize the Data SAP Production system to the Development or Quality selectively transfer only the data necessary for testing automatically compares payroll results between two SAP syand fast-forward to discovering the solution. Variance Monito employees. The Query Manager tool allows detailed reposary Farancel Transactions between the Employee's Payro Tax Reporting. Pay Recon allows personnel to perform balanced systems.	Assurance or training purstems. This a cor reduces the orting on payrenciliation world Results, Firncing through	and Develourposes. The allows an an e number of coll and time kbench for phancial and nout the year	ppment syste Variance I alyst to see fincorrect che results store roactive bala 3rd Party Postore to that by years.	ems. Users Monitor tool the problem ecks issued within the incing of HR ostings, and
REQUIRED AUTHO	DIZATION			
F&A Director: Other Authorization:	MEATION	Other Author	rization:	



Interoffice

Finance & Administration Department Strategic Purchasing Division (SPD) Correspondence

To: Kevin M. Coleman, C.P.M.	From: Frank Rodriguez
Assistant Purchasing Agent	Date: 10/23/07
	Subject: MWBE Participation Form
I am requesting a <u>waiver</u> of the MWBE Goal: Yes No	Type of Solicitation: Bid Proposal
I am requesting a MWBE goal below 11% (To be completed by SPD, an	d prior to advertisement): Yes No .
I am requesting a <u>revision</u> of the MWBE Goal: Yes No	Original Goal: New Goal:
If requesting a revision, how many solicitations were received:	-10
Solicitation Number: N/A	Estimated Dollar Amount: \$105,213.00
Anticipated Advertisement Date:	Solicitation Due Date:
Goal On Last Contract:	Was Goal met: Yes No No
If goal was not met, what did the vendor achieve:	
Name and Intent of this Solicitation: EPI-USE Software Tools	
Rationale for requesting a Waiver or Revision (Zero percent goal (To be completed by SPD)	or revision after advertisement):
The specialized software and training is being purchased directl through a GSA schedile 70 contract. Therefore there are no sub-	
Concurrence:	
Lu Cale	S. R. D. Loune
SPD Initiator Only + Plantage	Division Manager
Robert Gallegos, Deputy Assistant Director	Kevin M. Coleman, C.P.M.
*Affirmative Action	Assistant Purchasing Agent

	REQUEST FOR COUN	CIL ACTION			and the state of t		
	TO: Mayor via City Secretary			RCA	<i>4</i> 7673		
	Subject: Purchase of a Telecommunication Radio Tower and Shelters from the General Services Administration Schedule	e 70	Category # 4	Page 1 of 1	Agenda Item		
	Contract through the Cooperative Purchasing Program for the Office of Public Safety and Homeland Security/E22670				/8		
	FROM (Department or other point of origin):	Origination D	ate	Agenda Date			
	Calvin D. Wells	05 2007					
	City Purchasing Agent November 05, 2007 Finance and Administration Department			NOV 2 8 2007			
Y	DIRECTOR'S SIGNATURE Council District(s) affected						
S.	Mun DVILL	H					
	or additional information contact: Date and Identification o			orior authorizin	g		
		\					
	Ray DuRousseau Phone: (713) 247-1735						
	RECOMMENDATION: (Summary) Approve the purchase and installation of the Houston Emergence.	ency Center	(HEC) telec	ommunication	radio		
	tower and equipment shelters from the General Services Ad						
	the Cooperative Purchasing Program in the amount of \$1,79						
	changes within the scope of work) in the amount of \$179,87						
	\$1,978,588.96 for the Mayor's Office of Public Safety and Ho	omeland Secu	urity.				
				5.4.5.			
	Award Amount: \$1,079,599.06				F & A Budget		
	Award Amount: \$1,978,588.96						
	\$1,978,588.96 - Federal Government (2003 U.S. Departme	nt of Justice I	nteroperable	e Communica	tions		
	Program Grant) (5000).		•				
	SPECIFIC EXPLANATION:	_					
	The City Purchasing Agent recommends that City Council a						
	telecommunication radio tower from the GSA's Schedule Program under Section 211 of the Government Act of 2000 i						
	(10% for unforeseen changes within the scope of work) in the				~		
	exceed \$1,978,588.96 for the Mayor's Office of Public Safe						
	be given to issue purchase orders to the GSA contractor, Po	•		y, and that a	ationization		
	,	,					
-	The scope of work requires the contractor to provide						
	supervision, and transportation necessary to furnish and in						
١	with two equipment shelters at the HEC location. The r						
	development, 300' self supporting tower, equipment shelter management to oversee the performance verification and test		ower genera	ator 200KW,	and project		
1	management to oversee the performance verification and tes	surig.					
	M/WBE Subcontractor:			8			
	The GSA contract does not have an M/WBE subcontracting				has agreed		
	to subcontract 5% of the total contract amount utilizing a cert	tified City of F	louston M/V	VBE.			
	Buyer: Douglas Moore		,				
-							
			*				
17							
ļ		ALL 1 ULT V		······································	1 20		
	F&A Director: REQUIRED AUTHOR Other Authorization:	UZATION	Other Author	rization:	NOT		
- 1	TOUR TRANSPORTER TO THE PROPERTY OF THE PROPER		, omerandiditi	raduutii.			

\$450,000.00 General Fund (100

\$ 50,000.00 Enterprise Fund (8700)

\$500,000.00 Total

SPECIFIC EXPLANATION:

The City Purchasing Agent recommends that City Council amend Council Motion 2005-0198, as amended by Council Motion 2007-1009, to extend the expiration date for barcoded traffic and non-traffic parking citations awarded to Workflow One (formerly The Relizon Company) from March 2, 2008 to March 1, 2010, and to increase the award amount from \$749,701.96 to \$1,249,701.96. The additional spending authority is needed to meet the Departments' operational needs through the extended term.

This award was approved by City Council on March 2, 2005 for a 36-month term in an amount not to exceed \$535,501.40 and was subsequently amended by Council Motion 2007-1009, passed October 10, 2007, to increase the spending authority from \$535,501.40 to \$749,701.96. Expenditures as of November 9, 2007, totaled \$623,708.00. All other terms and conditions remain as originally approved by City Council.

This award consisted of various barcoded traffic and non-traffic citations and traffic payment instruction inserts in both English and Spanish used by the Municipal Courts- Administration Department for law enforcement representatives to issue traffic, non-traffic and parking violations citywide.

This award was issued with a 3% M/WBE goal. The supplier designated delivery services as it means of achieving the 3% M/WBE goal, of which, the supplier is currently achieving 0.44%. The Affirmative Action Division conducted an audit of the supplier's compliance to achieving the M/WBE goal, and found that the infrequency of the delivery requirements adversely affected the supplier's opportunity to achieve the 3% M/WBE goal. Therefore, the Affirmative Action Division concluded that the supplier has diligently pursued making a good faith effort to meet the 3% M/WBE goal. The Affirmative Action Division will continue to monitor this award to ensure maximum M/WBE participation.

The supplier for the awarded barcoded traffic and non-traffic citations was reviewed by the Council Committee on Minority/Women Business Enterprise, Small Contractor Development and Contract Compliance on October 8, 2007 and was recommended for approval.

	REQUIRED AUTHORIZATION	Mot
F&A Director:	Other Authorization:	Other Authorization:

Date: 11/19/2007	Subject: Amend Council Motion 2005-0198, Passed March 2, 2005, for Barcoded Traffic and Non-Traffic Citations for the Municipal Courts-Administration and Judicial Departments	Originator's Initials VK	Page 2 of 2
	SC-R-7540-041-20429RA-A2		

Buyer: Valerie Player-Kaufman

Estimated Spending Authority:

DEPARTMENT	FY08	OUT YEARS	TOTAL
Municipal Courts-Administration	\$138,000.00	\$312,000.00	\$450,000.00
Convention & Entertainment Facilities	\$ 25,000.00	\$ 25,000.00	\$ 50,000.00
TOTAL	\$163,000.00	\$337,000.00	\$500,000.00

t						
Promise and the second	REQUEST FOR COUN	ICIL ACTION				
TO: Mayor via City Secretary				RCA	A# 7626	
Subject: Purchase of Asbes up Services for the Police I S19-Q22635	tos Abatement, Demolition, and Department	Site Clean-	Category #	Page 1 of 2	Agenda Item	
					20	
FROM (Department or other p	oint of origin):	Origination I	Date	Agenda Date		
Calvin D. Wells						
City Purchasing Agent	City Purchasing Agent		October 16, 2007		NOV 2 8 2007	
Finance and Administration	Department					
DIRECTOR'S SIGNATURE	1	Council District(s) affected				
william &	well	B, H, I	indicate and indic			
For additional information con	tact:	Date and Ide	ntification of 1	orior authorizi	ng	
Joseph Fenninger	Phone: (713) 308-1708	Council Actio			8	
Ray DuRousseau	Phone: (713) 247-1735					
RECOMMENDATION: (Sumr	nary)					
Approve an award to AAR I	ncorporated on its low exempt b	id in the amou	unt of \$123.9	905.00 and c	ontingencies	
(5% for unforeseen change	s within the scope of work) in the	e amount of \$6	6.195.25 for	a total amou	nt not to	
	pestos abatement, demolition, ar					

Award Amount: \$130,100,25

F & A Budget

\$130,100.25 - Dangerous Building Fund (1801)

SPECIFIC EXPLANATION:

The City Purchasing Agent recommends that City Council approve an award to AAR, Incorporated on its low exempt bid in the amount of \$123,905.00 and contingencies (5% for unforeseen changes within the scope of work) in the amount of \$6,195.25 for a total amount not to exceed \$130,100.25 for asbestos abatement, demolition and site clean-up services for the Police Department and that authorization be given to issue purchase orders as necessary. The structural integrity of these abandoned buildings is unsound; therefore, these services are needed to protect and preserve the health and safety of the residents in the areas surrounding these commercial and residential buildings.

The certified companies approved by City Council to perform these types of services were requested to submit a bid on this project and three companies responded as itemized below:

 Company
 Total Amount

 1. AAR, Incorporated
 \$123,905.00

 2. Arrow Services, Inc.
 \$156,550.00

 3. LVI Facility Services
 \$203,185.00

The scope of work requires the contractor to provide all labor, materials, equipment, supervision, and transportation necessary to provide asbestos abatement, demolition and site clean-up services. The abandoned buildings listed on Page 2 of 2 were determined to be dangerous and pose an imminent threat to the health and safety of citizens in the immediate areas. Due to the 10-day "waiting period" as required by the Texas Department of Health, this project will take approximately 18-working days to complete. The school principals are notified by City inspectors of current and future demolitions/abatements in the area.

The City will place liens against these properties to recover all costs associated with these services. Liens are paid when the property title is transferred and there is a change in ownership.

This purchase relates to public health and safety and is therefore exempt from the competitive bid laws.

)			
	REQUIRED AUTHORIZATION		NDT
F&A Director:	Other Authorization:	Other Authorization:	

Date: Subject: Purchase of Asbestos Abatement, Demolition, and Site Originator's Page 2 of 2

10/16/2007 Clean-up Services for the Police Department S19-Q22635 RK

Address:	Council District	Nearest School
601 Jensen	В	Bruce Elementary
(Bldg. No. 2)		
5910 E. Houston Rd.	В	E. Houston
		Intermediate
(Bldg. No. 1 & 2)	18	
2915 Luell	H ^Å	Berry Elementary
2906 Rosalie		Rusk Elementary
(Bldg. No. 1 & 2)		
3103 Paige		Blackshear Elementary
2101 Gregg	1	Langston Early
		Childhood Center
2702 Fidelity	1	Clinton Park
		Elementary
7260 Scott	Ī	Whidby Elementary
716 Broadway	1	Harris JR Elementary
9326 Manchester	1	Harris JR Elementary
		•

Buyer: Roy Korthals

THE STATE OF THE S

TO: Mayor via City Secretary	REQUEST FOR COUN	CIL ACTION		DC.	A# 7685
Subject: Ordinance Appropriating F and Professional Services from the Schedule 70 Contract through the	e General Services Admir	istration	Category # 1, 4, & 5	Page 1 of 1	Agenda Item
the Houston Police Department FROM (Department or other point of or	rigin).	Origination I)ata	Agenda Date	4 211
Calvin D. Wells	<u> </u>	Origination i	Jate	Agenda Date	;
City Purchasing Agent		November	13, 2007	NOW	2 8 2007
Finance and Administration Depart DIRECTOR'S SIGNATURE	ment	Council Distr	ict(s) affected		W ~
Taldsun DIA	192	Council Disti	ici(s) affected		
For additional information contact:	(740) 000 4700			orior authorizi	ng
	Phone: (713) 308-1708	Council Actio	n:		
Ray DuRousseau FECOMMENDATION: (Summary)	Phone: (713) 247-1735				
Approve an ordinance authorizing to Consolidated Fund (Fund 1800) an Services Administration Schedule (amount not to exceed \$431,340.00	d the purchase of softwar GSA) 70 Contract throug	e and profes h the Cooper	sional service	es from the	General
				F & A Budge	•t
Award Amount: \$431,340.00					2
\$431,340.00 - Equipment Acquisition	on Consolidated Fund (18	00)			
SPECIFIC EXPLANATION:		,	0.7		
City Council approve the purchase Contract through the Cooperative I an amount not to exceed \$431,340 given to issue a purchase order to the Scope of work requires the contract through the cooperative I are contract.	Purchasing Program und 0.00 for the Houston Po- he GSA contractor, Inform	er Section 21 lice Departmenation Builde	I1 of the Go ent (HPD) a ers, Inc.	vernment Ad and that auth	ct of 2000 in norization be
integrate and manage numerous ar compilation, analysis and graphic re warnings to monitor expenditure dimensional "drill down" capabilitie division or command basis. The common applications including Acc will replace the existing Pay Excep Access database applications. The and will later incorporate data from	nd disparate databases the porting capabilities. Add accounts at user-determents to selectively analyze software is compatible tess, Oracle (DataMart), sotion Tracking system, one new system will be impressed to the posterior of the contraction of the contract	nroughout HF ditionally, the mined time time and ex with, and ac Sequel Serve lder archives	PD as well as software pro intervals, as pense deviacepts data er, Excel and in Oracle of	s provide ad ovides system and can proations on a feeds from, I SAP. The database an	vanced data m alerts and ovide three- cost center, virtually all new system d numerous
M/WBE Subcontractor: The GSA contract does not have a to subcontract 10% of the total awa has designated the below-named contract.	rd amount to a certified C	ity of Housto			_
<u>Name</u> Precision Task Group	<u>Type of Work</u> Professional Services	<u>Dollar /</u> \$43,13	Amount 4.00		
The Affirmative Action Division will r	monitor this contract.				
Buyer: Joyce Hays					
F. A. D.	REQUIRED AUTHOR	IZATION	O41 4 - 41		NDT
F&A Director:	Other Authorization:		Other Author	azauon:	

	REQUEST FOR COUN	CIL ACTION			
TO: Mayor via City Secretary	TO: Mayor via City Secretary				
Subject: Purchase of Thermolay Pothole Patch Bodies Through Houston-Galveston Area Council for the Public Works & Engir Department S33-N22649-H			Category # 1 & 4	Page 1 of 1	Agenda Item
FROM (Department or other po	Origination 1	Origination Date		2	
Calvin D. Weils City Purchasing Agent Finance and Administration Department		October 26, 2007		NOV 2 8 2007	
DIRECTOR'S SIGNATURE	ull	Council Distr	rict(s) affected		
For additional information cont David Guernsey	act: Phone: (713) 238-5241	Date and Ide Council Action		orior authorizi	ng
Ray DuRousseau	Phone: (713) 247-1735				
RECOMMENDATION: (Summary) Approve an ordinance authorizing the appropriation of \$220,721.90 out of the Equipment					ion

Consolidated Fund (Fund 1800) and the purchase of thermolay pothole patch bodies through the Houston-Galveston Area Council (H-GAC) in the amount of \$220,721.90 for the Public Works & Engineering Department.

Amount: \$220,721.90

F & A Budget

\$220,721.90 - Equipment Acquisition Consolidated Fund (1800)

SPECIFIC EXPLANATION:

The City Purchasing Agent recommends that the City Council approve an ordinance authorizing the appropriation of \$220,721.90 out of the Equipment Acquisition Consolidated Fund (Fund 1800). It is further recommended that City Council approve the purchase of four thermolay pothole patch bodies through the Interlocal Agreement for Cooperative Purchasing with H-GAC in the amount of \$220,721.90 for the Public Works & Engineering Department, and that authorization be given to issue a purchase order to the H-GAC contractor, Bergkamp, Inc. These thermolay pothole patch bodies, when installed on existing City-owned cabs & chassis, will be used citywide by the Department to resurface streets and repair street potholes.

These thermolay pothole patch bodies will come with a full five-year part and labor warranty and the life expectancy of these bodies is seven years. These new thermolay pothole patch bodies will replace existing 10-year-old bodies that have exceeded their life expectancy and will be sent to auction for disposition.

Buyer: Conley Jackson Requisition No. 10033918

REQUIRED AUTHORIZATION

Other Authorization:

Oher Authorization

F&A Director:

	•						
	1:	REQUEST FOR COUNC	CIL ACTION			-	
	TO: Mayor via City Secretary					# 7658	
	Subject: Formal Bid Recieved for Fat the Public Works & Engineering Dep S23-N22575	d Bags for	Category # 4	Page 1 of 1	Agenda Item		
		7			25		
	FROM (Department or other point of original Calvin D. Wells	Origination Date		Agenda Date			
	City Purchasing Agent		Oatabar 22 2007		MOV 0 9 2007		
ľ		ont.	October 23, 2007		NOA S	NOV 2 8 2007	
	Finance and Administration Department	ent					
1	DIRECTOR'S SIGNATURE	28	Council Distr	ict(s) affected			
	For additional information contact:		Date and Ider	tification of p	rior authorizin	g	
\downarrow	David Guernsey Pho	one: (713) 238-5241	Council Actio			· 5	
	Ray DuRousseau Pho	one: (713) 247-1735					
	RECOMMENDATION: (Summary)						
	Approve an award to Range Kleen M	lfg., Inc. on its sole bid i	n the amount	of \$63,600.	00 for fat trap	per bags	
	and containers for the Public Works &	& Engineering Departme	ent			F3-	
	David Guernsey Ray DuRousseau Pho RECOMMENDATION: (Summary) Approve an award to Range Kleen M	one: (713) 247-1735	Council Action	n:	rior authorizin		

Award Amount: \$63,600.00

F & A Budget

\$63,600.00 PWE-W&S System Operating Fund (8300)

MUNIZ 11/8/07

SPECIFIC EXPLANATION:

The City Purchasing Agent recommends that City Council approve an award to Range Kleen Mfg., Inc. on its sole bid in the amount of \$63,600.00 for fat trapper bags and containers (holders) for the Public Works & Engineering Department and that authorization be given to issue a purchase order. These bags will be used by residents of Houston in their homes to properly store and dispose of used cooking grease.

This project was advertised in accordance with the requirements of the State of Texas bid laws. Eight prospective bidders viewed the solicitation document on SPD's e-bidding website and one bid was received. Only one bid was received for these items due to the specialized nature and usage of the containers and bags and the fact that Range Kleen Mfg., Inc. holds the trade mark and sells direct.

This purchase consists of 30,000 foil lined 4 inch X 7 inch bags and 15,000 plastic bag holders which will be distributed as part of the City's "Corral the Grease" public education program to encourage residents to separate and properly dispose of used cooking grease as a solid waste rather than pouring it in the drains. These bags will be imprinted with the "Corral the Grease" four-color logo and are capable of storing hot cooking grease for eventual proper disposal.

Buyer: Roy Breaux

F&A Director:

REQUIRED AUTHORIZATION Other Authorization: muls

Other Authorization:



MOTION by Council Member Green that nominations for the City of Houston representative on the Harris County Appraisal District Board of Directors, be closed.

Seconded by Council Member Khan and carried.

Mayor White, Council Members Lawrence, Johnson, Clutterbuck, Edwards, Khan, Holm, Aivarado, Brown, Lovell, Noriega and Green voting aye Nays none Council Members Garcia and Berry absent

Council Member Wiseman absent on personal business

PASSED AND ADOPTED this 14th day of November, 2007.

Pursuant to Article VI, Section 6 of the City Charter, the effective date of the foregoing motion is November 20, 2007.

City Secretary

Council Member Green nominated Mr. Gary Stein.

REQUEST FOR COUNCIL ACTION

SUBJECT:		Category	Page	Agenda	
An Ordinance amending Chapter 1		linances relating to	#	1 of 1	Item
the creation of a Juvenile Case Ma	nager Fund.				# 25
				<u> </u>	
FROM (Department or other point o	*** *	Originati		Agen	ida Date
			er 19, 2007	l _{NO}	V 2 8 2007
Municipal Court Judicial Department				140	* & O ZUU/
/DIRECTOR SIGNATURE:		Council	District affect	ted:	·
Berta a M	exa				
For additional information contact:	U		l identificatio	n of prior	authorizing
Judge Berta A. Mejia Phone:	713.247.5464	Council	action:		-
RECOMMENDATION: (Summary)					
The Municipal Courts Judicial Depa			prove amen	dments to	Chapter 16 of
the Code of Ordinances establishin	g a Juvenile Case I	Manager Fund.			
A NI/A		F & A Budget:			
Amount of Funding: N/A		r & A budget.			
[] General Fund					
[] denotati dila					
SPECIFIC EXPLANATION:				***************************************	
Article 102.0174 of the Texas Code	of Criminal Proced	ure authorizes the	governing bo	dy of the	municipality
to create by ordinance the Juvenile					
misdemeanor offense in a Municipa	al Court to pay a Juv	enile Case Manag	er Fee not to	exceed S	35 as a cost │
of court.					
The Municipal Courts Judicial Depa	rtmont rocommondo	that City Council or	nrovo amano	dmonto to	Chapter 16 of
the Code of Ordinances establishin					
shall be assessed on all criminal cor					
2008.	, , , , , , , , , , , , , , , , , , ,	· · · · · · · · · · · · · · · · · · ·	,		, ,
				,	
The Fund shall be collected by the 0					
to finance the salary and benefits of					
assist in administering the Court's ju					
The Juvenile Case Manager shall value Education Code (Parents Contributed)					
ensure compliance with juvenile Co				FIOVIDITI	Jiollow-up to
One are compliance that just of the co			.g aaoy.		
For FY08, the Department budgeted	l for 2.5 Juvenile Ca	se Manager positio	ns (2 position	ns for 12 r	nonths and 1
position for 6 months). This fee will f					
the General Fund.					
REQUIRED AUTHORIZATION				The state of the s	
F&A Director:	Other Authorization	on;	Other Autho	rization:	
1200 00	Salana	1 Alphoot			
george sen Skrown	Sahira Abdool	7/1-0			
$Y(\mathcal{I} \cup \mathcal{U})$	Municipal Courts A	Aministration			
*nucl**	I Mariloipai Courts At	arrin notration			

City of Houston, Texas, Or	dinance No.	2007-
----------------------------	-------------	-------

AN ORDINANCE AMENDING CHAPTER 16 OF THE CODE OF ORDINANCES, HOUSTON, TEXAS, RELATING TO THE CREATION OF A JUVENILE CASE MANAGER FUND; CONTAINING OTHER PROVISIONS RELATING TO THE FOREGOING SUBJECT; PROVIDING FOR SEVERABILITY; AND DECLARING AN EMERGENCY.

* * * * *

BE IT ORDAINED BY THE CITY COUNCIL OF THE CITY OF HOUSTON, TEXAS:

Section 1. That Chapter 16 of the Code of Ordinances, Houston, Texas, is hereby amended by adding a new Section 16-9 that reads as follows:

"Sec. 16-9. Juvenile case manager fund.

- (a) As authorized by section (b) of article 102.0174 of the Texas Code of Criminal Procedure, there is hereby created a juvenile case manager fund ('fund'), which shall be administered under the direction of city council and may only be used to finance the salary and benefits of a juvenile case manager employed under Article 45.056 of the Texas Code of Criminal Procedure.
- (b) Each defendant convicted of a fine-only misdemeanor offense shall be assessed a juvenile case manager fee of \$3 as a cost of court, which shall be collected by the chief clerk of the court or his designee and paid to the city controller for deposit into the fund. A person is considered 'convicted' for purposes of this section under any of the circumstances provided in article 102.0174(e) of the Texas Code of Criminal Procedure.
- (c) The juvenile case manager fee may be waived upon a showing of financial hardship under the procedures established by the Municipal Court Judicial Department."

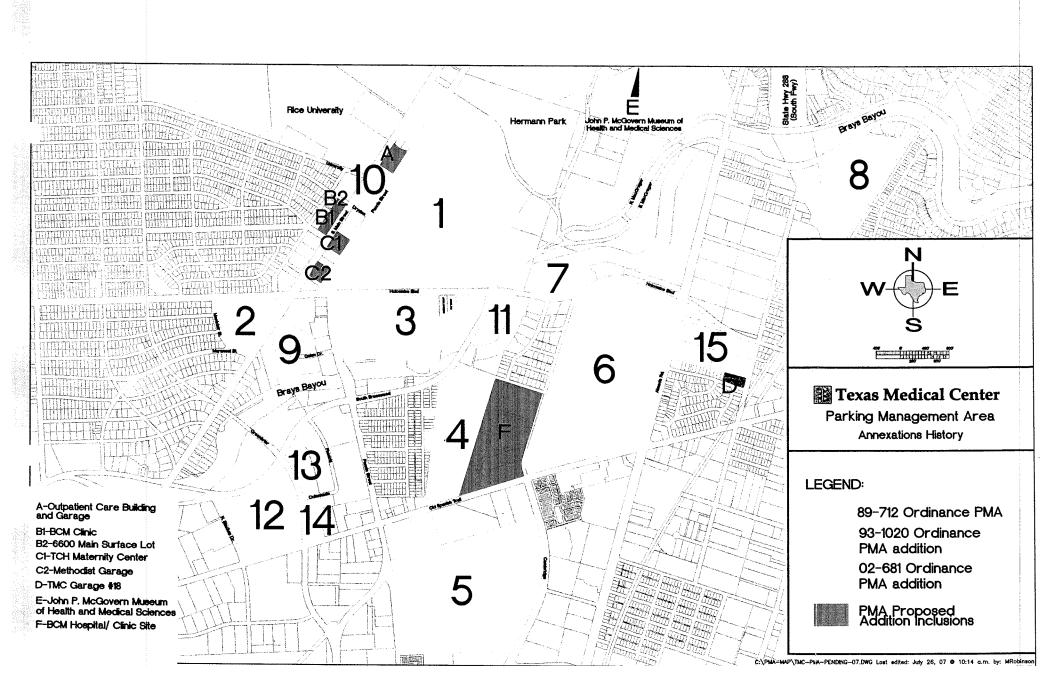
Section 2. That, if any provision, section, subsection, sentence, clause, or phrase of this Ordinance, or the application of same to any person or set of circumstances, is for any reason held to be unconstitutional, void or invalid, the validity of the remaining portions of this Ordinance or their application to other persons or sets of circumstances shall not be affected thereby, it being the intent of the City Council in adopting this Ordinance that

no portion hereof or provision or regulation contained herein shall become inoperative or fail by reason of any unconstitutionality, voidness or invalidity of any other portion hereof, and all provisions of this Ordinance are declared to be severable for that purpose.

Section 3. That there exists a public emergency requiring that this Ordinance be passed finally on the date of its introduction as requested in writing by the Mayor; therefore, this Ordinance shall be passed finally on such date and shall take effect at 12:01 a.m. on January 1, 2008. The court cost established by this Ordinance shall be assessed only on criminal offenses committed on or after January 1, 2008.

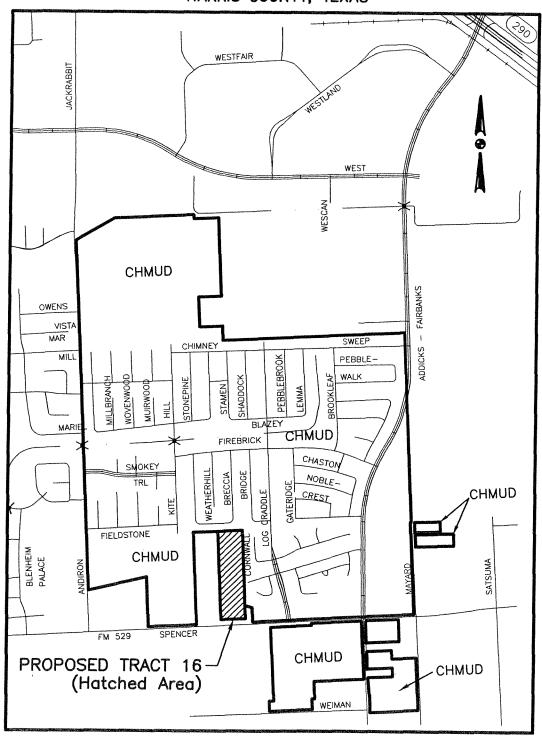
PASSED AND ADOPTED this _	day of	, 2007.
APPROVED this day	of, 200	07.
	Mayor of the City of Houston	
Pursuant to Article VI, Section 6, Foregoing Ordinance is	•	tive date of the
	City Secretary	
Prepared by Legal Dept. YC 11/19/2007 Requested by Hon. Berta A. Mejia, Presiding Judg L.D. File No. 0460700011001		nent

F	REQUEST FOR COUNCIL ACT	TION		
SUBJECT: Ordinance amending	Chapter 26 of the Code of	Category	Page	Agenda Item
Ordinance to expand the boundary	ries of the South Main/Texas	3		# 4
Medical Center Parking Managemer	nt Area			26
FROM (Department or other point	of origin):	Origination Da	ite:	Agenda Date:
Planning and Development Departm	nent	November 19,	2007	No.
1				NOV 2 8 2007
DIRECTOR'S SIGNATURE:		Council Distric	ct affect	ed:
\mathcal{O}	love of Nature		ALL	
Marlene Gafrick, Director	leve K. Safrick			
For additional information contac	t:	Date and ident	ification	ı of prior
Jennifer Ostlind		authorizing Co	ouncil ac	ction:
713-837-7871				
RECOMMENDATION:				
Adopt ordinance amending Chap Main/Texas Medical Center Parki		ce to add eight i	propertie	s to the South
Amount and source of funding:	N/A			F&A Budget:
EXPLANATION:				
of Ordinances. The ordinance established three Parking Management Areas (PMA), which include South Main/Texas Medical Center, Uptown/Galleria and Greenway. The Texas Medical Center has requested that eight properties be added to the boundaries of its PMA, as indicated on the attached map.				
Chapter 26 defines PMA as an area of high-density urban development that operates under a unified management entity and is in close proximity to permanent transit facilities. Density is measured using a ratio of gross floor area to lot size. For PMAs, the normal building permit requirements for parking spaces are reduced on the grounds that the availability of mass transit reduces the demand for parking. The Texas Medical Center PMA was established with a required parking ratio of 1.2 parking spaces per 1,000 square feet of gross floor area. Since then, TMC has exceeded the requirement, maintaining a ratio of at least 1.8 parking spaces per 1,000 square feet of gross floor area.				
A required public hearing on the PMA expansion was held before the Planning Commission on August 30, 2007, and the Commission approved the request. Although off-street parking is not within the purview of the Parking Commission, that body was given an opportunity to review the proposed expansion and voted to recommend that the request be granted.				
	r P			
	www.company.			
$\mu m = i m + i m$				
DECHIDED ALITHODIZATION				
F&A Director:	REQUIRED AUTHORIZATION:	Other Autho	rization:	
I WA DITECTOL.	Cine Authorization.	Other Autho	112411011.	
	ALC: A			
		ı		



	D: Mayor via City Secretary	REQUEST FOR COUNCIL A	CTION			
S	SUBJECT: Petition for the City's consent to the addition of 10.335 acres of land to Chimney Hill Municipal Utility District (Key Map No. 408-Q) Category #		Page 1 of <u>1</u>	Agenda Item #		
F	ROM (Department or other point o	of origin):	Origin	ation Date	Agenda	Date
	epartment of Public Works and Engir			-25-07		
n	DECTODIC CICMATUDE		Counc	il District affe	cted:	
NOM	chael S. Marcotte, P.E., DEE 1022	07		"ET.	J '''	
Fo	or additional information contact:	, .		nd identificati	on of prior	r authorizing
Ju	In Chang, P.E. $\oint \!$	(742) 007 0400				
	enior Assistant Director Phone ECOMMENDATION: (Summary)	: (713) 837-0433				
	e petition for the addition of 10.335 a	cres of land to Chimney Hill Mu	nicipal L	Itility District be	approved.	
Ar	nount of Funding:				F&AB	udaet:
	——————————————————————————————————————	REQUIRED			a A B	uuget.
<u>s</u> c	OURCE OF FUNDING: [] C	General Fund [] Gran	t Fund	[] Enterp	rise Fund	
[]	Other (Specify)					
SF	ECIFIC EXPLANATION:					
	Chimney Hill Municipal Utility Distocated in the city's extraterritorial	trict has petitioned the City of I jurisdiction, to the district.	louston	for consent to	add 10.335	acres of land,
	The Utility District Review Comm treatment, potable water distribution	ittee has evaluated the application, storm water conveyance, an	ation wit d other p	h respect to would build be services.	astewater (collection and
	The district is located in the vicin desires to add 10.335 acres, thus Municipal Utility District/Camfield Chimney Hill Municipal Utility Distand finally into the Houston Ship C	yielding a total of 535.194 ac Joint Wastewater Treatment rict is Langham Creek which flo	res. The Plant.	e district is ser The nearest ma	ved by the	Chimney Hill ge facility for
	Potable water is provided by Chir Petition for Consent, the district wastewater collection, and storm Houston prior to their construction	has acknowledged that all pla water collection systems with	ans for	the construction	n of water	conveyance
	The Utility District Review Commit	tee recommends that the subjec	t petitio	n be approved.		
	Attachments					
	cc: Marty Stein Marlene Gafrick Bill Zrioka Waynette Chan [osky		
þ						
		REQUIRED AUTHORIZATION	ON	20JZC349		
F 8	A Director	Other Authorization:	***************************************		Authoriza	tion:
		1 (Han				
		Andrew F. Icken				_
		Deputy Director Planning & Development S	ervices	Div		
L		i raming a pevelopment 3	01 410 C2	DIV.		

VICINITY MAP OF PROPOSED ANNEXATION TRACT 16 CHIMNEY HILL MUNICIPAL UTILITY DISTRICT BEING 10.335 ACRES OF LAND OUT OF THE CHARLES SCARBOROUGH SURVEY, A-718 HARRIS COUNTY, TEXAS



Scale: 1"=0.25 Mi.

A&S ENGINEERS, INC.

3101 RICHMOND • SUITE 150 • HOUSTON, TX. 77098 P.O. BOX 271489 • HOUSTON, TX. 77277 PHONE (713) 297-3150 • FAX (713) 622-1017

LEGEND:

CREATED: AUGUST 30, 2006

M.U.D. BOUNDARY LINES





Department of Public Works and Engineering Water District Consent Application Form



Application Accepted as Complete (to be completed by PW&E) Application is hereby made for consent of the City of Houston to the __creation/ \overline{\text{N}}addition of 10.335 acres to Chimney Hill MUD under the provisions of Chapter 49.301, Texas Water Code. Attorney: Coats, Rose, Yale, Ryman & Lee, P.C., Address: 3 Greenway Plaza, Suite 2000, Houston, Texas Zip: 77046-0307 Phone: 713-653-7313 Engineer: A & S Engineers, Inc. 10377 Stella Link Road, Houston, Texas Address: Zip: 77025-5445 Phone: 713-942-2730 Owners: F & A Investment, Inc. Address: 3612 Lake Aspen Dr. E., Gretna, Louisiana Zip: 70056 Phone: 504-975-3612 (If more than one owner, attach additional page. List all owners of property within the District) LOCATION INSIDE CITY OUTSIDE CITY 🛛 NAME OF COUNTY (S) Harris Survey Charles Scarborough Abstract A-718 Geographic Location: List only major streets, bayous or creeks: North of: <u>F.M. 529</u> East of: Jackrabbit Road South of: West Road West of: Eldridge Parkway WATER DISTRICT DATA Total Acreage of District: 524.859 Existing Plus Proposed Land 535.194 Development Breakdown (Percentage) for tract being considered for annexation: Single Family Residential 83% Multi-Family Residential 0% Commercial 17% Industrial 0% Institutional 0% Sewage generated by the District will be served by a : District Plant Regional Plant Sewage Treatment Plant Name: Chimney Hill / Camfield Joint WWTP

NPDES/TPDES Permit No: 12304-001

TCEQ Permit No: ____





Department of Public Works and Engineering Water District Consent Application Form

Existing Capacity (MGD): 1.2

Ultimate Capacity (MGD): 1.2

Size of treatment plant site: 3.2442 ac square feet/acres.

If the treatment plant is to serve the District only, indicate the permitted capacity of the plant: MGD.

If the treatment plant is to serve other Districts or properties (i.e. regional), please indicate total permitted capacity of the plant. List all Districts served, or to be served, within the plant and their allotted capacities

(If more than two Districts – attach additional page):

Total permitted capacity: 1.2

MGD of (Regional Plant).

Name of District: Chimney Hill MUD

MGD Capacity Allocation 1.15

or property owner(s)

Name of District: Camfield MUD

MGD Capacity Allocation .05

Water Treatment Plant Name: Chimney Hill MUD, Water Plant No's 1 & 2

Water Treatment Plant Address: WP #1: 7455 Jackrabbit Rd.; WP #2: 7706 Parermill

Well Permit No: 128564

Existing Capacity:

Well(s): 500 **GPM**

Booster Pump(s): 4,300 **GPM**

Tank(s): <u>.42</u> MG

Ultimate Capacity: Well(s): 500

GPM

Booster Pump(s): 6,000 **GPM**

Tank(s): <u>.84</u> MG

Size of Treatment Plant Site: #1: .692 ac; #2: .208 ac

square feet/acres.

Comments or Additional Information: Chimney Hill MUD purchases a substantial portion of

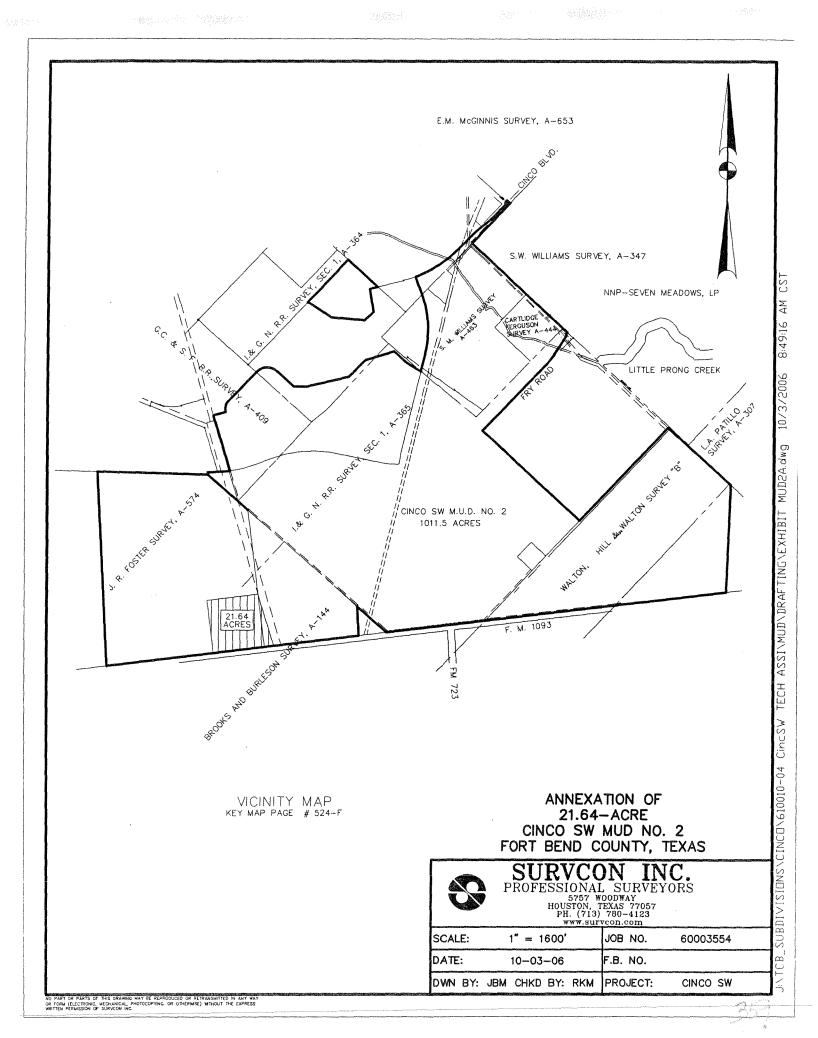
its water suppply from the City of Houston. The District's minimum monthly allotment of

water from the City is 13.86 million gallons.

Rev. 6/2006

2

TO: Mayor via City Secretary	REQUEST FOR COUNCIL AC	CTION			
SUBJECT: Petition for the City's co	nsent to the addition of 21.64 acres	s of	Category	Page	Agenda Item
land to Cinco Southwest Municipal U	tility District No. 2 (Key Map No. 52	4-F)	#	1 of <u>1</u>	#
					20
					LO
FROM (Department or other point	of origin):	Origin	ation Date	Agenda	Date
		11	-1-07		
Department of Public Works and Eng			-	l NC	V 2 8 2007
DIRECTOR'S SIGNATURE		Counc	il District affe	cted:	
Muls Mit 102503			"ET.		
Michael S. Marcotte, P.E., DEE					
For additional information contact	t: î	Date a	nd identification	on of prior	authorizing
	(Counc	il action:	-	•
Jun Chang, P.E. 🦨 Senior Assistant Director Phon					
	ie: (713) 837-0433				
RECOMMENDATION: (Summary)					
The petition for the addition of 21.64 a	cres of land to Cinco Southwest M	lunicipa	al Utility District	No. 2 be an	proved.
		_	•	•	•
Amount of Funding:				F&AB	ıdaet:
NONI	E REQUIRED				
SOURCE OF FUNDING: [1	General Fund [] Grant F	Fund	[] Enterp	rise Fund	
-	t jorani.	ana	[] Lincip	iise i uiiu	
[] Other (Specify)					
					
SPECIFIC EXPLANATION:					
Cinco Southwest Municipal Utilit	y District No. 2 has petitioned the	City of	Houston for co	nsent to ad	d 21.64 acres
of land, located in the city's extra	territorial jurisdiction, to the distric	ct.			
TI 11070 BL 1 1 B 1					
treatment notable water distribute	mittee has evaluated the applicati	ion wit	h respect to w	astewater c	ollection and
treatment, potable water distribut	tion, storm water conveyance, and	otner p	ublic services.		
The district is located in the vicin	nity of FM 1093, Katy Gaston Road	l little	Propa Crook a	ad EM 1462	The district
desires to add 21.64 acres, thus	yielding a total of 1,033.11 acres.	The di	strict is served	hy the Cin	. The district
Wastewater Treatment Plant. The	other districts served by this plan	it are C	inco Southwest	Municipal	Utility District
Nos. 1, 2, 3 and 4. The nearest m	າajor drainage facility for Cinco So	uthwes	t Municipal Uti	lity District	No. 2 is Little
Prong Creek which flows into But	ffalo Bayou and finally into the Hou	ıston S	hip Channel.	,	
Potable water is provided by Cin	ico Southwest Water Treatment Fa	acility.	By executing	he Petition	for Consent,
the district has acknowledged that	at all plans for the construction of	water	conveyance, wa	astewater c	ollection, and
construction.	within the district must be app	roved	by the City of	Houston	prior to their
construction.					
The Utility District Review Commi	ttee recommends that the subject	netition	he annroyed		
The same of the sa	and the subject	Pouroi	. ~ approved.		
Attachments					
cc: Marty Stein Marlene Gafrick		k Sakol	osky		
Bill Zrioka Waynette Chan	Deborah McAbee Gary Norman				
750					
•	REQUIRED AUTHORIZATION	N	20JZC359		
F & A Director	Other Authorization:			Authorizat	ion:
		_	Other	ruu IUI IZdl	ion.
	1 () The				
	Andrew F. Icken	The second second second			
	Deputy Director				
	Planning & Development Ser	nvicos	Div		
	I riaming a Development Sei	IVICES	וע. ∣		





Rev. 6/2006

CITY OF HOUSTON



Department of Public Works and Engineering Water District Consent Application Form

Application Accepted as Complete (to be completed by P	10-05-63-63 W&E)	1 03:37 RCVD 340
Application is hereby made for consent of the City of H acres to Cinco Southwest MUD No. 2 under the provis	louston to the □creation/ ⊠ions of Chapter 49 Texas W	addition of <u>21.64</u> ater Code.
	AJU	
	Attorney fo	or the District
Attorney: Stephen M. Robinson Address: Allen Boone Humphries Robinson LLP, 3200 SW Fwy, Suite 2600, Houston TX,	Zip: <u>77027</u>	Phone: <u>713-860-6408</u>
Engineer: <u>Pat Carrigan, TCB</u>		• .
Address: P. O. Box 1300089, Houston, TX	Zip: <u>77291-0089</u>	Phone: <u>713-267-2762</u>
Owners: See attached list Address: c/o JPMorgan Chase Bank, 600 Travis, 3 rd Floor, Houston, Texas (If more than one owner, attach additional page	Zip: <u>77002</u> 2. List all owners of property within	Phone: n the District)
LOCA	ATION	,
NSIDE CITY ☐ OUTSIDE CITY ☒ Survey Brooks & Burleson Sur./J. R. Foster Sur.	NAME OF COUNTY (S) Fort B Abstract 144/574	<u>Bend</u>
Geographic Location: List only major streets, bayous or	creeks:	
North of: <u>F. M. 1093</u>	East of: Katy Gaston Road	
South of: <u>Little Prong Creek</u>	West of: <u>F. M. 1463</u>	
WATER DIST	TRICT DATA	
Total Acreage of District: <u>1,011.47</u>	Existing Plus Proposed Lan	id 1,033.11
Development Breakdown (Percentage) for tract being	g considered for annexation	1:
Single Family Residential 0%	Multi-Family Residential 0	<u>%</u>
Commercial 100% Industrial 0%	Institutional 0%	
Sewage generated by the District will be served by a : D	istrict Plant Region	al Plant 🖂
Sewage Treatment Plant Name: Cinco Southwest Waster	water Treatment Facility	
NPDES/TPDES Permit No: WQ0014343001	TCEQ Permit No:	





Department of Public Works and Engineering Water District Consent Application Form

Existing Capacity (MGD): 0.45

Ultimate Capacity (MGD): 1.25

Size of treatment plant site: 414,000/9.5 square feet/acres.

If the treatment plant is to serve the District only, indicate the permitted capacity of the plant: _____ MGD.

If the treatment plant is to serve other Districts or properties (i.e. regional), please indicate total permitted capacity of the plant. List all Districts served, or to be served, within the plant and their allotted capacities

(If more than two Districts – attach additional page):

Total permitted capacity: 15.4-PeakDay w/Fire*

MGD of (Regional Plant).

Name of District: Cinco Southwest MUD 1**

MGD Capacity Allocation 0.7 (0.17)

or property owner(s)

Name of District: Cinco Southwest MUD 2

MGD Capacity Allocation 6.6 (1.81)

Water Treatment Plant Name: Cinco Southwest Water Treatment Facility

Water Treatment Plant Address: 10302 1/2 South Fry Road, Katy, Texas 77494

Well Permit No: 1127 (existing well)

Existing Capacity:

Well(s): 1500

GPM

Booster Pump(s): 5000

GPM

Tank(s): 1.4

MG

Ultimate Capacity:

Well(s): 5600

GPM

Booster Pump(s): 18700

GPM

Tank(s): 1.9

MG

Size of Treatment Plant Site: 2.9

square feet/acres.

Comments or Additional Information: * (4.2 - Average Day) at Ultimate Build-out

MGD (of Regional Plant).

**See attached page for additional Districts served.

Rev. 6/2006

2

Department of Public Works and Engineering Water District Consent Application Form Continued.

Owners:

Betty Ericson Jones Trust under the Will of Norman A. Binz, Deceased Ann Ericson Colwell Trust under the Will of Norman A. Binz, Deceased Elisa Ericson Sterling Trust under the Will of Norman A. Binz, Deceased Norman Edward Ericson Trust under the Will of Norman A. Binz, Deceased Norman Binz DeWalch Trust under the Will of Norman A. Binz, Deceased Donald Mark DeWalch Trust under the Will of Norman A. Binz, Deceased Howard Leroy Ericson Trust under the Will of Norman A. Binz, Deceased

Additional Districts Served

Name of District: Cinco Southwest MUD 3 MGD Capacity Allocation 4.4 (1.18)

Name of District: Cinco Southwest MUD 4 MGD Capacity Allocation 3.7 (1.04)

SUBJECT: Petition for the City's land to Grant Road Public Utility Di			Category #	Page 1 of <u>1</u>	Agenda Item # 29
FROM (Department or other poi	nt of origin):	Origina	tion Date	Agenda	Date
		10.	-10-07	NOV	/ 2 8 2007
Department of Public Works and Er	gineering				7 6 0 2007
DIRECTOR'S SIGNATURE	7	Counci	I District affe "ET		
Michael S. Marcotte, P.E., DEE	0.3-		E1.	J	
For additional information conta	et:		d identificati l action:	on of prio	r authorizing
	one: (713) 837-0433				
RECOMMENDATION: (Summar	<i>(</i>)				
The petition for the addition of 27.0	650 acres of land to Grant Ro	oad Public Utility	District be ap	proved.	
Amount of Funding:				F&AB	udget:
NC	NE REQUIRED				
SOURCE OF FUNDING: [] General Fund [] Grant Fund	[] Enter	prise Fund	l
[] Other (Charley)					*
[] Other (Specify)					
The Utility District Review Co treatment, potable water distril The district is located in the vi district desires to add 27.0650 Road Public Utility District Sai drainage facility for Grant Roa the San Jacinto River and final Potable water is provided by that all plans for the constructi within the district must be apportant to the Utility District Review Com	cution, storm water conveya cinity of Huffmeister, Little (acres, thus yielding a total nitary Plant No. 1, which is d Public Utility District is Cy ly into Lake Houston. the district. By executing to on of water conveyance, was	ce, and other p cypress Creek, k of 473.9104 acr owned and oper ypress Creek wh he Petition for C stewater collecti prior to their co	ublic services (luge Road, ar es. The distri- ated by the di ich flows into consent, the d on, and storm instruction.	nd Eldridge ot is serve strict. The Spring Cre istrict has water colle	Parkway. The d by the Grant nearest major ek and then to acknowledged
cc: Marty Stein Marlene Gafi Bill Zrioka Waynette Cha		ger Jack Sakok Normán	osky		
,				* .	
		٠			
J	DEOLUDED ALITUS	DIZATION	20 1922		
F & A Director	REQUIRED AUTHOR Other Authorization		20JZC34	ı · Authoriza	tion:
F & A DIRECTOR	Other Authorization		Otnei	Authoriza	auon.
	(X#7				
	Andrew F. Icken		-		
	Deputy Director				
	Planning & Develop	mant Camilana	Dis.		





Department of Public Works and Engineering Water District Consent Application Form

,	rec	eived
Application Accepted as Complete (to be completed by P	W&E)	11772144
Application is hereby made for consent of the City of H acres to Grant Road P.U.D. under the provisions of 54	ouston to the Creation/	Code. Wallace
Attorney: John R. Wallace, Bacon & Wallace, LLP		
Address: 600 Jefferson, Suite 780	Zip: <u>77002</u>	Phone: <u>713-739-1060</u>
Engineer: Jim Roberts, PE, Lippke Cartwright & R	•	Frione: <u>/13-/39-1060</u>
Address: 7322 Southwest Freeway, Suite 1717	Zip: <u>77074</u>	Phone: <u>713-800-5300</u>
Owners: Jim Lindsey & Harvin C. Moore, III		
Address: 9039 Katy Freeway, Suite 340	Zip: <u>77024</u>	Phone: 713-365-0259
(If more than one owner, attach additional page		the District)
INSIDE CITY OUTSIDE CITY Survey John H. Callahan	ATION NAME OF COUNTY (S) <u>Harris</u> Abstract <u>A-10</u>	
Geographic Location: List only major streets, bayous or	creeks:	
North of: <u>Huffmeister</u>	East of: Kluge Road	
South of: <u>Little Cypress Creek</u>	West of: Eldridge Parkway	
WATER DIS' Total Acreage of District: 446.8454	FRICT DATA Evisting Plus Proposed Lon	J 472 0104
	Existing Plus Proposed Land	
Development Breakdown (Percentage) for tract bein	g considered for annexation	:
Single Family Residential 100%	Multi-Family Residential	
Commercial Industrial	Institutional	
Sewage generated by the District will be served by a: D Grant Road P. U.D Sewage Treatment Plant Name: Sanitary Plant No. 1	istrict Plant 🗌 Regiona	ıl Plant 🗌
NPDES/TPDES Permit No: WQ0011887001	TCEQ Permit No: N/A	
Rev. 6/2006	l	





Department of Public Works and Engineering Water District Consent Application Form

Existing Capa	icity (M	(GD):	<u>0.310</u>
---------------	----------	-------	--------------

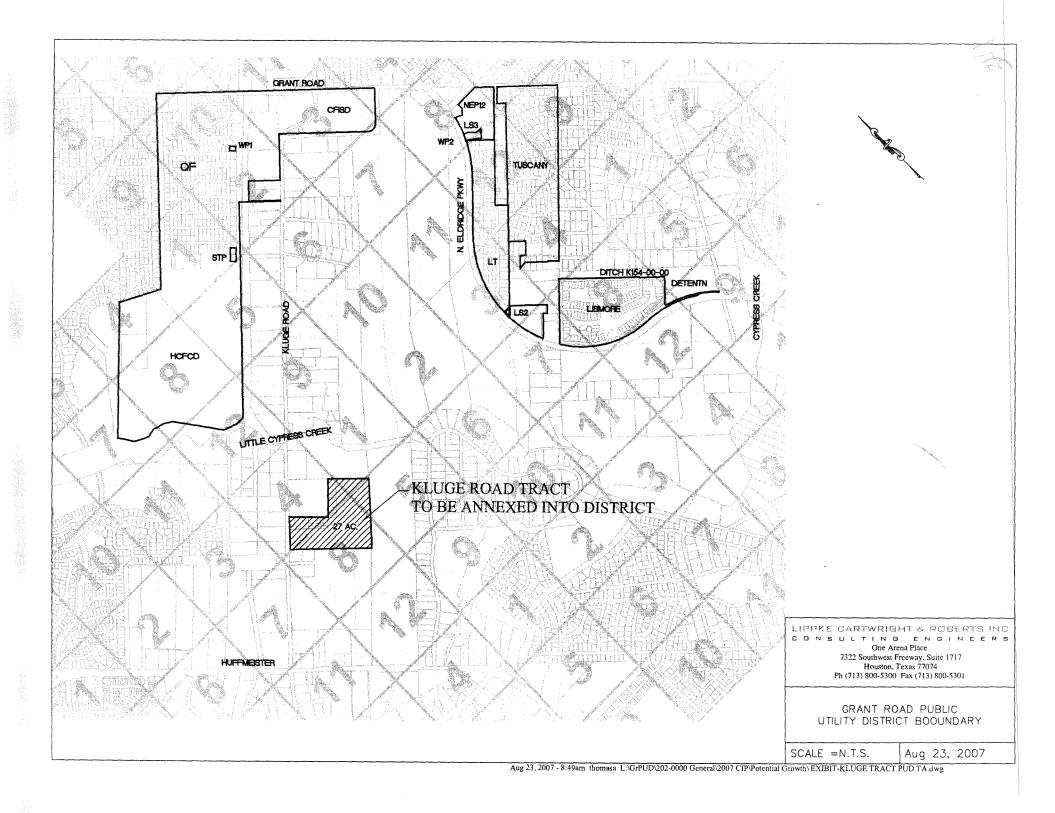
Ultimate Capacity (MGD): 0.310

Size of treatment plant site: 0.56 square feet/acres.

1		
If the treatment plant is to serve the District only, indi	cate the permitted capacity of the p	plant: <u>0.310</u> MGD.
If the treatment plant is to serve other Districts or propagative of the plant. List all Districts served, or to be		
(If more than two Districts – attach additional page):		
Total permitted capacity:	MGD of (Regional Plant).	
Name of District:	MGD Capacity Allocation	
or property owner(s)		
Name of District:	MGD Capacity Allocation	
Grant Road 7.4.D, Water Treatment Plant Name: Water Plant No. 1		
Water Treatment Plant Address: 12834 Lake Mist, Cy	press, Texas 77429	
Well Permit No: 121785		
Existing Capacity:		
	Well(s): <u>802</u>	GPM
	Booster Pump(s): 1750	GPM
	Tank(s): <u>0.500</u>	MG
Ultimate Capacity:	Well(s): <u>802</u>	GPM
	Booster Pump(s): 1750	GPM
	Tank(s): <u>0.500</u>	MG
Size of Treatment Plant Site: <u>0.40</u>		square feet/acres.
Comments or Additional Information: Both sanitary &	water plants have sufficient capac	city for
the additional connections.		

Rev. 6/2006

2



TO: Mayor via City Secretary	REQUEST FOR	COUNCIL ACTION			
SUBJECT: Petition for the City's cons of land totaling 4.92 acres to Harris Cou (Key Map No. 336-V & 337-S)	SUBJECT: Petition for the City's consent to the addition of three (3) tracts of land totaling 4.92 acres to Harris County Municipal Utility District No. 109 (Key Map No. 336-V & 337-S)		1	Page 1 of <u>1</u>	Agenda Item #
FROM (Department or other point o	f origin):	Origin	nation Date	Agenda	Date
Department of Public Works and Frank			1-27-07	Nov	28 2007
Department of Public Works and Engine /DIRECTOR'S SIGNATURE/	eering		cil District affe	1	
Mululs/Michael S. Marcotte, P.E., DEE	}	Count	"ET.		
For additional information contact:		Date a	ınd identificati	on of prior	authorizina
			il action:	on or prior	authorizing
Jun Chang, P.E. Ac Senior Assistant Director Phone:	(740)				
Senior Assistant Director Phone RECOMMENDATION: (Summary)	(713) 837-043	3			
The petition for the addition of 4.92 acre Amount of Funding:	es of land to Harris	County Municipal U	tility District No.		
	REQUIRED			F & A Bı	udget:
SOURCE OF FUNDING: [] G	eneral Fund	[] Grant Fund	[] Enterp	rise Fund	
[] Other (Specify)					124.04.04
SPECIFIC EXPLANATION:					
Harris County Municipal Utility Dis land, located in the city's extraterri The Utility District Review Commitreatment, potable water distribution. The district is located in the vicinit desires to add 4.92 acres, thus yiel Wastewater Treatment Plant. The District Nos. 46, 106, 109, 132, 151 Utility District No. 109 is the San January Potable water is provided by the executing the Petition for Consent conveyance, wastewater collection the City of Houston prior to their control of the Utility District Review Committed Attachments	torial jurisdiction, to ittee has evaluated on, storm water cor y of Atascocita Roa ding a total of 1,28 other districts ser , 152 and 153. The icinto River which to district Harris Count, the district has a, and storm water onstruction.	to the district. If the application will the application will the second of the secon	th respect to w public services. FM 1960, and Ti crict is served by plant are Harris nage facility for ston. District No. 109 all plans for the within the distr	mber Foresi the Atasco County Mu Harris Cou	t. The district ocita Regional unicipal Utility nty Municipal
cc: Marty Stein Marlene Gafrick Bill Zrioka Waynette Chan D		Krueger Jack Sako Gary Norman	losky		
	REQUIRED AU	THORIZATION	20JZC332		
F & A Director	Other Authoriza Andrew F. Icker Deputy Director	ution:		Authorizat	ion:



Rev. 6/2006

CITY OF HOUSTON



Department of Public Works and Engineering Water District Consent Application Form

Application Accepted as Complete (to be completed by P	W&E)	Cur
Application is hereby made for consent of the City of H acres to Harris County MUD No. 109 under the provisi	ouston to the creation/	addition of .43, .50 and 3.99
	Jane Block	r the District
Attorney: <u>Jana Cogburn w/Fulbright & Jaworski</u> L	.L.P.	
Address: 1301 McKinney, Suite 5100, Houston	Zip: <u>77010</u>	Phone: 713-651-3751
Engineer: Brown & Gay Engineers – Sam Zabaneh/.	Jason Svatek	
Address: 10777 Westheimer Road Suite 400, Houston, Texas	Zip: <u>77077</u>	Phone: <u>281/558-8700</u>
Owners: See separate page		
Address:	Zip:	Phone:
(If more than one owner, attach additional page	e. List all owners of property withir	the District)
INSIDE CITY OUTSIDE CITY Survey J.B. Stephenson Survey Geographic Location: List only major streets, bayous or	ATION NAME OF COUNTY (S) Harris Abstract 703 creeks:	County
North of: Atascocita Road	East of: Woodland Hills	
South of: <u>FM 1960</u>	West of: TImber Forest	
	FRICT DATA	
Total Acreage of District: 1,283	Existing Plus Proposed Lan	d <u>1,287.92</u>
Development Breakdown (Percentage) for tract being	g considered for annexation	1:
Single Family Residential <u>91%</u>	Multi-Family Residential 09	· /o
Commercial <u>9%</u> Industrial <u>0%</u>	Institutional 0%	
Sewage generated by the District will be served by a: D	istrict Plant Regiona	al Plant 🔀
Sewage Treatment Plant Name: <u>Atascocita Regional Wa</u>	stewater Treatment Plant	
NPDES/TPDES Permit No: TX 11533-001	TCEQ Permit No:	
	· · · · · · · · · · · · · · · · · · ·	





Department of Public Works and Engineering Water District Consent Application Form

Existing Capacity (N	MGD'):	06.0)
----------------------	------	----	------	---

Ultimate Capacity (MGD): 9.0

Size of treatment plant site: 20.4926 acres square feet/acres.

If the treatment plant is to serve the District only, indicate the permitted capacity of the plant: N/A MGD.

If the treatment plant is to serve other Districts or properties (i.e. regional), please indicate total permitted capacity of the plant. List all Districts served, or to be served, within the plant and their allotted capacities

(If more than two Districts – attach additional page):

Total permitted capacity: 9.0 MGD

MGD of (Regional Plant).

Name of District: SEE ATTACHED

MGD Capacity Allocation _____

or property owner(s)

Name of District:

MGD Capacity Allocation _____

Water Treatment Plant Name: Harris County MUD No. 109 plant #1

Water Treatment Plant Address: 5722 Forest Timber Drive, Humble, Texas

Well Permit No: <u>124971</u>

Existing Capacity:

Well(s): <u>2,000</u>

GPM

Booster Pump(s): 3,250

GPM

Tank(s): <u>Gr .42 Elev 1.0</u>

MG

Ultimate Capacity:

Well(s): 2,000

GPM

Booster Pump(s): $\underline{3,250}$

GPM

Tank(s): <u>Gr .42 Elev 1.0</u>

MG

Size of Treatment Plant Site: 1.22 acres

square feet/acres.

Comments or Additional Information: <u>Harris County MUD No. 109 Water Plant No. 2</u>

20322 Burle Oak Drive, Humble, Texas, Well Permit 124972 1.69 acres

Wells: 2,000 GPM, Tanks: Elev 1.0 MG (existing & ultimate)

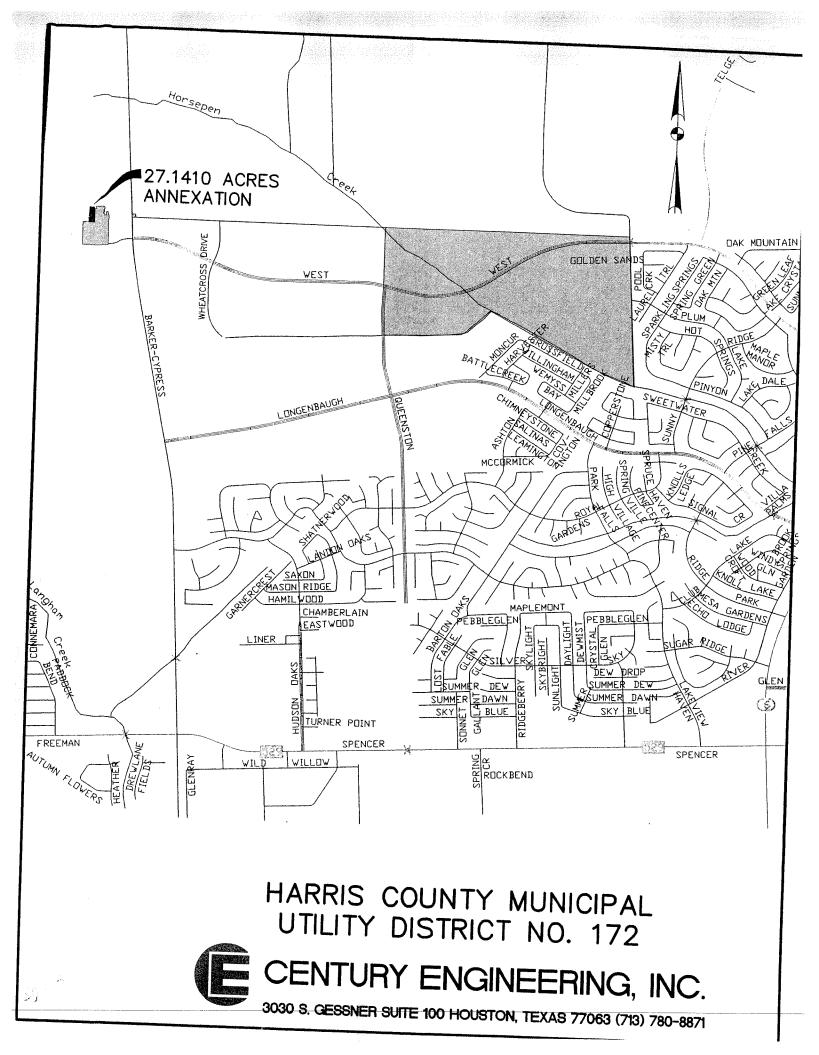
Rev. 6/2006

-

TO: Mayor via City Secretary REQUEST FOR C	OUNCIL ACTION			
SUBJECT: Petition for the City's consent to the addition of		Category	Page	Agenda Item
and to Harris County Municipal Utility District No. 172 (Key	Map No. 407-B)	#	1 of <u>1</u>	#
				2.3
ROM (Department or other point of origin):	Origin	ation Date	Agenda	Date
real (2 cpussion or one).	-		7.901144	
Department of Public Works and Engineering	10	/25/07	NOV	2 8 2007
DIRECTOR'S SIGNATOURE	Counc	Council District affected:		
multo Marcotto DE DEE		"ET	J"	
victaer S. Warcotte, P.E., DEE 0				
or additional information contact:		nd identificat	ion of prior	authorizing
un Chang, P.E. 👉	Counc	il action:		
enior Assistant Director Phone: (713) 837-0433				
RECOMMENDATION: (Summary)				
he petition for the addition of 27.1410 acres of land to Harr	is County Municipa	l Utility District	No. 172 be	approved.
•				
Amount of Funding:		77/100 and 100	F&AB	udget:
NONE REQUIRED				J
OURCE OF FUNDING: [] General Fund	[] Grant Fund	[] Enter	prise Fund	
] Other (Specify)				
PECIFIC EXPLANATION:				
Harris County Municipal Utility District No. 172 has pet	itioned the City of F	louston for cor	sent to add	27 1410 acres
of land, located in the city's extraterritorial jurisdiction,		10431011101 001	isent to add	27.1410 acres
•				
The Utility District Review Committee has evaluated				collection and
treatment, potable water distribution, storm water conv	eyance, and other i	public services	i .	
The district is located in the vicinity of West Road, Fr	v Road. Horsepen	Creek and Bar	ker Cypress	. The district
desires to add 27.1410 acres, thus yielding a total of 5				
Municipal Utility District No. 155 Wastewater Treatme	ent Plant. Other of	listricts served	l by this pla	ant are Harris
County Municipal Utility District No. 156, Harris County				
County College and Cy-Fair ISD. The nearest major dra				
172 is Horsepen Creek which flows to Langham Cree finally into the Houston Ship Channel.	ek then to South M	layde Creek, tr	nen to Buffa	lo Bayou and
many into the riouston ship channel.				
Potable water is provided by the district. By executing	ng the Petition for	Consent, the d	listrict has a	acknowledged
that all plans for the construction of water conveyance	, wastewater collec	tion, and storm		
within the district must be approved by the City of House	ston prior to their c	onstruction.		
The Utility District Baylow Committee recommends that	t the explicat notitie	n he ennyeued		
The Utility District Review Committee recommends that	i ine subject petitio	n be approved.	•	
Attachments				
M (100) M (100)				
	(rueger Jack Sako	iosky		
Bill Zrioka Waynette Chan Deborah McAbee G	Sary Norman			

REQUIRED AUTHORIZATION 20JZC351					
F & A Director	Other Authorization: Andrew F. Icken Deputy Director Planning & Development Services D	Other Authorization:			










Department of Public Works and Engineering Water District Consent Application Form

Application Accepted as Complete (to be completed by P	00-27-07P19 w&e)	2:40 RCVD 34				
Application is hereby made for consent of the City of Houston to thecreation/ \(\sum \) addition of \(\frac{27.1410}{27.1410} \) acres to \(\frac{\text{Harris County MUD No. 172}}{27.1410} \) under the provisions of \(\frac{49 \text{ and 54}}{27.1410} \) Texas Water Code.						
Attorney: W. James Murdaugh, Jr.	Attorney for	or the District				
Address: 1100 Louisina, Suite 400, Houston, TX	Zip: <u>77002</u>	Phone: 713-652-6500				
Engineer: Samir Al-Jazrawi, P.E.	Zip. <u>17002</u>	Filone. <u>713-032-0300</u>				
Address: 3030 S. Gessner, Suite 100, Houston, TX	Zip: <u>77063</u>	Phone: <u>713-780-8871</u>				
Owners: CW SCOA West, L.P. 7904 N. Sam Houston Pkwy, 4th Floor, Houston, TX	Zip: <u>77064</u>	Phone: <u>713-690-0000</u>				
(If more than one owner, attach additional page	e. List all owners of property withi	n the District)				
INSIDE CITY ☐ OUTSIDE CITY ☒ Survey Evan Thomas	ATION NAME OF COUNTY (S) <u>Harris</u> Abstract <u>775</u>	3				
Geographic Location: List only major streets, bayous or creeks:						
North of: West Road	East of: Fry Road					
South of: <u>Horsepen Creek</u>	West of: <u>Barker Cypress</u>					
WATER DISTRICT DATA						
Total Acreage of District: 520.3469	Existing Plus Proposed Lar	nd 547.4879 🗸				
Development Breakdown (Percentage) for tract bein	g considered for annexation	n:				
Single Family Residential \underline{X}	Multi-Family Residential _					
Commercial Industrial	Institutional					
Sewage generated by the District will be served by a : District Plant Regional Plant Regional Plant						
Sewage Treatment Plant Name: <u>Harris County Municipa</u>	al Utility Disrict No. 155					

35 l

NPDES/TPDES Permit No: <u>TX0100161</u>

TCEQ Permit No: <u>WQ0012726001</u>



Existing Capacity (MGD): <u>.64 MGD</u>

Ultimate Capacity (MGD): 1.55 MGD

Size of treatment plant site: 5 acres square feet/acres.

If the treatment plant is to serve the District only, indicate the permitted capacity of the plant: N/A MGD.

If the treatment plant is to serve other Districts or properties (i.e. regional), please indicate total permitted capacity of the plant. List all Districts served, or to be served, within the plant and their allotted capacities

(If more than two Districts – attach additional page):

Total permitted capacity: 1.55

MGD of (Regional Plant).

Name of District: HCMUD No. 155

MGD Capacity Allocation 0.29

or property owner(s)

Name of District: HCMUD No. 156

MGD Capacity Allocation 0.34

Water Treatment Plant Name: Harris County MUD No. 172

Water Treatment Plant Address: 16219 Lasting Light Ln., Houston, TX 77095

Well Permit No: 4683 (HGCSD)

Existing Capacity:

Well(s): 1 x 1000 GPM

Booster Pump(s): 4×600 GPM

Tank(s): $2 \times 300,000$ MG

Ultimate Capacity: Well(s): 1 x 1000 GPM

Booster Pump(s): 4 x 600 GPM

Tank(s): 2 x 300,000 MG

Size of Treatment Plant Site: 1.6335 acres

square feet/acres.

Comments or Additional Information:

See attached Exhibit "A" for continuation of information concerning districts served

2

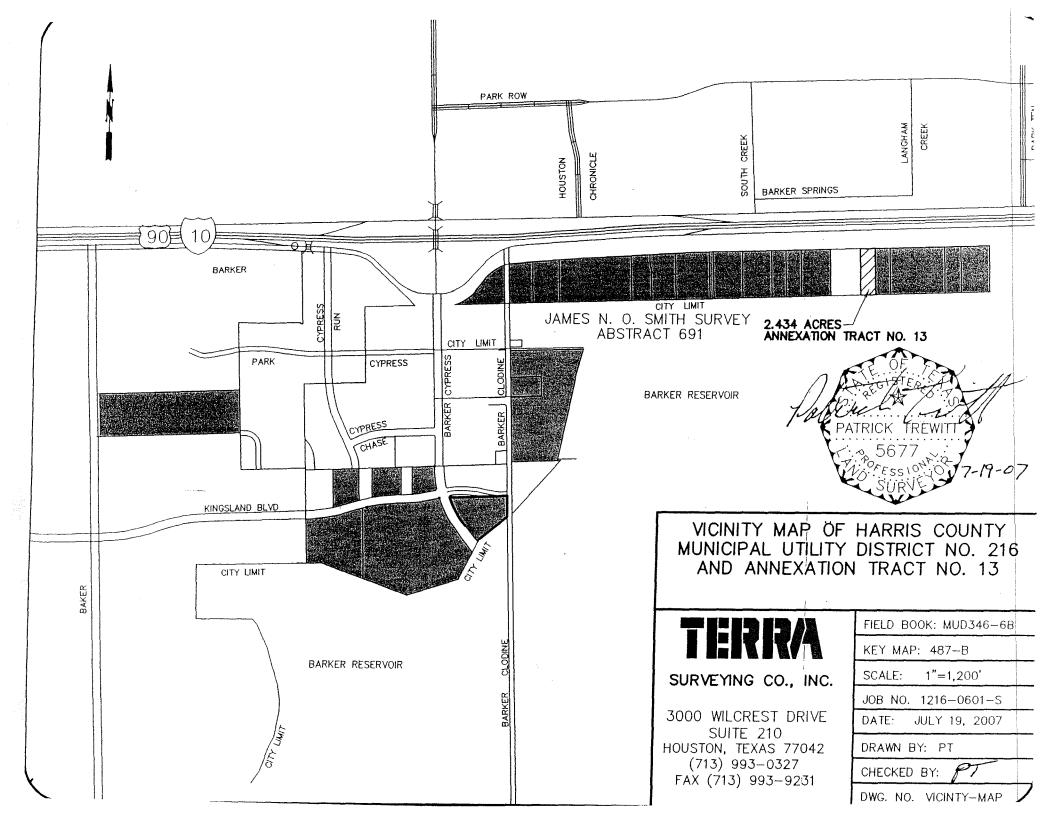
from sewage treatment plant and allocated capacities.

Rev. 6/2006

EXHIBIT "A"

Name of District/Owner:	HCMUD No. 172	MGD Capacity Allocation:	0.31
Name of District/Owner:	HCMUD No. 173	MGD Capacity Allocation:	0.39
Name of District/Owner:	North Harris Montgomery County College	MGD Capacity Allocation:	0.16
Name of District/Owner:	Cy-Fair ISD	MGD Capacity Allocation:	0.07

- 07 trict affected: "ETJ"	NOV 2 8 2007
trict affected: "ETJ" entification of p	NOV 2 8 2007
"ETJ" entification of p	
	orior authorizing
District No. 216 b	
F&.	A Budget:
Enterprise F	und
on for consent t	to add 2.434 acres
ect to wastewa	ter collection and
ct is served by and operated by	way 6. The district the Harris County y the district. The Bayou which flows
nd storm water c	nas acknowledged collection systems
pproved.	
20JZC352	
20JZC352 Other Autho	orization:
	orization:
F til	pect to wastewa services. tate 10 and High ict is served by and operated by 216 is Buffalo E





Rev. 6/2006

CITY OF HOUSTON



Department of Public Works and Engineering Water District Consent Application Form



Application Assented as Complete (4.1	DIVIO E)	
Application Accepted as Complete (to be completed by	7 PW&E)	-
Application is hereby made for consent of the City of acres to Harris County MUD No. 216 under the prov	risions of 49 and 54 Texas Water Code.	_
	Attorney for the District	
Attorney: James D. Bonham		
Address: 1100 Louisiana, Suite 400, Houston, Texas	Zip: <u>77002</u> Phone: <u>713/652-6500</u>	
Engineer: Kleber J. Denny		
Address: 3000 Wilcrest, Suite 200, Houston, Texas	Zip: <u>77042</u> Phone: <u>713/993-0333</u>	
Owners: Gary Pinglam Kwok and Kit Sum Chan	Kwok	
Address: 5211 Palm Royale Blvd., Sugar Land, Texas	Zip: <u>77479</u> Phone: <u>281/650-9395</u>	
(If more than one owner, attach additional pa	age. List all owners of property within the District)	
	CATION	
INSIDE CITY ☐ OUTSIDE CITY ☒ Survey James N. O. Smith Survey	NAME OF COUNTY (S) <u>Harris</u> Abstract <u>691</u>	
Geographic Location: List only major streets, bayous	or creeks:	
North of: Barker Reservoir	East of: Barker Cypress	
South of: <u>IH-10</u>	West of: Highway 6	
Total Acreage of District: 172.7785	Existing Plus Proposed Land 175.2125	
Development Breakdown (Percentage) for tract be	ing considered for annexation:	
Single Femile Decidential	Multi Family Davidantial	
Single Family Residential	Multi-Family Residential	
Commercial X Industrial	Institutional	
Sewage generated by the District will be served by a:	District Plant Regional Plant	
Sewage Treatment Plant Name: <u>Harris Co. MUD No.</u>	216 Wastwater Treatment Plant	
NPDES/TPDES Permit No: TX 00922584	TCEQ Permit No: <u>12682-01</u>	

35.1





Department of Public Works and Engineering Water District Consent Application Form

Existing Capacity (MGD): 0.4

Ultimate Capacity (MGD): 0.8

Size of treatment plant site: <u>.6376 acres</u> square feet/acres.

If the treatment plant is to serve the District only, indicate the permitted capacity of the plant: 0.4 MGD.

If the treatment plant is to serve other Districts or properties (i.e. regional), please indicate total permitted capacity of the plant. List all Districts served, or to be served, within the plant and their allotted capacities

(If more than two Districts – attach additional page):

Total permitted capacity: N/A

MGD of (Regional Plant).

Name of District: N/A

MGD Capacity Allocation N/A

or property owner(s)

Name of District: N/A

MGD Capacity Allocation N/A

Water Treatment Plant Name: Harris County MUD 216 Water Plant No. 1

Water Treatment Plant Address: 219 Barker Clodine

Well Permit No: 68822

Existing Capacity:

Well(s): 1300

GPM

Booster Pump(s): 2 @1000; 2@500

GPM

Tank(s): 420,000gal. GST

MG

Ultimate Capacity:

Well(s): <u>1300</u>

GPM

Booster Pump(s): 2 @1000; 2@500

GPM

Tank(s): 420,000gal. GST

MG

Size of Treatment Plant Site: 0.5036 acres

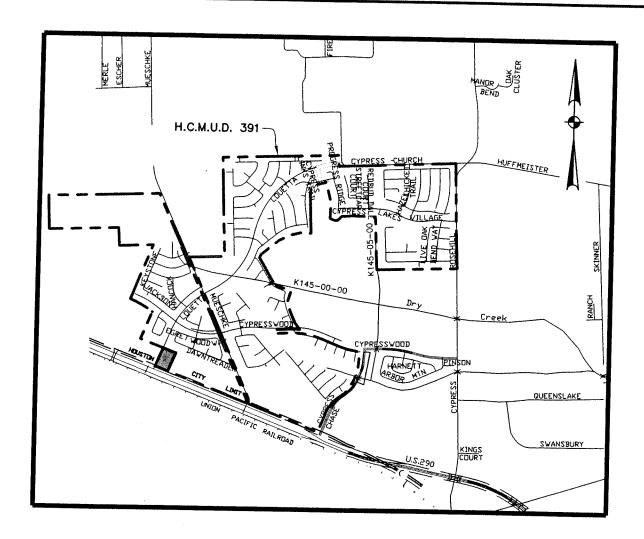
square feet/acres.

Comments or Additional Information: In addition to the 420,000 GST tank there is a 25,000

gallon pressure tank

Rev. 6/2006

TO: Mayor via City Secretary	REQUEST FOR COUNCIL A	CTION			
SUBJECT: Petition for the City's cons			Category	Page	Agenda Item
land to Harris County Municipal Utility D	District No. 391 (Key Map No. 32	6-Y)	#	1 of <u>1</u>	# 27
					33
FROM (Department or other point of	forigin):	Origin	ation Date	Agenda l	Data
PROW (Department or other point of	origin):	_		_	
Department of Public Works and Engine	eerina	10	-31-07	1,4	OV 2 8 2007
DIRECTOR'S SIGNATURE		Counc	il District affec	ted:	
Mulula hitiory	-		"ETJ)"	
(Michael S. Marcotte, P.E., DEE					
For additional information contact:			nd identificatio	on of prior	authorizing
Jun Chang, P.E. 🎜		Counc	il action:		
Senior Assistant Director Phone:	(713) 837-0433				
RECOMMENDATION: (Summary)	(1.13/331.0133			 	
The petition for the addition of 3.22 acre	s of land to Harris County Muni	cipal Ut	ility District No.	391 be app	roved.
			***************************************	····	
Amount of Funding:				F&AB	udget:
NONE I	REQUIRED				
COLUDE OF FUNDING		F	P 2 F-4		
SOURCE OF FUNDING: [] G	eneral Fund [] Grant	runa	[] Enterp	rise Fund	
[] Other (Specify)					
[] Giner (openity)					
SPECIFIC EXPLANATION:					
Harris County Municipal Utility Dist land, located in the city's extraterri			Houston for cor	sent to add	i 3.22 acres of
The Utility District Review Commi	ttee has evaluated the applica	tion wit	th respect to w	astewater o	collection and
treatment, potable water distributio					
The district is been discussed in the contribute		DI C			anable Dand
The district is located in the vicinity The district desires to add 3.22 ac					
County Municipal Utility District No	. 391 Wastewater Treatment Pla	ant, whic	ch is owned and	d operated I	by the district.
The nearest major drainage facilit				is Cypress	Creek which
flows into Spring Creek and then to	the San Jacinto River and fina	lly into L	_ake Houston.		
Potable water is provided by the o	listrict. By executing the Petit	ion for	Consent. the di	strict has a	acknowledged
that all plans for the construction of	of water conveyance, wastewate	r collec	tion, and storm		
within the district must be approve	d by the City of Houston prior to	o their c	onstruction.		
The Utility District Review Committ	ee recommends that the subject	t netitio	n he annroved		
The duity District Neview Committee	ee recommends that the subject	t petitio	n be approved.		
Attachments					
cc: Marty Stein Marlene Gafrick	Jeff Taylor Dan Krueger Ja	ck Sako	loskv		
Bill Zrioka Waynette Chan D			•		
· ·					
	REQUIRED AUTHORIZATI	ON	20JZC360)	
F & A Director	Other Authorization:		Other	Authoriza	tion:
	1 (XIII)				
	Androw F. Jakan				
	Andrew F. Icken Deputy Director				
	Planning & Development S	ervices	s Div.		
	,g - Dorotopinone c				



LEGEND



3.22-ACRE ANNEXATION

H.C.M.U.D. No. 391



L:\2642 HCMUD 391\2642=00 Dig





Department of Public Works and Engineering Water District Consent Application Form

Application	on Accepted as Complete (to be completed by P) () - () (- ()	ny PC 3:25 RC 40
Applicatio acres to <u>H</u>	on is hereby made for consent of the City of Harris County M.U.D. No. 391 under the prov	Iouston to the Creation/ isions of Chapters 49 & 54	addition of 3.22 Texas Water Code.
Attorney:	Greer Pagan, Allen Boone Humphries Rob		or the District
Address:	3200 Southwest Freeway, Suite 2600, Houston, TX	Zip: <u>77027</u>	Phone: 713-860-6417
Engineer:	RG Miller Engineers, Inc.		
Address:	12121 Wickchester LAne, Suite 200, Houston, TX	Zip: <u>77079-1200</u>	Phone: <u>713-461-9600</u>
Owners:	Mueschke Properties, Ltd.		
Address:	1470 Eldridge Parkway, Houston, Texas	Zip: <u>77077</u>	Phone: <u>713-789-4443</u>
	(If more than one owner, attach additional page	e. List all owners of property with	in the District)
NICIDE CI		ATION	
INSIDE CI Survey <u>J.W</u>	TTY ☐ OUTSIDE CITY ☒ V. Moody Survey	NAME OF COUNTY (S) <u>Harri</u> Abstract <u>A-547</u>	<u>s</u>
Geographic	c Location: List only major streets, bayous or	creeks:	
North of: <u>L</u>	J.S. Highway 290	East of: Louetta Road	-
South of: <u>C</u>	Cypresswood Drive	West of: Mueschke Road	
	WATED DIC	ΓRICT DATA	
Total Acrea	age of District: 767.094	Existing Plus Proposed Lan	nd <u>770.314</u>
Developmo	ent Breakdown (Percentage) for tract bein	g considered for annexatio	n:
Single Fam	nily Residential	Multi-Family Residential	
Commercia	al 100% Industrial	Institutional	
Sewage ger	nerated by the District will be served by a: D	istrict Plant 🛛 Region	ıal Plant 🗌
Sewage Tre	eatment Plant Name: <u>Harris County M.U.D. N</u>	No. 391 W.W.T.P.	
NPDES/TP	DES Permit No: <u>14327-001</u>	TCEQ Permit No:	





Department of Public Works and Engineering Water District Consent Application Form

Existing Capacity (MGD): 0.500

Ultimate Capacity (MGD): 0.950

Size of treatment plant site: 5.642 acres square feet/acres.

If the treatment plant is to serve the District only, indicate the permitted capacity of the plant: 0.950 MGD.

If the treatment plant is to serve other Districts or properties (i.e. regional), please indicate total permitted capacity of the plant. List all Districts served, or to be served, within the plant and their allotted capacities

(If more than two Districts – attach additional page):

Total permitted capacity: N/A

MGD of (Regional Plant).

Name of District: N/A

MGD Capacity Allocation N/A

or property owner(s)

Name of District: N/A

MGD Capacity Allocation N/A

Water Treatment Plant Name: Harris County M.U.D. No. 391 Water Plant

Water Treatment Plant Address: 14950 Mueschke Road

Well Permit No: 125015

Existing Capacity:

Well(s): <u>1500</u> GPM

Booster Pump(s): <u>2500</u> GPM

Tank(s): <u>0.25 G.S.& 0.03 Pres</u> MG

Ultimate Capacity: Well(s): 1500

<u>1500</u> GPM

Booster Pump(s): 5000

Tank(s): <u>0.50 G.S.& 0.03 Pres</u> MG

Size of Treatment Plant Site: 1.702 Acres

square feet/acres.

GPM

Comments or Additional Information: _____

Rev. 6/2006

2

TO: Mayor via City Secretary SUBJECT: Petition for the City's corland totaling 63.94 acres to Harris Coudistrict No. 96 (Key Map No. 375-U,V,Y)	inty Water Control Improvemen	tracts of	Category #	Page 1 of <u>1</u>	Agenda Item #
FROM (Department or other point	of origin):	Origin	ation Date	Agenda	Date
Pepartment of Public Works and Engi	neering	11	- 16-07		NOV 2 8 2007
DIRECTOR'S SIGNATURE Michael S. Marcotte, P.E., DEE	7	Counc	il District affe		
Jun Chang, P.E. Senior Assistant Director Phone RECOMMENDATION: (Summary)	e: (713) 837-0433	Counc	nd identificat il action:		
The petition for the addition of 63.94 and Amount of Funding:	cres of land to Harris County W	/ater Cont	rol Improveme	F & A B	
SOURCE OF FUNDING: [] (General Fund [] Gra	nt Fund	[] Enter	prise Fund	
Harris County Water Control Imp 63.94 acres of land, located in the The Utility District Review Communication treatment, potable water distribut. The district is located in the vic Parkway. The district desires to the North Belt Wastewater Treatmajor drainage facility for Harris into the Houston Ship Channel. Potable water is provided by the acknowledged that all plans for collection systems within the dist. The Utility District Review Comminication.	nittee has evaluated the application, storm water conveyance, a inity of Greens Bayou, US 59 add 63.94 acres, thus yielding ment Plant, which is owned at County Water Control Improvente City of Houston. By execute construction of water control must be approved by the Control by the Control must be approved by the Con	cation with and other of the and other of the atotal of th	th respect to very the respect to very the public services live, Wilson Roll, 1,087.98 acrested by the City rict No. 96 is Constant of the wastewater conston prior to the public rick of the services of the public rick of t	vastewater of the district of Houston Bayon Consent, the district of the construction, and the construction of the constructio	Sam Houston et is served by The nearest ou which flows e district has d storm water
Attachments cc: Marty Stein Marlene Gafrick Bill Zrioka Waynette Chan			losky		
F & A Director	Other Authorization: Andrew F. Icken	FION	20JZC36 Othe	1 r Authoriza	ition:
	Deputy Director Planning & Development	Services	Div.		





Department of Public Works and Engineering Water District Consent Application Form

Turnsto.		12:47 RCVD TOWN
	10-31	-07P12:47 RCYD
Application Accepted as Complete (to be completed by F	W&E)	1 1 (1/1)
Application is hereby made for consent of the City of Facres to Harris Co. WCID No. 96 under the provisions	of Chapters 49 & 51 Texas	
Attorney: Coats Rose Yale Ryman & Lee, Julianne	B. Kugle	
Address: <u>3 Greenway Plaza, Suite 2000</u>	Zip: <u>77046</u>	Phone: 713.651.0111
Engineer: Brown & Gay Engineers, Rodney R. Heis	ch, PE	
Address: 10777 Westheimer	Zip: <u>77042</u>	Phone: 281.558.8700
Owners: See Attachment No. 1	•	
Address:	Zip:	Phone:
(If more than one owner, attach additional pag	e. List all owners of property withi	n the District)
INSIDE CITY OUTSIDE CITY Survey See Attachment No. 2	ATION NAME OF COUNTY (S) Harris Abstract	<u>S</u>
Geographic Location: List only major streets, bayous or	creeks:	
North of:	East of:	
South of:	West of:	
Total Acreage of District: 1024.04	TRICT DATA Existing Plus Proposed Lar	
Development Breakdown (Percentage) for tract bein	g considered for annexation	n:
Single Family Residential	Multi-Family Residential _	
Commercial Industrial	Institutional	
Sewage generated by the District will be served by a : D	District Plant Region	al Plant 🔀
Sewage Treatment Plant Name: <u>See Comment North Be</u>	elt Wastewater Treatment Pla	<u>ant</u>
NPDES/TPDES Permit No: <u>TX 1010372</u>	TCEQ Permit No: <u>10495-1</u>	<u>22</u>

Rev. 6/2006





Department of Public Works and Engineering Water District Consent Application Form

If the treatment plant is to serve the District only, indicate the permitted capacity of the plant: MGD. If the treatment plant is to serve other Districts or properties (i.e. regional), please indicate total permitted capacity of the plant. List all Districts served, or to be served, within the plant and their allotted capacities (If more than two Districts – attach additional page): Total permitted capacity: MGD of (Regional Plant). Name of District: MGD Capacity Allocation or property owner(s) Name of District: MGD Capacity Allocation Water Treatment Plant Name: Well Permit No: GPM Booster Pump(s): GPM Tank(s): MG Ultimate Capacity:	Existing Capacity (MGD):	Ultimate Capacity (MGD):	
If the treatment plant is to serve other Districts or properties (i.e. regional), please indicate total permitted capacity of the plant. List all Districts served, or to be served, within the plant and their allotted capacities (If more than two Districts – attach additional page): Total permitted capacity: MGD of (Regional Plant). Name of District: MGD Capacity Allocation or property owner(s) Name of District: MGD Capacity Allocation Water Treatment Plant Name: Water Treatment Plant Address: Well Permit No: Existing Capacity: Well(s): GPM Booster Pump(s): GPM Tank(s): MG Ultimate Capacity: Well(s): GPM Booster Pump(s): GPM Booster Pump(s): GPM Societ of Treatment Plant Site: Square feet/acres. Comments or Additional Information: The wastewater plant and the water plant are both owned	Size of treatment plant site: <u>35.001</u> square feet/acres.		
capacity of the plant. List all Districts served, or to be served, within the plant and their allotted capacities (If more than two Districts – attach additional page): Fotal permitted capacity: MGD of (Regional Plant). Name of District: MGD Capacity Allocation or property owner(s) Name of District: MGD Capacity Allocation Water Treatment Plant Name: Water Treatment Plant Address: Well Permit No: GPM Booster Pump(s): GPM Tank(s): MG Ultimate Capacity: Well(s): GPM Booster Pump(s): GPM Booster Pump(s): GPM Booster Pump(s): GPM Booster Pump(s): GPM Tank(s): GPM Solve of Treatment Plant Site: Square feet/acres. Comments or Additional Information: The wastewater plant and the water plant are both owned	If the treatment plant is to serve the District only, indicate	cate the permitted capacity of the plant:	MGD.
Potal permitted capacity: MGD of (Regional Plant). Name of District: MGD Capacity Allocation or property owner(s) Name of District: MGD Capacity Allocation Water Treatment Plant Name: Water Treatment Plant Address: Well Permit No: GPM Booster Pump(s): GPM Tank(s): MG Ultimate Capacity: Well(s): GPM Booster Pump(s): GPM Booster Pump(s): GPM Tank(s): GPM Booster Pump(s): GPM Booster Pump(s): GPM Tank(s): GPM Size of Treatment Plant Site: Square feet/acres. Comments or Additional Information: The wastewater plant and the water plant are both owned		The state of the s	-
Name of District: MGD Capacity Allocation or property owner(s) Name of District: MGD Capacity Allocation Water Treatment Plant Name: Water Treatment Plant Address: Well Permit No: Existing Capacity: Well(s): GPM Booster Pump(s): GPM Tank(s): MG Ultimate Capacity: Well(s): GPM Booster Pump(s): GPM Tank(s): MG Size of Treatment Plant Site: square feet/acres. Comments or Additional Information: The wastewater plant and the water plant are both owned	(If more than two Districts – attach additional page):		
Property owner(s) Name of District: MGD Capacity Allocation Water Treatment Plant Name: Water Treatment Plant Address: Well Permit No: Existing Capacity: Well(s): GPM Booster Pump(s): GPM Tank(s): MG Ultimate Capacity: Well(s): GPM Booster Pump(s): GPM Tank(s): GPM Solve of Treatment Plant Site: Square feet/acres. Comments or Additional Information: The wastewater plant and the water plant are both owned	Total permitted capacity:	MGD of (Regional Plant).	
Water Treatment Plant Name: Water Treatment Plant Address: Well Permit No: Existing Capacity: Well(s): GPM Booster Pump(s): GPM Tank(s): MG Ultimate Capacity: Well(s): GPM Booster Pump(s): GPM Tank(s): MG Well(s): GPM Booster Pump(s): GPM Tank(s): MG Well(s): GPM Tank(s): GP	Name of District:	MGD Capacity Allocation	i
Water Treatment Plant Name: Water Treatment Plant Address: Well Permit No: Existing Capacity: Well(s): GPM Booster Pump(s): GPM Tank(s): MG Ultimate Capacity: Well(s): GPM Booster Pump(s): GPM Tank(s):	or property owner(s)		İ
Well Permit No: Existing Capacity: Well(s): GPM Booster Pump(s): GPM Tank(s): MG Ultimate Capacity: Well(s): GPM Booster Pump(s): GPM Tank(s): MG Well(s): GPM Booster Pump(s): GPM Tank(s): GPM Tank	Name of District:	MGD Capacity Allocation	
Existing Capacity: Well(s): GPM Booster Pump(s): GPM Tank(s): MG Ultimate Capacity: Well(s): GPM Booster Pump(s): GPM Booster Pump(s): GPM Tank(s): MG Comments of Additional Information: The wastewater plant and the water plant are both owned	Water Treatment Plant Name:		j
Existing Capacity: Well(s): GPM Booster Pump(s): MG Tank(s): GPM Well(s): MG Well(s): GPM Booster Pump(s): GPM Tank(s): GP	Water Treatment Plant Address:		
Well(s): GPM Booster Pump(s): GPM Tank(s): MG Ultimate Capacity: Well(s): GPM Booster Pump(s): GPM Tank(s): GPM Tank(s): MG Size of Treatment Plant Site: square feet/acres. Comments or Additional Information: The wastewater plant and the water plant are both owned	Well Permit No:		
Booster Pump(s): GPM Tank(s): MG Ultimate Capacity: Well(s): GPM Booster Pump(s): GPM Tank(s): MG Tank(s): Square feet/acres. Size of Treatment Plant Site: square feet/acres.	Existing Capacity:		
Tank(s): MG Ultimate Capacity: Well(s): GPM Booster Pump(s): GPM Tank(s): MG Size of Treatment Plant Site: square feet/acres. Comments or Additional Information: The wastewater plant and the water plant are both owned		Well(s):	GPM
Ultimate Capacity: Well(s): GPM Booster Pump(s): GPM Tank(s): MG Size of Treatment Plant Site: square feet/acres. Comments or Additional Information: The wastewater plant and the water plant are both owned		Booster Pump(s):	GPM
Booster Pump(s): GPM Tank(s): MG Size of Treatment Plant Site: square feet/acres. Comments or Additional Information: The wastewater plant and the water plant are both owned		Tank(s):	MG
Tank(s): MG Size of Treatment Plant Site: square feet/acres. Comments or Additional Information: The wastewater plant and the water plant are both owned	Ultimate Capacity:	Well(s):	GPM
Size of Treatment Plant Site: square feet/acres. Comments or Additional Information: The wastewater plant and the water plant are both owned		Booster Pump(s):	GPM
Comments or Additional Information: The wastewater plant and the water plant are both owned	•	Tank(s):	MG
	Size of Treatment Plant Site:	squ	uare feet/acres.
	Comments or Additional Information: The wastewater	plant and the water plant are both owned	<u>l</u>
· · · · · · · · · · · · · · · · · · ·	by the City of Houston.		
Rev. 6/2006 2	Rev. 6/2006	2	

Attachment No. 1 to Water District Consent Application Form

List of Owners for Annexation of Four Tracts Totaling 63.94 Acres into Harris County Water Control and Improvement District No. 96

1. Tract 1 = 24.30 Acres

Owner:

Harris County Water Control and Improvement District No. 96

Attn: Julianne B. Kugle

3 Greenway Plaza, Suite 2000

Houston, Texas 77046

713.653.7318

2. Tract 2 = 31.36 Acres

Owner:

Redstone Golf Club, L.P.

Attn: Steven D. Lerner

5810 Wilson Road, Suite 100

Houston, Texas 77024

281.459.7850

3. Tract 3 = 0.37 Acres

Owner:

Redstone Golf Club, L.P.

Attn: Steven D. Lerner

5810 Wilson Road, Suite 100

Houston, Texas 77024

281.459.7850

4. Tract 4 = 7.91 Acres

Owner:

Humble Independent School District

Attn: Mark Krueger

1703 Wilson Road, Building B

Humble, Texas 77347

281.641.8711

Attachment No. 2 to Water District Consent Application Form

Location Information for Annexation of Four Tracts Totaling 63.94 Acres into Harris County Water Control and Improvement District No. 96

1. Tract 1 = 24.30 Acres

INSIDE CITY

[X]

COUNTY:

Harris

Survey:

Adam Smith

Abstract:

A-694

North of: South of:

Greens Bayou Mesa Drive East of: West of:

US 59 Wilson Road

2. $\frac{\text{Tract } 2 = 31.36 \text{ Acres}}{\text{Tract } 2 = 31.36 \text{ Acres}}$

OUTSIDE CITY

[X]

COUNTY:

Harris

Survey:

Ferdinand Bell 1/3 League

Abstract:

A-115

North of:

Greens Bayou

East of:

US 59

South of:

N. Sam Houston Pkwy.

West of:

Wilson Road

3. $\underline{\text{Tract 3} = 0.37 \text{ Acres}}$

OUTSIDE CITY

[X]

COUNTY:

Harris

Survey:

Ferdinand Bell 1/3 League

Abstract:

A-115

North of:

Greens Bayou

East of:

Wilson Rd and US 59

South of:

N. Sam Houston Pkwy.

West of:

4. Tract 4 = 7.91 Acres

OUTSIDE CITY

[X]

COUNTY:

Harris

Survey:

Adam Smith

Abstract:

A-694

North of:

Mesa Drive

East of:

US 59

South of:

N. Sam Houston Pkwy.

West of:

Wilson Road

Attachment No. 3 to Water District Consent Application Form

Development Breakdown for Annexation of Four Tracts Totaling 63.94 Acres into Harris County Water Control and Improvement District No. 96

1. Tract 1 = 24.30 Acres

Single Family Residential N/A Mu

Multi-Family Residential N/A

Commercial N/A

Industrial N/A

Institutional N/A

2. Tract 2 = 31.36 Acres

Single Family Residential 100%

Multi-Family Residential N/A

Commercial N/A

Industrial N/A

Institutional N/A

3. Tract 3 = 0.37 Acres

Single Family Residential N/A

Multi-Family Residential N/A

Commercial 100%

Industrial N/A

Institutional N/A

4. $\frac{\text{Tract } 4 = 7.91 \text{ Acres}}{\text{Tract } 4 = 7.91 \text{ Acres}}$

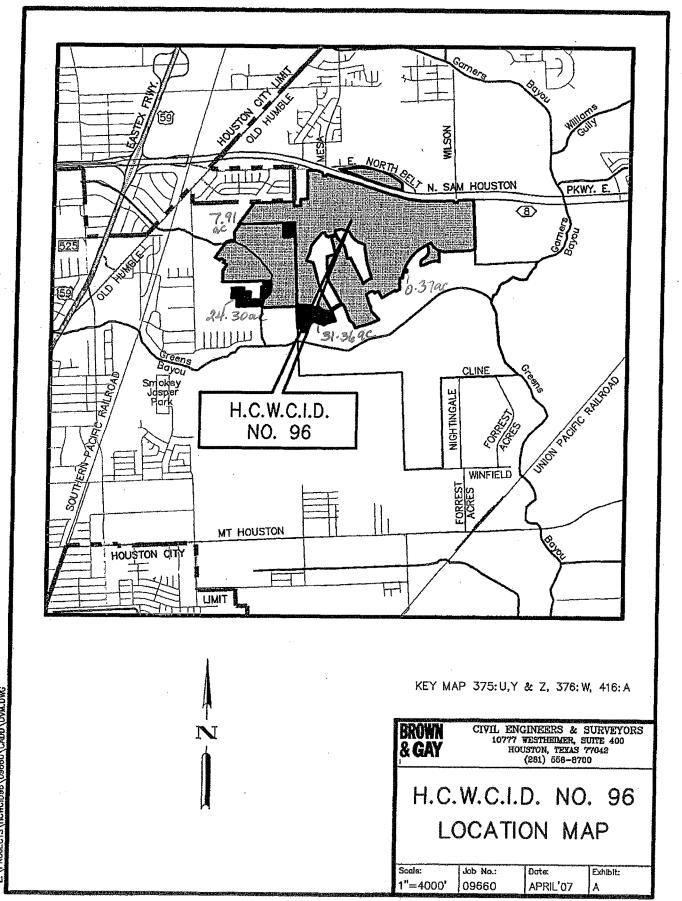
Single Family Residential N/A

Multi-Family Residential N/A

Commercial N/A

Industrial N/A

Institutional 100%



TE \ UCUMIDOS DOCOS SESTI

TO: Mayor via City Secretary	REQUEST FOR COUNCIL A	CTION			
SUBJECT: Petition for the City's of			Category	Page	Agenda Item
land to Harris County Water Control Map No. 325-R)	and Improvement District No. 155	(Key	#	1 of <u>1</u>	#
Wap No. 323-N					.35
FROM (Department or other poir	nt of origin):	Origin	ation Date	Agenda	Date
	3,.	_	-27-07		
Department of Public Works and En	gineering			i	NOV 2 8 2007
DIRECTOR'S SIGNATURE		Counc	il District affe		
h //www.5/m/E.g.y./ Michael S. Marcotte, P.E., DEE	<i>y y</i>		"ET.	J''	
For additional information conta	ct:	Date a	nd identificati	on of prio	r authorizing
			il action:	on or pino	
Jun Chang, P.E. 40					
Senior Assistant Director Pho					
RECOMMENDATION: (Summary	')		,		
The petition for the addition of 1.822 approved.	acres of land to Harris County Wa	ter Cont	rol and Improve	ement Distr	ict No. 155 be
Amount of Funding:				F&AB	udaet:
	NE REQUIRED				aagu.
SOURCE OF FUNDING: []	General Fund [] Grant	Fund	[] Enter	prise Fund	
[] Other (Specify)					
SPECIFIC EXPLANATION:					
SI EGILIO EXI EARATION.					
	nd Improvement District No. 155 h I in the city's extraterritorial jurisdi			of Houston	for consent to
	mmittee has evaluated the applica ution, storm water conveyance, an				collection and
district desires to add 1.822 ad wastewater treatment plant that other districts served by the re- The nearest major drainage fac	cinity of US Highway 290, Bauer R cres, thus yielding a total of 2,426 It is owned and operated by Harris gional plant are Harris County Mun cility for Harris County Water Contr is Creek then into Spring Creek and	.093 acr s Count icipal U ol and l	res. The distric y Municipal Uti tility Districts N mprovement D	et is served lity District os. 322, 354 istrict No. 1	by a regional No. 358. The 4, 396 and 397.
Consent, the district has ack	Harris County Municipal Utility Dowledged that all plans for the ection systems within the district r	constru	ction of water	conveyand	e, wastewater
The Utility District Review Com	mittee recommends that the subjec	t petitio	n be approved.		
Attachments					
cc: Marty Stein Marlene Gafri Bill Zrioka Waynette Char	ick Jeff Taylor Dan Krueger Ja n Deborah McAbee Gary Norma		olosky		
	-				
10					
	REQUIRED AUTHORIZATI	QN	20JZC33	6	
F & A Director	Other Authorization:	/		r Authoriza	ation:
		and the same of th			
	XTCS	The state of the s			
	Andrew F. Icken				
	Deputy Director	٠ - ا - س م	n Div		
	Planning & Development S	ervice	S DIV.		





Department of Public Works and Engineering Water District Consent Application Form

08-27-07P02:14 RCVI Application Accepted as Complete (to be completed by PW&E) Application is hereby made for consent of the City of Houston to the __creation/ \overline{\infty} addition of 1.822 acres to Harris County WCID 155 under the provisions of Chap.,51 Texas Water Code. Attorney for the District Attorney: Fulbright & Jaworski, LLP Address: 1301 McKinney, Suite 5100 Zip: <u>77010</u> Houston, Texas Phone: <u>713-651-3612</u> Engineer: TCB, Inc. Address: 5757 Woodway Zip: 77057 Phone: 713-267-2754 Houston, Texas Owners: Exxon Land Development, Inc Address: 550 Greens Parkway, Suite 100 Zip: 77067 Houston, Texas Phone: <u>281-874-8465</u> (If more than one owner, attach additional page. List all owners of property within the District) LOCATION INSIDE CITY OUTSIDE CITY 🛛 NAME OF COUNTY (S) Harris Survey J. W. Baker Abstract 116 Geographic Location: List only major streets, bayous or creeks: North of: US 290 East of: Bauer Road South of: Schiel Road West of: Fairfield Place Drive WATER DISTRICT DATA Existing Plus Proposed Land 2426.093 Total Acreage of District: 2424.271 Development Breakdown (Percentage) for tract being considered for annexation: Single Family Residential 100% Multi-Family Residential Commercial ____ Industrial ____ Institutional ____ Sewage generated by the District will be served by a : District Plant Regional Plant X Sewage Treatment Plant Name: Harris County MUD 358 Wastewater Treatment Plant NPDES/TPDES Permit No: 13296-002 TCEQ Permit No:

Rev. 6/2006

1





Department of Public Works and Engineering Water District Consent Application Form

Existing Capacity (MGD): 1,000,000	Ultimate Capacity (MGD): 3,200,000	
Size of treatment plant site: 10.7 square feet/acres.		
If the treatment plant is to serve the District only, indicate	ate the permitted capacity of the plant: MGD.	
If the treatment plant is to serve other Districts or proper capacity of the plant. List all Districts served, or to be s	` • · · · •	
(If more than two Districts – attach additional page):		
Total permitted capacity: 1.0	MGD of (Regional Plant).	
Name of District: See attached	MGD Capacity Allocation	
or property owner(s)		
Name of District: See attached	MGD Capacity Allocation	
Water Treatment Plant Name: <u>HCMUD No. 358 Water</u>	Plant No. 1	
Water Treatment Plant Address: <u>21015 Maple Village I</u>	<u>Or.</u>	
Well Permit No: 124997, 124998, 124999, 125000		
Existing Capacity:		
	Well(s): <u>5,000</u> GI	PM
	Booster Pump(s): <u>14,000</u> GI	PM
	Tank(s): 3.06	ИG

Size of Treatment Plant Site: 2.19

square feet/acres.

GPM

GPM

MG

Comments or Additional Information: Water Plant No. 2, Phase 1 is under construction;

Phase 2 of the HCMUD 358 Wastewater Plant is also being constructed.

WWTP capacity will be increased to 2.0 MGD upon completion.

Ultimate Capacity:

Rev. 6/2006

2

Well(s): <u>8,700</u>

Tank(s): <u>5.26</u>

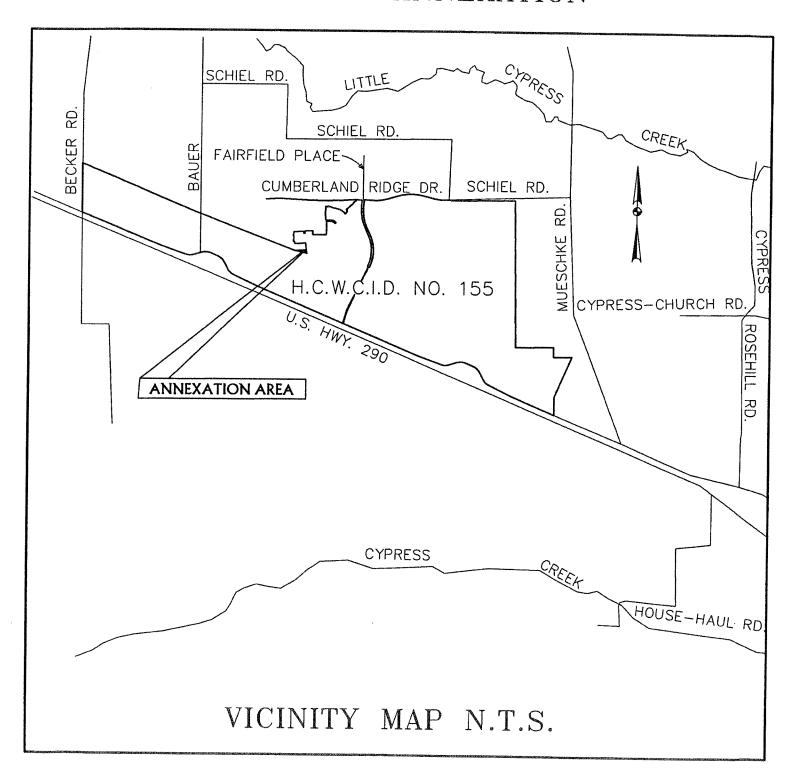
Booster Pump(s): 19,000

The current connection commitments of the regional wastewater treatment plant are as follows: (As of the end of April 2007)

	Currently	
	(Paid Conn. Charges)	Active
	ESFC	Sewer
<u>District</u>	<u>Committed</u>	ESFC
HCMUD No. 322	1,241	1,108
HCMUD No. 354	2,232	2,167
HCMUD No. 358	2	3
HCMUD No. 396	205	135
HCMUD No. 397	<u>429</u>	<u>450</u>
Total	4,199	3,863

WCID 155

PROPOSED ANNEXATION



3/1

TO: Mayor via City Secretary RE	EQUEST FOR COUNCIL ACTION				
SUBJECT: Ordinance designating	g the 600 block of Highland Street,	north	Category	Page	Agenda Item
and south sides, between Northwo	ood and Reagan Streets as a Special		#	1 of	_ # 1
Minimum Lot Size Area				-	36
FROM (Department or other po	oint of origin):	Origina	ation Date	Ag	enda Date
Marlene L. Gafrick, Director		11/02/2			
Planning and Development Depart	ment			NOV 2 8 2007	
DIDECTORIS CICNATURE.		~ .			
PIRECTOR'S SIGNATURE:			l District affo	ected:	
Mariene 1.2	Khlir es W	H			
For additional information conta		Date ar	nd identificat	tion of nri	or authorizing
			la raciion:N/A	Ton or bra	or aumorizing
		_			
DECOMMENDATION: (Summ	Annuaral of an andinance de		4- (00 1-1	- · · · · · · · · · · · · · · · · · · ·	***
north and south sides between N	ary) Approval of an ordinance de Northwood and Reagan Streets as	signaun	ig the 600 bid	ock of Hig	ghland Street,
Chapter 42 of the Code of Ordin	ance	a Specia	M MANIMINIAN	Lot Size A	Area, pursuant to
Chapter 42 or the Code of Grand	ances.				
Amount and			***************************************	F&AB	Pridanti
Source of Funding:			,	FOAD	ouaget:
SPECIFIC EXPLANATION: In	accordance with Section 42-194 of	the Cod	a of Ordinan	and the ne	
of Lot 6. Block 29, of the Woodlan	nd Heights Subdivision initiated an a	uie Cou applicati	on for the des	ces, the pre	operty owner of
minimum lot size area. The application	ation includes written evidence of si	ippneau.	rom the owne	ore of 84%	of the area
Notification was mailed to the 13 p	property owners indicating that the s	necial lo	of size area ar	nlication l	had heen made
The notification further stated that	written protest could be filed with the	he Plann	ing and Deve	elopment I	Department within
thirty days of mailing. Since no pro-	otests were filed, no action was requ	uired by	the Houston	Planning (Commission.
It is recommended that the City Co	uncil adopt an ordinance establishin	ig a Spec	cial Minimun	n Lot Size	of 5,000 sf.
MLG:jh					
WIEC.Jii					
Attachments: Planning Director's	s Approval, Special Minimum Lot S	Size App	lication, Evid	tence of su	upport. Map of the
area	The state of the s		** · · · · · · · · · · · · · · · · · ·		apport, map or mil
xc: Marty Stein, Agenda Director					
Anna Russell, City Secretary		ě			
Arturo G. Michel, City Attorn Deborah McAbee, Land Use					
Devotati Wichoce, Land Osc	Division, Legal Department				
			Says of		
	•			*,	
		•			
	DECLIDED AUTHODIZA	TION			
E P A Dimentant	REQUIRED AUTHORIZA				
F & A Director:	Other Authorization:		Other Author	orization:	

F&A 011.A REV. 3/94 7530-0100403-00

0

Special Minimum Lot Size Area No. 268 Planning Director's Approval

Planning Director Evaluation:

Satisfies	Does Not Satisfy	Criteria
Х		SMLSA includes all property within at least one block face and no more than two opposing block faces;
		The application is for the 600 block of Highland Street, north and south sides.
Х		At least 60% of the proposed SMLSA is developed with or is restricted to not more than two single-family residential (SFR) units per lot;
		100% of the proposed application area is developed with not more than two SF residential units per property.
x		Demonstrated sufficient evidence of support;
		Petition signed by owners of 84% of the SMLSA.
x		Establishment of the SMLSA will further the goal of preserving the lot size character of the area; and,
The state of the s		A minimum lot size of 5,000 sf exists on thirteen (13) lots in the blockface.
X		The proposed SMLSA has a lot size character that can be preserved by the establishment of a special minimum lot size, taking into account the age of the neighborhood, the age of structures in the neighborhood, existing evidence of a common plan and scheme of development, and such other factors that the director, commission or city council, respectively as appropriate, may determine relevant to the area.
		The subdivision was platted in 1907. The houses originate from the 1920's. The establishment of a 5,000 sf minimum lot size will preserve the lot size character of the area.

The minimum lot size for this application was determined by finding the current lot size that represents a minimum standard for at least 70% of the application area.

Thirteen (13) out of thirteen (13) lots (representing 100% of the application area) are at least 5, 000 square feet in size.

The Special Minimum Lot Size Area meets the criteria.

Marlene L. Gafrick, Director

PLANNING & DEVELOPMENT DEPARTMENT

Effective 3-27-07

COMBINED SPECIAL MINIMUM LOT SIZE & SPECIAL MINIMUM BUILDING LINE **APPLICATION**

To expedite this application, please complete entire application form.

NW	LOCATION N	NE	NW	LOCATION EXAMPLE N	NE
w	Block 30 2 Residence of Highland of Block 29	Woodland Ideights ESubdivin	_	Canine Subdivision, Block 6 Block face applying Golden Retriever Block	E
sw	S	SE	SW	S	SE
1. BOUND	_			DARY EXAMPLE:	
Block #	સ્ <u>વ</u>	<u>30</u>	Block 6		
Lot #'s		9-16	Lots 1-5		
Subdivision N	<u> </u>	1 this	Canine S	Subdivision	
Street Name (s) Lot (s) Addres Odd/Even Add	North + 8004 Highland 600 Blod	e of Highland		de of Golden Retriever Ln k Golden Retriever Ln.	
Odd/Even Adi	ulesses ONA + 6	Ven	Odd Add	1100000	
Address 4	CTS: Emily Guyre 1018 Highland	E-m Sta		Phone # 7/3 86 59 24 Fax # Zip 77009	
\ <u>\</u>	Shown Greiff 26 WOODLAND ST		ail Caract	Phone # 713 -86818	`
City	HOUSTON	Sta	are $T\kappa$	Zip 7700	<u> </u>
3. PROJEC	TINFORMATION (S File # MLS 268			•	
	Lambert # 53_5	8	•	sus Tract5_70_	
	Key Map #	3 B	City Coun	cil District	
Super Ne	ighborhood/	5			
	TIRZ				
2				Effective 3	3-27-07

Petition for Special Minimum Lot Size and Building Line 600 Block of Highland

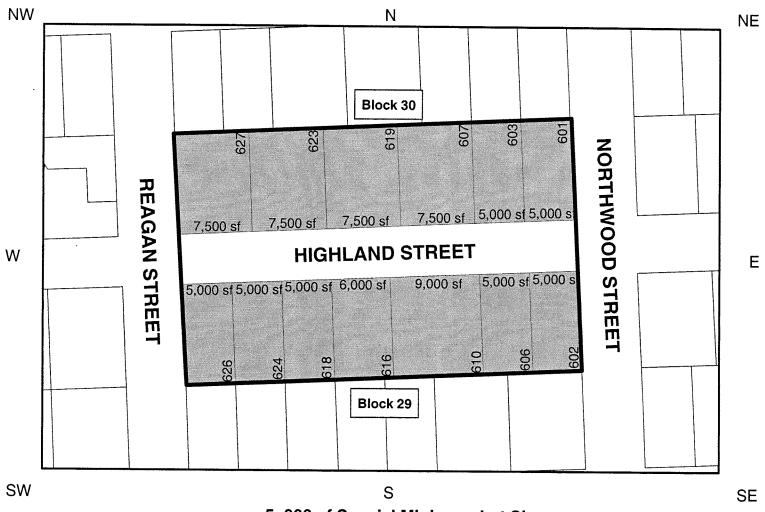
July	12,	2007	
Date	!		

I, <u>Emily Guyre</u> owner of property within the proposed boundaries of the Special Minimum Lot Size and Special Minimum Building Line Requirement Area, specifically, 29 Lot 6 Woodland Heights Subdivision, do hereby submit this petition as prescribed by the Code of Ordinances, City of Houston, Sections 42-163 and 42-194. With this petition and other required information, I request to preserve the character of the existing lot sizes and building lines for Block 29 Lots 1-8 and Block 30 Lots 9-16 Woodland Heights Subdivision_through the application of and creation of a Special Minimum Lot Size and Special Minimum Building Line Requirement Area.

Petitioner

Printed Name of Petitioner

WOODLAND HEIGHTS



5, 000 sf Special Minimum Lot Size MAP/SKETCH

SMLSA No. 268

Properties that meet the 5, 000 sf Special Minimum Lot Size
Properties less than the 5, 000 sf Special Minimum Lot Size

MF Multi Family

COM Commercial

VAC Vacant EXC Excluded

arra goddir graco, betyreen fyfaildell	g the 1600 block of Kipling Street, north and Dunlavy Streets as a Special	Category #	Page 1 of	Agenda Iten	
Minimum Lot Size Area	and Dumavy Streets as a Special	π	101	T 37	
FROM (Department or other po Marlene L. Gafrick, Director Planning and Development Depart	Sept	ination Date ember 28, 2007		da Date NOV 2 8 2007	
DIRECTOR'S SIGNATURE:	_	ncil District aff	ected:		
For additional information contained Pho	act: Kevin Calfee Date one:713.837.7768 Cou	Date and identification of prior authorizing Council action:N/A			
north and south sides, between M Chapter 42 of the Code of Ordin	nary) Approval of an ordinance designa Mandell and Dunlavy Streets as a Speci nances.		ot Size Area	, pursuant to	
Amount and Source of Funding:			F & A Buc	lget:	
area. The application includes wrimailed to the thirty (30) property of The notification further stated that thirty days of mailing. Three writt July 5, 2007 and voted to recommo	ndell Place Subdivision initiated an application evidence of support from the owners owners indicating that the special minimular written protest could be filed with the Platen protests were filed. The Houston Platend that the City Council establish the Spouncil adopt an ordinance establishing a Spouncil establishing a	of 52% of the a m lot size area a anning and Deve uning Commissi ecial Minimum	area. Notifica application ha elopment De on considered Lot Size Req	ation was ad been made. partment within d the protest or quirement Area	
MLG:jh	ounch adopt an ordinance establishing a c	peciai iviiiiiiiai	ii Lot Size oi	5 6 250 ct	
MILO.III				t 6,250 st.	
	sion's Approval, Special Minimum Lot S	ize Application,	Evidence of		
Attachments: Planning Commis of the area, Protest Letters xc: Marty Stein, Agenda Directo Anna Russell, City Secretary Arturo G. Michel, City Atto	or y	ize Application,	Evidence of		
Attachments: Planning Commis of the area, Protest Letters xc: Marty Stein, Agenda Directo Anna Russell, City Secretary Arturo G. Michel, City Atto	or y rney	ize Application,	Evidence of		
Attachments: Planning Commis of the area, Protest Letters xc: Marty Stein, Agenda Directo Anna Russell, City Secretary Arturo G. Michel, City Atto	or y rney	ize Application,	Evidence of		
Attachments: Planning Commis of the area, Protest Letters xc: Marty Stein, Agenda Directo Anna Russell, City Secretary Arturo G. Michel, City Atto	or y rney	ize Application,	Evidence of		
Attachments: Planning Commis of the area, Protest Letters xc: Marty Stein, Agenda Directo Anna Russell, City Secretary Arturo G. Michel, City Atto	or y rney				

X

F&A 011.A REV. 3/94 7530-0100403-00

Special Minimum Lot Size Area No. 245 Planning Commission Approval

Planning Commission Evaluation:

Satisfies	Does Not Satisfy	Criteria
Х		SMLSA includes all property within at least one block face and no more than two opposing block faces;
		The application is for the 1600 block of Kipling Street, north and sides.
Х		At least 60% of the proposed SMLSA is developed with or is restricted to not more than two single-family residential (SFR) units per lot;
		70% of the proposed application area is developed with not more than two SF residential units per property.
X		Demonstrated sufficient evidence of support;
		Petition signed by owners of 52% of the SMLSA.
X		Establishment of the SMLSA will further the goal of preserving the lot size character of the area; and,
		A minimum lot size of 6,250 sq ft exists on thirty (30) lots in the blockface.
X		The proposed SMLSA has a lot size character that can be preserved by the establishment of a special minimum lot size, taking into account the age of the neighborhood, the age and architectural features of structures in the neighborhood, existing evidence of a common plan or scheme of development, and such other factors that the director, commission or city council, respectively as appropriate, may determine relevant to the area.
The minimum		The subdivisions were platted in 1922 &1923. The houses originate from the 1920's. The establishment of a 6,250 sq ft minimum lot size will preserve the lot size character of the area.

The minimum lot size for this application was determined by finding the current lot size that represents a minimum standard for at least 70% of the application area.

Thirty (30) out of thirty (30) lots (representing 100% of the application area) are at least 6,250 square feet in size.

The Special Minimum Lot S	ize Area meets the criteria.
Garolald Lewis	1/05/07
Carol Lewis, Chair	Date
or	
Mark A. Kilkenny,	Date
Vice-Chair	

PLANNING & DEVELOPMENT DEPARTMENT

SPECIAL MINIMUM LOT SIZE **APPLICATION**

To expedite this application, please complete entire application form.

NW	L	OCATION N	NE			OMP	LETTED
W	Blk 5: Place, Place And Mande Block	ell Place Subd., West Mandell Blk 5,6; Saras Blk 1 Kinling St Well Place Subd., 3; West Mandell Blk 7,8	E		5/	/2/	07
SW		S	SE				
1. BOUND	ARY:						
Block #s					e 5,6,7,8; Saras Pla		
Lot #'s		Lts 1-7,9,10 & of Blk 6; Lts 5-8	Tr 8,8A of Blk: 8 of Blk 7: I ts:	3; Lts 1/1∹2 1	20 of Blk 5; Lts 1,4 8		1k 5; Lts 2,3
Subdivision Na	ame -	Mandell Place					Lace 17H Condo
Street Name 8	ß Side					/	
(s)		South and Nor	th sides of Kip	ling St			
Lot (s) Addres	_	1600 Block Kip	oling St				
Odd/Even Add	dresses	Odd & Even A	ddresses				
	-					***************************************	
· · · · · · · · · · · · · · · · · · ·	TS: legan Bal				Phone #	713.53	9.3854
Applicant M Address 10	legan Bat 644 Kiplir	tson		E-mail	Phone #	713.53 Fax #	9.3854
Applicant M Address 10	legan Bat	tson		E-mail State		-	9.3854 77006-4114
Applicant M Address 10 City F Other	legan Bat 644 Kiplir	tson			mfhouston@aol.com	Fax #	
Applicant M Address 10 City F Other Address	legan Bat 644 Kiplir	tson		State E-mail	mfhouston@aol.com TX	Fax #	
Applicant M Address 10 City F Other	legan Bat 644 Kiplir	tson		State	mfhouston@aol.com TX	Fax # Zip	
Applicant M Address 10 City F Other Address City City	legan Bat 644 Kiplir Houston	tson ng RMATION (State E-mail State	mfhouston@aol.com TX Phone #	Fax # Zip Fax # Zip	77006-4114
Applicant M Address 10 City F Other Address City City	legan Bat 644 Kiplir Houston	ison		State E-mail State	mfhouston@aol.com TX	Fax # Zip Fax # Zip	77006-4114
Applicant M Address 10 City F Other Address City City City City City City City City	legan Bat 644 Kiplir Houston	tson ng RMATION (STAFF US	State E-mail State	mfhouston@aol.com TX Phone #	Fax # Zip Fax # Zip	77006-4114
Applicant M Address 10 City F Other Address City S Other Address City S Other	legan Bat 644 Kiplir Houston T INFOI File	tson ng RMATION ((STAFF US	E-mail State SE ONI	mfhouston@aol.com TX Phone # Y-DO NOT F	Fax # Zip Fax # Zip	77006-4114
Applicant M Address 10 City F Other Address City S Address City S Address	legan Bat 644 Kiplir Houston T INFOI File Lambert Key Map	RMATION (#	STAFF US	E-mail State SE ONI	mfhouston@aol.com TX Phone # Y-DO NOT F Census Trace	Fax # Zip Fax # Zip	77006-4114

PLANNING & DEVELOPMENT DEPARTMENT

PETITION

April 11, 2007

I, Megan Batson, owner of property within the proposed boundaries of the Special Minimum Lot Size Requirement Area, specifically, Block 6, Lot 2 of West Mandell Place, do hereby submit this petition as prescribed by the Code of Ordinances, City of Houston, Sections 42-194. With this petition and other required information, I request to preserve the character of the existing lot sizes for Block 3, Lots 1-7,9,10 & Tracts 8,8A and Block 5, Lots 11-20 of Mandell Place; Block 5, Lots 1,4 & Tract 3 and Block 6, Lots 2,3 and Block 7, Lots 5-8 and Block 8, Lots 1,4 of West Mandell Place; Block 1, Res A of Saras Place through the application of and creation of a Special Minimum Lot Size Requirement Area.

Megan Batson

Petitioner

June 3, 2007

Marlene L Gafrick Director P.O. Box 1562 Housotn, TX. 77251-1562

RE: Special Minimum Lot Size Area Application 1600 Block of Kipling St., North and south side, between Dunlavy St. and Mandell St.

Ms. Marlene Gafrick:

In response to the letter dated May 9, 2007, in reference to the application for the creation of a Special Minimum Lot Size Area for the 1600 block of Kipling St., I would like to formally protest this request for a change in the Code of Ordinances Section 42-194. As the property owner of 1648 Kipling, I do not support this request for change and respectfully would ask the City to notify me of the scheduled hearing date. Thank you and please feel free to contact me at 713-703-3314.

Rich Pancioli & Stephanie Pancioli 14803 Kimberley Ln Houston, TX. 77079

JUN 2007
RECEIVED
PLANHING & DEVELOPMENT
DIRECTOR'S OFFICE

Wilson, Keith - PD

From: WESTSANS CONTRACTOR

Sent: Thursday, June 07, 2007 1:07 PM

To: keith.wilson@cityofhouston.net

Subject: Protest-Minimum Lot Size Area Application

Mr. Keith Wilson,

This constitutes my formal request to file a protest with respect to the Special Minimum Lot Size Application 1600 block of Kipling Street, north and south side, between Dunlavy and Mandell Street.

Thank you for your assistance.

Gerald H. Dubin, Owner 1661 Kipling Street

AOL now offers free email to everyone. Find out more about what's free from AOL at AOL.com.

Wilson, Keith - PD

From: Alan Mundy []

Sent: Thursday, June 07, 2007 2:24 PM

To: keith.wilson@cityofhouston.net

Cc:

Subject: Protest-Minimum Lot Size Area Application

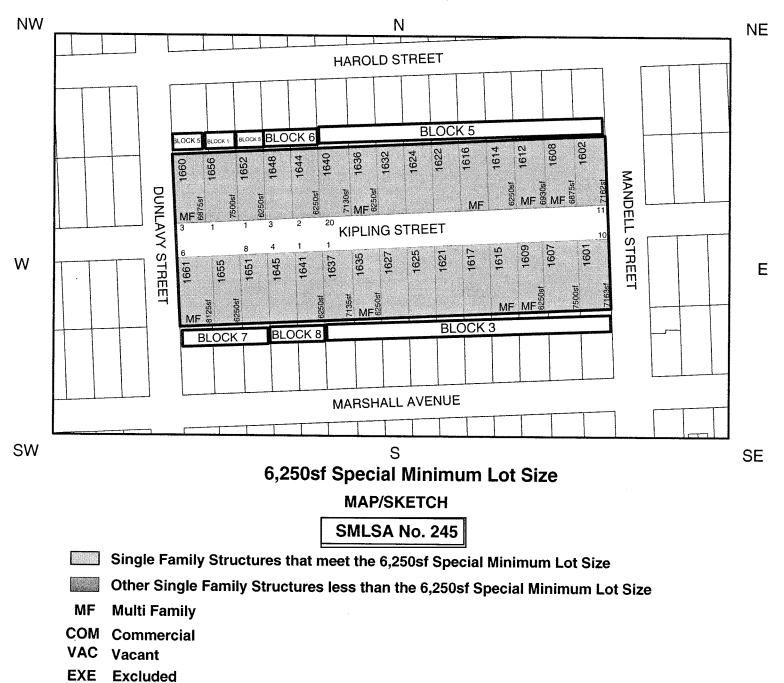
Mr. Keith Wilson,

This constitutes my formal request to file a protest with respect to the Special Minimum Lot Size Application 1600 block of Kipling Street, north and south side, between Dunlavy and Mandell Street. I am the owner of 1660 Kipling.

Thank you for your assistance.

Alan W. Mundy Office # 713-522-8355

Mandell Place/West Mandell Place Sara's Place



TO: Mayor via City Secretar SUBJECT: Ordinance des	ignating the 2300 block of McC		Category	Page	Agenda
	ngside and Greenbriar Drives as		#	1 of	_ # Î
FROM (Department or of Marlene L. Gafrick, Direct	or	Origin 11/02/	nation Date 2007	Agei	nda Date
Planning and Development	Department			N	OV 2 8 20
DIRECTOR'S SIGNATUMENT OF		Counc C	cil District aff	ected:	
For additional informatio	n contact: Keith Wilson Phone:713.837.7949		and identificated action: N/A		r authorizi
	(Summary) Approval of an ord ingside and Greenbriar Drives of Ordinances.				
Amount and Source of Funding:				F & A Bu	idget:
of Tracts 17B & 18B, Block lot size area. The application was mailed to the 13 proper notification further stated the thirty days of mailing. One September 27, 2007 and vo	ON: In accordance with Section k 2 of the Windermere Subdivision includes written evidence of setty owners indicating that the spental written protest could be filed to (1) written protest was filed. The ted to recommend that the City (1)	on initiated an ap support from the of ecial minimum low with the Planning the Houston Plann	plication for the owners of 64% t size area app g and Develop- ing Commissi	he designation of the area. Ilication had ment Departon consider	on of a spec Notification been made. The ment withing and the prote
of Tracts 17B & 18B, Block lot size area. The application was mailed to the 13 proper notification further stated the thirty days of mailing. One September 27, 2007 and vor Requirement Area.	k 2 of the Windermere Subdivision includes written evidence of serty owners indicating that the special written protest could be filed to (1) written protest was filed. The could be set (1) written protest was filed.	on initiated an apsupport from the occial minimum lower with the Planning the Houston Plann Council establish	plication for the powners of 64% as size area apply and Developing Commission the Special M	he designation of the areast lication had ment Depart on consider inimum Lot	on of a spec Notification been made. The ment withing and the prote Size
of Tracts 17B & 18B, Block lot size area. The application was mailed to the 13 proper notification further stated the thirty days of mailing. One September 27, 2007 and vor Requirement Area.	k 2 of the Windermere Subdivision includes written evidence of sety owners indicating that the spentat written protest could be filed to (1) written protest was filed. The ted to recommend that the City (1)	on initiated an apsupport from the occial minimum lower with the Planning the Houston Plann Council establish	plication for the powners of 64% as size area apply and Developing Commission the Special M	he designation of the areast lication had ment Depart on consider inimum Lot	on of a spec Notification been made. The ment withing and the prote Size
of Tracts 17B & 18B, Block lot size area. The application was mailed to the 13 proper notification further stated the thirty days of mailing. One September 27, 2007 and von Requirement Area. It is recommended that the MLG:jh	k 2 of the Windermere Subdivision includes written evidence of sety owners indicating that the spentat written protest could be filed to (1) written protest was filed. The ted to recommend that the City (1)	on initiated an apsupport from the occial minimum lower with the Planning the Houston Plann Council establish establishing a Sp	plication for the powners of 64% as size area apply and Developing Commissing Commissing Mecial Minimum pecial	he designation of the areasolication had ment Departion consider inimum Lot	on of a spec Notification been made. The ment withing ed the prote Size
of Tracts 17B & 18B, Block lot size area. The application was mailed to the 13 proper notification further stated the thirty days of mailing. One September 27, 2007 and volume Requirement Area. It is recommended that the MLG:jh Attachments: Planning Coof the area, Protest Letters xc: Marty Stein, Agenda Anna Russell, City Schritter G. Michel, City Schritter area, Protest Letters	k 2 of the Windermere Subdivision includes written evidence of sorty owners indicating that the special written protest could be filed to (1) written protest was filed. To ted to recommend that the City (1) City Council adopt an ordinance commission's Approval, Special 1) Director eccretary	on initiated an appropriate of the control of the control of the Planning the Houston Plann Council establish establishing a Sp. Minimum Lot Siz	plication for the powners of 64% as size area apply and Developing Commissing Commissing Mecial Minimum pecial	he designation of the areason the designation had ment Departion consider inimum Lot	on of a spec Notification been made. The ment withing ed the prote Size
of Tracts 17B & 18B, Block lot size area. The application was mailed to the 13 proper notification further stated the thirty days of mailing. One September 27, 2007 and volume Requirement Area. It is recommended that the MLG:jh Attachments: Planning Coof the area, Protest Letters xc: Marty Stein, Agenda Anna Russell, City Schritter G. Michel, City Schritter area, Protest Letters	k 2 of the Windermere Subdivision includes written evidence of stry owners indicating that the spenat written protest could be filed to (1) written protest was filed. To ted to recommend that the City (1) City Council adopt an ordinance commission's Approval, Special 1) Director eccretary ty Attorney	on initiated an appropriate of the control of the control of the Planning the Houston Plann Council establish establishing a Sp. Minimum Lot Siz	plication for the powners of 64% as size area apply and Developing Commissing Commissing Mecial Minimum pecial	he designation of the areason the designation had ment Departion consider inimum Lot	Notification been made, ament within the protes Size
of Tracts 17B & 18B, Block lot size area. The application was mailed to the 13 proper notification further stated the thirty days of mailing. One September 27, 2007 and volume Requirement Area. It is recommended that the MLG:jh Attachments: Planning Coof the area, Protest Letters xc: Marty Stein, Agenda Anna Russell, City Schritter G. Michel, City Schritter area, Protest Letters	k 2 of the Windermere Subdivision includes written evidence of stry owners indicating that the spenat written protest could be filed at (1) written protest was filed. To ted to recommend that the City (1) City Council adopt an ordinance commission's Approval, Special 1) Director ecretary ty Attorney and Use Division, Legal Department of the council	on initiated an appropriate the content of the cont	plication for the powners of 64% to size area apply and Developing Commission the Special Minimum e Application.	he designation of the areason the designation had ment Departion consider inimum Lot	Notification been made the protestive Size
of Tracts 17B & 18B, Block lot size area. The application was mailed to the 13 proper notification further stated the thirty days of mailing. One September 27, 2007 and volume Requirement Area. It is recommended that the MLG:jh Attachments: Planning Coof the area, Protest Letters xc: Marty Stein, Agenda Anna Russell, City Schritter G. Michel, City Schritter area, Protest Letters	k 2 of the Windermere Subdivision includes written evidence of stry owners indicating that the spenat written protest could be filed to (1) written protest was filed. To ted to recommend that the City (1) City Council adopt an ordinance commission's Approval, Special 1) Director eccretary ty Attorney	on initiated an appropriate the content of the cont	plication for the powners of 64% to size area apply and Developing Commission the Special Minimum e Application.	he designation of the area dication had ment Departon consider inimum Lot man Lot Size of the Evidence of the	on of a spe Notificat been made ment with ed the prot Size

Special Minimum Lot Size Requirement Area No. 263 Planning Commission Approval

Planning Commission Evaluation:

Satisfies	Does Not Satisfy	Criteria
X		MLS area includes all property within at least one block face and no more than two opposing block faces;
		The application is for the 2300 block of McClendon Street, south side.
х		At least 60% of the proposed SMLSA is developed with or is restricted to not more than two single-family residential (SFR) units per lot;
		100% of the proposed application area is developed with not more than two SF residential units per property.
Х		Demonstrated sufficient evidence of support;
		Petition signed by owners of 64% of the SMLSA.
Х		Establishment of the SMLSA will further the goal of preserving the lot size character of the area; and,
		A minimum lot size of 4,538 sq ft exists on nine (9) lots in the blockface.
x		The proposed SMLSA has a lot size character that can be preserved by the establishment of a special minimum lot size, taking into account the age of the neighborhood, the age of structures in the neighborhood, existing evidence of a common plan or scheme of development, and such other factors that the director, commission or city council, respectively as appropriate, may determine relevant to the area.
The		The subdivision was platted in 1926. The Windermere Subdivision has established either a prevailing or minimum lot size on 18 of its 22 blockfaces between Holcombe and University Blvd. The establishment of a 4,538 sf minimum lot size will preserve the lot size character of the area.

The minimum lot size for this application was determined by finding the current lot size that represents a minimum standard for at least 70% of the application area.

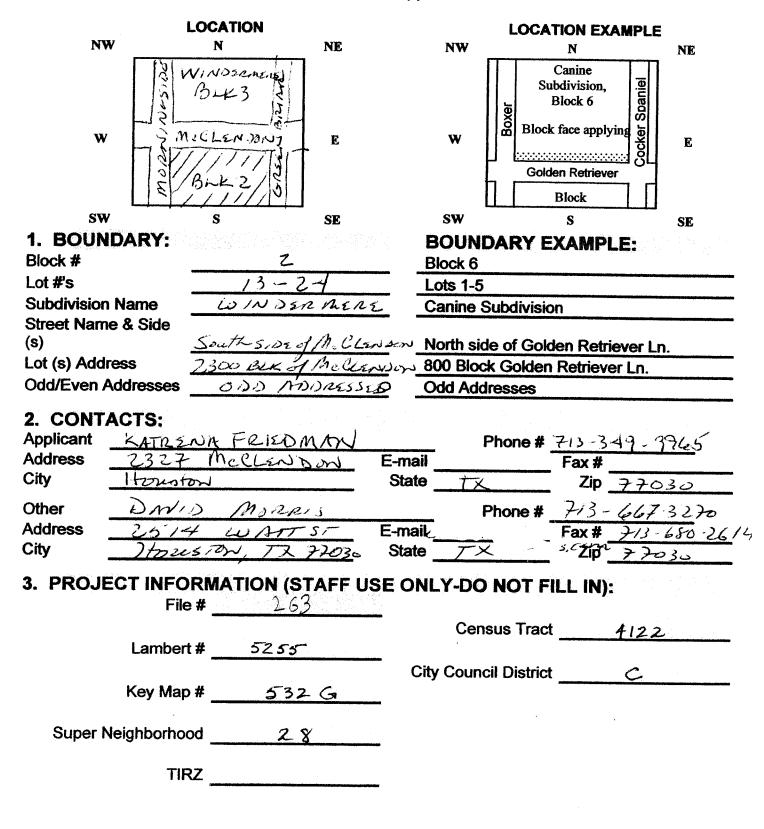
Nine (9) out of thirteen (13) lots (representing 76% of the application area) are at least 4,538 square feet in size.

The Special Minimum Lot Size Requirement Area meets the criteria.

Carol Lewis, Chair	,	Date		
or /			1	1
Mmu ah	Muna	09	127/	0
Mark A. Kilkenny	,	Date '		
Vice-Chair				

SPECIAL MINIMUM LOT SIZE APPLICATION

To expedite this application, please complete entire application form.



PETITION

(Date) June 30, 2007
I, KAT RENA FRIEDMAN, owner of property within the proposed boundaries of the special minimum lot size requirement area, specifically, Block (
Latrena Friedman
(Signature of petitioner)
(Printed name of petitioner)
(Address)
Houston, Tx 77030

ikpo, Stanley - PD

From: Dorsey Parker [dorseyparker@sbcglobal.net]

Sent: Friday, August 10, 2007 12:00 PM

To: stanley.ikpo@cityofhouston.net **Subject:** 2300 BLK McClendon south side

Stanley , I am the property owner of 2315 McClendon and I oppose the lot size regulation and wish to protest against the regulation..

regards, Kenneth Dorsey Parker Jr.

Best Regards,

Dorsey Parker

713.705.3450

WINDERMERE SUBDIVISION AND MCCLENDON/PINNACLE ADDITION NW NE GREENBRIAR DRIVE MORNINGSIDE MC CLENDON STREET Block 2 Block 1 Block 2 Block 2 W E 2305 2309 DRIVE 2327 2323 2347 **SHERIDAN ROAD** SW SE

4,538 sf Special Minimum Lot Size MAP/SKETCH

S

SMLSA No. 263

- Properties that meet the 4,538sf Special Minimum Lot Size
- Properties less than the 4,538sf Special Minimum Lot Size
- MF Multi Family
- **COM Commercial**
- **VAC** Vacant
- **EXC** Excluded

TO: Mayor via City Secretary REQUEST FOR COUNCIL ACTION

SUBJECT: Precincts and Polling Election – December 8, 2007	-Off	Category #	Page 1 of 1	Agenda Item #		
FROM (Department or other point of	origin):		Origin	ation Date	Agenda	Date
Legal Depa	ırtment		11.21.0	07	NOV 2	8 2007
DIRECTOR'S SIGNATURE:			Counc	il District af	fected:	
Arturo G. Michel, City Attorney					All	
For additional information contact: You Phone: 713	uShan Chang 3.247.1460			and identifica	ition of pr	ior authorizing
RECOMMENDATION: (Summary) Adopt ordinance establishing precin be held on December 8, 2007.	cts and designating	polling place	es for (City of Hous	ton Run-C	Off Election to
Amount of Funding: N/A		F & A Budget	t:			
SOURCE OF FUNDING: [] Ger	neral Fund []	Grant Fund] Enterprise	Fund	
[] Other (Specify)						
SPECIFIC EXPLANATION:						
The Texas Election Code re for the City of Houston Run-Off Elec				incts and de	esignate _l	polling places
N.						
	REQUIRED AUT	HORIZATION			· · · · · · · · · · · · · · · · · · ·	
F&A Director:	Other Authorization			Other Author	ization:	

City of Houston Ordinance No. 2007-____

AN ORDINANCE ESTABLISHING CITY OF HOUSTON ELECTION PRECINCTS AND DESIGNATING POLLING PLACES FOR THE CITY OF HOUSTON RUN-OFF ELECTION TO BE HELD ON DECEMBER 8, 2007; CONTAINING FINDINGS AND OTHER PROVISIONS RELATED TO THE SUBJECT; PROVIDING FOR SEVERABILITY, AND DECLARING AN EMERGENCY.

* * * *

WHEREAS, by orders entered on their respective minutes, the Commissioners' Courts of Harris, Fort Bend and Montgomery Counties (hereinafter referred to as "Commissioners' Courts") have provided for the division of those counties into convenient election precincts, each of which is differently numbered and described by natural or artificial boundaries or survey lines; and

WHEREAS, the City of Houston anticipates entering into election agreements with Harris, Fort Bend, and Montgomery Counties for election services for the use of those counties' voting equipment and voting locations for the City's Run-Off Election ("Election") to be held on December 8, 2007; and

WHEREAS, the City pursuant to chapter 43 of the Texas Election Code desires to designate a polling place for each of its established precincts for the Run-Off Election to be held December 8, 2007; NOW, THEREFORE,

BE IT ORDAINED BY THE CITY COUNCIL OF THE CITY OF HOUSTON, TEXAS:

Section 1. The City Council does hereby establish as City of Houston election precincts for the Election as follows:

(a) Each Harris, Fort Bend or Montgomery County Election precinct that lies wholly within the corporate limits of the City of Houston shall be a City of Houston Election Precinct with the same number and identical boundaries

- as established by the appropriate order of a Commissioners' Court. To all of such orders, reference is hereby made for all purposes.
- (b) That portion of each Harris, Fort Bend or Montgomery County election precinct that lies partly within and partly without the corporate limits of the City of Houston shall constitute a City of Houston Election Precinct with the same number and the identical boundaries (excluding that portion not within the corporate limits of the City of Houston) as established by the appropriate order of a Commissioners' Court. To all of such orders reference is hereby made for all purposes.

Section 2. The City Council does hereby establish the combinations of Harris County Election voting precincts reflected in the attached Exhibit A for City of Houston voters in Harris County for the Election to bear the City of Houston Election Precinct number so indicated and identical to the Harris County Election Precinct number, and, as so combined, with the identical boundaries (excluding that portion not within the corporate limits of the City of Houston) as established by the appropriate order of the Harris County Commissioners' Court.

The City Council also adopts the consolidation of Fort Bend County precincts reflected in the attached Exhibit A for City of Houston voters in Fort Bend County for the Election to be held December 8, 2007, to bear the City of Houston Election Precinct number so indicated and identical to the Fort Bend County Election Precinct number and, as so consolidated, with the identical boundaries (excluding that portion not within

the corporate limits of the City of Houston) as established by appropriate order of the Fort Bend County Commissioners' Court.

The City Council further adopts the consolidation of Montgomery County precincts established by order of the Montgomery County Commissioners' Court and also listed in the attached Exhibit A to bear the City of Houston Election Precinct number so indicated (excluding that portion not within the corporate limits of the City of Houston). Reference to all of such orders is hereby made for all purposes.

Section 3. The polling places for each City of Houston Election Precinct, as established by this Ordinance, are those designated on the attached Exhibit A.

Section 4. In the case of one or more of the precincts established in the attached Exhibit A for which the polling place is shown as "To be designated," the Mayor shall be authorized from time to time, to designate a polling place or places, giving such notice as he deems sufficient. In the event the Mayor shall, from time to time, find that one or more of the polling places designated by this Ordinance have become unavailable or unsuitable for use at the Election, he is hereby authorized to designate, in writing, substitute polling places, giving such notice as he deems sufficient. In the further event that one or more precincts including territory of the City of Houston are not included in the list set out in Exhibit A attached, the Mayor is authorized to designate, in writing, a polling place location for that precinct, the final decision of which shall be the Mayor's, as if the precincts were set out in Exhibit A.

Section 5. For purposes of the Election, the City Secretary is directed, in accordance with Sec. 4.003, Texas Election Code, to publish this Ordinance or other

acceptable notice and any additional or substitute designations of polling places or changes in precinct combinations one time in a newspaper of general circulation published in the City of Houston, not earlier than the 30th day or later than the 10th day before the date of the Election. Also, for purposes of the Election, a copy hereof shall be officially filed in the office of the City Secretary and an additional copy of this Ordinance and additional designations shall be posted by the City Secretary in accordance with Sec. 4.003(b), Texas Election Code, on the bulletin board used for posting notices of the meetings of the City Council. After publication, a copy of these notices, as published, shall be filed in the office of the City Secretary together with the name of the newspaper in which they were published and a statement of the dates of publication. All publications shall be published in English, Spanish, and Vietnamese, in accordance with applicable federal or state law.

Section 6. All ordinances or parts of ordinances in conflict herewith are hereby repealed to the extent of such conflict only.

Section 7. If any provision, section, subsection, sentence, clause, or phrase of this Ordinance, or the application of same to any person or set of circumstances is for any reason held to be unconstitutional, void or invalid, the validity of the remaining portions of this Ordinance or their application to other persons or sets of circumstances shall not be affected thereby, it being the intent of the City Council in adopting this Ordinance that no portion hereof or provision or regulation contained herein shall become inoperative or fail by reason of any unconstitutionality, voidness or invalidity of

any other portion hereof, and all provisions of this Ordinance are declared to be severable for that purpose.

Section 8. The City Council officially finds, determines, recites and declares that a sufficient written notice of the date, hour, place and subject of this meeting of the City Council was posted at a place convenient to the public at the City Hall of the City for the time required by law preceding this meeting, as required by the Open Meetings Act, Chapter 551, Texas Government Code; and that this meeting has been open to the public as required by law at all times during which this Ordinance and the subject matter thereof has been discussed, considered and formally acted upon. The City Council further ratifies, approves and confirms such written notice and the contents and posting thereof.

Section 9. There exists a public emergency requiring that this Ordinance be passed finally on the date of its introduction as requested in writing by the Mayor; therefore, this Ordinance shall be passed finally on such date and shall take effect immediately upon its passage and approval by the Mayor; however, in the event that the Mayor fails to sign this ordinance within five days after its passage and adoption, it shall take effect in accordance with Article VI, Section 6, Houston City Charter.

		•		
APPROVED this _	day of _		, 2007.	
	May	or c	of the City of Houston	

dav of

. 2007.

PASSED AND ADOPTED this

Pursuant to Article VI, Section 6, Houston City Charter, the effective date of the foregoing Ordinance is
City Secretary
Prepared by Legal Dept. YC 11/19/2007 Assistant City Attorney Requested by Anna Russell, City Secretary LD No.

EXHIBIT A

Fort Bend County - City of Houston Polling Places

Precinct	Polling Place	Address	City
2017 – 2051	Briargate Elementary School	15817 Blue Ridge Rd	Missouri City
2023	Ridgemont Elementary School	4910 Raven Ridge Rd	Houston
2031	Ridgegate Elementary School	6015 W. Ridge Creek	Houston
2052	Briarchase Missionary Baptist Church	16000 Blue Ridge Rd	Missouri City
2055	Willowridge High School	16301 Chimney Rock Rd	Houston
2056	Mayfair Park Civic Center	6006 Arthington Ave	Houston
2116/2036	Missouri City Baptist Church	16816 Quail Park Dr	Missouri City
2123	Real Faith Christian Church	7445 McHard Rd	Houston
3043	Southwest Calvary Baptist Church	12910 W. Bellfort Dr.	Houston
3004	Combined with 3043		
3032/3098	Combined with 3043		
3038	Combined with 3043		
3082	Combined with 3043		
3086	Combined with 3043		
3099	Combined with 3043		
3101	Combined with 3043		
3130	Combined with 3043		
3132	Combined with 3043		
3133	Combined with 3043		
4126	Combined with 3043		

EXHIBIT A

Montgomery County - City of Houston Polling Places

Precinct	Polling Place	Address	City
340	Good Shepherd Episcopal Church	2929 Woodland Hills Dr.	Kingwood

RECIN	C Home	Location	Address 1	City	Poll Zip
0001	Н	Crockett Elementary School	2112 Crockett Street	Houston	77007-3923
0002	V	Crockett Elementary School	2112 Crockett Street	Houston	77007-3923
0003	Н	Hogg Middle School	1100 Merrill Street	Houston	77009-6099
0004	V	Hogg Middle School	1100 Merrill Street	Houston	77009-6099
0005	V	Hogg Middle School	1100 Merrill Street	Houston	77009-6099
0006	V	San Jacinto Girl Scouts-Imperial Valley Service Center	15800 Imperial Valley Drive	Houston	77060-4146
0007	V	Lakewood Park - Community Center	8811 Feland Street	Houston	77028-2016
8000	Н	McNamara Elementary School	8714 McAvoy Drive	Houston	77074-7308
0009	Н	Settegast Park Community Center	3000 Garrow Street	Houston	77003
0010	Н	Neighborhood Centers IncRipley House Campus	4410 Navigation Boulevard	Houston	77011-1036
0011	Н	Eastwood Park Community Center	5020 Harrisburg Boulevard	Houston	77011-4135
0013	V	Cimarron Elementary School (Galena Park ISD)	816 Cimarron Street	Houston	77015-4308
0014	Н	Parker Elementary School	10626 Atwell Drive	Houston	77096-4925
0016	Н	Harris County Courthouse Annex 44	1310 Prairie Street 16th Floor	Houston	77002-
0017	Н	Shearn Elementary School	9802 Stella Link Road	Houston	77025-4697
0018	V	Linkwood Park Community Center	3699 Norris Drive	Houston	77025-3600
0019	Н	Dodson Elementary School	1808 Sampson Street enter Jefferson St	Houston	77003-5434
0020	Н	Houston Community College - Central Campus	1300 Holman Street	Houston	77004-3898
0021 0022	H :	Contemporary Learning Center	1906 Cleburne Street	Houston	77004-4131
0022	H V	Foerster Elementary School	14200 Fonmeadow Drive	Houston	77035-5218
0023	V H	Raul Yzaguirre School for Success - Tejano Center Mt Zion Baptist Church	2950 Broadway Boulevard	Houston	77017-1794
0024	Н	· · · · · · · · · · · · · · · · · · ·	2301 Nagel Street	Houston	77004-1432
0025	Н	Greater Zion Missionary Baptist Church Cage Elementary School	3202 Trulley Avenue 4528 Leeland Street	Houston	77004 77023-3047
0027	Н	Eastwood Academy Charter High School	1315 Dumble Street	Houston Houston	77023-3047
0030	Н	Historic Oaks of Allen Parkway Village - Community Building	1600 Allen Parkway	Houston	77023-1999
0031	Н	Whidby Elementary School	7625 Springhill Street	Houston	77019-2800
0032	Н	Randalls Mid Town	2225 Louisiana Street	Houston	77002-8625
0033	H	Wharton Elementary School	900 West Gray Street	Houston	77019-4226
0034	Н	The Lovett Inn	501 Lovett Boulevard	Houston	77006-4020
0035	V	Forest Cove Community Center	1025 Marina Drive	Humble	77347
0036	Н	Judd Mortimer Lewis Elementary School	7649 Rockhill Street	Houston	77061-2101
0037	Н	Grace Lutheran Church	2515 Waugh Drive	Houston	77006-2598
0038	Н	Woodrow Wilson Elementary School	2100 Yupon Street	Houston	77006-1830
0039	Н	Bering United Methodist Church	1440 Harold Street	Houston	77006-3730
0040	Н	Poe Elementary School	5100 Hazard Street at South Boulevard	Houston	77098-5396
0042	Н	St. Francis of Assisi Church	5102 Dabney Street	Houston	77026-3015
0043	Н	Landrum Middle School	2202 Ridgecrest Drive	Houston	77055-1212
0044	Н	Woodland Park Community Center	212 Parkview Street at Houston Avenue	Houston	77009
0045	V	Cimarron Elementary School (Galena Park ISD)	816 Cimarron Street	Houston	77015-4308
0046	Н	Jefferson Davis High School	1101 Quitman Street	Houston	77009-7815
0047	Н	Payne Chapel A. M. E. Church	2701 Lee Street	Houston	77026-6924
0048	Н	J W Peavy Senior Center	3814 Market Street	Houston	77020
0049	٧	Hancock Elementary School	13801 Schroeder Road	Houston	77070-3628
0050	٧	Carverdale Park Community Center	9920 Porto Rico Road	Houston	77041-7536
0052	Н	Shepherd Drive Fellowship A Ministry of Memorial Drive UMC	600 Shepherd Drive	Houston	77007-5351

0050		First Description of the State	204 5 4 20 20 4 4 4 4		77007 4004
0053	H	First Baptist Church - Heights - Fellowship Hall	201 East 9th Street at Harvard Street	Houston	
0054	Н	Sinclair Elementary School	6410 Grovewood Lane	Houston	77008-3222
0055	V	Shepherd Drive Fellowship A Ministry of Memorial Drive UMC	600 Shepherd Drive	Houston	77007-5351
0056	V	Encourager Church	10950 Old Katy Road	Houston	77043-3504
0057	Н	John H. Reagan High School	413 East 13th St Enter on 14th St	Houston	77008-7021
0058	V	Greater Mt. Zion Missionary Baptist Church	835 W. 23rd Street	Houston	77008
0059	Н	Heights Presbyterian Scout House	1711 Rutland Street	Houston	77008-4011
0060	Н	Sidney Lanier Middle School	2600 Woodhead Street	Houston	77098-1697
0061	V	San Jacinto Girl Scouts-Imperial Valley Service Center	15800 Imperial Valley Drive	Houston	77060-4146
0062	Н	Denver Harbor Park Community Center	6402 Market Street	Houston	77020
0064	Н	M. D. Anderson Magnolia Park Y.W.C.A.	7305 Navigation Boulevard	Houston	77011-1797
0065	Н	DeZavala Park - Community Center	7521 Avenue H	Houston	77012-1199
0066	Н	John R. Harris Elementary School	801 Broadway Street	Houston	77012-2195
0067	Н	Brookline Elementary School	6301 South Loop (610) East	Houston	77087-1933
0068	Н	Sunnyside Park - Community Center	3502 Bellfort Street	Houston	77051-1402
0069	Н	Edison Middle School	6901 Ave. I	Houston	77011-2698
0070	Н	To Be Determined	17.5		
0071	Н	Robert Louis Stevenson Elementary School	5410 Cornish Street	Houston	77007-1810
0072	Н	Mason Park - Community Center	541 South 75th Street	Houston	77023-2701
0073	Н	Garden Oaks Elementary School	901 Sue Barnett Drive	Houston	77018-5415
0074	V	Carverdale Park Community Center	9920 Porto Rico Road	Houston	77041-7536
0075	v	Heights Presbyterian Scout House	1711 Rutland Street	Houston	77008-4011
0076	H	Beverly Hills Intermediate School (Old Dobie High School)	11111 Beamer Road	Houston	77089
0077	V	Rick Schneider Middle School	8420 Easthaven Boulevard	Houston	77075
0078	Н	Roosevelt Elementary School	6700 Fulton Street	Houston	77022-5499
0079	Н	Charles Eliot Elementary School	6411 Laredo Street	Houston	77020-4930
0080	Н	Spirit of Life Ministries		Houston	77013-
0081	V	Clinton Park Community Center	487 Maxey Road	Houston	77013
0082	V	•	200 Mississippi Street	Houston	77070-3628
0083	Н	Hancock Elementary School	13801 Schroeder Road	Humble	77396-4106
0085	Н	North Belt Baptist Church	7534 Old North Belt Drive	Houston	77004-7911
0086	Н	Lockhart Elementary School	3501 Southmore Boulevard	Houston	77004-7911
0092	Н	Greater Mt. Zion Missionary Baptist Church	835 W. 23rd Street		
0092	V	Armand Bayou Elementary School	16000 Hickory Knoll Drive	Houston	77059-5299
		Raul Yzaguirre School for Success - Tejano Center	2950 Broadway Boulevard	Houston	77017-1794
0095	Н	Wolfe Elementary School-Addicks Campus	502 Addicks Howell Road	Houston	77079-2397
0096	V	Heflin Elementary School	3303 Synott Road	Houston	77082-4926
0097	V	East Campus Huffman Intermediate School	24403 East Lake Houston Parkway	Huffman	77336
0098	Н	East Campus Huffman Intermediate School	24403 East Lake Houston Parkway	Huffman	77336
0101	V	Harvest Time Church	17770 Imperial Valley Drive	Houston	77060-6100
0102	V	Cimarron Elementary School (Galena Park ISD)	816 Cimarron Street	Houston	77015-4308
0104	Н	Fonwood Elementary School	10719 Seneca Street	Houston	77016-2599
0105	Н	Clark Park Community Center	9718 Clark Rd	Houston	77076
0106	V	Harvest Time Church	17770 Imperial Valley Drive	Houston	77060-6100
0107	Н	Berry Elementary School	2310 Berry Road	Houston	77093-7418
0108	V	Hotel Marquis & Suites (formerly Quality Inn)	6115 Will Clayton Parkway	Humble	77338-8127
0109	Н	G. W. Carver Contemporary High School	2100 South Victory Street	Houston	77093-7418
0110	V	San Jacinto Girl Scouts-Imperial Valley Service Center	15800 Imperial Valley Drive	Houston	77060-4146

0111	.,	Hannak Flamantan, Cabast	42004 Cabanadas Danid	l la catam	77070 2620
0111	V	Hancock Elementary School	13801 Schroeder Road	Houston	77070-3628
0113	V	Hancock Elementary School	13801 Schroeder Road	Houston	77070-3628
0115	Н	East Houston Baptist Church	9425 North Green River Road	Houston	77078-4125
0117	Н	Langwood Baptist Church	4134 Southerland Road	Houston	77092-4417
0118	V	Meadow Wood Elementary School	14230 Memorial Drive	Houston	77099-6721
0119	V	Wolfe Elementary School-Addicks Campus	502 Addicks Howell Road	Houston	77079-2397
0120	Н	Encourager Church	10950 Old Katy Road	Houston	77043-3504
0121	V	Hancock Elementary School	13801 Schroeder Road	Houston	77070-3628
0122	Н	Allen Elementary School	400 Victoria Drive	Houston	77022-2498
0123	Н	Montrose Branch Houston Public Library	4100 Montrose Boulevard	Houston	77006-4938
0124	V	Hancock Elementary School	13801 Schroeder Road	Houston	77070-3628
0125	٧	Hancock Elementary School	13801 Schroeder Road	Houston	77070-3628
0126	v	Hancock Elementary School	13801 Schroeder Road	Houston	77070-3628
0129	Н	Briargrove Elementary School	6145 San Felipe Street	Houston	77057
0130	Н	Briargrove Park Property Owners' Association Building	2301 Seagler Road	Houston	77042-2997
0131	Н	Almeda Elementary School	· · · · · · · · · · · · · · · · · · ·	Houston	77047
0132	Н	· · · · · · · · · · · · · · · · · · ·	14249 Bridgeport Road		
		St. Philip Neri Catholic Church	10960 Martin Luther King Boulevard	Houston	77048-1896
0133	V	Residence Inn by Marriott	2939 Westpark Drive	Houston	77005
0134	H	Garden Villas United Methodist Church - Jordan Memorial Hall	7155 Ashburn Street	Houston	77061-2611
0135	Н	River Oaks Recreation Center	3601 Locke Lane	Houston	77027-4003
0136	Н	Turner Elementary School	3200 Rosedale Street	Houston	77004-6297
0137	V	Residence Inn by Marriott	2939 Westpark Drive	Houston	77005
0138	V	Tuffly Park Recreation Center	3200 Russell Street	Houston	77026-4728
0139	Н	Lamar Senior High School	3325 Westheimer Road	Houston	77098-1099
0140	Н	New Thompson Elementary School	6121 Tierwester Street	Houston	77021-1244
0142	V	Charlton Park - Recreation Center	8200 Park Place Boulevard	Houston	77017-3105
0143	V	Carverdale Park Community Center	9920 Porto Rico Road	Houston	77041-7536
0144	Н	New Canaan Missionary Baptist Church	4609 Hirsch Road	Houston	77026-2745
0145	Н	Wesley United Methodist Church	7225 Homestead Road	Houston	77028-3847
0146	Н	Platou Community Center	11655 Chimney Rock Road	Houston	77035-2807
0147	Н	Walter and Inez Stovall Academy	3025 Ellington Street	Houston	77088-4599
0148	Н	Roberts Elementary School	6000 Greenbriar Street	Houston	77030-1143
0149	V	Carverdale Park Community Center	9920 Porto Rico Road	Houston	77041-7536
0150	V	Tabernacle of Praise	8814 Tidwell Road at Mesa Road	Houston	77078-3316
0151	V	Shadydale Elementary School	5905 Tidwell Road	Houston	77016-4799
0152	H	Shady Lane Park Community Center	10220 Shady Lane	Houston	77093
0153	Н	Janowski Elementary School	341 Van Molan Street	Houston	77022-6199
0154	н	1 ·		Houston	77087
0155	V	HCCS Southeast College Angela Morales Bidg -Student Lounge	The state of the s		
0156	Н	Carverdale Park Community Center	9920 Porto Rico Road	Houston	77041-7536
		Lora B. Peck Elementary School	5130 Arvilla Lane	Houston	77021-2902
0157	V	G. W. Carver Contemporary High School	2100 South Victory Street	Houston	77093-7418
0158	Н	Reynolds Elementary School	9601 Rosehaven Drive	Houston	77051-3199
0159	Н	Kelly Village Community Center	3118 Green Street	Houston	77020
0160	Н	E. O. Smith Education Center	1701 Bringhurst Street	Houston	77020-8314
0161	Н	Atherton Elementary School	2011 Solo Street	Houston	77020-4298
0162	Н	Woodland Acres Elementary School	12936 Sarah Lane	Houston	77015-6396
0163	V	Northshore Friends Church	1013 Maxey Road	Houston	77015-4809

1916 V	0164	Н	Clinton Park Community Center	200 Mississippi Street	Houston	77029
0166 V Monte Beach Park Community Center 915 Northwood Street Houston 77028-8024 0168 H Friendship Missionary Baptist Church 2701 Lee Street Houston 77028-8024 0169 H A B. Anderson Academy 7401 Wheatley Street Houston 7708-77016 0172 H Hill Zon Missionary Baptist Church 8317 Curry Road Houston 7708-7845 0172 H Hancock Elementary School 13801 Schroeder Road Houston 7707-3628 0173 V Clear Lake City Recreation Center - Pavilion 16511 Diana Lane Houston 7707-3628 0175 H Lovett Elementary School 8814 South Rice Avenue Houston 7708-2622 0176 H Lovett Elementary School 8814 South Rice Avenue Houston 77098-2622 0177 V Upper Kirty District Building - Conference Room 3015 Richmond Ave enter off Eastside St. Houston 77098-2622 0178 H Lovett Elementary School 3814 South Rice Avenue Houston 77025-5201 0179						
0167 V Payne Chapel A. M. E. Church 2701 Lee Street Houston 77026-8924 0168 H Friendship Missionary Baptist Church 4812 Bennington Street Houston 7708-7802 0171 H A. B. Anderson Academy 7401 Wheatley Street Houston 7708-7803 0172 H Hilden Oaks 7808 Dible Drive Houston 77093-8307 0173 V Hancock Elementary School 13801 Schroeder Road Houston 7707-3628 0175 H Clear Lake Cify Recreation Center - Pavilion 18611 Diana Lane Houston 7707-3629 0175 H Stella Link Branch Library 7405 Stella Link Road Houston 77025-629 0176 H Lovett Elementary School 8814 South Rice Avenue Houston 77025-622 0177 V Upper Kirby District Building - Conference Room 3015 Richmond Ave enter off Eastside St. Houston 77025-626 0178 H Holiday Inn, Near The Galleria (formerly Countyard) 3131 West Loop South Houston 77021-7702-7702-7702 0180						
0.168 H Friendship Missionary Baptist Church 4812 Bennington Street Houston 77016 0.171 H Hall Zlon Missionary Baptist Church 8317 Curry Road Houston 7708-7845 0.172 H Hild Zlon Missionary Baptist Church 8317 Curry Road Houston 7708-78614 0.173 V Hancock Elementary School 1580 Dive Drive Houston 7707-3628 0.174 V Clear Lake City Recreation Center - Pavilion 16511 Diana Lane Houston 77062-5796 0.175 H Lovett Elementary School 8814 South Rice Avenue Houston 7708-25796 0.176 H Lovett Elementary School 814 South Rice Avenue Houston 7709-2622 0.177 V Upper Kirby District Building - Conference Room 3015 Richmond Ave enter off Eastside St. Houston 7709-2616 0.177 H Holday Inn, Near The Galleria (formerly Courlyard) 3131 West Loop South Houston 7709-2621 0.177 H Holday Inn, Near The Galleria (formerly Courlyard) 3131 West Loop South Houston 7701		V	*			
0169 H A. B. Anderson Academy 7401 Wheatley Street Houston 77088-7845 0171 H Hill Zlon Missionary Baptist Church 8317 Curry Road Houston 7708-7845 0172 H Hidden Oaks 7808 Dible Drive Houston 7707-3628 0173 V Hancock Elementary School 13801 Schroeder Road Houston 7707-3628 0175 H Stella Link Branch Library 7405 Stella Link Road Houston 77025-622 0176 H Lovett Elementary School 3015 Richmond Ave enter off Eastside St. Houston 77026-622 0177 V Upper Kirby District Building - Conference Room 3015 Richmond Ave enter off Eastside St. Houston 77028-3114 0178 H Freed Park Clubhouse 6818 Shadywilla Lane Houston 77027-508-500 0180 H M. E. Foster Elementary School 3919 Ward Street Houston 77021-2798 0181 H Pearl Rucker Elementary School 216 Tidwell Road Houston 77022-246 0182 V S		Н				
07172 H Hill Zion Missionary Bapitst Church 8317 Curry Road Houston 7708-3807 0172 H Hidden Oaks 7808 Dixie Drive Houston 7708-4614 0173 V Hancock Elementary School 1801 Schroeder Road Houston 77062-5796 0175 H Lovett Elementary School 8814 South Rice Avenue Houston 77055-7705 0176 H Lovett Elementary School 8814 South Rice Avenue Houston 7708-2622 0177 V Upper Kirky Distric Building - Conference Room 3015 Richmond Ave enter off Eastsid St. Houston 7708-5280 0178 H Holiday Inn, Near The Galleria (formerly Courtyard) 3131 West Loop South Houston 7702-721-006 0179 H Freed Park Clubhouse 6818 Shadyvilla Lane Houston 7702-721-006 0181 H E. Foster Elementary School 3919 Ward Street Houston 7702-721-729 0182 V Stella Link Road Houston 7702-72-720 0184 V Burbank Elementary School				the state of the s		
0172 H Hidden Oaks 7808 Dixie Drive Houston 77087-4614 0173 V Hancock Elementary School 13801 Schroeder Road Houston 7707-3628 0175 H Stella Link Branch Library 7405 Stella Link Road Houston 77025-5796 0176 H Lovett Elementary School 8814 South Rice Avenue Houston 77026-622 0177 V Upper Kirby District Building - Conference Room 3015 Richmond Ave enter off Eastside St. Houston 77025-6106 0178 H Freed Park Clubhouse 6818 Shadyvilla Lane Houston 77025-6106 0179 H Freed Park Clubhouse 6818 Shadyvilla Lane Houston 77025-5200 0180 H M. E. Foster Elementary School 3919 Ward Street Houston 77025-620 0181 H Pearl Rucker Elementary School 3919 Ward Street Houston 77025-796 0182 V Stella Link Branch Library 7405 Stella Link Road Houston 77025-797 0182 V Stella Link Branch Library			· ·			
0773 V Hancock Elementary School 13801 Schroeder Road Houston 77070-3628 0174 V Clear Lake City Recreation Center - Pavilion 16511 Diana Lane Houston 77052-5796 0175 H Lovett Elementary School 8814 South Rice Avenue Houston 77095-2622 0176 H Lovett Elementary School 8814 South Rice Avenue Houston 77098-2622 0177 V Upper Kirby District Building - Conference Room 3015 Richmond Ave enter off Eastside St. Houston 77027-6106 0179 H Holiday Inn, Near The Galleria (formerly Courtyard) 3131 West Loop South Houston 77027-6106 0179 H Freed Park Clubhouse 6818 Shadyvilla Lane Houston 77027-799-700 0181 H M. E. Foster Elementary School 5201 Virett Street Houston 77025 0181 H Pearl Rucker Elementary School 216 Tidwell Road Houston 77025-2046 0182 V Burbank Elementary School 280 Russell Street Houston 77022-2046 018				.		
0174 V Clear Lake City Recreation Center - Pavilion 16511 Diana Lane Houston 77062-5796 0175 H Stella Link Branch Library 7405 Stella Link Road Houston 77025-77025-77025-77025-77025-77025-77025-77025-77025-77025-77020-77027-77027-77027-77027-77027-77027-77027-77027-77027-77027-77010-77027-770						
0175 H Stella Link Branch Library 7405 Stella Link Road Houston 77025-6222 0176 H Lovett Elementary School 8814 South Rice Avenue Houston 77096-2622 0177 V Upper Kirby District Building - Conference Room 3015 Richmond Ave enter off Eastside St. Houston 77098-3114 0178 H Holiday Inn, Near The Galleria (formerly Courtyard) 3131 West Loop South Houston 77027-6106 0179 H Freed Park Clubhouse 6818 Shadyvilla Lane Houston 77027-6106 0180 H M. E. Foster Elementary School 3919 Ward Street Houston 77021-2799 0181 H Pearl Rucker Elementary School 201 Vinett Street Houston 77021-2799 0182 V Stella Link Branch Library 7405 Stella Link Road Houston 77022-2294 0182 V Stella Link Branch Library 7405 Stella Link Road Houston 77022-22046 0182 V Burbank Elementary School 2625 West Mount Houston Road Houston 77022-3797 0185		v	· ·			
0176 H Lovett Elementary School 8814 South Rice Avenue Houston 77096-2622 0177 V Upper Kirby District Building - Conference Room 3015 Richmond Ave enter off Eastside St. Houston 77027-6106 0178 H Holiday Inn, Near The Galleria (formerly Courtyard) 3131 West Loop South Houston 77027-6106 0179 H Freed Park Clubhouse 6818 Shadyvilla Lane Houston 77025-5200 0180 H M. E. Foster Elementary School 5201 Vinett Street Houston 77021-74958 0182 V Stella Link Branch Library 7405 Stella Link Road Houston 77025-77025 0184 V Stella Link Branch Library 7405 Stella Link Road Houston 77022-2046 0185 V Northwest Intermediate School 2625 West Mount Houston Road Houston 77028-3434 0186 V Tuffly Park Recreation Center 3200 Russell Street Houston 77028-3734 0187 V Port Houston Elementary School 1800 McCarty Street Houston 77018-4106 0187 <td></td> <td></td> <td>·</td> <td></td> <td></td> <td></td>			·			
0177 V Upper Kirby District Building - Conference Room 3015 Richmond Ave enter off Eastside St. Houston 77098-3114 0178 H Holiday Inn., Near The Galleria (formerly Courtyard) 3131 West Loop South Houston 77027-6106 0180 H M. E. Foster Elementary School 3919 Ward Street Houston 77021-2799 0181 H Pearl Rucker Elementary School 5201 Virintt Street Houston 77021-2799 0184 V Stella Link Branch Library 7405 Stella Link Road Houston 77022-2048 0184 V Burbank Elementary School 2625 West Mount Houston Road Houston 77022-2048 0185 V Tuffily Park Recreation Center 3200 Russell Street Houston 77022-2048 0186 V Tuffily Park Recreation Center 3200 Russell Street Houston 77026-4728 0187 V Port Houston Elementary School 1800 McCarty Street Houston 77029-3797 0189 H Kennedy Elementary School 306 Crosstimbers Street Houston 77022-3931 0						
0178 H Holiday Inn, Near The Galleria (formerly Courtyard) 3131 West Loop South Houston 77027-6108 0179 H Freed Park Clubhouse 6818 Shadyvilla Lane Houston 770255-5200 0180 H M. E. Foster Elementary School 3919 Ward Street Houston 77017-4958 0182 V Stella Link Branch Library 7405 Stella Link Road Houston 77022-2046 0185 V Stella Link Branch Library 7405 Stella Link Road Houston 77022-2046 0185 V Northwest Intermediate School 2625 West Mount Houston Road Houston 77028-3434 0186 V Tuffly Park Recreation Center 3200 Russell Street Houston 77026-4728 0187 V Port Houston Elementary School 1800 McCarty Street Houston 77029-3797 0189 H Cak Forest Elementary School 1800 McCarty Street Houston 77024-4029 0192 H Kennedy Elementary School 306 Crosstimbers Street Houston 77004-4407 0193 H						
0179 H Freed Park Clubhouse 6818 Shadyvilla Lane Houston 77055-5200 0180 H M. E. Foster Elementary School 3919 Ward Street Houston 77021-2799 0181 H Pearl Rucker Elementary School 5201 Vinett Street Houston 77017-4958 0182 V Stella Link Branch Library 7405 Stella Link Road Houston 77022-2046 0185 V Northwest Intermediate School 2625 West Mount Houston Road Houston 77028-2484 0186 V Tuffly Park Recreation Center 3200 Russell Street Houston 77028-4728 0187 V Port Houston Elementary School 1800 McCarty Street Houston 77022-3937 0189 H Oak Forest Elementary School 306 Crosstimbers Street Houston 77018-4106 0192 H Kennedy Elementary School 361 Lanis at 3rd Street Houston 77022-3931 0193 H MacGregor Elementary School 701 East 33rd Street Houston 7704-5650 0195 H Burrus Eleme						
0180 H M. E. Foster Elementary School 3919 Ward Street Houston 77021-2799 0181 H Pearl Rucker Elementary School 5201 Vinett Street Houston 77017-955 0182 V Stellal Link Branch Library 7405 Stella Link Road Houston 77025-0705 0184 V Burbank Elementary School 216 Tidwell Road Houston 77022-2046 0185 V Northwest Intermediate School 2625 West Mount Houston Road Houston 77028-3434 0186 V Port Houston Elementary School 1800 McCarty Street Houston 77026-4728 0187 V Port Houston Elementary School 1800 McCarty Street Houston 77028-3797 0189 H Cak Forest Elementary School 306 Crosstimes Street Houston 77022-3931 0192 H Kennedy Elementary School 3611 Ennis Street at Winbern Street Houston 77024-3660 0193 H Third Ward Multi-Service Center 3611 Ennis Street at Winbern Street Houston 77022-3519 0194 <td< td=""><td></td><td></td><td></td><td></td><td></td><td></td></td<>						
0181 H Pearl Rucker Elementary School 5201 Vinett Street Houston 77017-4958 0182 V Stelia Link Branch Library 7405 Stelia Link Road Houston 77022-2046 0185 V Northwest Intermediate School 2625 West Mount Houston Road Houston 77022-2046 0185 V Northwest Intermediate School 2625 West Mount Houston Road Houston 77022-2478 0186 V Tuffly Park Recreation Center 3200 Russell Street Houston 77024-2478 0187 V Port Houston Elementary School 1800 McCarp'S Street Houston 77024-3479 0189 H Oak Forest Elementary School 306 Crosstimbers Street Houston 77024-3931 0193 H Third Ward Multi-Service Center 3611 Ennis Street at Winbern Street Houston 77024-3093 0194 H MacGregor Elementary School 4801 LaBranch Street Houston 77024-5650 0195 H Burrus Elementary School 701 East 33rd Street Houston 77022-5199 0196						
0182 V Stella Link Branch Library 7405 Stella Link Road Houston 77025 0184 V Burbank Elementary School 216 Tidwell Road Houston 77022-2046 0185 V Northwest Intermediate School 2625 West Mount Houston Road Houston 77038-3434 0186 V Tuffly Park Recreation Center 3200 Russell Street Houston 77026-4728 0187 V Port Houston Elementary School 1800 McCarty Street Houston 77029-3797 0189 H Cak Forest Elementary School 306 Crosstimbers Street Houston 77018-4106 0192 H Kennedy Elementary School 306 Crosstimbers Street Houston 77024-3931 0193 H Third Ward Multi-Service Center 3611 Ennis Street at Winbern Street Houston 77024-3931 0194 H MacGregor Elementary School 701 East 33rd Street Houston 77024-5599 0195 H Burrus Elementary School 2819 Bay Street Houston 77026-691 0197 H Coson			· ·			
0184 V Burbank Elementary School 216 Tidwell Road Houston 77022-2046 0185 V Northwest Intermediate School 2625 West Mount Houston Road Houston 77038-3434 0186 V Tuffly Park Recreation Center 3200 Russell Street Houston 77028-3797 0187 V Port Houston Elementary School 1800 McCarty Street Houston 77029-3797 0189 H Oak Forest Elementary School 306 Crosstimbers Street Houston 77022-3931 0192 H Kennedy Elementary School 306 Crosstimbers Street Houston 77022-3931 0193 H Third Ward Multi-Service Center 3611 Ennis Street at Winbern Street Houston 77024-407 0194 H MacGregor Elementary School 4801 LaBranch Street Houston 77024-5650 0195 H Burrus Elementary School 701 East 33rd Street Houston 77022-5199 0196 V Ross Elementary School 800 Ringold Street Houston 77028-6337 0198 H Em						
0185 V Northwest Intermediate School 2625 West Mount Houston Road Houston 77038-3434 0186 V Tuffly Park Recreation Center 3200 Russell Street Houston 77026-4728 0187 V Port Houston Elementary School 1800 McCarty Street Houston 77029-3797 0189 H Oak Forest Elementary School 306 Crosstimbers Street Houston 77029-3931 0193 H Kennedy Elementary School 3611 Ennis Street at Winbern Street Houston 77004-4607 0194 H MacGregor Elementary School 4801 LaBranch Street Houston 77004-5650 0195 H Burrus Elementary School 2819 Bay Street Houston 7702-5199 0196 V Ross Elementary School 2819 Bay Street Houston 7702-5199 0197 H Osborne Elementary School 800 Ringold Street Houston 7708-6337 0198 H Emancipation Park - Community Center 3018 Dowling Street Houston 7708-6337 0199 H Forest Cov					÷	
0186 V Tuffly Park Recreation Center 3200 Russell Street Houston 77026-4728 0187 V Port Houston Elementary School 1800 McCarty Street Houston 77028-3797 0189 H Oak Forest Elementary School 1401 West 43rd Street Houston 77018-4106 0192 H Kennedy Elementary School 306 Crosstimbers Street Houston 77022-3931 0193 H Third Ward Multi-Service Center 3611 Ennis Street at Winbern Street Houston 77004-4407 0194 H MacGregor Elementary School 4801 LaBranch Street Houston 77004-5650 0195 H Burrus Elementary School 2819 Bay Street Houston 77025-5199 0196 V Ross Elementary School 800 Ringold Street Houston 77026-5199 0197 H Osborne Elementary School 800 Ringold Street Houston 77004-3159 0198 H Emancipation Park - Community Center 3018 Dowling Street Houston 77004-3159 0199 H Forest C				with the first term of the fir		All the second s
0187 V Port Houston Elementary School 1800 McCarty Street Houston 77029-3797 0189 H Oak Forest Elementary School 1401 West 43rd Street Houston 77018-4106 0192 H Kennedy Elementary School 306 Crosstimbers Street Houston 77022-3931 0193 H Third Ward Multi-Service Center 3611 Ennis Street at Winbern Street Houston 77044-4407 0194 H MacGregor Elementary School 4801 LaBranch Street Houston 77024-4407 0195 H Burrus Elementary School 2819 Bay Street Houston 77026-550 0196 V Ross Elementary School 800 Ringold Street Houston 77026-502 0197 H Osborne Elementary School 800 Ringold Street Houston 77028-6324 0198 H Emancipation Park - Community Center 3018 Dowling Street Houston 7704-3159 0199 H Forest Cove Community Center 1025 Marina Drive Humble 77347 0200 H West Gray Adaptive R						
0189 H Oak Forest Elementary School 1401 West 43rd Street Houston 77018-4106 0192 H Kennedy Elementary School 306 Crosstimbers Street Houston 77022-3931 0193 H Third Ward Multi-Service Center 3611 Ennis Street at Winbern Street Houston 77004-4607 0194 H MacGregor Elementary School 4801 LaBranch Street Houston 77004-5650 0195 H Burrus Elementary School 2819 Bay Street Houston 77022-5199 0196 V Ross Elementary School 800 Ringold Street Houston 77026-607 0197 H Osborne Elementary School 800 Ringold Street Houston 77026-633 0198 H Emancipation Park - Community Center 3018 Dowling Street Houston 77004-3159 0199 H Forest Cove Community Center 1025 Marina Drive Humble 77347 0200 H West Gray Adaptive Recreation Center 1475 West Gray Street Houston 77026-6592 0201 H Matthew Dog		V				
0192 H Kennedy Elementary School 306 Crosstimbers Street Houston 77022-3931 0193 H Third Ward Multi-Service Center 3611 Ennis Street at Winbern Street Houston 77004-4407 0194 H MacGregor Elementary School 4801 LaBranch Street Houston 77024-5650 0195 H Burrus Elementary School 2819 Bay Street Houston 77022-5199 0196 V Ross Elementary School 800 Ringold Street Houston 77026-6199 0197 H Osborne Elementary School 800 Ringold Street Houston 77026-6337 0198 H Emancipation Park - Community Center 3018 Dowling Street Houston 7704-43159 0199 H Forest Cove Community Center 1025 Marina Drive Humble 7704-3159 0199 H Forest Cove Community Center 1025 Marina Drive Humble 7704-3159 0200 H West Gray Adaptive Recreation Center 1025 Marina Drive Humble 77019-4926 0201 H Matthew Dogan El			•			
0193 H Third Ward Multi-Service Center 3611 Ennis Street at Winbern Street Houston 77004-4407 0194 H MacGregor Elementary School 4801 LaBranch Street Houston 77004-5650 0195 H Burrus Elementary School 2819 Bay Street Houston 77022-5199 0196 V Ross Elementary School 800 Ringold Street Houston 77026 0197 H Osborne Elementary School 800 Ringold Street Houston 77026-6 0198 H Emancipation Park - Community Center 3018 Dowling Street Houston 77024-3159 0199 H Forest Cove Community Center 1025 Marina Drive Humble 77347 0200 H West Gray Adaptive Recreation Center 1475 West Gray Street Houston 77019-4926 0201 H Matthew Dogan Elementary School 4202 Liberty Road Houston 77026-5824 0202 H Wheatley Senior High School 4900 Market Street Houston 77026-5824 0203 H God's Holy Tabernacle			1			
0194HMacGregor Elementary School4801 LaBranch StreetHouston77004-56500195HBurrus Elementary School2819 Bay StreetHouston77022-51990196VRoss Elementary School800 Ringold StreetHouston770260197HOsborne Elementary School800 Ringold StreetHouston77088-63370198HEmancipation Park - Community Center3018 Dowling StreetHouston77004-31590199HForest Cove Community Center1025 Marina DriveHumble773470200HWest Gray Adaptive Recreation Center1475 West Gray StreetHouston77019-49260201HMatthew Dogan Elementary School4202 Liberty RoadHouston77026-58240202HWheatley Senior High School4900 Market StreetHouston77026-58240203HGod's Holy Tabernacle Missionary Baptist Church4003 Weslow StreetHouston77087-322470204VSinclair Elementary School6410 Grovewood LaneHouston7708-32160205VTabernacle of Praise8814 Tidwell Road at Mesa RoadHouston77078-33160206HMonte Beach Park Community Center915 Northwood StreetHouston77009-37030207VWilliam Booth Garden Apartments808 Frawley StreetHouston77009-37030208VClinton Park Community Center200 Mississippi StreetHouston77004-61990210HSt. Mary's						
0195 H Burrus Elementary School 701 East 33rd Street Houston 77022-5199 0196 V Ross Elementary School 2819 Bay Street Houston 77026 0197 H Osborne Elementary School 800 Ringold Street Houston 77088-6337 0198 H Emancipation Park - Community Center 3018 Dowling Street Houston 7704-3159 0199 H Forest Cove Community Center 1025 Marina Drive Humble 77347 0200 H West Gray Adaptive Recreation Center 1475 West Gray Street Houston 77019-4926 0201 H Matthew Dogan Elementary School 4202 Liberty Road Houston 77026-5824 0202 H Wheatley Senior High School 4900 Market Street Houston 77026-5824 0203 H God's Holy Tabernacle Missionary Baptist Church 4003 Weslow Street Houston 77087-2247 0204 V Sinclair Elementary School 6410 Grovewood Lane Houston 77087-2247 0204 V Tabernacle of Praise						
0196 V Ross Elementary School 2819 Bay Street Houston 77026 0197 H Osborne Elementary School 800 Ringold Street Houston 77088-6337 0198 H Emancipation Park - Community Center 3018 Dowling Street Houston 77004-3159 0199 H Forest Cove Community Center 1025 Marina Drive Humble 77347 0200 H West Gray Adaptive Recreation Center 1475 West Gray Street Houston 77019-4926 0201 H Matthew Dogan Elementary School 4202 Liberty Road Houston 77026-5824 0202 H Wheatley Senior High School 4900 Market Street Houston 77026-5824 0203 H God's Holy Tabernacle Missionary Baptist Church 4003 Weslow Street Houston 77087-2247 0204 V Sinclair Elementary School 6410 Grovewood Lane Houston 7708-3316 0205 V Tabernacle of Praise 8814 Tidwell Road at Mesa Road Houston 7708-3316 0206 H Monte Beach Par			•			
0197HOsborne Elementary School800 Ringold StreetHouston77088-63370198HEmancipation Park - Community Center3018 Dowling StreetHouston77004-31590199HForest Cove Community Center1025 Marina DriveHumble773470200HWest Gray Adaptive Recreation Center1475 West Gray StreetHouston77019-49260201HMatthew Dogan Elementary School4202 Liberty RoadHouston77026-58240202HWheatley Senior High School4900 Market StreetHouston77026-58290203HGod's Holy Tabernacle Missionary Baptist Church4003 Weslow StreetHouston77087-22470204VSinclair Elementary School6410 Grovewood LaneHouston77088-32220205VTabernacle of Praise8814 Tidwell Road at Mesa RoadHouston77078-33160206HMonte Beach Park Community Center915 Northwood StreetHouston77009-37030207VWilliam Booth Garden Apartments808 Frawley StreetHouston77009-0208VClinton Park Community Center200 Mississippi StreetHouston77080-74040210HSt. Mary's Catholic Church3006 Rosedale StreetHouston77004-61990211HCharlton Park - Recreation Center8200 Park Place BoulevardHouston77017-31050212HErnest F. Mendel Elementary School3735 Topping StreetHouston77045-569902			· ·			
0198HEmancipation Park - Community Center3018 Dowling StreetHouston77004-31590199HForest Cove Community Center1025 Marina DriveHumble773470200HWest Gray Adaptive Recreation Center1475 West Gray StreetHouston77019-49260201HMatthew Dogan Elementary School4202 Liberty RoadHouston77026-58240202HWheatley Senior High School4900 Market StreetHouston77020-65990203HGod's Holy Tabernacle Missionary Baptist Church4003 Weslow StreetHouston77087-22470204VSinclair Elementary School6410 Grovewood LaneHouston77008-32220205VTabernacle of Praise8814 Tidwell Road at Mesa RoadHouston77078-33160206HMonte Beach Park Community Center915 Northwood StreetHouston77099-37030207VWilliam Booth Garden Apartments808 Frawley StreetHouston77009-37030208VClinton Park Community Center200 Mississippi StreetHouston770290209VSpring Branch Elementary School1700 Campbell RoadHouston77080-74040210HSt. Mary's Catholic Church3006 Rosedale StreetHouston77017-31050212HErnest F. Mendel Elementary School3735 Topping StreetHouston77093-58170216HMontgomery Elementary School4000 Simsbrook DriveHouston77045-56990217 <td></td> <td></td> <td>•</td> <td></td> <td></td> <td></td>			•			
0199HForest Cove Community Center1025 Marina DriveHumble773470200HWest Gray Adaptive Recreation Center1475 West Gray StreetHouston77019-49260201HMatthew Dogan Elementary School4202 Liberty RoadHouston77026-58240202HWheatley Senior High School4900 Market StreetHouston77020-65990203HGod's Holy Tabernacle Missionary Baptist Church4003 Weslow StreetHouston77087-22470204VSinclair Elementary School6410 Grovewood LaneHouston77008-32220205VTabernacle of Praise8814 Tidwell Road at Mesa RoadHouston77078-33160206HMonte Beach Park Community Center915 Northwood StreetHouston77099-37030207VWilliam Booth Garden Apartments808 Frawley StreetHouston77009-37030208VClinton Park Community Center200 Mississippi StreetHouston77099-0209VSpring Branch Elementary School1700 Campbell RoadHouston77080-74040210HSt. Mary's Catholic Church3006 Rosedale StreetHouston77004-61990211HCharlton Park - Recreation Center8200 Park Place BoulevardHouston77017-31050212HErnest F. Mendel Elementary School3735 Topping StreetHouston77045-56990217VRiver Oaks Recreation Center3601 Locke LaneHouston77027-4003				-		
0200HWest Gray Adaptive Recreation Center1475 West Gray StreetHouston77019-49260201HMatthew Dogan Elementary School4202 Liberty RoadHouston77026-58240202HWheatley Senior High School4900 Market StreetHouston77020-65990203HGod's Holy Tabernacle Missionary Baptist Church4003 Weslow StreetHouston77087-22470204VSinclair Elementary School6410 Grovewood LaneHouston77008-32220205VTabernacle of Praise8814 Tidwell Road at Mesa RoadHouston77078-33160206HMonte Beach Park Community Center915 Northwood StreetHouston77009-37030207VWilliam Booth Garden Apartments808 Frawley StreetHouston770090208VClinton Park Community Center200 Mississippi StreetHouston770290209VSpring Branch Elementary School1700 Campbell RoadHouston77080-74040210HSt. Mary's Catholic Church3006 Rosedale StreetHouston77004-61990211HCharlton Park - Recreation Center8200 Park Place BoulevardHouston77017-31050212HErnest F. Mendel Elementary School3735 Topping StreetHouston77045-56990217VRiver Oaks Recreation Center3601 Locke LaneHouston77027-4003			The state of the s			
0201HMatthew Dogan Elementary School4202 Liberty RoadHouston77026-58240202HWheatley Senior High School4900 Market StreetHouston77020-65990203HGod's Holy Tabernacle Missionary Baptist Church4003 Weslow StreetHouston77087-22470204VSinclair Elementary School6410 Grovewood LaneHouston77008-32220205VTabernacle of Praise8814 Tidwell Road at Mesa RoadHouston77078-33160206HMonte Beach Park Community Center915 Northwood StreetHouston77009-37030207VWilliam Booth Garden Apartments808 Frawley StreetHouston770090208VClinton Park Community Center200 Mississippi StreetHouston770290209VSpring Branch Elementary School1700 Campbell RoadHouston77080-74040210HSt. Mary's Catholic Church3006 Rosedale StreetHouston77004-61990211HCharlton Park - Recreation Center8200 Park Place BoulevardHouston77017-31050212HErnest F. Mendel Elementary School3735 Topping StreetHouston77045-56990217VRiver Oaks Recreation Center3601 Locke LaneHouston77027-4003			•			
0202HWheatley Senior High School4900 Market StreetHouston77020-65990203HGod's Holy Tabernacle Missionary Baptist Church4003 Weslow StreetHouston77087-22470204VSinclair Elementary School6410 Grovewood LaneHouston77008-32220205VTabernacle of Praise8814 Tidwell Road at Mesa RoadHouston77078-33160206HMonte Beach Park Community Center915 Northwood StreetHouston77009-37030207VWilliam Booth Garden Apartments808 Frawley StreetHouston770090208VClinton Park Community Center200 Mississippi StreetHouston770290209VSpring Branch Elementary School1700 Campbell RoadHouston77080-74040210HSt. Mary's Catholic Church3006 Rosedale StreetHouston77004-61990211HCharlton Park - Recreation Center8200 Park Place BoulevardHouston77017-31050212HErnest F. Mendel Elementary School3735 Topping StreetHouston77093-58170216HMontgomery Elementary School4000 Simsbrook DriveHouston77045-56990217VRiver Oaks Recreation Center3601 Locke LaneHouston77027-4003	0201	Н		the contract of the contract o		
0203HGod's Holy Tabernacle Missionary Baptist Church4003 Weslow StreetHouston77087-22470204VSinclair Elementary School6410 Grovewood LaneHouston7708-32220205VTabernacle of Praise8814 Tidwell Road at Mesa RoadHouston77078-33160206HMonte Beach Park Community Center915 Northwood StreetHouston77009-37030207VWilliam Booth Garden Apartments808 Frawley StreetHouston770090208VClinton Park Community Center200 Mississippi StreetHouston770290209VSpring Branch Elementary School1700 Campbell RoadHouston77080-74040210HSt. Mary's Catholic Church3006 Rosedale StreetHouston77004-61990211HCharlton Park - Recreation Center8200 Park Place BoulevardHouston77017-31050212HErnest F. Mendel Elementary School3735 Topping StreetHouston77093-58170216HMontgomery Elementary School4000 Simsbrook DriveHouston77045-56990217VRiver Oaks Recreation Center3601 Locke LaneHouston77027-4003		Н		the state of the s		
0204 V Sinclair Elementary School 6410 Grovewood Lane Houston 77008-3222 0205 V Tabernacle of Praise 8814 Tidwell Road at Mesa Road Houston 77078-3316 0206 H Monte Beach Park Community Center 915 Northwood Street Houston 77009-3703 0207 V William Booth Garden Apartments 808 Frawley Street Houston 77009 0208 V Clinton Park Community Center 200 Mississippi Street Houston 77029 0209 V Spring Branch Elementary School 1700 Campbell Road Houston 77080-7404 0210 H St. Mary's Catholic Church 3006 Rosedale Street Houston 77004-6199 0211 H Charlton Park - Recreation Center 8200 Park Place Boulevard Houston 77017-3105 0212 H Ernest F. Mendel Elementary School 3735 Topping Street Houston 77045-5699 0217 V River Oaks Recreation Center 3601 Locke Lane Houston 77027-4003	0203	Н	· · · · · · · · · · · · · · · · · · ·			
0205 V Tabernacle of Praise 8814 Tidwell Road at Mesa Road Houston 77078-3316 0206 H Monte Beach Park Community Center 915 Northwood Street Houston 77009-3703 0207 V William Booth Garden Apartments 808 Frawley Street Houston 77009 0208 V Clinton Park Community Center 200 Mississippi Street Houston 77029 0209 V Spring Branch Elementary School 1700 Campbell Road Houston 77080-7404 0210 H St. Mary's Catholic Church 3006 Rosedale Street Houston 77004-6199 0211 H Charlton Park - Recreation Center 8200 Park Place Boulevard Houston 77017-3105 0212 H Ernest F. Mendel Elementary School 3735 Topping Street Houston 77045-5699 0216 H Montgomery Elementary School 4000 Simsbrook Drive Houston 77027-4003 0217 V River Oaks Recreation Center 3601 Locke Lane Houston 77027-4003	0204	V		6410 Grovewood Lane	Houston	77008-3222
0207 V William Booth Garden Apartments 808 Frawley Street Houston 77009 0208 V Clinton Park Community Center 200 Mississippi Street Houston 77029 0209 V Spring Branch Elementary School 1700 Campbell Road Houston 77080-7404 0210 H St. Mary's Catholic Church 3006 Rosedale Street Houston 77004-6199 0211 H Charlton Park - Recreation Center 8200 Park Place Boulevard Houston 77017-3105 0212 H Ernest F. Mendel Elementary School 3735 Topping Street Houston 77093-5817 0216 H Montgomery Elementary School 4000 Simsbrook Drive Houston 77045-5699 0217 V River Oaks Recreation Center 3601 Locke Lane Houston 77027-4003	0205	V	· ·	8814 Tidwell Road at Mesa Road	Houston	77078-3316
0207 V William Booth Garden Apartments 808 Frawley Street Houston 77009 0208 V Clinton Park Community Center 200 Mississippi Street Houston 77029 0209 V Spring Branch Elementary School 1700 Campbell Road Houston 77080-7404 0210 H St. Mary's Catholic Church 3006 Rosedale Street Houston 77004-6199 0211 H Charlton Park - Recreation Center 8200 Park Place Boulevard Houston 77017-3105 0212 H Ernest F. Mendel Elementary School 3735 Topping Street Houston 77093-5817 0216 H Montgomery Elementary School 4000 Simsbrook Drive Houston 77045-5699 0217 V River Oaks Recreation Center 3601 Locke Lane Houston 77027-4003	0206	Н	Monte Beach Park Community Center	915 Northwood Street	Houston	77009-3703
0208 V Clinton Park Community Center 200 Mississippi Street Houston 77029 0209 V Spring Branch Elementary School 1700 Campbell Road Houston 77080-7404 0210 H St. Mary's Catholic Church 3006 Rosedale Street Houston 77004-6199 0211 H Charlton Park - Recreation Center 8200 Park Place Boulevard Houston 77017-3105 0212 H Ernest F. Mendel Elementary School 3735 Topping Street Houston 77093-5817 0216 H Montgomery Elementary School 4000 Simsbrook Drive Houston 77045-5699 0217 V River Oaks Recreation Center 3601 Locke Lane Houston 77027-4003	0207	V				
0209 V Spring Branch Elementary School 1700 Campbell Road Houston 77080-7404 0210 H St. Mary's Catholic Church 3006 Rosedale Street Houston 77004-6199 0211 H Charlton Park - Recreation Center 8200 Park Place Boulevard Houston 77017-3105 0212 H Ernest F. Mendel Elementary School 3735 Topping Street Houston 77093-5817 0216 H Montgomery Elementary School 4000 Simsbrook Drive Houston 77045-5699 0217 V River Oaks Recreation Center 3601 Locke Lane Houston 77027-4003	0208	V	The state of the s	•	Houston	77029
0210 H St. Mary's Catholic Church 3006 Rosedale Street Houston 77004-6199 0211 H Charlton Park - Recreation Center 8200 Park Place Boulevard Houston 77017-3105 0212 H Ernest F. Mendel Elementary School 3735 Topping Street Houston 77093-5817 0216 H Montgomery Elementary School 4000 Simsbrook Drive Houston 77045-5699 0217 V River Oaks Recreation Center 3601 Locke Lane Houston 77027-4003	0209	V	- i		Houston	77080-7404
0212HErnest F. Mendel Elementary School3735 Topping StreetHouston77093-58170216HMontgomery Elementary School4000 Simsbrook DriveHouston77045-56990217VRiver Oaks Recreation Center3601 Locke LaneHouston77027-4003	0210	Н		· · · · · · · · · · · · · · · · · · ·	Houston	77004-6199
0216HMontgomery Elementary School4000 Simsbrook DriveHouston77045-56990217VRiver Oaks Recreation Center3601 Locke LaneHouston77027-4003	0211	Н	Charlton Park - Recreation Center	8200 Park Place Boulevard	Houston	77017-3105
0216HMontgomery Elementary School4000 Simsbrook DriveHouston77045-56990217VRiver Oaks Recreation Center3601 Locke LaneHouston77027-4003	0212	Н	Ernest F. Mendel Elementary School	3735 Topping Street	Houston	77093-5817
0217 V River Oaks Recreation Center 3601 Locke Lane Houston 77027-4003	0216	Н	•	1.1 =	Houston	77045-5699
	0217	٧	River Oaks Recreation Center	3601 Locke Lane	Houston	77027-4003
	0218	Н	Henderson Elementary School	1800 Dismuke Street	Houston	77023-4797

0219	Н	Mount Olive Baptist Church	3515 Yellowstone Boulevard	Houston	77021-2407
0220	V	Cimarron Elementary School (Galena Park ISD)	816 Cimarron Street	Houston	77015-4308
0221	Н	Meadowcreek Village Park - Community Center	5333 Berry Creek Drive	Houston	77017-6254
0222	V	Roberts Elementary School	6000 Greenbriar Street	Houston	77030-1143
0223	Н	Holiday Inn Astrodome At Reliant Park	8111 Kirby Drive	Houston	77054
0224	Н	Linkwood Park Community Center	3699 Norris Drive	Houston	77025-3600
0226	Н	Ingrando Park Recreation Center	7302 Keller Street	Houston	77012-3518
0227	Н	River Oaks Elementary School	2008 Kirby Drive	Houston	77019-6016
0228	Н	East Bethel Missionary Baptist Church	5702 Calhoun Road	Houston	77021-2802
0229	V	Northshore Friends Church	1013 Maxey Road	Houston	77015-4809
0230	Н	New Mount Carmel Baptist Church	4301 Weaver Road	Houston	77016
0231	Н	Golfcrest Elementary School	7414 Fairway Street	Houston	77087
0232	V	Stella Link Branch Library	7405 Stella Link Road	Houston	77025
0233	Н	Upper Kirby District Building - Conference Room	3015 Richmond Ave enter off Eastside St.		77098-3114
0234	Н	St. Martin's Episcopal Church Activity Center	717 Sage Road	Houston	77056-2199
0235	Н	Hartsfield Elementary School	5001 Perry Street	Houston	77021-3515
0236	Н	Norris Chapel United Methodist Church	7415 St. Lo Road	Houston	77033
0237	Н	Jesse Jones High School	7414 St. Lo Road	Houston	77033-2797
0238	Н	Kelso Elementary School	5800 Southmund Street	Houston	77033-1896
0239	Н	Edgewood Park Community Center	5803 Bellfort Street	Houston	77033
0240	H	Mt. Moriah Baptist Church	4730 Pederson Street	Houston	77033
0241	v	Hotel Marquis & Suites (formerly Quality Inn)	6115 Will Clayton Parkway	Humble	77338-8127
0243	v	Cullen Missionary Baptist Church	13233 Cullen Boulevard	Houston	77047-3745
0244	v	Hancock Elementary School	13801 Schroeder Road	Houston	77070-3628
0245	v	Hancock Elementary School	13801 Schroeder Road	Houston	77070-3628
0247	H	Cuney Homes - Community Center	3260 Truxillo St	Houston	77004
0252	Н	Greater New Hope Missionary Baptist Church	10505 Bainbridge Street	Houston	77016-3007
0253	Н	Little Union Missionary Baptist Church	6609 Letcher Drive	Houston	77028
0254	V	Ernest F. Mendel Elementary School	3735 Topping Street	Houston	77093-5817
0255	H	Red Elementary School	4520 Tonawanda Drive	Houston	77035-3716
0256	Н	William S. Sutton Elementary School	7402 Albacore Drive	Houston	77074-6598
0257	Н	Rick Schneider Middle School	8420 Easthaven Boulevard	Houston	77075
0258	Н	Rummel Creek Elementary School	625 Brittmore Road	Houston	77079-6199
0259	Н	Pleasantville Elementary School	1431 Gellhorn Drive	Houston	77029-3313
0260	V	Carverdale Park Community Center	9920 Porto Rico Road	Houston	77041-7536
0261	V	Rittenhouse Baptist Church	513 West Rittenhouse Road	Houston	77091
0262	V	Spring Branch Elementary School	1700 Campbell Road	Houston	77080-7404
0263	V	Hancock Elementary School	13801 Schroeder Road	Houston	77070-3628
0264	Н	Clay Road Baptist Church	9151 Clay Road	Houston	77080-1695
0265	Н	Frostwood Elementary School	12214 Memorial Drive	Houston	77024
0266	Н	Cimarron Elementary School (Galena Park ISD)	816 Cimarron Street	Houston	77015-4308
0269	Н	St Martin's Episcopal Church	717 Sage Rd	Houston	77056
0270	Н	Clifton Middle School	6001 Golden Forest Drive	Houston	77092-2399
0271	Н	Cloverland Park - Community Center	11800 Scott Street	Houston	77047
0272	V	Pilgrim Academy	6302 Skyline Dr	Houston	77057
0274	V	St Martin's Episcopal Church	717 Sage Rd	Houston	77056
0275	H	Glenbrook United Methodist Church	8635 Glen Valley Drive	Houston	77061-2339
				·	

0276 H Grimes Elementary School 9220 Jutland Road Houston 77033-3998 0278 V Pearl Rucker Elementary School 5201 Vinett Street Houston 77017-4958 0280 H Freeman Elementary School 2323 Theta Street Houston 77034-1250 0281 H Kolter Elementary School 9710 Runnymeade Drive Houston 77096-4220 0282 H Briarmeadow Clubhouse 3203 Freshmeadows Drive Houston 77063-6231 0283 V Wolfe Elementary School-Addicks Campus 502 Addicks Howell Road Houston 77079-2397 0284 H Bonham Elementary School 8302 Braes River Drive Houston 77074-4299 0285 H J. P. Cornelius Elementary School 7475 Westover Street Houston 77087-6113 0286 H Windsor Village Elementary School 14440 Polo Street Houston 77035-3399 0287 H Willow Meadows Baptist Church 4300 West Bellfort Street Houston 77033-1399 0288 H Reagan Webb Mading Elementary School 8511 Crestmont Street Houston 77034-3596 0291 V Westbury Baptist Church 10425 Hillcroft Street Houston 77096-4798 0292 H R. W. Dick"DowlingMiddleSchool" 14000 Stancliff Street Houston 77045-5399 0293 H Andy Anderson Elementary School 5727 Ludington Boulevard Houston 77051-3798	Ω
Description of the street of t	
0281HKolter Elementary School9710 Runnymeade DriveHouston77096-42200282HBriarmeadow Clubhouse3203 Freshmeadows DriveHouston77063-62310283VWolfe Elementary School-Addicks Campus502 Addicks Howell RoadHouston77079-23970284HBonham Elementary School8302 Braes River DriveHouston77074-42990285HJ. P. Cornelius Elementary School7475 Westover StreetHouston77087-61130286HWindsor Village Elementary School14440 Polo StreetHouston77085-33990287HWillow Meadows Baptist Church4300 West Bellfort StreetHouston77035-36020288HReagan Webb Mading Elementary School8511 Crestmont StreetHouston77033-13990289HGarfield Elementary School10301 Hartsook StreetHouston77034-35960291VWestbury Baptist Church10425 Hillcroft StreetHouston77096-47980292HR. W. Dick"DowlingMiddleSchool"14000 Stancliff StreetHouston77045-53990293HAndy Anderson Elementary School5727 Ludington BoulevardHouston77035-4399	
D282 H Briarmeadow Clubhouse 3203 Freshmeadows Drive Houston 77063-6231 D283 V Wolfe Elementary School-Addicks Campus 502 Addicks Howell Road Houston 77079-2397 D284 H Bonham Elementary School 8302 Braes River Drive Houston 77074-4299 D285 H J. P. Cornelius Elementary School 7475 Westover Street Houston 77087-6113 D286 H Windsor Village Elementary School 14440 Polo Street Houston 77085-3399 D287 H Willow Meadows Baptist Church 4300 West Bellfort Street Houston 77035-3602 D288 H Reagan Webb Mading Elementary School 8511 Crestmont Street Houston 77033-1399 D289 H Garfield Elementary School 10301 Hartsook Street Houston 77034-3596 D291 V Westbury Baptist Church 10425 Hillcroft Street Houston 77096-4798 D292 H R. W. Dick"DowlingMiddleSchool" 14000 Stancliff Street Houston 77035-3399 D293 H Andy Anderson Elementary School 5727 Ludington Boulevard Houston 77035-3399	
0283VWolfe Elementary School-Addicks Campus502 Addicks Howell RoadHouston77079-23970284HBonham Elementary School8302 Braes River DriveHouston77074-42990285HJ. P. Cornelius Elementary School7475 Westover StreetHouston77087-61130286HWindsor Village Elementary School14440 Polo StreetHouston77085-33990287HWillow Meadows Baptist Church4300 West Bellfort StreetHouston77035-36020288HReagan Webb Mading Elementary School8511 Crestmont StreetHouston77033-13990289HGarfield Elementary School10301 Hartsook StreetHouston77034-35960291VWestbury Baptist Church10425 Hillcroft StreetHouston77096-47980292HR. W. Dick"DowlingMiddleSchool"14000 Stancliff StreetHouston77045-53990293HAndy Anderson Elementary School5727 Ludington BoulevardHouston77035-4399	-
0284 H Bonham Elementary School 8302 Braes River Drive Houston 77074-4299 0285 H J. P. Cornelius Elementary School 7475 Westover Street Houston 77087-6113 0286 H Windsor Village Elementary School 14440 Polo Street Houston 77085-3399 0287 H Willow Meadows Baptist Church 4300 West Bellfort Street Houston 77035-3602 0288 H Reagan Webb Mading Elementary School 8511 Crestmont Street Houston 77034-3596 0289 H Garfield Elementary School 10301 Hartsook Street Houston 77096-4798 0291 V Westbury Baptist Church 10425 Hillcroft Street Houston 77045-5399 0292 H R. W. Dick"DowlingMiddleSchool" 14000 Stancliff Street Houston 77035-4399 0293 H Andy Anderson Elementary School 5727 Ludington Boulevard Houston 77035-4399	
0285 H J. P. Cornelius Elementary School 7475 Westover Street Houston 77087-6113 0286 H Windsor Village Elementary School 14440 Polo Street Houston 77085-3399 0287 H Willow Meadows Baptist Church 4300 West Bellfort Street Houston 77035-3602 0288 H Reagan Webb Mading Elementary School 8511 Crestmont Street Houston 77033-1399 0289 H Garfield Elementary School 10301 Hartsook Street Houston 77034-3596 0291 V Westbury Baptist Church 10425 Hillcroft Street Houston 77096-4798 0292 H R. W. Dick"DowlingMiddleSchool" 14000 Stancliff Street Houston 77045-5399 0293 H Andy Anderson Elementary School 5727 Ludington Boulevard Houston 77035-4399	
0286 H Windsor Village Elementary School 14440 Polo Street Houston 77085-3399 0287 H Willow Meadows Baptist Church 4300 West Bellfort Street Houston 77035-3602 0288 H Reagan Webb Mading Elementary School 8511 Crestmont Street Houston 77033-1399 0289 H Garfield Elementary School 10301 Hartsook Street Houston 77034-3596 0291 V Westbury Baptist Church 10425 Hillcroft Street Houston 77096-4798 0292 H R. W. Dick"DowlingMiddleSchool" 14000 Stancliff Street Houston 77045-5399 0293 H Andy Anderson Elementary School 5727 Ludington Boulevard Houston 77035-4399	
0287HWillow Meadows Baptist Church4300 West Bellfort StreetHouston77035-36020288HReagan Webb Mading Elementary School8511 Crestmont StreetHouston77033-13990289HGarfield Elementary School10301 Hartsook StreetHouston77034-35960291VWestbury Baptist Church10425 Hillcroft StreetHouston77096-47980292HR. W. Dick"DowlingMiddleSchool"14000 Stancliff StreetHouston77045-53990293HAndy Anderson Elementary School5727 Ludington BoulevardHouston77035-4399	
0288HReagan Webb Mading Elementary School8511 Crestmont StreetHouston77033-13990289HGarfield Elementary School10301 Hartsook StreetHouston77034-35960291VWestbury Baptist Church10425 Hillcroft StreetHouston77096-47980292HR. W. Dick"DowlingMiddleSchool"14000 Stancliff StreetHouston77045-53990293HAndy Anderson Elementary School5727 Ludington BoulevardHouston77035-4399	
0289HGarfield Elementary School10301 Hartsook StreetHouston77034-35960291VWestbury Baptist Church10425 Hillcroft StreetHouston77096-47980292HR. W. Dick"DowlingMiddleSchool"14000 Stancliff StreetHouston77045-53990293HAndy Anderson Elementary School5727 Ludington BoulevardHouston77035-4399	
0291VWestbury Baptist Church10425 Hillcroft StreetHouston77096-47980292HR. W. Dick"DowlingMiddleSchool"14000 Stancliff StreetHouston77045-53990293HAndy Anderson Elementary School5727 Ludington BoulevardHouston77035-4399	
0292HR. W. Dick"DowlingMiddleSchool"14000 Stancliff StreetHouston77045-53990293HAndy Anderson Elementary School5727 Ludington BoulevardHouston77035-4399	
0293 H Andy Anderson Elementary School 5727 Ludington Boulevard Houston 77035-4399	
10294 H Andrew Carnedie Vanduard High School 10401 Scott Street Houston 77051-3708	
0295 H Greater Lighthouse Church of God in Christ 4514 Knoxville Street Houston 77051-2662	
0296 H Lansdale Park - Community Center 8201 Roos Road Houston 77036-6313	
0297 H Sharpstown Park - Community Center 6600 Harbor Town Drive Houston 77036-4052	
0298 H Waldo Emerson Elementary School 9533 Skyline Drive Houston 77063-5215	
0299 V Landrum Middle School 2202 Ridgecrest Drive Houston 77055-1212	
0300 V Hancock Elementary School 13801 Schroeder Road Houston 77070-3628	
0302 V Pearl Rucker Elementary School 5201 Vinett Street Houston 77017-4958	
0303 H The VossWood 815 South Voss Road Houston 77057-1031	
0304 H Herod Elementary School 5627 Jason Street Houston 77096-2110	
0305 V Wolfe Elementary School-Addicks Campus 502 Addicks Howell Road Houston 77079-2397	
0306 H Clear Lake High School Ninth Grade Center 2903 Falcon Pass Dr Houston 77062-4701	1
0308 H Courtyard by Marriott Houston Hobby 9190 Gulf Freeway Houston 77017-	
0309 V Rummel Creek Elementary School 625 Brittmore Road Houston 77079-6199	
0310 V Clay Road Baptist Church 9151 Clay Road Houston 77080-1695	5
0311 H Ed White Elementary School 9001 Triola Lane Houston 77036-6199	9
0312 V Briarmeadow Clubhouse 3203 Freshmeadows Drive Houston 77063-6231	1
0313 V Briarmeadow Clubhouse 3203 Freshmeadows Drive Houston 77063-6231	1
0314 V Carverdale Park Community Center 9920 Porto Rico Road Houston 77041-7536	
0315 V Westbury Baptist Church 10425 Hillcroft Street Houston 77096-4798	8
0316 H Pilgrim Lutheran Church - Church Narthex 8601 Chimney Rock Road Houston 77096-1399	9
0317 V Pilgrim Lutheran Church - Church Narthex 8601 Chimney Rock Road Houston 77096-1399	9
0318 H Hobby Elementary School 4021 Woodmont Drive Houston 77045-3515	5
0319 H Petersen Elementary School 14404 Waterloo Drive Houston 77045-6620	0
0320 H Woodland Lodge No. 1157 8337 Sweetwater Lane Houston 77037-3615	5
0321 H Melrose Park Community Center 1001 Canino Road Houston 77076	
0322 H Laguna Townhomes Clubhouse 5911 West Sunforest Drive Houston 77092-2201	1
0323 V Delmar Stadium Fieldhouse 2020 Mangum Road Houston 77092-8530	0
0324 H Durham Elementary School 4803 Brinkman Street Houston 77018-2021	1
0325 H Harris County Courthouse Annex No. 31 7300 North Shepherd Drive Houston 77091-2437	7
0326 H DeChaumes Elementary School 155 Cooper Road Houston 77076-2541	1
0327 H Wesley Elementary School 800 Dillard Street Houston 77091-2302	2

0328	Н	St. Frances Cabrini Catholic Community - Parish Hall	10727 Hartsook Street	Houston	77034-3597
0329	Н	W. I. Stevenson Middle School	9595 Winkler Drive	Houston	77017-5921
0330	V	Hollibrook Elementary School	3602 Hollister Street	Houston	77080-1899
0331	V	Harris County Courthouse Annex 44	1310 Prairie Street 16th Floor	Houston	77002-
0332	٧	Landrum Middle School	2202 Ridgecrest Drive	Houston	77055-1212
0334	Н	Hotel Marquis & Suites (formerly Quality Inn)	6115 Will Clayton Parkway	Humble	77338-8127
0335	Н	Braeburn Elementary School	7707 Rampart Street	Houston	77081-7105
0336	Н	Residence Garage	1301 Vernage Road	Houston	77047-3237
0337	V	Windsor Village Elementary School	14440 Polo Street	Houston	77085-3399
0338	Н	Alexander Elementary School	8500 Brookwulf Drive	Houston	77072-3837
0339	Н	Looscan Elementary School	3800 Robertson Street	Houston	77009-4997
0340	Н	Good Shepherd Episcopal Church	2929 Woodland Hills Drive	Kingwood	77339-1496
0341	Н	Burbank Elementary School	216 Tidwell Road	Houston	77022-2046
0342	V	Harvest Time Church	17770 Imperial Valley Drive	Houston	77060-6100
0343	Н	Houston Gulf Coast Building & Construction Trade Council	2704 Sutherland Street	Houston	77023-5399
0344	Н	Greater Love Baptist Church - Educational Building	6113 Jensen Drive at Caplin Street	Houston	77026-1114
0345	Н	Sylvan Rodriguez Jr. Elementary School	5858 Chimney Rock Road	Houston	77081-2715
0346	V	Cimarron Elementary School (Galena Park ISD)	816 Cimarron Street	Houston	77015-4308
0347	V	I. B. E. W. 66 Building	4345 Allen Genoa Road	Pasadena	77504-2999
0349	V	Piper's Meadow Community Center	15920 Pipers View Drive	Webster	77598-2550
0350	٧	Stella Link Branch Library	7405 Stella Link Road	Houston	77025
0351	Н	Pine Forest Elementary School	19702 West Lake Houston Parkway	Humble	77346-2000
0353	V	Knights of Columbus Hall - Council #5077	5309 Oates Road	Houston	77013-2850
0354	V	Cimarron Elementary School (Galena Park ISD)	816 Cimarron Street	Houston	77015-4308
0355	Н	James H. Law Elementary School	12401 South Coast Drive	Houston	77047-2736
0356	V	Paul Revere Middle School	10502 Briar Forest Drive	Houston	77042-2338
0357	Н	Hidden Hollow Elementary School	4104 Appalachian Trail	Kingwood	77339
0358	V	San Jacinto Girl Scouts-Imperial Valley Service Center	15800 Imperial Valley Drive	Houston	77060-4146
0359	Н	Betty Roberts Best Elementary School	10000 Centre Parkway	Houston	77036-8200
0360	Н	Residence Inn by Marriott	2939 Westpark Drive	Houston	77005
0361	V	Roberts Elementary School	6000 Greenbriar Street	Houston	77030-1143
0362	V	Wolfe Elementary School-Addicks Campus	502 Addicks Howell Road	Houston	77079-2397
0363	V	Hotel Marquis & Suites (formerly Quality Inn)	6115 Will Clayton Parkway	Humble	77338-8127
0364	٧	Carverdale Park Community Center	9920 Porto Rico Road	Houston	77041-7536
0365	Н	St. Pius X High School	811 West Donovan Street	Houston	77091-5699
0367	Н	B. T. Washington High School	119 East 39th Street at Yale Street	Houston	77018-6599
0368	V	Cimarron Elementary School (Galena Park ISD)	816 Cimarron Street	Houston	77015-4308
0369	V	Woodland Park Community Center	212 Parkview Street at Houston Avenue	Houston	77009
0371	Н	Tabernacle of Praise	8814 Tidwell Road at Mesa Road	Houston	77078-3316
0372	V	Welch Middle School	11544 South Gessner Drive	Houston	77071-2297
0373	V	St. Francis of Assisi Church	5102 Dabney Street	Houston	77026-3015
0374	Н	Knights of Columbus Hall - Council #5077	5309 Oates Road	Houston	77013-2850
0375	V	Cimarron Elementary School (Galena Park ISD)	816 Cimarron Street	Houston	77015-4308
0376	V	Knights of Columbus Hall - Council #5077	5309 Oates Road	Houston	77013-2850
0379	Н	Our Lady of Mt. Carmel Catholic School	6703 Whitefriars Drive	Houston	77087-6599
0380	Н	Deussen Park Senior Center	12303 Sonnier Drive	Houston	77044-7208
0381	V	Cimarron Elementary School (Galena Park ISD)	816 Cimarron Street	Houston	77015-4308

0382	V	Cimarron Elementary School (Galena Park ISD)	816 Cimarron Street	Houston	77015-4308
0383	Н	Carverdale Park Community Center	9920 Porto Rico Road	Houston	77041-7536
0384	Н	Welch Middle School	11544 South Gessner Drive	Houston	77071-2297
0385	V	Frostwood Elementary School	12214 Memorial Drive	Houston	77024
0389	Н	University Of Houston - University Center	4800 Calhoun Road - Entrance #1	Houston	77004-2610
0390	Н	Wheeler Avenue Baptist Church - Fellowship Hall	3826 Wheeler Avenue	Houston	77004-2604
0391	Н	City of Houston Fire Station No. 72	17401 Saturn Drive	Houston	77058-2298
0392	Н	Rhoades Elementary School	4103 Brisbane Street	Houston	77047-1797
0393	Н	Clear Lake Church of the Nazarene	14310 Galveston Road	Webster	77598-1835
0395	Н	Ashford Elementary School	1815 Shannon Valley Drive	Houston	77077-4998
0396	Н	William E. Rogers Elementary School	10550 J. L. Reaux Drive	Houston	77016-2899
0397	V	Hotel Marquis & Suites (formerly Quality Inn)	6115 Will Clayton Parkway	Humble	77338-8127
0398	V	Carverdale Park Community Center	9920 Porto Rico Road	Houston	77041-7536
0399	V	San Jacinto Girl Scouts-Imperial Valley Service Center	15800 Imperial Valley Drive	Houston	77060-4146
0400	V	Parkway Place	1321 Park Bayou Drive	Houston	77077-1507
0401	H	Lakewood Park - Community Center	8811 Feland Street	Houston	77028-2016
0402	Н	Cullen Missionary Baptist Church	13233 Cullen Boulevard	Houston	77047-3745
0403	Н	Westbury Baptist Church	10425 Hillcroft Street	Houston	77096-4798
0406	Н	Kashmere Gardens Elementary School	4901 Lockwood Drive	Houston	77026-2942
0407	Н	John Knox Presbyterian Church	2525 Gessner Road	Houston	77080-3800
0408	v	San Jacinto Girl Scouts-Imperial Valley Service Center	15800 Imperial Valley Drive	Houston	77060-4146
0409	v	San Jacinto Girl Scouts-Imperial Valley Service Center	15800 Imperial Valley Drive	Houston	77060-4146
0410	v	Harvest Time Church	17770 Imperial Valley Drive	Houston	77060-6100
0411	v	Shady Lane Park Community Center	10220 Shady Lane	Houston	77093
0411	Н	Greater Mt. Lebanon Baptist Church	2324 Lockwood Drive	Houston	77020-4513
0412	V	Cimarron Elementary School (Galena Park ISD)	816 Cimarron Street	Houston	77015-4308
0416	Н	Piper's Meadow Community Center	15920 Pipers View Drive	Webster	77598-2550
0417	Н	Stuchbery Elementary School	11210 Hughes Road		77089-4636
0417	Н	Beverly Hills Community Center	10201 Kingspoint Road	Houston	77075
0410	V	The Hilton Southwest	6780 Southwest Freeway	Houston	77074-2187
0422	H	Codwell Elementary School	5225 Tavenor Lane	Houston	77048-2625
0423	Н	San Jacinto Girl Scouts-Imperial Valley Service Center			77060-4146
0423	V	Freed Park Clubhouse	15800 Imperial Valley Drive	Houston Houston	77055-5200
0425	Н	Braeburn Glen Civic Club-Clubhouse	6818 Shadyvilla Lane 9505 Braeburn Glen Boulevard	Houston	77074-2407
0426	Н		8330 Triola Lane	Houston	77036-6396
0427	Н	Sharpstown Middle School Calvary Korean Baptist Church	8600 Beechnut Street	Houston	77036-6734
0427	V	· ·			77099-4909
	-	Holub Middle School	9515 South Dairy Ashford Street	Houston	
0429	٧	Betty Roberts Best Elementary School	10000 Centre Parkway	Houston	77036-8200
0430	Н	Jane Long Middle School	6501 Bellaire Boulevard	Houston	77074-6499
0431	Н	Benavidez Elementary School	6262 Gulfton Drive	Houston	77081-2306
0432	Н	Pilgrim Academy	6302 Skyline Dr	Houston	77057
0433	Н	Piney Point Elementary School	8921 Pagewood Lane	Houston	77063-5543
0434	Н	Hampton Inn Galleria	4500 Post Oak Parkway	Houston	77027-3419
0435	Н	T. H. Rogers Middle School - Elementary Art Room	5840 San Felipe Street	Houston	77057-3090 77056-3605
0436 0437	H H	Grady Middle School	5215 San Felipe Street	Houston Houston	77079-6399
0437	V	Nottingham Elementary School	570 Nottingham Oaks Trail 14230 Memorial Drive		77079-0399
U#30	٧	Meadow Wood Elementary School	17230 Wellional Dilve	เาบนอเบก	11000-0121

0439	Н	Bendwood Elementary School	12750 Kimberley Lane	Houston	77024
0441	V	Spring Branch Elementary School	1700 Campbell Road	Houston	77080-7404
0442	٧	Hancock Elementary School	13801 Schroeder Road	Houston	77070-3628
0443	٧	Harris County Courthouse Annex No. 35	1721 Pech Road	Houston	77055-3308
0444	Н	Spring Woods Middle School	Hammerly)	Houston	77080-6498
0445	V	Westwood Elementary School	2100 Shadowdale Drive at Tiger Trail	Houston	77043-2698
0446	V	Delmar Stadium Fieldhouse	2020 Mangum Road	Houston	77092-8530
0447	٧	Lovett Elementary School	8814 South Rice Avenue	Houston	77096-2622
0448	Н	Black Middle School	1575 Chantilly Lane	Houston	77018-4197
0449	٧	San Jacinto Girl Scouts-Imperial Valley Service Center	15800 Imperial Valley Drive	Houston	77060-4146
0450	Н	Josie Ruth Smith Academy	5815 West Little York Road	Houston	77091-1199
0451	V	Hancock Elementary School	13801 Schroeder Road	Houston	77070-3628
0453	V	Andy Anderson Elementary School	5727 Ludington Boulevard	Houston	77035-4399
0454	V	William E. Rogers Elementary School	10550 J. L. Reaux Drive	Houston	77016-2899
0455	Н	Isaacs Elementary School	3830 Pickfair Street	Houston	77026-3968
0458	Н	South Post Oak Baptist Church	13535 South Post Oak Road	Houston	77045-4007
0459	Н	Kingwood Christian Church	3910 West Lake Houston Parkway	Kingwood	77339
0460	V	Cimarron Elementary School (Galena Park ISD)	816 Cimarron Street	Houston	77015-4308
0461	Н	Parkway Place	1321 Park Bayou Drive	Houston	77077-1507
0462	Н	Kate Bell Elementary School	12323 Shaftsbury Drive	Houston	77031-3199
0463	Н	Jean and Betty Schmalz Elementary School	18605 Greenland Way	Houston	77084-3887
0465	V	San Jacinto Girl Scouts-Imperial Valley Service Center	15800 Imperial Valley Drive	Houston	77060-4146
0466	V	San Jacinto Girl Scouts-Imperial Valley Service Center	15800 Imperial Valley Drive	Houston	77060-4146
0467	V	Eisenhower Senior High School	7922 Antoine Drive	Houston	77088-4398
0468	V	Hancock Elementary School	13801 Schroeder Road	Houston	77070-3628
0469	Н	Kingwood United Methodist Church	1799 Woodland Hills Drive	Kingwood	77339-1402
0472	V	Roberts Elementary School	6000 Greenbriar Street	Houston	77030-1143
0473	Н	Clear Lake Presbyterian Church	1511 El Dorado Boulevard	Houston	77062
0474	V	Stuchbery Elementary School	11210 Hughes Road	Houston	77089-4636
0475	Н	Scarsdale Civic Association Building	12127 Teaneck Drive	Houston	77089-6432
0476	Н	Frazier Elementary School (Pasadena I.S.D.)	10503 Hughes Road	Houston	77089-4530
0478	Н	Hancock Elementary School	13801 Schroeder Road	Houston	77070-3628
0481	V	Hancock Elementary School	13801 Schroeder Road	Houston	77070-3628
0483	Н	Thornwood Elementary School	14400 Fern Drive	Houston	77079-5599
0484	V	Hancock Elementary School	13801 Schroeder Road	Houston	77070-3628
0485	V	Hancock Elementary School	13801 Schroeder Road	Houston	77070-3628
0486	V	Hancock Elementary School	13801 Schroeder Road	Houston	77070-3628
0487	Н	Alief Middle School	4415 Cook Road	Houston	77072-1104
0488	Н	Holub Middle School	9515 South Dairy Ashford Street	Houston	77099-4909
0489	Н	Crystal Falls Apartments	10950 Westbrae Parkway	Houston	77031-3800
0490	Н	Westland Y.M.C.A.	10402 Fondren Road	Houston	77096-4515
0491	Н	St. Michael's Catholic Church - Activities Building	1801 Sage Road	Houston	77056-3598
0492	Н	Paul Revere Middle School	10502 Briar Forest Drive	Houston	77042-2338
0493	Н	Askew Elementary School	11200 Wood Lodge Drive at Hayes Road	Houston	77077-4237
0494	Н	Northwest Intermediate School	2625 West Mount Houston Road	Houston	77038-3434
0496	V	Eisenhower Senior High School	7922 Antoine Drive	Houston	77088-4398
0497	V	V. F. W. Post 9187	6105 East Mount Houston Road	Houston	77050-5509

0498	V	Carverdale Park Community Center	9920 Porto Rico Road	Houston	77041-7536
0499	V	Briargrove Park Property Owners' Association Building	2301 Seagler Road	Houston	77042-2997
0500	٧	San Jacinto Girl Scouts-Imperial Valley Service Center	15800 Imperial Valley Drive	Houston	77060-4146
0501	V	First Baptist Church - Heights - Fellowship Hall	201 East 9th Street at Harvard Street	Houston	77007-1601
0503	V	Alief Middle School	4415 Cook Road	Houston	77072-1104
0504	V	Ashford Elementary School	1815 Shannon Valley Drive	Houston	77077-4998
0505	Н	Wainwright Elementary School	5330 Milwee Street	Houston	77092-6655
0506	V	Welch Middle School	11544 South Gessner Drive	Houston	77071-2297
0507	Н	Margaret Collins Elementary School	9829 Town Park Drive	Houston	77036-2315
0508	Н	Chancellor Elementary School	4350 Boone Road	Houston	77072-1999
0509	V	Wolfe Elementary School-Addicks Campus	502 Addicks Howell Road	Houston	77079-2397
0510	Н	Tarrytowne Estates	1815 Enclave Parkway	Houston	77077-3671
0512	V	Carverdale Park Community Center	9920 Porto Rico Road	Houston	77041-7536
0513	V	Hancock Elementary School	13801 Schroeder Road	Houston	77070-3628
0516	٧	Hancock Elementary School	13801 Schroeder Road	Houston	77070-3628
0517	V	Wolfe Elementary School-Addicks Campus	502 Addicks Howell Road	Houston	77079-2397
0518	V	Carverdale Park Community Center	9920 Porto Rico Road	Houston	77041-7536
0519	V	Hancock Elementary School	13801 Schroeder Road	Houston	77070-3628
0520	V	San Jacinto Girl Scouts-Imperial Valley Service Center	15800 Imperial Valley Drive	Houston	77060-4146
0521	V	Jean and Betty Schmalz Elementary School	18605 Greenland Way	Houston	77084-3887
0522	V	Wolfe Elementary School-Addicks Campus	502 Addicks Howell Road	Houston	77079-2397
0523	٧	Wolfe Elementary School-Addicks Campus	502 Addicks Howell Road	Houston	77079-2397
0524	V	Holub Middle School	9515 South Dairy Ashford Street	Houston	77099-4909
0525	Н	Milne Elementary School	7800 Portal Drive	Houston	77071-2147
0526	Н	Raul Yzaguirre School for Success - Tejano Center	2950 Broadway Boulevard	Houston	77017-1794
0527	V	Pearl Rucker Elementary School	5201 Vinett Street	Houston	
0528	V	Clinton Park Community Center	200 Mississippi Street	Houston	77029
0530	Н	Fire Station No. 20	6902 Navigation Boulevard	Houston	77011-1455
0536	Н	Laura Welch Bush Elementary School	9100 Blackhawk Boulevard	Houston	77075
0538	Н	Yellowstone Baptist Church	5154 Idaho Street	Houston	77021-4415
0539	V	Sylvan Rodriguez Jr. Elementary School	5858 Chimney Rock Road	Houston	77081-2715
0540	Н	Judson Robinson Junior Community Center	2020 Hermann Drive	Houston	77004-7322
0541	Н	Fiesta Mart, Inc	8130 Kirby Drive	Houston	77054
0542	Н	St Luke First Missionary Baptist Worship Center	3225 W Orem Drive	Houston	77045
0543	V	Roosevelt Elementary School	6700 Fulton Street	Houston	77022-5499
0544	Н	Ross Elementary School	2819 Bay Street	Houston	77026
0545	V	Frazier Elementary School (Pasadena I.S.D.)	10503 Hughes Road	Houston	77089-4530
0546	V	Pilgrim Academy	6302 Skyline Dr	Houston	77057
0547	V	Wolfe Elementary School-Addicks Campus	502 Addicks Howell Road	Houston	77079-2397
0548	V	Hancock Elementary School	13801 Schroeder Road	Houston	77070-3628
0550	V	San Jacinto Girl Scouts-Imperial Valley Service Center	15800 Imperial Valley Drive	Houston	77060-4146
0551	٧	Hancock Elementary School	13801 Schroeder Road	Houston	77070-3628
0553	٧	Carverdale Park Community Center	9920 Porto Rico Road	Houston	77041-7536
0554	Н	Braeswood Assembly of God	10611 Fondren Road	Houston	77096-5497
0555	Н	Westbrae Court Retirement Community	10680 Westbrae Parkway	Houston	77031-2448
0556	Н	Cummings Elementary School	10455 South Kirkwood Road	Houston	77099-5018
0557	Н	Youngblood Intermediate School	8410 Dairy View Lane	Houston	77072-3977

0550	17	Hoffin Flamenton, School	2202 Comptt Doord	Haunton	77000 4006
0558 0559	V V	Heflin Elementary School	3303 Synott Road	Houston	77082-4926
0560	V	Hastings Senior High School	4410 Cook Road	Houston	77072-1105
0562		Charles Eliot Elementary School	6411 Laredo Street	Houston	77020-4930
	Н	Greater Mt. Nebo Baptist Church	5005 Liberty Road	Houston	77026-5217
0563	Н	Harris County Public Library - Kingwood Branch	4102 Rustic Woods Drive	Humble	77345-1350
0564	Н	South Union Church of Christ	7427 Ardmore Street at Holly Hall Street	Houston	77054
0565	Н	Judy Bush Elementary School	9730 Stroud Drive	Houston	77036-5105
0566	Н	Sneed Elementary School	9855 Pagewood Lane	Houston	77042
0567	Н	The Hilton Southwest	6780 Southwest Freeway	Houston	77074-2187
0568	Н	J. F. Ward Elementary School	1440 Bouldercrest Drive	Houston	77062-2247
0569	Н	St. George Place Elementary School	5430 Hidalgo Street	Houston	77056-6211
0570	V	Residence Inn by Marriott	2939 Westpark Drive	Houston	77005
0571	Н	Scarborough Elementary School	3021 Little York Road	Houston	77093-3599
0572	V	Piney Point Elementary School	8921 Pagewood Lane	Houston	77063-5543
0573	Н	Gloryland Baptist Church	7440 Coffee Street	Houston	77033-3456
0574	V	New Mount Carmel Baptist Church	4301 Weaver Road	Houston	77016
0576	Н	St. Paul's Missionary Baptist Church	2516 Paul Quinn Street	Houston	77091-4712
0577	Н	Harris County Courthouse Annex No. 35	1721 Pech Road	Houston	77055-3308
0578	H	Candlelight Park Community Center	1520 Candlelight Lane	Houston	77018
0579	Н	Rittenhouse Baptist Church	513 West Rittenhouse Road	Houston	77091
0580	Н	New Mount Calvary Baptist Church	4711 Kelley Street	Houston	77026-1637
0581	Н	Bethany Baptist Church - Fellowship Hall	7402 Homestead Road	Houston	77028-3027
0582	V	Little Union Missionary Baptist Church	6609 Letcher Drive	Houston	77028
0583	Н	Chatham Elementary School	8110 Bertwood Street	Houston	77016-6002
0584	Н	V. F. W. Post 9187	6105 East Mount Houston Road	Houston	77050-5509
0585	٧	Tabernacle of Praise	8814 Tidwell Road at Mesa Road	Houston	77078-3316
0586	V	Hotel Marquis & Suites (formerly Quality Inn)	6115 Will Clayton Parkway	Humble	77338-8127
0587	V	Hotel Marquis & Suites (formerly Quality Inn)	6115 Will Clayton Parkway	Humble	77338-8127
0589	V	Jean and Betty Schmalz Elementary School	18605 Greenland Way	Houston	77084-3887
0590	Н	Bear Branch Community Center	3215 Cedar Knolls Drive	Houston	77339-2405
0591	Н	Bill Worsham Elementary School	3007 Hartwick Road	Houston	77093-1219
0592	V	Hancock Elementary School	13801 Schroeder Road	Houston	77070-3628
0593	V	Eisenhower Senior High School	7922 Antoine Drive	Houston	77088-4398
0594	Н	Eisenhower Senior High School	7922 Antoine Drive	Houston	77088-4398
0595	V	Northwest Intermediate School	2625 West Mount Houston Road	Houston	77038-3434
0596	V	San Jacinto Girl Scouts-Imperial Valley Service Center	15800 Imperial Valley Drive	Houston	77060-4146
0597	V	Holub Middle School	9515 South Dairy Ashford Street	Houston	77099-4909
0598	V	Forest Cove Community Center	1025 Marina Drive	Humble	77347
0599	V	Forest Cove Community Center	1025 Marina Drive	Humble	77347
0600	V	Heflin Elementary School	3303 Synott Road	Houston	77082-4926
0603	V	Wolfe Elementary School-Addicks Campus	502 Addicks Howell Road	Houston	77079-2397
0604	V	East Campus Huffman Intermediate School	24403 East Lake Houston Parkway	Huffman	77336
0605	V	Cimarron Elementary School (Galena Park ISD)	816 Cimarron Street	Houston	77015-4308
0606	Н	McDade Elementary School	5815 Hirsch Road	Houston	77026-1599
0607	Н	Albert Thomas Jr. High School	5655 Selinsky Street	Houston	77048-1864
0608	V	San Jacinto Girl Scouts-Imperial Valley Service Center	15800 Imperial Valley Drive	Houston	77060-4146
0610	Н	Hollibrook Elementary School	3602 Hollister Street	Houston	77080-1899

0611	Н	Shadydale Elementary School	5905 Tidwell Road	Houston	77016-4799
0612	Н	Creekwood Middle School	3603 West Lake Houston Parkway	Kingwood	77339-5216
0613	٧	Eisenhower Senior High School	7922 Antoine Drive	Houston	77088-4398
0614	V	Hancock Elementary School	13801 Schroeder Road	Houston	77070-3628
0615	V	Hancock Elementary School	13801 Schroeder Road	Houston	77070-3628
0617	V	Wolfe Elementary School-Addicks Campus	502 Addicks Howell Road	Houston	77079-2397
0618	V	Wolfe Elementary School-Addicks Campus	502 Addicks Howell Road	Houston	77079-2397
0620	Н	Hastings Senior High School	4410 Cook Road	Houston	77072-1105
0621	V	John Knox Presbyterian Church	2525 Gessner Road	Houston	77080-3800
0622	٧	Carverdale Park Community Center	9920 Porto Rico Road	Houston	77041-7536
0623	V	Hancock Elementary School	13801 Schroeder Road	Houston	77070-3628
0625	V	Ashford Elementary School	1815 Shannon Valley Drive	Houston	77077-4998
0626	Н	Christ the Servant Lutheran Church	2400 Wilcrest Drive	Houston	77042-2736
0627	V	Cummings Elementary School	10455 South Kirkwood Road	Houston	77099-5018
0628	V	Eisenhower Senior High School	7922 Antoine Drive	Houston	77088-4398
0629	V	San Jacinto Girl Scouts-Imperial Valley Service Center	15800 Imperial Valley Drive	Houston	77060-4146
0630	V	Cullen Missionary Baptist Church	13233 Cullen Boulevard	Houston	77047-3745
0632	٧	Judson Robinson Junior Community Center	2020 Hermann Drive	Houston	77004-7322
0635	Н	Elm Grove Elementary School	2815 Clear Ridge Drive	Kingwood	77339
0637	Н	William Booth Garden Apartments	808 Frawley Street	Houston	77009
0638	٧	Foerster Elementary School	14200 Fonmeadow Drive	Houston	77035-5218
0640	V	Carverdale Park Community Center	9920 Porto Rico Road	Houston	77041-7536
0641	V	Hancock Elementary School	13801 Schroeder Road	Houston	77070-3628
0642	V	Carverdale Park Community Center	9920 Porto Rico Road	Houston	77041-7536
0643	V	Wolfe Elementary School-Addicks Campus	502 Addicks Howell Road	Houston	77079-2397
0644	V	Wolfe Elementary School-Addicks Campus	502 Addicks Howell Road	Houston	77079-2397
0645	Н	Stonehenge Clubhouse	12800 Briar Forest Drive	Houston	77077-2245
0646	V	Holub Middle School	9515 South Dairy Ashford Street	Houston	77099-4909
0647	V	Holub Middle School	9515 South Dairy Ashford Street	Houston	77099-4909
0649	V	Holub Middle School	9515 South Dairy Ashford Street	Houston	77099-4909
0650	V	Wolfe Elementary School-Addicks Campus	502 Addicks Howell Road	Houston	77079-2397
0651	V	Carverdale Park Community Center	9920 Porto Rico Road	Houston	77041-7536
0652	Н	Chelsea Towne Apartments	8800 Westplace Drive	Houston	77071-2234
0653	V	South Post Oak Baptist Church	13535 South Post Oak Road	Houston	77045-4007
0654	٧	Frazier Elementary School (Pasadena I.S.D.)	10503 Hughes Road	Houston	77089-4530
0655	٧	Piper's Meadow Community Center	15920 Pipers View Drive	Webster	77598-2550
0656	٧	V. F. W. Post 9187	6105 East Mount Houston Road	Houston	77050-5509
0657	V	San Jacinto Girl Scouts-Imperial Valley Service Center	15800 Imperial Valley Drive	Houston	77060-4146
0658	V	Pine Forest Elementary School	19702 West Lake Houston Parkway	Humble	77346-2000
0659	V	Pine Forest Elementary School	19702 West Lake Houston Parkway	Humble	77346-2000
0660	V	San Jacinto Girl Scouts-Imperial Valley Service Center	15800 Imperial Valley Drive	Houston	77060-4146
0661	V	Carverdale Park Community Center	9920 Porto Rico Road	Houston	77041-7536
0663	Н	Square Dance Center - Annex	3622 Golf Drive	Houston	77018-5215
0666	V	Delmar Stadium Fieldhouse	2020 Mangum Road	Houston	77092-8530
0667	V V	Carverdale Park Community Center	9920 Porto Rico Road	Houston Houston	77041-7536 77070-3628
0668 0669	V V	Hancock Elementary School	13801 Schroeder Road		
0009	V	Hancock Elementary School	13801 Schroeder Road	Houston	77070-3628

0070		Daniel Classification Orbital	0000 Farred Ocades D.:	16:	77045 4400
0670	Н	Deerwood Elementary School	2920 Forest Garden Drive	· · · · · · · · · · · · · · · · · · ·	77345-1409
0671	V	Carverdale Park Community Center	9920 Porto Rico Road	Houston	77041-7536
0672 0674	V V	Hancock Elementary School	13801 Schroeder Road	Houston	77070-3628
	-	Pine Forest Elementary School	19702 West Lake Houston Parkway	Humble	77346-2000
0675	V	Crockett Elementary School	2112 Crockett Street	Houston	77007-3923
0676	V	William Booth Garden Apartments	808 Frawley Street	Houston	77009
0677	V	Rittenhouse Baptist Church	513 West Rittenhouse Road	Houston	77091
0678	Н	Spring Branch Elementary School	1700 Campbell Road	Houston	77080-7404
0680	V	Historic Oaks of Allen Parkway Village - Community Building	1600 Allen Parkway	Houston	77019-2800
0681	V	Historic Oaks of Allen Parkway Village - Community Building	1600 Allen Parkway	Houston	77019-2800
0683	V	Rittenhouse Baptist Church	513 West Rittenhouse Road	Houston	77091
0684	V	St. Michael's Catholic Church - Activities Building	1801 Sage Road	Houston	77056-3598
0685	V	Westbury Baptist Church	10425 Hillcroft Street	Houston	77096-4798
0686	V	Piney Point Elementary School	8921 Pagewood Lane	Houston	77063-5543
0689	Н	Korean Christian Church of Houston	10410 Clay Road Enter Shadowdale side	Houston	77041-8752
0693	V	Braeswood Assembly of God	10611 Fondren Road	Houston	77096-5497
0694	٧	Harris County Courthouse Annex No. 35	1721 Pech Road	Houston	77055-3308
0697	V	Eisenhower Senior High School	7922 Antoine Drive	Houston	77088-4398
0698	V	San Jacinto Girl Scouts-Imperial Valley Service Center	15800 Imperial Valley Drive	Houston	77060-4146
0699	Н	Rosemont Assisted Living Community of Clear Lake	14101 Bay Pointe Court	Houston	77062-8107
0701	V	Carverdale Park Community Center	9920 Porto Rico Road	Houston	77041-7536
0702	Н	Church of the Living God, Temple #1	2110 East Crosstimbers Street	Houston	77093
0705	V	Hotel Marquis & Suites (formerly Quality Inn)	6115 Will Clayton Parkway	Humble	77338-8127
0706	Н	Meadow Wood Elementary School	14230 Memorial Drive	Houston	77099-6721
0707	V	Harris County Courthouse Annex No. 35	1721 Pech Road	Houston	77055-3308
0709	V	Carverdale Park Community Center	9920 Porto Rico Road	Houston	77041-7536
0710	V	St. Theresa Catholic Church-Community Center	6622 Haskell Street enter Rodrigo St	Houston	77007-2097
0711	Н	Westside High School	14201 Briar Forest Drive	Houston	77077-1806
0713	V	Carverdale Park Community Center	9920 Porto Rico Road	Houston	77041-7536
0714	V	Shady Lane Park Community Center	10220 Shady Lane	Houston	77093
0715	Н	Aviation Department - Ellington Field - Building 510	Old Galveston Road (Hwy 3)	Houston	77205-0106
0717	V	San Jacinto Girl Scouts-Imperial Valley Service Center	15800 Imperial Valley Drive	Houston	77060-4146
0718	Н	North Pointe Elementary School	3200 Almond Creek Drive	Houston	77059-2812
0719	V	Cimarron Elementary School (Galena Park ISD)	816 Cimarron Street	Houston	77015-4308
0720	V	Wolfe Elementary School-Addicks Campus	502 Addicks Howell Road	Houston	77079-2397
0721	Н	Brookwood Elementary School	16850 Middlebrook Drive	Houston	77059
0722	Н	Mt. Moriah Missionary Baptist Church	15500 Vandalia Way	Houston	77053-2128
0723	Н	Eiland Elementary School	6700 North Klein Circle Drive	Houston	77088-1500
0724	V	Brookwood Elementary School	16850 Middlebrook Drive	Houston	77059
0725	V	Cimarron Elementary School (Galena Park ISD)	816 Cimarron Street	Houston	77015-4308
0727	V	Askew Elementary School	11200 Wood Lodge Drive at Hayes Road	Houston	77077-4237
0728	Н	G. H. Whitcomb Elementary School	900 Reseda Drive	Houston	77062-5107
0730	V	St Martin's Episcopal Church	717 Sage Rd	Houston	77056
0731	V	McNamara Elementary School	8714 McAvoy Drive	Houston	77074-7308
0732	Н	Clear Lake City Church of Christ	938 El Dorado Boulevard	Houston	77062-4020
0734	V	Carverdale Park Community Center	9920 Porto Rico Road	Houston	77041-7536
0736	V	Jefferson Davis High School	1101 Quitman Street	Houston	77009-7815

0738	V	Harvest Time Church	17770 Imperial Valley Drive	Houston	77060-6100
0740	v	Cimarron Elementary School (Galena Park ISD)	816 Cimarron Street	Houston	77015-4308
0741	V	St. Theresa Catholic Church-Community Center	6622 Haskell Street enter Rodrigo St	Houston	77007-2097
0744	H	Clear Lake Intermediate School	15545 El Camino Real	Houston	77062-5794
0745	Н	Clear Lake City Recreation Center - Pavilion	16511 Diana Lane	Houston	77062-5796
0746	V	City of Houston Fire Station No. 72	17401 Saturn Drive	Houston	77058-2298
0747	v	Hotel Marguis & Suites (formerly Quality Inn)	6115 Will Clayton Parkway	Humble	77338-8127
0748	H	Space Center Intermediate School	17400 Saturn Lane	Houston	77058
0749	V	Glenbrook United Methodist Church	8635 Glen Valley Drive	Houston	77061-2339
0750	v	Space Center Intermediate School	17400 Saturn Lane	Houston	77058
0751	v	Wolfe Elementary School-Addicks Campus	502 Addicks Howell Road	Houston	77079-2397
0754	v	Greater Love Baptist Church - Educational Building	6113 Jensen Drive at Caplin Street	Houston	77026-1114
0755	H	Genoa Staff Development Center	12900 Almeda Genoa Road at Palmhill St		77034-4636
0757	V	San Jacinto Girl Scouts-Imperial Valley Service Center	15800 Imperial Valley Drive	Houston	77060-4146
0758	H	Shadow Forest Elementary School	2300 Mills Branch Drive	Kingwood	
0760	Н	Riverwood Middle School	2910 High Valley Drive	· · ·	77345-1852
0761	V	Freed Park Clubhouse	6818 Shadyvilla Lane	Houston	77055-5200
0762	v	Freeman Elementary School	2323 Theta Street	Houston	77034-1250
0763	H	Freeway Manor Baptist Church	2300 Rodney Street	Houston	77034
0764	V	Pine Forest Elementary School	19702 West Lake Houston Parkway	Humble	77346-2000
0765	Н	Heflin Elementary School	3303 Synott Road	Houston	77082-4926
0766	V	J. P. Cornelius Elementary School	7475 Westover Street	Houston	77087-6113
0767	V	Hotel Marquis & Suites (formerly Quality Inn)	6115 Will Clayton Parkway	Humble	77338-8127
0769	٧	Northshore Friends Church	1013 Maxey Road	Houston	77015-4809
0771	V	Wolfe Elementary School-Addicks Campus	502 Addicks Howell Road	Houston	77079-2397
0772	V	Parkway Place	1321 Park Bayou Drive	Houston	77077-1507
0773	V	Alexander Elementary School	8500 Brookwulf Drive	Houston	77072-3837
0774	V	Frazier Elementary School (Pasadena I.S.D.)	10503 Hughes Road	Houston	77089-4530
0775	V	Church of the Living God, Temple #1	2110 East Crosstimbers Street	Houston	77093
0776	V	Hotel Marquis & Suites (formerly Quality Inn)	6115 Will Clayton Parkway	Humble	77338-8127
0778	V	Roosevelt Elementary School	6700 Fulton Street	Houston	77022-5499
0779	H	Hardy Street Senior Citizens Center	11901 West Hardy Road	Houston	77076-1220
0780	V	San Jacinto Girl Scouts-Imperial Valley Service Center	15800 Imperial Valley Drive	Houston	77060-4146
0781	Н	Notre Dame Catholic Church-Parish Hall	7720 Boone Road	Houston	77072-3595
0782	V	Piper's Meadow Community Center	15920 Pipers View Drive	Webster	77598-2550
0784	Н	Greater Parkhill Church of God in Christ	7809 Winship Street at Carothers Street	Houston	77028-2441
0787	V	DeChaumes Elementary School	155 Cooper Road	Houston	77076-2541
0788	V	Bonham Elementary School	8302 Braes River Drive	Houston	77074-4299
0789	V	Robert Louis Stevenson Elementary School	5410 Cornish Street	Houston	77007-1810
0790	V	Cimarron Elementary School (Galena Park ISD)	816 Cimarron Street	Houston	77015-4308
0791	V	Pearl Rucker Elementary School	5201 Vinett Street	Houston	77017-4958
0793	Н	I. B. E. W. 66 Building	4345 Allen Genoa Road	Pasadena	77504-3799
0794	Н	Harvest Time Church	17770 Imperial Valley Drive	Houston	77060-6100
0795	V	DeChaumes Elementary School	155 Cooper Road	Houston	77076-2541
0797	V	Knights of Columbus Hall - Council #5077	5309 Oates Road	Houston	77013-2850
0798	V	Garden Villas United Methodist Church - Jordan Memorial Hall	7155 Ashburn Street	Houston	77061-2611
0800	V	Carverdale Park Community Center	9920 Porto Rico Road	Houston	77041-7536

0801	Н	Residence	7762 Red Robin Lane	Houston	77075-2925
0802	V	Montrose Branch Houston Public Library	4100 Montrose Boulevard	Houston	77006-4938
0803	٧	Carverdale Park Community Center	9920 Porto Rico Road	Houston	77041-7536
0804	٧	Jean and Betty Schmalz Elementary School	18605 Greenland Way	Houston	77084-3887
0805	V	Hancock Elementary School	13801 Schroeder Road	Houston	77070-3628
0806	٧	Knights of Columbus Hall - Council #5077	5309 Oates Road	Houston	77013-2850
0807	V	Sneed Elementary School	9855 Pagewood Lane	Houston	77042
8080	٧	Randalls Mid Town	2225 Louisiana Street	Houston	77002-8625
0809	Н	Delmar Stadium Fieldhouse	2020 Mangum Road	Houston	77092-8530
0810	Н	Port Houston Elementary School	1800 McCarty Street	Houston	77029-3797
0811	V	Charles Eliot Elementary School	6411 Laredo Street	Houston	77020-4930
0812	٧	St. Francis of Assisi Church	5102 Dabney Street	Houston	77026-3015
0813	V	Wolfe Elementary School-Addicks Campus	502 Addicks Howell Road	Houston	77079-2397
0814	V	Heflin Elementary School	3303 Synott Road	Houston	77082-4926
0815	V	Garden Villas United Methodist Church - Jordan Memorial Hall	7155 Ashburn Street	Houston	77061-2611
0816	V	St. Francis of Assisi Church	5102 Dabney Street	Houston	77026-3015
0817	V	Harvest Time Church	17770 Imperial Valley Drive	Houston	77060-6100
0818	٧	Knights of Columbus Hall - Council #5077	5309 Oates Road	Houston	77013-2850
0819	V	Kolter Elementary School	9710 Runnymeade Drive	Houston	77096-4220
0820	٧	Garden Villas United Methodist Church - Jordan Memorial Hall	7155 Ashburn Street	Houston	77061-2611
0821	Н	Northshore Friends Church	1013 Maxey Road	Houston	77015-4809
0822	Н	Alcott Elementary School	5859 Bellfort Street	Houston	77033-2199
0823	V	Hancock Elementary School	13801 Schroeder Road	Houston	77070-3628
0824	V	Cimarron Elementary School (Galena Park ISD)	816 Cimarron Street	Houston	77015-4308
0825	V	Garden Villas United Methodist Church - Jordan Memorial Hall	7155 Ashburn Street	Houston	77061-2611
0826	V	Braeburn Elementary School	7707 Rampart Street	Houston	77081-7105
0827	Н	Cloverleaf Elementary School	1035 Frankie Street	Houston	77015-5180
0828	V	Hancock Elementary School	13801 Schroeder Road	Houston	77070-3628
0829	٧	Bonham Elementary School	8302 Braes River Drive	Houston	77074-4299
0830	V	Roberts Elementary School	6000 Greenbriar Street	Houston	77030-1143
0831	V	Garden Villas United Methodist Church - Jordan Memorial Hall	7155 Ashburn Street	Houston	77061-2611
0833	V	William Booth Garden Apartments	808 Frawley Street	Houston	77009
0835	V	Braeburn Elementary School	7707 Rampart Street	Houston	77081-7105
0836	٧	McNamara Elementary School	8714 McAvoy Drive	Houston	77074-7308
0837	V	Roberts Elementary School	6000 Greenbriar Street	Houston	77030-1143
0838	V	Clinton Park Community Center	200 Mississippi Street	Houston	77029
0839	V	Piney Point Elementary School	8921 Pagewood Lane	Houston	77063-5543
0840	V	North Belt Baptist Church	7534 Old North Belt Drive	Humble	77396-4106
0841	V	Hancock Elementary School	13801 Schroeder Road	Houston	77070-3628
0842	Н	Burnett Elementary School	11825 Teaneck Drive	Houston	77089
0844	V	Jefferson Davis High School	1101 Quitman Street	Houston	77009-7815
0845	V	Piper's Meadow Community Center	15920 Pipers View Drive	Webster	77598-2550
0846	V	Ross Elementary School	2819 Bay Street	Houston	77026
0847	V	Hotel Marquis & Suites (formerly Quality Inn)	6115 Will Clayton Parkway	Humble	77338-8127
0848	٧	Eisenhower Senior High School	7922 Antoine Drive	Houston	77088-4398
0849	Н	J. C. Mitchell Elementary School	10900 Gulfdale Drive	Houston	77075-4608
0850	V	Glenbrook United Methodist Church	8635 Glen Valley Drive	Houston	77061-2339

0852	V	Payne Chapel A. M. E. Church	2701 Lee Street	Houston	77026-6924
0854	Н	Tuffly Park Recreation Center	3200 Russell Street	Houston	77026-4728
0856	V	Settegast Park Community Center	3000 Garrow Street	Houston	77003
0857	V	Clinton Park Community Center	200 Mississippi Street	Houston	77029
0858	V	Greater Lighthouse Church of God in Christ	4514 Knoxville Street	Houston	77051-2662
0859	V	Eiland Elementary School	6700 North Klein Circle Drive	Houston	77088-1500
0860	V	Clinton Park Community Center	200 Mississippi Street	Houston	77029
0861	V	Eisenhower Senior High School	7922 Antoine Drive	Houston	77088-4398
0862	V	Clinton Park Community Center	200 Mississippi Street	Houston	77029
0863	V	Greater Lighthouse Church of God in Christ	4514 Knoxville Street	Houston	77051-2662
0864	V	Eisenhower Senior High School	7922 Antoine Drive	Houston	77088-4398
0865	V	Atherton Elementary School	2011 Solo Street	Houston	77020-4298
0866	V	Woodland Park Community Center	212 Parkview Street at Houston Avenue	Houston	77009
0867	V	Woodland Park Community Center	212 Parkview Street at Houston Avenue	Houston	77009
0868	V	Eisenhower Senior High School	7922 Antoine Drive	Houston	77088-4398
0869	V	Westland Y.M.C.A.	10402 Fondren Road	Houston	77096-4515
0870	V	Eisenhower Senior High School	7922 Antoine Drive	Houston	77088-4398
0871	٧	University Of Houston - University Center	4800 Calhoun Road - Entrance #1	Houston	77004-2610
0872	V	Woodland Acres Elementary School	12936 Sarah Lane	Houston	77015-6396
0873	V	Eisenhower Senior High School	7922 Antoine Drive	Houston	77088-4398

	REQUEST FOR COUNCIL ACT	TION			
SUBJECT: Ordinance rescheduling period January 6, 2008 through January 6		Category	Page 1 of 1		Agenda Item
FROM (Department or other point Mayor's Of		Origination Date: November 19, 2006 NOV 2 8 20			nda Date:
DIRECTOR'S SIGNATURE:	tein	Council Distri	ict affec All	ted:	!
For additional information contact Marty Stein, Agenda Director 713-247-3195		Date and iden authorizing C			
RECOMMENDATION: Adopt ordinance establishing ex January 6, 2008 through January		jular meeting s	schedule	for t	he period
Amount and Source of funding:	N/A		F	&A B	Budget:
EXPLANATION:	**************************************			****	
City Council regularly meets weekly in two sessions, one on Tuesday afternoon and one on Wednesday morning, unless Council adopts specific exceptions to the schedule. Proposed exceptions include consolidated (one-day) meetings during weeks with City holidays or other special events, and six break weeks, during which Council will not meet. Unless otherwise noted, all meetings begin at 9:00 a.m. Consolidated/Special Meetings: Wednesday, January 2, 2008, 11 a.m. Post-inauguration meeting required by City Charter New Year's Day holiday (approved by ORD. 2006-1163) Wednesday, January 23, 2008 Memorial Day holiday (Mon., Jan. 21) Wednesday, May 28, 2008 Memorial Day holiday (Mon., May 26) Independence Day holiday (Fri., July 4) Wednesday, September 3, 2008 Labor Day holiday (Mon., Sept. 1) Wednesday, November 5, 2008 Election Day (Tues., Nov. 4) Wednesday, November 12, 2008 Veteran's Day holiday (Jan. 1, 2009)					
No Council Meetings (postpone	ed to following week):				
Week of March 17-21, 2008 Week of May 19-23, 2008 Week of July 14-18, 2008 Week of September 8-12, 2008 Week of November 24-28, 2008 Week of December 22-26, 2008	Spring Office Work Wee Budget Review Week Summer Office Work We Fall Office Work Week Thanksgiving Holiday We Winter Holiday Week	eek eek			
<u> </u>	REQUIRED AUTHORIZATI				
	Other Authorization:	Other Autho	orization:		

REQUIRED AUTHORIZATION

Other Authorization:

Other Authorization:

F&A Director:

TO: Mayor via City Secretary

REQUEST FOR COUNCIL ACTION HCD07-204

-		07	- ReedRo	ad II
SUBJECT: An ordinance authorizing a First Amendment to the Loar Agreement between the City of Houston and SSFP Reed Road V LI Federal HOME funds to assist in the development of a 180-unit affo senior housing apartment complex.	P using #		Page 1 of 2	Agenda Item # #25
FROM (Department or other point of origin): Richard S. Celli Director, Housing and Community Development Department	Origination 11/15		Agenda Da	ate: 2 8 2007
DIRECTOR'S SIGNATURE: Left JCM	Council Dis	strict affect	:ted: Ada Edwar	ds
	Date and id Council act			authorizing
RECOMMENDATION: (Summary) The Department recommends approval of an ordinance authorizin between the City of Houston and SSFP Reed Road V LP to increas Loan.				
Amount of Funding: No Additional City Funds Required.			F&A Bud	get:
SOURCE OF FUNDING [] General Fund [] Grant [] Other (Specify)	t Fund	[]	Enterprise	Fund
the City of Houston and SSFP Reed Road V LP, (Borrower). Reed partnership (Owner), under a loan agreement between Borrower and construction of the Mariposa at Reed Road Apartment complex. Subhas requested a revision to the Loan Agreement. Therefore, the Departo the City Loan Agreement. The City's loan, to assist in the development unchanged. Due to increased costs, the Borrower has reque amount of the Senior Loan be increased from \$9,000,000 to \$14,662, \$6,875,000 for the permanent loan. The Mariposa at Reed Road Project was awarded a tax-credit command Community Affairs, from which \$11,927,719 in equity proceeds we national tax-credit syndicator, will purchase the tax credits. Additional and J.P. Morgan Chase bank.	d Owner wind obsequent to provide a contract of the provided to increase of the contract of th	Ill use the City Cour uests apporoject in ease the construct	City fund noil approv roval of a f the amour allowable ion loan ar as Departi llo Housin	s to assist in the val, the Borrower First Amendment of \$4,250,000 original principand \$6,771,000 to ment of Housing Capital LLC, a
The apartments will be located, in District "D" on an 14.52-acre tract, 77051. Housing will be targeted to low-income seniors earning less The PBL will have an interest rate of 0% with a term of twenty (20)	than 50%,	and 60%	of area m	edian income.
Chase in the amount of \$5,519,000 will be used to assist in funding t (PBL) will have an interest rate of 0% with a term of 20 years. The period so long as the Borrower complies with the terms and condition full compliance with HUD regulations and the City of Houston's loan aglien on the subject property. The City Land Use Restriction Agreementien. The affordability period will be 20 years.	his project. PBL will be as of the loa greement.	The City forgiven an agreem The City r	Performan at the en nent, and to note will be	nce Based Loan d of the 20-year the property is in secured by a 2 ^{nc}
The key principal of Reed Road Senior Residential L.P. is Stuart B. S		ager.		
F&A Director: Other Authorization:	ON	Other Au	thorizatio	n:

Date 11/15/07	Subject: An ordinance authorizing a First Amendment to the Loan Agreement between the City of Houston and SSFP Reed Road V LP using Federal HOME funds to assist in the development of a 180-unit affordable senior housing apartment complex.	Originator's Initials	Page <u>2</u> of <u>2</u>
----------------------	--	--------------------------	------------------------------

Sources of Funds:

 General Partner Capital:
 \$ 1,378,011

 City of Houston Loan:
 4,250,000

 JP Morgan Chase:
 6,875,000

 Tax Credit Equity:
 11,927,719

 **TOTAL:
 \$24,430,730

Uses of Funds:

 Land:
 \$ 1,414,641

 Soft Costs:
 8,260,043

 Hard Costs:
 14,756,046

 TOTAL:
 \$24,430,730

The Project is consistent with the City's Consolidated Plan to provide affordable housing for low-Income seniors.

On February 22, 2007, HCDD presented, to the Housing and Community Development Committee, the total project cost at \$22,074,730.00 and voted to forward the project to Council for consideration, with recommendation.

On June 13, 2007, HCDD presented the total project cost at \$23,074,730 and voted to forward the project to Council for consideration, with recommendation.

On November 13, 2007, HCDD presented this First Amendment request to the Housing and Community Development Committee, and the request was passed on to Council for consideration.

The Department recommends approval of a First Amendment to the Loan Agreement between the City of Houston and SSFP Reed Road V L.P.

RC, DS, db

cc: Mayor's Office
City Secretary
Legal Department
City Controller

그				
REQUEST FOR COU		ΓΙΟΝ	-	
TO: Mayor via City Secretary SUBJECT: An Ordinance Approving And Authorizing A	RCA#	Category #	Page 1 of 1	Agenda Item#
Between The City Of Houston And Clarence A. West, Attorn		Category #	1 age 1 01_1	Agenda Hem#
For Legal Services To Include Representation of the City In Co				4.0
With Access Line Reviews of Certain Telecommunications Pro	oviders		<u> </u>	Agenda Date
	ROM: (Department or other point of origin): Origination Date			
Legal Department		11/16	107	NOV 2 8 200
DIRECTOR'S SIGNATURE:				
I many			46.	
			ALL	
For additional information contact: Melba T. Pourteau Phone: (713) 437-6709		Date and identification of prior authorizi Council Action:		
RECOMMENDATION: (Summary)				
Adopt an ordinance approving a contract between the 0	Tity of Ho	uston and Cla	ronco Λ \No	st Attornov of
Law, for legal services to include representation of the				
Comcast Phone, Time Warner Telecom, Verizon, CBeyo				
Amount of Funding:			F & A Budget:	
\$175,000. SOURCE OF FUNDING: General Fund (1000)				
SPECIFIC EXPLANATION:				
The proposed ordinance approves a legal service	es contra	ct between	the City of	Houston and
Clarence A. West, Attorney at Law, for performa				
following Certificated Telecommunications Provider				
Local Government Code: Time Warner Cable and i				
now Time Warner Telecom, MCI and its success			nd Commun	nications and
Broadwing Communications now Level 3 Communic	ations, Ir	nc.		
The Texas Legislature enacted Chapter 283 of the				
a uniform system of compensation administered by				
municipal rights of way. The PUC grants statewide				
access line counts to the PUC and tender the				
appropriate municipality quarterly. Chapter 283 and	the Put	Rules prov	ide for perior	dic municipai
review of each CTP's access line payments.				
The City Attorney recommends that Clarence A. W	est Atto	mey at I aw	represent th	e City in this
matter. Mr. West has successfully represented th		•		•
substantial collections of access line underpayments		Similar TCVI	CW3 OI OII (s resulting in
Substantial concentions of access line underpayments	, .			
The Director of the City's Finance and Administration	n Departr	ment concurs	s in this recor	mmendation
2	. –			·····oridatiosis
			•	
REQUIRED AUTH	IORIZAT	ION		

F&A Director: F&A 011.A Rev. 5/11/98

REQUEST FOR COUNCIL AC	ΓΙΟΝ					
TO: Mayor via City Secretary RCA # SUBJECT:	Category #	Dago 1 of 1	Agondo Tto			
An Ordinance Approving And Authorizing A Legal Services	Category #	Page 1 of <u>1</u>	Agenda Item#			
Contract Between The City Of Houston And Smyser Kaplan &			1111			
			44			
Veselka, L.L.P.	A : : : : : : : : : : : : : : : : : : :					
FROM: (Department or other point of origin):	Origination Da	Agenda Date				
Legal Department	11/19	/07	NOV 2 8 200			
DIRECTOR'S SIGNATURE:		-	:			
	Council Districts affected:					
NS /	ALL					
For additional information contact:	Data and identi	fination of maior				
	Council Action	fication of prior	authorizing			
Randy Pourteau Phone: (713) 247-1479 or	Council Action	•				
Tom Allen Phone: (713) 247-2069						
RECOMMENDATION: (Summary)						
Adopt an ordinance approving a legal services contract bety	ween the City	of Houston	and Smyser			
Kaplan & Veselka, L.L.P. relating to prosecution of and de	efense again	st claims in	three courts			
relating to enforcement of the City's sign ordinance both						
jurisdiction	Oity a	6/	ad torritorial			
	h	TO CA TO J. J.				
Amount of Funding:		F &A Budget:				
\$225,000.						
SOURCE OF FUNDING: General Fund (1000)						
SPECIFIC EXPLANATION:	4					
The proposed ordinance approves a legal services contract be		ly of Houston	and Smyser			
Kaplan Veselka, L.L.P. for representation of the City in the followin	g litigation:					
Civil Action No. H-07-02944; RTM Media, LLC v. City of Houston; In	n the United State	es District Court	for the Southern			
District of Texas;						
Cause No. 906556; Do Thanh Tran and Ana Alexia Tran vs. City of How	uston; In the Harr	is County Civil (Court at Law No.			
4, Harris County Texas;		11/4				
Cause No. 2007-66446; City of Houston vs. Do Thanh Tran, et al.; In the	e 333rd District (Court of Harris C	ounty, Texas;			
RTM filed suit in Federal Court, bringing a constitutional challenge	to the City's S	Sign Ordinanc	e and seeking			
injunctive relief.						
The Tran litigation is related to a new billboard, erected by Coasta	al Signs ("Coas	stal") on prope	erty owned by			
Do Thanh Tran and Ana Alexia Tran (the "Trans") on Banning nea						
or a sign permit. City inspectors red-tagged the structure and issue			U			
against the City in County Civil Court at Law Number Four (Caus						
by the City, and on the same day, the City filed suit against the Ti						
Court (Cause # 2007-66446), complaining of (among other thing						
building permit and a violation of applicable building line restriction	s, and seeking	g temporary a	nd permanent			
injunctive relief.						
The Maximum contract amount for this agreement is \$225,000.00.						
The City Attorney recommends that Smyser Kaplan & Veselka, L.I	P. represent	the City in this	s matter. The			
Firm has many years' experience in litigating claims in bo						
representation of the City of Houston. The firm has experience in	i firet amandm	entiesure co	d has sovered			
attorneys who are well qualified to research the atypical legal issue		y inese disput	es.			
REQUIRED AUTHORIZAT	ION					
F&A Director:						
F&A 011.A Rev. 5/11/98						

Mayor via City Secretary

REQUEST FOR COUNCIL ACTION

TO: **SUBJECT:** Approval for Legal Counsel Fees associated with restructuring of the Page Agenda 1 of 1 Combined Utility System (CUS) Variable Bond Series 2004C debt from taxable Item # to tax-exempt status. FROM (Department or other point of origin): **Origination Date** Agenda Date NOV 2 8 2007 Department of Public Works and Engineering **DIRECTOR'S SIGNATURE:** Council District affected: Michael S. Marcotte . E. DEE ΑII Omule mos 11 For additional information contact: Date and identification of prior authorizing Council action: Phone: 713-837-0282 Susan Bandy, C.P.A., Ordinance 2004-300 Deputy Director RECOMMENDATION: (Summary) Pass an Ordinance approving Legal Services Engagement Letter Agreements with Andrews Kurth LLP and Fulbright & Jaworski L.L.P., allocating funds and authorizing supplemental funding Amount and Source of Funding: Not to exceed \$595,000 - Water & Sewer System Operating Fund No. 8300. \$160,000 - Andrews Kurth \$160,000 - Andrews Kurth \$115,000 - Fulbright & Jaworski \$160,000 - Fulbright & Jaworski \$320,000 - Supplemental allocation FY09 - FY12 \$275,000 – Initial allocation for FY08 Background of this transaction: In 2004, as part of the total debt restructuring of the Water and Sewer System debt, the CUS issued approximately \$725 million of taxable, variable rate bonds. These bonds were issued as taxable debt in order to comply with Federal tax law regulations that stipulate that a governmental entity can only refund tax-exempt bonds with another series of tax-exempt bonds one time prior to the first call date, usually ten years after issuance. All of the bonds refunded with the Series 2004C bonds had already used this one refunding opportunity. Therefore, in order to refund these bonds to complete the restructuring program, the Series 2004C bonds were issued as taxable, variable rate obligations, with the intent to convert these bonds to tax-exempt securities once the underlying bonds were redeemed. Approximately \$25 million of the Series 2004C bonds were converted to tax-exempt securities in December 2005. Approximately \$498 million of Series 2004C bonds are scheduled to convert to tax-exempt securities the first week of December 2007. The balance of the Series 2004C bonds (approximately \$200 million) will be converted to tax-exempt securities periodically over the next several years with the final conversion planned for 2012. The effect of this conversion is that the CUS interest on the converted Series 2004C bonds will reduce from a taxable rate, most recently 4.95%, to a tax-exempt rate, which in today's market would be approximately 3.45%.

Associated Legal Service Fees:

This Request for Council Action seeks approval of an allocation of \$275,000 to pay Legal Service Fees for the Bond Attorneys, Tax Attorneys and Disclosure Attorneys from Andrew Kurth LLP and Fulbright & Jaworski L.L.P. It also seeks authorization of supplemental funding for Andrews Kurth LLP in an amount not to exceed \$160,000 and supplemental funding for Fulbright & Jaworski L.L.P. in an amount not to exceed \$160,000.

20-CUIC#20SB16

MSM:SB:KB	c:	Marty	/ Stein,	Gary	/ Wood,	Velma	Laws	and	Mary	/ Mck	(eral

F&A Budget:

REQUIRED AUTHORIZATION

Other Authorization:

Other Authorization:

NDT

EV. 3/06

		·	
TO: Mayor via City Secretary	L ACTION		RCA#
SUBJECT: Ordinance amending Ordinance No. 2003-0529 to increase maximum contract amount for Deloitte & Touche LLP. (Contract No. 55019)	Category #	Page 1 of <u>1</u>	Agenda Item#
FROM: (Department or other point of origin):	Origination Da	ite	Agenda Date
Judy Gray Johnson, Director			
Finance & Administration Department	November 19, 2	2007	NOV 2 8 2007
DIRECTOR'S SIGNATURE:	Council Distric	ts affected:	
July Snay Shuson	All		
For additional information contact: Jim Locke	1	ification of prio	r authorizing Council
Phone: 713-837-9676	Action:	2002 0 1	
			ce No. 2003-0529 nance No. 2007-242
RECOMMENDATION: (Summary)			
Adopt ordinance amending Ordinance No. 2003-0529 to increase maxim	num contract ar	nount for the co	ontract with Deloitte &
Touche LLP for professional auditing services		TO A Design	-
Amount of Funding: \$1,795,000		F & A Budget:	
SOURCE OF FUNDING: [x] General Fund [] Grant Fun General Fund (1000)	d [] Enter	prise Fund [] Other (Specify)
SPECIFIC EXPLANATION:			
Council approved a contract with Deloitte & Touche LLP for profession term with two one-year options. The original contract amount was \$3,4 ordinance increasing the maximum contract amount by \$308,640. The Finance and Administration Department requests approval of an or \$1,795,000. The funding increase is based on the estimated scope of waldit. The actual scope of work may result in the funding increase be Services to be provided under the contract include:	39,097. On Feb ordinance to incovork required to	rease the maxing complete the f	num contract amount by
 Fiscal Year 2007 Financial Audit 	\$1,650	0.000	
Proposition 2 Calculation Review		5,000	
Review of Debt Issuance - Various		0,000	
With approval of the proposed amendment, the new maximum contract	amount will be	\$5,542,737.	
Attachment			
cc: Anthony Hall, Chief Administrative Officer Arturo Michel, City Attorney Marty Stein, Agenda Director Jim Locke, F&A Judy Gray Johnson, Director F&A			

	DEQUECT EQD COUNT	THE ACTION			
	REQUEST FOR COUNCIL ACTION TO: Mayor via City Secretary RCA# 7558				
	Subject: Formal Bids Received for Water Meter Instrumentation, Category #			Page 1 of 2	Agenda Item
	Calibration and Repair Services for the Public Works and Engineering 4				
	Department				110
	S29-L22611	İ			41
	FROM (Department or other point of origin):	Origination D) Nato	Agenda Date	<u>'</u>
	Calvin D. Wells	Origination L	ate	Agenua Date	lan.
	City Purchasing Agent	October 2	23. 2007	NOV	2 8 2007
	Finance and Administration Department				~ C L.OO1
100	DIRECTOR'S SIGNATURE	Council Distr	ict(s) affected		
×	Calleria Dalella	All			
-	For additional information contact:	Date and Idea	ntification of p	rior authorizir	ıg
THE REAL PROPERTY.	David Guernsey Phone: (713) 238-5241	Council Actio	n:		
	Ray DuRousseau Phone: (713) 247-1735				
	RECOMMENDATION: (Summary)				
	Approve an ordinance awarding a contract to Wingo Service	Company, Ir	nc. on its sol	e bid in an ar	nount not to
	exceed \$253,500.00 for water meter instrumentation, calibra	tion and repa	ir services f	or the Public	Works and
	Engineering Department.				
				F & A Budget	-
	Contract Award Amount: \$253,500.00			r & A Duuge	•
	John Ward / Wilder / Wilder Ward / Wilder / W				
	\$253,50 O .00 - W & S System Operating Fund (8300)	-11			
	, , , , , , , , , , , , , , , , , , , ,	MU	V(Z /	1/08/07	
	SPECIFIC EXPLANATION:				
	The City Purchasing Agent recommends that City Council				
	contract, with two one-year options to extend, for a total five-				
	sole bid in an amount not to exceed \$253,500.00 for war				
	services for the Public Works and Engineering Department		Purchasing A	Agent may te	rminate this
	contract at any time upon 30-days written notice to the contra	actor.			
	This was took as a district of the state of		01-1-57		- ,
	This project was advertised in accordance with the require				
	prospective bidders viewed the solicitation document on SP				
	Prospective bidders who inquired about the solicitation were				
	bid response. The prospective bidders contacted stated th	at they could	not meet a	ill of the requ	irements of
	the bid; therefore, they elected not to bid.				
	The second of work required the contractor to provide	مال میبهمترین	ion lobor	norto toolo	motoriolo
	The scope of work requires the contractor to provide				
	transportation, equipment, supplies and facilities necessary demand service to the surface water system. Furthermo				
	demand service to the surface water system. Furthermore demand service calibration checks or witness calibrations				
					•
	Housing meter installations. In addition, the contractor may be required to perform demand service flow test to fireservice lines using ultrasonic meters or other flow detection devices.				
	to meser vice intes using unitasonile meters of other now dete	CHOIT GEVICES	J.		
	M/WBE_Subcontracting:				
	This invitation to bid was issued as a goal-oriented contra	ct with a 7%	M/WRF na	articination le	vel Windo
	Service Company, Inc. has designated the below-named cor				
	derine Company, inc. has designated the below-hamed con	ilpariy as its	certified wi/v	VDL SUDCOM	actor.
	Name Type of Work	Dollar	Amount		
	Egar, nc. Test Equipment & Calibration		745.00		
1	Tool Equipment a dunification	Ψ . , ,	. 10.00		
-	This contract will be monitored by the Affirmative Action Divis	sion.			
Ó	The terms of the boundaries by the running to retain block				
	REQUIRED AUTHOR	IZATION	1	1 Da 1-29	O 6 NOT
ł			Other Author	rization:	1
	F&A Director: Other Authorization:	51112 =	VIII		/

Date:	Subject: Formal Bids Received for Water Meter Instrumentation,	Originator's	Page 2 of 2
10/23/2007	Calibration and Repair Services for the Public Works and	Initials	
	Engineering Department	DM	
	S29-L22611		

Estimated Spending Authority					
Department	FY2008	Out Years	Total		
Public Works &	\$67,500.00	\$186,000.00	\$253,500.00		
Engineering					

Buyer: Douglas Moore

REQUEST FOR COUNCIL ACTION					
TO: Mayor via City Secretary RCA# 7678					# 7678
Subject: Approve an Ordinan	ce Authorizing a First Amendm	ent to	Category #	Page 1 of 1	Agenda Item
Contract No. C55275 for Pu	mp, Submersible-Large Repair	Services for	4		1
the Public Works & Enginee					1/1/
LC-R-0739-027-13831-A1					40
FROM (Department or other po	int of origin):	Origination I	Date	Agenda Date	A
Calvin D. Wells					
City Purchasing Agent		November 05, 2007		NOV 2 8 2007	
Finance and Administration Department					
DIRECTOR'S SIGNATURE	1.00	Council Distr	ict(s) affected		
alling De	ULL	All			
For additional information conta	Date and Ide	ntification of p	orior authorizir	ıg	
David Guernsey Phone: (713) 238-5241		Council Action			
Ray DuRousseau Phone: (713) 247-1735 Ordinance No. 2003-802; passe			d 9/3/03		
RECOMMENDATION: (Summ	ary)				
Approve an ordinance authorizing a first amendment to the contract between the City of Houston and GHX					

Approve an ordinance authorizing a first amendment to the contract between the City of Houston and GHX Power Systems, Inc. (formerly known as Total Power Systems, Inc.), to extend the term from December 10, 2007 to December 9, 2008 for large submersible pump repair services for the Public Works & Engineering Department.

No Increase to the Maximum Contract Amount Required

F & A Budget

SPECIFIC EXPLANATION:

The City Purchasing Agent recommends that City Council approve an ordinance authorizing a first amendment to the contract between the City of Houston and GHX Power Systems, Inc. (formerly known as Total Power Systems, Inc.) to extend the term from December 10, 2007 to December 9, 2008 for large submersible pump repair services for the Public Works & Engineering Department. Under this contract, the contractor is required to repair electric motor and pump assemblies of submersible pumps ranging from 200-HP to 500-HP. Submersible pumps are used to pump wastewater at 400 lift stations and 41 treatment plants located throughout the City.

This contract was awarded on September 3, 2003 by Ordinance No. 2003-802 for a four-year term in the original amount of \$4,000,000.00. Expenditures as of October 26, 2007 totaled \$3,027,000.00. GHX Power Systems, Inc. has agreed to maintain the prices and all other terms and conditions as originally approved by City Council through the extended term.

The scope of work requires the contractor to provide all equipment, facilities, labor, materials, parts, supervision and transportation necessary to disassemble, inspect, rewind or recondition submersible pumps between 200 and 500 HP, and completely reassemble and test the units. The contractor will also be required to inspect all the components and clean all parts before rewinding or reconditioning the pumps. After all repairs are made, the contractors will be required to balance and test the rotors and impellers at their full voltage to ensure that the pump is performing at optimum level.

This contract was awarded with an 11% M/WBE participation goal and GHX Power Systems, Inc. is currently achieving the goal.

Buyer: Richard Morris

REQUIRED AUTHORIZATION

F&A Director:

Other Authorization:

Other Authorization:

Other Authorization:

Other Authorization:

Other Authorization:

Other Authorization:

	REQUEST FOR COUN	CIL ACTION			\$r
TO: Mayor via City Secretary			RCA	# 7680	
Subject: Approve an Ordinan	ce Authorizing a First Amendm	ent to	Category #	Page 1 of 1	Agenda Item
Contract No. C55274 for Pu	mp, Submersible-Large Repairs	s Services	4		
for the Public Works & Engir	neering Department				119
LC-R-0739-027-13831-A1					7/
FROM (Department or other po	int of origin):	Origination Date A		Agenda Date	
Calvin D. Wells				NOV 2 8 2007	
City Purchasing Agent		November 05, 2007		180 4	~ 0 ZUU/
Finance and Administration	Department				
DIRECTOR'S SIGNATURE	100	Council Dist	rict(s) affected		
Menno	Ville	All			
For additional information contact: Date and Identification of prior authorizing			ng		
David Guernsey	Phone: (713) 238-5241	Council Action:			
Ray DuRousseau	Ray DuRousseau Phone: (713) 247-1735 Ord. No. 2003-801, 9/03/07)7	
RECOMMENDATION: (Summ	ary)				
Approve an ordinance autho	rizing a first amendment to the	contract bew	een the City	of Houston a	nd Pumps of

Approve an ordinance authorizing a first amendment to the contract beween the City of Houston and Pumps of Houston, Inc., to extend the term of the contract from December 10, 2007 to December 9, 2008 for large submersible pump repair services for the Public Works & Engineering Department.

No Increase to the Maximum Contract Amount Required.

F & A Budget

SPECIFIC EXPLANATION:

The City Purchasing Agent recommends that City Council approve an ordinance authorizing a first amendment to the contract between the City of Houston and Pumps of Houston, Inc., to extend the term from December 10, 2007 to December 9, 2008 for submersible-large pump repair services for the Public Works & Engineering Department. Under this contract, the contractor is required to repair electric motors and pump assemblies of submersible pumps ranging from 30-HP to 200-HP. Submersible pumps are used to pump wastewater at 400 lift stations and 41 treatment plants located throughout the City.

This contract was awarded on September 3, 2003 by Ordinance No. 2003-801 for a four-year term in the original amount of \$3,000,000.00. Expenditures as of October 26, 2007 totaled \$753,318.00. Pumps of Houston, Inc. has agreed to maintain the prices and all other terms and conditions as originally approved by City Council through the extended term.

The scope of work requires the contractor to provide all equipment, facilities, labor, materials, parts, supervision and transportation necessary to disassemble, inspect, rewind or recondition submersible pumps of 30, 100, 125, and 200 HP, and completely reassemble and test the units. The contractor will also be required to inspect all the components and clean all parts before rewinding or reconditioning the pumps. After all repairs are made, the contractors will be required to balance and test the rotors and impellers at their full voltage to ensure that the pump is performing at optimum level.

This contract was awarded with an 11% M/WBE participation goal and the contractor is currently achieving 7.79%. Pumps of Houston, Inc. met with Affirmative Action Division and it was agreed that additional firms should be added to the contract. Pumps of Houston, Inc. has agreed to add Holcomb Environmental Waste Oil Service, Tex Star Bearings, J & M Machine Works, and Hardy Machine & Design, Inc. to provide large submersible repair services which will increase the M/WBE participation level. The Affirmative Action Division will continue to monitor this contract to ensure maximum M/WBE participation.

Buyer: Richard Morris

REQUIRED AUTHORIZATION 65 CDW 2911 NOT F&A Director: Other Authorization: The Authorization: C1190)

TO: Mayor via City Secretary	REQUEST FOR	COUNCIL ACTION		
SUBJECT: A professional services administration of the City's Civic Art Pro Department WBS No. K-000422-0001-1			Page 1 of 2	Agenda Item
FROM (Department or other point of o	origin):	Origination Date	I	Agenda Date NOV 2 8 2007
General Services Department		11-20-	-07	~gend NOV 2 8 2007
DIRECTOR'S SIGNATURE:	Stall	Council District(s)		
For additional information contact: /	13- 247-1814	Date and identifica Council action:	tion of prior a	uthorizing
RECOMMENDATION: Approve a profes of \$1,617,636.05 and allocate funds.	ssional services contra	act with the Houston Ar	ts Alliance, se	t a maximum contract amount
Amount and Source of Funding:				F & A Budget:
Maximum contract amount: \$1,617,63	36.05			
\$ 177,906.26 Fire Consolidated Constr \$ 470,175.24 W&S System Consolidated \$ 367,508.28 Police Consolidated Cons \$ 117,078.68 Public Library Consolidated \$ 252,457.72 Parks Consolidated Cons \$ 182,509.87 Public Health Consolidated \$ 1,567,636.05 Total Allocation (previous	ed Construction Fund struction Fund (4504) ed Construction Fund struction Fund (4502) ed Construction Fund	(4507) (4508)		
SPECIFIC EXPLANATION: The General Services Department recommends that City Council approve a seven-month professional services contract with the Houston Arts Alliance (HAA) for Civic Art administration services associated with CIP projects managed by the department. The proposed contract will expire on June 30, 2008 to coincide with the City's fiscal year. It is further recommended that City Council delegate authority to the director to approve supplemental allocations up to the maximum contract amount of \$1,617,636.05, which includes a contingency amount of \$50,000 to address emergency repairs, relocations, new civic art projects, or enhancements to existing Civic Art. PROJECT DESCRIPTION: In compliance with the City's Civic Art Ordinance, 1.75% of the appropriation for eligible CIP projects is appropriated for Civic Art Program purposes, including civic art and conservation projects. HAA will assist in selecting appropriate locations for art pieces and managing the projects, including: overseeing the artist selection panel, negotiating artist contracts where appropriate, purchasing art on behalf of the City, managing construction/installation, and closing out projects. HAA will also assess the City's art collection, propose restoration/conservation treatment of those pieces in need of professional treatment, oversee professional conservator selection, negotiate conservator contracts, and assist in closing out the projects.				
General Services Department:	REQUIRED AUT	HURIZATION		CUIC # 25MSCL02
General Gervices Department.	1	1		

Wendy Teas Heger, AIA
Chief of Design & Construction Division

Date SUBJECT: A professional services contract with the Houston Arts Alliance for Administration of the City's Civic Art Program on behalf of the General Services Department WBS No. K-000422-0001-1	Originator's Initials SI	Page 2 of 2
---	--------------------------------	----------------

The requested allocation will fund the following civic art and conservation projects:

PROJECT NAME	ADDRESS	DISTRICT	COST
Fire Station No. 8	1901 Milam		\$175,906.26
Water Museum	12121 N. Sam Houston Pkwy E	В	\$362,021.12
Sabine @ Memorial pump Station	105 Sabine	H	\$102,854.12
Mounted Police/Animal Services Facility	5005 Little York	В	\$205,018.15
Southeast Division Police Station	8300 Mykawa		\$158,340.13
Flores Branch Library	110North Milby	Н	\$74,988.87
Looscan Library	2510 Willowick	G	\$37,739.81
Kashmere Multi-Service Center	4802 Lockwood	В	\$49,529.94
Northeast Multi-Service Center, Tidwell Park	9720 Spaulding	В	\$89,529.93
Market Square Photos Conservation	301 Milam	l	\$18,500.00
Houston Conservation (Sculpture) Stude Park	1030 Stude	Н	\$30,500.00
Don Miguel Hidalgo Park Additional Conservation	7000 Avenue Q	1	\$27,500.00
Vaquero Conservation (Sculpture) Moody Park	3725 Fulton	Н	\$25,500.00
Neuhaus Fountain Conservation	1000 Bagby		\$16,257.72
Portable Trojan Bear Conservation, Hermann Park	Golf Course Drive	D	\$30,500.00
Dick Dowling (Sculpture) Additional Conservation	N. MacGregor Dr. @ N. MacGregor Way	D	\$60,500.00
Market Square Benches Conservation	301 Milam		\$15,000.00
Parks Collection Appraisal	Citywide	All	\$14,250.00
Aqua Profunda Est Quieta Conservation Wastewater Operations Testing Laboratory	10500 Bellaire	F	\$1,300.00
Jonah and the Whale Conservation	4014 Market St.	В	\$20,000.00
Axis Conservation West End Multi-Service Center	170 Heights	Н	\$17,500.00
		TOTAL	\$1,533,236.05

FUNDING SUMMARY:

\$ 29,400.00 Basic Services (civic art and conservation administration)

\$ 5,000.00 Reimbursable Expenses

\$1,533,236.05 Additional Services (for specific art projects listed above)

\$1,567,636.05 Total Allocation for Projects

\$ <u>50,000.00</u> Contingency

\$1,617,636.05 Total additional spending authority

M/WBE INFORMATION: The contract requires that HAA make a good faith effort to award subcontractors or supply agreements in at least 5% of the value of the contract to certified M/WBE firms.

IZD:WTH:JLN:SI:si

c: Issa Z. Dadoush, Wendy Teas Heger, Jacquelyn L. Nisby, Marty Stein, Joseph Kurian, Harold L. Hurtt Michael S. Marcotte, Phil Boriskie, Judy G. Johnson, Stephen L. Williams, Joe Turner, Dr. Rhea Brown Lawson, James Tillman IV, Project File

TO: Mayor via City Secretary REQUEST FOR	COUNCIL ACTION	N		
SUBJECT: A Professional City-wide Art Consulting Swith Houston Arts Alliance	ervices Contract	Page 1 of 1	Agenda Item	51
FROM (Department or other point of origin):	Origination Date		Agenda Date	
General Services Department	11-20-07		Agenda Date NOV 2	8 2007
DIRECTOR'S SIGNATURE: Ssa Z. Dadoush, P.E. Council District(s) affected: All				
For additional information contact:	Date and identific	ation of prio	r authorizing	
Jacquelyn L. Nisby Phone: 713-247-1814 Council action:				
RECOMMENDATION: Approve citywide art consulting services contract with the Houston Arts Alliance and allocate funds.				

SPECIFIC EXPLANATION: The General Services Department recommends that City Council approve a professional services contract with the Houston Arts Alliance (HAA) to administer citywide art related business for all departments.

F & A Budget:

PROJECT DESCRIPTION: HAA's responsibilities include reviewing and making recommendations regarding temporary exhibitions, art acquisitions and donated art; providing guidance on art-related issues; promoting programs to educate Houston's citizens and visitors about the City's art collection; cataloguing the City's art collection; and administering the deaccession policy.

FUNDING SUMMARY:

\$ 43,750.00 Basic Services

Amount and Source of Funding:

\$48,750.00 General Fund (1000)

- \$ 5,000.00 Reimbursable Expenses
- \$ 48,750.00 Total Allocation

M/WBE INFORMATION: The contract requires that HAA make a good faith effort to award subcontractors or supply agreements in at least 5% of the value of the contract to certified M/WBE firms.

IZD:WTH:JLN:SI:si

c: Marty Stein, Anna Russell, Joseph Kurian, File

REQUIRED	AUTHORIZATION	CUIC#25MSCL01
General Services Department:		
Wendy Heger		
Wendy Teas Heger, AIA		
Chief of Design & Construction Division		

TO: Mayor via City Secretary REQUEST FOR COUNCIL ACTION SUBJECT: Award Construction Manager at Risk Contract Page Agenda Gilbane Building Company 1 of 2 Item WBS No: C-000147-0002-4 Fire Station No. 37 Fire Station No. 90 WBS No: C-000065-0002-4 FROM (Department or other point of origin): Origination Date **Agenda Date** NOV 2 8 2007 11/13/07 General Services Department DIRECTOR'S SIGNATURE: Council Districts affected: A, C Issa Z. Dadoush, P. E. For additional information contact: Date and identification of prior authorizing Jacquelyn L. Nisby Phone: 713-247-1814 Council action: Motion No. 2007-0297; March 21, 2007 **RECOMMENDATION:** Award Construction Manager at Risk contract and appropriate funds for the project. F&A Budget: Amount and Source of Funding: \$132,275.00 Fire Consolidated Construction Fund (4500) SPECIFIC EXPLANATION: The General Services Department recommends that City Council award a Construction Manager at Risk Contract to Gilbane Building Company to provide pre-construction and construction phase services for Fire Station No. 37 and Fire Station No. 90. The requested appropriation will fund preconstruction phase services. City Council will be requested to appropriate funds for construction phase services and approve the Guaranteed Maximum Price (GMP) under a separate RCA. On March 21, 2007, City Council approved a Motion delegating authority to the director of the General Services Department (GSD) to determine which alternative project delivery method provides the best value for the City for the construction of Police, Fire, Parks, Solid Waste Management, Convention and Entertainment, Library, and Health Facilities. The director determined that the Construction Manager at Risk method provides the best value

for the City for this project because the contractor's input during design will produce more accurate budget estimates and enhance the quality of design.

On July 20, 2007 and July 27, 2007, GSD advertised a Request for Qualifications containing selection criteria that ranked the respondents on experience, technical approach and quality assurance program. Statements of Qualifications were due on August 9, 2007, and four firms responded. GSD evaluated the respondents and interviewed the four firms. Gilbane Building Company received the most points and offers the best value for the City based on the advertised criteria.

PROJECT LOCATIONS:

Fire Station No. 37

7026 Stella Link (532J)

Fire Station No. 90

16553 Park Row (447Y)

PROJECT DESCRIPTION: The construction manager will provide pre-construction services during the design phase, which include budgetary estimating, constructability and material selection. The scope of work consists of the followina:

Fire Station No. 37: construction of a new fire station, consisting of approximately 12,000 SF with three drivethru apparatus bays.

Fire Station No. 90: construction of a new fire station, consisting of approximately 13,000 SF with four drive-thru apparatus bays.

REQUIRED AUTHORIZATION

CUIC ID # 25CONS10

General Services Department:

Wendy Teas Heger, AIA

Houston Fire Department:

Phil Boriskie

Chief of Design & Construction Division

Chief

F&A 011.A REV. 3/94

Date
SUBJECT: Award Construction Manager at Risk Contract
Gilbane Building Company
Fire Station No. 37 WBS No: C-000147-0002-4
Fire Station No. 90 WBS No: C-000065-0002-4
Fire Station No. 90 WBS No: C-000065-0002-4

Both facilities will also contain maintenance and EMT areas, fueling island, living quarters, kitchen and lounge, exercise area, locker rooms and bathrooms in accordance with the Houston Fire Department Design Manual.

PROJECT DESCRIPTION CONTINUED: The project will utilize the Leadership in Energy & Environmental Design (LEED™) Green Building Rating System for New Construction & Major Renovations (LEED-NC) Version 2.2, developed by the U.S. Green Building Council, to improve occupant well-being, environmental performance and economic return of the facility. By incorporating appropriate LEED™ principals, the City of Houston will become a leader in energy efficient construction.

AWARD: It is recommended that City Council award a Construction Manager at Risk Contract to Gilbane Building Company and appropriate funds for pre-construction phase services.

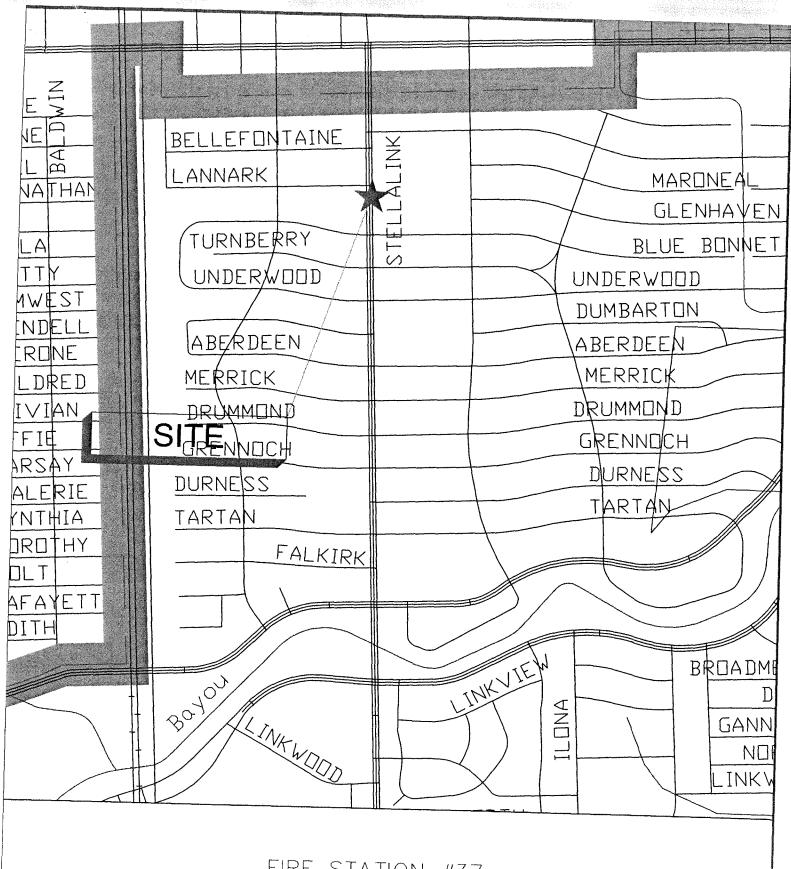
FUNDING SUMMARY:

\$ 132,275.00	Total Funding
\$ 2,275.00	Civic Art (1.75%)
\$ 130,000.00	Total Contract Services
\$ 30,000.00	* Termination Fee
	Reimbursable Expenses
\$ 30,000.00	Pre-Construction Phase Additional Services and
\$ 70,000.00	Pre-Construction

^{*} The contract provides for a Termination Fee to be paid to the construction manager if the City elects not to proceed with construction.

IZD:WTH:JLN:JBW:mg

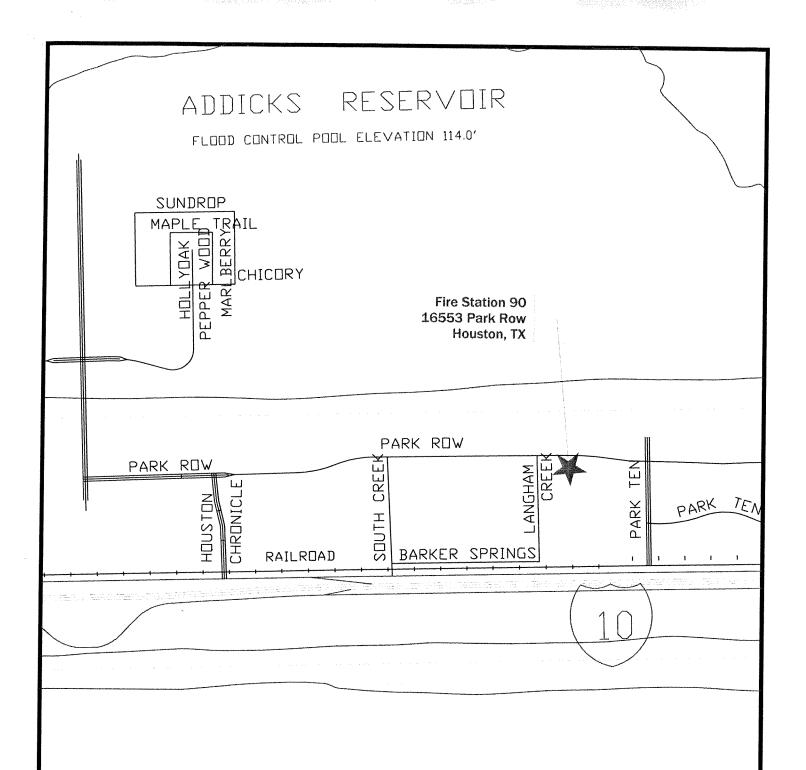
c: Marty Stein
Jacquelyn L. Nisby
Michael Shannon
Gabriel Mussio
Velma Laws
Rhea Brown Lawson, PhD
File



FIRE STATION #37
7026 STELLA LINK RD. HOUSTON, TX

COUNCIL DISTRICTS "C"

KEY MAP NO. 532J



Fire Station 90 16553 Park Row, Houston, TX

COUNCIL DISTRICT "A"

KEYMAP No. 447Y

Mayor via City Secretary REQUEST FOR COUNCIL ACTION SUBJECT: Award Construction Manager at Risk Contract Page Agenda **Teal Construction Company** 1 of 2 ltem Bracewell Library WBS No. E-000114-0001-4 Kendall Library WBS No. E-000094-0001-4 Oak Forest Library WBS No. E-000073-0001-4 FROM (Department or other point of origin): **Origination Date Agenda Date** 11/8/07 NOV 2 8 2007 General Services Department **DIRECTOR'S SIGNATURE:** Council District affected: Issa Z. Dadoush, P. E. A, E, G For additional information contact: Date and identification of prior authorizing Jacquelyn L. Nisby / Phone: 713-247-1814 Council action: Motion No. 2007-0297; March 21, 2007 RECOMMENDATION: Award Construction Manager at Risk contract and appropriate funds for the project. Amount and Source of Funding: F&A Budget: \$254,375.00 Public Library Consolidated Construction Fund (4507) SPECIFIC EXPLANATION: The General Services Department recommends that City Council award a Construction Manager At Risk Contract to Teal Construction Company to provide pre-construction and construction phase services for the

SPECIFIC EXPLANATION: The General Services Department recommends that City Council award a Construction Manager At Risk Contract to Teal Construction Company to provide pre-construction and construction phase services for the Bracewell Library, Kendall Library and Oak Forest Library. The requested appropriation will fund pre-construction phase services. City Council will be requested to appropriate funds for construction phase services and approve the Guaranteed Maximum Price (GMP) for each library under separate RCAs.

On March 21, 2007, City Council approved a Motion delegating authority to the director of the General Services Department (GSD) to determine which alternative project delivery method provides the best value for the City for the construction of Police, Fire, Parks, Solid Waste Management, Convention and Entertainment, Library and Health Facilities. The director determined that the Construction Manager At Risk method provides the best value for the City for this project because the contractor's input during design will produce more accurate budget estimates and enhance the quality of design.

On July 13 and July 20, 2007, GSD advertised a Request for Qualifications containing selection criteria that ranked the respondents on experience, technical approach and quality assurance program. The Statements of Qualifications were due on August 2, 2007, and five firms responded. GSD evaluated the respondents, and short-listed and interviewed three firms. Teal Construction Company received the most points and offers the best value for the City based on the advertised criteria.

PROJECT LOCATIONS:

Bracewell Library

9002 Kingspoint Drive (576P)

Kendall Library

609 N. Eldridge Parkway (488G)

Oak Forest Library

1349 West 43rd Street (452K)

PROJECT DESCRIPTION: The construction manager will provide pre-construction services during the design phase, which include budgetary estimating, constructability and material selection. The scope of work consists of the following:

<u>Bracewell Library</u>: construct a new 12,000 sf library to replace the existing 45-year-old building. The existing library is located in a flood plain, but the new library will be constructed outside of the flood plain.

Kendall Library: construct a new library to replace the existing library at a new site location.

<u>Oak Forest Library:</u> renovate the existing 8,000 sf library and construct a new 4,000 sf addition to accommodate more services.

REQUIRED AUTHORIZATION

CUIC ID # 25CONS04 NOT

General Services Department:

Houston Public Library:

Wendy Teas Heger, AIA

Chief of Design & Construction Division

Rhea Brown Lawson, PhD, Director

F&A 011 A REV. 3/94 7530-0100403-00

Date	SUBJECT: Award Construction	Originator's Initials	Page 2 of 2	
	Bracewell Libra Kendall Library Oak Forest Lib	WBS No. E-000094-0001-4	JBW	

PROJECT DESCRIPTION CONTINUED: The project will utilize the Leadership in Energy & Environmental Design (LEED™) Green Building Rating System for New Construction & Major Renovations (LEED-NC) Version 2.2, developed by the U.S. Green Building Council, to improve occupant well-being, environmental performance and economic return of the facility. By incorporating appropriate LEED™ principals, the City of Houston will become a leader in energy efficient construction.

AWARD: It is recommended that City Council award a Construction Manager at Risk Contract to Teal Construction Company and appropriate funds for pre-construction phase services.

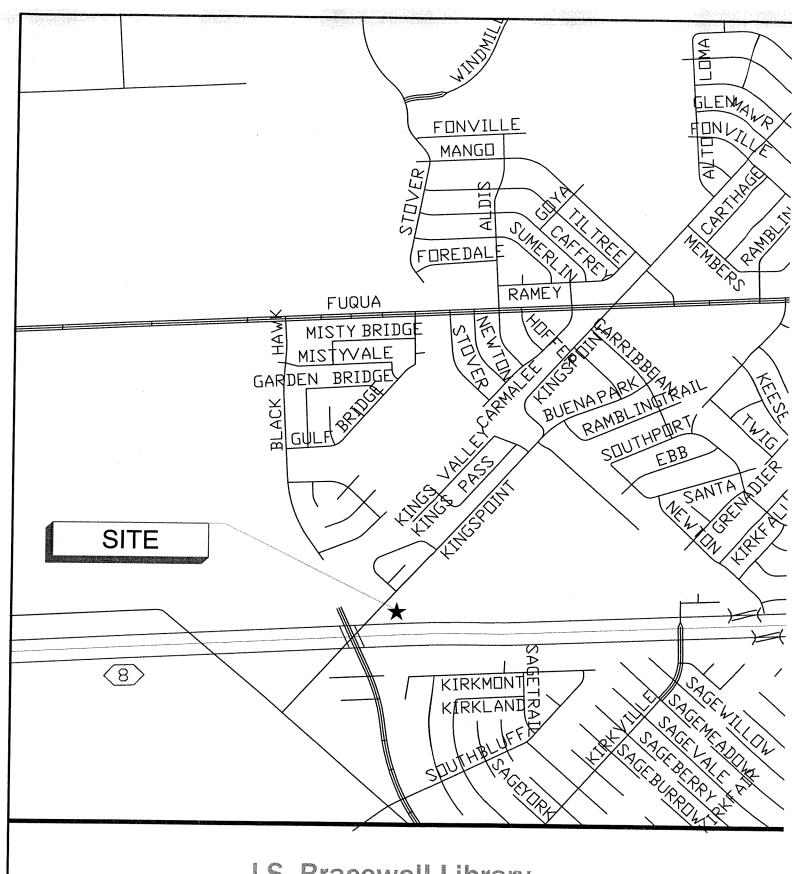
FUNDING SUMMARY:

\$ 25,000.00	Pre-Construction Bracewell Library
\$ 25,000.00	Pre-Construction Kendall Library
\$ 25,000.00	Pre-Construction Oak Forest Library
\$ 25,000.00	Pre-Construction Phase Additional Services and Reimbursable Expenses
\$ 150,000.00	* Termination Fee
\$ 250,000.00	Total Contract Services
\$ 4,375.00	Civic Art (1.75%)
\$ 254,375.00	Total Funding

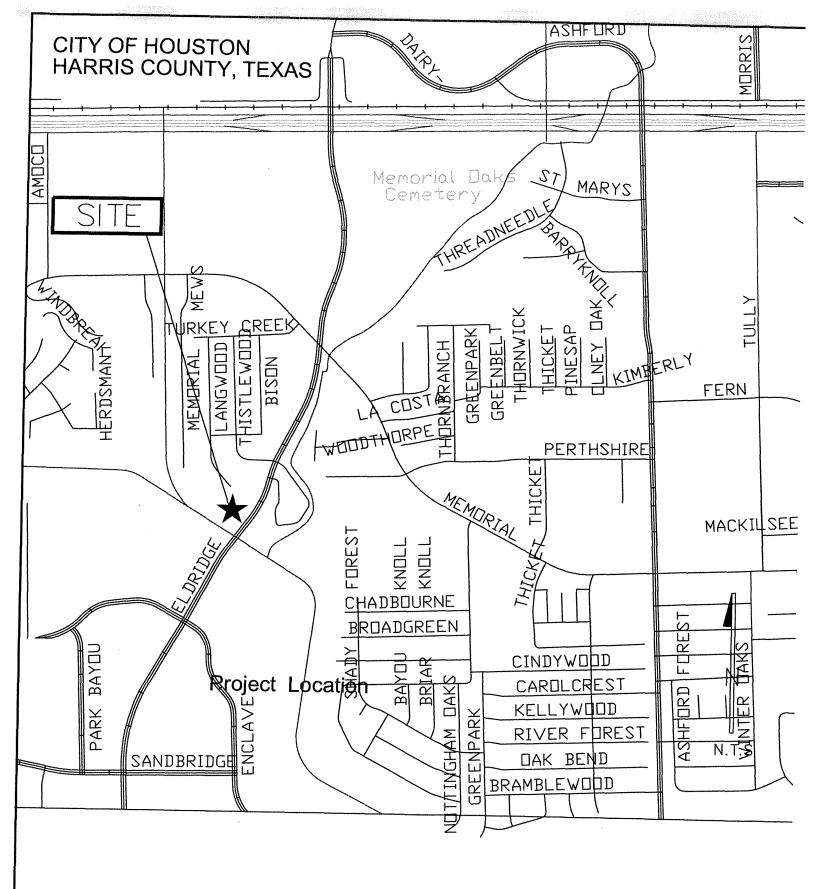
^{*} The contract provides for a Termination Fee to be paid to the construction manager if the City elects not to proceed with construction.

IZD:WTH:JLN:JBW:jbw

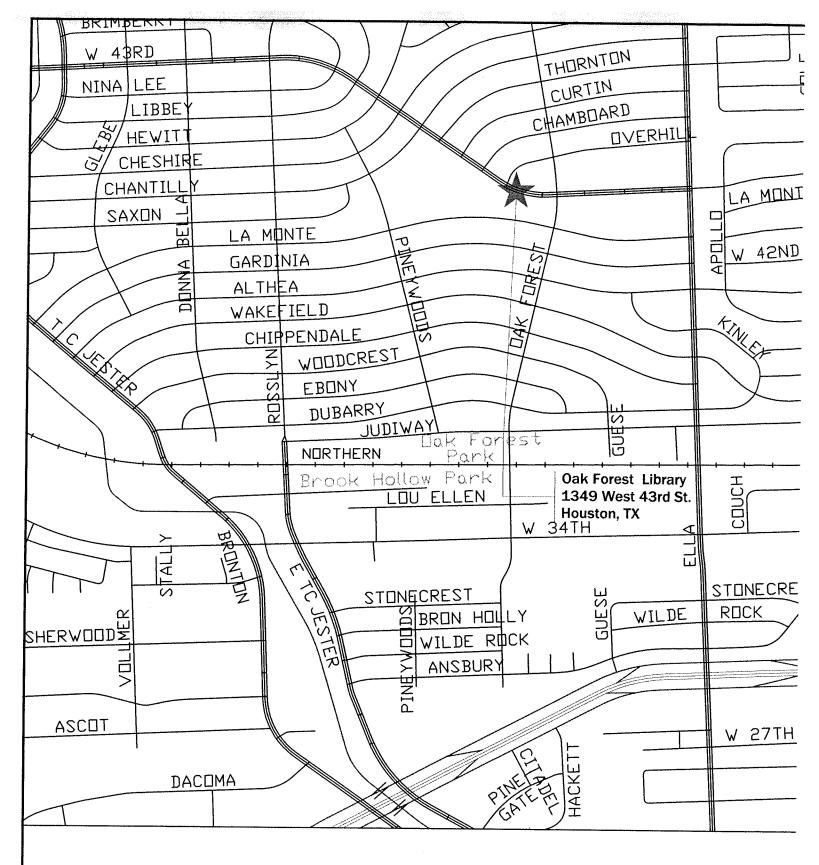
c: Marty Stein
Jacquelyn L. Nisby
Michael Shannon
Gabriel Mussio
Velma Laws
Rhea Brown Lawson, PhD
File



J.S. Bracewell Library 9002 Kingspoint Houston, TX 77089



KENDALL LIBRARY 609 N. ELDRIDGE PARKWAY



Oak Forest Neighborhood Library 1349 West 43rd St. Houston, TX

TO: Mayor via City Secretary REQUEST FOR COUNCIL ACTION SUBJECT: Professional Environmental Consulting Services Contracts **Page** Agenda WBS Nos. R-000268-0060-4, L-000052-0001-4, F-000676-0001-4 1 of 2 Item F-000509-0040-4, F-000509-0050-4, D-000073-0011-4 D-000073-0009-4, D-000073-0012-4, G-000122-0001-4 C-000170-0010-4, D-000073-0008-4 FROM (Department or other point of origin): **Origination Date** Agenda Date 11-15-07 NOV 2 8 2007 General Services Department **DIRECTOR'S SIGNATURE** Council District affected: ALL Issa Z. Dadoush, P.E For additional information contact: Date and identification of prior authorizing council Jacquelyn L. Nisby Phone: 713-247-1814 action: None RECOMMENDATION: Approve and authorize four professional environmental consulting services contracts and appropriate funds for the project. Amount and Source Of Funding: F&A Budget: \$ 50,000.00 - PWE-W&S System Consolidated Construction Fund (8500) \$250,000.00 - Parks Consolidated Construction Fund (4502) \$ 80,000.00 - Police Consolidated Construction Fund (4504) \$245,000.00 - General Improvements Consolidated Construction Fund (4509) \$ 70,000.00 - Fire Consolidated Construction Fund (4500) \$105,000.00 - Solid Waste Consolidated Construction Fund (4503)

SPECIFIC EXPLANATION: The General Services Department (GSD) recommends that City Council approve four professional environmental consulting services contracts with the following firms to provide comprehensive environmental consulting services citywide. The initial funding for each contract is \$200,000. Each contract term is three-years with a one-year renewal option:

Brown and Caldwell

Environmental Resource Consultants, Inc.

Malcolm Pirnie, Inc.

SKA Consulting, L.P.

On June 23, 2006, GSD advertised a Request for Qualifications (RFQ) containing selection criteria to rank respondents on experience, technical approach, quality assurance program and financial stability. The Statement of Qualifications (SOQ) were due on July 31, 2006. Twenty firms responded. The Department formed a selection committee comprised of representatives from the Police (the dangerous and abandoned buildings program), Fire, Solid Waste, Library, Health and Human Services, Parks and Recreation, Convention and Entertainment Facilities, Public Works and Engineering and General Services Departments to evaluate the respondents. The selection committee short-listed and selected the referenced four firms, which received the most points based on the advertised criteria.

PROJECT LOCATION: Citywide

\$800,000.00 - TOTAL

REQUIRED AUTHORIZATION CUIC #25GM56 General Services Department: Solid Waste Management Dept: Parks and Recreation MOI Department Wendy Teas Heger, AIA Joe Turner. Chief of Design & Construction Director Director **Houston Police Department:** Houston Fire Department Public Works & Engineering Department: Harold L. Hurtt. Phil Boriskie. Michael S. Marcotte, P.E. D.E.E. Chief of Police Fire Chief Director F &A 011.A Rev. 3/94 7530-0100403-0

Date:	Subject: WBS Nos. Professional Environmental Consulting Services Contra R-000268-0060-4, L-000052-0001-4, F-000676-0001-4 F-000509-0040-4, F-000509-0050-4, D-000073-0011-4 D-000073-0009-4, D-000073-0012-4, G-000122-0001-4 C-000170-0010-4, D-000073-0008-4	s Initials	Page 2 of 2
-------	--	---------------	----------------

PROJECT DESCRIPTION: The scope of work consists of comprehensive professional environmental consulting services to include: project planning and site studies for asbestos, lead, mold, and indoor air quality, pre-acquisition environmental site assessments, preparation of construction documents, construction administration and inspection, evaluation and remediation of contaminants, environmental compliance consulting tasks, system design, preparation of reports and environmental testing for required work at leaking petroleum storage tank sites on City properties.

SCOPE OF THE CONTRACT AND FEE: Under the terms of the contract, the consultants will complete projects on a task order basis. Fees for task orders will be paid on a negotiated lump sum or reimbursable basis. GSD negotiated the fees and personnel rates and laboratory fees for all four consultants.

M/WBE INFORMATION: A M/WBE goal of 24% has been established for each contract. The consultants will utilize the following certified subcontractors to achieve the goal.

Consultant	MWBE Subcontractor	Work Description	% of Contract
	e-Lab Analytical	Lab analysis - environmental media	6.0%
Brown and Caldwell	XS Environmental Consulting	Site Assessment and air quality	6.0%
Brown and Galawen	A & B Labs	Lab analysis asbestos, lead paint and	
		Indoor air quality	6.0%
	J3 Resources, Inc.	Lab analysis - mold	6.0%
Environmental Resource	A & B Labs	Lab analysis & industrial hygiene	12.0%
Consultants, Inc.	J3 Resources	Lab analysis asbestos & mold	12.0%
	ARROW, Inc.	Waste management services	1.0%
	B&A Labs (dba Xenco)	Environmental laboratory	7.0%
	Concept Engineers, Inc.	Structural engineering services	1.0%
Malcolm Pirnie, Inc.	Environmental Consulting Svcs	Asbestos, lead, mold and IAQ	4.0%
maioani inio, mo.	Geotech Engineering & Testing	Geotechnical drilling & testing	3.0%
	J3 Resources, Inc.	Specialty lab services, asbestos, etc.	2.0%
	J.K. Wagner & Co., Inc.	Historical & archaeological services	1.0%
	Landtech Consultants, Inc.	Surveying	1.0%
	Rao Environmental	Environmental Site Assessments	3.0%
	Environmental Consulting Svcs	Asbestos, lead, mold and IAQ	2.0%
	e-Lab Analytical, Inc.	Environmental laboratory testing	5.0%
SKA Consulting, L.P.	Xenco Laboratories	Environmental laboratory testing	5.0%
	Arias & Associates	Geotechnical laboratory & testing	2.0%
	Van and Sons Drilling Service	Drilling services	10.0%

Attachments

c: Marty Stein
Velma Laws
Jacquelyn L. Nisby
Mark Ross
Gary Readore
Mary Villarreal
Gabriel Mussio
File

TO: Mayor via City Secretary	REQUEST FOR COUN	CIL ACTION				
SUBJECT: Award Construction Contract The Gonzalez Group, LP Renovation of Kashmere Mu WBS No. H-000053-0001-4				Page 1 of 2	Agenda Item	
FROM (Department or other point of or General Services Department	rigin):	Origination Date	Ager	ida Date	2 8 2007	
DIRECTOR'S SIGNATURE:	War 1160	Council District:	В			
For additional information contact: Jacquelyn L. Nisby Phone						
/_/	ction contract and approp	riate funds for the pro	ject.		***************************************	
Amount and Source of Funding \$ 1,370,000.00 General Improvements Co \$ 2,513,000.00 Public Health Consolidated \$ 3,883,000.00 Total Funding	nsolidated Const. Fund (4 d Construction Fund (450)	F&A Budger (3)	t: Dr	ny Sh	Quan_	
SPECIFIC EXPLANATION: The General construction contract to The Gonzalez Grand services for renovation of the Kashmere (DHHS). GSD is requesting a 10% continuence contraction of aged facilities.	oup, LP on the low bid ar Multi-Service Center for t	nount of \$3,328,515.(he Department of He	00 to pa alth an	rovide cons d Human S	struction Services	
PROJECT LOCATION: Kashmere Multi 4802 Lockwood					:	
PROJECT DESCRIPTION: This facility deteriorated substantially. The scope of we plumbing repairs, building code and ADA installation of a new fire alarm and sprink area is being expanded due to heavy usage	ork consists of a building A updates, HVAC replac der system, and reconfig	expansion, new roof ement including repla	, struct	tural modifi	ications,	
The contract duration for this project is 375	5 calendar days. The des	ign consultant for this	s proje	ct is Kirkse	y.	
BIDS: The following three bids were re-	ceived on April 12, 2007:					
<u>Bidder</u>	<u>Tota</u>	l Bid Amount				
 The Gonzalez Group, LP. Division One Construction, L.P. CBIC Construction & Development 	\$ 3	,328,515.00 ,574,000.00 ponsive bid)				
	EQUIRED AUTHORIZAT	TON C	UIC ID	# 25CONS	S02	
General Services Department: Mully Begen	· .	Health and Health And Health and Health and Health and Health and Health And Health And Health And Health And Health And Health And Health And	uman :	Services	MOT	
Wendy Teas Heger, AIA		Stephen L. Wi	lliams,	M.ED, MP.	Α,	
Chief of Design and Construction Division		Director			ľ	

Date	SUBJECT: Award Construction Contract The Gonzalez Group, LP.	Originator's	Page
	Renovation of Kashmere Multi-Service Center	Initials	2 of 2
	WBS No. H-000053-0001-4	LJC	

AWARD: It is recommended that City Council award the construction contract to The Gonzalez Group, LP and appropriate funds for the project, including additional appropriations of \$85,000.00 for construction management services under the existing contract with Kirksey, \$29,000.00 for air quality monitoring under the existing contract with Environmental Consulting Services, and \$49,384.49 for engineering testing services under the existing contract with Alliance Laboratories, Inc.

FUNDING SUMMARY:

Firm (MBE)

\$ 3,328,515.00	Construction Contract Services
\$ 332,851.50	10% Contingency
\$ 3,661,366.50	Total Contract Services
\$ 49,384.49	Engineering Testing
\$ 29,000.00	Air quality monitoring
\$ 85,000.00	Construction Management
\$ 58,249.01	Civic Art (1.75%)
\$ 3,883,000.00	Total Funding

Scope of Work

CONSTRUCTION GOALS: An MBE goal of 14%, SBE goal of 5%, and WBE goal of 5% have been established for this contract. The contractor has submitted the following certified subcontractors to achieve the goals:

Amount

121,000.00

35,000.00

204,584.00

3.64%

1.05%

6.15%

Summit Steel Fabricators, Inc	Steel	\$	100,000.00	3.00%
Houston Electrical Concepts	Electrical	\$	463,675.00	13.93%
TOTAL		\$	563,675.00	16.93%
Firm (WBE)	Scope of Work	:	<u>Amount</u>	% of Contract
MEK Interiors & Floors, Inc.	Flooring	\$	55,000.00	1.65%
Ranger Glass	Glazing/ Storefront	\$	121,000.00	3.64%
TOTAL		\$	176,000.00	5.29%
Firm (SBE)	Scope of Work	4	<u>Amount</u>	% of Contract
Chavez Services Companies, Inc.	Drywall/ Acoustical	\$	48,584.00	1.46%

HVAC Plumbing

Millwork

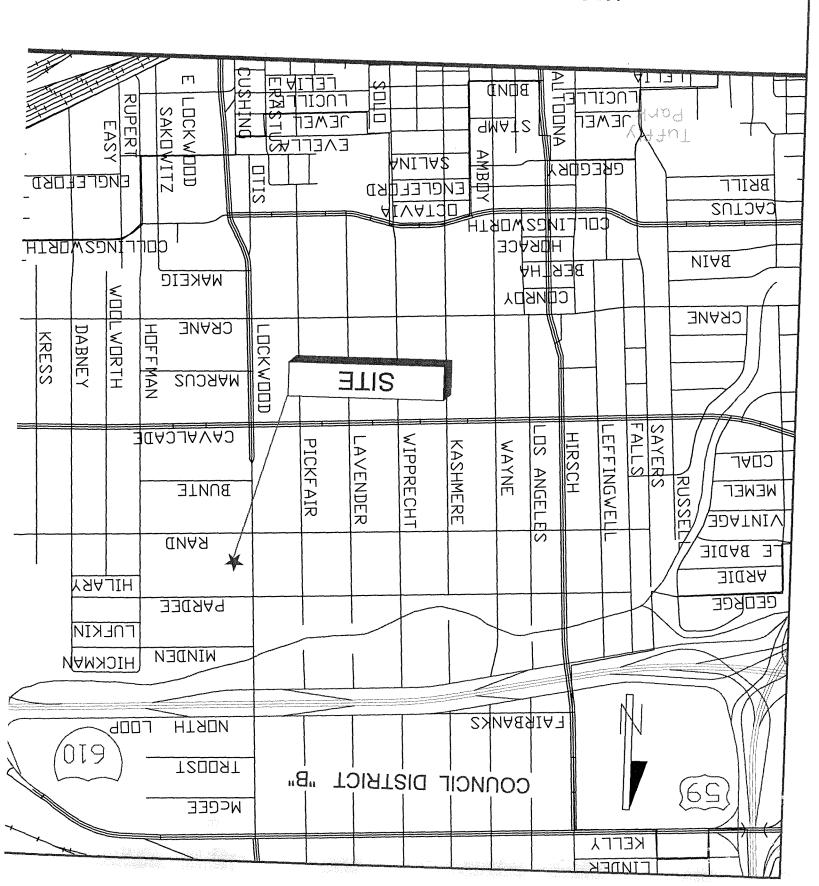
IZD:WTH:RAV:JLN:LJC:lc

A & L Services, Inc.

Ameritek Design, Inc.

TOTAL

c: Marty Stein, Issa Z. Dadoush P.E., Stephen L. Williams, Jacquelyn L. Nisby, James Tillman IV, Joseph Kurian, Kim Nguyen, File



4802 LOCKWOOD 4802 LOCKWOOD

	SACT SECTION SECTIONS			
SUBJECT: Untreated Water Sur	oply Contract with Harris	County for the	Page	Agenda Item
East Harris County Soccer Com	plex		1 of <u>1</u>	#
*				59
FROM (Department or other poin	t of origin):	Origination Date	A1	
Trom (Department of other point	t or origin).	Origination Date	Agenda	Date
Department of Public Works and	Engineering	11/7/07	1101	7 O O OOUT
DIRECTOR'S SIGNATURE		Council District	affected: A	<u>/ 2 8 2007 </u>
mal some no	509			
Michael S. Marcotte, P.E., DEE				
For additional information contact:	(710) 007 0140	Date and identifi	cation of pr	ior authorizing
Ann Marje Sheridan Phone:	(713) 837-9142	Council action		
RECOMMENDATION: (Summary)			
(Cammary	,			
Approve an ordinance authorizing	g an Untreated Water Si	upply Contract wi	th Harris Co	ounty for the
East Harris County Soccer Com	olex	,,,,,,,,,,,,,,,,,,,,,,,,,,,,,,,,,,,,,,,		Junty 101 till
Amount and Source of Funding:	No funds required. Reve	nue contract for ι	untreated wa	ater.
SPECIFIC EXPLANATION:				
Harria County has requested to	ontoninto o atomalonal form	. 11		
Harris County has requested to e	the Fact Harris County	n Untreated Wate	er Supply Co	ontract with the
City to supply untreated water to rates for untreated water as spec	rife East Hams County :	Soccer Complex.	Inis contra	act will charge
currently \$0.4238 per thousand	rallone	Joue of Ordinand	es, Section	47-85,
odironay wo. 1200 por anousana (ganoris.			
The standard form contract conta	ains a maximum daily us	e quantity that, if	the custome	er exceeds by
more than 10%, assesses a 5%	surcharge on the consur	nption above the	maximum.	The telephone
Dial-Inbound Automatic Meter Re	eading System allows PV	VE to monitor da	ily usage.	
			•	
Harris County's maximum quanti	ty will be 0.1million gallo	ns per day. Year	ly revenue	to the City from
this contract is expected to be ap	proximately \$15,468.70.			,
The contract of contact will be a con-	Pada da e			
The untreated water will be supp	lied to the soccer field vi	a the Trinity Rive	r water supp	oly system
which is managed by the Coasta	i water Authority.			
The City of Houston Utility Plans	ing and Analysis Propab	boo ovolvotod th		
The City of Houston Utility Plann the water supply and delivery sys	stem is adequate to prov	rias evaluated th	e request a	nd found that
the water supply and delivery sys	stem is adequate to prov	ide the requested	quantities.	***
cc: Marty Stein	Jeff Taylor	Gary Norma	an	
Michael S. Marcotte	Susan Bandy	Jun Chang,		
	•	,	7	
3				
REQU	IRED AUTHORIZATION C			
F & A Director	Other Authorization:	Oth	ner Authoriz	ation:
	VA Cel			
	Andrew F. Icken, Depi	utv		
	Director	~~,		ē
	Planning & Developm	ent		
	Services Div.			
······································				

To: Mayor via City Secretar	ry	REQUEST	FOR COUN	CIL ACTION		
SUBJECT: Recommendation				1 0 5	Page	Agenda Item
STORM SEWER RELIEF PROJECT, SEGMENT 4 (from Robinhood			#7	1 of <u>1</u>	#	
to I-59) be passed approving and authorizing the acquisition of parcels by dedication, purchase, or condemnation.					1.	
WBS M-000771-0004-2	zondenmation					60
FROM: (Department or of	ther point of	origin):		Origination Dat	e	Agenda Date
ייי און און און און און און און און און און		•	•			NOV 2 8 200
Department of Public World DIRECTOR'S SIGNATUR		neering		Council District	affected:	
				Council District	arceted.	
mules Mrs	67114 03				C	
Michael S. Marcotte, P.E., D	DEE, Director				Map 532C and C	
For additional information	ı contact:		\	Date and identif		r authorizing
Nancy P. Collins	Phone: (713)	837-0881 (M)	<i>(</i>)	Council Action:	007-698, June 1	3 2007
Senior Assistant Director	1 Hone. (713)	037-0001	~	Ordinance 2	507-050, June 1	3, 2007
RECOMMENDATION: (S	Summary) A	n ordinance for the	KIRBY DR	IVE STORM SEW	ER RELIEF PR	ROJECT,
SEGMENT 4 (from Robinho						
purchase, or condemnation.						
Amount and No Ac	dditional Fun	ding Required (Fur	nds covered u	nder	F&A	Budget:
Source of Funding: Blanke						
Storm	1 Sewer Conso	olidated Constructi	on Fund 4505	5)		
SPECIFIC EXPLANATIO)N:				L	
STEETIC DAY DAY WATER	211.					
The Department of Public W						
RELIEF PROJECT, SEGME						
by dedication, purchase, or control of Palinhard to 1.50	condemnation	. This project prov	ides for repla	acement of storm so	ewer improveme	ents from 100 feet
south of Robinhood to I-59.						
This action authorizes paym	ment for the	costs of land pure	hases/conder	nnations, appraisal	fees, title poli	cies/services, and
recording fees in connection						
authorizes the condemnation						
concluded as a purchase or fo						
Attorney to file or cause Emi						
and authorizes payment for the Payment for purchase considerations.						
will be submitted to City Co						
KIRBY DRIVE STORM SE						1 1
MSM:NPC:sr						
S:\\ROBERTS\KIRBY 4 - SS\RCA Bln	nkt-Kirby.doc					
cc: Marty Stein						
					CUIC #2	0SDR014
		REQUIRED AU				
F&A Director:	Oth	er Authorization:	19	ther Authorization		Į.
				/)+(c	-	
			†Ai	ndrew F. Icken, De	puty Director	
				anning and Develo		Division

E

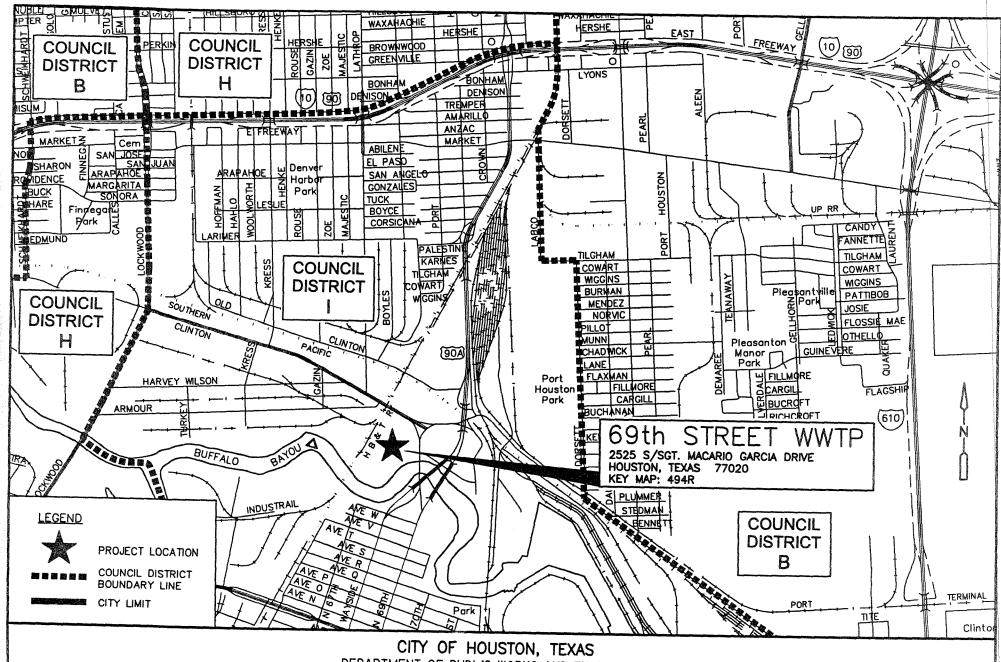
LOCATION MAP

Description: KIRBY DRIVE STORM SEWER RELIEF PROJECT, SEGMENT 4
WBS M-000771-04-2

Prepared by: City of Houston, 611 Walker, Houston, TX 77002 Chilton Rd W Dallas St W Dallas St 탪 ow Ln vhous**⊳ï\$**t W Polk A Connecting Roa Pond hett Dr Wharton Homewood Park Live Oak Park River Oaks Knollwood 8t Elementary School **-**Center w PI Inwood Dr Bom Dr Pelha Rd Del Monte Dr Del Mo Welch ace Dr Mary Elliott San Felipe Sq Sleepy Park Olympia Dr Hollow_Park vaton Pl Avalon PIS Indiana St Felipe Avalon PL Maryland St V Ella Lee Ln Ella Lee Ln Suffolk Dr Fairview St Shanno Cherryhurst Rebecca ettis/Dr Wickersham Ln Saint Annes Meyer Park Hawt Elementary Schoo River imer Ro samond St Harold St Oaks Park Kipling \$t Lamar High Kipling St Marshall St Steel St Dr School W Alabama St W Alabama St W Alal W Alabama Banard St Branard St Branard St University Audley 1S ka Tire Dr Ś ard St W Main udley S ng Roa biquit St Colquitt St Colquitt St Connect Colquitt St Rogers Norfolk St Elementary_School_ Levy Park Dunlavy Parl Norfol lwy 59 ₽ Westpark Dr Milford St North Blvd Westpark Dr Poe Elementary জ Berthea St outh Blvd Purdue St School sonnet St sonnet St St Drake St Albans Rd Albans Rd Albans Dartmouth S Sunset Blvd Š Mulberry ST Bolsover SI Nottingham St ehigh Weslayan Plaza Quenby 9 Rice Blvd Robinhood St Robinhood St 1900 19001900 5 lumb St Stockton Stockton Plumb St Hermann Park Georgetown g Rice E nerst St West University Rice Stadium Hermani Kelvin Place Golf Co ₽ St uffalo Dryden Rd Case Duke St Duke St Houston Zoo 🐛 Mulberry Park _{Oberlir} St 🛱 Garnet St Carolina Wa Roberts University of Texas Elementary School Vakeforest Brompton Marquette St Southside Medical Center Vanderbill Belmont Sajnt Lukes Place arnave Kelvin S Hospital Bellaire Blvd Gramercy S S Cortis S 9 Bellefortaine St ng Road Pershing Middle School ula St Blue B en Park Old Mark Twain red St Elementary-School RO ourn Dr Valerie St Karl Young 0.375 0.75 Subject: 4801 Kirby Dr Miles The location of property arrows shown on this map are approximate only. Inaccuracies may exist on map such as missing, incorrectly drawn, or incorrectly CAUTION: addressed streets. Please report any such inaccuracy to MapPro, Inc. so that appropriate corrections can be made

Prepared by City of Houston using MapPro Service. MapPro Inc., 5353 West Alabama St., Suite 303, Houston, TX 77056 (713)789-1406

TO: Mayor via City Secretary REQUEST FOR COUNCIL ACTION SUBJECT: Professional Construction Management and Inspection Services Contract Category Page Agenda Item # between the City of Houston and ATSER, L.P. for 69th Street Wastewater Treatment # 1,9 1 of 1 Plant Improvements – Package 1. WBS No. R-000509-0010-4. FROM (Department or other point of origin): **Origination Date** Agenda Date 11-7-07 NOV 2 8 2007 Department of Public Works and Engineering DIRECTOR'S SIGNATURE: Council District affected: menes Antoson Michael S. Marcotte, P.E., DEE, Director For additional information contact: Date and identification of prior authorizing Council action: N/A J. Timothy Lincoln, P.E. Senior Assistant Director Phone: (713) 837-7074 RECOMMENDATION: (Summary) Approve Professional Construction Management and Inspection Services Contract with ATSER, L.P. and appropriate funds. Amount and Source of Funding: \$270,000.00 from Water & Sewer System Consolidated Construction Fund, Fund No. 8500. SPECIFIC EXPLANATION: **PROJECT NOTICE/JUSTIFICATION**: This project is part of the City's program to renew/replace inefficient components of the existing wastewater treatment plant (WWTP) facilities. **DESCRIPTION/SCOPE:** This Contract provides for Construction Management and Inspection Services for 69th Street Wastewater Treatment Plant Improvements - Package 1. **LOCATION:** The plant is located at 2525 S. Sgt. Macario Garcia Drive, Houston, Texas (Key Map grid 494-R). SCOPE OF CONTRACT AND FEE: This Contract will provide Construction Management and Inspection Services, including contract administration, processing pay estimates, coordinating schedules, evaluating proposals and change orders, site representation, inspection, document control, project closeout, and other tasks requested by the Director of the Department of Public Works and Engineering. The requested appropriation of \$270,000.00 will provide funding for construction management and inspection services for ATSER, L.P. on a lump sum basis. M/WBE PARTICIPATION: ATSER, L.P. has proposed the following firm to achieve the 24% M/WBE goal for this project: WORK DESCRIPTION NAME OF FIRM PERCENTAGE **AMOUNT** Isani Consultants, Inc. Inspection/Administrative Services 24% \$64,800 MSM:JTL:CWS:mq \constr\Admin\CONST\Consultants\ATSER, L.P\RCA.DOC Daniel W. Krueger, P.E. Velma Laws File No. Admin REQUIRED AUTHORIZATION CUIC ID # 20CWS43, F&A Director: Other Authorization: Other Authorization: Jeff Taylor, Deputy Director Daniel W. Krueger, P.E., Deputy Director Public Utility Division Engineering and Construction Division



Camp Dresser & McKee Inc.

Consulting congineering construction coperations
1800 WEST LOOP SOUTH, SUITE 1850, HOUSTON, TEMS 77027
(713) 850 LOOP SOUTH, SUITE 1850, HOUSTON, TEMS 77027

DEPARTMENT OF PUBLIC WORKS AND ENGINEERING

69th STREET WASTEWATER TREATMENT PLANT IMPROVEMENTS COUNCIL DISTRICT BOUNDARY MAP

GFS No.: R-0509-10-2

File No.: WW 4891

VICINITY MAP

Date: JANUARY 2005

ŢΟ:	Mayor via City Secretary	REQUEST	FOR COUNCIL ACTION		
SUB	JECT: Contract Award for Water WBS No. S-000035-00L4-		Spring Oaks.	Page 1 of <u>2</u>	Agenda Item #2
FROI	(Department or other point of	origin):	Origination Date	Agenda D	ate
Depar	tment of Public Works and Engine	eering	11-16-07	NOV	2 8 2007
DIRE	CTOR'S SIGNATURE:		Council District affected:	······································	1.
	ulul SME11707 iel S. Marcotte, P.E., DEE, Directo	or	A		d.
For a	dditional information contact:	(713) 837-0452	Date and identification of price Council action:	or authorizing	J
	MMENDATION: t low bid, award construction contr	ract and appropriate f	unds.		
	nt and Source of Funding: 7,100.00 Water and Sewer System	Consolidated Constru	action Fund No. 8500	6)	
PROJ require protec	ed to replace and upgrade water I	This project is part o ines within the City	f the City's Water Line Replacement to increase availability of water, im	Program. Thi	s program is
linear	RIPTION/SCOPE: This project c feet of 4-inch diameter water lines, roject was designed by Kuo & Asso	valves, and appurtena	tely 31,405 linear feet of 8-inch, 70 lines. The contract duration for this process.	inear feet of 6- roject is 305 ca	inch and 53 llendar days.
LOCA Spring	TION: The project area is generally wood on the west. The project is leading	y bound by Long Poin ocated in Key Map G	t on the north, Westview on the south, brids 450V, Z, and 451W.	, Hillendahl on	the east and
BIDS:	Bids were received on September	27, 2007. The eight	t (8) bids are as follows:		
	Bidder R K Wheaton Inc		Bid Amount		

2. Collins Construction, LLC

3. TRCU, Ltd.

4. D. L. Elliott Enterprises, Inc.

5. RWL Construction, Inc.

6. Metro City Construction, L.P.

7. C. E. Barker, LTD.

8. Reliance Construction Services, L.P.

\$1,858,804.75

\$1,929,519.46

\$2,188,717.46

\$2,264,765.97

\$2,331,461.00

\$2,531,167.05

\$2,898,810.86

Cannot be calculated (invalid bid).

REQUIRED AUTHORIZATION

CUIC ID #20AV28

F&A Budget:

Other Authorization:

Jeff Taylor, Deput/Director

Public Vtilities Division

Other Authorization

Daniel W. Krueger, P.H., Deputy Director

Engineering and Construction Division

F&A 011.A REV. 3/94 7530-0100403-00

Date

Subject: Contract Award for Water Line Replacement in Spring Oaks. WBS No. S-000035-00L4-4

Originator's Initials



Page _2_ of _2

It is recommended that this construction contract be awarded to R. K. Wheaton, Inc. with a low bid of \$1,858,804.75. **AWARD:**

PROJECT COST: The total cost of this project is \$2,187,100.00 to be appropriated as follows:

•	Bid Amount	\$1,858,804.75
•	Contingencies	\$92,940.24
•	Construction Management	\$158,105.00
•	Engineering and Testing Services	\$40,000.00
•	Project Management	\$37,250.01

Engineering and Testing Services will be provided by Raba-Kistner Consultants, Inc. under a previously approved contract.

Construction Management Services will be provided by LJA Engineering & Surveying, Inc. under a previously approved contract.

M/WBE PARTICIPATION: The low bidder has submitted the following proposed MBE participation of 14%, WBE participation of 5% and SBE participation of 3% to satisfy the goal for this project.

Name of Firms	Work Description	<u>Amount</u>	% of Contract
Central Texas Hauling	Trucking Services MBE Subtotal	\$265,000.00 \$265,000.00	14.26% 14.26%
Gama Contracting Services	Pipe Installation WBE Subtotal	\$95,000.00 \$95,,000.00	5.11% 5.11%
Mickie Service Company, Inc.	TS&V Installation SBE Subtotal	\$56,000.00 \$56,000.00	3.01% 3.01%
	TOTAL	\$416,000.00	22.38%

All known rights-of-way, easements and/or right-of-entry required for the project have been acquired.

MSM:LAVK:RKM:HH:AV:itiv

S:\design\A-WS-DIV\WPDATA\A\V2006 Projects\Award RCA package\RCA(Const.) Spring Oaks.doc

Marty Stein

Velma Laws

Susan Bandy

Michael Ho, P.E.

Craig Foster

File - S-000035-00L4-4 (3.7)

F&A 011.C REV. 1/92 7530-0100402-00

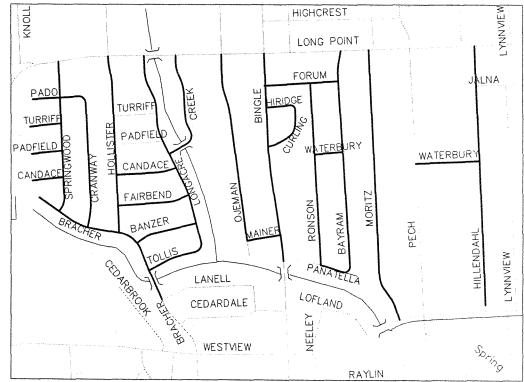
DEPARTMENT OF PUBLIC WORKS & ENGINEERING ENGINEERING AND CONSTRUCTION DIVISION WATER LINE REPLACEMENT IN SPRING OAKS WBS NO. S-000035-00L4-4





STREET NAME	FROM	10	SIZE (inch)	LENGTH (feet)
PADO .	CRANWAY	SPRINGWOOD	8	320
PADO	SPRINGWOOD	END	8	340
CANDACE	SPRINGWOOD	END	8	340
TURRIFF	SPRINGWOOD	END	8	340
PADFIELD	SPRINGWOOD	END	8	340
CANDACE	LONGACRE	HOLLISTER	8	710
FAIRBEND	LONGACRE	HOLLISTER	8	860
BANZER	LONGACRE	BRACHER	8	720
TOLLIS	LONGACRE	BRACHER	8	650
SPRINGWOOD	BRACHER	LONG POINT	8	1750
CRANWAY	BRACHER	PADO	8	1450
HOLLISTER	BRACHER	LONG POINT	8	2000
LONGACRE	TOLLIS	LONG POINT	8	2380
CREEK	LONGACRE	LONG POINT	8	1300
BRACHER	COH LIMIT	END	8	2000
OJEMAN	MAINER	LONG POINT	8	2120
BINGLE	BAYOU	LONG POINT	8	2500
CURLING	BINGLE	HIRIDGE	8	670
HIRIDGE	CURLING	BINGLE	8	360
RONSON	PANATELLA	FORUM	8	2020
BAYRAM	PANATELLA	LONG POINT	8	2500
FORUM	BAYRAM	BINGLE	8	900
WATERBURY	BAYRAM	RONSON	8	350
PANATELLA	BAYRAM	RONSON	8	360
MAINER	BINGLE	OJEMAN	8	400
MORITZ	PINE CREEK	LONG POINT	8	3050
HILLENDAHL	PINE CREEK	LONG POINT	8	2670
WATERBURY	PECH	HILLENDAHL	8	740
	***************************************	·		

TOTAL 34,140



KEY MAP NO. 450 V,Z, 451 W GIM MAP #5058 B & #5059 D COUNCIL DISTRICT 'A'

PROP. WATER LINE REPLACEMENT

EXHIBIT - 6

Kuo & Associates, Inc. 121

Consulting Engineers & Surveyors

CITY OF HOUSTON

WATER LINE REPLACEMENT IN SPRING OAKS WBS NO. S-000035-00L4-4

TO: Mayor via City Secretary REQUEST FOR COUNCIL ACTION Contract Award for Neighborhood Street Reconstruction Project No. Page SUBJECT: Agenda Item # 448. W.B.S. No. N-000380-0001-4; S-000500-0062-4 1 of 2 FROM: (Department or other point of origin): Origination Date: Agenda Date: NOV 2 8 2007 Department of Public Works and Engineering **DIRECTOR'S SIGNATURE:** Council District affected: Mululshut 111902 D and E MW Michael S. Marcotte, P.E. DEE For additional information contact: Date and identification of prior authorizing Reid K. Mrsny, P.E. Council action: Phone: (713) 837-0452 Senior Assistant Director RECOMMENDATION: (Summary) Accept low bid, award construction Contract and appropriate funds. Amount and Source of Funding: \$11,189,867.03 Street & Bridge Consolidated Construction Fund #4506. \$ 342,932.97 Water & Sewer System Consolidated Construction Fund #8500. \$11,532,800.00 Total Cost PROJECT NOTICE/JUSTIFICATION: This project is part of the Neighborhood Street Reconstruction (NSR) Program. This program is required to improve the condition of residential streets to enhance mobility, pedestrian access and drainage. DESCRIPTION/SCOPE: This project consists of the complete reconstruction of twelve neighborhood streets. The proposed improvements consist of concrete roadways with curb and gutter, sidewalks and underground utilities. The Contract duration for this project is 600 calendar days. This project was designed by Charles D. Gooden Consulting Engineers, Inc. **LOCATION:** The streets included in this project are listed below. Key Map Grid District Street Limit Alberta Tierwester to LaSalette 533 L D Beekman MLK to Griggs 534 N.K D Kelso MLK to Beekman 534 N D Seagull to dead-end Ε Nightingale 536 N Weston to Beekman Perry 534 J.N D Porter Scott Crest to H.C.F.C.D 533 M D Southsea MLK to Crestmont 534 S.T D Scott to Sherwood 533 M D Tristan Ward Tierwester to LaSalette 533 L D Yosemite Tierwester to LaSalette 533 L D Weston to Beekman Balkin 534N D CUIC# 20MKW18 REQUIRED AUTHORIZATION NOT

And Sl

Other Authorization:

Other Authorization:

Daniel W. Krueger, P.E., Deputy Director Engineering and Construction Division

F&A Budget:

Date
Subject: Contract Award for Neighborhood Street Reconstruction Project No. 448 Initials 2 of 2
W.B.S. No. N-000380-0001-4

BIDS: Bids were received on September 13, 2007. The seven (7) bids are as follows:

	Bidder	Bid Amount
1.	JFT Construction, Inc.	\$ 9,964,538.21
2.	Texas Sterling Construction Company	\$10,361,525.00
3.	Reytec Construction Co., Inc.	\$10,750,285.50
4.	Total Contracting Limited	\$10,792,464.80
5.	Conrad Construction Co., Inc.	\$10,851,430.70
6.	Total Site, Inc.	\$11,478,854.90
7.	Metro City Construction, L.P.	\$11,943,649.54

<u>AWARD:</u> It is recommended that this construction Contract be awarded to JFT Construction, Inc. with a low bid of \$9,964,538.21 and that Addendum Number 1 be made a part of this Contract.

PROJECT COST: The total cost of this project is \$11,532,800.00 to be appropriated as follows:

•	Bid Amount	\$9	,964,538.21
•	Contingencies	\$	498,226.91
•	Engineering and Testing Services	\$	300,000.00
•	Project Management	\$	199,349.88
•	Construction Management	\$	570,685.00

Engineering and Testing Services will be provided by Professional Service Industries, Inc. under a previously approved contract.

Construction Management Services will be provided by Omega Engineers, Inc. under a previously approved contract.

Bonus of early completion is \$120,000.00. This represents the number of days between the contract substantial completion date and the early completion date, 60 calendar days maximum, multiplied by \$2,000.00 per day. The actual amount, if applicable, will be based upon the early completion date.

<u>M/WBE PARTICIPATION:</u> The low bidder has submitted the following proposed program to satisfy the 14 % MBE goal, 5% WBE goal, and 3% SBE goal for this project.

	MBE - Name of Firms	Work Description	<u>Amount</u>	% of Contract
1.	Two-Way Barricade Equipment Sales & Rentals, Inc.	Traffic Control	\$760,036.00	7.63%
2. 3. 4.	Bedo Construction Products, Inc. Arriola Paving, Inc. Perez Construction Company	RCP Pipe Products Asphalt Work Concrete Curb TOTAL	\$585,000.00 \$ 30,000.00 <u>\$ 20,000.00</u> \$1,395,036.00	5.87% 0.30% <u>0.20%</u> 14.00%
	WBE - Name of Firms	Work Description	<u>Amount</u>	% of Contract
1. 2.	Requisite, Inc. Access Data Supply, Inc.	Electrical Services Ready Mix Concrete TOTAL	\$ 40,000.00 <u>\$458,227.00</u> \$498,277.00	0.40% <u>4.60%</u> 5.00%
	SBE - Name of Firms	Work Description	<u>Amount</u>	% of Contract
1.	C. Sanchez Trucking	Trucking Services TOTAL	\$300,000.00 \$300,000.00	3.00% 3.01%

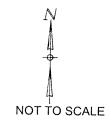
All known rights of way easements and/or right-of-entry required for the project have been acquired. MSM:DWK:RKM:MAM:MKW

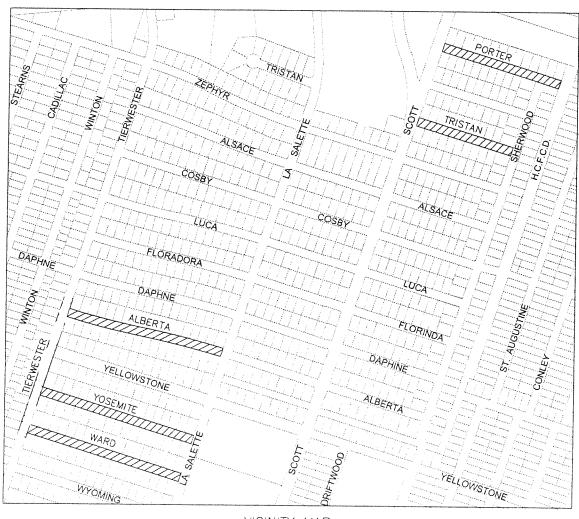
c: Daniel W. Krueger Marty Stein Susan Bandy Velma Law

Craig Foster Michael Ho, P.E.

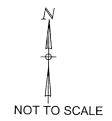
Project File 3.7 Advertisement/Bid/Award/Records

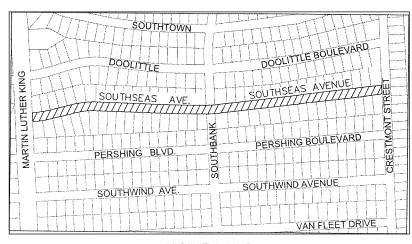
S:\design\A-NP-DIV\Warrad\NSR-448 CHARLES GOODEN\Post Bid Documents\RCA-R1.doc



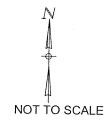


VICINITY MAP
KEY MAP NO. 533L, M
GIMS MAP NO. 5455C & 5454A
COUNCIL DISTRICT D



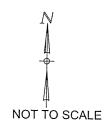


VICINITY MAP
KEY MAP NO. 534S, T
GIMS MAP NO. 5454D
COUNCIL DISTRICT D





VICINITY MAP
KEY MAP NO. 534J, N
GIMS MAP NO. 5454D
COUNCIL DISTRICT D





VICINITY MAP
KEY MAP NO. 536N
GIMS MAP NO. 5754A
COUNCIL DISTRICT I

eγ			_	
1	REQUEST FOR COUNCIL A	ACTION	7	11 + 16
	TO: Mayor via City Secretary SUBJECT:	Steamb #	Page 1 of 1	TRCAM B
1	Ordinances granting Commercial Solid Waste Operator	· #	Jino 3	11000
į	Franchises	1 Court Con		47549
	FROM: (Department or other point of origin):	Origination Da		Agenda Date
	Judy Gray Johnson, Director Finance and Administration	October 19, 20	107	NOV 0 7 2007
ı	DIRECTOR'S SIGNATURE:	Council Distric	ts affected:	NOV 1 4 200
	Ledy Draw Sknoon		ALL	NOV 2 8 2007
	For additional information contact:		fication of prior	
,	Wendy € Thomas		: Ord. # 2002-5 166-December	26 – June 19, 2002; 18, 2002.
	DECOMMENDATION, (Cummon)	<u> </u>		
	RECOMMENDATION: (Summary)			ļ
	Approve ordinances granting Commercial Solid Waste Operator F	ranchises		
	Amount of Funding: NA		F & A Budget:	
	INA .			
	SOURCE OF FUNDING: [] General Fund [] Grant Fund	[] Enterpris	e Fund []	Other (Specify)
	SPECIFIC EXPLANATION:			
	It is recommended that City Council approve three ordinances	granting Com	mercial Solid	l Waste Operator
	Franchises to the following solid waste operators pursuant to Artic			
1	are:			
	1. Fowler's Transfer			
	J. Cooper Investments d/b/a Coopers-Sanitech			
	3. Rustin Transportation Company, L.P.			
	The managed and increase great the Franchises the right to m	15 - Oitula m	والمستريد والمادد	44
	The proposed ordinances grant the Franchisees the right to us collecting, hauling or transporting solid or industrial waste from co			
	Houston. In consideration for this grant, each Franchisee agrees			
	equal to 4% of their annual gross revenue, payable quarterly.	To verify Fr	ranchisee cor	mpliance with the
	franchise, the City has the right to inspect, and the company has contained the franchise contains the			
Ì	records during regular business hours. The franchise contains the default and termination, liquidated damages and force majeure			
	expire on December 31, 2013.	, p. 0	ine biebeer	1 11011011100
ł				
1	DECLIDED AUTHODIZA	TION		

F&A Director: F&A 011.A Rev. 5/11/98

DUDULU I MORON CORDINING & pur	olic hearing date for	ACTION Category	Page	Agenda Item
amendments to the Project and Fina	# 1	1 of _1	#	
(Main St. Market Square Zone) and				1 1 5
public hearing date for amendments	•			67
Financing Plan for TIRZ #14 (Fourth		Origination		Amerida
FROM: (Department or other poin Finance & Administration	Origination I November 16		Agenda Data y 2 8 2	
DIRECTOR'S SIGNATURE:	Council Dist	·		
July Drong &	Kan	D&I	inoto ancoto	4.
For additional information contac	t:	Date and ide	ntification o	f prior
	one: 713.837.9661	authorizing (
Tom Mesa Pho	one: 713.837.9857			
RECOMMENDATION: (Summary)				
Establish a public hearing date rega				
St. Market Square Zone) and estable	, ,	garding amendm	nents to the P	roject and
Financing Plan for TIRZ #14 (Fourth Amount and	i vvalu Zuliej.		F & A Bud	aet
Source of Funding: No Funding	a Required		I a A Buu	gei
Specific Explanation:	3			
Specific Explanation.				
On November 15, 2007, the board o directors of TIRZ #14 (Fourth Ward Z and have transmitted a proposed A	one) approved amendment mended Project and Finan	s to the Project a cing Plan for Cit	nd Financing y Council co	Plan for the Zonensideration. Per
On November 15, 2007, the board or directors of TIRZ #14 (Fourth Ward Zeand have transmitted a proposed A Section 311.011(e) of the Tax Codordinance approving the amended proving the ame	Cone) approved amendment mended Project and Finan le (the "TIRZ Act"), a publi	s to the Project a cing Plan for Cit ic hearing must	nd Financing y Council co be held prio	Plan for the Zone nsideration. Per r to adopting an
On November 15, 2007, the board of directors of TIRZ #14 (Fourth Ward Zeand have transmitted a proposed Affection 311.011(e) of the Tax Code ordinance approving the amended proving the a	Cone) approved amendment mended Project and Finan le (the "TIRZ Act"), a publi	s to the Project a cing Plan for Cit ic hearing must	nd Financing y Council co be held prio	Plan for the Zone nsideration. Per r to adopting an
On November 15, 2007, the board of directors of TIRZ #14 (Fourth Ward Zeand have transmitted a proposed Affection 311.011(e) of the Tax Code ordinance approving the amended proving the a	Cone) approved amendment mended Project and Finan le (the "TIRZ Act"), a publi	s to the Project a cing Plan for Cit ic hearing must	nd Financing y Council co be held prio	Plan for the Zone nsideration. Per r to adopting an
On November 15, 2007, the board of directors of TIRZ #14 (Fourth Ward Zeand have transmitted a proposed Affection 311.011(e) of the Tax Code ordinance approving the amended proving the a	Cone) approved amendment mended Project and Finan le (the "TIRZ Act"), a publi	s to the Project a cing Plan for Cit ic hearing must	nd Financing y Council co be held prio	Plan for the Zone nsideration. Per r to adopting an
On November 15, 2007, the board of lirectors of TIRZ #14 (Fourth Ward Zend have transmitted a proposed Affection 311.011(e) of the Tax Code ordinance approving the amended proving the am	Cone) approved amendment mended Project and Finan le (the "TIRZ Act"), a publi	s to the Project a cing Plan for Cit ic hearing must	nd Financing y Council co be held prio	Plan for the Zone nsideration. Per r to adopting an
On November 15, 2007, the board of directors of TIRZ #14 (Fourth Ward Zend have transmitted a proposed Affection 311.011(e) of the Tax Code ordinance approving the amended proving the am	Cone) approved amendment mended Project and Finan le (the "TIRZ Act"), a publi	s to the Project a cing Plan for Cit ic hearing must	nd Financing y Council co be held prio	Plan for the Zone nsideration. Per r to adopting an
On November 15, 2007, the board of directors of TIRZ #14 (Fourth Ward Zeand have transmitted a proposed Affection 311.011(e) of the Tax Code ordinance approving the amended proving the a	Cone) approved amendment mended Project and Finan le (the "TIRZ Act"), a publi	s to the Project a cing Plan for Cit ic hearing must	nd Financing y Council co be held prio	Plan for the Zonensideration. Per to adopting an
On November 15, 2007, the board of directors of TIRZ #14 (Fourth Ward Zend have transmitted a proposed Affection 311.011(e) of the Tax Code ordinance approving the amended proving the am	Cone) approved amendment mended Project and Finan le (the "TIRZ Act"), a publi	s to the Project a cing Plan for Cit ic hearing must	nd Financing y Council co be held prio	Plan for the Zone nsideration. Per r to adopting an
On November 15, 2007, the board of directors of TIRZ #14 (Fourth Ward Zeand have transmitted a proposed Affection 311.011(e) of the Tax Code ordinance approving the amended proving the a	Cone) approved amendment mended Project and Finan le (the "TIRZ Act"), a publi	s to the Project a cing Plan for Cit ic hearing must	nd Financing y Council co be held prio	Plan for the Zone nsideration. Per r to adopting an
On November 15, 2007, the board or directors of TIRZ #14 (Fourth Ward Zeand have transmitted a proposed A Section 311.011(e) of the Tax Codordinance approving the amended proving the ame	Cone) approved amendment mended Project and Finan le (the "TIRZ Act"), a publi	s to the Project a cing Plan for Cit ic hearing must	nd Financing y Council co be held prio	Plan for the Zonensideration. Per to adopting an
On November 15, 2007, the board o directors of TIRZ #14 (Fourth Ward Z and have transmitted a proposed A Section 311.011(e) of the Tax Cod ordinance approving the amended p	Cone) approved amendment mended Project and Finan le (the "TIRZ Act"), a publi	s to the Project a cing Plan for Cit ic hearing must	nd Financing y Council co be held prio	Plan for the Zone nsideration. Per r to adopting an
On November 15, 2007, the board of directors of TIRZ #14 (Fourth Ward Zand have transmitted a proposed A Section 311.011(e) of the Tax Codordinance approving the amended poecember 5, 2007.	Cone) approved amendment mended Project and Finan le (the "TIRZ Act"), a publi plan. The TIRZ Program r	s to the Project a cing Plan for Cit ic hearing must ecommends est	nd Financing y Council cor be held prio ablishing a p	Plan for the Zone nsideration. Per r to adopting an ublic hearing for
On November 15, 2007, the board of directors of TIRZ #14 (Fourth Ward Zand have transmitted a proposed A Section 311.011(e) of the Tax Codordinance approving the amended poecember 5, 2007.	Cone) approved amendment mended Project and Finan le (the "TIRZ Act"), a publi plan. The TIRZ Program r Deborah McAbee,	s to the Project a cing Plan for Cit ic hearing must ecommends est	nd Financing y Council cor be held prio ablishing a p	Plan for the Zone nsideration. Per r to adopting an ublic hearing for
On November 15, 2007, the board of directors of TIRZ #14 (Fourth Ward Zand have transmitted a proposed A Section 311.011(e) of the Tax Codordinance approving the amended poecember 5, 2007.	Cone) approved amendment mended Project and Finan le (the "TIRZ Act"), a publi plan. The TIRZ Program r Deborah McAbee,	s to the Project a cing Plan for Cit ic hearing must ecommends established as the Senior Assistant Attorney	nd Financing y Council cor be held prio ablishing a p	Plan for the Zone nsideration. Per r to adopting an ublic hearing for
	Cone) approved amendment mended Project and Finan le (the "TIRZ Act"), a publi plan. The TIRZ Program r Deborah McAbee, Arturo Michel, City	s to the Project a cing Plan for Cit ic hearing must ecommends est ecommends Attorney	nd Financing y Council cor be held prio ablishing a p	Plan for the Zone nsideration. Per r to adopting an ublic hearing for

F&A 011.A Rev. 3.94

7530-0100403-0

REQUEST FOR COUNCIL ACTION

TO: Mayor via City Secretary SUBJECT: A motion to allocate an additional \$120,000.00 to a Contract with Category Page Agenda Beck, Redden and Secrest, L.L.P. for outside litigation support services in Civil Item Action No. 2007-38986; filed in the 189th Judicial District Court, Harris County, Texas entitled Southwestern Bell Telephone, L.P. d/b/a AT&T Texas vs. The Harris County Flood Control District and The City of Houston FROM (Department or other point of origin): Origination Date Legal Department DIRECTOR'S SIGNATURE: Council District affected: All For additional information contact: Date and identification of prior authorizing Malinda York Crouch Council action: Ordinance No. 2007-27; January Phone: 713-247-2015 3, 2007 RECOMMENDATION: (Summary) That Council approve a Motion allocating an additional \$120,000.00 to a contract for litigation support services between the City of Houston and Beck Redden and Secrest, L.L.P. Amount of Funding: F & A Budget: \$120,000.00 Previous Funding \$150,000.00 [] Enterprise Fund SOURCE OF FUNDING: [] General Fund [] Grant Fund [X] Other (Specify)

Fund 1001-CIP Cost Recovery Fund

SPECIFIC EXPLANATION:

On December 8,2006, Southwestern Bell Telephone d/b/a AT&T Texas, ("AT&T"), filed a lawsuit against the City of Houston in federal court seeking a declaration and injunction that certain provisions of Chapter 40 of the Code of Ordinances relating to the Utility Relocation Program establishing procedures for relocating privately-owned facilities located in the City's right-of-way is preempted by federal law and state law. AT&T requested damages for facilities required to be relocated by the Sharpstown Drainage Project in the amount of \$419,741.48, plus interest and attorneys' fees. AT&T challenged the City's ordinance as being unconstitutional under both the United States Constitution and the Texas Constitution. AT&T alleged that the City's ordinance violated and is preempted by federal and state law. Beck, Redden & Secrest was engaged as outside counsel to assist the City Attorney in defending the lawsuit. The City filed a motion to dismiss which was granted by the federal court. AT&T has appealed to the Court of Appeals for the Fifth Circuit.

On June 25, 2007, Southwestern Bell Telephone, L.P. d/b/a AT&T Texas filed a second lawsuit in Texas state court, and is again seeking declaratory and injunctive relief, against the Harris County Flood Control District and the City of Houston. AT&T is again requesting a declaration from the Court that certain provisions of Chapter 40 of the Code of Ordinances relating to the procedures established for relocating privately-owned facilities located in the City's right-of-way and elsewhere, to accommodate public works projects are prohibited. The lawsuit challenges the constitutionality of the ordinance and the City's statutory authority of the Utility Relocation Program. AT&T seeks a temporary and permanent injunction that the City may not interfere with its equipment at Forest Hill Street Bridge at Brays Bayou, and require AT&T to bear the cost of relocation, or assess damages if AT&T does not relocate or move its equipment

Houston's Legal Department requests that Council approve a motion to allocate additional funding to a contract for professional legal services with Beck, Redden & Secrest, L.L.P. to provide legal services in connection with this related litigation.

	REQUIRED AUTHORIZATION	ON 90AH 189	$\overline{\Lambda}$
F&A Director:	Other Authorization:	Other Authorization:	7.0
		Muls Aut	A
		Michael S. Marcotte, P.E.	<u> </u>

Director, PW&E

MOTION NO. 2007

MOTION by Council Member Khan that the recommendation of the Mayor's Office of Government Affairs, for membership renewal in the Texas Municipal League, be adopted, and payment for one year membership renewal in the amount of \$72,558.00, is hereby approved by the City Council.

Seconded by Council Member Alvarado

Council Member Wiseman absent on personal business

Council Members Garcia and Berry absent

On 11/14/2007 the above motion was tagged by Council Member Lawrence.

mla

TO: Mayor via City Secretary SUBJECT:	·····		***************************************		Category	Page	Δα	enda li	tem
Annual Membership Renewal in the Texas Municipal League					#	1 of			}
FROM (Department or other	point of origin):		Origin	ation Date	Agen	da Date	J	
Ann Travis, Director				_	17/07		NOV 3	8 20	07
Mayor's Office of Government Affairs				1.1	/ // 0		MOA	1 4 20	007
DIRECTOR'S SIGNATURE:	4			Counc	il District af	fected:	All	*************	
Λ Λ Λ Λ Λ									
D/NA)X	10101								
For additional information co	ntact: Ann	Travis, Direc	tor	Date a	and identific	ation o	forior		
1 obadanional information co		ernment Affa	:		rizing Counc				
P		-247-1520			/06 2006-1				
RECOMMENDATION: (Summ	nary)					······································			
Renewal of membership in	the Texas Mu	ınicipal Leagu	ie						
Amount of Funding: \$72,55	58		F & A Budget	t:			· · · · · · · · · · · · · · · · · · ·		
SOURCE OF FUNDING:		General Fund	[] Grant	Fund	[] Ei	nterpris	e Fund	······································	
	Gen	eral Fund (100	00)						
[] Other (Specify)									
SPECIFIC EXPLANATION:									
TML has a membership in excess of 1,080 cities and exists is an effective grassroots organization for Texas municipalicadvocating positions on pending legislation to members of employs full-time attorneys who are available to provide ad TML sponsors conferences and educational events and purapprised of current issues affecting municipal government.									
TML sponsors conferences	who are avail and educatio	able to provid nal events an	e advice and i d publishes in	inform	ation on mu	ınicipal	legal r	s. TM matters	S.
TML sponsors conferences apprised of current issues a During the last state legislat defeating legislation that wo otherwise be detrimental to immunity and design-build. appear inconsequential at fi an example of legislation that throughout the session on the action required by the end	who are avail and education affecting municitive session, it is session, it is session, it is session, it is session, it is session, it is session at could cost of the year for the session at the session at could cost of the year for the session and had of the year for the session and session at could cost of the year for the session and se	able to provid nal events an cipal government of the continued of the city of Ho so opt out of the city of the cit	e advice and in dispublishes in the nent. distinct its role as spirity and local controle on legistically adept at the nert significant uston \$19 mills of provide informe exemption.	ookesn ookesn ontrol slation alerting . The lion a y	ation on mutional mater nan for citie in any way including bi g cities to le Super Free year. TML a	inicipal ials to s with or that llboard gislatio port ex advised ession	legal r keep n a focus would ls, sove on that cemption d cities , alertin	es. TM matters nembe s on ereign may on law ng citie	s. ers
TML sponsors conferences apprised of current issues a During the last state legislat defeating legislation that wo otherwise be detrimental to immunity and design-build. appear inconsequential at fi an example of legislation that throughout the session on the	who are avail and education affecting municitive session, it is session, it is session, it is session, it is session, it is session, it is session, it is session, it is session, it is session at could cost if it is session at session and it is session at session a	able to provid nal events an cipal government of the city of Howard and advising and advising and advising and and Mumain, and Mumal events and Mumain, and Mumal events and and Mumain, and Author, and and and and and and and and and and	e advice and in dispublishes in ment. If its role as spirity and local concept and local concept at each significant uston \$19 mills or provide informe exemption. If cities on all in ious TML task unicipal Reven	ookesnontrol elation a ymatior	ation on mutional mater nan for citie in any way including bi g cities to le Super Free year. TML a n after the s committees s including li d Taxation a	s with a or that alboard egislation ession s and is utilities and the	legal rekeep not a focus would les, sove that emptical cities alertings sues.	es. TM matters nembe s on ereign may on law ng citie	s. ers is
TML sponsors conferences apprised of current issues a During the last state legislat defeating legislation that wo otherwise be detrimental to immunity and design-build. appear inconsequential at fi an example of legislation that throughout the session on the to action required by the end During the interim, TML will addition, several Council MeIntergovernmental Relations	who are avail and education affecting municitive session, it is se	able to provide nal events and cipal government. Continued nicipal authorolayed a crucia o been espect actually is vertice opt out of the City of Howard and advising served on variant, and Mutarticipation from portant government.	e advice and in dispublishes in ment. dists role as sprity and local concept and local concept at each significant uston \$19 mills or provide informe exemption. gicities on all in ious TML task unicipal Revenom Council duernmental acties is acties and that	ookesn ootrol elation alerting The lion a y matior nterim forces ue and uring the	ation on mutional mater nan for citie in any way including bi g cities to le Super Free year. TML a n after the s committees s including le d Taxation a nis interim p TML has be significantly	s with a or that alboard egislation ession ession ession eriod.	legal rekeep no a focus would ls, sove on that cemptic dicities, alertings alertings are given by the control of the control o	s. TM matters nembe s on ereign may on law ng citie In rnment	s. ers is es
TML sponsors conferences apprised of current issues a During the last state legislat defeating legislation that wo otherwise be detrimental to immunity and design-build. appear inconsequential at fian example of legislation that throughout the session on the food of the interim, TML will addition, several Council Medition, several Relations Affairs office will be coordinated on the federal level, TML alterest telecommunications also continues to advocate for the federal telecommunications also continues to advocate for the federal telecommunications also continues to advocate for the federal telecommunications also continues to advocate for the federal telecommunications also continues to advocate for the federal telecommunications also continues to advocate for the federal telecommunications and the federal telecommunications are the federal t	who are avail and education affecting municitive session, it is se	able to provide nal events and cipal government. CML continued nicipal authorolayed a crucia o been espect actually is vertice opt out of the City of Hose continued to opt out of the grand advising served on variant, and Munarticipation from portant gover bargaining leading lea	e advice and in dispublishes in ment. dists role as sprity and local concept and local concept and local concept at each significant uston \$19 mills or provide informe exemption. gicities on all in its in the exemption of the	ookesnontrol slation alerting. The lion a ymatior onterim forcesue and uring the could nsport	ation on mutional mater nan for citie in any way including bi g cities to le Super Free year. TML a n after the s committees s including le d Taxation a nis interim p TML has be significantly ation appro-	s with a or that alboard egislation ession ession ession ession es and is eriod. Even act priation estion e	legal rekeep no a focus would les, sove con that cemptic decities, alertinessues. See Gove	es. TM matters nembe s on ereign may on law ng citie In rnment TML exas	s. is is t ing
TML sponsors conferences apprised of current issues a During the last state legislat defeating legislation that wo otherwise be detrimental to immunity and design-build. appear inconsequential at firm example of legislation that throughout the session on the to action required by the end of the properties of the control of the federal Council Medition, several Council Meditions of the federal level, TML alternatives of the federal level, TML a	who are avail and education affecting municitive session, it is se	able to provide nal events and cipal government. CML continued incipal authorolayed a crucia or been especially of the City of Hose continued to opt out of the continued for the continuent government, and Mutarticipation from the pargaining leading the council of the c	e advice and id publishes in hent. d its role as sprity and local cal role on legistially adept at early significant uston \$19 mills or provide informe exemption. g cities on all in ious TML task unicipal Revenom Council duernmental active gislation that curity and Transt year and ar Governments	ookesnontrol slation alerting. The lion a ymatior onterim forcesue and uring the could nsport	ation on mutional mater nan for citie in any way including bi g cities to le Super Free year. TML a n after the s committees s including le d Taxation a nis interim p TML has be significantly ation appro-	s with a or that alboard egislation ession ession ession ession es and is eriod. Even act priation estion e	legal rekeep no a focus would les, sove con that cemptic decities, alertinessues. See Gove	es. TM matters nembe s on ereign may on law ng citie In rnment TML exas	s. ers is t ing
TML sponsors conferences apprised of current issues a During the last state legislat defeating legislation that wo otherwise be detrimental to immunity and design-build. appear inconsequential at fir an example of legislation that throughout the session on the to action required by the end During the interim, TML will addition, several Council Melantergovernmental Relations Affairs office will be coordinated on the federal level, TML alterdard telecommunications also continues to advocate for cities. Membership dues reflect an the Bureau of Census supplemented.	who are avail and education affecting municitive session, hould erode municities. TML part to the monitoring embers have so the seminent Dotating similar part collective for adequate I increase of \$1 to the part of the par	able to provide nal events and cipal government. TML continued incipal authorolayed a crucia or been especially of the City of Hose continued to opt out of the continued to opt out of the continued to opt out of the continued for and advising served on variation and Mutarticipation from portant government government government government. See the Council of the Co	e advice and id publishes in a publishes in a publishes in a publishes in a publishes in a published at a publi	ookesn oontrol slation alerting. The lion a y matior nterim forces ue and uring the ons. could nsport	ation on mutional mater nan for citie in any way including bi g cities to le Super Free year. TML a n after the s committees s including bi d Taxation a nis interim p TML has be significantly ation appro-	s with a cor that a co	legal response to the control of the	es. TM matters nembe s on ereign may on law ng citie In rnment TML exas	s. is is t ing
TML sponsors conferences apprised of current issues a During the last state legislat defeating legislation that wo otherwise be detrimental to immunity and design-build. appear inconsequential at firm example of legislation that throughout the session on the to action required by the end of the properties of the control of the federal Council Medition, several Council Meditions of the federal level, TML alternatives of the federal level, TML a	who are avail and education affecting municitive session, hould erode municities. TML part to the monitoring embers have so the seminent Dotating similar part collective for adequate I increase of \$1 to the part of the par	able to provide nal events and cipal government. CML continued incipal authorolayed a crucia or been especially of the City of Hose continued to opt out of the continued for the continuent government, and Mutarticipation from the pargaining leading the council of the c	e advice and id publishes in a publishes in a publishes in a publishes in a publishes in a published at a publi	ookesn oontrol slation alerting. The lion a y matior nterim forces ue and uring the ons. could nsport	ation on mutional mater nan for citie in any way including bi g cities to le Super Free year. TML a n after the s committees s including le d Taxation a nis interim p TML has be significantly ation appro-	s with a cor that a co	legal response to the control of the	es. TM matters nembe s on ereign may on law ng citie In rnment TML exas	s. ers is t ing



1821 Rutherford Lane, Ste 400 Austin, TX 78754 512-231-7400 Fax 512-231-7495

Renewal Notice

City of Houston Ann Travis Director of Government Affairs PO Box 1562 Houston, TX 77251-1562

Account No.	C-960
Date:	10/09/2007
Amount Due:	\$72,558.00

TML Federal ID No: 74-6000125

Membership Dues

For the City's share of the cost of League services including Texas Town & City magazine subscriptions for the period 12/01/2007 - 11/30/2008.

Dues are based on population reported by the member city and supplemented by COG population estimates and/or Bureau of Census estimates, when available.

Please make a copy of this statement and return it with your remittance.

\$72,558.00	DUES BILLED
\$0.00	PAID
\$0.00	ADJ
\$72,558.00	BALANCE

TO: Mayor via City Secretary	REQUEST FOR CO	UNCIL ACTIO	ON	and the second s	
SUBJECT: Declare City of Houston			Page 1 of 1		
FROM (Department or other point, General Services Department	of origin):	Origination	3	Agenda Date NOV 1 4 2007	
DIRECTOR'S SIGNATURE:	10/1/07	Council Dis	tricts affecte	d: B, C, E, F, H and I NOV 2 8 2007	
For additional information contact Jacquelyn L. Nisby 713 -247-18	t: 14	Date and ide		of prior authorizing	
RECOMMENDATION: Declare the	e properties described	in Exhibit "A" s	surplus to the	City's needs.	
Amount and Source Of Funding:	N/A	da	F&A Budge	rt:	
SPECIFIC EXPLANATION: The ow surplus to their needs and available has been determined that the proper	for sale. All City depar	tments with la	nd needs hav		
Therefore, the General Services Dep Exhibit "A", surplus to the City's need		that City Cour	ncil declare th	e properties described in	
IZD:BC:JLN:JES:ddc					
xc: Marty Stein, Anna Russell, Jaco				_	
FOR	BAOK UP	See	Ite.	M 10	
	REQUIRED AUTHO	ORIZATION		CUIC ID# 25 JES 10	
General Services Department:			Department Engineering	t of Public Works &	
Forest P. Christin Is District			mulul:	Shitigor	
ForestR. Christy, Jr., Director Real Estate Division			* * * * * * * * * * * * * * * * * * *	Marcotte, P.E., DEE	

EXHIBIT A

	EXHIB	IT A								
Item No.	Surplu	ıs Prop	perty Available For	Dispositi	on					
Item No.		Dpt.	Address	Parcel No.	Description	Land Size (SF)	Canvassed	Key Map	Council District	HCAD No.
1 1		PW&E	6000 Block of Yele Street	6Y7 0 98	Fermer Water Facility	- 2.066 acres	8/8/07	452D		
2	Ent	PW&E	8600 Block of West Airport	SY7-100	Former Water Facility	31,341 sq. ft.	8/8/07	570C	C	0430620000059
3	Ent	PW&E	9002 Stella Link	SY7-101	Former Water Facility	61,354 sq. ft.	8/8/07	532N	С	0841600000011
4 5	Ent Ent	PW&E PW&E	12500 Block of Frazier River	SY7-102	Former Water Facility	91,900 sq.ft.	8/8/07	415E	<u>B</u> F	0420970000038
1 3	EIIL	PVVAE	11451 New Brook Drive	SY7-103	Former Water Facility	39,659 sq.ft.	8/8/07	529P		0462200000087
6	Ent	PW&E	1400 Block of Hussion (east)	SY7-122	Former Water Facility	5,000 sq. ft.	8/8/07	494S	1	0563100010011
7	Ent	PW&E	1400 Block of Hussion (west)	SY7-123	Former Water Facility	8,355 sq. ft.	8/8/07	494S	l	0352190000048
8	Ent	PW&E	1400 Block of Milby	SY7-124	Former Water Facility	6,080 sq. ft.	8/8/07	494S	ı l	0352180000008
9	Ent	PW&E	1400 Block of Miller	SY7-125	Former Water Facility	5,347 sq. ft.	8/8/07	494S	1	0261090010001
10	Ent	PW&E	Edwards Drive	SY7-142	Former Wastewater Facility	10,800 sq. ft.	8/8/07	375S	В	0731850000374
11	Ent	PW&E	6331 Micollet	SY8-018	Former Water Facility	24,289 sq. ft.	8/8/07	414N	В	0913930000020
12	Gen	PW&E	7800 Block of Tidwell Road	SY7-131	Unused Remaining Right of Way	32,823	8/8/07	455B	В	0761180310481 0761180310482 0761180310483
13	Gen	PW&E	5000 Block of Hirsch	SY8-016	Unused Remaining Right of Way	31,238	8/8/07	454T	В	0661080050173 0661080050174 0661080050175
14	Gen	PW&E	5000 Block of Hirsch	SY8-017	Unused Remaining Right of Way	13,647 sq. ft.	8/8/07	454T	В	0661080120195
15	Ent	PW&E	Old Galveston Road/ Beltway 8	SY6-020	Former Public Utility Site	151 Acres	9/21/05	576Q	E	0612120000007 0151210190017
16	Gen	GSD	803 Ennis	SY7-017	Former Maintenance Facility	49,009 sq. ft.	8/1/06	494N	Н	0022410000001

TO: Mayor via City Secretary REQUEST FOR COUNCIL ACTION

10: Mayor via City Secretary REQUEST FOR COUNCIL ACTION						
SUBJECT: Creation of a collection fee for fa with infractions of Chapter 11 of		Category #	Page Agenda 1 of 1 Item			
FROM (Department or other poin	nt of origin):			May 14 2007		
Houston Fire [Department		11/7/07	Agenda Date		
DIRECTOR'S SIGNATURE:		C	ouncil District			
Phil Boriskie, Fire Chief	if Bas	kie	All			
For additional information contact Captain Karen DuPont 713.247 Fire Chief Phil Boriskie 713.247.	7.4049	a	ate and identi uthorizing Cou 2-527; 6/19/0			
RECOMMENDATION: (Summar Approve the addition of language imposed on those who exceed w violations of City Code.	to the Code of C					
Amount of Funding		F & A Budget		**************************************		
N/A		-				
SOURCE OF FUNDING: [] G	Seneral Fund	[] Grant Fu	nd []	Enterprise Fund		
SPECIFIC EXPLANATION: The Fire Chief requests Council approve an Ordinance that modifies the current Code of Ordinances to impose a 30% collection fee, as allowed by State law, on violators of Chapter 11 of the Code of Ordinances relating to false alarms of monitored alarm systems in commercial businesses. This collection fee will be imposed on those with fines/ penalties that are more than 60 days past due.						
According to Chapter XI of the COH Code of Ordinances, fire alarm systems are required to be registered and issued a permit by the HFD. Chapter XI contains a penalty for building owners that do not bring their system into compliance with COH standards. Many violators were and are repeat offenders that tie up emergency resources putting firefighter lives and those in the community at risk when we are summoned to a false alarm. We realize that an alarm system is not perfect and the current ordinance takes this into account by allowing a permitted system to have a specified number of false occurrences without penalty. Exceeding the number of allowances or failing to permit the system generates a notice of fine to the party responsible for the building.						
Currently HFD responds to an average of 1227 false alarm calls per month and sends out approximately 465 notices of violation per month, assessing a fine of \$300.00 per occurrence. Our current rate of recovery is about 36%. The institution of a collection fee is expected to motivate violators to comply expeditiously.						
	REQUIRED AU	THORIZATION				
F&A Director	Other Authorizat		Other Author	orization:		

City	of Houston,	Texas,	Ordinance	No.	2007-	

AN ORDINANCE AMENDING CHAPTER 11 OF THE CODE OF ORDINANCES, HOUSTON, TEXAS, RELATING TO FIRE ALARM SYSTEMS AND VARIOUS FEES; CONTAINING FINDINGS AND OTHER PROVISIONS RELATING TO THE FOREGOING SUBJECT; PROVIDING FOR A COLLECTION FEE; PROVIDING AN EFFECTIVE DATE; PROVIDING FOR SEVERABILITY: AND DECLARING AN EMERGENCY.

* * * * *

WHEREAS, the City of Houston is a home-rule municipality with full power of local self-government under its Charter, the Texas Constitution, and Chapter 51 of the Texas Local Government Code; and

WHEREAS, Chapter 11 of the Code of Ordinances, Houston, Texas, regulates fire alarm systems, requires a fire alarm permit for operation of a fire alarm system, and imposes fees for excessive false fire alarms; and

WHEREAS, the number of false fire alarms is substantial, and collection of false fire alarm fees requires a significant use of Fire Department personnel and other resources; and

WHEREAS, it is desirable to recover costs associated with collection of false fire alarm fees as much as possible and maximize efficient utilization of available fire department resources; NOW, THEREFORE,

BE IT ORDAINED BY THE CITY COUNCIL OF THE CITY OF HOUSTON, TEXAS:

Section 1. That the findings set forth in the preamble of this Ordinance are determined to be true and correct and are hereby adopted.

Section 2. That Section 11-19 of the Code of Ordinances, Houston, Texas, is hereby amended by adding a new subsection (f) to read as follows:

"(f) Collection fee. A collection fee shall be added to each false fire alarm response fee assessed under this section if the false fire alarm response fee remains unpaid on the 61st day after it is due. Collection fees are due and payable on the day they are added to the false fire alarm response fee. The collection fee shall be 30 percent of the false fire alarm response fee amount unless state law requires a lesser amount, in which case such lesser amount shall apply."

Section 3. That, if any provision, section, subsection, sentence, clause, or phrase of this Ordinance, or the application of same to any person or set of circumstances is for any reason held to be unconstitutional, void or invalid, the validity of the remaining portions of this Ordinance or their application to other persons or sets of circumstances shall not be affected thereby, it being the intent of the City Council in adopting this Ordinance that no portion hereof or provision or regulation contained herein shall become inoperative or fail by reason of any unconstitutionality, voidness or invalidity of any other portion hereof, and all provisions of this Ordinance are declared to be severable for that purpose.

Section 4. The City Council officially finds, determines, recites and declares that a sufficient written notice of the date, hour, place and subject of this meeting of the City Council was posted at a place convenient to the public at the City Hall of the City for the time required by law preceding this meeting, as required by the Open Meetings Law, Chapter 551, Texas Government Code; and that this meeting has been open to the public as required by law at all times during which this Ordinance and the subject matter thereof has been discussed, considered and formally acted upon. The City Council further ratifies, approves and confirms such written notice and the contents and posting thereof.

Section 5. There exists a public emergency requiring that this Ordinance be passed finally on the date of its introduction as requested in writing by the Mayor; therefore, this Ordinance shall be passed finally on such date and shall take effect immediately on its passage and approval by the Mayor.

PASSED AND APPROVED this _	day of, 2007.
Ī	Mayor of the City of Houston

Prepared by Legal Dept. 11/09/2007

Jim Sutherland, Senior Assistant City Attorney

Requested by: Phil Boriskie, Fire Chief, Houston Fire Department