# NOTICE!!

# These documents have been scanned!

# Do not place un-scanned documents beneath this notice!

# Do not remove this notice from this file!

GPO Jacket No. 560-102 Print Order 61540 Rise Business Services, LLC Job=AZ15 4/26/2019

Box Number= AZ15004

## 

## Claim Begin-End: AMC446587-AMC446594

## 1 Initial Receipt



AZ15004-6 AMC450400-AMC453366

#### **United States Department of the Interior Bureau of Land Management** DIV OF LANDS, MINRLS & ENERGY ONE N CENTRAL AVE PHOENIX, AZ 85004 -4427

Phone: 602-417-9200

(	CUSTOMER:
MINE DATA LLC 1629 PIPING ROCK RD PRESCOTT,AZ 86301-4214 US	NTERE NOV 2 0 2017

AMC446589/\$20.00, AMC446590/\$20.00, AMC446591/\$20.00, AMC446592/\$20.00, AMC446593/\$20.00, AMC446592/\$20.00       - n/a -         LOCATABLE MINERALS / MINING CLAIMS- NEW, UNADJUD, ONE OR MORE AUTH NOS / NEW MINING CLAIMS LOCATION FEE       - n/a -         CASES: AMC446587/\$37.00, AMC446588/\$37.00, AMC446589/\$37.00, AMC446590/\$37.00, AMC446591/\$37.00, AMC446590/\$37.00, AMC446593/\$37.00, AMC446592/\$37.00, AMC446593/\$37.00, AMC446594/\$37.00       - n/a -       29         Job Distribution       LOCATABLE MINERALS / MINING CLAIMS- NEW, UNADJUD, ONE OR MORE AUTH NOS / NEW, UNADJUD, ONE OR MORE AUTH NOS / NEW, UNADJUD, ONE OR MORE AUTH NOS / NEW MINING CLAIMS MAINTENANCE FEE       - n/a -       124         3       8.00       CASES: AMC446587/\$155.00, AMC446588/\$155.00,       - n/a -       124	LINE #	QTY	DESCRIPTION	REMARKS	UNIT PRICE	TOTAL
2       NEW,UNADJUD, ONE OR MORE AUTH NOS / NEW MINING CLAIMS LOCATION FEE       - n/a -       29         2       8.00       CASES: AMC446587/\$37.00, AMC446588/\$37.00, AMC446589/\$37.00, AMC446590/\$37.00, AMC446591/\$37.00, AMC446592/\$37.00, AMC446593/\$37.00, AMC446592/\$37.00       - n/a -       29         3       LOCATABLE MINERALS / MINING CLAIMS- NEW,UNADJUD, ONE OR MORE AUTH NOS / NEW MINING CLAIMS MAINTENANCE FEE       - n/a -       124         3       8.00       CASES: AMC446587/\$155.00, AMC446588/\$155.00,       - n/a -       124	1	8.00	NEW,UNADJUD, ONE OR MORE AUTH NOS / NEW MINING CLAIM PROCESSING FEE <b>CASES:</b> AMC446587/\$20.00, AMC446588/\$20.00, AMC446589/\$20.00, AMC446590/\$20.00, AMC446591/\$20.00, AMC446592/\$20.00,		- n/a -	160.00
NEW,UNADJUD, ONE OR MORE AUTH NOS / NEW MINING CLAIMS MAINTENANCE FEE38.00CASES: AMC446587/\$155.00, AMC446588/\$155.00,	2		NEW,UNADJUD, ONE OR MORE AUTH NOS / NEW MINING CLAIMS LOCATION FEE <b>CASES:</b> AMC446587/\$37.00, AMC446588/\$37.00, AMC446589/\$37.00, AMC446590/\$37.00, AMC446591/\$37.00, AMC446592/\$37.00,		- n/a -	296.00
AMC446591/\$155.00, AMC446592/\$155.00, AMC446593/\$155.00, AMC446594/\$155.00	3	8.00	NEW,UNADJUD, ONE OR MORE AUTH NOS / NEW MINING CLAIMS MAINTENANCE FEE <b>CASES:</b> AMC446587/\$155.00, AMC446588/\$155.00, AMC446589/\$155.00, AMC446590/\$155.00, AMC446591/\$155.00, AMC446592/\$155.00,		- n/a -	1240.00

		PAYMENT INFORMATION		
NOTE: It	tems will appear on c	redit card statement as "Bureau of Land	Mgmt CO".	
1	AMOUNT:	1696.00	POSTMARKED:	N/A
	TYPE:	CREDIT CARD	RECEIVED:	11/14/2017
	NAME:	MINE DATA LLC		

No:

4016847

Receipt

ll lf i	1629 PIPING ROCK RD PRESCOTT AZ 86301-4214 US		
CARD NO:	XXXXXXXXXXXX7062	AUTH CODE: 21006G	
NAME ON CARD:	MICAH J SCHISEL		
EXPIRES:	01/2021		
SIGNATURE:			

## REMARKS

This receipt was generated by the automated BLM Collections and Billing System and is a paper representation of a portion of the official electronic record contained therein.

# NOTICE!!

# These documents have been scanned!

## Do not place un-scanned documents beneath this notice!

# Do not remove this notice from this file!

GPO Jacket No. 560-102 Print Order 61540 Rise Business Services, LLC Job=AZ15 4/26/2019

Box Number= AZ15004

Claim Begin-End: AMC446587-AMC446594

2 Correspondence



AZ15004-6 AMC450400-AMC453366



## United States Department of the Interior

BUREAU OF LAND MANAGEMENT Arizona State Office One North Central Avenue, Suite 800 Phoenix, Arizona 85004-4427 www.blm.gov/az/ FEB 1 5 4019

In Reply Refer To: 3800 (AZ-9200) PB AMC446587; AMC451779

CERTIFIED MAIL - RETURN RECEIPT REQUESTED 9214 8901 9403 8378 9321 03

#### NOTICE

STACEY RECORD 3722 LONGHORN DR NW BREMERTON, WA 98312-9622 This Notice Affects Those Claims Shown in the Block Below.

AMC446587; AMC446588; AMC451779; AMC451780

HASSA GOLD 1; HASSA GOLD 3; HASSA GOLD 2; HASSA GOLD 4

Additional Processing Fees Required

The Arizona State Office, Bureau of Land Management, received your Affidavit of Labor or Notice of Intent to Hold for the 2018 assessment year.

Due to a processing fee increase effective October 1, 2018, we did not receive sufficient fees with your document. The fee increased from \$10 per mining claim to \$15 per mining claim.

Therefore, you are required to submit an additional payment in the amount of \$5.00 per claim, within 30 days of receipt of this notice or your claim(s) will be declared forfeited.

Please include your Arizona Mining Claim (AMC) serial number(s) and claim name(s) when submitting the additional fees. If additional information is required, please contact Pauline Brown at 602-417-9360.

Iddo for

Lucas Lucero Deputy State Director Lands, Minerals and Energy Division



Date Produced: 03/04/2019

ConnectSuite Inc.:

1

The following is the delivery information for Certified Mail<sup>™</sup>/RRE item number 9214 8901 9403 8378 9321 03. Our records indicate that this item was delivered on 03/01/2019 at 03:32 p.m. in BREMERTON, WA 98312. The scanned image of the recipient information is provided below.

Signature of Recipient :

Jan Kend Tom Reised

Address of Recipient :

3772 Conghara Da Bre menton, WH 1831

Thank you for selecting the Postal Service for your mailing needs. If you require additional assistance, please contact your local post office or Postal Service representative.

Sincerely, United States Postal Service

The customer reference number shown below is not validated or endorsed by the United States Postal Service. It is solely for customer use.

Customer Reference Number:

C1223394.7002216

# NOTICE!!

## These documents have been scanned!

# Do not place un-scanned documents beneath this notice!

# Do not remove this notice from this file!

GPO Jacket No. 560-102 Print Order 61540 Rise Business Services, LLC Job=AZ15 4/26/2019

Box Number= AZ15004

## Claim Begin-End: AMC446587-AMC446594

**3** Transfers




AZ15004-6 AMC450400-AMC453366

2019-0016673 04/11/2019 11:10 Leslie M. Hoffma OFFICIAL RECORDS MINE DATA LLC	QCD Page: 1 of 1 OF YAVAPAI COUNTY \$15.00 446587
Return to:	INTIGE RACINGS PACKED SHALL PARKS. INTIT
Gerald E Anderson 3021 Ridge Dr. E West Fargo, ND 58078	201 201
West Fargo, ND 58078	2019 APR 18 F
QUIT CLAIM DEED	A R A
FOR VALUABLE CONSIDERATION, the sufficiency and receipt Mine Data LLC does hereby forever que	t of which is herebacknowledged, uit claim all his right title and interest in
,	dge Dr. E
West Fa IN WITNESS WHEREOF, grantor has executed this instrument as of thi	rgo, ND 58078 s 11 day of April . 2019
Mine Data LLC - Managing Member/ Sole Member. MICAH	7/1/
Exempt from A.R.S. 11-1133 and 11-1137(B) by A.R.S. 11-1134(A	A)(6)
STATE OF ARIZONA ) ) ss. County of <u>/uvapa</u> )	
SUBSCRIBED AND SWORN TO before me, a Notary Public, this	day of, 20_19
By: <u>Micah Schisel</u> Notary Public <u>Mil Maytu</u> My Commission Expires <u>May</u> 26, 2021	MILES KASTNER Notary Public - State of Artzona YAVAPAI COUNTY My Commission Expires May 20, 2021

Hassa Gold 7 AMC# 446590 Legal: E 1/2 of the NW 1/4 of the SE 1/4 of Section 22 Township 12N Range 3W

> Form MCF120 Revised July 2014

This form is available from the Arizona Geological Survey and may be reproduced.



Prescold 203 50 RECEIVED OFFICE Gurley 21 2: 42, 86361 PHOENIX. ARIZONA 24 473

85004-442700

2019 APR

8 1

Khoenix PHEL AZ 852 17 APR '19 PHOENIX en tra 5, 8501 FOREVER Ave Ste 800 6580326222

United States Department of the Interior Bureau of Land Management		Receipt	
DIV OF LANDS, MINRLS & ENERGY ONE N CENTRAL AVE PHOENIX, AZ 85004 -4427 Phone: 602-417-9200	No:	4433339	
Transaction #: 4552625 Date of Transaction: 04/22/2019			
CUSTOMER:			
MICAH SCHISEL 1629 PIPING ROCK RD			

LINE #	QTY	DESCRIPTION	REMARKS	UNIT PRICE	TOTAL
1	1.00	LOCATABLE MINERALS / MINING CLAIMS- NOT NEW-UNADJUD,ONE AUTH NO. ONLY / MINING CLAIM MONEY RECEIVED CASES: AMC446590/\$20.00	TRF/1	- n/a -	20.00
TOTAL:					\$20.00

	PAYMENT INFORMATION						
1	AMOUNT: 20.00 POSTMARK						
	TYPE:	CHECK	RECEIVED:	04/22/2019			
	CHECK NO:	699					
		SCHISEL, MICAH 1629 PIPING ROCK RD PRESCOTT AZ 86301-4214 US					

### REMARKS

This receipt was generated by the automated BLM Collections and Billing System and is a paper representation of a portion of the official electronic record contained therein.

\$5 REFUND PROCESSED ON G/13/2019, FOR OVER PAYMENT OF FEES- PM

PRESCOTT,AZ 86301-4214 US

Authorized Date06/13/2019

Instructions to Accounts AZ BLM REFUND \$5, TO MICAH SCHISEL; FOR OVERPAYMENT OF FEES, ON AMC446590, RECEIPT #4433339. RM

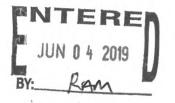
Login ID6222 Entry Date06/13/2019 Total Amount\$5.00

	2019-0024908 05/21/2019 04:58:30 Leslie M. Hoffman OFFICIAL RECORDS OF YAVAPAI COUNTY \$15.00 446587 MINE DATA LLC
Return to:	III MADRICHEA, LEACHAR KAARGORISHING HIRANDOLIKA III III
Micah Schisel 1629 Piping Rockrd Prescoft AZ 86301	
Prescoft AZ 86301	
QUIT CLAIM DEED	
	ciency and receipt of which is hereby acknowledged, hereby forever quit claim all his right, title and interest in
the unpatented mining claims described on the supplemented herein by reference, to Aaron Slack & Lora Slack	nck P.o Box 1375
IN WITNESS WHEREOF, grantor has executed this in	Dewey, AZ 86327 strument as of this 21 day of May , 2019
	- 2//
Mine Data LLC - Managing Member/ Sole Men Exempt from A.R.S. 11-1133 and 11-1137(B) by A	A.R.S. 11-1134(A)(6)
STATE OF ARIZONA )	X. A
County of Yavapai ) ss.	
SUBSCRIBED AND SWORN TO before me, a Notary	Public, this 21st day of May , 29.19
By: Micah Schisel	
Notary Public Margo 200	SHARALE PARNELL
My Commission Expires 073 2022	Notary Public Arizona Yavapai County Commission # 548113 My Comm. Expires Jul 31, 2022
	Junite and the and the attraction of the attract

Hassa Gold 6 AMC# 446589 Legal: W 1/2 of the NW 1/4 of the SE 1/4 Section 22 Township 12N Range 3W

> Form MCF120 Revised July 2014

This form is available from the Arizona Geological Survey and may be reproduced.



# 44638

2019-0024909 05/21/2019 04:58:30 Leslie M. Hoffman OFFICIAL RECORDS OF YAVAPAI COUNTY \$15.00 44658
Return to:
Micah Schisel 1629 Piping Rock rd Prescoff AZ, 86301
QUIT CLAIM DEED
FOR VALUABLE CONSIDERATION, the sufficiency and receipt of which is hereby acknowledged, <u>Mine Data LLC</u> does hereby forever quit claim all his right, title and interest in
the unpatented mining claims described on the supplemental attachment, attached hereto and incorporated herein by reference, to Aaron Slack & Lora Slack P.o Box 1375
Dewey, AZ 86327
IN WITNESS WHEREOF, grantor has executed this instrument as of this <u>21</u> day of <u>May</u> , 20 <u>19</u> <u>Mine Data LLC - Managing Member/ Sole Member. MICAH SCHISEL</u> Exempt from A.R.S. 11-1133 and 11-1137(B) by A.R.S. 11-1134(A)(6)
Exempt from A.R.S. 11-1133 and 11-1137(B) by A.R.S. 11-1134(A)(6)
By: Micah Schisel
Notary Public And Call De Sharai e parnell
My Commission Expires 073 2022 Notary Public - Arizona Yavapai County Commission # 548113 My Comm. Expires Jul 31, 2022

Hassa Gold 8 AMC# 446591 Legal: E 1/2 of the SE 1/4 of the SW 1/4 Section 22 Township 12N Range 3W

> Form MCF120 Revised July 2014

This form is available from the Arizona Geological Survey and may be reproduced.



BLM State office 1 N. Central ave Ste 800 Phoenix AZ, 85004

بالإلىبينا وإردار وليبيها والمتالي المتارينين المترا البوايات

FHOENIX A7 852 22 MAY '19 PM 3L

RECEIVED BLM A SEFUSE

2019 MAY 23 P 1: 13

PHOENIX. ARIZONA

Mine Data LLC 1629 Piping Roch rd Prescott AZ 86301

85004-442700

#### Receipt

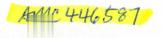
<b>United States Department of the Interior</b> <b>Bureau of Land Management</b> DIV OF LANDS, MINRLS & ENERGY	Receipt		
ONE N CENTRAL AVE PHOENIX, AZ 85004 -4427 Phone: 602-417-9200	No:	4462803	
Transaction #: 4582654 Date of Transaction: 05/24/2019			
CUSTOMER:			
MICAH SCHISEL 1629 PIPING ROCK RD PRESCOTT,AZ 86301-4214 US			

LINE #	QTY	DESCRIPTION	REMARKS	UNIT PRICE	TOTAL
1	1.00	LOCATABLE MINERALS / MINING CLAIMS- NOT NEW-UNADJUD,ONE AUTH NO. ONLY / MINING CLAIM MONEY RECEIVED CASES: AMC446589/\$60.00	TRF/4	- n/a -	60.00
TOTAL:					\$60.00

		PAYMENT INFORMATION		
1	AMOUNT:	60.00	POSTMARKED:	N/A
	TYPE:	CHECK	RECEIVED:	05/23/2019
	CHECK NO:	700		
		SCHISEL, MICAH 1629 PIPING ROCK RD PRESCOTT AZ 86301-4214 US		

## REMARKS

This receipt was generated by the automated BLM Collections and Billing System and is a paper representation of a portion of the official electronic record contained therein.



Return to:
Micah Schisel
1629 Piping Rock rd
Prescott AZ, 86301

#### QUIT CLAIM DEED

8

FOR VALUABLE CONSIDERATION, the sufficiency and receipt of which is hereby acknowledged,
the unpatented mining claims described on the supplemental attachment, attached hereto and incorporated
herein by reference, to Stacey Record. 3722 Longhorn dr. NW
Ph # 260 -621-1336 Brangeton 11/4 98312
IN WITNESS WHEREOF, grantor has executed this instrument as of this <u>9</u> day of <u>March</u> , 2018
Mine Data LLC - Managing member / Micah Schiel
Exempt from A.R.S. 11-1133 and 11-1137(B) by A.R.S. 11-1134(A)(6)
STATE OF ARIZONA ) SS. County of <u>Yaupan</u> ) SS. County of <u>Yaupan</u> ) SS. County of <u>Yaupan</u> ) SS.
SUBSCRIBED AND SWORN TO before me, a Notary Public, this day of, 20_18_
By Micah Schisel
Notary Public OKya Rantilla
My Commission Expires //0/08/01
Hassa Gold #1 AMC # 446587
Legal Description: E'/2 of the NW14 of the NE14
of section 22, Township 12N Range 3W

Form MCF120 Revised July 2014

This form is available from the Arizona Geological Survey and may be reproduced.

# 4110889

NTERE MAR Z 9 2013 tax BY:

Return to: Micah Schisel 1629 Piping Rock rd Prescott AZ, 86301 QUIT CLAIM DEED FOR VALUABLE CONSIDERATION, the sufficiency and receipt of which is hereby acknowledged, Mine Data LLC does hereby forever quit claim all his right, title and interest in the unpatented mining claims described on the supplemental attachment, attached hereto and incorporated herein by reference, to Stace, Record 3722 Longhorn dr. NW Ph # 360-621-1376 Bremerton WA 98312 IN WITNESS WHEREOF, grantor has executed this instrument as of this \_ day of \_ March \_, 2018 Mine Data LLC - Micah Schisel managing Member Exempt from A.R.S. 11-1133 and 11-1137(B) by A.R.S. 11-1134(A)(6) TONYA R CASTILLO STATE OF ARIZONA Notary Public - Arizona Yavapai County ) ss. My Comm. Expires Oct 28. 2021 County of <u>Yawana</u> SUBSCRIBED AND SWORN TO before me, a Notary Public, this 9th day of March, 2018 By: Micah Schisel Notary Public Jonya RCastello DENIX. ARIZ 10/28/2021 My Commission Expires \_ Hassa Gold #3 AMC #446588 Legal Description: W1/2 of the SW1/4 of the NE1/4 section 22, Township 12N, Range 3W

This form is available from the Arizona Geological Survey and may be reproduced.



Form MCF120 Revised July 2014 When Recorded, MAIL TO:

m/

2018-0011962 QCD 03/09/2018 12:36:37 PM Page: 1 of 2 Leslie M. Hoffman OFFICIAL RECORDS OF YAVAPAI COUNTY \$15.00 MICAH SCHISEL

副组织结束代码 建成合成 化合成化合成 经分析 计分析法 网络小麦属 网络小麦属

1018 MAR 12

GENIX, ARIZANA

S PAGE 2

Quit Claim Deed

# MINE DATA LLC STACEY RECORD

When Recorded, MAIL TO:

2018-0011961 QCD 03/09/2018 12:36:37 PM Page: 1 of 2 Leslie M. Hoffman OFFICIAL RECORDS OF YAVAPAI COUNTY \$15.00 MICAH SCHISEL

副目前 网络金属钢像 网络多油钢像 的复数 机动力 机力量 化分析 化合合物 化合合物 化合金 网络小银石

ZOLO MAR 12 P

ε Ω

HOEWX, ARREAV

PAGE 2 SEE

Quit Claim Deed

STACEY RECORD

MINE DATA LLC

Ý

#### **\*United States Department of the Interior Bureau of Land Management** DIV OF LANDS, MINRLS & ENERGY ONE N CENTRAL AVE PHOENIX, AZ 85004 -4427 Phone: 602-417-9200

Receipt

No:

4110889

**Transaction #:** 4224021 **Date of Transaction:** 03/13/2018

#### CUSTOMER:

MICAH SCHISEL 1629 PIPING ROCK RD PRESCOTT,AZ 86301-4214 US

LINE #	QTY	DESCRIPTION	REMARKS	UNIT PRICE	TOTAL
1	1.00	LOCATABLE MINERALS / MINING CLAIMS- NOT NEW-UNADJUD,ONE AUTH NO. ONLY / MINING CLAIM MONEY RECEIVED CASES: AMC446587/\$20.00	TRF/2	- n/a -	20.00
			ΤΟΤΑ	AL:	\$20.00

	PAYMENT INFORMATION							
1	AMOUNT:	20.00	POSTMARKED:	N/A				
	TYPE:	CHECK	RECEIVED:	03/12/2018				
	CHECK NO: 660							
		SCHISEL, MICAH 1629 PIPING ROCK RD PRESCOTT AZ 86301-4214 US						

#### REMARKS

This receipt was generated by the automated BLM Collections and Billing System and is a paper representation of a portion of the official electronic record contained therein.

PRESS FIRMLY TO SEAL

FROM:

#### PRIORITY MAIL POSTAGE REQUIRED



AL

Micah Schisel 1629 Piping Rock rol Prescoft AZ 86301

TO:


IN. Central Ave suite 800 Phoenix AZ, 8500

PHOENIX, ARIZONA



EP14F July 2013 OD: 12.5 x 9.5 EE 2 C 21 UW 8102 VISIT US AT USPS.COM ORDER FREE SUPPLIES ONLINE





# NOTICE!!

## These documents have been scanned!

Do not place un-scanned documents beneath this notice!

## Do not remove this notice from this file!

GPO Jacket No. 560-102 Print Order 61540 Rise Business Services, LLC Job=AZ15 4/26/2019

Box Number= AZ15004

Claim Begin-End: AMC446587-AMC446594

4 Annual Filings



AZ15004-6 AMC450400-AMC453366

· ·					LLL NU
Y		NUTED STATES	(519)	)	14658
Form 3830-	2 DEPARTME	NITED STATES ENT OF THE INTERIOR	- ATT	1. '	
(January 20)		F LAND MANAGEMENT	CUM	FORM APPI	
	MAINTENANCE FE	EE WAIVER CERTIFICA	ATION OF	OMB NO. 10 Expires: Janua	
	SEE INSTR	NUCTIONS ON PAGE 2	-	Express Junu	19 51, 2020
1. This small	I miner waiver is filed for the assessmen rsigned and all related parties owned ten	it year beginning on September	r 1, 2019 and ending on Sept	ember 1, 2020.	I Inited States
of Americ	a on September 1, 2019.				
	rsigned have performed the assessment v signed must file an affidavit of assessme				
4. The under	rsigned understand that if the assessment	t work obligation has not yet co	ome due under 30 U.S.C. 28 (for t	those claims in their first ass	
	f intent to hold reciting this condition maintenance of the second				and that a notice of
intent to h	old for these sites is required to be filed	with the BLM by the December	er 30th following the filing of this	waiver.	
	rsigned understand and acknowledge that with the BLM may result in a fine of up			ecording of a false, fictitious	s, or traudulent
7. The minin	ng claims, mill or tunnel sites for which				
1	CLAIM OR S	SITE NAME		RECORDATION SERI	
1.	Hassa Colo	#	/ AMC		587
2.	Hessa Colo	#2	AMC		88
3.	Hassa Col	16 #3	AMC		79
4.	Hassa Go	10 #4	AMC	451 70	80
5.					- 619
6.				2019 2019	ř <sup>z</sup>
7.				<u>0</u>	
8.				N P	
9.				× 4	. <u>s</u> ĕ.
10.				RET	- A
The owner(s)	(claimants) of the above mining claims	and sites are:		07 -	-17
The Owner(3)	0	4	1,	1 A w	0
	Staron Ke	md	Starow K	erned -	
· · · · · · · ·	(Owner's Name - Please Pr	rint)	- Country A	Owner's Signature)	
	2-1	on Dr NW	Room to	7	98312
	5722 Lmah			1 1/10	
	3777 Long ha		(City)	1 Ug (State)	(Zip Code)
	3777 Long ha (Owner's Mailing Addres		(City)	<u>n</u> (State)	(Zip Code)
	3777 Long ha		(City)	1 Uq (State)	(Zip Code)
	<u>37772</u> Long ha (Owner's Mailing Address (Owner's Name - Please Pr	ss)		(Owner's Signature)	(Zip Code)
	(Owner's Name - Please Pr	rint)	(	(Owner's Signature)	
		rint)			(Zip Code)
	(Owner's Name - Please Pr	rint)	(	(Owner's Signature)	
	(Owner's Name - Please Pr	ss) rint) ss)	(City)	(Owner's Signature)	
	(Owner's Name - Please Pr (Owner's Mailing Addres (Owner's Name - Please Pr	rint) rss)	(City)	(Owner's Signature) (State) (Owner's Signature)	(Zip Code)
	(Owner's Name - Please Pr (Owner's Mailing Addres	rint) rss)	(City)	(Owner's Signature) (State)	
	(Owner's Name - Please Pr (Owner's Mailing Addres (Owner's Name - Please Pr	rint) rss)	(City)	(Owner's Signature) (State) (Owner's Signature)	(Zip Code)
	(Owner's Name - Please Pr (Owner's Mailing Addres (Owner's Name - Please Pr	ss) rint) ss) rint) ss)	(City) (City) (City)	(Owner's Signature) (State) (Owner's Signature)	(Zip Code)
	(Owner's Name - Please Pr (Owner's Mailing Addres (Owner's Name - Please Pr (Owner's Mailing Addres	ss) rint) ss) rint) ss)	(City) (City) (City)	(Owner's Signature) (State) (Owner's Signature) (State)	(Zip Code)
	(Owner's Name - Please Pr (Owner's Mailing Addres (Owner's Name - Please Pr (Owner's Mailing Addres Owner's Name - Please Pr	ss) rint) ss) rint) rint) rint) rint)	(City) (City) (City)	(Owner's Signature) (State) (Owner's Signature) (State)	(Zip Code)
	(Owner's Name - Please Pr (Owner's Mailing Addres (Owner's Name - Please Pr (Owner's Mailing Addres Owner's Name - Please Pr	ss) rint) ss) rint) rint) rint) rint)	(City) (City)	(Owner's Signature) (State) (Owner's Signature) (State) (Owner's Signature)	(Zip Code) (Zip Code)

13 1

			ł
(Owner's Name - Please Print)	(Own	ner's Signature)	
(Owner's Mailing Address)	(City)	(State)	(Zip Code
(Owner's Name - Please Print)	. (Оwл	ner's Signature)	
(Owner's Mailing Address)	(City)	(State)	(Zip Code
(Owner's Name - Please Print)	(Own	er's Signature)	
(Owner's Mailing Address)	(City)	(State)	(Zip Code
	(City)	(State)	(Zip Code
(Owner's Mailing Address) (Owner's Name - Please Print)		(State) er's Signature)	(Zip Code

18 U.S.C. 1001 and 43 U.S.C. 1212 make it a crime for any person knowingly and willfully to make to any department or agency of the United States any false, fictitious or fraudulent statements or representations as to any matter within its jurisdiction.

#### INSTRUCTIONS

- 1. This certification is made under the provisions of 43 U.S.C. § 1744 and 30 U.S.C. §28-28k and the regulations thereunder (43 CFR Part 3830).
- 2. The claimant(s) must fill in the dates in paragraph 1 for the beginning and ending of the assessment year for which this waiver is sought.
- 3. The claimant(s) must fill in the date in paragraph 2 for the beginning of the assessment year for which this waiver is sought.
- 4. All claim and site names and BLM serial numbers must be listed for the mining claims, mill sites, and tunnel sites for which the waiver is sought.
- 5. All owners of the mining claims, mill sites, and tunnel sites and their addresses must be given.
- 6. This waiver form must be signed by all the claimants or their designated agent, in original form. If an agent is designated, a notarized designation of agent, signed by all of the claimants with proper address given, must be submitted with this waiver.
- 7. This form must be filed no later than September 1st for the upcoming assessment year in the BLM State Office where the mining claims or sites are recorded, or the waiver cannot be granted by the BLM. (Example: To obtain a waiver for the assessment year 2012, which begins on September 1, 2011, you must qualify for and file for a waiver no later than September 1, 2011, in the proper BLM State Office.)
- 8. For all mining claims which require assessment work, you must record an affidavit of labor on or before the December 30th immediately following the filing of this waiver. For all other mining claims or sites waived, you must record a notice of intent to hold on or before the December 30th immediately following the filing of this waiver.
- 9. Mill and tunnel sites may also be listed on this waiver and be waived from payment of the maintenance fee. A notice of intent to hold for these sites is required to be filed by the December 30th following the filing of this waiver.

FOR OFFICIAL USE ONLY

Stace 3722 RECEIVED BLM 2019 SEP melon Dr Na PHOENIX, ARIZONA 98312

007244-40028 MoeniX, 008 29 AUG 2019 PM 7 EORE SEATTLE WA SOO 4V antral Aup Barn Swallow



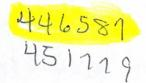
· · .

\*

.

and the second second

Form 3830-2 (January 2017)	UNITED STATES DEPARTMENT OF THE INTER BUREAU OF LAND MANAGEM		446587 () 456771 FORM APPROVED
	MAINTENANCE FEE WAIVER CERT		OMB NO. 1004-0114 Expires: January 31, 2020
	SEE INSTRUCTIONS ON PAG	GE 2	Expres. January 51, 2020
The undersigned and a of America on Septemb The undersigned have p the undersigned must fi The undersigned under a notice of intent to hol The undersigned under intent to hold for these The undersigned under document with the BL	The result of the sessment year beginning on Septer 1 related parties owned ten or fewer mining claims beer 1, $20/9$ . The related parties owned ten or fewer mining claims beer 1, $20/9$ . The related by law for lean affidavit of assessment work required by law for lean affidavit of assessment work with the Bureau stand that if the assessment work obligation has not different to the sessment work obligation has not different to be filed with the BLM by the D stand and acknowledge that pursuant to 43 U.S.C. M may result in a fine of up to \$250,000, a prison to 1 or tunnel sites for which this waiver from payme	r each mining claim listed prior to fili u of Land Management (BLM) by the ot yet come due under 30 U.S.C. 28 (f December 30th following the filing of on this waiver and be waived from pay December 30th following the filing of 1212 and 18 U.S.C. 1001, the filing of term not to exceed five years, or both.	ing this waiver and understand that by filing this December 30th following the filing of this waiv for those claims in their first assessment year onl this waiver. yment of the maintenance fee, and that a notice this waiver. or recording of a false, fictitious, or fraudulent
	CLAIM OR SITE NAME	B	LM RECORDATION SERIAL NUMBER
. Ha	esa Call 6	./	446589
. Has	Sa Gold 8	Ŷ	046591
Hass	a litera		456771
- Mas	ausia		
			P 2
			10 3
•			HOENI
			X N TE
0.			AR D HA
Aa P.O, Loi	of the above mining claims and sites are: VON S/ack (Owner's Name - Please Print) VON I 375 (Owner's Mailing Address) VON S/ack (Owner's Name - Please Print) VON S/ack (Owner's Name - Please Print)	Qa Dewey (Sity) Qora D Dewey (City)	(Owner's Signature) (Owner's Signature) (Owner's Signature) (Owner's Signature) (Owner's Signature) (State) (Zip Code)
	(Owner's Name - Please Print)		(Owner's Signature)
	(Owner's Mailing Address)	(City)	(State) (Zip Code)
	(Owner's Name Please Print)		(Owner's Signature)



5

UNITED STATES DEPARMENT OF THE INTERIOR BUREAU OF LAND MANAGEMENT

RECORDING REQUESTED BY AND WHEN RECORDED, MAIL DOCUMENT TO:

NAME: Stacey Kecord ADDRESS: 3722 Longhom Dr NW Brementon, Wa. 98312

#### FOR COUNTY RECORDER'S USE

AFFIDAVIT OF ANNUAL ASSESSMENT WORK-PROOF OF LABOR

No. of Claims x.

\$10/claim Total due BLM \$

 The undersigned certifies that at least \$100 per claim was expended for development, labor and improvements, or equivalent value added, as the annual assessment work for the assessment year ending September 1, \_\_\_\_\_\_ for the following contiguous unpatented mining claim(s), located in the County of \_\_\_\_\_\_, in the State of California.

BLM Serial No.	Name of Claim	Тр	Rg .	Sec	Mer	County Recordation	Date
AMC 446587		12N	3W	22	14	2017 48212	9-2-17
AMC 446588	Hassa Gold #3	11	N	11	11	2017 482 10	9-2-17
AMC 451779	Hassa Gold #2	15	11	"	11		4-30-18
AMC 451780	Hassy Gold #4	' n	11	11	11	2018 23775	4-30-18
1. 1. 1. 1. 1. 1. 1. 1. 1. 1. 1. 1. 1. 1							8 00
						HO	610
						ENIX,	JAN
						ΙХ.	N SC
			1			ARIZ	8
		2-19				120	

2. Type of labor improvements (specify what was done and give the total value for that labor and improvement to show at least \$100 for each claim). If a geological, geochemical, or geophysical survey was performed, as per 30 U.S.C. 28-1, reference the title of the report of survey, give cost and date of survey and report, and indicate it was filed.

Description of Work Performed	Value of Work Performed	Date Work Was Performed
Maintenance, Testing of Cleanup on each clarm	\$ 150 per	Mauloth
Cleanup on each clann	then Tot 1	flom 12th
	\$ 000 101a1	2018

#4363863

20

3. Residence and mailing address of each person who performed the labor and improvements:

Residence and Mailing Address (please print) Res: 25735 Goldenhill Ave Name (please print) Moffet, 6 81143 13. Danie ecund POB 39 Mailins: Crowe

4. Residence and mailing address of each person who holds and claims the subject mining claim(s) for the valuable minerals contained therein. Be sure to indicate if there is a change of address:

Residence and Mailing Address (please print) econ emeston, Wa 983 aces 5. The undersigned testifies that on the date of ,20 , all monuments required by law were erected upon the subject claim(s), and all notices required by law were posted on the subject claim(s) or copies thereof were in place, and at said date, each corner monument bore or contained markings sufficient to appropriately designate the corner of the claim to which it pertains and the name of the claim(s). I hereby certify under penalty of perjury under the laws of the State of that the foregoing statements are true and correct:

(Signature of person responsible for above statement)

Name (please print)

Title 18 U.S.C. 1001 and 43 U.S.C. 1212 makes it a crime for any person knowingly and willfully to make to any department or agency of the United States any false, fictitious or fraudulent statements or representations as to any matter within its jurisdiction.

Date

United States Department of the Interior		Dessint	
<b>Bureau of Land Management</b>		Receipt	
DIV OF LANDS, MINRLS & ENERGY			
ONE N CENTRAL AVE			
PHOENIX, AZ 85004 -4427	No:	4362863	
Phone: 602-417-9200			
ransaction #: 4480090			٦
ate of Transaction: 02/01/2019			
CUSTOMER:			
STACEY RECORD			
3722 LONGHORD DR NW			

LINE #	QTY	DESCRIPTION	REMARKS	UNIT PRICE	TOTAL
1	1.00	LOCATABLE MINERALS / MINING CLAIMS- NOT NEW-UNADJUD,ONE AUTH NO. ONLY / MINING CLAIM MONEY RECEIVED CASES: AMC446587/\$40.00	POL 2018/4	- n/a -	40.00
TOTAL:					\$40.00

		PAYMENT INFORMATIC	DN
1	AMOUNT:	40.00	POSTMARKED: N/A
	TYPE:	CHECK	RECEIVED: 01/28/2019
	CHECK NO:	200	
		RECORD, STACEY 3722 LONGHORD DR NW BREMERTON WA 98312 US	,

#### REMARKS

## THERE HAS BEEN A FEE INCREASE / PLEASE SEE ENCLOSED FLYER / THANK YOU

This receipt was generated by the automated BLM Collections and Billing System and is a paper representation of a portion of the official electronic record contained therein.

Frein. V Ame 446587-588 earned on pt+4362863. pB 3/13/19 \$10" applied to Ame 451780 w/\$500 from pt+43013470 pB 3/13/19 V Ame 451779 pt w/p #4393470 c \$1500 pB 3/13/19



BREMERTON, WA 98312 US

Login ID 5957 Entry Date03/13/2019 Total Amount\$10.00

## **Original Order Items**

Line	Order#	AuthNos	TransDate	Action	Amount	CostCtr	R Org	BPD Year	Fund
1	4480090	AMC446587 🗸	02/01/2019	MINING CLAIM MONEY RECEIVED	\$40.00	LLAZ920000	LLAZ920000	2019	XXXL65001

## Order Items To Be Generated for Transfer

Lin	e Order#	AuthNos	TransDate	Action	Amount	CostCtr	R Org	BPD Year	Fund
1	4480090	AMC446587 🗸	3/13/2019	MINING CLAIM MONEY RECEIVED	\$-10.00	LLAZ920000	LLAZ920000	2019	XXXL650(
2	4480090	~	3/13/2019	NONREFUNDABLE PROCESSING FEE	\$10.00	LLAZ920000	LLAZ920000	2019	19XL1109

Stally Record 3722 donghorn PRNW Bremerton, Wa 98312

> BLM, Suite 800 One north Central ave Phoenix, Az 85004-4427

TACOMA WA 953 OLYMPIA WA 224 DBC 2018 PM+1 L

FOREVER A UBR

BLM AZ ST

VED TE OFF

2019 JAN 28

T

HOENIX, ARIZON



# United States Department of the Interior

BUREAU OF LAND MANAGEMENT Arizona State Office One North Central Avenue, Suite 800 Phoenix, Arizona 85004-4427 www.blm.gov/az/

FEB 1 5 2019

In Reply Refer To: 3800 (AZ-9200) PB AMC446587; AMC451779

CERTIFIED MAIL - RETURN RECEIPT REQUESTED 9214 8901 9403 8378 9321 03

#### NOTICE

STACEY RECORD 3722 LONGHORN DR NW BREMERTON, WA 98312-9622 This Notice Affects Those Claims Shown in the Block Below.

AMC446587; AMC446588; AMC451779; AMC451780

HASSA GOLD 1; HASSA GOLD 3; HASSA GOLD 2; HASSA GOLD 4

Additional Processing Fees Required

The Arizona State Office, Bureau of Land Management, received your Affidavit of Labor or Notice of Intent to Hold for the 2018 assessment year.

Due to a processing fee increase effective October 1, 2018, we did not receive sufficient fees with your document. The fee increased from \$10 per mining claim to \$15 per mining claim.

Therefore, you are required to submit an additional payment in the amount of \$5.00 per claim, within 30 days of receipt of this notice or your claim(s) will be declared forfeited.

Please include your Arizona Mining Claim (AMC) serial number(s) and claim name(s) when submitting the additional fees. If additional information is required, please contact Pauline Brown at 602-417-9360.

Lucas Lucero Deputy State Director Lands, Minerals and Energy Division Lucas Lucero

#4393470

Robin Record 3722 Longhorn Dr NW Bremerton, WA 98312

> RECEIVED BLM AZ STATE CEFICE 2019 MAR - 8 P 3: 19 PHOENIX. ARIZONA

U.S. Dept. of the Interior BLM Arizona State Office One North Central Ave. Suite 800 Phoenix, AZ 85004-4427



#### \* Domestic only.

# PRIORITY® \* MAIL \*

FLAT RATE ENVELOPE ONE RATE \* ANY WEIGHT\* TRACKED\* \* \* \* INSURED\* \*

PRESS FIRMLY TO SEAL

PRESS FIRMLY TO SEAL

EP14H © U.S

Service; July 2013;

All right

# PRIORITY® \* MAIL \*

DATE OF DELIVERY SPECIFIED\*
 WSPS TRACKING<sup>™</sup> INCLUDED\*
 INSURANCE INCLUDED\*



\* Domestic only

VISIT US AT USPS.COM® ORDER FREE SUPPLIES ONLINE



EP14H July 2013 OD: 10 x 5



United States Department of the Interior			
Bureau of Land Management		Receipt	
DIV OF LANDS, MINRLS & ENERGY			
ONE N CENTRAL AVE			
PHOENIX, AZ 85004 -4427	No:	4393470	
Phone: 602-417-9200			
ransaction #: 4511425			
ate of Transaction: 03/11/2019		Selfsterne selfet :	
CUSTOMER:			
STACEV DECODD	A		

STACEY RECORD 3722 LONGHORD DR NW BREMERTON,WA 98312 US

LINE #	QTY	DESCRIPTION	REMARKS	UNIT PRICE	TOTAL
1	1.00	N (A)   (A)   = V / M   N (A)  (A)  (A)  A   (A)  (A)  A   (A)  (A	ADDITIONAL POL FEES	- n/a -	20.00
			ΤΟΤΑ	AL:	\$20.00

	1 1 1 1 1 1 1 1	PAYMENT INFORMATION	1
1	AMOUNT:	20.00	POSTMARKED: N/A
	TYPE:	CHECK	RECEIVED: 03/08/2019
	CHECK NO:	3589	
		RECORD, THOMAS 3722 LONGHORD DR NW BREMERTON WA 98312 US	

REMARKS

This receipt was generated by the automated BLM Collections and Billing System and is a paper representation of a portion of the official electronic record contained therein.

\$150 applied to Ame 451779 3/13/1988

\$ 500 Applied manually to Ame 451780-from R#4393470 W/RH 4362863 (\$1000) on 3-13-19 PB



https://ilmocop0ap933.blm.doi.net/cgibin/cbsp/zorder

3/11/2019

Login ID 5957 Entry Date03/13/2019 Total Amount\$5.00

### **Original Order Items**

Line	Order#	AuthNos	TransDate	Action	Amount	CostCtr	R Org	BPD Year	Fund
1	4511425	AMC446587 🗸	03/11/2019	MINING CLAIM MONEY RECEIVED	\$20.00	LLAZ920000	LLAZ920000	2019	XXXL65001

#### Order Items To Be Generated for Transfer

Line	Order#	AuthNos	TransDate	Action	Amount	CostCtr	R Org	BPD Year	Fund
1	4511425	AMC446587 🗸	3/13/2019	MINING CLAIM MONEY RECEIVED	\$-5.00	LLAZ920000	LLAZ920000	2019	XXXL650(
2	4511425	~	3/13/2019	NONREFUNDABLE PROCESSING FEE	\$5.00	LLAZ920000	LLAZ920000	2019	19XL1109

#### DEPARTMENT OF THE INTERIOR BUREAU OF LAND MANAGEMENT MINING CLAIMS MC Maintenance Fees Paid Through the BLM Pay Portal (by Date Paid)

#### CBS Receipt: 4244200

Agency Tracking ID: 1535131377 Assessment Year: 2019 Paid On: 8/24/2018 Printed For Lead File # AMC446587

Number of BLM Serial Nr: 16 Total Amount Paid: \$2,480.00

Claim Name	BLM Serial No	Lead File No	Amount Paid
LYNX CREEK GOLD	AMC443774	AMC443774	\$155.00
ROSE CREEK GOLD	AMC443776	AMC443774	\$155.00
LYNX CREEK HONOR	AMC444591	AMC444591	\$155.00
LYNX CREEK HONOR PLA	AMC444592	AMC444591	\$155.00
TURKEY DRAW	AMC444593	AMC444591	\$155.00
HAY PA GOLD 3	AMC445841	AMC445839	\$155.00
HAY PA GOLD 4	AMC445842	AMC445839	\$155.00
HAY PA GOLD 5	AMC445843	AMC445839	\$155.00
HAY PA GOLD 6	AMC445844	AMC445839	\$155.00
HASSA GOLD 6	AMC446589	AMC446587	\$155.00
HASSA GOLD 7	AMC446590	AMC446587	\$155.00
HASSA GOLD 8	AMC446591	AMC446587	\$155.00
HAZARD GOLD MINE	AMC446592	AMC446587	\$155.00
HAZARD GOLD 1	AMC446593	AMC446587	\$155.00
HAZARD GOLD 2	AMC446594	AMC446587	\$155.00
CROOKS CANYON GOLD 3	AMC448956	AMC448956	\$155.00

#### United States Department of the Interior Bureau of Land Management BUSINESS & SUPPORT SVCS DIV ONE N CENTRAL AVE SUITE 800 PHOENIX, AZ 85004 -4427

Phone: 602-417-9200

No:

4244200

Receipt

Transaction #: 4359647 Date of Transaction: 08/24/2018

CUSTOMER:

MICAH SCHISEL 1629 PIPING ROCK RD PRESCOTT,AZ 86301 US

LINE #	QTY	DESCRIPTION	REMARKS	UNIT PRICE	TOTAL
1	1.00	LOCATABLE MINERALS / MINING CLAIMS- NOT NEW-UNADJUD,ONE AUTH NO. ONLY / MINING CLAIM MONEY RECEIVED CASES: AMC443774/\$2480.00		- n/a -	2480.00
			ΤΟΤ	AL: \$2	2,480.00

	PAYMENT INFORMATION						
NOTE: I	NOTE: Items will appear on credit card statement as "BLM O Mining Claim".						
1	AMOUNT:	2480.00	POSTMARKED:	N/A			
	TYPE:	CREDIT CARD	RECEIVED:	08/24/2018			
		MICAH SCHISEL 1629 PIPING ROCK RD PRESCOTT AZ 86301 US					
-	CARD NO:	XXXXXXXXXXX5188	AUTH CODE:	024557			
	NAME ON CARD:	MICAH SCHISEL					
	SIGNATURE:						

#### REMARKS

This receipt was generated by the automated BLM Collections and Billing System and is a paper representation of a portion of the official electronic record contained therein.

(297)		yh
UNITED STATES DEPARTMENT OF THE INTERIOR	10 /	4
BUREAU OF LAND MANAGEMENT		FORM APPROVED
MAINTENANCE FEE WAIVER CERTIFICATION		OMB NO. 1004-0114

OMB NO. 1004-0114 Expires: January 31, 2020

45172

#### SEE INSTRUCTIONS ON PAGE 2

Form 3830-2 (January 2017)

- 1.
- This small miner waiver is filed for the assessment year beginning on September 1, 2018 and ending on September 1, 2019. The undersigned and all related parties owned ten or fewer mining claims, mill, or tunnel sites located and maintained on Federal lands in the United States of America on September 1, 2018 2.
- 3. The undersigned have performed the assessment work required by law for each mining claim listed prior to filing this waiver and understand that by filing this form, the undersigned must file an affidavit of assessment work with the Bureau of Land Management (BLM) by the December 30th following the filing of this waiver. 4.
- The undersigned understand that if the assessment work obligation has not yet come due under 30 U.S.C. 28 (for those claims in their first assessment year only), a notice of intent to hold reciting this condition must be recorded by the December 30th following the filing of this waiver.
- 5. The undersigned understand that mill and tunnel sites may also be listed on this waiver and be waived from payment of the maintenance fee, and that a notice of intent to hold for these sites is required to be filed with the BLM by the December 30th following the filing of this waiver.
- 6. The undersigned understand and acknowledge that pursuant to 43 U.S.C. 1212 and 18 U.S.C. 1001, the filing or recording of a false, fictitious, or fraudulent document with the BLM may result in a fine of up to \$250,000, a prison term not to exceed five years, or both.
- 7. The mining claims, mill or tunnel sites for which this waiver from payment of the maintenance fees is requested are:

CLAIM OR SITE NAME	BLM RECOR	DATION SERIA	AL NUMBER
1. Hassa Gold 1	> AMC	446	587 (91
2. Hassa Gold 3	AMC	446	588
3. Hossa Gold 2	AMC	451	779
4. Hassa Gold 4	AMC	451	780
5.			
6.		-	<b>CD</b> ( ) ( ) ( )
7.		HO	
8.		HOENI	NR
9.		1×.	Solution
10. A tendent of a division of the second	n ann agus an ann a' frigh ann an ann. Taraige ann an ann an ann an ann ann ann ann a	2 -	
The owner(s) (claimants) of the above mining claims and sites are:	อ่าวได้ โดยมาไปสมสารเสียงเป็นสารประโยชิง	N U	man in the property and a second second
$\sim 1$ $\Omega$ $1$	1. 00	ON NO	OFFICE
Starey Kecord	staten Kein	4 5	<u> </u>
(Owner's Name - Please Print)	7 (Dwner's S	ignature)	
3722 Longhom Dr N.W.	Bremerton	Wa	98312
(Owner Mailing Address)	(City)	(State)	(Zip Code)
	* * * * * * * * * * * * * * * * * * * *	nevinx altri	a ha or e grave or het
(Owner's Name - Please Print)	(Owner's S	(markana)	and a second
(Owner 5 Ivane - I lease I link)	(Owner's S	ignature)	
(Owner's Mailing Address)	(City)	(State)	(Zip Code)
(Owner's Name - Please Print)	(Owner's S	ignature)	
(Owner's Mailing Address)	(City)	(State)	(Zip Code)
(Owner's Name - Please Print)	(Owner's S	ignature)	
	REA		
(Owner's Mailing Address)	(City)	(State)	(Zip Code)
Continued on page 2) SEP 10	2018		
BY: BPS	- W		

			• ~
(Owner's Name - Please Print)	(Owr	er's Signature)	
(Owner's Mailing Address)	(City)	(State)	(Zip Code
			ar tai tai tai tai ma ma ma ma m
(Owner's Name - Please Print)	(Own	er's Signature)	
(Owner's Mailing Address)	(City)	(State)	(Zip Code
(Owner's Name - Please Print)	(Own	er's Signature)	
(Owner's Mailing Address)	(City)	(State)	(Zip Code
(Owner's Name - Please Print)	(Own	er's Signature)	a C. Sarada
	(City)	(State)	(Zip Code

- 1. This certification is made under the provisions of 43 U.S.C. § 1744 and 30 U.S.C. §28-28k and the regulations thereunder (43 CFR Part 3830).
- 2. The claimant(s) must fill in the dates in paragraph 1 for the beginning and ending of the assessment year for which this waiver is sought.
- 3. The claimant(s) must fill in the date in paragraph 2 for the beginning of the assessment year for which this waiver is sought.
- 4. All claim and site names and BLM serial numbers must be listed for the mining claims, mill sites, and tunnel sites for which the waiver is sought.
- 5. All owners of the mining claims, mill sites, and tunnel sites and their addresses must be given.
- 6. This waiver form must be signed by all the claimants or their designated agent, in original form. If an agent is designated, a notarized designation of agent, signed by all of the claimants with proper address given, must be submitted with this waiver.
- 7. This form must be filed no later than September 1st for the upcoming assessment year in the BLM State Office where the mining claims or sites are recorded, or the waiver cannot be granted by the BLM. (Example: To obtain a waiver for the assessment year 2012, which begins on September 1, 2011, you must qualify for and file for a waiver no later than September 1, 2011, in the proper BLM State Office.)
- 8. For all mining claims which require assessment work, you must record an affidavit of labor on or before the December 30th immediately following the filing of this waiver. For all other mining claims or sites waived, you must record a notice of intent to hold on or before the December 30th immediately following the filing of this waiver.
- 9. Mill and tunnel sites may also be listed on this waiver and be waived from payment of the maintenance fee. A notice of intent to hold for these sites is required to be filed by the December 30th following the filing of this waiver.

FOR OFFICIAL USE ONLY

Stacey Record 3772 Longhan DrNW Bremmerton, Wa 98312 D OFFICE 2: 49 ARIZONA PHOENIX. **2018 AUG** BLM



One North Central Ave Suite 800

Phoenix

85004-442700

And a second sec

# NOTICE!!

# These documents have been scanned!

# Do not place un-scanned documents beneath this notice!

## Do not remove this notice from this file!

GPO Jacket No. 560-102 Print Order 61540 Rise Business Services, LLC Job=AZ15 4/26/2019



Claim Begin-End: AMC446587-AMC446594

5 Miscellaneous



AZ15004-6 AMC450400-AMC453366

# NO DOCUMENTS FOUND

NO DOCUMENTS FOUND NO DOCUMENTS FOUND

# NOTICE!!

# These documents have been scanned!

## Do not place un-scanned documents beneath this notice!

Do not remove this notice from this file!

GPO Jacket No. 560-102 Print Order 61540 Rise Business Services, LLC Job=AZ15 4/26/2019

Box Number= AZ15004

Claim Begin-End: AMC446587-AMC446594

6 Location Notices-Amendments and Supporting Documents




AZ15004-6 AMC450400-AMC453366

Data Entered: 11/20 /17 RAM	MTP Checked By:
1114nER-	GEO Checked By:
LEAD SERIAL NUMBER: AMC HT450	thru AMC44(05994
NUMBER OF CLAIMS & TYPE:	CHARGES:
	Processing Fee @ $$20 = $
PLACER	Location Fee @ $$37 = $
ASSOCIATION PLACER	Maintenance Fee @ \$155 = $\frac{1}{2}$
MILL SITE	Add'l Maint Fee for Assoc Placer = \$
TUNNEL SITE	SUBTOTAL \$
TOTAL ACREAGE: Per Claim	Other Fees \$
(Placer Only)	Other Fees \$
NUMBER OF LOCATORS:	TOTAL \$
DOCUMENTS RECEIVED VIA : Over-the-Counter	Mail [ ] TIMELY FILED: Yes [ No [ ]
LEGAL DESCRIPTION: T 12N R 3W	SEC
T /3/V R ///	SEC 3
T R	SEC
TR	SEC
T R BLM [ ] FOREST SERVICE [ ]	SUBJ TO PL 359: Yes [ ] No [ ]
SPLIT ESTATE: N/A [ ] SX [ ] PX [ ] OT	THER [ ]
	Flocated on SHRA Land? Yes [ ] No [ ]
RECONVEYED MINERALS ON BLM LAND REQUIRE OPI	
Open to Entry On	
COMMENTS/STATUS: VOID [ ] PARTIALLY VOID	0 [ ] PVT MINERALS [ ] WITHDRAWN LANDS [ ]
OTHER [ ]	
· · · · · · · · · · · · · · · · · · ·	
[ ] Claimant acknowledges that portions of the following	i claim(s) site(s) may be void or voidable.
	Signature of Claimant
Printed Name of Claimant	
•	

2017-0048212 09/18/2017 04:42:40 PH Page: 1 of 2 Leslie M Hoffman OFFICIAL RECORDS OF YAVAPAI COUNTY \$10.00 MINE DATA LLC

THE IN THE ATTACK OF A CARD AND A CARD AND A CARD A

When Recorded Return Here:	•		
1629 Piping Rock Rd Prescott, AZ 86301			
LOCATION NOTICE FOR PLACER MINING CLAIM			-
Amendment BLM Serial #		PHO	and a second sec
NOTICE IS HEREBY GIVEN that the Hassa Gold #1	BLM	HOENIX, ARIZ	C BC
placer mining claim has been located by	Date Stamp		
Mine Data LLC. whose current mailing			BO
address is 1629 Piping Rock Rd			
Prescott, AZ 86301	L	and a second	
The general course of this claim is North to South and	l it is situated in <u>Yavapa</u>	d <u> </u>	
County, Arizona. This claim is <u>1320</u> feet in length and <u>660</u>	feet in width	1.	
20 Total Claim Acreage. This claim runs from the location mor	nument on which this loo	cation notice is	
posted at the <u>SE</u> corner of the claim approximately <u>660</u> feet	in a <u>W</u> direc	tion to the	
SW end line and 1320 feet in a N direction to	the <u>NW</u> end li	ne. This claim is	
marked by four monuments, one at each corner of the claim.			
The location monument on which this notice is posted is situated within	Section <u>22</u> , Tov	wnship	P
12 N, Range 3 W, Gila Salt River Base and Meri	idian, Arizona. This clair	n encompasses	12
portions of the following legal subdivision(s) if located by legal subdivision			4 C
section(s), Township(s) and Range(s)E1/2 of the NW1/4 of the	NE1/4 of S22 T12	N R3W	4
,G			т. О
The locality of this claim with reference to some natural object or perma			
(if any) concerning its locality are as follows: NE corner is 1320'W			1
			511 22
The above in	formation is shown on t	he attached map.	
DATED AND POSTED on the ground this <b>2</b> day of <b>Septem</b>	ber , 2017 .	•	
	, , , , , , , , , , , , , , , , ,		
Print Name(s) Candace Jacobsen			
Signature(s) Candace Jacobsen	······································	<u>*                                    </u>	
		Form MCF102 Revised July 2014	
This form is available from the Arizo	na Geological Survey an	d may be reproduced.	



MINING CLAIM MAP

Form MCF100a Revised July 2014

# 2017-0048210 09/18/2017 04:42:40 PM Page: 1 of 2 Leslie M. Hoffman OFFICIAL RECORDS OF YAVAPAI COUNTY \$10.00 MINE DATA LLC and north and the second s

Page: 1 of 2

Þ C --f--σ പ co  $\infty$ 

#### When Recorded Return Here:

# 1629 Piping Rock Rd Prescott, AZ 86301

LOCATION NOTICE FOR PLACER MINING CLAIM	
Amendment BLM Serial #	
NOTICE IS HEREBY GIVEN that the Hassa Gold #3	
placer mining claim has been located by	Date Stamp
Mine Data LLC. whose current mailing	
address is 1629 Piping Rock Rd	
Prescott, AZ 86301	
The general course of this claim is North to South and	it is situated in <u>Yavapai</u>
County, Arizona. This claim is <u>1320</u> feet in length and <u>660</u>	feet in width.
20 Total Claim Acreage. This claim runs from the location mon	nument on which this location notice is
posted at the <u>SE</u> corner of the claim approximately <u>1320</u> feet	in a N direction to the
NE end line and 660 feet in a W direction to t	
marked by four monuments, one at each corner of the claim.	
The location monument on which this notice is posted is situated within	Section 22 Township
12 N, Range 3 W, Gila Salt River Base and Merio	
portions of the following legal subdivision(s) if located by legal subdivision	
section(s), Township(s) and Range(s) W1/2 of the SW1/4 of the	
	ila Salt River Base and Meridian, Arizona.
The locality of this claim with reference to some natural object or perma	inent monument and additional information
(if any) concerning its locality are as follows:	
NE corner is 1980"W & 1320'S of the NEcorner mar	rker of Section 22
The above inf	formation is shown on the attached map.
DATED AND POSTED on the ground this 2 day of September 2	<b>ber</b> , 20 <u>17</u> .
LOCATOR(s) 🕅 AGENT	
Print Name(s) Candace Jacobsen	
Signature(s) Candact Jacobsen	Form MCF102
	Revised July 2014

			Lode ( ) Plac	
	1 mile		Millsite()ス	OACTES
<u>_</u>	N W Corner NW	VECOTIVET OR REL 19903 Arson	NE corner Section	of ZZ
T	SW CUTNEY	SE COTNET LOCATION Notice	PHOENIX, ARIZO	RECEIVED BLM AZ STATE CET
	· • •			and the second s
	Scale: 1" = 2000 fee			
1. The above map depicts the			n is located in Section (s)	
	<u>N</u> , Range <u>3</u>		alt River Base and Meridi	an,
Cou	nty, Arizona. Total claim acro	eage is 20		
2. The type of corner and locatio Wood 2x2x5 w/4' above grou			er	- A M C
3. The bearings and distances in	degrees and feet between o	laim corners and to a	public land survey monun	nent =
are as depicted on the map.				ດ ປ
4. If the claim is a placer or mills	ite claim with exterior limits c	onforming to legal sub	divisions of the public sur	vey, 🗢
provide a legal description of the	claim W1/2 of the SW	11/4 of the NE1/4 of	of S22 T12N R3W	œ

#### Form MCF100a Revised July 2014

This form is available from the Arizona Geology Survey and may be reproduced.

.

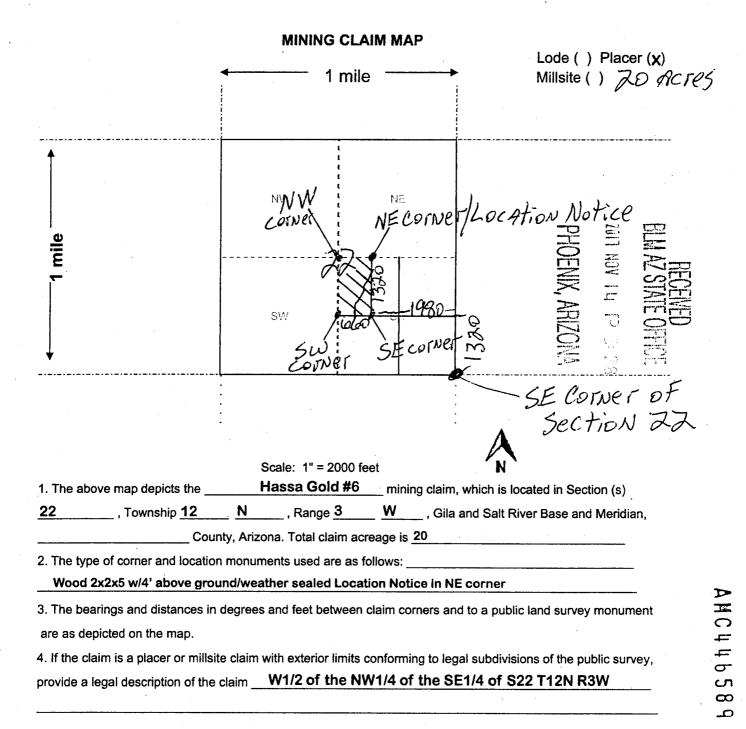
2017-0048207 NML 09/18/2017 04:42:40 PM Page: 1 of 2 Leslie M. Hoffman OFFICIAL RECORDS OF YAVAPAI COUNTY \$10.00 MINE DATA LLC

AHC446589

#### When Recorded Return Here:

1629 Piping Rock Rd Prescott, AZ 86301

LOCATION NOTICE FOR PLACER MINING CLAIM		
Amendment BLM Serial #		C)
NOTICE IS HEREBY GIVEN that the Hassa Gold #6	BLM	
placer mining claim has been located by	Date Stamp	AZ STATE OFF
Mine Data LLC. whose current mailing	p	
address is 1629 Piping Rock Rd		
Prescott, AZ 86301	L	, <u>, , , , , , , , , , , , , , , , , , </u>
The general course of this claim is North to South and	it is situated in Yavapa	I
County, Arizona. This claim is <u>1320</u> feet in length and <u>660</u>	feet in width	
20 Total Claim Acreage. This claim runs from the location mon	ument on which this loc	ation notice is
posted at the <u>NE</u> corner of the claim approximately <u>1320</u> feet	n a S direc	tion to the
SE end line and 660 feet in a W direction to t		
marked by four monuments, one at each corner of the claim.		
The location monument on which this notice is posted is situated within	Section 22 Tow	vnshin
12 N, Range 3 W, Gila Salt River Base and Merid		•
portions of the following legal subdivision(s) if located by legal subdivision	•	
section(s), Township(s) and Range(s) <u>W1/2 of the NW1/4 of the</u>		
	la Salt River Base and I	
The locality of this claim with reference to some natural object or perma	nent monument and ad	ditional information
(if any) concerning its locality are as follows:		
SE corner is 1320'N & 1980' W of the SE corner	marker of Section	22
The above inf	ormation is shown on th	e attached map.
DATED AND POSTED on the ground this <u>2</u> day of <u>Septemb</u>	<b>per</b> , 2017.	· ·
LOCATOR(s) 🛛 AGENT		
Print Name(s) Candace Jacobsen	· · · · · · · · · · · · · · · · · · ·	·
Signature(s)CAMAACL (ACOUSOM		Form MCF102
		Revised July 2014
This form is available from the Arizon	a Geological Survey and	I may be reproduced.



#### Form MCF100a Revised July 2014

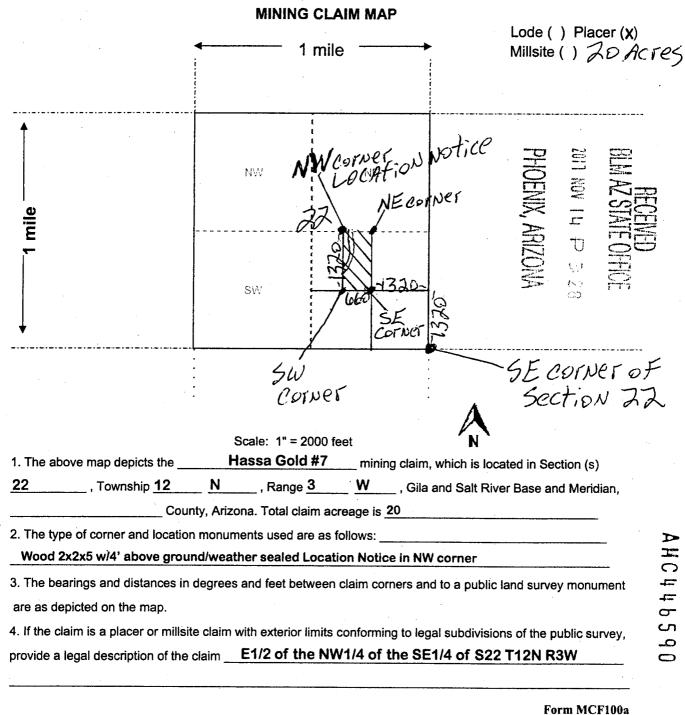
2017-0048206 NML 09/18/2017 04:42:40 PM Page: 1 of 2 Leslie M. Hoffman OFFICIAL RECORDS OF YAVAPAI COUNTY \$10.00 MINE DATA LLC

# In the second of the second second

AMC446590

When Recorded Return Here:

1629 Piping Rock Rd Prescott, AZ 86301	* .			
LOCATION NOTICE FOR PLACER MINING CLAIM				
Amendment BLM Serial #		E		R
NOTICE IS HEREBY GIVEN that the	BLM	)ENIX, ARIZ	Ē	CENI STATE
placer mining claim has been located by	Date Stamp	39	Ū.	90
Mine Data LLC. whose current mailing	Stamp		173 1-5	Ż.
address is 1629 Piping Rock Rd		and of the second second	a yang Tanggan Tanggan	2 J. J.
Prescott, AZ 86301	L			
The general course of this claim is North to South and	it is situated in Yava	nai		
County, Arizona. This claim is <u>1320</u> feet in length and <u>660</u>				
20 Total Claim Acreage. This claim runs from the location mor			nation i	_
	-			5
posted at the <u>NW</u> corner of the claim approximately <u>1320</u> feet				
SW end line and 660 feet in a E direction to t	the <u>SE</u> en	d line. Thi	s claim	is
marked by four monuments, one at each corner of the claim.				· ·
The location monument on which this notice is posted is situated within	Section <u>22</u> ,	T <b>owns</b> hip		
12 N, Range 3 W, Gila Salt River Base and Meri	dian, Arizona. This c	laim enco	mpass	es
portions of the following legal subdivision(s) if located by legal subdivisi	on or the following q	uarter sec	tion(s)	,
section(s), Township(s) and Range(s) _E1/2 of the NW1/4 of the	SE1/4 of S22 T1	2N R3W	1	
,G	ila Salt River Base a	nd Meridia	an. Ariz	- 20na.
The locality of this claim with reference to some natural object or perma				
(if any) concerning its locality are as follows:	· · · · · · · · · · · · · · · · · · ·			
SE corner is 1320'N & 1320'W of the SE corner i	marker of Sectio	n 22		
				<u></u> ·
	formation is shown o	n the atta	ched m	iap.
DATED AND POSTED on the ground this <u>2</u> day of <u>Septem</u>	ber , 20 <u>17</u> .			
Print Name(s) Candace Jacobsen				
Signature(s)			orm M(	
		Revi	sed July	y 2014



Revised July 2014

#### 2017-0048205 NM Page: 1 of 2 09/18/2017 04:42:40 PM Page: 1 of 2 Leslie M. Hoffman OFFICIAL RECORDS OF YAVAPAI COUNTY \$10.00 MINE DATA LLC

IIIII NATATI MALANA INTANA INTANA INTANA INTANA INTANA INTANA INTANA INTANA

When Recorded Return Here:

#### 1629 Piping Rock Rd Prescott, AZ 86301

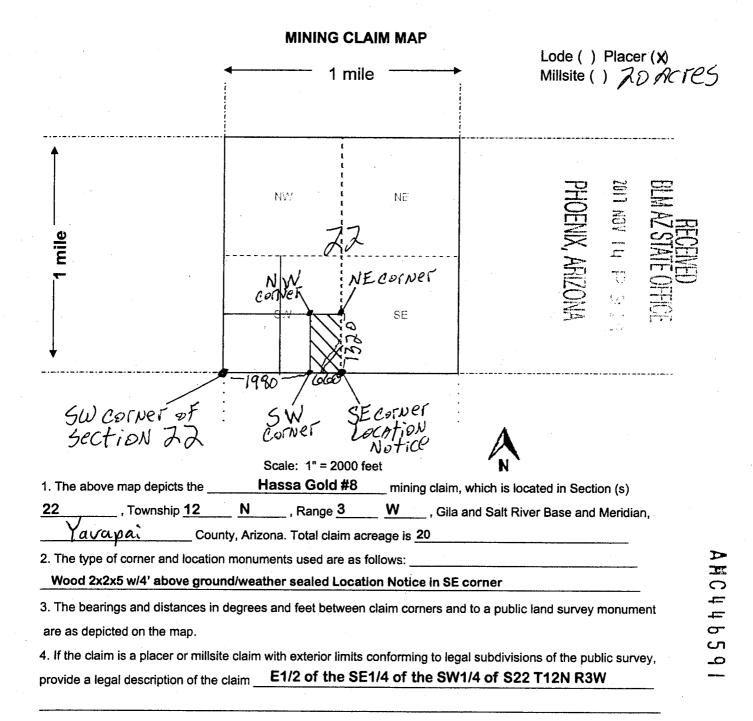
LOCATION NOTICE FOR PLACER MINING CLAIM		
Amendment BLM Serial #		
NOTICE IS HEREBY GIVEN that the Hassa Gold #8	BLM	<u>NIX AUCHVED</u> 2 STATE OFF
placer mining claim has been located by	Date Stamp	
Mine Data LLC. whose current mailing		
address is 1629 Piping Rock Rd		
Prescott, AZ 86301	L, <u>,,,</u>	
The general course of this claim is North to South and	it is situated in Yavapa	<u>I</u>
County, Arizona. This claim is <u>1320</u> feet in length and <u>660</u>	feet in width	·
20 Total Claim Acreage. This claim runs from the location mon	ument on which this loo	ation notice is
posted at the <u>SE</u> corner of the claim approximately <u>1320</u> feet	in a <u>N</u> direc	tion to the
NE end line and 660 feet in a W direction to t	he <u>NW</u> end li	ne. This claim is
marked by four monuments, one at each corner of the claim.		
The location monument on which this notice is posted is situated within	Section 22, Tow	vnship
12 N, Range 3 W, Gila Salt River Base and Merio	dian, Arizona. This clair	n encompasses
portions of the following legal subdivision(s) if located by legal subdivision		
section(s), Township(s) and Range(s) _E1/2 of the SE1/4 of the S	SW1/4 of S22 T12N	R3W
,Gi	la Salt River Base and	Meridian, Arizona.
The locality of this claim with reference to some natural object or perma	nent monument and ad	ditional information
(if any) concerning its locality are as follows:		
SW corner is 1980'E of the SW corner marker of		
The above inf	ormation is shown on t	ne attached map.
DATED AND POSTED on the ground this 2 day of Septemb		· · · · · · · · · · · · · · · · · · ·
	, ,,	
Print Name(s) Candace Jacobsen		
Signature(s) Candard Acousem		
		Form MCF102 Revised July 2014

This form is available from the Arizona Geological Survey and may be reproduced.

AH

1 C 4 4 b

 ပ



Form MCF100a Revised July 2014

2017-0056322 NML 10/30/2017 04:38:28 PM Page: 1 of 2 Leslie M. Hoffman OFFICIAL RECORDS OF YAVAPAI COUNTY \$10.00 MICAH SCHISEL Page: 1 of 2

# In the second state of the

#### When Recorded Return Here

N

#### 1629 Piping Rock Rd Prescott, AZ 86301

LOCATION NOTICE FOR PLACER MINING CLAIM		EN OF REP
Amendment BLM Serial #		SIN SIN
NOTICE IS HEREBY GIVEN that the Hazard Gold Mine	BLM	
placer mining claim has been located by	Date Stamp	S S
Mine Data LLC. whose current mailing		<b>3</b> >> <b>r</b>
address is 1629 Piping Rock Rd		
Prescott, AZ 86301		
The general course of this claim is North to South and	it is situated in Yava	ipai
County, Arizona. This claim is <u>1320</u> feet in length and <u>660</u>	feet in wi	idth.
20 Total Claim Acreage. This claim runs from the location mon	ument on which this	location notice is
posted at the <u>NW</u> corner of the claim approximately <u>1320</u> feet	ina <b>S</b> di	irection to the
SW end line and 660 feet in a E direction to t		
marked by four monuments, one at each corner of the claim.		
The location monument on which this notice is posted is situated within	Section 3	Township
13 N , Range 1 W , Gila Salt River Base and Meri		
portions of the following legal subdivision(s) if located by legal subdivisi		
section(s), Township(s) and Range(s) W 1/2 of the NE 1/4 of th		
,Gi		
The locality of this claim with reference to some natural object or perma		
	320' N and 1320'	
corner marker of Section 10		/
		n the attached map.
DATED AND POSTED on the ground this <b>2nd</b> day of <b>Septer</b>	<u>mber</u> , 20 <u>17</u> .	
LOCATOR(s) AGENT		
Print Name(s) Micah Schisel	· · · · · · · · · · · · · · · · · · ·	
Signature(s)		— Form MCF102
		Revised July 2014

Þ Т П ÷ σ-പ - $\sim$ 

	MINING (	CLAIM MAP		Lodo		lesser (v)
	<b>∢</b> 1 r	nile ———				Placer (X) 20 Acres
•		· · ·				
1				· · · · · · · · · · · · · · · · · · ·		
E e	Location Notice NW Corner NW -660- M	NE E Corner		PHOENIX		HEC BUN AZS
E T			-	)ENIX, ARIZON	0	ME OF
	1.320' SE Swar SE Corner Corn	SE			k y Kura Lin	
NW Of S	Corner ection 10		A	 		
н. На страна стр	Scale: 1" = 20		Ń)			
The above map depicts the			m, which is loc			
			la and Salt Riv	er Base	and M	ieridian,
. The type of corner and locati	•	-				
Wood 2x2x5 w/4' above gro			W corner	<u>-</u>		
B. The bearings and distances				land su	rvey m	onument
are as depicted on the map.						
4. If the claim is a placer or mill	site claim with exterior lir	nits conforming to I	egal subdivisio	ons of th	e publi	c survey,
provide a legal description of th	e claim W 1/2 of th	e NE 1/4 of the	SW 1/4 of \$	S3 T13	N R1\	N

provide a legal description of the claim

Form MCF100a Revised July 2014

2017-0056323 NML 10/30/2017 04:38:28 PM Page: 1 of 2 Leslie M. Hoffman OFFICIAL RECORDS OF YAVAPAI COUNTY \$10.00 MICAH SCHISEL

# 

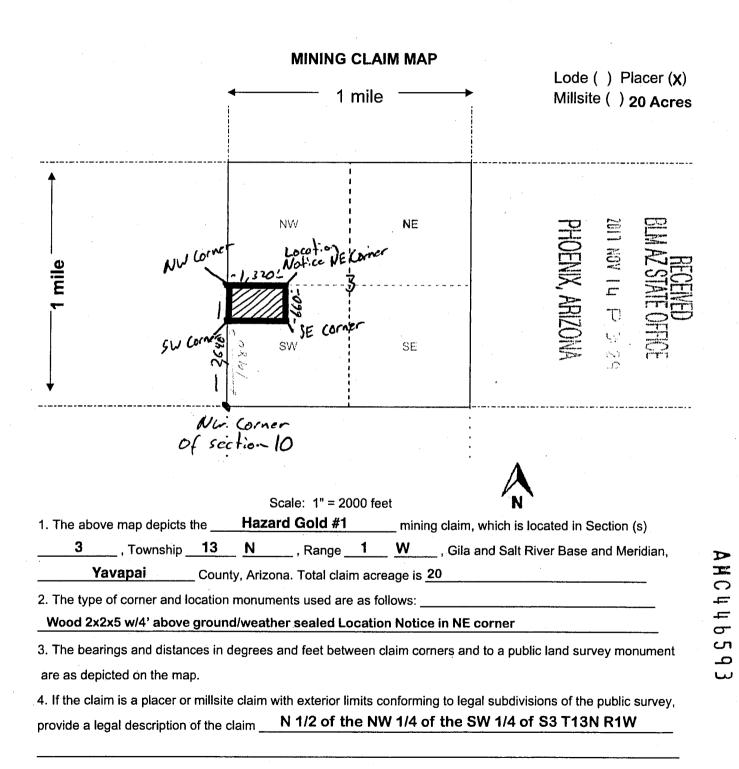
AHC44593

#### When Recorded Return Here

rf/

#### 1629 Piping Rock Rd Prescott, AZ 86301

LOCATION NOTICE FOR PLACER MINING CLAIM		PH	
Amendment BLM Serial #			
NOTICE IS HEREBY GIVEN that the Hazard Gold #1	BLM	NIX,	
placer mining claim has been located by	Date Stamp	HOENIX, ARIZO	
Mine Data LLC. whose current mailing	1		
address is 1629 Piping Rock Rd			
Prescott, AZ 86301	L		l
The general course of this claim is West to East and	it is situated in Ya	avapai	_
County, Arizona. This claim is <u>1320</u> feet in length and <u>660</u>			
20 Total Claim Acreage. This claim runs from the location mon	ument on which t	his location not	ice is
posted at the <u>NE</u> corner of the claim approximately <u>660</u> feet i	na S	direction to the	3
SE end line and 1320 feet in a W direction to t			
marked by four monuments, one at each corner of the claim.			
The location monument on which this notice is posted is situated within	Section 3	, Township	
, Range, Gila Salt River Base and Meric			asses
portions of the following legal subdivision(s) if located by legal subdivision			
section(s), Township(s) and Range(s) N 1/2 of the NW 1/4 of th			
,Gi			
The locality of this claim with reference to some natural object or perma			
(if any) concerning its locality are as follows: NW Corne			IUMALUM
corner marker of Section 10			
	ormation is show		ed map.
DATED AND POSTED on the ground this <u>2nd</u> day of <u>Septer</u>	nber , 20 <u>17</u>	_·	
Print Name(s) Micah Schisel	/	<u></u>	<del></del>
Signature(s)		Forn	n MCF102
		Revised	July 2014



Form MCF100a Revised July 2014

2017-0056324 NML 10/30/2017 04:38:28 PM Page: 1 of 2 Leslie M. Hoffman OFFICIAL RECORDS OF YAVAPAI COUNTY \$10.00 MICAH SCHISEL

# ·新川·新江2月97年148月,146年1月的社社(小田市社社)。他出现中国社社(小田社社)

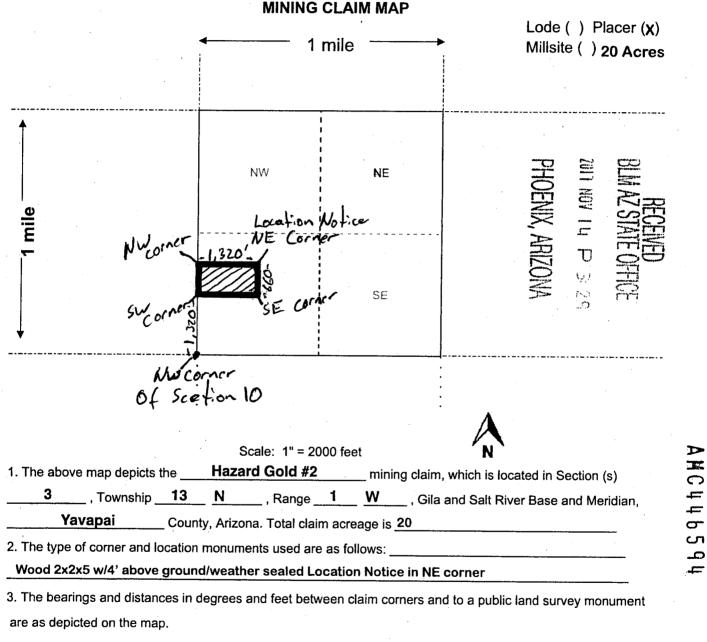
AHC446594

#### When Recorded Return Here

ŊĽ

1629 Piping Rock Rd Prescott, AZ 86301

LOCATION NOTICE FOR PLACER MINING CLAIM		
Amendment BLM Serial #		
NOTICE IS HEREBY GIVEN that the Hazard Gold #2	BLM	
placer mining claim has been located by	Date Stamp	VZSTATE OFFICE WIX, ARIZONA
Mine Data LLC. whose current mailing		
address is 1629 Piping Rock Rd		
Prescott, AZ 86301	L	
The general course of this claim is West to East and	l it is situated in <u>Y</u>	avapai
County, Arizona. This claim is <u>1320</u> feet in length and <u>660</u>	feet in	n width.
20 Total Claim Acreage. This claim runs from the location more	nument on which	this location notice is
posted at the <u>NE</u> corner of the claim approximately <u>660</u> feet	ina <b>S</b>	_ direction to the
SE end line and 1320 feet in a W direction to		
marked by four monuments, one at each corner of the claim.		
The location monument on which this notice is posted is situated within	Section 3	Township
<u>13</u> <u>N</u> , Range <u>1</u> <u>W</u> , Gila Salt River Base and Mer		
portions of the following legal subdivision(s) if located by legal subdivis		
section(s), Township(s) and Range(s) S 1/2 of the NW 1/4 of the		•••
,G		
The locality of this claim with reference to some natural object or perma		
(if any) concerning its locality are as follows: SW Corne	IS 1320 NOI	
corner marker of Section 10	· · · · · · · · · · · · · · · · · · ·	
The above in	formation is show	n on the attached map.
DATED AND POSTED on the ground this <u>2nd</u> day of <u>Septe</u>	<u>mber</u> , 20 <u>17</u>	<b></b> •
I LOCATOR(s) AGENT		
Print Name(s) Micah Schisel		
Signature(s)		Form MCF102 Revised July 2014
This form is available from the Arizo	na Geological Sur	



4. If the claim is a placer or millsite claim with exterior limits conforming to legal subdivisions of the public survey, provide a legal description of the claim \_\_\_\_\_\_S 1/2 of the NW 1/4 of the SW 1/4 of S3 T13N R1W

Form MCF100a Revised July 2014

#### DEPARTMENT OF INTERIOR BUREAU OF LAND MANAGEMENT

#### RUN DATE: 11/14/2017 Page 1 of 1

#### Input Parameters for Geographic Report with Land

System Id = CR

Admin State = AZ

Geo State =

Casetype Begins With

#### Case Disp Txt = AUTHORIZED, CANCELLED, EXPIRED, PENDING, REJECTED, RELINQUISHED, VOID, WITHDRAWN

Mer Twp Rng =

Section =

#### Mtrs = 14 0120N 0030W 022, 14 0120N 0030W 999, 14 0130N 0010W 003, 14 0130N 0010W 999

Commodity =

Commodity Txt =

Pending Org =

Pend Org Decode =

Total Rows Returned: 0

NO WARRANTY IS MADE BY BLM FOR USE OF THE DATA FOR PURPOSES NOT INTENDED BY BLM

#### DEPARTMENT OF INTERIOR BUREAU OF LAND MANAGEMENT

#### Input Parameters for Geographic Report with Land

System Id = CR

Admin State = AZ

Geo State = AZ

**Casetype Begins With** 

#### Case Disp Txt = AUTHORIZED, CANCELLED, CLOSED, EXPIRED, PENDING, REJECTED, RELINQUISHED, VOID, WITHDRAWN

Mer Twp Rng =

#### Section =

#### Mtrs = 14 0120N 0030W 022, 14 0120N 0030W 999, 14 0130N 0010W 003, 14 0130N 0010W 999

Commodity =

Commodity Txt =

Pending Org =

Pend Org Decode =

Total Rows Returned: 0

#### NO WARRANTY IS MADE BY BLM FOR USE OF THE DATA FOR PURPOSES NOT INTENDED BY BLM

446587

RUN TIME: 10:39 AM

Adm State:

#### UNITED STATES DEPARTMENT OF INTERIOR BUREAU OF LAND MANAGEMENT GEOGRAPHIC REPORT WITH LAND Sorted by Meridian Township Range

#### TOWNSHIP 12 NORTH RANGE 3 WEST OF THE GILA AND SALT RIVER MERIDIAN, ARIZONA

				HASSAYAMPA F		$\wedge$	R 3W R 2
52 3 24.85	2 24.83 1 24.81	4 24.81 3 24.84	2 24.85 1 24.89	4 24.91 3 24.94 2 24.96 1 24.99 4	25.00 3 24.98 2 24.98 1 24.96	4 24.97 3 24.99 2 25.01 1 25.03	4 25.06 3 25.11 2 25.15 1 25.20
.18 -	1119576 D/C All Min	(Min Only) 02-95-0029 1119576 D/C All Min			- +	T \TV7	
6.13	6 1122979 D/C All Min	1119576 D/C All Min (Win Only) 02-95-0029	5 1066397 D/C All Min	4	3		. 1
1	D/C All Min	02-95-0029 1122979 D/C All Min	D/C All Min			MS 1570 116.669	
5.07		1000				39140	l i i i i i i i i i i i i i i i i i i i
11 358 D/C		1126683 D/C All Min		· · ·			
_							
94	1.						
.88	7	8	8	9	10	11	12
Let		1.1				1	
61 1	9	1.20	(Min Only) 02-95-0029 1066397 D/C All Min				
.73	-		D/C All Min				
.63				•			
126683 D/C All Min						1	
53	18	1	7	16	15	14	13 į
45 -	(Min Only) 02-95-0029 1075262 D/C All Min						
	11. 358 0/C	# 351 D/C					
52	0/0	0/0		-	Ka	/	
19			(1) O(1)		her fit		
			(Min Only) 02-95-0029 1029594 D/C All Min		3		
77	19	2		21	22	23	24
.94	1000				THE		
126683 /C All Min		NL 375 D/C	B		8		
3							·
1.72			1.2.2				
1	30		29	28	27	26	25
.62	50-			20	27	20	25
4.51		2. 7 6 3	(Min Only) 02-95-0029				
-		1126683 D/C All Min	1001765 D/C All Min				
.40							
52 30							
4.18	31	1129478 D/C All Min	32	33	34	35	36
		AZA 33097					
0.19 5 46.66	6 46.09 7 45.51	4 44.88 3 44.20	2 43.52 1 42.84	4 42.19 3 41.56 2 40.94 1 40.31			
1 359 0/C		AR 026026 2	SG 6/10/1921	<u></u>	Proc 6 (Well Prescott NF	AR 021164 ( PL 167	

STATUS OF PUBLIC DOMAIN LAND AND MINERAL TITLES

INDEX	TO	SE	GREGA	TED TRACTS
RESURVEY			ORIGINA	AL SURVEY
TRACT NO	т	R	SEC	SUBDIVISION
				2-232.002
-				
-				
		-		

FOR ORDERS AFFECTING DISPOSAL OR USE OF UNIDENTIFIED LANDS WITHDRAWN FOR CLASSIFICATION, MINERALS, WATER AND/OR OTHER PUBLIC PURPOSES, REFER TO INDEX OF MISCELLANEOUS DOCUMENTS. MDS 262 NE 263 NW 264 SW AR 034626 R/W Telephone-Telegraph Line 10 Sec 30: Lot 4, E1/2SW1/4

2"N

"w

GSR Mer CURRENT TO NW T <u>12 N</u> R <u>3 W</u> ACAD 11-18-2011

SCALE in chains

WARNING STATEMENT This plot is the Bureou's Record of Title, and should be used only as a graphic display of the towninh survey data. Rec-ords nerved on and reflect title changes which may have been effected by lateral movements of rivers or other bodies of users. Refer to the construct example y have been odies of wate

Last revised: 11/30/2011

		. SUBDIVISION													Acres	Kind of Entry or Purpose	Serial Number or Order Number	· · · ·	· · · ·
SECs		NE 1/-		NW <sup>·</sup>		1	SW				E 1/4		Lots	Other Description					
	_				SW S	E) NE	NW	SW	SE	NEN	W SM	/ SE				lassification, minerals, water, and/or other			
	EN	TIRE TO	OWNSHI	<b>)</b>	1									9N 1E; /		PROCENLGMT PRESCOTT FOREST RESERVE	6	10/21/1899	CHANGED TO PRESCOTT NF ACT 3/4/1907; PROC PART ELIM 10/7/1910;
							1							LOT 1570 (MS);	116.66	PATENT / ME	39140	6/30/1904	MC 511;
			1.2		100		n de la composition d La composition de la co	-						ALL SECS 2, 16, 32, 36;		STATE GRANT	ACT OF CONGRESS	6/20/1910	TITLE TO STATE TO FIX ON APPROVAL OF SURVEY; SUBJECT TO PRIOR RIGHTS;
5														ALL;					
6												10		ALL;					
7				-92	3							1		ALL;					
8		·			4									ALL;					
17		20				8						Ň		ALL;					
18				2	1	3	š							ALL;					
19														ALL;					
20							1							ALL,					
29			2	12	ja Ja	а. Ж	а.							ALL;					
30														ALL;					
31					.0							1		ALL;					
32							24 C							ALL; 16N 1E;		PROC ELIM PRESCOTT NATIONAL FOREST, PROC 6, 10/21/1899		10/7/1910	O OPEN TO ENTRY 11/10/1910;
5														ALL;					
6							1							ALL;					
7														ALL;					
8					÷.									ALL;					
17														ALL;					
18					-0									ALL;					
19				3		50. 6. (1					÷,	24		ALL;					
20					200									ALL;					
29						1.0						:		ALL;					
30						i.						-10		ALL;					
31							signa i				Τ			ALL;					
32					1									ALL;		O OPENING TO ENTRY		11/10/1910	12N 20E;
27														М&В;		HE	PHX-028830	11/18/1915	CANC 8/9/1927;

Last revised: 11/30/2011

	SUBDIVISION																	Acres	Kind of Entry or Purpose	Serial Number or Order Number	<u>_</u>	Remarks
SECs		E 1/				i 1/4		SW 1/4					SE 1/4			Lots	Other Description					
	NE N	WS	W SI	-									E NM	V SW	/ SE	For orders affect	ing disposal or use of unidentified la	ands withdrawn for o	lassification, minerals, water, and/or other p	public purposes, and Inc	ian treaties, ref	er to Index to Miscellaneous Documents
5	4	ŵ	- 18	X	X	X	X	X	X	X	X		- 32									
6			<u>.</u>		1				L				i.		Ŀ		ALL;					
7																	ALL;					
8		6		X	X	Х	X	X	X	X	X	1										4
17		à	1	X	X	х	X	X	X	X	Х		1		14							
18		E.							ľ				1		:		ALL;					
19					1				1				- 13	:	1. 1. 1.		ALL;					
20		de la constante da c	ž., .	X	x	Х	X	Х	X	Х	X				T			-				
29				X	X	х	X	х	X	X	X	T		Τ								
30		\$							Γ						1		ALL;					
31		)	30	Τ			1		Γ	Γ	aliye a						ALL;					
32			Τ	X	X	Х	x	х	x	X	X						16N 1E;		SO WDL STOCK DRIVEWAY	56 (AR-2)	2/4/1919	O PART REV 9/10/1934; SO REV 8/19/1941; PART REV PLO 2860, 1/18/1963;
31		)	x x			1	ľ		Γ			X	x		12				EO WDL PW RESERVE	81	11/26/1921	REV PLO 2720, 7/9/1962;
5			x x			Τ	2		ŀ .	Γ		X	X	X	X	1, 2						
8	x >	$\langle \rangle$	x x	c 3		Γ	L			Γ		X	X	X	X			609.75	SRHE	PHX-059106	10/1/1926	CANC 11/7/1927;
		in the second			di Barra							I	1997 - 1997 1987 -				ALL SECS 2, 16, 32, 36;	- ··· - ··· ·	STATE GRANT	ACT OF CONGRESS	1/25/1927	EXTENDS ACT OF 6/20/1910 TO MINERAL LANDS; SUBJECT TO PRIOR RIGHTS;
20		1	(S		1.15							X	X	X	Х			160.00				
29	x	$\langle \rangle$	x x			Γ			Ι		Τ	X	x	x	x			320.00	PATENT / SRHE	1001765	5/18/1927	11N 3W;
17	x	$\langle \rangle$	x x		ŀ	Γ	Γ		Γ	Γ		X	x	X	x			320.00				
20	x	$\langle \rangle$	x x				Γ			Г	Γ		12					160.00	PATENT / SRHE	1029594	7/23/1929	10N 3W;
5	Т		x x		k	Γ			Γ	Γ		X	X	X	X	1, 2						
8	x >	$\langle \rangle$	x x		1				Γ	Τ	T	X	X	X	X			609.75	PATENT / SRHE	1066397	10/7/1933	
18		2	1.45		1			x	x	X	X				1				O REV STOCK DRIVEWAY, SO 2/4/1919	56 (AR-2)	9/10/1934	
-			ŀ			Γ		Γ.	Γ	Τ				Γ	ŀ		PART DEFICIT;	36.62	IL BASE	126	11/30/1934	6S 20E;
18			, î	T	86 67			x	Γ	T	x		Ş		. jev	3, 4		150.96	PATENT / PS	1075262	4/11/1935	
32		<u>.</u>		x	X	x	X	x	x	1	۰.,		T			3; 4		329.08				h
						Γ	Ĺ		Γ	T	$\top$	T			1. L		PART DEFICIT;		IL BASE	152	6/9/1936	11S 7E;
36		2				1	Γ		Ē	1		Γ					ALL;	640.00	IL BASE	174		28N 1W;
16		1		1	8	<u> </u>	ſ	-	ſ	$\top$		T	>2			<u> </u>	ALL;	640.00	IL BASE	175	7/13/1938	

,

Last revised: 11/30/2011

													JBDIVISION					Acres	Kind of Entry or Purpose	Serial Number or Order Number	ľ	
SECs		IE 1/4		I	NW					i 1/4				E 1/4		Lots	Other Description					
	NEN	W SW	V SE										NW	/ SW	SE	For orders affecting	ng disposal or use of unidentified la		lassification, minerals, water, and/or other	public purposes, and Inc	ian treaties, ref	er to Index to Miscellaneous Documents
5		- 2		Х	Х	Х	X	Х	X	X	X	_		2	14 2417 -			289.65		·		
6	Х	x x	X						10			Х	X	Х	X			289.64				
7		1.4					- K							5	120		ALL;	623.64				
8				х	х	х	X	Х	X	X	х				- N.			320.00				
17				X	X	х	Х	Х	X	X	X							320.00				
18	Х	x x	X	х	х	х	Х					X	x	X	X			471.36				
19							)		Γ			Τ					ALL;	620.52				
20		-		x	х	Х	X,	x	x	X	X	Γ			ja.			320.00				
29				X	x	х	Х	X	X	X	X	Γ			×			320.00				
30	X	x x	X		ф. С						1.2			1	- en			160.00				
32				X	X	х	X	х	X	x	X				. a' .			329.08	SO REV STOCK DRIVEWAY, SO 2/4/1919	56 (AR-2)	8/19/1941	11N 2E;
5		Τ				х	х				T	Τ		Τ	1	3, 4		129.65				
6		X	X					Γ	1.			Τ				1, 2		129.64	PATENT / PX	1119576	4/5/1945	12 1/2N 3W;
5		ľ						x	X					1				80.00				
6											Τ	X	X		1.1			80.00	PATENT / PX	1122979	11/13/1947	10N 3W;
5			1.5		10				100	X	X	Τ						80.00				
6										Τ	Τ	Γ		x	X		· ·	80.00				
7			1	x			х	X			X	Τ			1	1-4		303.64				
18			1	х			х				Τ			Τ		1, 2		141.36				
19				х			X	x		Τ	X	1			3.	1-4		300.52				
29			1	х	х	Х	x	x	X	X	X	Γ		T	1			320.00	· · · · · ·			
30	X	x x	X						- 65	Γ	:	Τ	Τ	1	1			160.00	PATENT / SX	1126683	7/13/1949	10N 4W;
32				х	х	х	Х			T		T			6.021			160.00	PATENT / SX	1129478	7/20/1950	10N 2E;
31	x	x	X	х	x		*			T		Τ			1.000							
32								x	X	X	X	T			T				R/W TRANSMISSION LINE	PHX-083427	7/27/1950	TO TERM 7/26/2000; CASE CLOSED 7/26/2000; REF A-33097;
1								1				1	Ť		T.		ALL;					
2							8				a An 201	1			100		ALL;			1		
3			13							1		T	T	1	1		ALL;					
4		+	1					F		T	1	1	╈		1		ALL;					· <u> </u>

-

Last revised: 11/30/2011

																		Acres	Kind of Entry or Purpose	Serial Number or Order Number		e Remarks
SEC	s	NE	1/4		N	14 SW 1/4					Т		E 1/4		Lots	Other Description		Tund of unity of 1 dipose	Under Hamber	Action Date		
	NE	NW	SW	SE	NEN	WS	WS	E NE	NV	N SV	N SE	E N	EN	W SN	I SE	For orders affec	ing disposal or use of unidentified l	ands withdrawn for	classification, minerals, water, and/or other	public purposes, and Ind	ian treaties, ref	er to Index to Miscellaneous Documents
9	_			1095							200 403	nu Se	2		1		ALL;					
10				10									2		Ż		ALL;					
11					2 H 2												ALL;					
12				248 - A						ĝe - E			-				ALL;					
13					1.200		ł								13		ALL;					
14												2 					ALL;	_				
15					1999			-									ALL;					· · · · · · · · · · · · · · · · · · ·
16									Γ	1	1		6			ч -	ALL;					
21				1			·					2	a' tana ta				ALL;					
22					2.3.4	;	Τ							Τ			ALC					
23					2168312			1			in the second		AN				ALL;					
24				jeta v	1000		Τ	Τ	Т				9	Т			ALL;					· · · · · · · · · · · · · · · · · · ·
25				12			1		T.					Т	1.		ALL;					
26				ŝteri.	12.25		Т		Т			,			Γ	-	ALL;					
27					80 J. 1		ŀ	Τ					1				ALL;					
28				12.2				Τ				Τ	1		Γ		ALL;					
33						Т		Τ			193 193			Τ	1		ALL;					
34					× 	Τ	Т		Τ		1	25	1				ALL;					
35	Π	1				Τ	T	Т				Č.	Τ				ALL;					
36				-3×				Τ		5	12	Τ	5 <sup>1</sup> 20	Τ			ALL; 9N 1E;		DETERMINATION AREA PL 167	AR-021164	7/9/1959	DET COMP 7/20/1967;
32									Τ				1	Τ		3			RW TRANSMISSION LINE	AR-026026	5/16/1960	PREPERMIT; APPVD 7/7/1960; TO TERM 7/7/2010;
31			х	X	i a		ľ					X		(			8N 1E;		PLO REV PW RESERVE 81, EO 11/26/1921	2720		OPEN TO ENTRY 1/7/1963;
6					5		X		X	X						3-7		275.75				
30					хD		X	X	X	X	X	x	X	x	X			458.68				
31	x	X	х	X	X	1	X	X			10	X	×			1-7		641.33	PLO REV WDL STOCK DRIVEWAY, SO 2/4/1919	56 (AR-2)	1/18/1963	OPEN TO ENTRY 7/19/1963;
30								x			X					4			RW TELEPHONE AND TELEGRAPH LINE	AR-034626	11/10/1965	EFF 10/29/1965; TO TERM 10/28/2015;
8	T				x	×	x	x	x	X	X											

Last revised: 11/30/2011

#### TOWNSHIP 12 NORTH RANGE 03 WEST OF THE GILA & SALT RIVER MERIDIAN, ARIZONA

														sioi				Acres	Kind of Entry or Purpose	Serial Number or Order Number		
SECs		IE 1				f 1/4			SW				SE	1/4		Lots	Other Description				· · · · · · · · · · · · · · · · · · ·	
	NEN	WS	SW S	E N	NW	SW	SE	NE	NW	SW	SE	NE	NW	SW	SE	For orders affectin	g disposal or use of unidentified la	ands withdrawn for c	assification, minerals, water, and/or other	public purposes, and ind	ian treaties, ref	er to Index to Miscellaneous Documents
17				×	X	х	X	х	X	х	X							640.00		351		OTHER TPS: 138 5 1/2E, 238 9E, 238 12E, 24S 12E, 1S 13E, 1S 14 1/2E, 238 15E, 1S 16E, 4S 16E, 13S 16E, 22S 16E, 16S 17E, 6S 18E, 22S 19E, 238 19E, 20S 22E, 1S 26E, 14S 27E, 3S 28E, 18S 31E, 2S 32E;
6			3	x				х			х		Γ			3-7		275.75				
, 7	x	X	x )	x								х	X	Х	x			320.00				
18	X	x	x	x								Х	х	х	X			320.00	ðL	358	1/20/1967	OTHER TPS: 12N 4W, 20S 13E, 20S 18E, 22S 10E, 20S 12E, 23S 14E, 13 22S 13E, 23S 16E, 6S 18E, 11S 13W, 23N 13W, 3N 17E, 3 1/2N 28E;
30			ŝ	X	₹ Per		x	х			Х	х	х	Х	x	1-4		458.68				
31	X	X	x )	x x			x	х								2-5		435.33	9L	359	2/6/1967	OTHER TPS: 17N 3E, 18N 3E, 16S 3 1/2E, 14S 5 1/2E, 13S 5 1/2E, 1S 19E, 2S 22E;
31					Τ			Π						Γ		1	÷.	34.40	۱L	362	4/20/1967	12N 4W;
19	X	x	x )	x	Τ	Τ						х	X	X	х			320.00				
20	1			X	x	X	x	х	х	х	х							320.00	UL	375	6/26/1967	1S 17E;
2			x )	x	1.1	x	x	х	х	х	Х	х	X	X	x	1-4		580.00	IL BASE	449	12/17/1968	16N 9W;
32				Τ	T				х					Γ					R/W TRANSMISSION LINE	A-2901	8/2/1969	REL 6/21/1973;
31	100	8			Τ			$\square$				х		Γ		7						
32	333								X				Γ	Γ		4	11N 3W;		RW WATER PIPELINE	A-3794	6/9/1971	REL 2/22/1978;
5			х	x		X	X	х	X	х	Х	х	х	X	х	1-4						
6			X 3	X								х	X	Х	х	1, 2						
7			1.1	X			х	х			Х					1-4						
8	х	x	x	X								х	X	X	х							
17	X	x	X )	x								х	X	X	х							
18	2		10	X			x	х			х		Γ	Γ		1-4		2115.00	LEASE / OG	A-14952	3/25/1981	EFF 4/1/1981; REL 4/10/1984; OG SIM FEB 1985; CASE CLOSED 5/1/198
		-											1	Γ	Γ		TP DEFICIT;	15.44	IL BASE	574	5/31/1983	
5	25 25					X	X	х	Х					X	x	3, 4	S2N2SE;			-		
6	x	x	x )	x							1	х	х									
8	х	x	x	x			- 44					х	X	X	X							
17	x	x	x )	x								х	х	x	х							
18					2.2	2	2. 2 1. 2 1. 1. 2	х			X			Γ		3, 4						
20	x	x	X	x								х	X	X	х							
29	x	x	x )	x								х	X	х	Х		LD TP: 10N 3W;		NORA / CMI	AZA-24411		SEGREGATES THE MINERAL INTEREST FROM APPROPRIATION UNDER THE MINING LAWS AND MINERAL LEASING LAWS; SEG TO TERM 8/7/1993;

Page 5

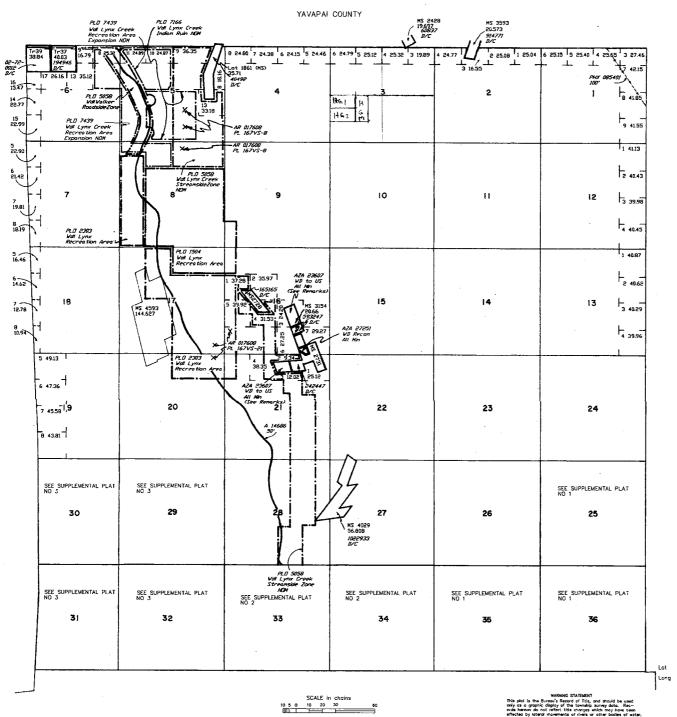
.

Last revised: 11/30/2011

## TOWNSHIP 12 NORTH RANGE 03 WEST OF THE GILA & SALT RIVER MERIDIAN, ARIZONA

																		Serial Number or		
SECs										SU		VISI				Acres	Kind of Entry or Purpose	Order Number	Action Date	e Remarks
0000	N	IE 1/4		N	N 1/4		:	SW	1/4		5	SE 1/	4	Lots	Other Description					
	NE N	W SW	SE	NEN	N SW	SE	NE	NW S	SW S	SE N	NEN	W S	WSE	For orders affecti	ig disposal or use of unidentified la	ands withdrawn for c	lassification, minerals, water, and/or other	public purposes, and Inc	ian treaties, ref	er to Index to Miscellaneous Documents
5							Ī		1.44				11	-	ALL;					
6									12						ALL;					
8															ALL;					
17									20.0 20						ALL;					
18									-		1000				ALL;					
20							·				00.20				ALL;					
29			-						144 A. 1						ALL;		APLN / CMI	AZA-24411		SEGREGATES THE MINERAL INTEREST FROM APPROPRIATION UNDER THE MINING LAWS AND MINERAL LEASING LAWS; SEG TO TERM 7/28/1995; PATENT 02-95-0029, 7/11/1995; LD TP: 5N 2E;
5		-												LYING SOUTH	PART S2NW, N2SW, S2SE, S2N2SE LYING SOUTH AND EAST OF HWY 89;				-	
6						in the second									PART S2NE, N2SE LYING SOUTH AND EAST OF HWY 89;					
8	X	( X	х						s.		X	x >	< X							
17	X X	( X	x						Τ		X	x >	< X							
18							х		1	Х				3, 4						
20	X X	< X	х					1			X	x	< X							
29	x ;	( X	х								X	x )	< X				PATENT / CMI	02-95-0029	7/11/1995	(AZA-24411); LD TP: 10N 3W;
32							Х	x			0.00					0.73	RW TRANSMISSION LINE	AZA-33097	8/12/2005	TO TERM 8/11/2035;

#### TOWNSHIP 13 NORTH RANGE 1 WEST OF THE GILA AND SALT RIVER MERIDIAN, ARIZONA



STATUS OF PUBLIC DOMAIN LAND AND MINERAL TITLES

RESURVEY			ORIC	SINAL SURVEY
TRACT NO	r	R	SEC	SUBDIVISION
37	13N	1₩	6	LOT 3
38	13N	1₩	33	W1/2NW1/4SW1/4NE1/4
	ž	1₩	33	W1/2SW1/4SW1/4NE1/4
	13N	1₩	33	SE1/4NW1/45W1/4NE1/4
	13N	1₩	33	LOT 7

	ORDERS AFFECTING DISPOSAL OR USE OF ENTIFIED LANDS WITHDRAWN FOR CLASSIFICATION
	RALS, WATER AND/OR OTHER PUBLIC PURPOSES
	R TO INDEX OF MISCELLANEOUS DOCUMENTS.
DIST	NO 2
A!! T;	o included in Wal Prescott NF Proc 6 10/21/10
A/I T	included in Determination Arec PL 157 3/18/
AR O	17608
0 10	tpr 248 1/29/1935 Wdl WP 9 (AR-6) includes
	ands lying within 50' of center line of Trans
	Secs 30, 31, 32
Secs	30, 31 - Lot Acreage is not correct, due to
	curate Mineral Surveys Resurveys pending.
NDS	225 NE
	225 NW
	227 SW
	228 SE
	229 SE
	(23 32
A 84	60 PL 359 within
	ec 36
AZA	23607 WD to US All including Road Esmt within
μ	5 5774 - HAR (De. Oct He 242447)
	'S 2734 : M&B (Re: Pot No 242447)
	S 3154 : Mad (Re: Pot No 242447)
M	S 3154 : M&B (Re: Pat No 593247)
M. AZA	S 3154 : M&B (Re: Pat No 593247) 30012PT WD to US All including Road Esmt wit
M. AZA	S 3154 : M&B (Re: Pat No 593247)
M. AZA	S 3154 : M&B (Re: Pat No 593247) 30012PT WD to US All including Road Esmt wit
M. AZA	S 3154 : M&B (Re: Pat No 593247) 30012PT WD to US All including Road Esmt wit
M. AZA	S 3154 : M&B (Re: Pat No 593247) 30012PT WD to US All including Road Esmt wit
M. AZA	S 3154 : M&B (Re: Pat No 593247) 30012PT WD to US All including Road Esmt wit
M. AZA	S 3154 : M&B (Re: Pat No 593247) 30012PT WD to US All including Road Esmt wit
M. AZA	S 3154 : M&B (Re: Pat No 593247) 30012PT WD to US All including Road Esmt wit
M. AZA	S 3154 : M&B (Re: Pat No 593247) 30012PT WD to US All including Road Esmt wit
M. AZA	S 3154 : M&B (Re: Pat No 593247) 30012PT WD to US All including Road Esmt wit
M. AZA	S 3154 : M&B (Re: Pat No 593247) 30012PT WD to US All including Road Esmt wit
M. AZA	S 3154 : M&B (Re: Pat No 593247) 30012PT WD to US All including Road Esmt wit
M. AZA	S 3154 : M&B (Re: Pat No 593247) 30012PT WD to US All including Road Esmt wit
M. AZA	S 3154 : M&B (Re: Pat No 593247) 30012PT WD to US All including Road Esmt wit
M. AZA	S 3154 : M&B (Re: Pat No 593247) 30012PT WD to US All including Road Esmt wit
M. AZA	S 3154 : M&B (Re: Pat No 593247) 30012PT WD to US All including Road Esmt wit
M. AZA	S 3154 : M&B (Re: Pat No 593247) 30012PT WD to US All including Road Esmt wit

34'27'22"N 112'18'30'W

ted by lateral

CURRENT TO мм 13 N PV 2-2-2004 1 W

#### TOWNSHIP 13 NORTH RANGE 01 WEST OF THE GILA & SALT RIVER MERIDIAN, ARIZONA

050									• • • •	SUB	DIVI	SION				Acres	Kind of Entry or Purpose	Serial Number or Order Number		Remarks
SECs		NE 1			NW 1			SW 1				1/4		Lots	Other Description					
ļ	NE	NW S	SW SE	NE	NW S	W SE	E NE	NW S	W SI	E NE	NW	SW	SE	For orders affectin	g disposal or use of unidentified la	ands withdrawn for c	lassification, minerals, water, and/or other			er to Index to Miscellaneous Documents
			104	1									"; ;		ALL SECS 16 AND 36;		TERRITORIAL RESERVATION	ACT OF CONGRESS	2/24/1863	EXTENDS AND CONTINUES IN FORCE ACTS OF 9/9/1850 AND 7/22/1854;
			- - 								na. Sec				LOT 39 (MS); GEN #74;	20.66	PATENT / ME	2608	12/22/1877	MC 22; 13N 1E;
			2												LOT 38 (MS); GEN #76;	20.66	PATENT / ME	2606	12/22/1877	MC 20; 13N 1E; WD RECON 7/20/1966;
													- 55 - 12		LOT 41 (MS); GEN #82;	20.66	PATENT / ME	2605	12/22/1877	MC 19; WD'S TO US: 11/15/1967;
25					1177 FUT		1		2 1 - 3 2 2		38				LOT 40 (MS); GEN #75;	20.66	PATENT / ME	2607	12/22/1877	MC 21; WD'S TO US: 11/15/1967;
	0		1997 - 11 11												LOT 45 (MS); GEN #124;	19.28	PATENT / ME	3848	3/30/1880	MC 39; WD RECON 7/20/1966;
30		÷	10.00		1 în î.				1.52								·			
31															MS 689; LOT 60 (MS);	20.66	PATENT / ME	12841	2/2/1888	MC 147; WD RECON 12/21/1976;
30													1		MS 690; LOT 61 (MS);	20.36	PATENT / ME	12839	2/2/1888	MC 145;
30									1						MS 691; LOT 62 (MS);	16.53	PATENT / ME	12840	2/2/1888	MC 146; WD RECON 12/21/1976;
31															MS 694; LOT 37 (MS);	20.66	PATENT / ME	12842	2/2/1888	MC 148;
30							1													
31									1		1.				MS 695; LOT 38 (MS);	13.29	PATENT / ME	12843	2/2/1888	MC 149;
		5										-			MS 1314; LOT 1314 (MS);	17.07	PATENT / ME	31183	6/17/1899	MC 357; 12 1/2N 1W;
	ENT	IRE 1	TOWNS	HIP											9N 1E;		PROC ENLGMT PRESCOTT FOREST RESERVE	6	10/21/1899	
			1								16		с. С		LOT 1499 (MS); 13N 1E;	24.621	PATENT / ME	34570	11/2/1901	MC 436;
													5.62		LOT 1522 (MS);	16.112	PATENT / ME	35977	11/17/1902	MC 472; WD RECON 7/20/1966;
29													. 1							
32											1.1				LOT 1511 (MS);	52.06	PATENT / ME	36097	12/10/1902	MC 450; WD RECON 12/30/1976;
									100		1				LOT 1551 (MS); 12 1/2N 1W;	40.20	PATENT / ME	36287	2/3/1903	MC 474;
30							Τ								LOT 1535 (MS); 13N 2W;	38.983	PATENT / ME	36443	3/17/1903	MC 489;
30		ŝ.							1.1						LOT 1572 (MS); 13N 2W;	18.678	PATENT / ME	36829	7/15/1903	MC 483;
30	See on your de		1.4						1.0						LOT 1626 (MS);	141.537	PATENT / ME	38276	3/18/1904	MC 513; WD RECON 12/21/1976;
								ų.,			9.5	ŝ			LOT 1433 (MS);	20.65	PATENT / ME	39139	6/30/1904	MC 496;
36											54				LOT 1772 (MS); 13N 1E;	74.998	PATENT / ME	39556	9/16/1904	MD 568; WD'S TO US: 11/15/1967;
	5						2				2 22 23		- 12 - 12 - 12 - 12		LOT 1126 (MS);	14.37	PATENT / ME	40183	12/29/1904	MC 593;
	Alterna.										1				LOT 1125 (MS); 13N 1E;	6.91	PATENT / ME	40182	12/29/1904	MC 592;
5			25		Shu								. 3		LOT 1861 (MS); 14N 1W;	35.71	PATENT / ME	40492	3/1/1905	MC 601;
	1.1. 1.1.		20						100						LOT 1773 (MS); 12 1/2N 1W;	94.423	PATENT / ME	40724	4/3/1905	MC 605;

Last revised: 9/16/2008

-

SECs		- 414								UBE					Acres	Kind of Entry or Purpose	Serial Number or Order Number		e Remarks
		E 1/4			1/4			₩ 1/			SE 1/		Lots	Other Description					
32	NE NV	V SW	SEN		SW	SE	NE N	W SI	NISE	NE	NW	WISE	For orders affectin	g disposal or use of unidentified l	ands withdrawn for	classification, minerals, water, and/or othe	public purposes, and Inc	fian treaties, re	fer to Index to Miscellaneous Documents
33	- 199 			-										LOT 1724 (MS);	38.862	PATENT / ME	41092	10/18/1905	MC 604:
				-	T		-					1		LOT 1963 (MS);		PATENT / ME	42455		
		1			$\uparrow$		-					-		LOT 1964 (MS);	16.662	PATENT / ME	42440		
									- 2347 - 2345 - 2					LOTS 1863A, 1863B (MS);	93.35	PATENT / ME	42247	1/24/1906	MC 627;
			- 1	$\top$			1					-		LOT 1949 (MS);	92.240	PATENT / ME	44306	5/11/1907	MC 100; WD'S TO US: 11/15/1967;
30							-												
31											$\square$					· · · · · ·			
32									13					M&B SUBDIV UNDEF;		R/W TRANSMISSION LINE	PHX-086677	9/10/1907	11N 4E; REL 9/28/1965;
32		ur.	-				1							MS 2462;	80.739	PATENT / ME	47109	6/8/1908	MC 392; FX WD RECON 5/24/1977;
25								•											
30		1																	
31		21	1.43						- 91 -										
32	See.																		
33	,																		
34						1 	1	2			1.1.1								
35		4							1.55										
36														M&B SUBDIV UNDEF;		RW TRANSMISSION LINE	PHX-086681	6/17/1908	11N 6E; TERM 11/25/1953; REF PHX 086953, 11/18/1953;
								ki ji						MS 1874; 12 1/2N 1W;	19.812	PATENT / ME	47334	10/8/1908	MC 428;
30											1			MS 1752; 13N 2W;	68.959	PATENT / ME	41385	11/27/1908	MC 569;
3									1		. 11			MS 2428; 14N 1W;	19.697	PATENT / ME	60837	5/14/1909	
													_	MS 2542; 12 1/2N 1W;	20.496	PATENT / ME	77966	9/9/1909	
32														MS 2567; 12 1/2N 1W;	18.487	PATENT / ME	88044	11/8/1909	
29																			
32														MS 2352;	20.075	PATENT / ME	127436	4/28/1910	WD RECON 12/30/1976;
_											-81 F			ALL SECS 2, 16, 32, 36;		STATE GRANT	ACT OF CONGRESS	6/20/1910	TITLE TO STATE FIXED BY PROC 2/14/1912; SUBJECT TO PRIOR RIGHTS
	W27		1.1.1											ALL SECS 2, 16, 32, 36;		STATE GRANT	ACT OF CONGRESS	6/20/1910	TITLE TO STATE TO FIX ON APPROVAL OF SURVEY; SUBJECT TO PRIOF RIGHTS;
33								2						MS 2683;	20.384	PATENT / ME	153745	9/22/1910	
16							i.							MS 2728;	15.32	PATENT / ME	165165	12/8/1910	

Last revised: 9/16/2008

													SION				Acres	Kind of Entry or Purpose	Serial Number or Order Number		
SECs		VE 1	/4		NW	1/4	1	S	W 1/				1/4		Lots	Other Description	AUIGƏ	rand of Entry of 1 dipose		Houve Date	
	NE 1	w s	w s	E NE	E NW	SW	SEI	NEN	₩ SV	V SE	NE	NW	SW	SE	For orders affecti	ng disposal or use of unidentified la	nds withdrawn for (	l lassification, minerals, water, and/or other	public purposes, and Inc	ian treaties, ref	er to Index to Miscellaneous Documents
			1	;	1.1.1									· .:		MS 2624; 13N 1E;	11.218	PATENT / ME	189575	4/10/1911	
6			1				-								- 3	TRACT 37; 14N 1W;	40.03	PATENT / HE	194946	5/3/1911	
			1							12						MS 2726;	22.057	PATENT / ME	236878	12/7/1911	
16			5	si Gant	100																
21												and the second s				MS 2731;	53.757	PATENT / ME	242447	1/16/1912	
5												13	:								
8											-	1									
16			1							1.5.2											
17			3: 	al A Race												M&B		RAV CANAL, DITCH, FLUME, AND DIVERSION DAM	PHX-015255	9/5/1916	REL 2/6/1932;
30			100		X	х	x	X	x	x			X								
31	x	x	;	x							Τ										
32					х	х	x	x			X	X	X	х							
33									)	( X			x	х							
34																M&B SUBDIV UNDEF;	······				
35		ź.	20							1.0	Τ	10.2				M&B SUBDIV UNDEF;					
36				2.									v			M&B ALL PORTIONS LYING WITHIN 50 FT OF THE CENTER LINE OF TRANSMISSION LINE;		SO WP DESIGNATION	9 (AR-6)	2/7/1917	SUBDIV UNDEF; 11 1/2N 1E; PART CANC 10/3/1918; O INTPR 248, 1/29/1936; REV PLO 5992, 10/7/1981;
16					1											MS 3154;	20.66	PATENT / ME	593247	7/23/1917	
25																M&B SESW, SE;		R/W TRANSMISSION LINE	PHX-086719	2/26/1918	SUBDIV UNDEF; 12N 1E; EXPIRED 2/26/1968; CASE CLOSED;
34	x	X	x D	x x	X	х	x	X	x	1	X	X									
35	x	X I	x )	x x	x	х	x	X	x	1	X	X									
36	X	x	x ;	x x	X	х	X	X	x		x	x					480.00	SO CANC WP DESIGNATION 9 (AR-6)	AR-1	10/3/1918	OTHER TPS: 13N 2W, 12N 1E, 13N 1E, 12N 2E, 12N 3E, 15N 3E, 16N 3E, 11N 4E, 13N 4E, 14N 4E, 15N 4E, 13N 5E;
32			1													MS 3632; 12 1/2N 1W;	11.501	PATENT / ME	873038	7/19/1922	
32							1			12		195				PART SESE; 4N 1W;	37.90	IL BASE	61	8/21/1922	
16					Τ						Τ					ALL;	640.00	· · · · · · · · · · · · · · ·			
32	x	X	x );	x x	<b>X</b>	х	X	X	x >	( X	X	X	X			PART SESE; 4N 3E;	601.36	IL BASE	74	6/22/1923	· · · · · · · · · · · · · · · · · · ·
2			1	5. 2								1.1				MS 3593; 14N 1W;	20.573	PATENT / ME	914771	8/27/1923	
32			2								1	5	4	·		MS 3854; 12 1/2N 1W;	14.312	PATENT / ME	917657	9/25/1923	

Last revised: 9/16/2008

										S	UBE		SION	4			Acres	Kind of Entry or Purpose	Serial Number or Order Number		Remarks
SECs	'	VE 1/			NW 1/		1	SW					1/4		Lots	Other Description		· · · · · · · · · · · · · · · · · · ·			
	NE N	IW S	WSE	NE	NW SV	/ SE	NE	N₩	SW	SE	NE	NW	SW	SE	For orders affecti			assification, minerals, water, and/or other	public purposes, and Inc	tian treaties, rel	fer to Index to Miscellaneous Documents
36		<u>.</u>						3						4		MS 3987;	10.876	PATENT / ME	988367	11/4/1926	WD'S TO US: 11/15/1967;
25		2	-			<u>.</u>			ļ			ļ	1								
36		Č.														MS 3988;	36.295	PATENT / ME	988366	11/4/1926	WD TO US: 7/20/1966;
25																MS 3989; 13N 1E;	9.521	PATENT / ME	989031	11/12/1926	WD TO US: 7/20/1966;
	. :									1. 1		di dec		1.1.1 1.1 1.		ALL SECS 2, 16, 32, 36;		STATE GRANT	ACT OF CONGRESS	1/25/1927	EXTENDS ACT OF 6/20/1910 TO MINERAL LANDS; SUBJECT TO PRIOR RIGHTS;
22								122													
27		2 98 3																			
28	• .															MS 4029;	56.808	PATENT / ME	1022933	1/28/1929	
32								1922													
33																MS 4031; 12 1/2N 1W;	112.826	PATENT / ME	1027697	5/24/1929	
32																MS 4030;	108.192	PATENT / ME	1027863	5/25/1929	
33															7	W2NWSWNE, W2SWSWNE, SENWSWNE (TRACT 38);	16.96	PATENT / ME	1033122	12/17/1929	
	ENTI	RE T	ownsł	ΗP		-												EO WDL PENDING RESURVEY	5341	5/2/1930	OTHER TPS: 13N 2W, 13N 3W, 14N 3W; REV EO 7830, 3/7/1938;
1																					
12		- 														M&B SUBDIV UNDEF;		RAW TELEPHONE AND TELEGRAPH LINE	PHX-086766	7/1/1930	14N 1W; CLOSED 8/27/1980;
25			( X.	- · · · · · ·							x	x	X	x		ALL UNPATENTED LANDS LYING WITHIN 25 FT OF CENTER LINE OF TRANSMISSION LINE;		O WDL PWR PROJECT	1248	10/27/1933	12 1/2N 1W;
33	1	le se			-					X	х	X	x			ALL LANDS LYING WITHIN 25 FT OF CENTER LINE OF TRANSMISSION LINE;		O WDL PWR PROJECT	1248	10/15/1934	13N 1E;
2		5				1		1						2		ALL; 21S 23E;	640.00	IL BASE	142	7/8/1935	
30								Contraction of the second s						. ().	28, 31						
31		Ĩ.				4		200							11, 12, 16						
32		*			X	0.00 - 5									10-12, 14						
33		29				19 19 1 19 19 1				Х			х	x	16						
34						Γ		. 1	х	х	х	X	x	X							· · · · · · · · · · · · · · · · · · ·
35				:		і. К. т.	x	X							4, 6, 7						

Last revised: 9/16/2008

									SUB						Acres	Kind of Entry or Purpose	Serial Number or Order Number		Remarks
SECs	N	E 1/4		NW 1/	4		SW 1				1/4		Lots	Other Description					
	NE N	NSWS	SE NE	NW SV	/ SE	NE	NW S	ws	E NE	NW	SW	SE	For orders affecting	g disposal or use of unidentified I	ands withdrawn for	lassification, minerals, water, and/or other	public purposes, and Inc	ian treaties, refe	er to Index to Miscellaneous Documents
36	-						1997 - 1997 1997 - 1997	18 19	94. 2 20			* X	10-12	ALL LANDS LYING WITHIN 50 FT OF CENTER LINE OF TRANSMISSION LINE;		O INTPR WP DESIGNATION 9 (AR-6), 2/17/1917	248	1/29/1936	REV PLO 5992, 10/7/1981;
36				1	. 1985 - 1995 1985 - 19				r i			х		ALL LANDS LYING WITHIN 25 FT OF CENTER LINE OF TRANSMISSION LINE;		O WDL PWR PROJECT	1248	7/23/1936	12 1/2N 1W; REVOKED; OPEN TO ENTRY AND CASE CLOSED 2/22/1996;
36								2						ALL; 5S 31E;	640.00	IL BASE	157	1/13/1938	
	ENTI		NSHIP							1.1						EO REV WDL PENDING SURVEY, EO 5341, 5/2/1930	7830	3/7/1938	
32									6	1				PART SESE; 23S 14E;	0.74	IL BASE	216	4/24/1943	
31																			
32					1		i. Ut	23		i,				MS 4263;	38.044	PATENT / ME	1118569	6/8/1944	
1														M&B SUBDIV UNDEF;		RAW TRANSMISSION LINE	PHX-085401	3/2/1950	PERPETUAL; 14N 2W; PROOF OF CONSTRUCTION 6/17/1952;
31					tidal.			21.12		1 para				M&B SUBDIV UNDEF;		RW TRANSMISSION LINE	PHX-086908	10/9/1952	13N 2W; EXPIRED AND CASE CLOSED 10/8/2002;
25																			
30										1									
31																			
32																			
33					100				: 5	14.22		,.					-		
34							-												
35							- Trans												
36									4 ( 2	1.1				M&B SUBDIV UNDEF;		RAW TRANSMISSION LINE	PHX-086953	11/18/1953	13N 2W; EXPIRED 11/17/2003; CASE CLOSED 12/5/2003;
33										1				M&B SUBDIV UNDEF;		RAW TRANSMISSION LINE	PHX-086968	9/16/1954	TO TERM 9/15/2004; 12 1/2N 1W;
<sup>.</sup> 33							5.							M&B SUBDIV UNDEF;		RAW TRANSMISSION LINE	AR-036041	8/22/1955	TO TERM 8/21/2005; 12 1/2N 1W;
	ENTI		NSHIP											11N 1E;		DETERMINATION AREA PL 167	AR-017608	4/25/1957	RIGHTS RECOGNIZED UNDER PL 167, AR-017608, VS-8, MARTIN, ROB ROY, MISSING LINK CLAIMS; DET COMP 17/1964;
8		X	×		X	X		2	x x	X	X	х							
9										-				W2SWSW;					
16	·				2		12	×2		1. A.				W2NWNW;		· · · · · ·			
17	x >	4						_							480.00	PLO WDL LYNX RECREATION AREA	1504	9/10/1957	APLN ENLGMT 3/28/1960;
31									. 14 Q	X		:		10N 1W;	40.00	PLO WDL SPRUCE MOUNTAIN	1556	11/19/1957	
8				X			X	X						S2NWNW;					

Last revised: 9/16/2008

											SU	BDIV	ISIO	N		-	Acres	Kind of Entry or Purpose	Serial Number or Order Number		Remarks
SECs		NE 1			NW				SW '				E 1/4		Lots	Other Description					
	NE	WV S	SW SI	NE	NW	SW	SE	NE	NW S	sw   s	E N	EN	NSV	V SE	For orders affectin	g disposal or use of unidentified la	inds withdrawn for o	assification, minerals, water, and/or other p	public purposes, and Inc	ian treaties, ref	er to Index to Miscellaneous Documents
16					8				900 - E			÷				W2SWNW, W2W2SW;					
17			XX	х			x			983 C	<b>)</b>	x x	( x	X							
20	x	X						Ì		A 14											
21												· .				W2NWNW;	620.00	APLN / ENLGMT WDL LYNX RECREATION AREA	AR-025170	3/28/1960	ENLGMT PLO 2303, 3/14/1961;
8				2	1.228.7	х	Ϋ́Ε΄ ·		х	X	2	5				S2NWNW;					
16				5. 												W2SWNW, W2W2SW;					
17			хх	X			х				)	x x	( X	X							
20	x	x					· .				:	1									
21					100 100 100											W2NWNW;		PLO ENLGMT WDL LYNX RECREATION AREA	2303	3/14/1961	
32					, ,				- 4 - 4							MS 4414; 12 1/2N 1W;	39.380	PATENT / ME	1224238	1 <b>1/28/19</b> 61	
33				2	485				19 1		×					MS 4582;	20.659	PATENT / ME	02-63-0059	11/30/1962	
36		2	1		- - - 20				•••		)	( X	:   x	X		M&B 13N 1E;		MINING CLAIM LOCATION PL 359	AR-034607	3/1/1965	
36				2							: >	< x	: x	x		M&B 12N 1E;		MINING CLAIM LOCATION PL 359	AR-034608	3/1/1965	
36		1						1903	ŝ:		· )	< X	X	х		M&B 12N 1E;		MINING CLAIM LOCATION PL 359	AR-034740	3/23/1965	
35		1						- 3		2											
36								2		1		·				M&B		MINING CLAIM LOCATION PL 359	AR-035049	5/27/1965	
5								· Change -								A STRIP OF LAND 300 FT ON EACH SIDE OF CENTER LINE OF WALKER RD;					
6					and the second			₩.×.						2		A STRIP OF LAND 300 FT ON EACH SIDE OF CENTER LINE OF WALKER RD;					
8					1 2862			1.42		ο.		5		с. 11 <sup>1</sup>		A STRIP OF LAND 300 FT ON EACH SIDE OF CENTER LINE OF WALKER RD;		APLN/WDL FS WALKER ROADSIDE ZONE	A-329	10/11/1966	12 1/2N 1W; WDL PLO 5058, 5/12/1971;
5										1		X	X	X,	9, 12, 13						
8	х	x							1.1	÷.,											
16			in which have							1					1 EXCEPT WEST 10 CHAINS, 4, NE OF 5;	E2SESW;					
21		-								, so.			T		2-4 EXCEPT WEST 10 CHAINS	E2NWSWNE, E2SWNE, SWSENE, E2W2SE, W2E2SE;					

## TOWNSHIP 13 NORTH RANGE 01 WEST OF THE GILA & SALT RIVER MERIDIAN, ARIZONA

										s	SUBI	DIVIS	SION	1			Acres	Kind of Entry or Purpose	Serial Number or Order Number		Remarks
SECs	I	NE 1/	/4		NW 1	/4		SV	¥ 1/4	1		SE	1/4		Lots	Other Description		· · · · · · · · · · · · · · · · · · ·			
	NE 1	W SI	W SE	NE	NW S	WS	E N	e NV	/ SW	SE	NE	NW	SW	SE	For orders affectin	g disposal or use of unidentified la	nds withdrawn for	dassification, minerals, water, and/or other	public purposes, and Inc	fan treaties, ref	er to Index to Miscellaneous Documents
28													x			E2W2NE, W2E2NE, NENWSE, NWNESE, S2NWSE;					
32		21 81	1.11						5 9/	8.3					15						
33	6													1999 - A. 1998 -	8, 9, 11, 12, 15, 16	12 1/2N 1W;		APLN / WDL FS LYNX CREEK STREAMSIDE ZONE	A-329	10/11/1966	WDL PLO 5058, 5/12/1971;
25	•								•					-		PART LOT 38 (INDEPENDENCE MINE LODE); PART MS 3989;	661.63	WD RECON	AR-035333	10/27/1966	DEED DATED 7/20/1966; ACCEPTED 10/13/1966;
25										1.5.											
36									1	 		S Grand		1 27 12 C		М&В;	230.471	WD TO US / FX	AR-035916	11/15/1967	ACCEPTED 2/12/1968; LOTS 40, 41, PART MS 1772, PART MS 1949, MS 1964, MS 3987;
31							Т			1		1		· · ·	14	13N 2W;		LEASE / MCO	A-1355	1/1/1969	CANC 2/21/1978;
34		9 1	1				Τ			39 5				÷		M&B		-			
35											-					M&B					
36						1								-		M&B 12 1/2N 1W;		MINING CLAIM LOCATION PL 359	A-4456	1/13/1970	NOT FILED UNDER FLPMA; CASE CLOSED 1/22/1985;
6	~						T			197	1	20			10, PART 11, 12		39.21	APLN / FX	A-5391	6/25/1970	
5		* * 030		x	X	x x	()		X	X						A STRIP OF LAND 300 FT ON EACH SIDE OF CENTER LINE OF WALKER RD;					
6	x	x >	××													A STRIP OF LAND 300 FT ON EACH SIDE OF CENTER LINE OF WALKER RD;					
8						-										N2N2NW; A STRIP OF LAND 300 FT ON EACH SIDE OF CENTER LINE OF WALKER RD;		PLO WDL FS WALKER ROAD ROADSIDE ZONE	5058	5/12/1971	12 1/2N 1W;
5	100									- S-		x	х	Х	9, 12, 13						
8	X	x	:																		
16	1		1. AND 1. A					3	ð	100 C				20 - 122	1 EXCEPT WEST 10 CHAINS, 4, NE OF 5						
21															2-4 EXCEPT WEST 10 CHAINS	E2NWSWNE, E2SWNE, SWSENE, E2W2SE, W2E2SE;					
28	100 AU	×								ę			х			E2W2NE, W2E2NE, NENWSE, NWNESE, S2NWSE;		· · · ·			
32		: T													15						

# TOWNSHIP 13 NORTH RANGE 01 WEST OF THE GILA & SALT RIVER MERIDIAN, ARIZONA

								SUB	DIVIS	SION			Acres	Kind of Entry or Purpose	Serial Number or Order Number		Remarks
SECs	NE 1			1/4		SW				1/4	Lots	Other Description					
	NE NW	SW SE	NENW	SW	SE N	ENW	sw :	SE NE	ENW	SW S			ands withdrawn for	classification, minerals, water, and/or other p	oublic purposes; and inc	ian treaties, ref	er to Index to Miscellaneous Documents
33								X			8, 9, 11, 12, 15, 1	16 EXCLUDING PATENTED MINING CLAIMS;		PLO WDL LYNX CREEK STREAMSIDE ZONE	5058	5/12/1971	NOT OPEN TO MINING; SUBJECT TO MINERAL LEASING;
6												TRACT 39;	38.8	4 PATENT / FX	02-72-0012	8/24/1971	(A-5391);
36		1.1	3.3					1	1.10		· ·	M&B 12 1/2N 1W;		MINING CLAIM LOCATION PL 359	A-6695	12/10/1971	NOT FILED UNDER FLPMA; CASE CLOSED 1/22/1985;
34					_			1999 1997									
35		100									0 \	M&B		MINING CLAIM LOCATION PL 359	A-8145	5/15/1974	NOT FILED UNDER FLPMA; CASE CLOSED 1/15/1985;
34		1															
35	1. 211											M&B		MINING CLAIM LOCATION PL 359	A-8146	5/15/1974	NOT FILED UNDER FLPMA; CASE CLOSED 1/15/1985;
34			1 <sup>11</sup> 11						134								
35												M&B		MINING CLAIM LOCATION PL 359	A-8147	5/15/1974	NOT FILED UNDER FLPMA; CASE CLOSED 1/15/1985;
34									1								
35								4				M&B		MINING CLAIM LOCATION PL 359	A-8148	5/15/1974	NOT FILED UNDER FLPMA; CASE CLOSED 1/15/1985;
34																	
35			1. Q 						- 22 - 22 - 2			M&B		MINING CLAIM LOCATION PL 359	A-8149	5/15/1974	NOT FILED UNDER FLPMA; CASE CLOSED 1/15/1985;
34				1													
35												M&B		MINING CLAIM LOCATION PL 359	A-8150	5/15/1974	NOT FILED UNDER FLPMA; CASE CLOSED 1/15/1985;
34	- 40 - 1 - 1 - 1 - 1 - 1 - 1 - 1 - 1 - 1 - 1		р. С												-		
35									1.1			M&B		MINING CLAIM LOCATION PL 359	A-8151	5/15/1974	NOT FILED UNDER FLPMA; CASE CLOSED 1/15/1985;
34																	
35												M&B		MINING CLAIM LOCATION PL 359	A-8152	5/15/1974	NOT FILED UNDER FLPMA; CASE CLOSED 1/15/1985;
34									192		:						
35												M&B		MINING CLAIM LOCATION PL 359	A-8153	5/15/1974	NOT FILED UNDER FLPMA; CASE CLOSED 1/15/1985;
34		55							100	5				· · · · · · · · · · · · · · · · · · ·			
35												M&B		MINING CLAIM LOCATION PL 359	A-8154	5/15/1974	NOT FILED UNDER FLPMA; CASE CLOSED 1/15/1985;
34									154								
35	- in,											M&B		MINING CLAIM LOCATION PL 359	A-8155	5/15/1974	NOT FILED UNDER FLPMA; CASE CLOSED 1/15/1985;
34										20 S. 1							
35								100	400			M&B		MINING CLAIM LOCATION PL 359	A-8156	5/15/1974	NOT FILED UNDER FLPMA; CASE CLOSED 1/15/1985;
34																	
35			365	di di								M&B		MINING CLAIM LOCATION PL 359	A-8157	5/15/1974	NOT FILED UNDER FLPMA; CASE CLOSED 1/15/1985;

.

## TOWNSHIP 13 NORTH RANGE 01 WEST OF THE GILA & SALT RIVER MERIDIAN, ARIZONA

	SUBDIVISION														Acres		Serial Number or Order Number		Remarks
SECs	١	IE 1/4		N	W 1/4	1		SW 1	/4	SE 1/4			Lots	Other Description					
	NE N	W SW	SE	NE N	W SW	SE	NE	NW S	W SE	E NE	NW	SW S	E For orders affec	ting disposal or use of unidentified	ands withdrawn for	classification, minerals, water, and/or other	public purposes, and Inc	ian treaties, ref	er to Index to Miscellaneous Documents
34	_		ŀ		_	<u> </u>			_										· · · · · · · · · · · · · · · · · · ·
35														M&B		MINING CLAIM LOCATION PL 359	A-8158	5/15/1974	NOT FILED UNDER FLPMA; CASE CLOSED 1/15/1985;
34													1						
35														M&B		MINING CLAIM LOCATION PL 359	A-8159	5/15/1974	NOT FILED UNDER FLPMA; CASE CLOSED 1/15/1985;
34										2									
35										:				M&B		MINING CLAIM LOCATION PL 359	A-8160	5/15/1974	NOT FILED UNDER FLPMA; CASE CLOSED 1/15/1985;
34																			
35														M&B		MINING CLAIM LOCATION PL 359	A-8161	5/15/1974	NOT FILED UNDER FLPMA; CASE CLOSED 1/15/1985;
34																			
35	-													M&B		MINING CLAIM LOCATION PL 359	A-8162	5/15/1974	NOT FILED UNDER FLPMA; CASE CLOSED 1/15/1985;
34								,											
35						Γ		1		1				M&B		MINING CLAIM LOCATION PL 359	A-8163	5/15/1974	NOT FILED UNDER FLPMA; CASE CLOSED 1/15/1985;
34	1																		
35														M&B		MINING CLAIM LOCATION PL 359	A-8164	5/15/1974	NOT FILED UNDER FLPMA; CASE CLOSED 1/15/1985;
34																			
35																			
36											4			M&B 12 1/2N 1W;		MINING CLAIM LOCATION PL 359	A-8460	7/17/1974	NOT FILED UNDER FLPMA; CASE CLOSED 1/22/1985;
36														М&В;		MINING CLAIM LOCATION PL 359	A-8957	3/20/1975	OTHER TPS: 12 1/2N 1W, 13N 1E; NOT FILED UNDER FLPMA; CASE CLOSED 1/22/1985;
34																			
35						1										•			
36											dila			M&B		MINING CLAIM LOCATION PL 359	A-8978	3/25/1975	OTHER TPS: 12 1/2N 1W, 13N 1E; NOT FILED UNDER FLPMA; CASE CL 1/22/1985;
30														MS 691, MS 1626;					
31														MS 689; 13N 3W;		WD RECON / FX	A-6676	12/21/1976	BASE ACCEPTED 1/24/1977;
29														MS 1511, MS 2352;					
32						Γ								MS 1511, MS 2352;		WD RECON / FX	A-9612	12/30/1976	12 1/2N 2W; BASE ACCEPTED 2/1/1977;
32								1	:		- 7			MS 2462;		WD RECON / FX	A-8763	5/24/1977	BASE ACCEPTED 9/20/1977;
17		_											-	M&B					
18														M&B					

Last revised: 9/16/2008

																		Acres	Kind of Entry or Purpose	Serial Number or Order Number		Remarks
SECs	N	IE 1/	/4	Τ	NW	i 1/4						SE 1/4			Lots	Other Description		<b>/</b>				
	NE N	WS	W SE	NE	NW	SW	SE	NE	NW	SW	SE	NE	NW	SW	SE	For orders affecti	ng disposal or use of unidentified is	ands withdrawn for o	assification, minerals, water, and/or other	public purposes, and In	dian treaties, ref	er to Index to Miscellaneous Documents
19	į.												[				M&B					
20	2.58.20										14 A. A. A.		1. 810 B. T. T. 1. 1.				M&B		US VS ML	A-10637	2/28/1978	NEW STRIKE NO 1 THRU 7 LODE CLAIMS; NEW STRIKE NO 1 THRU 7 PLACER CLAIMS; EVERGREEN NO 1 THRU 6 LODE CLAIMS; EVERGREEN NO 1 THRU 6 PLACER CLAIMS;
5											an So		sida. S		1		M&B					
6	3:		1.11 Al- 2										4				M&B					
8	NIS.			Γ	:												M&B					
17				Γ										Γ			M&B					
20																	M&B					
21	11		- 6.														M&B					
28	2				Ť.												M&B					· · · · · · · · · · · · · · · · · · ·
33	1		-	1	1.				şt.		100						M&B		R/W FS ROAD EASEMENT	A-14686	6/10/1980	PERPETUAL;
30				T									2			28, 31						· · · · · · · · · · · · · · · · · · ·
31	ŝ	ŝ	() 98) -		e. V											11, 12, 16						·····
32			50	1		x	,				1					10-12, 14						
33											Х			X	x	16						· · · · · · · · · · · · · · · · · · ·
34	2000		2	1	Î					х	х	х	x	x	x							
35				X	X								-	1		4, 6, 7						
36			a beganger i		Vielanne er				:						X	10-12	ALL LANDS LYING WITHIN 50 FT OF CENTER LINE OF TRANSMISSION LINE;		PLO REV WP DES 9 (AR-6), 2/7/1917	5992	10/7/1981	11 1/2N 1E; FS LANDS OPEN TO ENTRY AT 10:00 AM ON 10/7/1981;
			1								52		5 10 L				MS 3154, PART MS 2731;		WD RECON TO US	AZA-23607	7/23/1990	LD TP: 14N 2E;
33	- 1955										X						LD TP 12 1/2N 1W;		WDL / PROPOSED CHARCOAL KILN HISTORIC SITE	AZA-27587	3/16/1993	SEGREGATES THE LANDS FROM LOCATION AND ENTRY UNDER THE MINING LAWS ONLY; SEG TO TERM 3/15/1995;
5								X	i.		X		X	х			ld TP 12 1/2N 1W;		WDL / PROPOSED LYNX CREEK INDIAN RUIN	AZA-27589	3/16/1993	SEGREGATES THE LANDS FROM LOCATION AND ENTRY UNDER THE US
16		2.											1				PART MS 2731;		WD TO US	AZA-27251	4/21/1994	
33	1977 - 1984 1977 - 1984		and the second								х						LD TP 12 1/2N 1W;		PLO WDL CHARCOAL KILN HISTORIC SITE	7166	10/12/1995	SEGREGATES THE LANDS FROM LOCATION AND ENTRY UNDER THE MINING LAWS, BUT NOT THE MINERAL LEASING LAWS; SEG TO TERM 10/11/2015; (A-27587);
5							i.	x			X		X	x	-			160.00	PLO WDL LYNX CREEK INDIAN RUIN	7166	10/12/1995	SEGREGATES THE LANDS FROM LOCATION AND ENTRY UNDER THE MINING LAWS, BUT NOT FROM THE MINERAL LEASING LAWS; SEG TO TERM 10/11/2015; (A-27589);
32		T	3.		-				:		977 T					15		1.50				

#### Last revised: 9/16/2008

SECs									S	UBD	oivis	ION			Acres	Kind of Entry or Purpose	Serial Number or Order Number		Remarks
SEUS	NI	1/4		NW 1/4			SW 1/4				SE		Lots	Other Description					
	NE NV	I SW SE	NE	NW S	SW I	SE N	ENV	V SV	V SE	NE	NW	SWS	For orders affecti	ng disposal or use of unidentified l	ands withdrawn for c	assification, minerals, water, and/or other	public purposes, and Inc	ian treaties, ref	er to Index to Miscellaneous Documents
33		- 23 - 2 				1		1.11					9, 11, 17-19	LD TP 12 1/2N 1W;	133.19	APLN / FX	AZA-29957		SEGREGATES THE LANDS FROM THE PUBLIC LAND LAWS AND THE MINERAL LEASING LAWS; SEG TO TERM 12/10/2001;
16						le anno 1		200						PART MS 2728 AND MS 2731;					
21					-	1					8.			PART MS 2731;		WD/FS	AZA-30012	8/22/1997	
5								1.25.25			ed en 19			S2NW, W2SW EXCEPT LANDS WDN BY PLO 5058;					
6						, Å		2			1.64		8 EXCEPT LANDS WDN BY PLO 5058	SENE EXCEPT LANDS WDN BY PLO 5058;					
8							12.2		194 - A.					N2NWNW, NENW EXCEPT LANDS WDN BY PLO 5058;		WDL / PROPOSED LYNX CREEK RECREATION AREA EXPANSION	AZA-30584	3/20/1998	CLOSES THE LANDS FROM LOCATION AND ENTRY UNDER THE US MINING LAWS; SEG TO TERM 3/19/2000; LD TP: 14N 3W;
32											s Sec		15						
33								-	610				9, 11, 17-19	LD TP 12 1/2N 1W;		PATENT / FX	02-98-0027	9/21/1998	(AZA-29957);
5		ş.,			x	X					:		10, 11	W2SW EXCEPT LANDS WDN BY PLO 5058;					
6		- 14 J				1			,d				8	SENE EXCEPT LANDS WDN BY PLO 5058;					
8			х											N2NWNW EXCEPT LANDS WDN BY PLO 5058;		PLO WDL LYNX CREEK RECREATION AREA EXPANSION	7439	3/17/2000	CLOSES THE LANDS FROM LOCATION AND ENTRY UNDER THE US MINING LAWS; TO TERM 3/16/2020; (AZA-30584); LD TP: 14N 3W;