

## **Shropshire Council**

# Five Year Housing Land Supply Statement

Data to: 31<sup>st</sup> March 2018 Published: 21<sup>st</sup> March 2019

### **CONTENTS**

1.	Executive Summary	3
	Introduction	3
	Housing Land Requirement	3
	Housing Land Supply	4
	Housing Land Requirement and Supply Calculation	4
	Conclusion	5
2.	Introduction	6
3.	Housing Land Requirement	7
	Identification of the Housing Land Requirement	7
	Identification of the Annual Housing Land Requirement	
4.	Housing Delivery	9
	Annual Housing Completions	
	Past Over/Under-Delivery	
	Housing Delivery Test	11
	Housing Buffer	12
5.	Housing Land Supply	13
-	Introduction	
	Definition of a Dwelling	13
	Deliverable and Developable Sites	15
	Build Rates and Lead-in Times	16
	Sites with Planning Permission as at 31st March 2018	18
	Sites with a Prior Approval decision as at 31st March 2018	
	Sites with a 'resolution to grant' as at 31st March 2018	19
	Sites allocated for development within the Development Plan	
	Sites from the Strategic Land Availability Assessment (SLAA)	
	Affordable Housing Sites Including Homes England (HE) Funded Sites	
	Windfall Sites	
	Lapsed Permissions	
6.	Housing Land Supply - Calculation	
	Shropshire Five Year Housing Land Requirement	
	Shropshire Five Year Housing Land Supply	
	Comparison: Shropshire Five Year Housing Land Requirement & Supply	26
<b>7</b> .	Housing Land Supply – Conclusion	26
	Five Year Housing Land Supply	26
	Conclusion	27
	ANNEXES	
An	nex 1. Housing Land Supply across the Plan Period	29
An	nex 2. Housing Commitments & Completions	30
	Introduction	
	Commitments and Completions	

#### **APPENDICES**

Appendix A. Sites with Planning Permission as at 31st March 2018

Appendix B. Deliverability: Major Development with Outline Permission

Appendix C. Sites with a Prior Approval decision as at 31st March 2018

Appendix D. Sites with a 'resolution to grant' as at 31st March 2018

Appendix E. Sites allocated within the Development Plan

Appendix F. Sites from the SLAA

Appendix G. Afordable Housing Sites Seeking HE funding

Appendix H. Windfall Sites

Appendix I. Lapsed Permissions

#### 1. Executive Summary

#### Introduction

- 1.1. The National Planning Policy Framework (NPPF) requires Local Authorities to identify and annually review their housing land supply. The purpose of this assessment is to consider whether there are sufficient deliverable sites within a Local Authority Area to allow for the provision of five years' worth of housing, based on the identified housing requirement set out in adopted strategic policies, or against local housing need where strategic policies are more than five years old, unless policies have been reviewed and found up-to-date<sup>1</sup>.
- 1.2. This assessment covers the five year period from 2018/19 to 2022/23. The assessment has been undertaken using a cautious and robust methodology which is generally consistent with that endorsed by the SAMDev Plan Inspector within her Report on the SAMDev Plan, whilst also seeking to reflect recent changes to national policy and guidance.
- 1.3. In conclusion the assessment demonstrates that Shropshire Council currently has 6.78 years supply of deliverable housing land against the housing requirement within the adopted Core Strategy (2011) and 8.78 years supply of deliverable housing land against the housing need identified using Governments standard methodology.

#### Housing Land Requirement

- 1.4. The adopted Local Plan for Shropshire consists of the Core Strategy (2011); Site Allocations and Management of Development (SAMDev) Plan (2015); and any adopted formal Neighbourhood Plans. The Shropshire Core Strategy (2011) identifies an ambitious housing requirement for Shropshire of 27,500 dwellings between 2006 and 2026. The Site Allocations and Management of Development (SAMDev) Plan (2015) seeks to deliver the housing requirement identified within the Core Strategy.
- 1.5. In order to allow the phased release of housing land, the Core Strategy (2011) and SAMDev Plan (2015) identify the mechanisms for the release of sites so that a five year supply of housing land can be maintained over the plan period. This includes a trajectory for the phased release of housing land across the plan period. Shropshire Council considers that this trajectory is the most appropriate mechanism for identifying the annual housing land requirement. This approach was endorsed by the SAMDev Plan Inspector.
- 1.6. To inform an ongoing Local Plan Review, Shropshire Council recently completed a Full and Objective Assessment of Housing Need (FOAHN) for Shropshire. This assessment was undertaken using the Governments standard methodology for calculating housing need. A report summarising this assessment is available on the Shropshire Council website at: <a href="https://shropshire.gov.uk/planning-policy/local-planning/local-plan-partial-review-2016-2036/evidence-base/">https://shropshire.gov.uk/planning-policy/local-planning/local-plan-partial-review-2016-2036/evidence-base/</a>
- 1.7. Although not produced for this purpose, the Shropshire Council FOAHN provides endorsement of the housing requirement within the adopted Local Plan, in that housing need over the period from 2016-2026 is less than, but generally consistent with this housing requirement. On the basis of this evidence it is considered appropriate to continue to assess the housing land supply in Shropshire against the housing requirement within the adopted Local Plan. However, to demonstrate

<sup>&</sup>lt;sup>1</sup>HCLG, (2019), NPPF – Paragraph 73

robustness of methodology, housing land supply will also be calculated against the Full Objectively Assessed Housing Need calculated using Governments standard methodology.

#### Housing Land Supply

- 1.8. Shropshire Council has undertaken a cautious and robust assessment of the housing land supply in Shropshire. This assessment concludes that deliverable sites in Shropshire include:
  - Sites with extant Planning Permission at the 31st March 2018.
  - Sites with an extant and positive Prior Approval decision at the 31st March 2018.
  - Selected sites with a resolution to grant at the 31st March 2018.
  - Selected sites allocated for development within the Development Plan (adopted) which are likely to be deliverable within five years.
  - Selected sites from the Strategic Land Availability Assessment (SLAA) which are likely to be deliverable within five years.
  - Sites seeking Homes England (HE) funding.
  - Windfall sites.
- 1.9. In order to be considered deliverable "sites for housing should be available now, offer a suitable location for development now, and be achievable with a realistic prospect that housing will be delivered on the site within five years".<sup>2</sup>
- 1.10. The methodology utilised for this assessment is summarised within the main report of this statement.

#### Housing Land Requirement and Supply Calculation

- 1.11. The housing requirement and supply for the five year period starting on the 1<sup>st</sup> April 2018 have been calculated using a methodology generally consistent with that endorsed by the SAMDev Plan Inspector within her Report.
- 1.12. Table 1 provides a summary of the calculation of the five year housing requirement:

**Table 1: Summary of Five Year Housing Requirement** 

Category		Core Strategy Requirement	FOAHN Housing Need
	2017/18	1,390	1,270
	2018/19	1,390	1,270
	2019/20	1,390	1,270
(A) 5 Year Requirement:	2020/21	1,530	1,270
(A) 3 real requirement.	2021/22	1,530	1,270
	Total	7,230	6,350
(B) Under-Delivery: (from earlier in the plan period)		992	0
(C) Buffer: (5% buffer consisting of supply brought forward freplan period to ensure choice and competition. Ap requirement and past under-delivery)	411	318	
(D) Total Requirement (A) + (B) + (C):		8,633	6,668

<sup>&</sup>lt;sup>2</sup>HCLG (2019), NPPF - Annex 2: Glossary

1.13. Table 2 provides a summary of the housing land supply in Shropshire considered deliverable within the next five years, as at the 1<sup>st</sup> April 2018:

Table 2: Summary of deliverable housing land supply (as at 1<sup>st</sup> April 2018)

Category	Net Dwellings
(A) Dwellings on sites with Planning Permission*	8,311
(B) Dwellings on sites with Prior Approval*	114
(C) Selected sites with a 'resolution to grant'*	203
(D) Dwellings on Allocated Sites estimated to be completed within 5 years	1,975
(E) SLAA Sites deliverable within 5 years	343
(F) Emerging Affordable Housing Sites	168
(G) Windfall Sites**	598
Total: (A) + (B) + (C) + (D) + (E) + (F) + (G)	11,712

<sup>\*</sup>A very cautious assumption that 10% of deliverable dwellings on sites with Planning Permission; Prior Approval; or 'resolution to grant' Planning Permission will not be delivered in the five year period applied to figures in this table.

#### Conclusion

- 1.14. Table 3 brings together the five year housing land requirement and the results of the assessment of the five year housing land supply in Shropshire.
- 1.15. This table confirms that Shropshire Council is able to demonstrate a five year housing land supply as at the 1<sup>st</sup> April 2018.

Table 3: Comparison: Five Year Housing Requirement and Supply

Category	Core Strategy Requirement	FOAHN Housing Need
Total Requirement:	8,633	6,668
Total Supply:	11,712	11,712
Over / Under Provision:	+3,079	+5,044
Number of Years Supply:	6.78	8.78

- 1.16. Identifying land sufficient for the delivery of enough housing to meet the housing requirement for the area is one of the key responsibilities of a Local Planning Authority. Shropshire Council is in a position where it is able to demonstrate sufficient deliverable sites for 6.78 years supply of deliverable housing land against the housing requirement within the adopted Core Strategy and 8.78 years supply of deliverable housing land against the housing need identified using Governments standard methodology. The focus must therefore be on delivery of sustainable housing, which is ultimately a market function undertaken by the development industry.
- 1.17. Please Note: The sites which make up the various components of the five year housing land supply as at the 31<sup>st</sup> March 2018 are included within Appendices A-H of the Shropshire Council: Five Year Housing Land Supply Statement (2018).

<sup>\*\*</sup>Based on historic delivery rates and expected future trends.

#### 2. Introduction

- 2.1. The National Planning Policy Framework (NPPF) requires Local Authorities to identify and annually review their housing land supply. The purpose of this assessment is to consider whether there are sufficient deliverable sites within a Local Authority Area to allow for the provision of five years' worth of housing, based on the identified housing requirement set out in adopted strategic policies, or against local housing need where strategic policies are more than five years old, unless policies have been reviewed and found up-to-date.
- 2.2. In addition, the NPPF specifies that this assessment of housing land supply should allow for the provision of an additional buffer, moved forward from later within the plan period, to allow for choice and competition in the market.
- 2.3. Identifying land sufficient for the delivery of enough housing to meet the housing requirement for the area is one of the key responsibilities of a Local Authority. However, delivery of sustainable housing development is ultimately undertaken by the development industry.
- 2.4. This statement sets out the assessment of housing land supply in Shropshire as at 1<sup>st</sup> April 2018 and has been undertaken using a cautious and robust methodology which is generally consistent with that endorsed by the SAMDev Plan Inspector within her Report<sup>3</sup> on the SAMDev Plan, whilst also seeking to reflect recent changes to National policy and guidance. The five years covered within the assessment are from 2018/19 to 2022/23.
- 2.5. The statement comprises six main components, these are the:
  - Housing land requirement;
  - Housing delivery;
  - Housing land supply;
  - Housing land requirement and supply calculation;
  - Housing land supply conclusion; and
  - Schedules of sites included within the housing land supply.
- 2.6. Within all aspects of this assessment, account has been taken of dwellings recorded as completed at the base date for the supply (31st March 2018) and residential units lost through any development scheme, to produce a net figure.
- 2.7. In order to ensure that the appraisal of the deliverability / developability of the housing land supply is robust, a comprehensive methodology for the appraisal of sites has been utilised, further details of which are provided within this statement. Ultimately this assessment represents a cautious appraisal and presents a robust position on the housing land supply in Shropshire.
- 2.8. This assessment will be updated annually as further information becomes available regarding the delivery of housing sites.
- 2.9. In addition, further analysis of the information emerging from this review has been undertaken in order to provide:
  - A review of the total housing land supply across the plan period; and
  - A breakdown of the housing commitments and completions by settlement.
- 2.10. The results of this further analysis are provided as Annexes to this report.
- 2.11. **Please Note:** A separate assessment of Gypsy and Traveller accommodation (requirement and supply)<sup>4</sup> has been undertaken.

<sup>&</sup>lt;sup>3</sup>www.shropshire.gov.uk/media/8232/samdev-plan-inspectors-report.pdf

<sup>&</sup>lt;sup>4</sup>Shropshire Gypsy and Traveller and Travelling Showperson Accommodation Assessment (2017), https://shropshire.gov.uk/planning-policy/local-planning/local-plan-partial-review-2016-2036/evidence-base/

#### **Housing Land Requirement** 3.

#### Identification of the Housing Land Requirement

- The NPPF states "Local Planning Authorities should identify and update annually a 3.1. supply of specific deliverable sites sufficient to provide a minimum of five years' worth of housing against their housing requirement set out in adopted strategic policies, or against their local housing need where the strategic policies are more than five years old"5.
- 3.2. The adopted Local Plan for Shropshire consists of the Core Strategy (2011); Site Allocations and Management of Development (SAMDev) Plan (2015); and any adopted formal Neighbourhood Plans. The Shropshire Core Strategy (2011) sets out the Council's vision, strategic objectives and broad spatial strategy to guide future development and growth in Shropshire to 2026. A key aspect of this spatial strategy was the identification of an ambitious housing target for Shropshire within Policy CS1 of 27,500 dwellings between 2006 and 2026, based upon evidence produced in preparation for the West Midlands Regional Spatial Strategy.
- 3.3. The Site Allocations and Management of Development (SAMDev) Plan (2015) seeks to deliver the housing requirement identified within the Core Strategy (as recognised in Policy MD1), through the identification of deliverable sites for housing development and policies to appraise development proposals.
- 3.4. Shropshire Council is currently progressing a Local Plan Review. To inform this review, Shropshire Council recently completed a Full and Objective Assessment of Housing Need (FOAHN) for Shropshire. This assessment was undertaken using Governments standard methodology for calculating housing need. A report summarising this assessment is available on the Shropshire Council website at: https://shropshire.gov.uk/planning-policy/local-planning/local-plan-partial-review-2016-2036/evidence-base/
- 3.5. Although not produced for this purpose, the Shropshire Council FOAHN provides endorsement of the housing requirement within the adopted Local Plan, in that housing need over the period from 2016-2026 is less than, but generally consistent with this housing requirement.
- 3.6. Specifically, the first ten years of this FOAHN coincide with the last ten years of the period addressed by the housing requirement within the adopted Local Plan (2016-2026). According to the FOAHN, the total housing need calculated over the period from 2016 to 2036 is 25,400 dwellings, which equates to some 1,270 dwellings per annum. Using this annual need, the total need for the period 2016-2026 can be calculated at 12,700 dwellings. The housing requirement within the adopted Local Plan for this same ten year period is some 14,600<sup>6</sup>, equating to 1,390 dwellings per annum (2016-2021); and 1,530 dwellings per annum (2021-2026). It is therefore apparent that the housing requirement within the adopted Local Plan is sufficient to deliver the FOAHN for this ten year period.
- 3.7. As such it is considered appropriate to continue to assess the housing land supply in Shropshire against the housing requirement within the adopted Local Plan.
- 3.8. However, to ensure robustness, housing land supply will also be calculated against the FOAHN calculated using Governments standard methodology.

<sup>&</sup>lt;sup>5</sup>HCLG, (2019), NPPF – Paragraph 73

<sup>&</sup>lt;sup>6</sup>Using the housing requirement within Core Strategy Policy CS1 and the phased approach described in Paragraph 5.5 of the explanatory text to Core Strategy Policy CS10, against which Shropshire Council is seeking to deliver and which is being used within the calculation of housing land supply, as described below.

#### Identification of the Annual Housing Land Requirement

#### **Adopted Local Plan**

3.9. In order to allow the phased release of housing land, the Core Strategy and SAMDev Plan identify the mechanisms for the release of sites, so that a five year supply of housing land can be maintained over the plan period. This includes a trajectory for the phased release of housing land across the plan period within the supporting text of Core Strategy Policy CS10: Managed Release of Housing Land. This trajectory specifies that housing development will be phased in five year time bands, as follows:

2006/2011 – 1,190 dwellings per annum.

2011/2016 - 1,390 dwellings per annum.

2016/2021 – 1,390 dwellings per annum.

2021/2026 – 1,530 dwellings per annum.

3.10. Shropshire Council considers that this trajectory is the most appropriate mechanism for identifying the annual housing land requirement. The Inspectors Report of the SAMDev Plan corroborates this position concluding that:

"The purpose of the housing trajectory in the CS is to illustrate the expected rate of housing delivery over the plan period, demonstrating how the Council will maintain delivery of a five-year supply of housing land to meet their housing target. It reflects timing constraints and was accepted by the Inspector. The phasing is to be subject to review, linked to monitoring through the SHLAA and the Five Year Housing Land Supply Statement. The CS therefore provides justification for the Council's preferred approach (scenario 1) for demonstrating how the SAMDev Plan will maintain delivery of a five year supply of housing land and meet the overall housing requirement. To do otherwise would not properly reflect the CS. The use of the phasing bands set out in the CS as the base requirement against which the five year housing land supply position is to be calculated is therefore justified".

- 3.11. The trajectory is also consistent with local circumstances, as it:
  - Reflects the impact of the economic downturn, which supressed housing delivery in the early part of the plan period;
  - Reflects timing constraints due to the need for infrastructure to be put in place;
  - Recognises the acceleration of housing delivery which would result from the adoption of the SAMDev Plan; and
  - Reflects local circumstances and the objectives of the Development Plan.
- 3.12. Furthermore, whilst neither the NPPF nor the National Planning Policy Framework (NPPG) specify what approach should be utilised for identifying the annual housing land requirement, both make reference to the need to prepare a housing trajectory and review delivery against it<sup>7</sup>.
- 3.13. The use of the trajectory approach was discussed with the Shropshire Council Developer Panel (consisting of representatives of the various scales of the development industry operating in Shropshire) prior to the Examination of the SAMDev Plan, who accepted that the use of the trajectory was reasonable, subject to the approach taken on other methodological issues, which have also been reflected within this assessment.

#### **Housing Need**

3.14. The Full and Objective Assessment of Housing Need (FOAHN) for Shropshire, undertaken using Governments standard methodology for calculating housing need, indicates an annual housing need of 1,270 dwellings.

<u>Permalink</u> ID 3-025-20140306 Last updated 06 03 2014 of the NPPG states "Once the sites and broad locations have been assessed, the development potential of all sites can be collected to produce an indicative trajectory".

<sup>&</sup>lt;sup>7</sup>HCLG (2019), NPPF - Paragraph 73.

#### 4. Housing Delivery

#### **Annual Housing Completions**

#### **Adopted Local Plan**

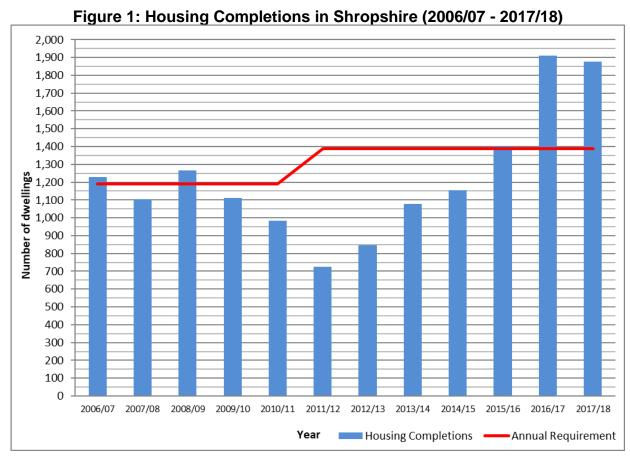
4.1. Using the annual housing land requirement identified within Core Strategy Policy CS10 and its supporting text, Shropshire Council has undertaken a review of housing completions within previous years of the plan period. The results of this review are summarised in Table 4.

Table 4: Housing Completions in Shropshire (2006/07 - 2017/18)

Financial Year	Annual Requirement <sup>1</sup>	Housing Completions	Over provision / shortfall	Cumulative provision
2006/07	1,190	1,228	+38	+38
2007/08	1,190	1,106	-84	-46
2008/09	1,190	1,265	+75	+29
2009/10	1,190	1,112	-78	-49
2010/11	1,190	984	-206	-255
2011/12	1,390	724	-666	-921
2012/13	1,390	847	-543	-1,464
2013/14	1,390	1,079	-311	-1,775
2014/15	1,390	1,155	-235	-2,010
2015/16	1,390	1,402	+12	-1,998
2016/17	1,390	1,910	+520	-1,478
2017/18	1,390	1,876	+486	-992

<sup>&</sup>lt;sup>1</sup>Identified using the housing trajectory from the supporting text of Policy CS10 of the Core Strategy.

4.2. These results have also been depicted graphically in Figure 1 below:



4.3. Completion rates experienced over the period from 2011/12 to 2016/17 increased year on year and remained very high in 2017/18, significantly exceeding the housing requirement. It is considered that this reflects current market conditions and the benefits of an up-to-date Local Plan.

#### **Housing Need**

4.4. The Full and Objective Assessment of Housing Need (FOAHN) undertaken by Shropshire Council covers the period from 2016 to 2036. The results of an assessment of housing completions against the identified housing need for previous years within this period is summarised in Table 5.

Table 5: Housing Completions in Shropshire (2016/17 - 2017/18)

Financial Year	Annual Need	Housing Completions	Over provision / shortfall	Cumulative provision
2016/17	1,270	1,910	+640	+640
2017/18	1,270	1,876	+606	+1,246

#### Past Over/Under-Delivery

#### **Adopted Local Plan**

- 4.5. Housing completions in recent years have exceeded the relevant annual housing requirement, reflecting current market conditions and the benefits of an up-to-date Local Plan. However, primarily as a result of the economic downturn, completions in earlier years fell below the relevant annual housing requirement. This has resulted in a cumulative shortage of 992 dwellings.
- 4.6. The results of the economic downturn are particularly evident in Figure 1, which demonstrates the drop in the number of dwellings completed each year between 2008/09 and 2011/12 and the gradual uplift in the number of completions between 2011/12 and 2016/17, with completions remaining high in 2017/18. Due to the high level of completions achieved over the last few years, under-delivery from earlier in the plan period has significantly reduced.
- 4.7. Nationally, a number of methodological approaches have been utilised for redistributing past under-delivery within the plan period, in order to ensure the total housing requirement identified for a plan is met within the lifespan of the plan. The two most common are:
  - Requiring past under-delivery to be delivered within the next five years of the plan (often referred to as 'the Sedgefield approach').
  - Requiring past under-delivery to be delivered over the remaining plan period (often referred to as 'the Liverpool approach').
- 4.8. Updated national policy states "The level of deficit or shortfall will need to be calculated from the base date of the adopted plan and should be added to the plan requirements for the next 5 year period (the Sedgefield approach). If a strategic policy-making authority wishes to deal with past under delivery over a longer period, then a case may be made as part of the plan-making and examination process rather than on a case by case basis on appeal"8.
- 4.9. As such, Shropshire Council will continue to apply 'the Sedgefield approach' and include all past under-delivery over the next five years.

<sup>&</sup>lt;sup>8</sup>HCLG, (2018), NGGP - Paragraph: 044 Reference ID: 3-044-20180913

#### **Housing Need**

4.10. The Full and Objective Assessment of Housing Need (FOAHN) undertaken for Shropshire covers the period from 2016 to 2036. Since 2016, housing completions have consistently exceeded need. As such during this period there has been no under-delivery of housing against need.

#### Housing Delivery Test

- 4.11. The NPPF states "To maintain the supply of housing, local planning authorities should monitor progress in building out sites which have permission. Where the Housing Delivery Test indicates that delivery has fallen below 95% of the local planning authority's housing requirement over the previous three years, the authority should prepare an action plan in line with national planning guidance, to assess the causes of under delivery and identify actions to increase delivery in future years".
- 4.12. Government has published new guidance on the housing delivery test, including a measurement rule book, which explains how it is calculated.
- 4.13. In summary, the housing delivery test is "a percentage measurement of the number of net homes delivered against the number of homes required, as set out in the relevant strategic policies for the areas covered by the Housing Delivery Test, over a rolling three year period". The calculation can therefore be summarised as follows:

**Housing Delivery Test (%)** = <u>Total net homes delivered over three year period</u>

Total number of homes required over three year period

- 4.14. The guidance then goes on to identify the method for calculating homes delivered and required. In summary:
  - "The number of net homes delivered is the National Statistic for net additional dwellings over a rolling three year period, with adjustments for net student and net other communal accommodation".
  - The number of homes required is the lower of:
    - o "the latest adopted housing requirement, including any unmet need from neighbouring authorities which forms part of that adopted housing requirement. This requirement will be the stepped housing requirement (or the annual average requirement where there is no stepped requirement)" 9, where the housing requirement is less than five years old; **or**
    - "the minimum annual local housing need figure (and any need from neighbouring authorities which it has been agreed should be planned for, and which has been tested at examination) for that authority calculated with a base date of 1<sup>st</sup> April each year"<sup>9</sup>.
- 4.15. Government has recently published the results of the Housing Delivery Test for 2017/18 which indicate that within Shropshire over the last three years housing delivery exceeded housing required, with delivery at 171%<sup>10</sup> of need.
- 4.16. This calculation undertaken can be summarised as follows:

Housing Delivery Test = Total net homes delivered over three year period (5,188)

(171%) Total number of homes required over three year period (3,039)

<sup>&</sup>lt;sup>9</sup>HCLG (2018), Housing Delivery Test Measurement Rule Book <sup>10</sup>HCLG (2019), Housing Delivery Test: 2018 measurement

4.17. If the housing requirement within the adopted Local Plan were used to calculate the Housing Delivery Test, over the last three years housing delivery exceeded housing required, with delivery at 124% of need.

Housing Delivery Test = Total net homes delivered over three year period (5,188)

(124%) Total number of homes required over three year period (4,170)

#### **Housing Buffer**

- 4.18. The NPPF specifies that when assessing the five year housing land supply, Local Authorities should "identify and update annually a supply of specific deliverable sites sufficient to provide a minimum of five years' worth of housing against their housing requirement set out in adopted strategic policies, or against their local housing need where the strategic policies are more than five years old. The supply of specific deliverable sites should in addition include a buffer (moved forward from later in the plan period) of:
  - a) 5% to ensure choice and competition in the market for land; or
  - b) 10% where the local planning authority wishes to demonstrate a five year supply of deliverable sites through an annual position statement or recently adopted plan, to account for any fluctuations in the market during that year; or
  - c) 20% where there has been significant under delivery of housing over the previous three years, to improve the prospect of achieving the planned supply"<sup>11</sup>.
- 4.19. The NPPF indicates that significant under delivery of housing will be "measured against the Housing Delivery Test, where this indicates that delivery was below 85% of the housing requirement" 12.
- 4.20. The Housing Delivery Test indicates that within Shropshire, housing completions over the last three years have significantly exceeded housing required, as such a 5% buffer will be applied.

Shropshire Council – Five Year Housing Land Supply Statement (2018)

<sup>&</sup>lt;sup>11</sup>HCLG (2019), NPPF – Paragraph 73 <sup>12</sup>HCLG (2019), NPPF – Footnote 39

#### 5. Housing Land Supply

#### Introduction

5.1. Shropshire Council has undertaken a cautious and robust assessment of the housing land supply in Shropshire. This part of the statement identifies the methodological approach utilised during this assessment.

#### Definition of a Dwelling

- 5.2. In order to undertake an assessment of housing land supply, a definition of a dwelling must be identified. This ensures consistency and robustness of the assessment.
- 5.3. Shropshire Council considers that the most appropriate definition of a dwelling for the purposes of an assessment of housing land supply is that provided by the Office for National Statistics (ONS), as it is data collected by the ONS that underpins the Housing Requirement. This definition has also been endorsed by the Department for Housing, Communities and Local Government (HCLG) which is responsible for producing the NPPF and NPPG which identify the requirement for Local Authorities to undertake an annual assessment of housing land supply and outline the parameters for such an assessment. Furthermore, the definition is consistent with that applied when determining whether a unit would generate an award under the New Homes Bonus and whether it should be subject to Council Tax.
- 5.4. This definition is as follows: "A dwelling is a self-contained unit of accommodation. Self-containment is where all the rooms (including kitchen, bathroom and toilet) in a household's accommodation are behind a single door which only that household can use. Non-self-contained household spaces at the same address should be contained together as a single dwelling. Therefore a dwelling can consist of one self-contained household space or two or more non-self-contained household space at the same address" 13.

#### **Extra Care Accommodation**

- 5.5. The term 'extra care accommodation' can be applied to a range of accommodation types intended to meet the needs of those who need assistance (primarily but not necessarily the elderly). These include 'assisted living', 'extra' or 'very sheltered housing', 'close care', 'continuing care retirement communities' (more than 50 units) and 'retirement villages'.
- 5.6. Equally, the use-class of extra care accommodation varies significantly and is not necessarily a reflection of the type of accommodation provided. Therefore Shropshire Council considers that it is most appropriate to apply the ONS and HCLG definition of a dwelling when determining if these units of accommodation are dwellings.
- 5.7. Where the units comply with this definition (are self-contained, with their own living space, bedroom, bathroom and kitchen behind their own front door) then they are considered to represent a dwelling(s) for the purpose of this assessment of housing land supply.
- 5.8. The SAMDev Plan Inspector has endorsed the approach taken by Shropshire Council in relation to these units, stating within Paragraph 49 of her report that "It is reasonable to include care home accommodation within the 5 year housing land supply where it is in the form of self-contained units. Shropshire Council has been very cautious in its consideration of which extra care/care home facilities can be

<sup>&</sup>lt;sup>13</sup>HCLG, (2012), Guidance: Definitions of general housing terms

included within the supply, giving consideration to the details of a particular scheme rather than simply the description of development which may be misleading".

#### Communal accommodation for the elderly

- 5.9. Shropshire Council has not previously included communal accommodation for the elderly within its housing land supply.
- 5.10. However, updated national guidance on housing land supply indicates that "Local planning authorities will need to count housing provided for older people, including residential institutions in Use Class C2, against their housing requirement. For residential institutions, to establish the amount of accommodation released in the housing market, authorities should base calculations on the average number of adults living in households, using the published census data" 14.
- 5.11. Currently the average number of adults living in all households is 1.8. As such the calculation of the contribution of completed communal accommodation to total housing supply would be as follows:

#### Net bedrooms in communal accommodation

Average number of adults in households in England (currently 1.8)<sup>15</sup>

5.12. Shropshire Council has not monitored consents/completions on communal accommodation to inform this housing land supply statement, however this will inform future iterations of the assessment of housing land supply.

#### Student accommodation

- 5.13. National guidance on housing land supply states "All student accommodation, whether it consists of communal halls of residence or self-contained dwellings, and whether or not it is on campus, can be included towards the housing requirement, based on the amount of accommodation it releases in the housing market. Local authorities should take steps to avoid double-counting.
- 5.14. To establish the amount of accommodation released in the housing market, authorities should base calculations on the average number of students living in student only households, using the published census data. This should be applied to both communal establishments and to multi bedroom self-contained student flats. Studio flats in mixed developments designed for students, graduates or young professionals should be counted as individual completions. A studio flat is a one-room apartment with kitchen facilities and a separate bathroom that fully functions as an independent dwelling"<sup>16</sup>.
- 5.15. Currently the average number of students in student only households is 2.5. As such the calculation of the contribution of completed communal accommodation to total housing supply would be as follows:

#### Net bedrooms in student communal accommodation

Average number of students in student only households in England (currently 2.5)<sup>15</sup>

5.16. This ratio has been applied to student accommodation within the housing land supply as at 31st March 2018.

#### **Annexes**

- 5.17. In conformity with the ONS and HCLG definition of a dwelling, Shropshire Council considers that annexes represent self-contained dwellings where they:
  - Are self-contained (have their own living space, bedroom, bathroom and kitchen):
  - Have their own point of access; and
  - Are not subject to conditions on occupancy, that restrict a self-contained household from being formed within them.

<sup>&</sup>lt;sup>14</sup>HCLG, (2018), NPPG, Paragraph: 043 Reference ID: 3-043-20180913

<sup>&</sup>lt;sup>15</sup>HCLG (2018), Housing Delivery Test Measurement Rule Book

<sup>&</sup>lt;sup>16</sup> HCLG, (2018), NPPG, Paragraph: 042 Reference ID: 3-042-20180913

5.18. Consequently where annexes comply with these criteria, they will be considered as part of the review of the housing land supply.

#### Deliverable and Developable Sites

- 5.19. When reviewing the housing land supply, Shropshire Council is required to undertake an assessment of sites to determine if they are deliverable, developable or not currently developable for housing. This will then inform the consideration of when the site is likely to come forward for development.
- 5.20. Sites to be included within the first five years of the housing land supply should be considered deliverable. The NPPF states that "To be considered deliverable, sites for housing should be available now, offer a suitable location for development now, and be achievable with a realistic prospect that housing will be delivered on the site within five years. In particular:
  - a) sites which do not involve major development and have planning permission, and all sites with detailed planning permission, should be considered deliverable until permission expires, unless there is clear evidence that homes will not be delivered within five years (for example because they are no longer viable, there is no longer a demand for the type of units or sites have long term phasing plans).
  - b) where a site has outline planning permission for major development, has been allocated in a development plan, has a grant of permission in principle, or is identified on a brownfield register, it should only be considered deliverable where there is clear evidence that housing completions will begin on site within five years"<sup>17</sup>.
- 5.21. It is apparent that this is not intended to be an exhaustive list of the types of site which can be considered deliverable and that sites do not need to involve major development and have Planning Permission or detailed Planning Permission to be included within the first five years of the housing land supply. Rather the requirement is that there is clear evidence, through assessment of a site, that concludes that it is available now; offers a suitable location for development now; and is achievable with a realistic prospect that housing will be delivered within five years.
- 5.22. Sites can be included within the housing land supply beyond the first five years where they are considered developable. For a site to be considered developable the NPPF requires that "sites should be in a suitable location for housing development with a reasonable prospect that they will be available and could be viably developed at the point envisaged"17.
- 5.23. For the purposes of this statement deliverable and developable sites include:
  - Sites with extant Planning Permission at the 31<sup>st</sup> March 2018.
  - Sites with an extant and positive Prior Approval decision at the 31<sup>st</sup> March 2018.
  - Selected sites with a resolution to grant at the 31<sup>st</sup> March 2018.
  - Selected sites allocated for development within the Development Plan (adopted) which are likely to be deliverable within five years.
  - Selected sites from the Strategic Land Availability Assessment (SLAA) which are likely to be deliverable within five years.
  - Sites seeking Homes England (HE) funding.
  - Windfall sites.

<sup>&</sup>lt;sup>17</sup>HCLG (2019), NPPF - Annex 2: Glossary

#### **Build Rates and Lead-in Times**

- 5.24. When reviewing housing land supply, Shropshire Council must also make assumptions about both lead-in times and build rates on development sites.
- 5.25. National guidance on housing land supply states "Local planning authorities may need to develop a range of assumptions and benchmarks to help to inform and test assessments. Assumptions can include lapse/non-implementation rates in permissions, lead-in times and build rates and these assumptions and yardsticks can be used to test delivery information or can be used where there is no information available from site owners/developers to inform the assessment" 18.

#### **Lead-in Times**

- 5.26. Lead-in time represents the period of time before construction starts on a site. There are a range of factors that will dictate lead-in times, however to ensure consistency in its assessment, Shropshire Council has identified very cautious standard assumptions on lead-in times, which reflects the broad range of applications received.
- 5.27. The Council's assumptions on lead-in times assume a period of between 10-27 months from the preparation of an application to the completion of the first dwelling on a site. This reflects the significant range of applications the Council receives, which in turn reflects the varied nature of the County. This includes a significant volume of applications on small sites which will usually be subject to less preapplication discussion and negotiation on Section 106 Legal Agreements, through to larger schemes, mixed use proposals and urban extensions in Shrewsbury; the market towns; and key centres. It is considered that the assumptions made by the Council on lead-in times are both realistic and locally reflective.
- 5.28. Table 6 summarises the Council's lead-in time assumptions:

Table 6: 'Standard' Lead-in Times in Shropshire

Action	Моі	nths as a	a range	
Preparation of Application	1	6		
Local Planning Authority Consideration of Application	2	3		
Completion of S.106 Legal Agreement	1	6		
Preparation of Reserved Matters Application (if applicable) & Discharging of Conditions	2	3	8-21	
Local Planning Authority Consideration of Reserved Matters Application(s) (if applicable)	2	3		
Site Mobilisation				
Infrastructure Implementation		6	2-6	
Build First Dwelling				
Totals:	10	27	10-27	

5.29. Development occurring on larger sites in Shropshire is more than capable of commencement within six months following the grant of approval, with five such examples provided below. This is not surprising considering many larger sites are Local Plan allocations and benefit from significant amounts of design work, site marketing and discussions with the Council prior to the submission of an application.

<sup>&</sup>lt;sup>18</sup>HCLG, (2018), NGGP - Paragraph: 047 Reference ID: 3-047-20180913

#### 5.30. For instance:

- 13/03055/FUL Land at Aston Street, Shifnal (115 dwellings): Decision notice issued on 24<sup>th</sup> March 2014. Commencement on 7<sup>th</sup> April 2014. As at the 31<sup>st</sup> March 2017, 107 dwellings have been completed on this site.
- 13/00893/FUL Phase 1 of the Shrewsbury South SUE (291 dwellings): Decision notice issued on 9<sup>th</sup> May 2014. Commencement on 27<sup>th</sup> May 2014. As at the 31<sup>st</sup> March 2017, 88 dwellings have been completed on this site.
- 14/01264/FUL Mount Farm, Whitchurch (100 dwellings): Decision notice issued on 23<sup>rd</sup> December 2014. Commencement on 23<sup>rd</sup> March 2015. As at the 31<sup>st</sup> March 2017, 58 dwellings have been completed on this site.
- 14/05343/FUL Land West of Ellesmere Road, Shrewsbury (147 dwellings): Decision notice issued on 26<sup>th</sup> March 2015. Commencement on 15<sup>th</sup> June 2015. As at the 31<sup>st</sup> March 2017, 108 dwellings have been completed on this site.
- 16/02618/FUL Phase 3 of the Shrewsbury South SUE (159 dwellings): Decision notice issued on 19<sup>th</sup> December 2016. Commencement on 16<sup>th</sup> January 2017.
- 5.31. These assumptions represent a cautious assessment of the timescales taken to undertake key stages in the development process such as preparing for and undertaking pre-application discussions; carrying out supporting investigations and surveys; securing Planning Permission; completing Section 106 Legal Agreements; discharging pre-commencement conditions; and undertaking pre-construction works.
- 5.32. Consistent within national guidance, where possible, to increase accuracy of assumptions on lead-in times, they have been further refined through discussions with landowners, land promoters and developers which ensure that Shropshire Council can have significant confidence that the assumptions for each site are realistic.

#### **Build Rates**

- 5.33. Build rates represent the number of dwellings that it is anticipated will be completed on a site, per-annum. Similar to lead-in times, there are a range of factors that will dictate build rates.
- 5.34. To ensure consistency Shropshire Council has identified 'standard' build rates, based on its own monitoring of development activity and feedback from the Shropshire Council Developer Panel (consisting of representatives of the various scales of the development industry operating in Shropshire), which indicated that build rates on sites in Shropshire are around 30-40 units/year. It is the experience of many local developers that, "the right site sells well" in Shropshire.
- 5.35. Further feedback from the Panel has also indicated that on large sites (benchmark estimate of 250 dwellings plus) that the build-out rate could be multiplied to take into consideration that two or more developers may be constructing housing units at the same time.
- 5.36. These 'standard' build rates are summarised in the Table 7 below:

Table 7: 'Standard' Build Rates in Shropshire

Location of Development	Anticipated Build Rate*
North Shropshire	25 dwellings/year
Central Shropshire	38 dwellings/year
South Shropshire	36 dwellings/year

<sup>\*</sup>Sites of more than 250 dwellings will be subject to a large site multiplier

5.37. It is considered that these build rates represent a fair and reasonable reflection of the local market.

5.38. However, consistent within national guidance, where possible, to further increase accuracy of assumptions on build rates, proactive discussions were undertaken with landowners, land promoters and developers regarding build-rates on specific sites, to ensure that Shropshire Council can have significant confidence that the assumptions for build rates are realistic.

#### Sites with Planning Permission as at 31st March 2018 (Appendices A and B)

- 5.39. The NPPF states that: "To be considered deliverable, sites for housing should be available now, offer a suitable location for development now, and be achievable with a realistic prospect that housing will be delivered on the site within five years. In particular:
  - a) sites which do not involve major development and have planning permission, and all sites with detailed planning permission, should be considered deliverable until permission expires, unless there is clear evidence that homes will not be delivered within five years (for example because they are no longer viable, there is no longer a demand for the type of units or sites have long term phasing plans).
  - b) where a site has outline planning permission for major development, has been allocated in a development plan, has a grant of permission in principle, or is identified on a brownfield register, it should only be considered deliverable where there is clear evidence that housing completions will begin on site within five years"<sup>19</sup>.
- 5.40. Consistent with the NPPF, Shropshire Council considers that the majority of sites with an extant Planning Permission can be considered deliverable and are therefore suitable for inclusion within the first five years of the housing land supply. Where the extant Planning Permission is an outline consent for major development, the sites deliverability has been documented within Appendix B.
- 5.41. However, it is recognised that a small proportion of sites with Planning Permission may not be implemented. With this consideration in mind and to ensure the robustness of this assessment, Shropshire Council has applied a 10% discount to all sites with Planning Permission within the housing land supply. This 10% discount is an approach utilised by many Local Planning Authorities; is in line with standard industry practice; and was endorsed by the SAMDev Plan Inspector within her report. National guidance on housing land supply also makes reference to the use of "assumptions" which "can include lapse/non-implementation rates".
- 5.42. Ultimately there is no mandatory requirement for any percentage discount to be applied to sites with Planning Permission within the housing land supply. Shropshire Council considers that the use of a consistent 10% non-delivery rate is appropriate and represents a robust approach to variations in the market and other factors that might inhibit development and ensures a comprehensive and consistent assessment of housing land supply.
- 5.43. Shropshire Council recognises that some sites will take longer than five years to build out, therefore the number of dwellings expected to be completed annually on deliverable land has been informed by the 'standard' assumptions on lead-in times and build rates refined through proactive discussions with landowners, land promoters and developers where possible. Where development of the sites is expected to take more than five years to complete, only the equivalent part of the site is included within the first five years of the housing land supply.
- 5.44. These sites are identified within Appendix A and B of this document.

<sup>&</sup>lt;sup>19</sup>HCLG (2019), NPPF - Annex 2: Glossary

<sup>&</sup>lt;sup>20</sup>HCLG, (2018), NGGP - Paragraph: 047 Reference ID: 3-047-20180913

#### Sites with a Prior Approval decision as at 31<sup>st</sup> March 2018 (Appendix C)

- 5.45. Sites with Prior Approval are comparable to sites with detailed Planning Permission.
- 5.46. As such, similar to sites with Planning Permission, Shropshire Council considers that the majority of sites with an extant Prior Approval decision (where the decision is that either Prior Approval is not required or is approved) can be considered deliverable and are therefore suitable for inclusion within the first five years of the housing land supply.
- 5.47. This is consistent with Governments stated intention when they introduced amendments to Permitted Development Rights, for example: "under new Class MB agricultural buildings will be able to change to up to three dwelling houses (C3), and carry out associated building works, so that rural businesses can diversify while increasing housing supply"<sup>21</sup> (my emphasis).
- 5.48. However, similar to sites with Planning Permission, it is recognised that a small proportion of sites with a Prior Approval decision (where the decision is that either Prior Approval is not required or is approved) may not be implemented. With this consideration in mind and to ensure the robustness of this assessment, Shropshire Council has applied a 10% discount to all sites with Prior Approval included within the housing land supply.
- 5.49. These sites are identified within Appendix C of this document.

#### Sites with a 'resolution to grant' as at 31<sup>st</sup> March 2018 (Appendices D)

- 5.50. In some cases Shropshire Council has 'resolved to grant' Planning Permission on a site, subject to the signing of a S106 Legal Agreement. Selected sites with a 'resolution to grant' have been included in the housing supply as they are considered to be deliverable (as demonstrated by the fact that they have sufficiently progressed to the point where a Planning Application has been submitted and a 'resolution to grant' the application has been reached).
- 5.51. When considering the deliverability of sites with a 'resolution to grant', Shropshire Council has exercised caution in order to ensure that its assessment of the housing land supply is robust. Therefore sites have only been considered deliverable where they comply with one or more of the following criteria:
  - The site subject to the Planning Application is an existing Local Plan site or proposed SAMDev Plan site.
  - The site subject to the Planning Application is located within a settlement development boundary and the settlement has been identified as a suitable location for infill/windfall development within the SAMDev Plan.
  - The site subject to the Planning Application is for affordable housing, rural workers housing or an agricultural workers dwelling.
  - The site subject to the Planning Application is for the conversion of an existing building, such as a barn.
  - The site subject to the Planning Application is for the redevelopment of a select number of sustainable brownfield sites.
  - The site subject to the Planning Application had a resolution to grant subject to completion of a S106 Legal Agreement at the 31<sup>st</sup> March 2017 and has subsequently been approved.

<sup>&</sup>lt;sup>21</sup> Explanatory Memorandum to the Town and Country Planning (General Permitted Development (Amendment and Consequential Provisions) (England) Order 2014

- 5.52. Furthermore, for consistency, where the 'resolution to grant' relates to outline consent for major development, the sites deliverability has been further documented.
- 5.53. However, despite this robust approach to filtering Planning Applications with a 'resolution to grant', it is recognised that not all 'resolution to grant' sites will eventually have a successfully signed S106 Legal Agreement and be implemented.
- 5.54. Consequently, Shropshire Council has again applied a 10% discount to all sites with Planning Applications with a 'resolution to grant' included within the housing land supply.
- 5.55. It should be stressed, of course, that inclusion of a Planning Application with a 'resolution to grant' within this assessment of Housing Land Supply is without prejudice to the completion of the S106 Legal Agreement and final Planning Application decision.
- 5.56. These sites are identified within Appendix D of this document.

#### Sites allocated for development within the Development Plan (Appendix E)

5.57. Within Shropshire, strategic locations for development were identified in the adopted Core Strategy and sites have been allocated for development within the SAMDev Plan. For further information on the relationship between these two documents, please refer to Chapter 3: Housing Land Requirement.

#### Sustainable Urban Extensions (SUE's)

5.58. The Core Strategy identifies Sustainable Urban Extensions (SUE's) in Shrewsbury and Oswestry (Core Strategy Policies CS2 and CS3 respectively) as strategic locations for growth. These SUE's are summarised in Table 8:

**Table 8: Shropshire Sustainable Urban Extensions** 

l able 8: Shropshire Sustainable Urban Extensions					
Location	Name	Status			
Shrewsbury	Shrewsbury South SUE	<ul> <li>A Full Planning Application (13/00893/FUL) for 291 dwellings (phase 1 of this Shrewsbury South SUE) was approved on the 9<sup>th</sup> May 2014, with development commencing on the 27th May 2014. Work is progressing at pace (116 dwellings were completed as at the 31<sup>st</sup> March 2018).</li> <li>An Outline Planning Application (14/04428/OUT) was approved on the second phase of this site on the 23<sup>rd</sup> June 2015.         A series of Reserved Matters Applications for engineering works; construction of the access road; and the location of the attenuation ponds were granted in March; May; and September 2016. Engineering works have now commenced; the balancing pond formed; and multiple points of access to the site established.</li></ul>			

Location Name		Status
Shrewsbury	Shrewsbury West SUE	<ul> <li>An outline planning application (14/00246/OUT) submitted by David Wilson Homes and Jennings Estates Ltd is pending decision on this site for 296 dwellings.</li> <li>Forecasted completion rates for this site are very likely to be overly cautious.</li> </ul>
Oswestry	Eastern Gateway SUE	<ul> <li>An outline planning application (16/02594/OUT) is pending decision having been submitted by J Ross Developments Ltd for up to 600 dwellings covering the first two phases of the Oswestry SUE. We understand that a Reserved Matters Application will follow grant of the outline consent and that the developers are very keen to commence development on the site.</li> <li>Cautious assumptions on lead-in times have been produced identifying commencement in 2020, including a small number of completions.</li> <li>Completion rates will increase from 2022/23 reflecting timescales for later phases of development.</li> </ul>

5.59. The latest information available has been drawn upon to assess the deliverability (including lead-in times and delivery rates) of each of the SUE's as part of this assessment of the housing land supply in Shropshire.

#### Other Allocated Sites

5.60. The adopted SAMDev Plan identifies further housing land allocations, which together with other sources of housing land supply are sufficient to ensure the delivery of the agreed Core Strategy vision and housing requirements.

#### **Deliverability of Allocations**

- 5.61. The NPPF states that: "To be considered deliverable, sites for housing should be available now, offer a suitable location for development now, and be achievable with a realistic prospect that housing will be delivered on the site within five years. In particular:
  - a) sites which do not involve major development and have planning permission, and all sites with detailed planning permission, should be considered deliverable until permission expires, unless there is clear evidence that homes will not be delivered within five years (for example because they are no longer viable, there is no longer a demand for the type of units or sites have long term phasing plans).
  - b) where a site has outline planning permission for major development, has been allocated in a development plan, has a grant of permission in principle, or is identified on a brownfield register, it should only be considered deliverable where there is clear evidence that housing completions will begin on site within five years"<sup>22</sup>.
- 5.62. Consistent with this definition of deliverable, Shropshire Council has taken a cautious approach to the inclusion of SAMDev Plan allocations within the first five years of the housing land supply, only including those which are considered to be available now, offer a suitable location for development now, and are achievable with a realistic prospect that housing will be delivered on the site within five years. The availability, suitability and achievability of allocations has been documented within Appendix E.
- 5.63. Furthermore, only the numbers of homes that are considered deliverable within five years are counted, which in many cases is considerably less than the sites' full capacity. Deliverability has been informed by 'standard' lead in times and build rates identified for this assessment, refined through pro-active discussions with

<sup>&</sup>lt;sup>22</sup>HCLG (2019), NPPF – Annex 2: Glossary

- landowners, land promoters and developers to ensure that Shropshire Council can have significant confidence that assumptions for each site are realistic.
- 5.64. Please Note: It must be stressed, of course, that inclusion of strategic locations identified in the Core Strategy and SAMDev allocations in the housing land supply is without prejudice to the Development Plan process or the determination of any planning application for the site.
- 5.65. These sites are identified within Appendix E of this document.

#### Sites from the Strategic Land Availability Assessment (SLAA) (Appendix F)

- 5.66. Within Shropshire, windfall development on unallocated sites forms a significant proportion of all development that takes place. Indeed, in 2017/18 it represented around 60% of development that took place.
- 5.67. The Strategic Land Availability Assessment (SLAA) is a technical assessment of the suitability; availability; and achievability (including viability) of land for housing and employment development. The SLAA considers sites and broad locations for residential development where they are capable of delivering 5 or more dwellings. Generally, sites of less than 0.2 hectares are unlikely to achieve these thresholds.
- 5.68. The SLAA was published in later 2018, following a call for sites in early 2017. In excess of 2,000 sites and broad location were included within the assessment which will inform the ongoing Local Plan Review.
- 5.69. As the SLAA assessment includes consideration of both sustainability (in accordance with the NPPF); and the suitability, availability and achievability (including viability) of sites, consistent within the definition of deliverability, it is considered reasonable to include the accepted sites which have an expected yield in the plan period, within the housing land supply.
- 5.70. However, to ensure further robustness, a full site by site review has been undertaken of SLAA sites as part of this assessment of housing land supply and only those where the information available gives confidence that the sites are deliverable, have been included within the first five years of the housing land supply. Those sites considered to be developable within the plan period have been included within the housing land supply for the remainder of the plan period. This review has included re-adjusted build rates taking into consideration feedback from developers / agents and members of the Council's Developer's Panel. Around 90 sites are included within the housing land supply of which around 40 sites are considered deliverable within the next five years.
- 5.71. Please Note: The SLAA database is continuously updated. Appendix F includes those SLAA sites from the current active SLAA database that are considered highly likely to be delivered within the next five years or developable within the plan period. It should be noted that SLAA sites represent only those sites which the Council are aware of and are included within the SLAA database. In reality, there is likely to be a significant amount of additional site opportunities within the development boundaries of identified settlements.
- 5.72. It should be stressed, of course, that inclusion of a SLAA site within this assessment of Housing Land Supply is without prejudice to the determination of any planning application for that site.

## Affordable Housing Sites Including Homes England (HE) Funded Sites (Appendix G)

- 5.73. Policies CS5 and CS11 of the Core Strategy; Policy MD7a of the SAMDev Plan; and the supplementary guidance within the accompanying Type and Affordability of Housing Supplementary Planning Document (SPD), support the provision of affordable housing, including on sites outside settlement development boundaries and in rural hamlets as an exception to normal planning policies. Furthermore, the Council has consistently enabled such exception sites to come forward over the years, with great success.
- 5.74. A detailed review of affordable housing sites has been undertaken for this statement, with many such sites being included within the list of sites with Planning Permission; a Planning Application with a 'resolution to grant' or a site submitted to the SLAA and considered deliverable or developable.
- 5.75. However, there are a limited number of sites that Shropshire Council is aware of, on which schemes are being progressed and applications for Homes England (HE) funding have/will be submitted which do not yet have a Planning Permission/Planning Application with a 'resolution to grant' or were not submitted for consideration within the SLAA.
- 5.76. Shropshire Council has therefore undertaken a separate appraisal of these sites. Those which are considered deliverable have been included within this assessment of housing land supply. These sites are identified within Appendix G of this document.
- 5.77. **Please Note:** Shropshire Council has a close working relationship with Affordable Housing providers. We understand that there is a long lead-in process to taking forward an Affordable Housing scheme, particularly where it is subject to HE funding which often also requires specific delivery timescales. Sites that have progressed to the point of applying for funding have had significant pre-application and community consultation, consequently the Affordable Housing providers and Shropshire Council have confidence that the sites that are considered deliverable within this assessment will come forward within the 5 year period.
- 5.78. However, it should be stressed, of course, that inclusion of a site seeking HE funding within this assessment of Housing Land Supply is without prejudice to the determination of any planning application for that site.

#### Windfall Sites (Appendix H)

- 5.79. In addition to the larger SLAA sites previously considered, there is a need to take into account individual and small housing schemes. Small scale windfall sites of less than five dwellings have always represented a significant component of the housing land supply in Shropshire, and it is anticipated that this will remain the case.
- 5.80. Indeed, the Local Plan recognises the importance of windfall development in Shropshire and makes allowances for appropriately located windfall sites (where they accord with the policies within the Local Plan). This supports the conclusion that windfall development does and will continue to represent an important part of the housing land supply.
- 5.81. Furthermore, the average completion rate on all small scale windfall sites of less than 5 dwellings over the plan period thus far (2006/07-2017/18), is some 381 dwellings per annum. The actual rate for 2017/18 was some 363 dwellings. This

- again supports the conclusion that windfall development does and will continue to represent an important part of the housing land supply.
- 5.82. The importance of small scale windfall housing in Shropshire is not surprising given that Shropshire is a large rural County containing the town of Shrewsbury, 18 other smaller settlements identified as market towns or key centres; and hundreds of other villages and hamlets. Consequently there is a constant and significant recycling of previously developed land; significant numbers of infill developments; high numbers of conversions of barns and other rural buildings; and high uptake of affordable housing under the 'build your own' affordable housing scheme (supported by Shropshire Council within Policies CS5 and CS11 of the Core Strategy; MD7a of the SAMDev Plan; and supplementary guidance within the Type and Affordability of Housing SPD).
- 5.83. The above factors therefore endorse the inclusion of a very cautious 299 dwellings per year, for years 4 and 5 of the supply.

#### Lapsed Permissions (Appendix I)

- 5.84. Often sites that have previously secured Planning Permission where the permission is not subsequently implemented within allowed timescales remain developable. Specifically, in many circumstances the site remains suitable for development and available for development and will be achievable later within the plan period, particularly as market conditions continue to improve.
- 5.85. Consequently, Shropshire Council has undertaken an assessment of sites with capacity for more than five dwellings (as it is anticipated that sites of less than 5 dwellings would be included within the windfall allowance, as identified in Appendix H of this document) in order to determine whether they are suitable for inclusion within the housing land supply.
- 5.86. Whist none of these sites have been included within the first five years of the housing land supply, many have been deemed suitable for inclusion within the latter part of the plan period. These sites are identified within Appendix I of this document.
- 5.87. However, it should be stressed, of course, that inclusion of a site with a lapsed Planning Permission within this assessment of Housing Land Supply is without prejudice to the determination of any future planning application for that site.

#### 6. Housing Land Supply – Calculation

#### Shropshire Five Year Housing Land Requirement

- 6.1. Using the methodological approach outlined in Chapters 3 and 4, the housing requirement for the five year period starting on the 1<sup>st</sup> April 2018 has been calculated.
- 6.2. Table 9 provides a summary of the calculation of the five year housing requirement:

**Table 9: Summary of Five Year Housing Requirement** 

rubic of cummary of the four flouring frequirement					
Category		Core Strategy Requirement	FOAHN Housing Need		
	2017/18	1,390	1,270		
	2018/19	1,390	1,270		
	2019/20	1,390	1,270		
(A) 5 Year Requirement:	2020/21	1,530	1,270		
` ,	2021/22	1,530	1,270		
	Total	7,230	6,350		
(B) Under-Delivery: (from earlier in the plan period)		992	0		
(C) Buffer: (5% buffer consisting of supply brought forward freplan period to ensure choice and competition. Ap requirement and past under-delivery)	411	318			
(D) Total Requirement (A) + (B) + (C):		8,633	6,668		

#### Shropshire Five Year Housing Land Supply

- 6.3. Using the methodological approach outlined in Chapter 5, a comprehensive assessment of housing land in Shropshire has been undertaken.
- 6.4. Table **Error! Reference source not found.**10 provides a summary of the housing land supply in Shropshire considered deliverable within the next five years, as at the 1<sup>st</sup> April 2018:

Table 10: Summary of deliverable housing land supply (as at 1st April 2018)

Category	Net Dwellings
(A) Dwellings on sites with Planning Permission*	8,311
(B) Dwellings on sites with Prior Approval*	114
(C) Selected sites with a 'resolution to grant'*	203
(D) Dwellings on Allocated Sites estimated to be completed within 5 years	1,975
(E) SLAA Sites deliverable within 5 years	343
(F) Emerging Affordable Housing Sites	168
(G) Windfall Sites**	598
Total: (A) + (B) + (C) + (D) + (E) + (F) + (G)	11,712

<sup>\*</sup>A very cautious assumption that 10% of deliverable dwellings on sites with Planning Permission; Prior Approval; or 'resolution to grant' Planning Permission will not be delivered in the five year period applied to figures in this table. \*\*Based on historic delivery rates and expected future trends.

- 6.5. Shropshire Council includes a very cautious assumption that 10% of sites with Planning Permission; Prior Approval; or a 'resolution to grant' Planning Permission will not be delivered in the five year period. This assumption is reflected within the figures provided in 10 of this document.
- 6.6. The actual number of deliverable dwellings in each of these three categories before this deduction is applied are:
  - Dwellings on sites with Planning Permission: 9,235.
  - Dwellings on sites with Prior Approval: 127.
  - Dwellings on sites with a 'resolution to grant' Planning Permission: 226.
- 6.7. The sites which make up the various components of the five year housing land supply as at the 1<sup>st</sup> April 2017 are included within Appendices A-I of this statement.

#### Comparison: Shropshire Five Year Housing Land Requirement & Supply

- 6.8. Table 11 brings together the five year housing land requirement and the results of the assessment of the five year housing land supply in Shropshire.
- 6.9. This table confirms that Shropshire Council is able to demonstrate a five year housing land supply as at the 1<sup>st</sup> April 2018.

**Table 11: Comparison: Five Year Housing Requirement and Supply** 

Category	Core Strategy Requirement	FOAHN Housing Need
Total Requirement:	8,633	6,668
Total Supply:	11,712	11,712
Over / Under Provision:	+3,079	+5,044
Number of Years Supply:	6.78	8.78

#### 7. Housing Land Supply – Conclusion

#### Five Year Housing Land Supply

7.1. This comprehensive review of the housing land supply establishes that there are sufficient deliverable sites to allow for the provision of five years' worth of housing (plus an additional buffer moved forward from later within the plan period, to allow for choice and competition in the market), based on the identified housing requirement for Shropshire. Indeed there is currently 6.78 years supply of deliverable housing land against the housing requirement within the adopted Core Strategy (2011) and 8.78 years supply of deliverable housing land against the housing need identified using Governments standard methodology.

#### Conclusion

- 7.2. Shropshire Council, through its Local Plan has positively planned for an ambitious but deliverable level of housing development to 2026. This trend is continuing with ongoing work on the Local Plan Review which is also proposing an ambitious but deliverable housing requirement up to 2036.
- 7.3. Furthermore, the Council was involved in the production of the Marches Local Enterprise Partnership's (LEP) High Level Planning and Housing Statement "Poised for Growth"<sup>23</sup>. As these documents make clear, Shropshire Council is committed to creating an environment for successful housing delivery, and is working with the development industry and local communities to ensure that sustainable development is brought forward.
- 7.4. The reality is there is a significant and growing supply of housing land in Shropshire, sufficient to demonstrate a housing land supply to meet the housing land requirement; address past under-delivery; and allow for necessary buffers to the supply.
- 7.5. However, whilst Shropshire Council is taking a positive approach to planning for housing and there is a significant amount of land available for housing development, ultimately it is the responsibility of the development industry to deliver sustainable development, consisting of the right types of housing, in the right locations and within the right timescales.

\_

<sup>&</sup>lt;sup>23</sup> http://www.shropshire.gov.uk/marcheslepplanninghousingstatement/index.html

# Five Year Housing Land Supply Statement Annexes

#### **Annex 1. Housing Land Supply across the Plan Period**

- A1.1. In addition to the assessment of the housing land supply available over the next five years, Shropshire Council has also undertaken a wider assessment of deliverable and developable sites, in order to determine whether there is sufficient housing land available to deliver the identified housing requirement (27,500 dwellings).
- A1.2. In order to ensure a robust assessment, the methodology used for appraising housing land supply across the total plan period is consistent with that used for the appraisal of sites within the first five years.
- A1.3. Thus far, between 2006/07 and 2017/18, 14,688 dwellings have been completed within Shropshire. Consequently, the outstanding housing requirement for Shropshire is some 12,812 dwellings.
- A1.4. Table 12 provides a summary of the housing supply in Shropshire, up to the end of the plan period (2026), compared to the outstanding housing requirement in Shropshire:

Table 12: Housing Land Supply across the Plan Period

Category		Net Dwellings*
	Years 1 - 5 Supply:	11,712
Supply:	Years 6 - 8 Supply:	4,343
	Total:	16,055
Outstanding Requirement:		12,812
Over Provision:		+3,243
Percentage Over Provision:		+25.31%

<sup>\*</sup>This figure includes the application of a 10% non-delivery rate to sites with Planning Permission; sites with Prior Approval; and sites with a 'resolution to grant' Planning Permission.

- A1.5. Table 12 illustrates that there is already sufficient deliverable or developable housing land identified in Shropshire to meet the total outstanding housing requirement within the plan period.
- A1.6. Indeed there is currently sufficient housing land for more than 16,000 dwellings. Current supply therefore exceeds the remaining housing requirement by a significant amount (25.31%). Furthermore supply is only likely to increase given the cautious approach that has been taken within this assessment, and in particular the approach taken to the inclusion of windfall sites within the housing land supply.
- A1.7. The sites which make up the various components of the housing land supply over the plan period at the 1<sup>st</sup> April 2018 are also included within Appendices A-I of this statement.

#### **Annex 2. Housing Commitments & Completions**

#### Introduction

A2.1. The information resulting from the assessment of the housing land supply for Shropshire can also be utilised to determine the number of dwellings (net) committed and completed by settlement in Shropshire.

#### **Commitments and Completions**

A2.2. As it is recognised that this is an area of interest for these communities, a summary of the net commitments and completions is provided in Table 13: Market Towns; Table 14: Hubs and Clusters; and Table 15: Wider Rural Area:

**Table 13: Housing Commitments and Completions in the Market Towns** 

		Commitments			
Settlement	Completions (2006/07 – 2017/18)	Sites with Planning Permission or Prior Approval as at the 31 <sup>st</sup> March 2018	Allocations without Planning Permission as at the 31 <sup>st</sup> March 2018		
Albrighton	62	92	148		
Bishops Castle	81	37	40		
Bridgnorth	745	52	500		
Broseley	170	122	0		
Church Stretton	208	72	37		
Cleobury Mortimer	285	66	7		
Craven Arms	109	48	325		
Ellesmere	347	474	0		
Highley	181	48	0		
Ludlow	461	571	200		
Market Drayton	460	484	0		
Minsterley & Pontesbury	200	66	100		
Much Wenlock	126	24	0		
Oswestry	925	167	1,127		
Shifnal	880	817	0		
Shrewsbury	3,882	2,789	1,398		
Wem	396	110	100		
Whitchurch	476	829	60		
Total:	9,994	6,864	4,042		

<sup>\*</sup>The completions in each of the market towns include exception development which contributes to the housing requirement for the town. Please Note: The figures provided are net, therefore where there is a minus, it is because demolitions exceed completions/commitments.

Table 14: Housing Commitments and Completions in SAMDev Plan Hubs and Clusters

<u> </u>			Commitments	
Settlement	Place Plan	Completions (2011/12 – 2017/18)	Sites with Planning Permission or Prior Approval (as at 31st March 2018)	Allocations without Planning Permission (as at 31st March 2018)
Abcot, Beckjay, Clungunford, Hopton Heath, Shelderton and Twitchen (Three Ashes)	Bishops Castle	0	5	0
Brompton, Marton, Middleton, Pentreheyling, Priest Weston, Stockton and Rorrington	Bishops Castle	4	6	0
Bucknell	Bishops Castle	4	5	70
Chirbury	Bishops Castle	0	-1	30
Clun	Bishops Castle	8	2	60
Hope, Bentlawnt, Hopesgate, Hemford, Shelve, Gravels (including Gravels Bank), Pentervin, Bromlow, Meadowtown and Lordstone	Bishops Castle	4	18	0
Lydbury North	Bishops Castle	0	0	19
Snailbeach, Stiperstones, Pennerley, Tankerville, Black Hole, Crows Nest and The Bog.	Bishops Castle	1	21	0
Wentnor and Norbury	Bishops Castle	5	3	0
Worthen, Brockton, Little Worthen, Little Brockton, Binweston, Leigh, Rowley, Aston Rogers and Aston Pigott.	Bishops Castle	5	14	0
Acton Round, Aston Eyre, Monkhopton, Morville and Upton Cressett	Bridgnorth	2	29	0
Ditton Priors	Bridgnorth	6	23	0
Hopton Wafers and Doddington	Bridgnorth	3	10	0
Kinlet, Button Bridge, Button Oak	Bridgnorth	11	22	0
Neenton	Bridgnorth	8	0	0
Oreton, Farlow and Hill Houses	Bridgnorth	6	4	0
Silvington, Bromdon, Loughton and Wheathill	Bridgnorth	2	0	0
Stottesdon, Chorley and Bagginswood	Bridgnorth	4	3	0
Aston on Clun, Hopesay, Broome, Horderley, Beambridge Long Meadow End, Rowton, Round Oak	Craven Arms	3	17	0

			Commitments		
Settlement	Place Plan	Completions (2011/12 – 2017/18)	Sites with Planning Permission or Prior Approval (as at 31st March 2018)	Allocations without Planning Permission as at 31st March 2019	
Bache Mill, Boulton, Broncroft, Corfton, Middlehope, Peaton, Seifton, (Great/Little) Sutton, Westhope	Craven Arms	1	20	0	
Stoke St Milborough, Hopton Cangeford, Cleestanton, Cleedownton	Craven Arms	2	7	0	
Cockshutt	Ellesmere	30	18	6	
Dudleston and Street Dinas	Ellesmere	2	0	0	
Dudleston Heath and Elson	Ellesmere	15	6	29	
Tetchill, Lee and Whitemere	Ellesmere	5	20	0	
Welsh Frankton, Perthy, New Marton and Lower Frankton	Ellesmere	7	25	0	
Welshampton and Lyneal	Ellesmere	8 <sup>A</sup>	28	0	
Burford	Ludlow	5	2	0	
Clee Hill	Ludlow	6	46	0	
Onibury	Ludlow	7	0	8	
Adderley	Market Drayton	24	8	0	
Bletchley, Longford, Longslow & Moreton Say	Market Drayton	2	35	0	
Cheswardine	Market Drayton	1	18	0	
Childs Ercall	Market Drayton	8	5	0	
Hinstock	Market Drayton	37	74	0	
Hodnet	Market Drayton	17	9	44	
Marchamley, Peplow and Wollerton	Market Drayton	3	3	0	
Stoke Heath	Market Drayton	0	67	15	
Woore, Irelands Cross and Pipe Gate	Market Drayton	60	57	0	
Buildwas	Much Wenlock	2	10	0	
Gobowen	Oswestry	70 <sup>B</sup>	90	117	
Kinnerley, Maesbrook, Dovaston and Knockin Heath	Oswestry	37	23	27	
Knockin	Oswestry	1	24	0	

			Commitments	
Settlement	Place Plan	Completions (2011/12 – 2017/18)	Sites with Planning Permission or Prior Approval (as at 31st March 2018)	Allocations without Planning Permission (as at 31st March 2018)
Llanyblodwel, Porthywaen, Dolgoch, Llynclys and Bryn Melyn	Oswestry	2	8	0
Llanymynech and Pant	Oswestry	30 <sup>c</sup>	48	32
Park Hall, Hindford, Babbinswood and Lower Frankton	Oswestry	26	84	0
Ruyton XI Towns	Oswestry	17	13	0
Selattyn, Upper, Middle & Lower Hengoed and Pant Glas	Oswestry	1	40	0
St Martins	Oswestry	133	137	0
Weston Rhyn, Rhoswiel, Wern and Chirk Bank	Oswestry	31	119	0
Whittington	Oswestry	30	63	25
Albrighton	Shrewsbury	0	0	0
Baschurch	Shrewsbury	154	168	0
Bayston Hill	Shrewsbury	51	15	0
Bicton and Four Crosses	Shrewsbury	4	3	0
Bomere Heath	Shrewsbury	20	42	0
Condover, Dorrington, Stapleton	Shrewsbury	47	39	30
Fitz, Grafton and Newbanks	Shrewsbury	2	8	0
Great Ness, Little Ness, Wilcott, Hopton/Valeswood, Kinton and Felton Butler	Shrewsbury	16	50	0
Hanwood and Hanwood Bank	Shrewsbury	25	52	0
Longden, Hook-a-gate, Annscroft, Longden Common and Lower Common/Exfords Green	Shrewsbury	20	41	0
Montford Bridge West	Shrewsbury	7	21	0
Mytton	Shrewsbury	0	18	0
Nesscliffe	Shrewsbury	1	99	0
Uffington	Shrewsbury	11	3	0
Walford Heath	Shrewsbury	8	9	0

		Place Plan Completions (2011/12 – 2017/18)	Commitments	
Settlement	Place Plan		Sites with Planning Permission or Prior Approval (as at 31st March 2018)	Allocations without Planning Permission (as at 31st March 2018)
Weston Lullingfields, Weston Wharf and Weston Common	Shrewsbury	7	12	0
Myddle and Harmer Hill	Wem	44	20	0
Shawbury	Wem	5	75	0
Prees and Prees Higher Heath	Whitchurch	30	74 <sup>D</sup>	62
Tilstock, Ash Magna/Ash Parva, Prees Heath, Ightfield and Calverhall	Whitchurch	32	114	5
Total		1,180	2,151	579

<sup>\*</sup>The completions in each of the community hubs and clusters include exception development which contributes to the housing requirement for the community hub or cluster.

All completions as at 31st March 2018 have been excluded to offset the exclusion of 11 commitments when identifying the SAMDev housing guideline. These dwellings are included in the completions attributed to the wider rural area.

**Table 15: Housing Commitments and Completions in the Rural Area** 

J	Completions (2006/07 – 2017/18)	Planning Permissions (as at the 31 <sup>st</sup> March 2018)	
Wider Rural Area	3,514	1,561	

<sup>\*</sup>The completions in the rural area exclude exception development which contributes to the housing requirement of market towns; or community hubs or clusters.

Please Note: The figures provided are net, therefore where there is a minus, it is because demolitions exceed completions/commitments.

<sup>&</sup>lt;sup>B</sup>126 completions as at the 31<sup>st</sup> March 2018 on Planning Permissions OS/05/13887/REM and 14/00568/FUL (which partially superseded OS/05/13887/REM) (Almond Avenue, Gobowen) have been excluded, as this site was excluded from consideration when identifying the SAMDev housing guideline. These dwellings are included in the completions attributed to the wider rural area.

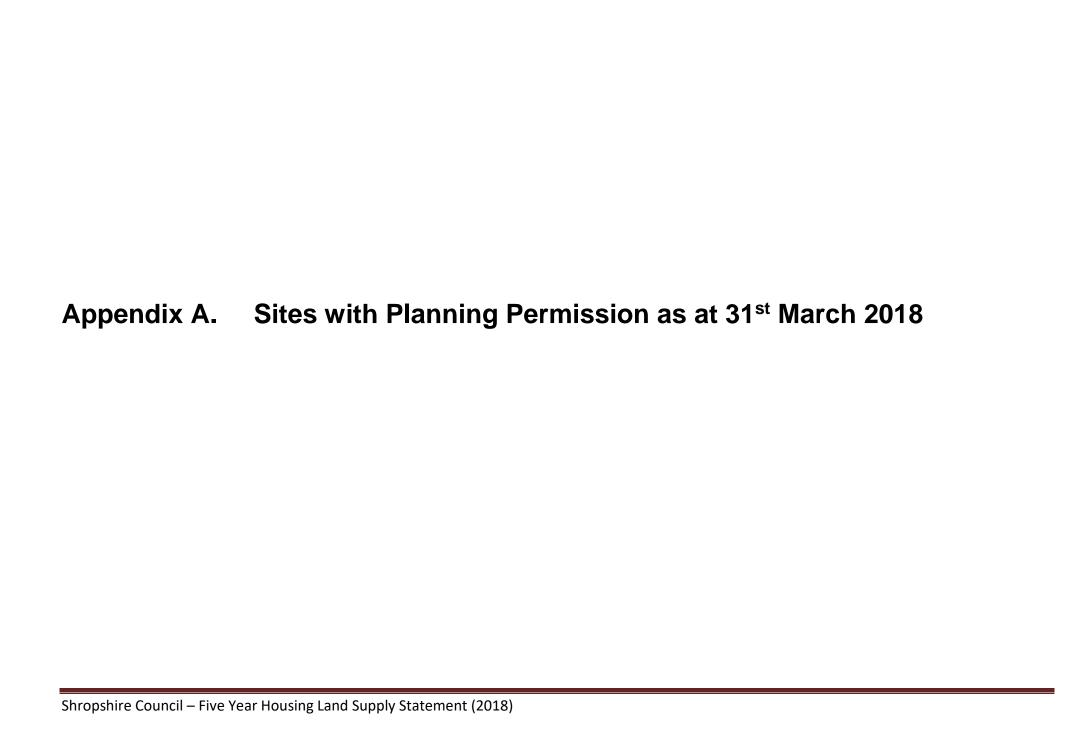
<sup>&</sup>lt;sup>C</sup>42 completions as at the 31<sup>st</sup> March 2018 have been excluded to offset the exclusion of 42 commitments when identifying the SAMDev housing guideline. These dwellings are included in the completions attributed to the wider rural area.

<sup>&</sup>lt;sup>D</sup>115 commitments on Planning Permission 15/05307/REM (Gro Continental Site, Prees) (Outline Consent 09/00111/OUT) have been excluded, as this site was excluded from consideration when identifying the SAMDev Housing Requirement. These dwellings are included in the commitments attributed to the wider rural area. Please Note: The figures provided are net, therefore where there is a minus, it is because demolitions exceed completions/commitments.

<sup>\*\*</sup>The completions in the rural area includes completions which occurred in hubs and clusters prior to the identification of housing guidelines for these areas, as these have not been counted towards the achievement of the identified housing guidelines.

<sup>\*\*\*</sup> The commitments and completions include those dwellings excluded from community hub or cluster settlements guidelines.

# Five Year Housing Land Supply Statement <u>Appendices</u>



		Planning Application						Years 1-	-5: Forecas	ting (as at 3	31/03/2018	)	Years 6	- 8: Forecas	ting (as at 3	31/03/2018)	Beyond Pla	n Period
Planning Application	Associated References	Address	Date of Decision	Net Dwellings	Net Completions	Net Outstanding	2018/19	2019/20	2020/21	2021/22	2022/23	Total	2023/24	2024/25	2025/26	Total	2026+	Total
10/03008/FUL		Land Off Station Road, Albrighton, WV7 3DS	08/09/2010	9	0	9						9				0		0
11/01080/FUL		Former Barclays Bank, 14 Station Road, Albrighton	30/11/2011	3	0	3						3				0		0
13/00097/FUL		McKeand Smith & Co Ltd, Station Road, Albrighton, Wolverhampton, WV7 3EA	08/09/2014	9	0	9						9				0		0
13/03521/FUL		Lea Manor, Holyhead Road, Albrighton, Wolverhampton, WV7 3BX	19/02/2015	7	0	7						7				0		0
14/00032/FUL		Coach House Farm, Newport Road, Albrighton, Wolverhampton, Shropshire, WV7 3ET	07/08/2015	2	0	2						2				0		0
14/02758/FUL		73 High Street, Albrighton, Wolverhampton, Shropshire, WV7 3JA	12/10/2015	2	0	2						2				0		0
14/03279/FUL		Vacant Units, Station Road, Albrighton, Wolverhampton, Shropshire, WV7 3QH	03/11/2015	5	2	3						3				0		0
14/03419/FUL		Little Meeson, Shaw Lane, Albrighton, Wolverhampton, Shropshire, WV7 3DS	13/07/2016	4	0	4						4				0		0
14/03657/OUT		Development Land East Of Garridge Close, Albrighton, Shropshire	28/07/2016	3	0	3						3				0		0
14/05456/REM	BR/APP/OUT/08/0907	Land East Of Shaw Lane, Albrighton	05/06/2015	56	0	56		25	25	6		56				0		0
15/00751/COU		The Cedars Residential Home, Kingswood Road, Albrighton, Wolverhampton, Shropshire, WV7 3JH	25/06/2015	-1	0	-1						-1				0		0
15/02869/FUL		78 High Street, Albrighton, Shropshire, WV7 3JA	25/05/2016	3	0	3						3				0		0
15/03528/FUL		Woodthorne, Beckbury, Shifnal, Shropshire, TF11 9DG	19/11/2015	1	0	1						1				0		0
16/02725/FUL		Millfields Farm, High House Lane, Albrighton, WV7 3JL	26/09/2016	1	0	1						1				0		0
16/04285/FUL		Tong House, Newport Road, Tong Village, Shifnal, TF11 8PW	14/12/2016	2	0	2						2				0		0
16/05584/FUL		Proposed Dwelling North Of 11 Grange Road, Albrighton, Shropshire	17/02/2017	1	0	1						1				0		0
17/01012/FUL		Barn To The East Of Old Worcester Road, Albrighton, Shropshire	25/05/2017	1	0	1						1				0		0
BR/APP/FUL/02/0047	BR2002/00047	Humphreston Hall, Blue House Lane, Albrighton, Wolverhampton	18/03/2002	7	0	7						7				0		0
10/01190/FUL		Land At Bank Farm, Marton, Welshpool	19/05/2010	1	0	1						1				0		0
10/02043/FUL		Land Adj. Holly Cottage, Worthen, Shrewsbury	06/05/2011	1	0	1						1				0		0
10/03790/FUL		Gravels Farm, Gravelsbank, Shrewsbury	02/02/2011	0	0	0						0				0		0
10/05112/FUL		Jacks Croft, 1 Binweston Lane, Worthen,	21/03/2011	0	0	0						0				0		0
11/00227/FUL		Shrewsbury Clunton Mill, Clunton, Craven Arms	24/03/2011	1	0	1						1				0		0
11/01985/FUL		Land Adj. Chestnut Cove, Bucknell	23/05/2012	1	0	1						1				0		0
11/02298/FUL		Land At 34-36 High Street And Sumach, Station Street Bishops Castle	23/12/2011	12	6	6						6				0		0
11/02491/FUL		Hall Farm Barns, Norbury, Bishops Castle	30/01/2012	3	2	1						1				0		0
11/03098/FUL		Upper House Farm, Hopton Castle, Craven Arms, Shropshire, SY7 OQF	26/03/2018	3	0	3						3				0		0
11/04836/FUL		The Firs Farm, Norbury, Bishops Castle	29/11/2012	1	0	1						1				0		0
11/05208/FUL		New House Farm, Newcastle, Craven Arms	09/08/2012	1	0	1		-				1	+			0		0
11/05256/FUL		Weston House, Worthen, Shrewsbury Old National Boys School, Station Street, Bishops	07/12/2012	2	0	2	-					2	-			0		0
12/04500/FUL		Castle	25/01/2013	1	0	1						1				0		0
12/04665/FUL		Marrington Hall Bungalow, Chirbury, Montgomery, Shropshire, SY15 6DR	15/11/2013	0	0	0						0				0		0
12/05180/FUL		9-11 Colebatch, Bishops Castle	01/03/2013	0	0	0	-					0	1			0		0
13/01854/OUT		Residential Development Land West Of Mill Green, Knighton, Powys	27/01/2015	26	0	26						26				0		0
13/01916/FUL		Cedar Haven, Westbury, Shrewsbury	09/07/2013	0	0	0	-					0	1			0		0
13/03245/FUL		Betton Farm, Minsterley, Shrewsbury, SY5 0DU	15/06/2016	3	0	3						3				0		0

		Planning Application						Years 1	-5: Forecas	ting (as at 3	31/03/2018		Years 6	- 8: Forecas	ting (as at 3	31/03/2018)	Beyond Pla	n Period
Planning Application	Associated References	Address	Date of Decision	Net Dwellings	Net Completions	Net Outstanding	2018/19	2019/20	2020/21	2021/22	2022/23	Total	2023/24	2024/25	2025/26	Total	2026+	Total
13/03455/FUL		Cresswell Farm, Bedstone, Craven Arms, Shropshire, SY7 0BE	02/12/2014	1	0	1						1				0		0
13/03915/FUL		Church Farm Barns, More, Bishops Castle, SY9 5HH	12/11/2013	1	0	1						1				0		0
13/04764/FUL		Colstey Farm, Colstey Bank, Clun, Craven Arms, Shropshire, SY7 8NP	20/06/2014	1	0	1						1				0		0
14/00050/FUL		Clunton Farmhouse, Clunton, Craven Arms, Shropshire, SY7 0HZ	21/08/2014	2	0	2						2				0		0
14/00109/FUL		Rayvale Lower Works, Snailbeach, Shrewsbury, SY5 ONY	15/05/2014	1	0	1						1				0		0
14/00405/FUL		Skelton Bank Farm, Mardu, Craven Arms, Shropshire, SY7 8NH	18/05/2015	1	0	1						1				0		0
14/01513/FUL		Chirbury C Of E (Voluntary Controlled) Primary School Chirbury, Montgomery, SY15 6BN	07/07/2014	-1	0	-1						-1				0		0
14/01866/FUL		Proposed Dwelling East Of The Brinks, Ratlinghope, Shropshire	26/01/2015	1	0	1						1				0		0
14/03447/OUT		Proposed Residential Development Land At Hemford, Bromlow, Minsterley, Shropshire	14/10/2015	1	0	1						1				0		0
14/03516/FUL		Little Nest, Snailbeach, Shrewsbury, SY5 OLU	27/10/2015	1	0	1						1				0		0
14/03834/REM	10/04133/OUT	Garage House, 1 Garage Mews, Station Street, Bishops Castle, Shropshire, SY9 5AQ	21/10/2014	1	0	1						1				0		0
14/04109/FUL		The Oakage Riding School, Hope, Shrewsbury, Shropshire, SY5 OJB	07/05/2015	1	0	1						1				0		0
14/04390/OUT		Land North Of Mistletoe Cottage, Stiperstones, Shropshire, SY5 OLU	20/10/2015	1	0	1						1				0		0
14/04748/FUL		The Clapper, Norbury, Bishops Castle, Shropshire, SY9 5DX	13/04/2015	1	0	1						1				0		0
14/04801/COU		Walkmill Lodge, Wentnor, Shropshire, SY9 5DZ	23/12/2014	1	0	1						1				0		0
14/04819/OUT		Proposed Residential Development At Crowsnest, Stiperstones, Shropshire	14/09/2017	1	0	1						1				0		0
14/05531/FUL		Walton Hall Farm, Worthen, Shrewsbury, Shropshire, SY5 9JN	04/11/2015	1	0	1						1				0		0
15/00972/FUL		Upper Darnford, Ratlinghope, Shrewsbury, Shropshire, SY5 OSR	27/04/2015	1	0	1						1				0		0
15/01153/FUL		Weir House Bucknell, Shropshire, SY7 0AA	24/06/2016	1	0	1						1				0		0
15/01470/FUL		Proposed Workshop At Leat Wood, The Bog, Minsterley, Shropshire	03/05/2016	1	0	1						1				0		0
15/01520/OUT		Proposed Dwelling At Upper Vessons Farm, Habberley, Shropshire	18/01/2018	1	0	1						1				0		0
15/01673/FUL		20/21 Kempton, Lydbury North, Shropshire, SY7 0JG	05/11/2015	-1	0	-1						-1				0		0
15/01773/FUL		Lower Stapeley Farm, Hope, Shrewsbury, Shropshire, SY5 0JH	09/03/2016	1	0	1						1				0		0
15/01990/OUT		Proposed Residential Development East Of White House, Binweston Lane, Binweston, Shropshire	23/06/2016	2	0	2						2				0		0
15/02031/FUL		Former Workshop Adjoining Privet Cottage, Powells Lane, Clun, Craven Arms, Shropshire, SY7 8LA	05/11/2015	1	0	1						1				0		0
15/02546/OUT		Nessmynydd, Priest Weston, Montgomery, Shropshire, SY15 6DE	13/07/2016	2	0	2						2				0		0
15/03840/FUL		Proposed Dwelling To The West Of Broome Road, Clungunford, Shropshire	21/04/2016	1	0	1						1				0		0
15/03864/FUL		Proposed Dwelling South Of Woodmine Cottage, Gravels, Minsterley, Shropshire	11/07/2016	1	0	1						1				0		0
15/05308/FUL		Abcott Manor, Abcott, Craven Arms, Shropshire, SY7 OPX	12/02/2016	1	0	1						1				0		0
15/05524/FUL		Farm Buildings South Of White House, Binweston Lane, Binweston, Shropshire	23/06/2016	2	0	2						2				0		0

		Planning Application						Years 1-	5: Forecas	ting (as at 3	31/03/2018	)	Years 6	- 8: Forecas	ting (as at 3	31/03/2018)	Beyond Pla	n Period
Planning Application	Associated References		Date of Decision	Net Dwellings	Net Completions	Net Outstanding	2018/19	2019/20	2020/21	2021/22	2022/23	Total	2023/24	2024/25	2025/26	Total	2026+	Total
16/00151/FUL		Proposed Residential Development Land, Kerry Green, Bishops Castle, Shropshire	23/06/2016	1	0	1						1				0		0
16/00797/FUL		Seiffen Barns, Marton, Welshpool, Shropshire, SY21 8JY	20/04/2016	1	0	1						1				0		0
16/01213/FUL		Land NE Of Pentreheyling House, Pentreheyling, Shropshire	14/11/2016	1	0	1						1				0		0
16/01449/FUL		The Old Barn, Newcastle, Craven Arms, Shropshire, SY7 8QL	05/08/2016	1	0	1						1				0		0
16/01621/FUL		The Waterdine, Llanfair Waterdine, Knighton, Shropshire, LD7 1TU	21/12/2016	1	0	1						1				0		0
16/02505/FUL	13/04710/OUT 15/01309/REM	Proposed Dwelling South Of Prospect House, Snailbeach, Shropshire	30/09/2016	1	0	1						1				0		0
16/02768/OUT		Lower Spoad, Clun, Newcastle On Clun, Shropshire, SY7 8PB	21/11/2017	1	0	1						1				0		0
16/02796/FUL	15/04541/FUL	Proposed Dwelling At Oakage Riding School, Hope, Shropshire	23/08/2016	1	0	1						1				0		0
16/02875/OUT		Land North Of Mistletoe Cottage, Stiperstones, Shropshire, SY5 OLU	21/10/2016	1	0	1						1				0		0
16/02994/REM		Proposed Dwelling North Of 20 To 22, Brockton, Worthen, Shropshire	10/10/2016	1	0	1						1				0		0
16/03190/FUL		Farm Building At Upper Overs, Ratlinghope, Shropshire	04/11/2016	1	0	1						1				0		0
16/03690/OUT		Proposed Residential Development Adj Bird Farm, Worthen, Shropshire	28/10/2016	2	0	2						2				0		0
16/03876/FUL		Proposed Dwelling North Of 32 Snailbeach, Shropshire	06/12/2016	1	0	1						1				0		0
16/04043/FUL		Barn To The South Of Lower Down, Shropshire	23/11/2016	1	0	1						1				0		0
16/04542/FUL		Proposed Residential Development Land NE Of Worthen Hall, Worthen, Shropshire	30/11/2016	2	0	2						2				0		0
16/04729/FUL		Snailbeach Farm, Snailbeach, Shrewsbury, Shropshire, SY5 OLW	10/01/2017	5	0	5						5				0		0
16/04879/OUT		Proposed Residential Development Land North Of Fairview, Gravels Bank, Minsterley, Shropshire	16/12/2016	2	0	2						2				0		0
16/04974/FUL		Criggin Stable, Llanfair Waterdine, Knighton, Shropshire, LD7 1TU	02/02/2017	1	0	1						1				0		0
16/05004/FUL		Proposed Dwelling South East Of Rayvale, Snailbeach, Shropshire	15/02/2017	1	0	1						1				0		0
16/05174/COU		Bentlawnt Post Office And Stores, 12 - 13 Bentlawnt, Minsterley, Shropshire, SY5 0ES	09/01/2017	1	0	1						1				0		0
16/05516/REM	15/04424/OUT	Proposed Residential Development At Tankerville Mines, Tankerville, Pennerley, Shropshire	02/02/2017	3	0	3						3				0		0
16/05862/FUL		Proposed Barn Conversions At Bromlow Hall Farm, Bromlow, Minsterley, Shropshire	10/04/2017	3	0	3						3				0		0
17/00643/FUL		24 Welsh Street, Bishops Castle, SY9 5BT	22/05/2017	1	0	1						1				0		0
17/00851/REM	16/02863/OUT	Laburnum Cottage, Stapeley, Shrewsbury, Shropshire, SY5 0JH	26/04/2017	1	0	1						1				0		0
17/00977/FUL		Proposed Dwelling West Of 13 Bankshead, Shropshire	26/01/2018	1	0	1						1				0		0
17/01259/FUL		Bakehouse Cottage, Market Square, Bishops Castle, Shropshire, SY9 5BN	19/06/2017	1	0	1						1				0		0
17/01288/FUL		Disused Malt House, Bucknell, Shropshire	12/02/2018	1	0	1						1				0		0
17/01360/REM	14/05151/OUT	The Sidings, Snailbeach, Shrewsbury, SY5 0LT	02/08/2017	1	0	1						1				0		0
17/01596/FUL		Office At Green Farm, Stiperstones, Snailbeach, Shrewsbury, Shropshire, SY5 OLZ	23/08/2017	1	0	1						1				0		0
17/01744/FUL		Ashlea Pools Country Park, Hoptonheath, Craven Arms, Shropshire, SY7 0QD	29/06/2017	1	0	1						1				0		0
17/01782/FUL		Lower Lye Farm, Bucknell, Shropshire, SY7 OBN	27/06/2017	0	0	0						0				0		0

		Planning Application						Years 1-	5: Forecas	ting (as at 3	1/03/2018	)	Years 6	8: Forecas	ting (as at 3	31/03/2018)	Beyond Pla	n Period
Planning Application	Associated References	Address	Date of Decision	Net Dwellings	Net Completions	Net Outstanding	2018/19	2019/20	2020/21	2021/22	2022/23	Total	2023/24	2024/25	2025/26	Total	2026+	Total
17/01886/FUL		Lyndhurst, Harley Jenkins Street, Bishops Castle, Shropshire, SY9 5AH	06/06/2017	2	0	2						2				0		0
17/02162/FUL		Proposed Dwelling At Yew Tree House, Bucknell, Shropshire	20/09/2017	1	0	1						1				0		0
17/02371/FUL		Lower Darnford, Darnford, Shrewsbury, Shropshire, SY5 OSR	21/11/2017	1	0	1						1				0		0
17/02882/FUL		Proposed Dwelling To The West Of Bank Cottage, Norbury, Shropshire	19/01/2018	1	0	1						1				0		0
17/03039/OUT		Land Adjacent 16 Aston Rogers, Aston Rogers, Westbury, Shropshire	02/10/2017	1	0	1						1				0		0
17/03131/FUL		Nant Isa, Pennerley, Shrewsbury, Shropshire, SY5 ONE	08/09/2017	1	0	1						1				0		0
17/03194/FUL		Conversion Of Stone Barn, Wentnor, Shropshire	12/10/2017	1	0	1						1				0		0
17/03199/FUL		Barn North Of Oakeley Farm, Bishops Castle, Shropshire	04/10/2017	1	0	1						1				0		0
17/03497/REM	14/00885/OUT	Proposed Development Land South Of Woodbatch Road, Bishops Castle, Shropshire	07/12/2017	9	0	9						9				0		0
17/03542/FUL		Barns At Clungunford Farm, Church Road, Clungunford, Shropshire	05/12/2017	2	0	2						2				0		0
17/03648/FUL		Proposed Barn Conversion West Of The Stables Inn, Drury Lane, Hopesgate, Shropshire	19/12/2017	1	0	1						1				0		0
17/03752/REM 17/03753/REM 17/02935/REM 17/03754/REM 17/03785/REM 17/03755/REM 17/03756/REM 17/03757/REM 17/03758/REM	14/02632/OUT	Proposed Residential Development West Of Lavender Bank, Bishops Castle, Shropshire	10/06/2015	9	0	9						9				0		0
17/03841/OUT		Proposed Dwelling North Of Upper Stockton Farm, Stockton, Marton, Shropshire	06/10/2017	1	0	1						1				0		0
17/03956/REM	16/03116/OUT	Proposed Residential Development South West Of Longhope, Gravels Bank, Minsterley, Shropshire	17/11/2017	2	0	2						2				0		0
17/03980/FUL		Proposed Dwelling North Of 7 Chapel Road, Broome Road, Clungunford, Shropshire	07/12/2017	1	0	1						1				0		0
17/04173/FUL		Proposed Dwelling Adjacent Fenwick House, Worthen, Shropshire	01/11/2017	1	0	1						1				0		0
17/04233/REM	16/03116/OUT	Proposed Residential Development South West Of Longhope, Gravels Bank, Minsterley, Shropshire	23/11/2017	2	0	2						2				0		0
17/04233/REM 17/03956/REM	14/04508/OUT	Development Land South West Of Longhope, Gravels Bank, Minsterley, Shropshire	23/11/2017 17/11/2017	2	0	2						2				0		0
17/04364/FUL		Proposed Dwelling West Of Copall Cottage, Off Copall Paddock, Bishops Castle, Shropshire	20/02/2018	1	0	1						1				0		0
17/04532/REM	17/02356/OUT	Proposed Dwelling, North East Of Pool View, Shelve, Shropshire	27/11/2017	1	0	1						1				0		0
17/04645/OUT		Proposed Dwelling To The South Of Union Street, Bishops Castle, Shropshire	13/11/2017	1	0	1						1				0		0
17/04783/FUL		The Cottage, Lydbury North, Bishops Castle, Shropshire, SY9 5ET	09/03/2018	1	0	1						1				0		0
17/04901/FUL		Quarry Lodge, Norbury, Bishops Castle, Shropshire, SY9 5EA	22/12/2017	2	0	2						2				0		0
17/04924/FUL		Holly House, 11 Bromlow, Minsterley, Shrewsbury, Shropshire, SY5 0EA	19/01/2018	1	0	1						1				0		0

	s with Flaming Fermission as	Planning Application						Years 1	-5: Forecas	ting (as at 3	31/03/2018	)	Years 6	8: Forecast	ting (as at 3	31/03/2018)	Beyond Plan	Period
Planning Application	Associated References	Address	Date of Decision	Net Dwellings	Net Completions	Net Outstanding	2018/19	2019/20	2020/21	2021/22	2022/23	Total	2023/24	2024/25	2025/26	Total	2026+	Total
17/05226/FUL		Proposed Dwelling South Of Cedric House, Crows Nest, Snailbeach, Shropshire	06/02/2018	1	0	1						1				0		0
17/05405/FUL		North Office Building At Ransford Sawmills, Station Street, Bishops Castle, Shropshire, SY9 5AQ	05/02/2018	2	0	2						2				0		0
17/05471/FUL		3 Bwlch Cottages, Clun, Craven Arms, Shropshire, SY7 8LU	27/02/2018	1	0	1						1				0		0
17/05660/REM	17/02049/OUT	Proposed Dwelling West Of Shelve Farm, Shelve, Shropshire	05/02/2018	1	0	1						1				0		0
17/05908/FUL		Proposed Dwelling North Of Nessmynydd, Priest Weston, Shropshire	27/02/2018	1	0	1						1				0		0
17/06173/REM	16/00388/OUT	Proposed Dwelling West Of The Hawthorns, Brockton, Worthen, Shropshire	14/03/2018	1	0	1						1				0		0
18/00226/FUL	14/01758/OUT 15/05384/REM	The Perrys, Marton, Welshpool, Shropshire, SY21 8JY	26/03/2018	-1	0	-1						-1				0		0
SS/1/03/14360/F	SS2003/14360	Hope Farm, Drury Lane, Minsterley, Shrewsbury	29/05/2003	1	0	1						1				0		0
SS/1/03/14838/F	SS2003/14838	Adj To Four Winds, Llwyn Road, Clun, Craven Arms	07/10/2003	1	0	1						1				0		0
SS/1/04/15624/F	SS2004/15624	Hall Farm Barns, Bucknell	29/04/2004	3	2	1						1				0		0
SS/1/07/20009/F	SS2007/20009	Land Adjacent The Anchor, The Anchor, Newcastle, Craven Arms	06/01/2009	1	0	1						1				0		0
SS/1/08/20641/F	SS2008/20641	Hope Valley, Shrewsbury	16/02/2009	1	0	1						1				0		0
SS/1/09/21497/F	SS2009/21497	34 High Street, Bishops Castle	19/03/2009	1	0	1		1				1				0		0
SS/1/09/21499/F 09/03278/FUL	SS2009/21499	Colstey, Colstey Bank, Craven Arms  Barn 1 Churchyard Farm, Neenton, Bridgnorth	19/03/2009 08/02/2010	1	0	1						1				0		0
10/01495/FUL		Rhodes Farm, Nordley, Bridgnorth	08/06/2010	1	0	1						1				0		0
10/05398/FUL		Sytch House Farm, Claverley, Wolverhampton	11/04/2012	1	0	1						1				0		0
11/00385/FUL		Tythe Barn, Shirlett, Broseley	13/02/2012	1	0	1		1				1				0		0
11/04362/FUL		Severna, Love Lane, Bridgnorth	03/04/2013	4	0	4		1				4				0		0
11/04387/FUL		13 Cann Hall Drive, Bridgnorth, Shropshire, WV15 5BG	20/06/2016	1	0	1						1				0		0
11/04482/FUL		Upper Hollicott Farm, The Down, Bridgnorth	21/12/2011	1	0	1						1				0		0
11/04484/FUL		Harpswood Farm, Ludlow Road, Harpswood, Bridgnorth	15/03/2013	4	0	4						4				0		0
11/04623/FUL		Upper Holllicott, The Down, Bridgnorth	04/04/2012	1	0	1						1				0		0
12/00771/FUL		Fairfield, Acton Round, Bridgnorth	05/09/2012	0	0	0		1				0				0		0
12/02797/FUL		Disused Windmill, Hillside, Ditton Priors, Shropshire	16/05/2014	1	0	1						1				0		0
12/04520/FUL		Upper Beobridge Farm, Beobridge, Claverley, Wolverhampton, WV5 7AQ	20/11/2015	1	0	1						1				0		0
13/02821/FUL		Proposed Residential Development On West Side Of New Road, Bridgnorth, Shropshire	29/09/2014	2	0	2						2				0		0
13/03165/FUL		Sydnall Farm, Middleton Priors, Bridgnorth, WV16 6UN	29/07/2015	1	0	1						1				0		0
13/04743/FUL		Stanlow Farm, Stanlow, Bridgnorth, Shropshire, WV6 7DY	22/04/2015	1	0	1						1				0		0
13/05123/VAR		Stanlow Farm, Stanlow, Bridgnorth, Wolverhampton, Shropshire, WV6 7DY	22/04/2015	1	0	1						1				0		0
14/00030/OUT		Davro Iron & Steel Co Ltd, Ridgewell Works, Stourbridge Road, Wootton, Bridgnorth, WV15 6ED	18/07/2016	16	0	16						16				0		0
14/01378/FUL		1 East Castle Street, Bridgnorth, Shropshire, WV16 4AL	19/05/2014	2	0	2						2				0		0
14/02771/FUL		Proposed Affordable Dwelling At Hillside, Ditton Priors, Shropshire	01/10/2015	1	0	1						1				0		0
14/02921/OUT		Manor Farm, Monkhopton, Bridgnorth, WV16 6SB	15/12/2015	9	0	9						9				0		0

		Planning Application						Years 1	5: Forecas	ting (as at 3	1/03/2018	)	Years 6	- 8: Forecas	ting (as at 3	31/03/2018)	Beyond Pla	n Period
Planning Application	Associated References	Address	Date of Decision	Net Dwellings	Net Completions	Net Outstanding	2018/19	2019/20	2020/21	2021/22	2022/23	Total	2023/24	2024/25	2025/26	Total	2026+	Total
14/02943/OUT		Residential Development Land To The South Of Station Road, Ditton Priors, Shropshire	19/08/2015	16	0	16						16				0		0
14/03239/FUL		Proposed Dwelling Land Between Severn Brow And Fairfield, Oldbury Grove Lane, Oldbury, Bridgnorth, Shropshire	14/10/2014	1	0	1						1				0		0
14/03294/FUL		Redundant Agricultural Building At Allscott Farm, Allscott, Bridgnorth, WV15 5JX	18/04/2016	1	0	1						1				0		0
14/03360/FUL		Proposed Dwelling Adjacent Eversley, Oldbury Road, Bridgnorth, Shropshire	07/05/2015	1	0	1						1				0		0
14/03463/FUL		Apple Cross House, Alveley, Bridgnorth, WV15 6NB	26/08/2015	1	0	1						1				0		0
14/03771/OUT		Field Cottage, 20 Underhill Street, Bridgnorth, Shropshire, WV16 4BB	24/06/2016	4	0	4						4				0		0
14/03888/FUL		Brookfield, Daddlebrook Road, Alveley, Bridgnorth, Shropshire, WV15 6PT	18/05/2015	2	0	2						2				0		0
14/04833/FUL		High Barns Farm, Six Ashes, Bridgnorth, Shropshire, WV15 6EP	04/02/2016	1	0	1						1				0		0
14/05254/FUL		Proposed Dwelling To The West Of Abbeyfield, Bridgnorth, Shropshire	02/10/2015	1	0	1						1				0		0
15/00304/FUL		Land To The Rear Of Acton Arms Hotel, Morville, Bridgnorth, Shropshire, WV16 4RJ	10/04/2017	6	0	6						6				0		0
15/00829/OUT		Proposed Residential Development Rear Of 2 Kidderminster Road, Bridgnorth, Shropshire	23/05/2016	1	0	1						1				0		0
15/01033/FUL		Barn Conversion At Hall Close Farm, Alveley, Shropshire	02/03/2016	1	0	1						1				0		0
15/01245/FUL		The Smithy, Hampton Loade, Bridgnorth, Shropshire, WV15 6HD	29/03/2016	1	0	1						1				0		0
15/01388/VAR	13/04908/FUL 14/03076/VAR	Bishop Percys House, Cartway, Bridgnorth, Shropshire, WV16 4BG	25/01/2016	4	0	4						4				0		0
15/01538/FUL		Swancote Country Club, Swancote, Bridgnorth, WV15 5HA	15/06/2016	4	0	4						4				0		0
15/01747/FUL		Former Filling Station, Quatford, Bridgnorth, Shropshire, WV15 6QJ	15/03/2016	4	0	4						4				0		0
15/02147/FUL		Home Farm Barns, Brown Clee Road, Middleton Priors, Bridgnorth, Shropshire, WV16 6UR	18/01/2016	1	0	1						1				0		0
15/02270/FUL		Woodbine Cottage, Old Mill Lane, Oldbury, Bridgnorth, WV16 5EQ	07/10/2015	1	0	1						1				0		0
15/02921/REM	13/02743/OUT	Oaklands, Station Road, Ditton Priors, Bridgnorth, WV16 6SU	11/01/2016	4	0	4						4				0		0
15/02946/FUL		The Lodge, Chesterton, Bridgnorth, Shropshire, WV15 5NX	14/10/2015	1	0	1						1				0		0
15/03433/FUL		Proposed Dwelling South Of Millfields Way, Eudon George, Bridgnorth, Shropshire	20/04/2016	1	0	1						1				0		0
15/03551/FUL		Land South East Of Bradney Lodge, Worfield, Shropshire	13/02/2017	1	0	1						1				0		0
15/03587/FUL		The Willows Residential Home, 50 Mill Street, Bridgnorth, Shropshire, WV15 5AG	27/05/2016	3	0	3						3				0		0
15/03757/FUL		Proposed Dwelling To The West Of Bramble Ridge, Bridgnorth, Shropshire	14/06/2016	1	0	1						1				0		0
15/04159/FUL		Deepdale Cottage, Hilton, Bridgnorth, Shropshire, WV15 5NZ	07/12/2015	1	0	1						1				0		0
15/04478/FUL		Red Hill Poultry Farm, Spoonley Gate, Pattingham, Wolverhampton, Shropshire, WV6 7ED	21/01/2016	4	0	4						4				0		0
15/04745/FUL		24 Salop Street, Bridgnorth, Shropshire, WV16 5BH	03/05/2016	2	0	2						2				0		0
15/05277/FUL		Proposed Dwelling To The West Of Friars Street, Bridgnorth, Shropshire	16/03/2017	1	0	1						1				0		0
15/05357/OUT		Former Central Garage, Kidderminster Road, Alveley, Shropshire, WV15 6LL	13/02/2017	19	0	19						19				0		0

		Planning Application						Years 1	5: Forecas	ting (as at 3	31/03/2018	)	Years 6	- 8: Forecas	ting (as at 3	31/03/2018)	Beyond Pla	n Period
Planning Application	Associated References		Date of Decision	Net Dwellings	Net Completions	Net Outstanding	2018/19	2019/20	2020/21	2021/22	2022/23	Total	2023/24	2024/25	2025/26	Total	2026+	Total
16/00330/FUL		Barn Conversion At Draycott Farm, Draycott, Claverley, Shropshire	03/06/2016	1	0	1						1				0		0
16/00469/REM	12/02058/OUT	Plot Adjacent 10 The Paddock, Claverley, Wolverhampton, Shropshire, WV5 7DW	25/05/2016	1	0	1						1				0		0
16/00757/FUL		Proposed Affordable Dwelling To The South Of Station Road, Ditton Priors, Shropshire	20/12/2016	1	0	1						1				0		0
16/00971/FUL		Proposed Agricultural Workers Dwelling At Breeze Farm, Hilton, Bridgnorth, Shropshire	09/06/2017	1	0	1						1				0		0
16/01010/FUL		Proposed Dwelling Off Goodwood Avenue, Bridgnorth, Shropshire	22/09/2016	1	0	1						1				0		0
16/01511/REM	14/02083/OUT	Proposed Residential Development To The South Of Church Lane, Bridgnorth, Shropshire	13/06/2016	2	0	2						2				0		0
16/01693/FUL		Dairy House, Ludstone, Claverley, Wolverhampton, Shropshire, WV5 7DE	08/09/2016	1	0	1						1				0		0
16/01804/FUL		The Wyches, Chantry Lane, Quatford, Bridgnorth, Shropshire, WV15 6QJ	01/09/2016	0	0	0						0				0		0
16/02158/FUL		Proposed Barn Conversion At Dairy Farm, Cross Lane Head, Bridgnorth, Shropshire	07/11/2016	1	0	1						1				0		0
16/02734/FUL		7 Oldbury Wells, Bridgnorth, Shropshire, WV16 5JE	17/11/2016	1	0	1						1				0		0
16/03176/FUL		The Coach House, Cleobury North, Bridgnorth, Shropshire, WV16 6RW	13/10/2016	1	0	1						1				0		0
16/03487/FUL		Barn Adjacent Home Farm Barns, Brown Clee Road, Middleton Priors, Bridgnorth, Shropshire, WV16 6UR	08/11/2016	1	0	1						1				0		0
16/03572/FUL		Proposed Barn Conversions At Bradeney Farm, Worfield, Shropshire	01/12/2016	4	0	4						4				0		0
16/04806/FUL		Weston House, Weston, Much Wenlock, Shropshire, TF13 6QT	12/12/2016	1	0	1						1				0		0
16/04866/FUL		Proposed Dwelling To The West Of Abbeyfield, Bridgnorth, Shropshire	24/02/2017	1	0	1						1				0		0
16/05137/REM	14/04183/OUT	Proposed Dwelling Adjacent 12 Kidderminster Road, Bridgnorth, Shropshire	24/01/2017	1	0	1						1				0		0
16/05256/FUL		Proposed Dwelling South Of 1 Uplands Drive, Bridgnorth, Shropshire	20/03/2017	1	0	1						1				0		0
16/05303/FUL		Former Agricultural Barn At Allscott Farm, Allscott, Bridgnorth, Shropshire	10/04/2017	1	0	1						1				0		0
16/05523/FUL		Proposed Dwelling East Of Brookfield, Daddlebrook Road, Alveley, Shropshire	10/04/2017	1	0	1						1				0		0
16/05668/FUL		Proposed Affordable Dwelling North Of Thornton Farm, Ludlow Road, Bridgnorth, Shropshire	30/08/2017	1	0	1						1				0		0
17/00012/FUL		The Old House, Hilton, Bridgnorth, Shropshire, WV15 5PJ	12/07/2017	1	0	1						1				0		0
17/00015/OUT		Proposed Residential Development Land North Of 9 Oldbury Wells, Bridgnorth, Shropshire	10/10/2017	2	0	2						2				0		0
17/00210/FUL		Proposed Residential Development Land South Of Salop Street, Bridgnorth, Shropshire	09/02/2018	3	0	3						3				0		0
17/00228/FUL		Proposed Dwelling North Of Westways Westgate, Bridgnorth, Shropshire	09/03/2017	1	0	1						1				0		0
17/00285/FUL		Proposed Dwelling North Of Little Acre, Station Road, Ditton Priors, Shropshire	12/05/2017	1	0	1						1				0		0
17/00521/FUL		44 - 45 High Street And 99 Cartway, Bridgnorth, Shropshire, WV16 4DX	20/04/2017	2	0	2						2				0		0
17/00682/FUL		Haven Lodge, Shifnal, Shropshire, TF11 9NR	13/04/2017	-1	0	-1						-1				0		0
17/00827/REM	14/02894/OUT	Land Opposite Haughton Ridge, Morville, Bridgnorth, Shropshire	25/05/2017	14	0	14						14				0		0
17/00834/REM	16/03749/OUT	The Barns, Church Lane, Bridgnorth, Shropshire, WV16 4NW	23/05/2017	2	0	2						2				0		0

		Planning Application						Years 1-	5: Forecas	ting (as at 3	31/03/2018	)	Years 6	- 8: Forecas	ting (as at 3	31/03/2018)	Beyond Pla	n Period
Planning Application	Associated References		Date of Decision	Net Dwellings	Net Completions	Net Outstanding	2018/19	2019/20	2020/21	2021/22	2022/23	Total	2023/24	2024/25	2025/26	Total	2026+	Total
17/00870/FUL		46 - 47 Whitburn Street, Bridgnorth, Shropshire, WV16 4QT	31/08/2017	1	0	1						1				0		0
17/01619/FUL		Proposed Dwelling, Brook House, Heathton, Claverley, Shropshire, WV5 7AU	29/09/2017	1	0	1						1				0		0
17/01670/FUL		Meadowvale Nursing Home, Monkhopton, Bridgnorth, Shropshire, WV16 6SA	19/07/2017	1	0	1						1				0		0
17/02184/OUT		Proposed Dwelling, Adj 32 Ludlow Road, Ludlow Road, Bridgnorth, Shropshire	04/07/2017	1	0	1						1				0		0
17/02672/FUL		42 River Side, Bridgnorth, Shropshire, WV16 4BH	12/02/2018	1	0	1						1				0		0
17/03268/FUL		Glenacre Mill Lane, Kemberton, Shifnal, TF11 9LT	02/11/2017	0	0	0						0				0		0
17/03443/FUL		Quatford Nurseries, Chantry Lane, Quatford, Bridgnorth, Shropshire, WV15 6QJ	07/11/2017	2	0	2						2				0		0
17/03877/FUL		Monkhall, Monkhopton, Bridgnorth, Shropshire, WV16 6XF	01/03/2018	4	0	4						4				0		0
17/03879/FUL		The Kings Arms Inn, Bull Ring, Claverley, WV5 7DT	25/10/2017	2	0	2						2				0		0
17/04041/FUL		Proposed Barn Conversion At Coates Farm, Middleton Scriven, Bridgnorth, Shropshire	13/02/2018	1	0	1						1				0		0
17/05903/FUL		Proposed Dwelling West Of 10 Love Lane, Bridgnorth, Shropshire	01/03/2018	1	0	1						1				0		0
17/06172/FUL		Proposed Dwelling South Of 30 Ludlow Heights, Bridgnorth, Shropshire	01/03/2018	1	0	1						1				0		0
18/00143/FUL		9, 10, 11 Lower Forge Cottages, Eardington, Bridgnorth, Shropshire, WV16 5LQ	13/03/2018	-1	0	-1						-1				0		0
18/00195/FUL		Old Bakery, Bank Street, Bridgnorth, Shropshire, WV16 4BP	02/03/2018	1	0	1						1				0		0
18/00416/COU		8 Bernards Hill, Bridgnorth, Shropshire, WV15 5AX	28/03/2018	0	0	0						0				0		0
18/00460/FUL		Barns Adjacent Allum Bridge, Alveley, Shropshire	09/03/2018	1	0	1						1				0		0
BR/96/0629	BR1996/00629	Hook Farm, Bridgnorth	01/01/1997	4	1	3						3				0		0
BR/APP/FUL/06/0247	BR2006/00247	Adj The Hollies, Griffiths Green, Claverley, Wolverhampton	22/06/2006	1	0	1						1				0		0
BR/APP/FUL/07/0163	BR2007/00163	Manor Farm, School Lane, Eardington, Bridgnorth	24/04/2007	3	2	1						1				0		0
BR/APP/FUL/07/0493	BR2007/00493	Adj To Stable Cottage, Cliff Road, Bridgnorth	26/07/2007	1	0	1						1				0		0
BR/APP/FUL/08/0637	BR2008/00637	Great Oxenbold Farm, Brockton, Much Wenlock	08/06/2009	3	0	3						3				0		0
BR/APP/RES/02/0115	BR2002/00115	Post Office Lane, Burwarton, Bridgnorth	28/03/2002	5	0	5						5				0		0
12/02692/FUL		35 Simpsons Lane, Broseley, Shropshire, TF12 5RF	04/08/2014	1	0	1						1				0		0
13/02939/FUL		15 Mill Lane, Broseley, Shropshire, TF12 5HG	19/09/2014	1	0	1						1				0		0
14/01125/OUT		Land Off Park View, Broseley, Shropshire	18/02/2016	6	0	6						6				0		0
14/01605/OUT		Gestiana, Woodlands Road, Broseley, Shropshire, TF12 5PU	14/12/2015	4	0	4						4				0		0
14/02614/FUL		Benthall Grange Benthall Lane, Benthall, Broseley, TF12 5RR	22/10/2015	3	0	3						3				0		0
14/02911/FUL		Residential Development Land, Adjacent Dark Lane, Broseley, Shropshire	20/01/2015	88	60	48	36	12				48				0		0
14/04019/OUT		Proposed Development Land To The East Of Avenue Road, Broseley, Shropshire	31/08/2016	12	0	12						12				0		0
14/04219/FUL		Land Adj 29 Sycamore Road, Broseley, Shropshire	23/10/2015	1	0	1						1				0		0
14/04740/FUL		Development Land Off Calcutts Road, Jackfield, Shropshire	15/12/2017	9	0	9						9				0		0
14/04891/OUT		Rosewood Pet Products Ltd, 45 Coalport Road, Broseley, Shropshire, TF12 5AN	08/09/2015	21	0	21						21				0		0
14/05409/FUL		Proposed Development Land At Hockley Bank, Park View, Broseley, Shropshire	27/06/2016	1	0	1						1				0		0

		Planning Application						Years 1	-5: Forecas	ting (as at 3	1/03/2018)		Years 6	8: Forecast	ting (as at 3	1/03/2018)	Beyond Plan	Period
Planning Application	Associated References		Date of Decision	Net Dwellings	Net Completions	Net Outstanding	2018/19	2019/20	2020/21	2021/22	2022/23	Total	2023/24	2024/25	2025/26	Total	2026+	Total
15/00512/FUL		Stone Lee, Calcutts Road, Jackfield, Telford, Shropshire, TF8 7LG	31/08/2016	0	0	0						0				0		0
15/01037/FUL		23 High Street, Broseley, Shropshire, TF12 5EZ	23/08/2016	1	0	1						1				0		0
15/04884/REM	13/04157/OUT 15/00225/REM	Proposed Development Land East Of Coalport Close, Coalport Road, Broseley, Shropshire, TF12 5AW	29/06/2015	27	19	8						8				0		0
16/00472/FUL		Land Off Fox Lane, Broseley, Shropshire	25/05/2016	1	0	1						1				0		0
16/01406/FUL		Former Pumping Station, Speed's Lane, Broseley, Shropshire	31/08/2017	1	0	1						1				0		0
16/03494/FUL		Land Rear Of Pendle, Bridgnorth Road, Broseley, Shropshire, TF12 5DP	30/11/2016	1	0	1						1				0		0
16/04774/FUL		Development Site Adjacent Stone Lee Calcutts Road, Jackfield, Shropshire, TF8 7LG	15/03/2017	4	0	4						4				0		0
16/05208/FUL		Posenhall Reservoir, Posenhall, Broseley, Shropshire	20/06/2017	1	0	1						1				0		0
16/05697/FUL		Proposed Dwelling To The North Of 37 High Street, Broseley, Shropshire	19/12/2017	1	0	1						1				0		0
17/01239/FUL		Site at 29 Sycamore Road, Broseley, Shropshire	25/08/2017	1	0	1						1				0		0
17/03622/REM	13/01141/OUT	Land Off Birchmeadow Road, Broseley, Shropshire, TF12 5LP	06/12/2017	3	0	3						3				0		0
18/00188/FUL		Former Lloyds Bank Plc, 19 High Street, Broseley, Shropshire, TF12 5HZ	01/03/2018	1	0	1						1				0		0
10/00652/FUL		Coppice House, Longnor, Shrewsbury	03/11/2010	1	0	1						1				0		0
10/03321/FUL		Upper Farm, Marshbrook, Church Stretton	21/12/2010	1	0	1						1				0		0
10/03469/FUL		Frodesley Lane Farm, Acton Burnell, Shrewsbury	05/01/2011	1	0	1						1				0		0
10/05562/FUL		Woolstaston Hall, Woolstaston, Shrewsbury	07/04/2011	3	0	3						3				0		0
11/00413/FUL		Top Farm, Leebotwood, Church Stretton	08/04/2011	1	0	1						1				0		0
12/00453/REM		Land Opposite Yules Bank, Soudley, Church Stretton	03/05/2012	1	0	1						1				0		0
12/01801/REM		Adj To Greystones, Longnor, Shrewsbury	23/10/2012	3	0	3						3				0		0
12/03394/REM		Brambles, Clive Avenue, Church Stretton	29/10/2012	3	0	3						3				0		0
12/03567/FUL		Blackhurst House, Lawley, Longnor, Shrewsbury, Shropshire, SY5 7QJ	25/03/2014	1	0	1						1				0		0
12/03722/FUL		Batchcott Hall, Batchcote, Church Stretton	29/04/2013	1	0	1						1				0		0
		Proposed Dwelling Adjacent 5 Yeld Bank, Church		4		4		1										
13/02687/FUL		Stretton, Shropshire	15/02/2016	1	0	1						1				0		0
13/03336/FUL		1 & 2 Gutter Farm, Hope Bowdler, Church Stretton, Shropshire, SY6 7JA	04/10/2013	-1	0	-1						-1				0		0
13/03436/FUL		Moat Farm, Alcaston, Church Stretton, SY6 6RP	19/12/2014	8	3	5						5				0		0
13/03514/FUL		23 High Street, Church Stretton, Shropshire, SY6 6BX	14/06/2016	3	0	3						3				0		0
14/00583/FUL		Boystone Farm, Darby Lane, Wall Under Heywood, Shropshire, SY6 7DT	14/10/2014	1	0	1						1				0		0
14/00724/FUL		Barn At Shootrough Farm, Cardington, Church Stretton, Shropshire	12/05/2015	1	0	1						1				0		0
14/01205/FUL		Denver House, Acton Burnell, Shrewsbury, SY5 7PQ	13/06/2016	1	0	1						1				0		0
14/02572/FUL		Proposed Exception Site Dwelling, Batchcote, Church Stretton, Shropshire	20/11/2015	1	0	1						1				0		0
14/04973/FUL		Proposed Residential Development West Of Cwm Gweld, Wall Under Heywood, Shropshire	08/09/2015	3	0	3						3				0		0
14/05004/FUL		Proposed Affordable Dwelling South East Of Pitchford, Shropshire	08/06/2017	1	0	1						1				0		0

		Planning Application		_				Years 1-	5: Forecast	ing (as at 3	1/03/2018	)	Years 6 -	8: Forecas	ting (as at 3	31/03/2018)	Beyond Pla	n Period
Planning Application	Associated References	Address	Date of Decision	Net Dwellings	Net Completions	Net Outstanding	2018/19	2019/20	2020/21	2021/22	2022/23	Total	2023/24	2024/25	2025/26	Total	2026+	Total
15/00373/FUL		Agricultural Building NE Of Penkridge Cottage, Leebotwood, Church Stretton, Shropshire	11/03/2016	1	0	1						1				0		0
15/00708/FUL		Ticklerton Hall, Ticklerton, Church Stretton, Shropshire, SY6 7DQ	04/04/2016	1	0	1						1				0		0
15/00714/FUL		Croft House, Hazler Crescent, Church Stretton, Shropshire, SY6 7AH	13/04/2015	1	0	1						1				0		0
15/02274/FUL		The Lynches, Smethcott, Church Stretton, Shropshire	01/08/2016	1	0	1						1				0		0
15/03358/REM	14/00648/OUT	Development Land Adjacent Stoneleigh, Acton Burnell, Shrewsbury, Shropshire	01/02/2016	9	0	9						9				0		0
15/03512/FUL		Oak Tree View, Church Preen, Church Stretton, Shrewsbury, Shropshire, SY6 7LH	07/10/2016	1	0	1						1				0		0
15/04383/FUL		Proposed Dwelling South Of Cargan, All Stretton, Shropshire	13/09/2016	1	0	1						1				0		0
15/04737/OUT		Land NW Of Yew Tree Inn, All Stretton, Shropshire	19/07/2016	4	0	4						4				0		0
15/04755/FUL		Outbuilding At Yew Tree Inn, All Stretton, Shropshire	13/01/2016	1	0	1						1				0		0
15/05334/REM	14/02375/OUT	Proposed Residential Development Land At Hemford, Bromlow, Minsterley, Shropshire	29/04/2016	3	1	2						2				0		0
16/00088/FUL		Thatchers Barn, Ludlow Road, Little Stretton, Shropshire	12/08/2016	2	1	1						1				0		0
16/00547/FUL		Former Granary, Woolstaston Hall, Woolstaston, Shrewsbury, Church Stretton, Shropshire, SY6 6NN	30/03/2016	1	0	1						1				0		0
16/00602/REM	14/02545/OUT	Land Adj. To Sayang House, Hope Bowdler, Church Stretton, Shropshire, SY6 7DD	15/06/2016	1	0	1						1				0		0
16/00815/FUL		Land East Of Oakfield Farm, Leebotwood, Church Stretton, Shropshire	06/09/2016	1	0	1						1				0		0
16/00853/FUL		Plot 12, Oakland Park, Church Stretton, Shropshire	03/06/2016	1	0	1						1				0		0
16/01773/FUL		Proposed Affordable Dwelling North Of Rose Cottage, Longville In The Dale, Shropshire	23/12/2016	1	0	1						1				0		0
16/02184/OUT		Land South Of Chiddingstone, Hazler Road, Church Stretton, Shropshire	25/01/2017	1	0	1						1				0		0
16/02491/REM	14/01173/OUT	The Leasowes, Sandford Avenue, Church Stretton, Shropshire, SY6 7AE	17/01/2018	52	0	52		36	16			52				0		0
16/02690/FUL		34-36 Sandford Avenue, Church Stretton, SY6 6BH	30/09/2016	1	0	1						1				0		0
16/03066/FUL		Proposed Dwelling NW Of Overdale, Clive Avenue, Church Stretton, Shropshire	21/11/2016	1	0	1						1				0		0
16/03562/FUL		Former Cowshed, South Of Hamperley Farm, Hamperley, Shropshire	07/11/2016	1	0	1						1				0		0
16/05320/FUL		Land Adjacent The Spinney, Plaish, Church Stretton, Shropshire	28/02/2018	1	0	1						1				0		0
17/00198/FUL		Plot 3 Proposed Residential Development, SW Of Manor Farm Barns, Leebotwood, Church Stretton, Shropshire	01/09/2017	1	0	1						1				0		0
17/00236/FUL		Development Land Adjacent Stoneleigh, Acton Burnell, Shropshire	01/08/2017	11	5	6						6				0		0
17/00382/FUL		The Flat, 20 Sandford Avenue, Church Stretton, Shropshire, SY6 6BW	21/03/2017	1	0	1						1				0		0
17/00798/FUL		Proposed Residential Development At Hill Cottage, Clive Avenue, Church Stretton, SY6 7BL	02/06/2017	2	0	2						2				0		0
17/01200/FUL		Housing Development Site, Brooksbury, Church Stretton, Shropshire, SY6 6AS	25/09/2017	2	0	2						2				0		0

	-	Planning Application						Years 1	-5: Forecas	ting (as at 3	1/03/2018		Years 6	- 8: Forecas	ting (as at 3	31/03/2018)	Beyond Plan	Period
Planning Application	Associated References	Address	Date of Decision	Net Dwellings	Net Completions	Net Outstanding	2018/19	2019/20	2020/21	2021/22	2022/23	Total	2023/24	2024/25	2025/26	Total	2026+	Total
17/01533/FUL		Proposed Affordable Dwelling East Of Oakfield Farm, Leebotwood, Church Stretton, Shropshire	21/03/2018	1	0	1						1				0		0
17/01564/REM	16/00927/OUT	Longlea Farm, Longville In The Dale, Much Wenlock, Shropshire, TF13 6DS	27/06/2017	2	0	2						2				0		0
17/02022/REM	16/00918/OUT	Proposed Agricultural Workers Dwelling At Harton Farm, Harton, Shropshire	26/09/2017	1	0	1						1				0		0
17/02226/REM	16/00838/OUT	Proposed Dwelling West Of Deepacre, Sandford Avenue, Church Stretton, Shropshire	17/07/2017	1	0	1						1				0		0
17/02694/FUL		Proposed Dwelling South Of Fernhill, Sandford Avenue, Church Stretton, Shropshire	11/08/2017	1	0	1						1				0		0
17/03185/FUL		Ashlet House, 52 High Street, Church Stretton, Shropshire, SY6 6BX	19/09/2017	1	0	1						1				0		0
17/03304/FUL		Broadmeadow Holistic Centre, The Broad Meadow, Leebotwood, Church Stretton, Shropshire, SY6 6NQ	18/10/2017	1	0	1						1				0		0
17/05076/FUL		South View, Wall Under Heywood, Church Stretton, Shropshire, SY6 7DP	06/12/2017	0	0	0						0				0		0
SA/08/0611/F	SY2008/00611	Home Farm, Acton Burnell, Shrewsbury	07/02/2011	9	0	9						9				0		0
SA/08/0678/F	SY2008/00678	Oaklands Farm, Condover, Shrewsbury	23/07/2008	2	0	2						2				0		0
SA/08/1295/F	SY2008/01295	Court House Farm, Gretton, Church Stretton	11/12/2008	3	0	3						3				0		0
SA/09/0086/F	SY2009/00086	Top Farm, Leebotwood, Shrewsbury	24/03/2009	2	1	1						1				0		0
SS/1/00/11518/F	SS2000/11518	Manor Farm, Rushbury, Church Stretton	09/03/2001	3	2	1						1				0		0
SS/1/06/18972/F	SS2006/18972	Lutwyche Hall, Wenlock Edge, Much Wenlock	03/01/2007	1	0	1						1				0		0
SS/1/07/19587/F	SS2007/19587	Land At Hall Farm, Longville In The Dale, Much Wenlock	18/07/2007	1	0	1						1				0		0
11/03985/FUL		Land Adjacent The Blacksmiths, Chorley, Bridgnorth, Shropshire	31/10/2013	2	0	2						2				0		0
12/00836/FUL		Land At Rose Hill, Cleobury Mortimer, Shropshire, DY14 8JP	19/02/2015	1	0	1						1				0		0
12/03399/FUL		Enderby High Street, Cleobury Mortimer, Kidderminster, DY14 8DN	20/02/2015	1	0	1						1				0		0
12/04312/FUL		Shw Containers Ltd, New Road, Cleobury Mortimer	15/04/2013	21	5	16						16				0		0
12/04506/FUL		Proposed Dwelling Rear Of 24 High Street, Eagle Lane, Cleobury Mortimer, Shropshire	04/11/2014	1	0	1						1				0		0
13/00731/FUL		Barnsland Farm, Tenbury Road, Cleobury Mortimer, Shropshire, DY14 8QU	29/01/2014	1	0	1						1	-			0		0
13/03426/FUL		The Down Farm, Farlow, Kidderminster, Shropshire, DY14 8TE	10/08/2016	1	0	1						1				0		0
13/03466/FUL		Building North Of 5 Studley Lion Lane, Clee Hill, Shropshire	21/12/2015	1	0	1						1				0		0
13/05064/FUL		Development Land West Of Water Works, Hopton Wafers, Shropshire	25/02/2015	3	0	3						3				0		0
14/00914/FUL		Radnor House 3 Lower Street, Cleobury Mortimer, Kidderminster, Worcestershire, DY14 8BN	04/07/2014	1	0	1						1				0		0
14/01008/FUL		Residential Development Land Adjacent Sunnyways, Cleobury Mortimer, Shropshire	04/06/2015	3	2	1						1				0		0
14/03189/OUT		Development Land South Of Little Stocks Close, Kinlet, Shropshire	06/05/2015	15	0	15						15				0		0
14/03842/FUL		Stanley Farm, Chorley, Bridgnorth, WV16 6PS	19/08/2016	3	0	3						3				0		0
14/03937/COU		Stanley Farm, Chorley, Bridgnorth, WV16 6PS	19/08/2016	1	0	1						1				0		0
15/00221/FUL		Garden Cottage, Pear Tree Cottage, Neen Sollars, Kidderminster, Shropshire, DY14 0AN	08/04/2016	0	0	0						0				0		0

••	, , , , , , , , , , , , , , , , , , ,	Planning Application						Years 1-	5: Forecast	ting (as at 3	1/03/2018	)	Years 6 -	8: Forecas	ting (as at	31/03/2018)	Beyond Pla	n Period
Planning Application	Associated References	Address	Date of Decision	Net Dwellings	Net Completions	Net Outstanding	2018/19	2019/20	2020/21	2021/22	2022/23	Total	2023/24	2024/25	2025/26	Total	2026+	Total
15/00400/OUT		Land At Laurel Cottage, Hopton Wafers, Kidderminster, Shropshire, DY14 ONB	11/04/2016	1	0	1						1				0		0
15/00958/FUL		Agricultural Building Rear Of Beaulah Cottage, Withies Bank, Oreton, Cleobury Mortimer, Shropshire	06/07/2016	1	0	1						1				0		0
15/01021/FUL		Barn East Of Haughton Farm, Neen Sollars, Shropshire	06/07/2015	1	0	1						1				0		0
15/01344/FUL		Hopton Wafers CE Primary School, Hopton Wafers, Kidderminster, Shropshire, DY14 0NA	04/05/2016	2	0	2						2				0		0
15/01919/FUL		Land To The Rear Of 41 Furlongs Road, Cleobury Mortimer, Shropshire, DY14 8AR	28/07/2016	12	0	12						12				0		0
15/01976/FUL		Proposed Dwelling Rear Of 4 Church Street, Cleobury Mortimer, Shropshire	14/09/2015	1	0	1						1				0		0
15/02133/FUL		Land At Gibbons Well, Button Bridge Lane, Buttonbridge, Kinlet, Shropshire	07/04/2017	1	0	1						1				0		0
15/02319/COU		The Old Wheelhouse 22 Eagle Lane, Cleobury Mortimer, Shropshire, DY14 8DF	28/07/2015	-1	0	-1						-1				0		0
15/02562/FUL		Upper Dudnill Farm, Hollywaste, Kidderminster, Shropshire, DY14 0DH	31/03/2016	1	0	1						1				0		0
15/02858/FUL		Land To Rear Of New House Farm, The Miners, Junction To Oakfield, Bagginswood, Stottesdon, DY14 8LU	23/06/2016	1	0	1						1				0		0
15/03370/FUL		Land Adjoining Rugpits, Cottages Clee Hill Road, Burford, Shropshire, WR15 8HL	03/10/2016	1	0	1						1				0		0
15/04831/FUL		Proposed Affordable Dwelling At Sodom Farm, Sherbourne, Nash, Shropshire	01/02/2017	1	0	1						1				0		0
15/04967/FUL		Land Adjacent To Fox And Hounds, High Street, Stottesdon, Shropshire	25/05/2016	1	0	1						1				0		0
15/05055/FUL		The Goose House, Oreton Road, Oreton, Cleobury Mortimer, DY14 0TJ	04/03/2016	1	0	1						1				0		0
16/00540/FUL		Proposed Affordable Dwelling To The North Of New Road, Oreton, Cleobury Mortimer, Shropshire	28/09/2016	1	0	1						1				0		0
16/00841/FUL		Fletchers Farm, Mawley Oak, Cleobury Mortimer, Kidderminster, Shropshire, DY14 9BA	18/05/2016	1	0	1						1				0		0
16/01104/FUL		Proposed Affordable Dwelling Adjacent 8 Doddington, Hopton Wafers, Shropshire	30/11/2016	1	0	1						1				0		0
16/01443/FUL		1 Church Street, Cleobury Mortimer, DY14 8BS	12/05/2016	1	0	1						1				0		0
16/01509/OUT		Proposed Housing Development Adj Meadowside Paddock, Hill Houses, Farlow, Kidderminster, Shropshire	16/06/2016	1	0	1						1				0		0
16/01608/FUL		The Chalet, Crumps Brook, Hopton Wafers, Kidderminster, Shropshire, DY14 0HT	13/02/2018	0	0	0						0				0		0
16/04511/FUL		Land East Of The Woodlands, Cleeton Lane, Cleeton St Mary, Shropshire	07/12/2017	1	0	1						1				0		0
16/04835/FUL		Proposed Affordable Dwelling To The North Of Kinlet, Shropshire	06/09/2017	1	0	1						1				0		0
16/04963/FUL		Proposed Exception Site Dwelling East Of Forgend, Coreley, Shropshire, SY8 3AS	29/11/2017	1	0	1						1				0		0
16/05623/FUL		Proposed Dwelling West Of The Crabmill, Buttonoak, Kinlet, Shropshire	17/05/2017	1	0	1						1				0		0
17/00188/FUL		8 Crumps Brook, Hopton Wafers, Kidderminster, Shropshire, DY14 0EP	25/05/2017	1	0	1						1				0		0
17/00262/FUL		Proposed Affordable Dwelling West Of MelburyNeen SavageCleobury MortimerShropshire	12/02/2018	1	0	1						1				0		0
17/00291/FUL		Proposed Affordable Dwelling SW Of Village Hall, Coreley, Shropshire	19/07/2017	1	0	1						1				0		0

		Planning Application						Years 1-	5: Forecast	ing (as at 3	31/03/2018)		Years 6	- 8: Foreca	sting (as at 3	31/03/2018)	Beyond Plan	n Period
Planning Application	Associated References	Address	Date of Decision	Net Dwellings	Net Completions	Net Outstanding	2018/19	2019/20	2020/21	2021/22	2022/23	Total	2023/24	2024/25	2025/26	Total	2026+	Total
17/00613/FUL		Fastings Farm, Button Bridge Lane, Buttonbridge, Kinlet, Bewdley, Shropshire, DY12 3DZ	30/03/2017	1	0	1						1				0		0
17/00746/OUT		Proposed Residential Development Adjacent 7 Buttonbridge, Kinlet, Bewdley, Shropshire, DY12 3AN	28/07/2017	2	0	2						2				0		0
17/01063/FUL		Proposed Dwelling To The East Of New House Farm, Bagginswood, Stottesdon, Shropshire	05/07/2017	1	0	1						1				0		0
17/01079/FUL		Proposed Staff Bungalow, Acre Farm Caravan Park, Cleobury Mortimer, Shropshire	16/06/2017	1	0	1						1				0		0
17/01102/FUL	15/02940/FUL	Proposed Affordable Dwelling NW Of The Parkes, The Knowle, Clee Hill, Shropshire	26/07/2017	1	0	1						1				0		0
17/01147/FUL		Proposed Dwelling At Shutfields, Coreley, Shropshire	12/12/2017	1	0	1						1				0		0
17/01309/FUL		Proposed Dwelling, Rear Of 24 High Street, Eagle Lane, Cleobury Mortimer, Shropshire	08/09/2017	1	0	1						1				0		0
17/01314/FUL		Land Adjacent No. 4, Fryers Close, Cleobury Mortimer, Shropshire	17/08/2017	2	0	2						2				0		0
17/01937/FUL		Proposed Dwelling To The South Of Childe Road, Cleobury Mortimer, Shropshire	06/09/2017	1	0	1						1				0		0
17/02047/OUT		Proposed Dwelling South East Of Penny Black, Barkers Lane, Cleobury Mortimer, Shropshire	10/07/2017	1	0	1						1				0		0
17/02870/FUL		34 High Street, Cleobury Mortimer, Kidderminster, Shropshire, DY14 8DQ	03/08/2017	1	0	1						1				0		0
17/03058/REM	13/02548/OUT	Development Land South Of Tenbury Road, Cleobury Mortimer, Shropshire	29/03/2018	22	0	22						22				0		0
17/03159/FUL		The Old Court, 2A Lower Street, Cleobury Mortimer, DY14 8BN	06/09/2017	1	0	1						1				0		0
17/03434/FUL		Proposed Dwelling To The East Of Bagginswood, Stottesdon, Shropshire	29/11/2017	1	0	1						1				0		0
17/04277/REM	15/05031/OUT	Proposed Agricultural Workers Dwelling At Upper Bransley Farm, Bransley, Shropshire	28/11/2017	1	0	1						1				0		0
17/04799/FUL		High Chaparral, Doddington, Hopton Wafers, Kidderminster, Shropshire, DY14 ONU	05/01/2018	0	0	0						0				0		0
17/04803/FUL		Hopton Wafers CE Primary School, Hopton Wafers, Kidderminster, Shropshire, DY14 ONA	20/02/2018	2	0	2						2				0		0
17/04874/FUL		Electra House, 18 High Street, Cleobury Mortimer, DY14 8DG	15/03/2018	1	0	1						1				0		0
17/05031/FUL		Mawley Oak Garage, Cleobury Mortimer, Kidderminster, Shropshire, DY14 8PR	10/01/2018	1	0	1						1				0		0
17/05144/FUL		Proposed Dwelling, East Of Doddington, Shropshire	01/02/2018	1	0	1						1				0		0
17/05452/REM	15/00746/OUT	Proposed Residential Development Land East Of Simmonds Barn, Buttonoak, Kinlet, Shropshire	15/01/2018	2	0	2						2				0		0
17/06164/FUL		Proposed Dwelling To The East Of Oreton Cottage, Oreton, Cleobury Mortimer, Shropshire	22/03/2018	1	0	1						1				0		0
18/00318/FUL		Conversion Of Barn To Residential Use, Chorley, Bridgnorth, Shropshire	21/03/2018	2	0	2						2				0		0
BR/APP/FUL/01/0210	BR2001/00210	Coombe Farm, Bagginswood, Stottesdon, Kidderminster	10/05/2001	3	2	1						1				0		0
SS1991/01586		Lower Downs Farm, Hopton Wafers	01/09/1991	2	1	1						1				0		0
10/03520/FUL		Cornfield Bank Cottage, Westhope, Craven Arms	08/11/2010	0	0	0						0				0		0
11/03349/FUL		Upper House Farm, Abdon, Craven Arms	14/12/2011	3	0	3				-		3	-			0		0
11/05427/FUL		Land Adj Spring Bank, Bushmoor, Craven Arms	09/08/2012	1	0	1						1				0		0

		Planning Application						Years 1	-5: Forecas	ting (as at 3	1/03/2018		Years 6	- 8: Forecas	ting (as at 3	31/03/2018)	Beyond Pla	n Period
Planning Application	Associated References	Address	Date of Decision	Net Dwellings	Net Completions	Net Outstanding	2018/19	2019/20	2020/21	2021/22	2022/23	Total	2023/24	2024/25	2025/26	Total	2026+	Total
12/03881/FUL		Land At Hillend Farm, Westhope, Craven Arms, Shropshire	23/01/2014	1	0	1						1				0		0
12/04878/FUL		Harry Tuffins Supermarket, Shrewsbury Road, Craven Arms	31/01/2013	13	0	13						13				0		0
13/03224/FUL		Proposed Affordable Dwelling At Lower Bush, Stoke St Milborough, Shropshire	31/01/2014	1	0	1						1				0		0
13/03415/FUL		Evans And Stubbs Building, Dale Street, Craven Arms, Shropshire, SY7 9NY	03/08/2015	7	0	7						7				0		0
14/01587/OUT		Pillar Box Farm, Haytons Bent, Ludlow, Shropshire, SY8 2AT	16/09/2015	1	0	1						1				0		0
14/02132/FUL		Upper House Farm, Abdon, Craven Arms, SY7 9HZ	14/08/2014	1	0	1						1				0		0
14/02697/OUT		Kevindale, Aston-On-Clun, Craven Arms, SY7 ONT	25/08/2016	1	0	1						1				0		0
15/00359/FUL		Proposed Dwelling North Of Belair, Berrymill, Craven Arms, Shropshire	09/06/2016	1	0	1						1				0		0
15/03181/FUL		Proposed Affordable Dwelling, SSW Of Morwood Farm, Lower Dinchope, Shropshire	17/10/2016	1	0	1						1				0		0
15/03350/FUL		Wormsley Barn, Hopton Cangeford, Shropshire	21/12/2015	1	0	1						1				0		0
15/05096/FUL		Farm Buildings South East Of Manor House Farm, Abdon, Shropshire	08/12/2016	1	0	1						1				0		0
15/05099/REM	15/00346/OUT	Proposed Dwelling SW Of Pinstones Farm, Corfton, Shropshire	15/06/2016	1	0	1						1				0		0
15/05222/FUL		Wyndale, Aston-On-Clun, Craven Arms, SY7 8ET	12/04/2016	0	0	0						0				0		0
15/05469/REM	14/02915/OUT	Proposed Dwelling South Of The Larches, Berrymill, Craven Arms, Shropshire	04/04/2016	1	0	1						1				0		0
16/00142/FUL		Proposed Dwelling Adjacent Rose Cottages, Clun Road, Aston On Clun, Shropshire	07/11/2016	1	0	1						1				0		0
16/00804/FUL		Keepers Cottage, 154 Stokesay, Craven Arms, Shropshire, SY7 9AN	15/08/2017	1	0	1						1				0		0
16/01169/REM	14/04107/OUT	Temperance Hall Hotel, 19 Shrewsbury Road, Craven Arms, Shropshire, SY7 9PY	13/12/2016	27	0	27						27				0		0
16/01481/FUL		Proposed Affordable Dwelling NE Of Meadow Cottage, Cwm Head, Church Stretton, Shropshire	20/03/2017	1	0	1						1				0		0
16/01679/FUL		Barn At Crowsmoor Farm, Craven Arms Road, Aston On Clun, Shropshire	01/11/2016	2	0	2						2				0		0
16/02131/REM	14/03126/OUT	Land Adj St Milburga Chapel, Stoke Bank, Stoke St Milborough, Shropshire, SY8 2EJ	14/07/2016	1	0	1						1				0		0
16/02292/REM	14/03127/OUT	Proposed Dwelling Off Stoke Bank, Stoke St Milborough, Shropshire	17/08/2016	1	0	1						1				0		0
16/02556/FUL		Culmington Farm, Culmington, Ludlow, Shropshire, SY8 2DB	29/01/2018	3	0	3						3				0		0
16/02559/FUL		Proposed Dwelling SW Of Culmington Farm, Culmington, Shropshire	21/09/2017	1	0	1						1				0		0
16/02751/OUT		Proposed Dwelling Adj Sun Inn, Corfton, Shropshire	09/08/2016	1	0	1						1				0		0
16/03287/OUT		Land At 1 Camp View, Craven Arms, Shropshire, SY7 9QN	19/09/2016	1	0	1						1				0		0
16/03374/OUT		Proposed Agricultural Workers Dwelling To The NE Of Middlehope, Shropshire	08/06/2017	1	0	1						1				0		0
16/03508/FUL		Proposed Residential Development Adj Redwood House, Redwood Drive, Aston On Clun, Shropshire	30/09/2016	1	0	1						1				0		0
16/03628/FUL		Former Poultry Unit Site Corfton, Shropshire, SY7 9LD	04/07/2017	7	0	7						7				0		0
16/03699/FUL		Proposed Dwelling To The South Of B4368 Corfton, Shropshire	12/01/2017	1	0	1						1				0		0

		Planning Application						Years 1-	5: Forecast	ing (as at 3	31/03/2018)		Years 6	8: Foreca	sting (as at 3	31/03/2018)	Beyond Pla	n Period
Planning Application	Associated References	Address	Date of Decision	Net Dwellings	Net Completions	Net Outstanding	2018/19	2019/20	2020/21	2021/22	2022/23	Total	2023/24	2024/25	2025/26	Total	2026+	Total
16/04173/REM	14/05307/OUT	Proposed Dwelling East Of The Sun Inn, Corfton, Shropshire	23/11/2016	1	0	1						1				0		0
16/04371/OUT		Proposed Residential Development Land Off B4367, Broome, Shropshire	06/01/2017	1	0	1						1				0		0
16/04592/FUL		Barn Known As Clee View Barn, Munslow, Shropshire	21/03/2017	1	0	1						1				0		0
16/04746/FUL		Proposed Dwelling Adjacent Corfton Barn Corfton, Shropshire	28/02/2017	1	0	1						1				0		0
16/04956/FUL		3 And 4 Bouldon Farm Cottages, Bouldon, Craven Arms, Shropshire, SY7 9DP	15/12/2016	-1	0	-1						-1				0		0
16/05736/FUL		The Craven Centre, Shrewsbury Road, Craven Arms, SY7 9PX	16/02/2017	-1	0	-1						-1				0		0
17/00114/FUL		Proposed Dwelling To The North Of Dodds Lane, Craven Arms, Shropshire	21/03/2017	1	0	1						1				0		0
17/00321/FUL		White Bryony, Wistanstow, Craven Arms, Shropshire, SY7 8DQ	23/06/2017	0	0	0						0				0		0
17/00782/FUL		Proposed Residential Development West Of Broome Farm Barns, Broome, Aston On Clun, Shropshire	31/08/2017	4	0	4						4				0		0
17/01557/FUL		Upper Carwood Farm, Cheney Longville, Craven Arms, Shropshire, SY7 8HH	14/11/2017	4	0	4						4				0		0
17/01587/REM	14/00927/OUT	Proposed Agricultural Workers Dwelling Adj New House Farm, Haytons Bent, Shropshire	23/06/2017	1	0	1						1				0		0
17/01783/FUL		Proposed Dwelling At 11 Greenfields Road, Craven Arms, SY7 9QU	06/06/2017	0	0	0						0				0		0
17/02160/FUL		The Orchard, Aston On Clun, Craven Arms, Shropshire, SY7 8ET	11/07/2017	0	0	0						0				0		0
17/03549/OUT		Car Park Adj The Sun Inn, Corfton, Shropshire	10/10/2017	1	0	1						1				0		0
17/03640/FUL		Proposed Barn Conversion Adj 4 Brookhampton, Holdgate, Shropshire	06/02/2018	1	0	1						1				0		0
17/03950/OUT		Proposed Dwelling To The East Of Church Farm, Stoke St Milborough, Shropshire	05/01/2018	1	0	1						1				0		0
17/04178/REM	16/04371/OUT	Proposed Residential Development Land Off B4367, Broome, Shropshire	29/11/2017	1	0	1						1				0		0
17/04466/REM	13/04702/OUT	Proposed Dwelling West Of Blacksmiths Cottage, Broome, Shropshire	13/03/2018	1	0	1						1				0		0
17/04539/FUL		Outbuildings At Great Sutton Farm, Great Sutton, Shropshire	24/11/2017	4	0	4						4				0		0
17/04881/FUL		Barn To The North East Of Crowsmoor Farm, Craven Arms Road, Aston On Clun, Shropshire	31/01/2018	2	0	2						2				0		0
17/05242/FUL		Land Adj Long Acre, School Bank, Aston On Clun, Craven Arms, Shropshire, SY7 8ET	20/03/2018	1	0	1						1				0		0
17/05315/FUL		Crowsmoor Farm, Craven Arms Road, Aston On Clun, SY7 8EF	19/02/2018	1	0	1						1				0		0
17/05800/FUL		Proposed Dwelling South West Of Red Brick Barn, Corfton, Shropshire	26/01/2018	1	0	1						1				0		0
18/00241/FUL		Manor Farm, Cleestanton, Ludlow, Shropshire, SY8 3EL	23/03/2018	1	0	1						1				0		0
SS/1/06/19024/RM	SS2006/19024	Land Adj To Bockleton Court, Stoke St Milborough, Ludlow	31/01/2007	1	0	1						1				0		0
SS/1/09/21621/F		New Affordable Dwelling, Off Red Lane, Hopesay, Shropshire	19/11/2013	1	0	1						1				0		0
SS/1/99/10087/F	SS1999/10087	Adj The Terrace, Stoke St Milborough, Nr Ludlow	01/01/2000	3	0	3						3				0		0
SS1997/08310		Barns At Whettleton, Craven Arms	01/11/1997	1	0	1						1				0		0
09/00428/FUL		Outbuildings At Onston Farm, Tetchill, Ellesmere	16/11/2009	7	0	7						7				0		0
11/02353/REM		Land Adj Balmer, Welshampton, Ellesmere	15/07/2011	1	0	1						1				0		0
11/04589/EIA 12/03631/FUL		Wharf Road, Ellesmere, Shropshire  10 Petton Hall, Petton, Shrewsbury	23/12/2011 20/12/2012	23	0	23			23			23 0	1			0		0

		Planning Application						Years 1-	5: Forecas	ting (as at 3	1/03/2018	)	Years 6 -	8: Forecas	ting (as at	31/03/2018)	Beyond Pla	n Period
Planning Application	Associated References	Address	Date of Decision	Net Dwellings	Net Completions	Net Outstanding	2018/19	2019/20	2020/21	2021/22	2022/23	Total	2023/24	2024/25	2025/26	Total	2026+	Total
12/04578/FUL		Land Adjacent To 3 Church Street, Ellesmere, Shropshire, SY12 0HD	03/03/2014	10	6	4						4				0		0
13/02964/FUL		Old Hall Farm, Breaden Heath, Whitchurch, SY13	17/12/2013	2	0	2						2				0		0
13/03551/FUL		North Shropshire Reclamation & Antique Salvage, Wackley Lodge Farm, Burlton, Shrewsbury, SY4 5TD	08/08/2014	6	0	6						6				0		0
14/01063/OUT		Proposed Development Land South Of B5063, Welshampton, Shropshire	20/07/2016	7	0	7						7				0		0
14/01158/FUL		Proposed Development Land North Of St Andrews Church, Welsh Frankton, Shropshire	29/10/2014	16	0	16						16				0		0
14/01744/OUT		Old Station Yard, Brownlow Road, Ellesmere, Shropshire	13/11/2015	56	0	56			25	25	6	56				0		0
14/02047/FUL		The Hatch, Lyneal, Ellesmere, SY12 0QF	02/07/2014	1	0	1						1				0		0
14/03547/OUT		Proposed Residential Development East Of Tower Farm, Lyneal, Ellesmere, Shropshire	05/01/2016	4	0	4						4				0		0
14/04047/OUT		Proposed Marina South Of Canal Way, Ellesmere, Shropshire	20/12/2016	250	0	250			37	37	37	111	37	37	37	111	28	28
14/04736/FUL		Land At Perthy, Ellesmere, Shropshire	29/06/2016	1	0	1						1				0		0
14/05016/FUL		New Dwelling At Mayfield Farm, Elson, Ellesmere, Shropshire	05/06/2015	1	0	1						1				0		0
14/05408/REM	11/03622/OUT	Tetchill Farm, Farm Lane, Tetchill, Shropshire, SY12 9AW	12/10/2015	2	0	2						2				0		0
15/00218/FUL		Land Adj The Poplars, Bagley, Ellesmere, Shropshire, SY12 9BZ	05/11/2015	1	0	1						1				0		0
15/01345/FUL		Proposed Affordable Dwelling North Of Brook Cottage, Elson, Ellesmere, Shropshire	09/11/2015	1	0	1						1				0		0
15/02513/FUL		Proposed Dwelling On The East Side Of Crosemere Road, Cockshutt, Shropshire	04/11/2015	1	0	1						1				0		0
15/02766/OUT		Brooklyn Ellesmere Road, Tetchill, Shropshire, SY12 9AW	18/12/2015	1	0	1						1				0		0
15/03087/OUT		Proposed Residential Development Land To The South Of Cockshutt, Shropshire	08/06/2016	3	0	3						3				0		0
15/03224/REM	11/04589/EIA	Former Dairy Crest Site, Wharf Road, Ellesmere, Shropshire	14/03/2016	48	37	11						11				0		0
15/03703/OUT		Land Adjacent To The Oaklands, Cockshutt, Shropshire	22/04/2016	2	0	2						2				0		0
15/05415/REM	14/00822/OUT	Proposed Development Land South Of The Hawthorns, Ellesmere, Shropshire	19/10/2017	112	0	112		25	25	25	25	100	12			12		0
15/05449/FUL		Proposed Dwelling At Higher Perthy, Ellesmere, Shropshire	23/08/2016	1	0	1						1				0		0
15/05487/FUL		Proposed Dwelling North East Of Bank Farm, Breadon Heath, Whitchurch, Shropshire	10/02/2016	0	0	0						0				0		0
16/00318/OUT		Tetchill Farm, Farm Lane, Tetchill, Ellesmere, Shropshire, SY12 9AW	11/07/2016	1	0	1						1				0		0
16/00673/FUL		Frankton Farm, English Frankton, Ellesmere, Shropshire, SY12 OJX	22/06/2017	0	0	0						0				0		0
16/01096/OUT		The Crown Shrewsbury Road, Cockshutt, Shropshire, SY12 0JQ	02/06/2016	1	0	1						1				0		0
16/01689/FUL		Buildings At Plas Thomas Farm, Dudleston, Ellesmere, Shropshire	28/06/2016	3	0	3						3				0		0
16/02825/FUL		Proposed Dwelling West Of Harvest Cottage, 6 Lower Perthy, Shropshire	09/09/2016	1	0	1						1				0		0
16/03019/FUL		3A Scotland Street, Ellesmere, SY12 0DE	26/09/2016	2	0	2						2	1			0		0
16/04059/FUL		Proposed Residential Development Land South Of Chapel House Farm, Cockshutt, Shropshire	31/01/2017	5	0	5						5				0		0
16/04415/OUT	16/04415/OUT	Proposed Residential Development East Of Tower Farm, Lyneal, Ellesmere, Shropshire	28/11/2016	4	0	4						4				0		0
16/04659/REM	16/02045/OUT	Land South West Of Oaklands, Caegoody Lane, Ellesmere, Shropshire	10/02/2017	1	0	1						1				0		0

• • • • • • • • • • • • • • • • • • • •	s with Flaming Fermission a	Planning Application						Years 1	-5: Forecas	ting (as at 3	31/03/2018	)	Years 6	8: Forecast	ting (as at 3	31/03/2018)	Beyond Plan	Period
Planning Application	Associated References	Address	Date of Decision	Net Dwellings	Net Completions	Net Outstanding	2018/19	2019/20	2020/21	2021/22	2022/23	Total	2023/24	2024/25	2025/26	Total	2026+	Total
16/04855/REM	15/01875/OUT	Proposed Dwelling At Eastwick Lane, Dudleston Heath, Ellesmere, Shropshire, SY12 9DX	14/03/2017	1	0	1						1				0		0
16/05017/REM	14/01561/OUT	Land Adj Old Shop Farm, Welshampton, Shropshire	18/09/2017	7	0	7						7				0		0
17/00659/FUL		Proposed Dwelling NE Of Cambrian View, 8 Lower Perthy, Shropshire	05/04/2017	1	0	1						1				0		0
17/00907/FUL		Proposed Flat At The Rennet Works, Market Street, Ellesmere, Shropshire	10/05/2017	1	0	1						1				0		0
17/01482/REM	14/02001/OUT	The Old Bakery, Dudleston Heath, Ellesmere, Shropshire, SY12 9LD	15/06/2017	1	0	1						1				0		0
17/01507/FUL		Barns Opposite Old Marton Farm, Old Marton, Ellesmere, Shropshire, SY12 9HZ	01/06/2017	2	0	2						2				0		0
17/01768/FUL		Corner Farm, Welshampton, Ellesmere, Shropshire, SY12 OQA	18/09/2017	1	0	1						1				0		0
17/02048/FUL		Adjacent Cambrian View, 8 Lower Perthy, Shropshire	15/08/2017	1	0	1						1				0		0
17/02294/REM	15/01305/OUT	Land Adj. Brownlow Cottage, Welshampton, Ellesmere, Shropshire, SY12 OPH	21/08/2017	2	0	2						2				0		0
17/03116/REM	16/03144/OUT	Proposed Residential Development Land North Of The Mallards, Lower Perthy, Shropshire	20/10/2017	1	0	1						1				o		0
17/03138/OUT		1 Higher Perthy, Ellesmere, Shropshire, SY12 9HP	18/12/2017	1	0	1						1				0		0
17/03654/FUL		New Dwelling, Plot 2 Land West Of Stocks Lane, Welshampton, Shropshire	08/11/2017	1	0	1						1				0		0
17/03751/FUL		Development Land Adjacent Cairndale, Hordley Road, Tetchill, Shropshire	29/03/2018	13	0	13						13				0		0
17/03993/REM	14/01781/OUT	Proposed Residential Development Land, Criftins, Shropshire	10/10/2017	1	0	1						1				0		0
17/04190/OUT		Land At Perthy, Ellesmere, Shropshire	01/11/2017	1	0	1						1				0		0
17/04976/FUL		Proposed Dwelling, Adjacent Marcher House, Lyneal, Ellesmere, Shropshire	15/12/2017	1	0	1						1				0		0
17/05018/FUL		Proposed Dwellings Adj The Parklands, The Parklands, Cockshutt, Shropshire	24/11/2017	4	0	4						4				0		0
17/05024/FUL		Proposed Affordable Dwelling At Greenhill Bank, Criftins, Ellesmere, Shropshire	27/03/2018	1	0	1						1				0		0
17/05043/REM	16/03002/OUT	Proposed Residential Development Land To The North Of Ellesmere Road, Tetchill, Shropshire	21/12/2017	3	0	3						3				0		0
17/05207/FUL	14/05656/OUT 17/02279/REM	Proposed Dwelling South East Of Brownlow Cottage, Welshampton, Shropshire	21/12/2017	1	0	1						1				0		0
17/05284/OUT		Proposed Dwelling West Of 9 Higher Perthy, Ellesmere, Shropshire	28/03/2018	1	0	1						1				0		0
17/05822/FUL		Flannog Farm, Coed-yr-allt, Oswestry, Shropshire, SY11 3DR	23/03/2018	1	0	1						1				0		0
NS/01/00367/FUL	NS2001/00368	Crosemere Grange, Crosemere, Cockshutt, Ellesmere	29/08/2001	3	1	2						2				0		0
NS/06/02476/FUL		Old Marton Farm, Old Marton, Ellesmere	08/01/2007	4	0	4						4				0		0
NS/07/01210/FUL	NS2007/00610	Land Rear Of Sheraton House, Birch Road, Ellesmere	20/09/2007	12	0	12						12				0		0
NS/08/00044/DET	NS/04/01168/OUT NS2008/00044	Cheyne Walk, Lyneal Lane, Lyneal, Ellesmere	07/02/2008	1	0	1						1				0		0
NS/08/02002/FUL	NS2008/02002	Rock Farm, St Martins, Oswestry	12/02/2009	4	0	4						4				0		0
NS/08/02110/FUL	NS2008/02110	Corner Farm, Welshampton, Ellesmere	10/02/2009	2	0	2						2				0		0
NS/09/00137/FUL	NS2009/00137	Sycamore Farm, Hordley, Ellesmere	11/05/2009	2	0	2						2				0		0
10/05321/FUL		Riddings Farm, Chelmarsh, Bridgnorth	12/09/2011	3	0	3						3				0		0
14/02727/FUL		Kings Arms Inn, Chelmarsh, Bridgnorth, Shropshire, WV16 6BQ	16/05/2016	4	0	4						4				0		0
14/02847/OUT		Land Rear Of Beech Croft, Vicarage Lane, Highley, Shropshire	06/06/2016	2	0	2						2				0		0

	_	Planning Application						Years 1-	5: Forecas	ting (as at 3	1/03/2018	)	Years 6	8: Forecas	ting (as at	31/03/2018)	Beyond Pla	ın Period
Planning Application	Associated References	Address	Date of Decision	Net Dwellings	Net Completions	Net Outstanding	2018/19	2019/20	2020/21	2021/22	2022/23	Total	2023/24	2024/25	2025/26	Total	2026+	Total
14/03798/FUL		The Cedars, Bridgnorth Road, Highley, Bridgnorth, Shropshire, WV16 6EP	23/05/2016	1	0	1						1				0		0
14/04349/FUL		Land Adjoining Abberley View, Highley, Shropshire, WV16 6NA	19/08/2015	2	0	2						2				0		0
15/01582/FUL		71 Redstone Drive, Highley, Shropshire, WV16 6EQ	18/02/2016	1	0	1						1				0		0
15/02118/REM	14/05400/OUT	Proposed Residential Development Land Adj The Cedars, Bridgnorth Road, Highley, Shropshire	14/10/2015	35	4	31						31				0		0
15/05338/FUL		Proposed Dwelling NW Of Whispering Trees, New England Lane, Highley, Shropshire	25/05/2016	1	0	1						1				0		0
16/02975/FUL		4 Cherry Orchard, Severnside, Highley, Bridgnorth, Shropshire, WV16 6NU	01/02/2017	0	0	0						0				0		0
16/03194/FUL		Proposed Dwelling To The Rear Of Avicenna, Bridgnorth Road, Highley, Shropshire	05/10/2016	1	0	1						1				0		0
16/04135/FUL		Agricultural Building NW Of Coombys Farm, Severn Side, Highley, Shropshire	04/04/2017	2	0	2						2				0		0
16/05103/FUL		Proposed Barn Conversion Off Church Lane, Highley, Shropshire	06/01/2017	1	0	1						1				0		0
16/05874/FUL		Proposed Affordable Dwelling South Of Sutton Barn, Chelmarsh, Bridgnorth, Shropshire	15/02/2018	1	0	1						1				0		0
17/02045/REM	16/03773/OUT	Proposed Dwelling Adjacent Glen Tor, Bridgnorth Road, Highley, Shropshire	31/08/2017	1	0	1						1				0		0
17/02273/FUL		Proposed Dwelling North Of Kinlet View, Bridgnorth Road, Highley, Shropshire	01/02/2018	1	0	1						1				0		0
17/02688/REM	12/00853/OUT	Land To The Rear Of The Bache Arms, High Street, Highley, Shropshire, WV16 6JU	10/08/2017	4	0	4						4				0		0
17/02788/FUL		1 High Green Villas, Cockshutt Lane, Highley, Bridgnorth, Shropshire, WV16 6JL	31/08/2017	1	0	1						1				0		0
17/04945/FUL		Proposed Dwelling To The East Of Denvera, Bridgnorth Road, Highley, Shropshire	14/12/2017	1	0	1						1				0		0
10/04956/FUL		Unit 11 23-24 Corve Street, Ludlow	31/01/2011	1	0	1						1				0		0
11/00291/FUL		Land Off Pepper Lane, Ludlow	28/06/2011	6	0	6						6				0		0
11/05428/FUL		Land Adj Wayside, 4 Ashford Carbonell, Ludlow	02/07/2012	1	0	1						1				0		0
12/01064/FUL		Land At Willowdene, Ludlow Road, Clee Hill, Shropshire, SY8 3PE	09/03/2016	1	0	1						1				0		0
12/04328/OUT		Land Adjacent To 26 Maple Close, Ludlow, Shropshire, SY8 2PT	15/11/2016	1	0	1						1				0		0
13/01665/FUL		Land South Of Spring Cottage, Steventon Road, Ludlow, Shropshire	31/03/2014	1	0	1						1				0		0
13/02795/FUL		Lower Barns House, Lower Barns Road, Ludlow, Shropshire, SY8 4DS	02/10/2013	0	0	0						0				0		0
13/03862/OUT		Proposed Residential Development South Of A49, Ludlow, Shropshire	30/11/2015	215	0	215			36	36	36	108	36	36	35	107		0
13/03933/FUL		Chapel Works Old Street, Ludlow, Shropshire, SY8 1NR	29/10/2014	8	0	8						8				0		0
13/04981/FUL		Land Adj. New House Farm, Huntingdon Lane, Ashford Carbonell, Ludlow, Shropshire, SY8 4DG	15/10/2014	1	0	1						1				0		0
13/05026/FUL		Proposed Dwelling Adjacent Mitnell Villa, Mitnell Lane, Richards Castle, Shropshire	01/12/2015	1	0	1						1				0		0
14/01012/OUT		Development Land North Side Of Sheet Road, Ludlow, Shropshire	12/09/2016	80	0	80			30	30	20	80				0		0
14/01245/FUL		Car Park At Penny Black Inn, Knowbury, Ludlow, Shropshire, SY8 3LL	03/06/2016	1	0	1						1			_	0		0
14/01631/FUL		Prospect House, Tenbury Road, Clee Hill, Ludlow, SY8 3NE	17/04/2015	1	0	1						1				0		0
14/01651/REM	11/01169/OUT	3 Livesey Avenue, Ludlow, Shropshire, SY8 1HN	30/07/2014	1	0	1						1				0		0

		Planning Application						Years 1	-5: Forecast	ting (as at 3	31/03/2018)	)	Years 6	- 8: Foreca	sting (as at 3	31/03/2018)	Beyond Pla	n Period
Planning Application	Associated References	Address	Date of Decision	Net Dwellings	Net Completions	Net Outstanding	2018/19	2019/20	2020/21	2021/22	2022/23	Total	2023/24	2024/25	2025/26	Total	2026+	Total
14/02846/OUT		Coach Depot, Fishmore Road, Ludlow, Shropshire, SY8 2LU	07/02/2017	20	0	20						20				0		0
14/03102/FUL		Shropshire Building Supplies, New Road, Ludlow, Shropshire, SY8 2LS	04/11/2015	3	0	3						3				0		0
14/03384/FUL		Community Hall Forresters Road, Burford, WR15 8AT	19/01/2015	1	0	1						1				0		0
14/03531/FUL		Proposed Affordable Dwelling, South Of Shop Farm, Dhustone Lane, Clee Hill, Shropshire	03/05/2017	1	0	1						1				0		0
14/04121/FUL		Woodcroft Farm, Richards Castle, Ludlow, Shropshire, SY8 4EB	11/12/2014	1	0	1						1				0		0
14/04422/FUL		Land Adjacent To Burfield, Burway Lane, Ludlow, Shropshire, SY8 1DT	03/09/2015	1	0	1						1				0		0
14/04608/OUT		Proposed Residential Development Land At Foldgate Lane, Ludlow, Shropshire	10/11/2016	137	0	137			17	40	40	97	40			40		0
14/04637/FUL		Brook Cottage, Fishmore, Ludlow, SY8 3DP	12/11/2015	1	0	1						1				0		0
15/00083/FUL		Rear Of Daycroft, Ludlow, Shropshire, SY8 1RA	22/01/2016	2	0	2						2				0		0
15/00405/OUT		Proposed Dwelling North West Of 20 Lower Galdeford, Ludlow, Shropshire	22/08/2016	1	0	1						1				0		0
15/00665/COU		9 Corve Street, Ludlow, Shropshire, SY8 1DA	25/03/2015	-1	0	-1						-1				0		0
15/00949/FUL		Ludford House, Overton Road, Ludford, Ludlow, SY8 1PJ	09/05/2016	7	0	7						7				0		0
15/01259/FUL		Outbuilding North Of 81A, Corve Street, Ludlow, Shropshire	11/02/2016	1	0	1						1				0		0
15/01819/FUL		The Lodge Camp Lane, Ludlow, Shropshire, SY8 1EQ	26/04/2016	0	0	0						0				0		0
15/02443/FUL		Westwinds Gravel Hill, Ludlow, Shropshire, SY8 1QU	29/07/2015	1	0	1						1				0		0
15/02552/FUL		4 King Street, Ludlow, Shropshire, SY8 1AQ	02/11/2015	6	0	6						6				0		0
15/02652/FUL		Merlin, Bromfield Road, Ludlow, Shropshire, SY8 1DW	07/09/2015	1	0	1						1				0		0
15/03856/FUL		Burford Mill, Burford, Burford, Tenbury Wells, Shropshire, WR15 8HH	12/07/2016	5	0	5						5				0		0
15/03866/FUL		Duxmoor Farm, Onibury, Craven Arms, Shropshire, SY7 9BQ	16/06/2016	4	0	4						4				0		0
15/04158/OUT		Proposed Residential Development Land To The South Of Rocks Green, Ludlow, Shropshire	04/07/2017	2	0	2						2				0		0
15/04586/FUL		Pool House At 7 Summerfields, Ludlow, Shropshire	07/06/2016	1	0	1						1				0		0
15/04841/VAR		Land On The South East Side Of Springfield Park, Clee Hill, Shropshire	29/04/2016	29	2	27						27				0		0
16/00117/OUT		Proposed Residential Development Land South Of Poyner Road, Ludlow, Shropshire	16/06/2016	2	0	2						2				0		0
16/00491/FUL		Barn South West Of The Grove, Ashford Bowdler, Shropshire	16/06/2016	1	0	1						1				0		0
16/00708/OUT		Land Adjacent To 17 Maple Close, Ludlow, Shropshire, SY8 2PT	07/06/2016	1	0	1						1				0		0
16/00761/FUL		Harvest House, Portcullis Lane, Ludlow, Shropshire, SY8 1PZ	11/10/2016	11	0	11						11				0		0
16/01035/FUL		1 The Courtyard, 19 Lower Galdeford, Ludlow, Shropshire, SY8 1RN	17/05/2016	-1	0	-1						-1				0		0
16/02033/FUL		Stone House, Corve Street, Ludlow, Shropshire, SY8 1DG	21/10/2016	48	44	4						4				0		0
16/03159/FUL		5 Market Street, Ludlow, SY8 1BP	08/12/2016	1	0	1						1				0		0
16/03798/FUL		The Queens, 114 Lower Galdeford, Ludlow, SY8 1RU	22/02/2017	4	0	4						4				0		0
16/03858/FUL		Proposed Dwelling North Of Orchard Cottage, Springfield Close, Ludlow, Shropshire	14/11/2016	1	0	1						1				0		0
16/04032/FUL		9 Tower Street, Ludlow, SY8 1RL	13/04/2017	10	0	10						10	<del>                                     </del>			0		0
											- L							

		Planning Application						Years 1-	5: Forecas	ting (as at 3	31/03/2018		Years 6	- 8: Forecas	ting (as at 3	1/03/2018)	Beyond Pla	n Period
Planning Application	Associated References	Address	Date of Decision	Net Dwellings	Net Completions	Net Outstanding	2018/19	2019/20	2020/21	2021/22	2022/23	Total	2023/24	2024/25	2025/26	Total	2026+	Total
16/04192/FUL		Proposed Dwelling South Of Nelson Inn, Rocks Green, Ludlow, Shropshire	13/02/2017	1	0	1						1				0		0
16/04706/FUL		9 - 10 King Street, Ludlow, Shropshire, SY8 1AQ	19/12/2016	1	0	1						1				0		0
16/05009/FUL		Land North Of Titterstone Cottages, Titterstone, Shropshire	31/03/2017	1	0	1						1				0		0
16/05113/OUT		Proposed Dwelling South Of Swanlea, Tenbury Road, Clee Hill, Shropshire	14/12/2016	1	0	1						1				0		0
16/05196/FUL		Brook Cottage, Fishmore Road, Ludlow, SY8 3DP	16/02/2017	1	0	1						1				0		0
16/05497/OUT		5 Castle Close, Burford, Tenbury Wells, Shropshire, WR15 8AY	13/01/2017	1	0	1						1				0		0
16/05602/FUL		Proposed Residential Development Land West Of 3 Friars Walk, Ludlow, Shropshire	08/11/2017	2	0	2						2				0		0
17/00230/FUL		Land Adjoining Linney House, Linney, Ludlow, Shropshire, SY8 1EE	17/05/2017	3	0	3						3				0		0
17/00650/FUL		12 Kershaw Close, Ludlow, Shropshire, SY8 1UA	29/11/2017	5	0	5						5				0		0
17/01179/FUL		Mr Underhills, Dinham, Ludlow, SY8 1EH	19/05/2017	0	0	0						0	-			0		0
17/01199/FUL		Garages Off Rock Lane, Ludlow, Shropshire, SY8 1SF	01/08/2017	4	0	4						4				0		0
17/01333/FUL		Land South Of Poyner Road, Ludlow, Shropshire	18/05/2017	1	0	1						1				0		0
17/01441/FUL		Land On The South East Side Of Springfield Park, Clee Hill, Shropshire	23/06/2017	3	0	3						3				0		0
17/01540/FUL		The Croftings, Felton Close, Ludlow, SY8 1DW	23/08/2017	2	0	2						2				0		0
17/03015/FUL		Proposed Dwellings Rear Of 18 Bull Ring, Ludlow, Shropshire	17/10/2017	2	0	2						2				0		0
17/03029/FUL		The Kremlin, Clee Hill, Ludlow, Shropshire, SY8 3NB	23/08/2017	0	0	0						0				0		0
17/03242/FUL		Barns Farm, Park Lane, Woofferton, SY8 4AJ	31/08/2017	1	0	1						1				0		0
17/03379/FUL		Isaac Smarts, 3 Quality Square, Ludlow, Shropshire, SY8 1AR	05/10/2017	1	0	1						1				0		0
17/04607/FUL		Whitton Court, Whitton, Ludlow, Shropshire, SY8 3AB	09/03/2018	1	0	1						1				0		0
17/05523/FUL	15/01292/OUT 16/00788/REM	Bankside, Burway Lane, Ludlow, SY8 1DT	19/03/2018	0	0	0						0				0		0
17/05883/FUL		Old China Shop, Pepper Lane, Ludlow, SY8 1PX	07/03/2018	1	0	1						1				0		0
SS/1/04/15399/F	SS2004/15399	Fmr Warehouse & Courtyard, Pepper Lane, Ludlow	01/04/2004	4	0	4						4				0		0
SS/1/07/19934/F	SS2007/19934	Land Off Springfield Park, Clee Hill, Ludlow	09/11/2007	13	0	13						13				0		0
SS/1/08/21335/F 09/00942/REM	SS2008/21335	23-24 Corve Street, Ludlow 40 Quarry Bank Road, Market Drayton	26/10/2009 04/08/2009	14 1	0	14				1		14 1				0		0
09/01127/FUL		Wood Lane Farm, Wood Lane, Hinstock, Market Drayton	30/10/2009	1	0	1						1				0		0
09/01693/FUL		The Old School, London Road, Woore, Crewe	21/09/2009	3	2	1						1				0		0
09/01858/FUL		Stoke Grange, Shrewsbury Road, Market Drayton	13/10/2009	2	0	2						2				0		0
09/02767/FUL		Stoke Park, Ollerton Lane, Stoke Upon Tern, Market Drayton	21/12/2009	2	0	2						2				0		0
10/01122/FUL		Stoke Grange, Shrewsbury Road, Tern Hill, Market Drayton	17/08/2010	7	0	7						7				0		0
10/01818/FUL		3 Bartons Lane, Market Drayton	30/06/2010	4	0	4						4				0		0
10/03337/FUL		4 Kilnbank Crescent, Market Drayton	24/09/2010	1	0	1						1				0		0
10/04755/FUL		The Stables, Chipnall, Cheswardine, Market Drayton	26/09/2012	4	0	4						4				0		0
11/00667/FUL		Mount Farm, Little Bolas, Telford	11/01/2011	5	4	1						1				0		0
11/00747/FUL		Land Adj Old Croft House, Clive Road, Market Drayton	31/03/2011	1	0	1						1				0		0

		Planning Application						Years 1-	5: Forecast	ting (as at 3	1/03/2018	)	Years 6	- 8: Foreca	sting (as at	31/03/2018)	Beyond Pla	n Period
Planning Application	Associated References		Date of Decision	Net Dwellings	Net Completions	Net Outstanding	2018/19	2019/20	2020/21	2021/22	2022/23	Total	2023/24	2024/25	2025/26	Total	2026+	Total
11/00819/FUL		The Round House, Tag Lane, Chipnal, Market Drayton	19/04/2011	1	0	1						1				0		0
11/01043/FUL		All Sun, 45 Great Hales Street, Market Drayton	02/08/2011	1	0	1						1				0		0
11/01132/FUL		Spinney Gate, Red Bank Road, Market Drayton	13/10/2011	1	0	1						1				0		0
11/02594/FUL		Cheswardine Farm, High Street, Cheswardine, Shropshire, TF9 2RS	07/02/2014	6	0	6						6				0		0
11/03440/FUL		Shelley Signs Ltd, Eaton Upon Tern, Market Drayton	14/03/2013	13	0	13						13				0		0
11/04864/FUL		Cotton Farm, Stoke Upon Tern, Market Drayton	16/01/2012	5	0	5						5				0		0
11/04957/FUL		Land Between 2 And 3 Chestnut Road, Market Drayton	21/12/2011	2	0	2						2				0		0
11/05007/FUL		Bowling Green Farm, The Avenue, Peplow, Market Drayton	26/04/2013	4	0	4						4				0		0
12/00420/FUL		Land Adj. Stafford Lodge, Hinstock, Market Drayton	10/07/2013	2	0	2						2				0		0
12/00800/FUL		Lostford Manor, Lostford Lane, Lostford, Market Drayton	14/12/2012	1	0	1						1				0		0
12/01014/REM	12/00794/OUT	Cheswardine, Farm High Street, Cheswardine, Market Drayton	05/02/2013	7	0	7						7				0		0
12/01091/FUL		Agricultural Buildings North West Of Colehurst Cottages, Rosehill, Market Drayton Shropshire	04/01/2013	1	0	1						1				0		0
12/01413/FUL		Land To Rear Of Kings Arms, Shropshire Street, Market Drayton, Shropshire, TF9 3DA	28/04/2015	11	0	11						11				0		0
12/01952/FUL		3 Dog Kennel Lane, Newtown, Market Drayton, Shropshire, Ff9 1JX	02/10/2013	1	0	1						1				0		0
12/02563/FUL		Woore Hall Farm, Audlem Road, Woore, Crewe	08/04/2013	1	0	1						1				0		0
12/02821/FUL		The Clock Tower, The Stables Chipnall Cheswardine Market Drayton Tf9 2Rj	26/09/2012	1	0	1						1				0		0
12/02874/FUL		Colehurst Manor, Colehurst, Market Drayton, TF9 2JB	13/12/2013	1	0	1						1				0		0
12/03852/FUL		Elms Farm, Ollerton, Market Drayton, TF9 2BU	15/01/2014	1	0	1						1				0		0
13/00314/FUL		The Beeches, Ollerton, Market Drayton	19/09/2013	1	0	1						1				0		0
13/00954/FUL		Barn At Park Heath, Cheswardine, Market Drayton, TF9 2NP	05/12/2013	1	0	1						1				0		0
13/00961/FUL		Red Barn, Main Road, Norton In Hales, Market Drayton	02/08/2013	1	0	1						1				0		0
13/01828/FUL		Land To East Of Bolas Road, Ercall Heath, Telford, Shropshire, TF6 6PN	25/02/2015	1	0	1						1				0		0
13/02414/FUL		Land Off Websters Lane, Station Road, Hodnet, Market Drayton, Shropshire, TF9 3JD	02/10/2015	3	0	3						3				o		0
13/02898/FUL		Station Yard, Station Road, Hodnet, Market Drayton, Shropshire, TF9 3JD	04/06/2014	1	0	1						1				0		0
13/02922/FUL		Barn To Rear Of 66 Shropshire Street, Market Drayton, Shropshire, TF9 3DG	03/06/2016	1	0	1						1				0		0
13/03392/FUL		Fernleigh Wistanswick, Market Drayton, Shropshire, TF9 2AY	23/10/2013	0	0	0						0				0		0
13/03750/FUL		Proposed Dwelling Rear Of 41 Shropshire Street, Market Drayton, Shropshire	20/11/2014	1	0	1						1				0		0
14/00584/FUL		The Beeches, Ollerton, Market Drayton, TF9 2BU	04/09/2014	1	0	1						1				0		0
14/00698/FUL		Land South Of Bank Farm, Kenstone, Hodnet, Shropshire	22/05/2015	2	0	2						2				0		0
14/01217/FUL		Land Adjacent Shady Hollow, Tern Hill, Market Drayton, Shropshire, TF9 3PR	07/01/2015	1	0	1						1				0		0

		Planning Application						Years 1-	5: Forecas	sting (as at 3	31/03/2018	)	Years 6	- 8: Forecas	sting (as at	31/03/2018)	Beyond Pla	an Period
Planning Application	Associated References	Address	Date of Decision	Net Dwellings	Net Completions	Net Outstanding	2018/19	2019/20	2020/21	2021/22	2022/23	Total	2023/24	2024/25	2025/26	Total	2026+	Total
14/02309/OUT		Proposed Dwelling Adjacent Knightswood, Newcastle Road, Market Drayton, Shropshire	07/06/2016	1	0	1						1				0		0
14/02317/OUT		The Bungalow, Smithfield Road, Market Drayton, Shropshire, TF9 1EP	09/06/2016	1	0	1						1				0		0
14/03442/FUL		Land To The East Of Wood Lane, Hinstock, Shropshire	07/06/2016	1	0	1						1				0		0
14/03637/OUT		Land To South Of Audlem Road, Woore, Shropshire	25/01/2016	5	0	5						5				0		0
14/03759/FUL		Land South Of 54 Red Bank Road, Market Drayton, Shropshire	03/05/2016	2	0	2						2				0		0
14/03782/OUT		Land Off Greenfields Lane, Market Drayton, Shropshire	09/03/2018	250	0	250			25	37	37	99	37	37	37	111	40	40
14/04203/FUL		15 Smithfield Road, Market Drayton, Shropshire, TF9 1EP	02/07/2015	1	0	1						1				0		0
14/04258/VAR	10/01478/OUT 13/02119/REM	Hillcrest, Salisbury Road, Market Drayton	30/09/2013	1	0	1						1				0		0
14/04785/OUT		Proposed Residential Development Land East Of Villa Farm, Wistanswick, Market Drayton, Shropshire	07/02/2017	2	0	2						2				0		0
14/04926/OUT		Land Adjoining Towers Lawn, Market Drayton, Shropshire, TF9 3AA	23/12/2015	10	0	10						10				0		0
15/00087/FUL		Hoar Lake Farm, Golden Hill Lane, Hinstock, Market Drayton, TF9 2NE	16/07/2015	2	0	2						2				0		0
15/00269/FUL		Park Heath Farm, Park Heath, Cheswardine, Market Drayton, Shropshire, TF9 2NP	01/06/2016	4	0	4						4				0		0
15/00286/FUL		Proposed Dwelling Adjacent The Grove, London Road, Woore, Shropshire	10/06/2016	1	0	1						1				0		0
15/00415/OUT		Land At 18 Dutton Close, Stoke Heath, Market Drayton, Shropshire, TF9 2JN	05/02/2016	25	0	25						25				0		0
15/01050/FUL		Barns At Oak Farm, Dorrington Lane, Woore, Shropshire	27/10/2015	3	0	3						3				0		0
15/01689/FUL		Yew Tree Cottage, Village Road, Childs Ercall, Shropshire, TF9 2DATF9	28/05/2015	1	0	1						1				0		0
15/01822/FUL		Land West Of Sandyacre, Bletchley Road, Bletchley, Market Drayton, Shropshire	01/06/2016	1	0	1						1				0		0
15/02089/FUL		Land South Of Bletchley Court, Bletchley, Market Drayton, Shropshire	07/06/2016	1	0	1						1				0		0
15/02188/FUL		Land Adj 39 Alexandra Road, Market Drayton, Shropshire, TF9 3HU	07/06/2016	1	0	1						1				0		0
15/02660/REM		Proposed Dwelling Adjacent Brookside, Station Road, Hodnet, Shropshire	28/10/2015	1	0	1						1				0		0
15/02805/REM	13/02698/OUT	Land West Of London Road, Irelands Cross, Woore, Shropshire	01/12/2016	5	0	5						5				0		0
15/03011/FUL		Land At Station Yard, Station Road, Hodnet, Market Drayton, Shropshire, TF9 3JF	01/06/2016	1	0	1						1				0		0
15/03114/FUL		Land Adjacent To Longford Grange, Longford, Market Drayton, Shropshire, TF9 3PW	20/06/2016	3	0	3						3				0		0
15/03302/OUT		Land South East Of Longford Farm, Longford, Market Drayton, Shropshire	20/04/2016	1	0	1						1				0		0
15/03526/FUL		Helshaw Grange, Warrant Road, Stoke Heath, Shropshire, TF9 2JP	08/06/2016	1	0	1						1				0		0
15/03747/FUL		Laburnum Villa Mill Road, Wollerton, Shropshire, TF9 3NE	06/06/2016	1	0	1						1				0		0
15/03832/FUL		Land North Of Norton Farm, Main Road, Norton In Hales, Shropshire	31/03/2016	10	7	3						3				0		0
15/03857/FUL		Land Adj Hunters Lodge, Hatton Road, Hinstock, Market Drayton, Shropshire, TF9 2SR	01/06/2016	1	0	1						1				0		0
15/03969/OUT		Stoke Heath Camp, Warrant Road, Stoke Heath, Shropshire	25/05/2016	38	0	38						38				0		0

	with ranning remission as	Planning Application						Years 1	-5: Forecas	ting (as at 3	31/03/2018)		Years 6 -	8: Forecas	ting (as at 3	31/03/2018)	Beyond Plar	n Period
Planning Application	Associated References	Address	Date of Decision	Net Dwellings	Net Completions	Net Outstanding	2018/19	2019/20	2020/21	2021/22	2022/23	Total	2023/24	2024/25	2025/26	Total	2026+	Total
15/04244/REM	12/01265/OUT	Yew Tree Farm, Wistanswick, Market Drayton	06/06/2016	1	0	1						1				0		0
15/04397/REM	13/02698/OUT	Land West Of London Road, Irelands Cross, Woore, Shropshire	29/01/2016	5	0	5						5				0		0
15/04635/FUL		70 Shropshire Street, Market Drayton, Shropshire, TF9 3DG	27/01/2016	1	0	1						1				0		0
15/04682/FUL		Helshaw Grange, Warrant Road, Stoke Heath, Market Drayton, Shropshire, TF9 2JP	01/06/2016	1	0	1						1				0		0
15/04974/FUL		Proposed Residential Development Land Off Melrose Crescent, Market Drayton, Shropshire	01/06/2016	1	0	1						1				0		0
15/05024/FUL		Barn At The Mount, Little Bolas, Telford, Shropshire	14/06/2016	1	0	1						1				0		0
15/05360/REM	14/01563/OUT	Land Off Sutton Lane, Woodseaves, Market Drayton, Shropshire	20/04/2017	3	0	3						3				0		0
16/00104/VAR		Upper Farm, Ridgwardine, Market Drayton, Shropshire	29/02/2016	1	0	1						1				0		0
16/00141/OUT		Moat House Newport Road, Hinstock, Shropshire, TF9 2TL	09/11/2016	3	0	3						3				0		0
16/00367/FUL		12 Church Street, Market Drayton, Shropshire, TF9 1AF	08/06/2016	1	0	1						1				0		0
16/00524/FUL		Land To The North Of Longlands Lane, Market Drayton, Shropshire	08/06/2016	1	0	1						1				0		0
16/00661/OUT		Land North Of Glencott, Longslow, Market Drayton, Shropshire	16/02/2017	1	0	1						1				0		0
16/00663/OUT		Land East Of 8 Longslow, Market Drayton, Shropshire	01/06/2016	2	0	2						2				0		0
16/00790/REM	14/01567/OUT	Land Rear Of Moat House, Newport Road, Hinstock, Shropshire	06/06/2017	47	0	47						47				0		0
16/00820/REM	12/04469/OUT	Old Station Yard, Pipe Gate, Market Drayton, Shropshire	31/03/2016	10	0	10						10				0		0
16/00897/REM	14/04148/OUT	Land At Colehurst Fishery, Colehurst, Market Drayton, Shropshire	24/06/2016	1	0	1						1				0		0
16/00983/FUL		Hilbre, Salisbury Road, Market Drayton, Shropshire, TF9 1AR	10/10/2016	1	0	1						1				0		0
16/01228/FUL		Land Adj The Smithy, Moss Lane, Chipnall, Cheswardine, Shropshire	30/11/2016	1	0	1						1				0		0
16/01247/FUL		Land West Of The Smithy Bungalow, Adderley, Shropshire	01/06/2016	2	0	2						2				0		0
16/01371/REM	12/04496/OUT	Land Adjacent To The Grove, London Road, Woore, Shropshire, CW3 9SQ	24/11/2016	21	0	21						21				0		0
16/01642/FUL		15A And 15B Smithfield Road, Market Drayton, Shropshire, TF9 1EP	18/05/2016	-1	0	-1						-1				0		0
16/01907/REM	14/01692/OUT	Land Adj Warren Heights, London Road, Irelands Cross, Woore, Shropshire	17/06/2016	2	0	2						2				0		0
16/02492/FUL		Land East Of Alfriston, Wood Lane, Hinstock, Shropshire	26/07/2016	1	0	1						1				0		0
16/02518/REM	13/00869/OUT	Land At The Elms, Newcastle Road, Market Drayton, Shropshire, TF9 1HW	11/10/2016	1	0	1						1				0		0
16/02670/FUL		Land At The Nook, Childs Ercall, Shropshire	25/01/2017	1	0	1						1				0		0
16/02724/FUL		12 - 16 Cheshire Street, Market Drayton, Shropshire, TF9 1PD	27/07/2016	1	0	1						1				0		0
16/02830/FUL		Hurst Farm, Hurst Lane, Stoke Upon Tern, Market Drayton, Shropshire, TF9 2LD	04/08/2016	-1	0	-1						-1				0		0
16/03010/FUL		Land At Cliffe Grange, Buntingsdale, Market Drayton, Shropshire	13/09/2016	2	0	2						2				0		0
16/03011/FUL		Swan Hotel, Nantwich Road, Woore, CW3 9SA	04/11/2016	5	0	5						5				0		0
16/03075/REM	14/01426/OUT	Land South Off Chapel Lane, Chapel Lane, Norton In Hales, Shropshire	22/08/2016	17	0	17						17				0		0

		Planning Application						Years 1	-5: Forecas	ting (as at 3	1/03/2018	)	Years 6	8: Forecas	ting (as at 3	31/03/2018)	Beyond Pla	n Period
Planning Application	Associated References	Address	Date of Decision	Net Dwellings	Net Completions	Net Outstanding	2018/19	2019/20	2020/21	2021/22	2022/23	Total	2023/24	2024/25	2025/26	Total	2026+	Total
16/03082/REM	14/04701/OUT 14/01982/OUT	Proposed Residential Development Land On Both Sides Of Rush Lane, Market Drayton, Shropshire	20/03/2017	162	13	149	25	25	25	25	25	125	24			24		0
16/03252/FUL		Heathbrook Cottage, Wollerton, Market Drayton, Shropshire, TF9 3JG	07/09/2016	1	0	1						1				0		0
16/03270/REM	14/02655/OUT	Proposed Development Land East Of A41, Chester Road, Hinstock, Shropshire	21/03/2017	36	22	14						14				0		0
16/03393/FUL		Land Off Ollerton Road, Heathcote Crossroads, Stoke Upon Tern, Shropshire, TF9 2LB	14/06/2017	1	0	1						1				0		0
16/03457/FUL		Longford Old Hall, Longford, Market Drayton, Shropshire	05/12/2016	1	0	1						1				0		0
16/03482/REM	14/03363/OUT	Land Adj Moreton Lodge, Moreton Say, Market Drayton, Shropshire, TF9 3RS	25/10/2016	7	0	7						7				0		0
16/03483/REM	14/03522/OUT	Land South Of Church Farm, Moreton Say, Market Drayton, Shropshire	27/10/2016	9	0	9						9				0		0
16/03700/FUL		Childs Ercall C.E. Primary School, Village Road, Childs Ercall, TF9 2DA	19/10/2016	2	0	2						2				0		0
16/03714/FUL		69 Shropshire Street, Market Drayton, Shropshire, TF9 3DQ	01/11/2016	1	0	1						1				0		0
16/03933/VAR	14/01154/FUL	Lostford Manor, Lostford Lane, Wollerton, Market Drayton, Shropshire, TF9 3QW	02/07/2015	1	0	1						1				0		0
16/04166/FUL		Plot 1, Land Off Bearstone Road, Norton In Hales, Shropshire	04/11/2016	1	0	1						1				0		0
16/04270/OUT		Land West Of The Old Garden House, Quarry House Lane, Market Drayton, Shropshire	10/11/2016	1	0	1						1				0		0
16/04336/FUL		Southfields Farm, Haywood Lane, Cheswardine, Market Drayton, Shropshire, TF9 2RP	18/11/2016	1	0	1						1				0		0
16/04349/FUL		Alford Green Farm, The Nook, Childs Ercall, Market Drayton, Shropshire, TF9 2DJ	17/02/2017	1	0	1						1				0		0
16/04374/FUL		Barn South East Of Gardeners Cottage Farmhouse, Buntingsdale, Market Drayton, Shropshire	14/12/2016	1	0	1						1				0		0
16/04428/FUL		Proposed Dwelling South Of 3 Dog Kennel Lane, Market Drayton, Shropshire	02/02/2017	1	0	1						1				0		0
16/04612/FUL		Store South Of Hodnet Medical Centre, Abbots Way, Hodnet, Shropshire	27/01/2017	1	0	1						1				0		0
16/04648/FUL		Development Land North Of Norton Farm, Pear Tree Croft, Norton In Hales, Shropshire	21/02/2017	1	0	1						1				0		0
16/04792/FUL		Land West Of Cedarwood, Greenfields Lane, Market Drayton, Shropshire	21/12/2016	1	0	1						1				0		0
16/04892/FUL	NS2005/00222 NS/05/00314/FUL	72 Shopshire Street, Shopshire Street, Market Drayton	25/07/2005	4	0	4						4				0		0
16/05042/FUL		72 Shropshire Street, Market Drayton, TF9 3DG	05/01/2017	1	0	1						1				0		0
16/05408/FUL		Proposed Residential Development Land NW Of The Talbot Hotel, Newcastle Road, Market Drayton, Shropshire	06/06/2017	5	0	5						5				0		0
16/05491/REM	16/01822/OUT	Land At O.S.7882 And 7968, Adderley Road, Market Drayton, Shropshire	03/03/2017	1	0	1						1				0		0
16/05721/REM	16/01287/OUT	Land At Farcross, London Road, Woore, Shropshire, CW3 9RQ	23/02/2017	1	0	1						1				0		0
17/00286/FUL		2 High Street, Market Drayton, Shropshire TF9 1PY	08/03/2017	1	0	1						1				0		0
17/00575/OUT		Proposed Dwelling To The North Of Longslow Road, Market Drayton, Shropshire	09/03/2017	1	0	1						1				0		0
17/00767/REM	14/00790/OUT 15/05444/REM	Land Off Bearstone Road, Norton In Hales, Market Drayton, Shropshire	23/08/2016	14	0	14						14				0		0
17/00813/REM	14/04472/OUT	Land At 17 Christ Church Lane, Market Drayton, Shropshire, TF9 1DZ	25/04/2017	4	0	4						4				0		0

	_	Planning Application						Years 1-	5: Forecast	ting (as at 3	1/03/2018	)	Years 6 -	8: Forecas	sting (as at	31/03/2018)	Beyond Pla	n Period
Planning Application	Associated References	Address	Date of Decision	Net Dwellings	Net Completions	Net Outstanding	2018/19	2019/20	2020/21	2021/22	2022/23	Total	2023/24	2024/25	2025/26	Total	2026+	Total
17/00906/FUL		Heathbrook Cottage, Wollerton, Market Drayton, Shropshire, TF9 3JG	04/05/2017	1	0	1						1				0		0
17/01374/FUL		Proposed Affordable Dwelling, North Of Yew Tree Farm, Goldstone Road, Hinstock, Shropshire	13/11/2017	1	0	1						1				0		0
17/01465/REM	14/05049/OUT	Land South Of The Old Vicarage, Childs Ercall, Shropshire	24/05/2017	1	0	1						1				0		0
17/01511/OUT		Proposed Residential Development Land Off Rosehill Road, Stoke Heath, Shropshire	24/05/2017	2	0	2						2				0		0
17/01534/OUT		2 Dutton Close, Stoke Heath, Market Drayton, TF9 2JN	30/06/2017	1	0	1						1				0		0
17/01558/FUL		Land East Of Smithfield Road, Market Drayton, Shropshire	24/07/2017	2	0	2						2				0		0
17/01875/FUL		Land at the Lodge, Ellerton, Newport, Shropshire, TF10 8AW	21/09/2017	1	0	1						1				0		0
17/01919/FUL		The Bungalow, Wood Lane, Hinstock, Market Drayton, Shropshire, TF9 2TA	16/06/2017	0	0	0						0				0		0
17/02014/REM	14/01570/OUT	Land Adj 1 School Bank, Hinstock, Market Drayton, Shropshire, TF9 2TE	03/08/2017	1	0	1						1				0		0
17/02161/FUL		Plot 1, Land Adjacent Manor Farm Drive, Hinstock, Shropshire	07/09/2017	1	0	1						1				0		0
17/02163/FUL		Plot 2, Land Adjacent Manor Farm Drive, Hinstock, Shropshire	07/09/2017	1	0	1						1				0		0
17/02164/FUL		Plot 3, Land Adjacent Manor Farm Drive, Hinstock, Shropshire	08/09/2017	1	0	1						1				0		0
17/02165/FUL		Plot 4, Land Adjacent Manor Farm Drive, Hinstock, Shropshire	08/09/2017	1	0	1						1				0		0
17/02166/FUL		Plot 5, Land Adjacent Manor Farm Drive, Hinstock, Shropshire	08/09/2017	1	0	1						1				0		0
17/02358/FUL		Proposed Dwelling To The South Of The Pines, 57 Buntingsdale Road, Market Drayton, Shropshire	08/09/2017	1	0	1						1				0		0
17/02450/FUL		The Fox, Shakeford, Hinstock, Market Drayton, Shropshire, TF9 2SP	26/07/2017	0	0	0						0				0		0
17/02908/FUL		Red Lion Hotel, High Street, Cheswardine, TF9 2RS	01/02/2018	1	0	1						1				0		0
17/03362/FUL		Proposed Local Needs Dwelling South West Of 2 Dodecote Drive, Childs Ercall, Shropshire	24/01/2018	1	0	1						1				0		0
17/03426/FUL		Proposed Dwelling South Of The Vicarage, High Street, Cheswardine, Shropshire	19/10/2017	1	0	1						1				0		0
17/03643/REM	14/01121/OUT	Land East Of Beswicks Lane, Norton In Hales, Market Drayton, Shropshire	16/11/2017	12	0	12						12				0		0
17/04640/OUT		Proposed Residential Development Land East Of 6 Longslow, Market Drayton, Shropshire	24/11/2017	4	0	4						4				0		0
17/04913/OUT		Proposed Residential Development Land To The East Of Rosehill Road, Stoke Heath, Shropshire	01/02/2018	1	0	1						1				0		0
17/04977/OUT		Land Rear Of 9 High Street, Cheswardine, Market Drayton, Shropshire, TF9 2RS	17/01/2018	1	0	1						1				0		0
17/04978/FUL		9 High Street, Cheswardine, TF9 2RS	19/01/2018	1	0	1						1				0		0
17/05002/FUL		Talbot Hotel, Newcastle Road, Market Drayton, Shropshire, TF9 1HW	21/12/2017	1	0	1						1				0		0
17/05005/FUL		The Mews, Phoenix Bank, Market Drayton, Shropshire, TF9 1JT	06/02/2018	3	0	3						3				0		0
17/05355/FUL		Land At Rear Of 67-75 Shropshire Street, Off Kilnbank Road, Market Drayton, Shropshire	20/03/2018	4	0	4						4				0		0
17/05359/REM	14/05757/OUT	Harston Barn, Eaton Upon Tern, Market Drayton, Shropshire, TF9 2BX	12/01/2018	1	0	1						1				0		0
17/05920/OUT		Proposed Dwelling North West Of New Cottages, Childs Ercall, Shropshire	19/03/2018	1	0	1						1				0		0

	s with hamming remission as	Planning Application						Years 1	-5: Forecas	ting (as at 3	31/03/2018	)	Years 6	- 8: Forecas	ting (as at 3	31/03/2018)	Beyond Plan	n Period
Planning Application	Associated References	Address	Date of Decision	Net Dwellings	Net Completions	Net Outstanding	2018/19	2019/20	2020/21	2021/22	2022/23	Total	2023/24	2024/25	2025/26	Total	2026+	Total
17/05945/FUL		Pine View, Lockleywood, Hinstock, Market Drayton, Shropshire, TF9 2LU	12/03/2018	0	0	0						0				0		0
17/05957/OUT		The Warren, Newcastle Road, Market Drayton, Shropshire, TF9 1HW	05/02/2018	1	0	1						1				0		0
NS/01/00837/FUL	NS2001/00837	Church Farm, Adderley, Market Drayton	16/01/2002	2	0	2						2				0		0
NS/03/00206/FUL	NS2003/00196	Land At Tern Fisheries, Newcastle Road, Market Drayton	10/04/2003	1	0	1						1				0		0
NS/04/00276/FUL	NS2004/00287	Church Farm, Adderley, Market Drayton	10/11/2004	4	0	4						4				0		0
NS/05/01227/FUL	NS2005/00704	Avenue Farm, Woodseaves, Market Drayton	16/08/2005	2	1	1						1				0		0
NS/06/00225/FUL	NS2006/00067	Woodside Cottage, Howle, Newport, Shropshire, TF10 8AZ	15/03/2006	1	0	1						1				0		0
NS/06/00368/FUL	NS2006/00117	The Old Smithy, Stoke On Tern, Market Drayton	04/04/2006	1	0	1						1				0		0
NS/06/00673/FUL	NS2006/00251	Bldgs At Lostford Hall, Lostford Lane, Wollerton, Market Drayton	12/04/2007	4	0	4						4				0		0
NS/07/00419/FUL	NS2007/00175	Dodecote Grange, Dodecote Drive, Childs Ercall, Market Drayton	18/04/2007	6	3	3						3				0		0
NS/07/01523/FUL	NS2007/01523	Wollerton Farm, Wollerton, Market Drayton	25/09/2007	1	0	1						1				0		0
NS/07/01850/FUL	NS2007/01850	4 St Marys Street, Market Drayton	01/11/2007	2	0	2	1	ļ	ļ			2				0		0
NS/07/02135/FUL	NS2007/02135	Haywood Farm, Haywood Lane, Cheswardine, Market Drayton	27/12/2007	6	0	6						6				0		0
NS/08/01173/FUL	NS2008/01173	Adj To 2 The Mount, Mount Lane, Market Drayton	20/08/2008	1	0	1						1				0		0
NS/08/01394/FUL	NS2008/01394 Appeal: 09/70006/REF	Wheatsheaf Inn, Soudley, Market Drayton	01/07/2009	2	0	2						2				0		0
NS/08/02032/FUL	NS2008/02032	74 Grove Gardens, Market Drayton, Shropshire, TF9 1HQ	13/01/2009	1	0	1						1				0		0
NS/09/00713/FUL		The Elms Farm, Ollerton, Market Drayton	21/07/2009	3	0	3						3				0		0
NS/09/01071/FUL		Land Off Red Bank, Market Drayton	21/07/2009	1	0	1 -	-	-		-		1				0		0
NS/09/70169/FUL	44 (05547 (01)7	Church Farm, Moreton Saye, Market Drayton	12/06/2009	5	0	5	1	-	-	-	1	5				0		0
13/03185/REM	11/05517/OUT	Land At Wallop Hall, Westbury, Shrewsbury	05/10/2016	1	0	1		-	-	-		1				0		0
14/01233/OUT		Land At Minsterley Road, Pontesbury, Shrewsbury, Shropshire	17/03/2015	16	0	16						16				0		0
14/02414/FUL		The Warehouse, Pontesford Hill, Pontesbury, Shrewsbury, SY5 OUB	16/06/2016	4	0	4						4				0		0
14/03670/OUT		Land Off Horsebridge Road, Minsterley, Shrewsbury, Shropshire, SY5 0AA	29/01/2016	15	0	15						15				0		0
14/03699/FUL		Proposed Dwelling South Of School House, Cruckmeole, Shrewsbury, Shropshire.	06/11/2015	1	0	1						1				0		0
14/04629/FUL		Office At Kimcot, 8 Pontesford Hill, Pontesbury, Shrewsbury, Shropshire, SY5 0UH.	07/04/2015	1	0	1						1				0		0
15/00227/FUL		Lower Farm, Habberley, Shrewsbury, Shropshire, SY5 OTP	30/06/2016	4	0	4						4				0		0
15/01045/FUL		Proposed Dwelling NW Of The Fishpools, Pontesford Hill, Pontesbury, Shropshire.	27/10/2015	1	0	1						1				0		0
15/01178/FUL		Proposed Agricultural Workers Dwelling, Yockleton, Shrewsbury, Shropshire.	09/12/2015	1	0	1						1				0		0
15/01465/FUL		Proposed Dwelling West Of SunsetShrewsbury RoadPontesburyShrewsburyShropshire	01/02/2016	1	0	1						1				0		0
15/01726/FUL		Barns At Brookside Farm, Pontesford, Shrewsbury, Shropshire.	28/10/2015	2	0	2						2				0		0
15/01982/REM	14/01785/OUT	Proposed Dwelling SE Of Yew Tree Cottage, Off Grove Lane, Pontesbury, Shrewsbury, Shropshire.	23/10/2015	1	0	1						1				0		0

··	s with Flaming Fermission as	Planning Application						Years 1	-5: Forecas	ting (as at 3	1/03/2018)		Years 6	- 8: Forecast	ting (as at 3	31/03/2018)	Beyond Plan	Period
Planning Application	Associated References	Address	Date of Decision	Net Dwellings	Net Completions	Net Outstanding	2018/19	2019/20	2020/21	2021/22	2022/23	Total	2023/24	2024/25	2025/26	Total	2026+	Total
15/03944/FUL		Proposed Conversion At Bridge Mews, Minsterley, Shrewsbury, Shropshire, SY5 0BA	05/07/2016	2	0	2						2				0		0
15/04103/REM	14/02303/OUT	Land North East Of David Avenue, Pontesbury, Shrewsbury, Shropshire.	13/01/2016	2	0	2						2				0		0
15/04955/FUL		Old Bank Chambers, Main Road, Pontesbury, Shrewsbury, Shropshire, SY5 OPS	10/03/2016	1	0	1						1				0		0
16/00060/REM	14/02981/OUT	Proposed Dwelling North Of Nevada, Pontesbury, Shrewsbury, Shropshire.	04/03/2016	1	0	1						1				0		0
16/02236/FUL		Land At Lea Cross, Shrewsbury, Shropshire	09/08/2017	1	0	1						1				0		0
16/02913/REM	14/02854/OUT	Land Opposite The Forge, Plealey, Shrewsbury, Shropshire.	13/03/2017	2	0	2						2				0		0
16/03114/REM	14/01260/OUT	The Mount Nursery, Minsterley Road, Pontesbury, Shrewsbury, Shropshire	14/09/2017	2	0	2						2				0		0
16/03114/REM	14/01260/OUT	The Mount Nursery, Minsterley Road, Pontesbury, Shrewsbury, Shropshire	14/09/2017	2	0	2						2				0		0
16/03379/FUL		Proposed Affordable Exception Dwelling At Cruckton, Shrewsbury, Shropshire	07/06/2017	1	0	1						1				0		0
16/04234/OUT		The Waterfall, Malehurst, Minsterley, Shrewsbury, Shropshire, SY5 0BX	05/06/2017	0	0	0						0				0		0
16/04422/OUT		Plox Green Garage, Snailbeach, Shrewsbury, Shropshire, SY5 OLN	16/02/2017	1	0	1						1				0		0
16/04429/COU		Ty Newydd, Ford Heath, Shrewsbury, Shropshire, SY5 9GZ	06/12/2016	1	0	1						1				0		0
16/04442/FUL		Park Farm, Minsterley, Shrewsbury, Shropshire, SY5 ODH	11/01/2017	5	0	5						5				0		0
16/04697/REM	14/02515/OUT	Proposed Dwelling To The West of Back Lane, Pontesford, Shrewsbury, Shropshire.	23/06/2017	1	0	1						1				0		0
16/04745/OUT		Development Land To The West Of, Leigh Road, Minsterley, Shrewsbury, Shropshire	26/05/2017	2	0	2						2				0		0
16/05293/FUL		Workshop Waverley Cottage, Pontesbury Hill Road, Pontesbury, Shrewsbury, SY5 0YH	23/03/2017	1	0	1						1				0		0
16/05394/OUT		Proposed Dwelling To The South Of Hall Bank, Pontesbury, Shrewsbury, Shropshire	20/04/2017	1	0	1						1				0		0
17/00251/VAR	14/04165/FUL	Development Land To The South Of Orchid Meadow, Minsterley, Shrewsbury, Shropshire	22/05/2015	56	48	8	8					8				0		0
17/00836/REM	14/00549/OUT	Proposed Development Land, West Of Telephone Exchange, Hanwood, Shrewsbury, Shropshire	21/12/2017	25	0	25						25				0		0
17/02000/FUL		Brookfield Place, Plox Green Road, Minsterley, Shrewsbury, SY5 OBE	03/08/2017	-1	0	-1						-1				0		0
17/02347/REM	14/00397/OUT	South Of Holly Cottage, Pontesford Hill, Pontesbury, Shropshire	26/01/2018	1	0	1						1				0		0
17/02541/FUL		Proposed Dwelling South Of Gylands, Little Minsterley, Minsterley, Shrewsbury, Shropshire	28/09/2017	1	0	1						1				0		0
17/02609/FUL		Land And Farm Buildings To The East Of Leigh Road, Minsterley, Shrewsbury, Shropshire	19/10/2017	7	0	7						7				0		0
17/02803/FUL		To The East Of The Poplars, Minsterley, Shrewsbury, Shropshire	10/10/2017	1	0	1						1				0		0
17/03099/FUL		Little Orchard, Lea Cross, Shrewsbury, Shropshire, SY5 8JE	04/09/2017	0	0	0						0				0		0
17/03575/REM	14/02408/OUT	Proposed Residential Development East Of The Warehouse, Pontesford Hill, Pontesbury, Shropshire	12/12/2017	3	0	3						3				0		0
17/04013/REM	14/04459/OUT	Land Adjacent To Honeysuckle Cottage, Cruckton, Shrewsbury, SY5 8PR	12/10/2017	1	0	1						1				0		0
17/04286/FUL		Proposed Dwelling To The North Of Leigh Road, Minsterley, Shrewsbury, Shropshire	10/01/2018	1	0	1						1				0		0

••	with Flaming Fermission as	Planning Application						Years 1	-5: Forecas	ting (as at 3	31/03/2018	)	Years 6	- 8: Forecas	ting (as at 3	31/03/2018)	Beyond Plan	ı Period
Planning Application	Associated References		Date of Decision	Net Dwellings	Net Completions	Net Outstanding	2018/19	2019/20	2020/21	2021/22	2022/23	Total	2023/24	2024/25	2025/26	Total	2026+	Total
17/05054/FUL		28 Linley Avenue, Pontesbury, Shrewsbury, SY5 OTE	12/12/2017	1	0	1						1				0		0
09/00255/REM		R/O Snipers House And West Of Ivy Cottage, Easthope, Much Wenlock	03/11/2009	1	0	1						1				0		0
12/01806/FUL		The Lyndens, Station Road, Much Wenlock, Shropshire, TF13 6JE	08/07/2014	4	0	4						4				0		0
12/02231/FUL		Land North Of New House, Kenley, Shrewsbury	10/10/2012	1	0	1						1				0		0
12/03174/FUL		Sheinwood Farm Barns, Sheinton, Much Wenlock, Shropshire, TF13 6NR	26/08/2016	1	0	1						1				0		0
12/04294/FUL		New House Farm, Shipton, Much Wenlock	26/09/2013	1	0	1						1				0		0
12/05152/FUL		New Dwelling At Church Farm Buildings, Kenley, Shrewsbury, Shropshire	11/04/2014	1	0	1						1				0		0
13/00143/FUL		Land At Mardol House, King Street, Much Wenlock, Shropshire, TF13 6BL	09/09/2014	1	0	1						1				0		0
13/00512/FUL		Land Adjacent To 1 Barrow Street, Much Wenlock, Shropshire, TF13 6ES	26/08/2016	2	0	2						2				0		0
13/02800/FUL		Mapp Farm, Kenley, Shrewsbury, SY5 6NR	22/09/2014	1	0	1						1				0		0
13/04208/FUL		Barn At Maypole Bank, Kenley, Shrewsbury, Shropshire	09/10/2014	1	0	1						1				0		0
14/01481/FUL		Land Adj. To 6 Bridge Road, Much Wenlock, Shropshire, TF13 6BA	12/09/2016	1	0	1						1				0		0
14/02106/FUL		Bourton Cottage, Bourton, Much Wenlock, Shropshire, TF13 6QH	22/01/2016	1	0	1						1				0		0
14/03196/FUL		Proposed Agricultural Workers Dwellings At Brockton, Much Wenlock, Shropshire	14/09/2017	2	0	2						2				0		0
14/03763/OUT		Land West Of Church Farm, Buildwas, Telford, Shropshire	18/08/2015	4	0	4						4				0		0
14/04441/FUL		The Arc, Bourton, Much Wenlock, Shropshire	21/10/2015	1	0	1						1				0		0
14/04778/FUL		Outbuildings At Bridge Farm, Buildwas Road, Ironbridge, Telford, Shropshire	02/10/2015	2	0	2						2				0		0
14/05413/FUL		Rose Cottage, Aston Munslow, Craven Arms, Shropshire, SY7 9ER	07/04/2015	1	0	1						1				0		0
15/00323/FUL		Land To The East Of Bourton Road, Much Wenlock, Shropshire	28/06/2016	1	0	1						1				0		0
15/00862/VAR	BR/APP/FUL/04/0543	Hill Farm, Bourton, Much Wenlock	12/10/2004	5	2	3						3				0		0
15/00878/FUL		Proposed Affordable Housing Development Site, Homer, Much Wenlock, Shropshire	04/10/2016	1	0	1						1				0		0
15/01711/FUL		Former Sorting Office, St Marys Lane, Much Wenlock, Shropshire, TF13 6HD	15/04/2016	1	0	1						1				0		0
15/02400/FUL		Proposed Affordable Dwelling NW Of Upper House Farm, Brockton, Much Wenlock, Shropshire	05/07/2016	1	0	1						1				0		0
15/02476/FUL		Forge Barn, S W Of Harley, Shrewsbury, Shropshire	18/12/2015	1	0	1						1				0		0
15/03249/FUL		Proposed Dwelling At Malthouse Farm, Stanton Long, Much Wenlock, Shropshire	14/09/2016	1	0	1						1				0		0
15/04010/FUL		Rock House Inn, Much Wenlock Road, Farley, Much Wenlock, Shropshire, TF13 6NX	26/05/2017	1	0	1						1				0		0
15/04052/FUL		Flat 1 And 264A High Street, Much Wenlock, Shropshire, TF13 6AE	28/09/2016	2	0	2						2				0		0
15/04539/FUL		Barn Conversion At Hill Farm, Bourton, Much Wenlock, Shropshire	16/12/2016	1	0	1						1				0		0
15/04846/OUT		The Leasowes, Stanton Long, Much Wenlock, Shropshire, TF13 6LH	15/01/2016	1	0	1						1				0		0
16/00642/FUL		Barn To The North Of Woodfield House, St Marys Lane, Much Wenlock, Shropshire, TF13 6HD	21/06/2016	1	0	1						1				0		0
16/00752/FUL		Proposed Affordable Dwelling At Brockton, Much Wenlock, Shropshire	08/02/2017	1	0	1						1				0		0

Planning Application Associated Refe	Barn Conversions At Hill Farm, Bourton, Much Wenlock, Shropshire Land South Of Christ Church, Harley Road, Cressage, Shrewsbury, Shropshire Barn At Park Farm, Harley Road, Cressage,	Date of Decision 21/06/2017	Net Dwellings	Net Completions	Net Outstanding	2018/19	2019/20	2020/21	2021/22	2022/23	Total	2023/24	2024/25	2025/26	Total	2026+	Total
	Wenlock, Shropshire Land South Of Christ Church, Harley Road, Cressage, Shrewsbury, Shropshire		6														
16/04489/FUL	Cressage, Shrewsbury, Shropshire			0	6						6				0		0
	Barn At Park Farm Harley Road Cressage	16/05/2017	5	3	2						2				0		0
16/05296/FUL	Shrewsbury, Shropshire	31/08/2017	1	0	1						1				0		0
17/00998/FUL	Proposed Residential Development Land North Of Victoria Road, 40 High Street, Much Wenlock, Shropshire	24/10/2017	3	0	3						3				0		0
17/01020/FUL	Land At Mardol House, King Street, Much Wenlock Shropshire, TF13 6BL	09/05/2017	1	0	1						1				0		0
17/01087/FUL	Broomcroft Farm, Kenley, Shrewsbury, Shropshire SY5 6NQ	16/07/2017	5	0	5						5				0		0
17/01196/FUL	Barn Adjacent Malt House, Stanton Long, Much Wenlock, Shropshire	20/09/2017	1	0	1						1				0		0
17/01287/FUL	Moor Park, Brockton, Much Wenlock, Shropshire, TF13 6JU	30/05/2017	0	0	0						0				0		0
17/01747/FUL	Barn At Maypole Bank, Kenley, Shrewsbury, Shropshire	14/09/2017	1	0	1						1				0		0
17/01867/FUL	Former Post Office, Park View, Buildwas, Telford, Shropshire, TF8 7BY	16/01/2018	1	0	1						1				0		0
17/01948/OUT	Appleby, Buildwas, Telford, Shropshire, TF8 7BX	10/07/2017	2	0	2						2				0		0
17/02868/FUL	Proposed Affordable Dwelling, North East Of Mereoak, Kenley, Church Stretton, Shropshire	21/02/2018	1	0	1						1				0		0
17/02871/FUL	Land East Of Jessamine Cottage, Kenley, Shrewsbury, Shropshire	20/10/2017	1	0	1						1				0		0
17/05513/FUL	Talbot Garage, Bourton Road, Much Wenlock, Shropshire, TF13 6AJ	17/01/2018	5	0	5						5				0		0
BR/APP/FUL/00/0810 BR2000/00	Woodhouse Farm, Off Farley Road, Wyke, Much Wenlock	15/02/2001	2	0	2						2				0		0
BR/APP/FUL/03/0403 BR2003/00	03 Manor Farm, I317, Easthope, Much Wenlock	22/07/2003	2	0	2						2				0		0
SA/09/0029/F	Land At Church Farm, Buildwas, Telford	10/03/2009	4	1	3						3				0		0
09/01914/FUL	Osbaston House, The Wood, Maesbrook, Oswestr	y 29/09/2009	1	0	1						1				0		0
09/03835/FUL	Perry Cottage, St Martins Road, Gobowen, Oswestry	12/04/2010	1	0	1						1				0		0
10/02919/REM	Yew Tree Cottage, Ellesmere Road, St Martins, Oswestry	02/09/2010	4	0	4						4				0		0
10/03081/FUL	The Old Mill, Queens Head, Oswestry	06/10/2010	2	1	1						1				0		0
10/04149/FUL	Jones & Hughes Stone Merchants, Salop Road, Oswestry	19/11/2010	3	0	3						3				0		0
10/05252/FUL	Ivy House Farm, Knockin, Oswestry	13/09/2011	3	0	3						3				0		0
10/05265/FUL	Plas Cerrig Farm, Plas Cerig Lane, Llanymynech	28/01/2011	3	0	3						3				0		0
10/05336/FUL	Trepenal Farm, Crickheath, Oswestry	01/03/2011	3	0	3						3				0		0
11/01299/FUL	Griffin House Farm, St Martins, Oswestry	23/12/2011	1	0	1						1				0		0
11/02451/FUL	Brookside, Bronygarth, Oswestry, SY10 7LY	21/05/2015	1	0	1						1	ļ			0		0
11/02957/FUL	Land Adj Laundry Cottage, School Lane, Trefonen, Oswestry	03/02/2012	1	0	1						1				0		0
11/03157/FUL	Conversion Of Former Malthouse, Weirbrook, West Felton, Shropshire	23/11/2015	3	0	3						3				0		0
11/04458/FUL	Upper Craignant Farm, Selattyn, Oswestry	13/01/2012	2	0	2						2				0		0
12/02476/FUL	The Miners Arms Morda, Oswestry, SY10 9NY	05/11/2014	2	0	2						2				0		0
12/03176/FUL	Hairdressing Salon, Station Road, Whittington, Shropshire, SY11 4DA	08/06/2016	1	0	1						1				0		0
12/03866/FUL	The Hollies, Dovaston, Kinnerley, Oswestry, Shropshire, SY10 8DS	19/01/2017	0	0	0						0				0		0
12/03884/REM OS/07/15219	OUT Rhyddallt, Croeswylan Lane, Oswestry	21/11/2012	2	0	2						2				0		0
12/04154/OUT	Land Adjacent No 1 Mount Houses, Upper Chirk Bank, Chirk Bank, Shropshire, LL14 5DY	29/06/2016	1	0	1						1				0		0

		Planning Application						Years 1-	5: Forecas	ting (as at 3	1/03/2018	3)	Years 6	- 8: Forecast	ting (as at 3	31/03/2018)	Beyond Pla	in Period
Planning Application	Associated References	Address	Date of Decision	Net Dwellings	Net Completions	Net Outstanding	2018/19	2019/20	2020/21	2021/22	2022/23	Total	2023/24	2024/25	2025/26	Total	2026+	Total
13/01003/FUL		White House Barn, Middleton Road, Middleton, Oswestry	14/05/2013	-1	0	-1						-1				0		0
13/02031/FUL		Land Adjoining Yeardsley, Croeswylan Lane, Oswestry, Shropshire, SY10 9PT	17/09/2015	1	0	1						1				0		0
13/02217/OUT		Land On North Side Of Whittington Road, Gobowen, Oswestry, Shropshire	20/10/2014	41	0	41			25	16		41				0		0
13/02466/FUL		119A College Road, Oswestry, Shropshire, SY11 2RZ	09/06/2016	1	0	1						1				0		0
13/02467/OUT		Proposed Residential Development Adj Henlle Park Golf Club, Chirk Road, Gobowen, Shropshire	27/07/2015	6	0	6						6				0		0
13/02617/FUL		Admiral Benbow, Church Street, Ruyton XI Towns, Shrewsbury, Shropshire, SY4 1LA	05/12/2016	1	0	1						1				0		0
13/03484/FUL		Land At Waen Lane, Maesbury Marsh, Shropshire, SY10 8JD	10/09/2014	1	0	1						1				0		0
13/03961/FUL		Land Adjacent To Shirley Gorse, Pant, Oswestry, Shropshire, SY10 9QZ	11/01/2016	3	0	3						3				0		0
13/04508/REM	09/02484/OUT	The Sycamore, 28 Ardmillan Court, Oswestry	20/01/2014	1	0	1						1				0		0
13/04711/OUT		Kenilworth Villa, Llanymynech, Shropshire, SY22 6LG	27/06/2016	1	0	1						1				0		0
13/04845/FUL		Land West Of Morda Bank, Morda, Shropshire	06/03/2015	65	43	22	22					22				0		0
13/04954/OUT		104 Llwyn Road, Oswestry, Shropshire, SY11 1EW	25/06/2015	12	0	12						12				0		0
14/00892/OUT		The Beeches, Gobowen, Oswestry, Shropshire, SY11 3PH	05/10/2016	1	0	1						1				0		0
14/01038/FUL		Proposed Dwelling Corner Of Heather Bank And Fernhill Lane, Gobowen, Shropshire	11/08/2014	1	0	1						1				0		0
14/01668/OUT		Beechmount, Glyn Road, Selattyn, Oswestry, Shropshire, SY10 7DH	22/06/2016	1	0	1						1				0		0
14/01938/REM		Inglewood, Hillside, Pant, Oswestry, Shropshire, SY10 8PP	10/09/2015	1	0	1						1				0		0
14/01986/OUT		Proposed Residential Development West Of Ty Draw, Oak Lane, Treflach, Shropshire	15/09/2017	4	0	4						4				0		0
14/02177/VAR	12/02839/FUL	The Woodlands Hotel, Middleton Road, Oswestry, Shropshire, SY11 2PS	14/05/2014	10	0	10						10				0		0
14/02218/OUT		Development Land To The West Of Rockwell Lane, Pant, Shropshire	23/11/2015	2	0	2						2				0		0
14/03027/OUT		Development Land SE Of Whittington Primary School, Station Road, Whittington, Shropshire	29/03/2016	56	0	56		6	25	25		56				0		0
14/03158/REM	10/03995/OUT	Purton Villa, Church Street, Ruyton Xi Towns, Shrewsbury, Shropshire, SY4 1LA	27/02/2015	2	0	2						2				0		0
14/03184/FUL		Brogyntyn Hall, Brogyntyn, Oswestry, SY10 7DA	02/07/2015	69	0	69		15	25	25	4	69				0		0
14/03665/OUT		Garage Adjacent To The Last Inn, Hengoed, Shropshire	09/05/2017	16	0	16						16				0		0
14/03788/OUT		Proposed Dwelling To The South Of Top Street, Whittington, Shropshire	28/09/2016	1	0	1						1				0		0
14/03939/OUT		Trevor House Church Lane, St. Martins, Oswestry, SY11 3AP	29/06/2016	1	0	1						1				0		0
14/04168/OUT		Proposed Residential Development West Of Darlee Cottage, Brownhill, Ruyton Xi Towns, Shropshire	07/12/2015	2	0	2						2				0		0
14/04506/REM		Residential Development Land East Of Earlshaw, Weston Rhyn, Shropshire	17/08/2015	7	3	4						4				0		0
14/04965/FUL		Land Adj 3 Hindford, Whittington, Oswestry, Shropshire, SY11 4NL	16/12/2015	2	0	2						2				0		0
14/05018/REM	11/03570/OUT	Briarsfield, Chapel Lane, Knockin Heath, Shropshire, SY10 8ED	08/06/2015	1	0	1						1				0		0
14/05473/FUL		Alexandra Road, Oswestry, Shropshire, SY11 1LU	23/03/2015	61	53	8	8					8				0		0

		Planning Application						Years 1	-5: Forecas	ting (as at 3	1/03/2018	)	Years 6	8: Forecas	ting (as at 3	31/03/2018)	Beyond Pla	n Period
Planning Application	Associated References	Address	Date of Decision	Net Dwellings	Net Completions	Net Outstanding	2018/19	2019/20	2020/21	2021/22	2022/23	Total	2023/24	2024/25	2025/26	Total	2026+	Total
14/05681/FUL		Land Off Cottage Lane, St Martins, Shropshire	20/03/2015	2	0	2						2				0		0
14/05708/OUT		The Sawmills, Rhoswiel, Weston Rhyn, Oswestry, Shropshire, SY10 7TG	18/09/2017	62	0	62				25	25	50	12			12		0
14/05722/OUT		Land South Of Maple House, Station Road, Pant, Oswestry, Shropshire, SY10 9QL	09/06/2016	1	0	1						1				0		0
14/05737/FUL		Carneddau Chapel, Old Post Office Lane, Trefonen, Shropshire, SY10 9DL	09/10/2015	1	0	1						1				0		0
15/00717/OUT		Proposed Residential Development To The North Of Tregarthen Lane, Pant, Shropshire	15/08/2016	2	0	2						2				0		0
15/00910/OUT		Proposed Dwelling At High Level Station House, Station Road, Whittington, Oswestry, Shropshire, SY11 4BQ	19/02/2016	1	0	1						1				0		0
15/01049/OUT		Land At West Lea, Rhoswiel, Weston Rhyn, Shropshire	09/06/2016	1	0	1						1				0		0
15/01675/REM	14/01300/OUT	New Dwelling, Plot 3 SW Of The Royal Oak, Treflach, Shropshire.	20/08/2015	1	0	1						1				0		0
15/01687/OUT		Land North Of River Tanat, Llanyblodwel, Shropshire	04/11/2016	4	0	4						4				0		0
15/01687/OUT	15/01687/OUT	Land North Of River Tanat, Llanyblodwel, Shropshire	04/11/2016	4	0	4						4				0		0
15/01872/FUL		Top House Farm, Rhosygadfa, Gobowen, Oswestry, Shropshire, SY10 7BP	16/07/2015	1	0	1						1				0		0
15/02033/FUL		Ivanhoe, Morda Road, Oswestry, Shropshire, SY11 2AX	03/07/2015	1	0	1						1				0		0
15/02272/FUL		Proposed Development Land Between Brooklands And The Rise, Weston Rhyn, Shropshire	03/05/2016	3	1	2						2				0		0
15/02392/FUL		Land Adj White House, Crickheath, Oswestry, Shropshire, SY10 8BW	04/11/2016	1	0	1						1				0		0
15/02779/FUL		Mosaic House, Smithfield Street, Oswestry, Shropshire, SY11 2EG	19/09/2016	1	0	1						1				0		0
15/03726/OUT		Land At Rhosyllan Farm, Overton Road, St Martins, Oswestry, Shropshire, SY11 3ER	15/08/2016	80	0	80			20	30	30	80				0		0
15/03727/FUL		Former Archwood Ltd, Whittington Road, Oswestry, Shropshire, SY11 1HZ	18/03/2016	53	34	19	19					19				0		0
15/03779/OUT		Lower House Farm, Knockin, Oswestry, Shropshire, SY10 8HJ	15/02/2017	17	0	17						17				0		0
15/03929/OUT		Land West Of Homestead, Kinnerley Road, Knockin, Shropshire	13/06/2016	3	0	3						3				0		0
15/04313/FUL		Barns West Of Tower Hill, Selattyn, Shropshire	10/02/2016	2	0	2						2				0		0
15/04319/REM		Land East Of Old Rectory, Selattyn, Shropshire	16/12/2015	9	0	9						9				0		0
15/04348/FUL		Former Store, Walnut House, Little Ness Road, Ruyton Xi Towns, Shropshire	23/12/2015	1	0	1						1				0		0
15/04403/FUL		Courtlands, 4 Threadneedle Street, West Felton, Shropshire, SY11 4JU	07/12/2015	1	0	1						1				0		0
15/04481/REM	11/05648/OUT	Land Adj Willow Bank, Hengoed, Oswestry	03/02/2016	13	0	13		<u> </u>				13	1			0		0
15/04505/REM	13/04226/OUT	Proposed Residential Development To The South Of Weston Road, Morda, Shropshire	27/01/2016	24	16	8						8				0		0
15/04613/REM	12/05181/OUT	Residential Development Land North Of The Miners Arms, Morda Bank, Morda, Shropshire	04/12/2015	12	0	12						12				0		0
15/04664/FUL		Hart And Trumpet, Station Road, Gobowen, Oswestry, Shropshire, SY11 3JS	09/05/2017	2	0	2						2				0		0
15/04690/REM	13/01393/OUT	Proposed Residential Development Land East Of Kingfisher Way, Morda, Shropshire	29/07/2016	46	0	46						46				0		0
15/04968/REM	14/02792/OUT	Proposed Residential Development To The South Of Fernhill Lane, Gobowen, Shropshire	16/01/2015	18	0	18						18				0		0

	s with Flaming Fermission as	Planning Application						Years 1	-5: Forecas	ting (as at 3	31/03/2018		Years 6	8: Forecas	ting (as at 3	31/03/2018)	Beyond Plar	n Period
Planning Application	Associated References		Date of Decision	Net Dwellings	Net Completions	Net Outstanding	2018/19	2019/20	2020/21	2021/22	2022/23	Total	2023/24	2024/25	2025/26	Total	2026+	Total
15/05461/FUL		Former Sports Centre, College Road, Oswestry, Shropshire, SY11 4QB	27/09/2016	46	31	15						15				0		0
15/05569/REM	14/01787/OUT	Proposed Residential Development Land NW Of Bower Farm, St Martins, Shropshire	29/03/2016	18	12	6						6				0		0
15/05619/REM	13/01221/OUT	Land North Of Tedsmore Road, Holyhead Road, West Felton, Shropshire	10/05/2016	35	9	26						26				0		0
16/00902/REM	14/01703/OUT	Land Including Storage Buildings/Offices, Argoed Road, Kinnerley, Oswestry, Shropshire, SY10 8DH	17/06/2016	18	0	18						18				0		0
16/01018/REM	14/01856/OUT	Old Piggery, Park Hall, Shropshire, SY11 4AX	22/08/2016	44	0	44						44				0		0
16/01094/REM	14/02643/OUT	Proposed Residential Development Land At Maesbury Marsh, Shropshire	01/02/2017	4	0	4						4				0		0
16/01548/OUT		Land At Hafod, Chirk Road, Gobowen, SY11 3LB	17/06/2016	1	0	1						1				0		0
16/01593/REM	14/03499/OUT	Proposed Residential Development Land To The East Of Upper Church Street, Oswestry, Shropshire	21/10/2016	2	0	2						2				0		0
16/01667/REM	14/03638/OUT	Land At The Grove ,Penygarreg Lane, Pant, Oswestry, Shropshire, SY10 8JS	22/09/2016	2	1	1						1				0		0
16/01735/OUT		Land South Of Aspen Grange, Weston Rhyn, Shropshire	21/12/2017	32	0	32						32				0		0
16/02596/OUT		Proposed Dwelling West Of Eastwood, Wern, Weston Rhyn, Shropshire	19/12/2016	1	0	1						1				0		0
16/02740/FUL		Rushey Leasowes, Pentre, Shrewsbury, Shropshire, SY4 1BS	14/02/2017	1	0	1						1				0		0
16/02952/FUL		39 Cabin Lane, Oswestry, Shropshire, SY11 2LS	06/09/2016	0	0	0						0				0		0
16/03136/REM	14/01224/OUT	8A St. Martins Moor, St. Martins, Oswestry, SY10 7BQ	14/06/2017	2	0	2						2				0		0
16/03137/REM	13/05016/OUT	Land Adjoining 8A, St. Martins Moor, St. Martins, Oswestry, SY10 7BQ	14/06/2017	2	0	2						2				0		0
16/03269/FUL		55 Salop Road, Oswestry, SY11 2RG	25/10/2016	6	0	6						6				0		0
16/03308/FUL		56 Hammonds Place, Gobowen, SY11 3PA	28/09/2016	1	0	1						1				0		0
16/03618/FUL		Land Adjacent To Mandolin, Pant, Oswestry, Shropshire, SY10 8LB	12/12/2016	2	0	2						2				0		0
16/03675/REM	16/01516/OUT	Proposed Dwelling Adjacent South Lodge Off Burma Road, Park Hall, Shropshire	10/02/2017	1	0	1						1				0		0
16/03811/FUL		Agricultural Buildings At Llynclys Hall Farm, Sweeney, Shropshire	22/11/2016	2	0	2						2				0		0
16/03819/FUL		New Dwelling Plot 1 SW Of The Royal Oak, Treflach, Shropshire	21/03/2017	1	0	1						1				0		0
16/04426/FUL		The Smithfield Hotel, 1 Salop Road, Oswestry, SY11 2NR	14/03/2017	7	0	7						7				0		0
16/04778/FUL	13/04606/OUT 15/03730/REM	Land Off Daisy Lane, Whittington, Shropshire	22/03/2017	1	0	1						1				0		0
16/04860/REM	13/01233/OUT	Land Adjoining Croft Cottage, Moors Lane, St Martins Moor, Oswestry, Shropshire, SY10 7BQ	26/07/2017	1	0	1						1				0		0
16/05105/FUL		Proposed Residential Development Off Oswalds Place, Oswalds Well Lane, Oswestry, Shropshire, SY11 2TF	21/02/2017	4	0	4						4				0		0
16/05110/FUL		Land West Of Burma Road, Park Hall, Shropshire	26/02/2018	4	0	4						4				0		0
16/05302/REM	14/05001/OUT	Land East Of Barley Meadows, Llanymynech, Shropshire	15/05/2017	35	0	35		17	18			35				0		0
16/05336/REM	14/00133/OUT	Development Land At The Cross, West Felton, Shropshire	19/02/2018	25	0	25						25				0		0
16/05336/REM		Proposed Residential Development Land At The Cross, West Felton, Shropshire	19/02/2018	25	0	25						25				0		0
16/05552/REM	13/01005/OUT	Tilings, Whittington Road, Gobowen, SY11 3NA	06/08/2017	15	0	15						15				0		0

	s with Flaming Fermission as	Planning Application						Years 1	-5: Forecas	ting (as at 3	31/03/2018	)	Years 6	- 8: Forecas	ting (as at 3	31/03/2018)	Beyond Plan	Period
Planning Application	Associated References	Address	Date of Decision	Net Dwellings	Net Completions	Net Outstanding	2018/19	2019/20	2020/21	2021/22	2022/23	Total	2023/24	2024/25	2025/26	Total	2026+	Total
16/05585/FUL		Proposed Dwelling Adjacent Police House, Quinta Crescent, Weston Rhyn, Shropshire	26/01/2017	1	0	1						1				0		0
16/05741/REM	12/04031/OUT	Land At Upper Chirk Bank, Chirk Bank, Shropshire	07/09/2017	7	0	7						7				0		0
16/05811/FUL		Former Nursery Site, High Street, Weston Rhyn, SY10 7RP	15/02/2017	3	0	3						3				0		0
16/05823/FUL		Gledrid Farm, Gledrid, Chirk, Wrexham, Shropshire, LL14 5DG	11/10/2017	1	0	1						1				0		0
17/00117/FUL		Proposed Affordable Dwelling To The North Of Maesbrook, Shropshire	14/08/2017	1	0	1						1				0		0
17/00216/OUT		Proposed Dwelling North Of Melverley House, Church Lane, St Martins, Shropshire	31/03/2017	1	0	1						1				0		0
17/00248/FUL		Building North Of Henbarns Farm, Haughton, West Felton, Shropshire	27/04/2017	1	0	1						1				0		0
17/00603/FUL	14/04694/FUL	Dallas, 32 Upper Church Street, Oswestry, SY11 2AE	06/04/2017	8	0	8						8				0		0
17/00631/FUL		Proposed Residential Development Land West Of Greenpastures, Weston Lane, Oswestry, Shropshire	13/09/2017	1	0	1						1				0		0
17/00703/FUL		Proposed Dwelling Adjacent 1 Police Houses, St Martins Road, Gobowen, Shropshire	13/04/2017	1	0	1						1				0		0
17/01017/FUL		Land Adjacent To No. 4 Hindford, Hindford, Whittington, Shropshire	16/05/2017	2	0	2						2				0		0
17/01223/REM	16/03142/OUT	Proposed Dwelling SW Of The Lymes, Whittington Road, Gobowen, Shropshire	21/06/2017	1	0	1						1				0		0
17/01422/FUL		Proposed Dwelling Adjacent Sunnybank, Old Whittington Road, Gobowen	16/08/2017	2	0	2						2				0		0
17/02117/FUL		Proposed Dwelling Adj The Meadows, Broomhall Lane, Oswestry, Shropshire	21/06/2017	1	0	1						1				0		0
17/02616/FUL		Proposed Residential Development Land, NW Of Bower Farm, St Martins, Shropshire	26/01/2018	2	0	2						2				0		0
17/02631/FUL		Adjacent Plas Cerrig, (Plot 4), Wern, Weston Rhyn, Shropshire	23/10/2017	1	0	1						1				0		0
17/02686/FUL		Walnut Croft, By Pass Road, Gobowen, Oswestry, Shropshire, SY11 3JJ	09/08/2017	-2	0	-2						-2				0		0
17/02838/FUL		Highfawr Cottage, Racecourse Road, Oswestry, Shropshire, SY10 7PJ	04/08/2017	0	0	0						0				0		0
17/02902/FUL		Queen Anne Coffee Lounge, 29A Bailey Street, Oswestry, Shropshire, SY11 1PX	10/08/2017	1	0	1						1				0		0
17/03363/FUL		Carpenters Shed, Halston Hall, Whittington, Oswestry, Shropshire, SY11 4NS	23/03/2018	1	0	1						1				0		0
17/03571/REM	17/01847/OUT	Land West Of Smithy Cottage, Overton Road, St Martins, Shropshire	16/11/2017	1	0	1						1				0		0
17/03677/REM, 17/03678/REM, 17/03679/REM, 17/03680/REM, and 17/03690/REM	13/01643/OUT	Land West Of Artillery Road, Park Hall, Shropshire	27/08/2014	30	0	30						30				0		0
17/03707/FUL		Proposed Dwelling North Of Melverley House, Church Lane, St Martins, Shropshire	26/09/2017	1	0	1						1				0		0
17/03716/FUL		Proposed Residential Development Land South Of Llys Hill, Middleton Road, Oswestry, Shropshire	14/03/2018	3	0	3						3				0		0
17/03835/FUL		Fach Farm House, Laburnum Cottage, Junction To Fach, St Martins, Oswestry, Shropshire, SY11 3ET	09/03/2018	3	0	3						3				0		0
17/04057/FUL		Barns At Wykey Farm, Wykey, Ruyton Xi Towns, Shropshire	15/11/2017	1	0	1						1				0		0
17/04114/FUL		3 Station Road, Whittington, Oswestry, Shropshire, SY11 4DA	02/11/2017	2	0	2						2				0		0

· · · · · · · · · · · · · · · · · · ·	·	Planning Application						Years 1	-5: Forecas	ting (as at 3	31/03/2018	)	Years 6	- 8: Forecas	sting (as at 3	31/03/2018)	Beyond Plan	n Period
Planning Application	Associated References	Address	Date of Decision	Net Dwellings	Net Completions	Net Outstanding	2018/19	2019/20	2020/21	2021/22	2022/23	Total	2023/24	2024/25	2025/26	Total	2026+	Total
17/04207/REM	15/03363/OUT	Land South Of Firbank, Gyrn Road, Selattyn, Shropshire	13/11/2017	1	0	1						1				0		0
17/04337/OUT		Proposed Dwelling East Of Sandstone Cottages, Chapel Lane, Knockin Heath, Shropshire	21/11/2017	1	0	1						1				0		0
17/04767/FUL		Proposed Dwelling SE Of The Orchard, Babbinswood, Whittington, Shropshire	07/02/2018	1	0	1						1				0		0
17/04830/FUL		3 Church Street, Oswestry, SY11 2SU	11/01/2018	3	0	3						3				0		0
17/05003/OUT		Proposed Dwelling South Of Walnut Croft, By Pass Road, Gobowen, Shropshire	06/12/2017	1	0	1						1				0		0
17/05019/FUL		Proposed Barn Conversions At Greenfields, Maesbrook, Shropshire	23/01/2018	2	0	2						2				0		0
17/05148/REM	14/03953/OUT	Proposed Residential Development South Of Clifton Villas, Queens Head, Shropshire	27/02/2018	4	0	4						4				0		0
18/00035/REM	14/03487/OUT	Proposed Residential Development East Of Richmond, Little London Lane, Trefonen, Shropshire	13/03/2018	1	0	1						1				0		0
18/00850/FUL		10 The Woodlands, Weston Rhyn, Oswestry, Shropshire, SY10 7RD	27/03/2018	1	0	1						1				0		0
OS/01/11811/FUL	OS2001/11811	Llynclys Hall Farm, Sweeney, Oswestry	09/08/2002	2	0	2						2				0		0
OS/04/13076/FUL	OS2004/13076	13 Oak Street, Oswestry	28/08/2008	24	0	24						24				0		0
OS/04/13131/REM	OS2004/13131	Orchardside, Llynclys, Oswestry	16/04/2004	0	0	0						0				0		0
OS/04/13172/FUL	OS2004/13172	Adj Herschell House, Station Road, Whittington, Oswestry	09/06/2004	1	0	1						1				0		0
OS/04/13454/REM		Adj Avondale, Ruyton XI Towns, Shrewsbury	17/11/2004	4	0	4						4				0		0
OS/04/13533/FUL	OS2004/13533L	Wernlas, Maesbrook, Oswestry	31/03/2005	1	0	1	-	-	-	-		1				0		0
OS/05/13733/FUL	OS2005/13733	Mount Pleasant, Ellesmere Road, St Martins, Oswestry	20/07/2005	6	0	6						6				0		0
OS/05/14101/FUL		Lower Wykey Farm, Wykey, Ruyton XI Towns, Shrewsbury, Shropshire, SY4 1JA	19/12/2005	2	1	1						1				0		0
OS/06/14210/FUL	OS2006/14210	Daywell Farm, Daywall, Gobowen, Oswestry	30/03/2006	3	0	3						3				0		0
OS/06/14398/FUL	OS2006/14398	Pentre, Kendrick, Old Chirk Road, Weston Rhyn, Oswestry	26/06/2006	3	0	3						3				0		0
OS/06/14437/FUL	OS2006/14437	The Hollies, Kinnerley, Oswestry	25/07/2006	0	0	0						0				0		0
OS/07/15003/REM	OS/02/12348/OUT OS2007/15003	Land Off Morda Road, Oswestry	18/07/2007	1	0	1						1				0		0
OS/07/15162/FUL	OS2007/15162	Land Adj Garden Village, Overton Road, St Martins, Oswestry	25/03/2009	75	50	25	25					25				0		0
OS/07/15243/FUL	OS2007/15243	Land Adj Offa Cottage, Chapel Lane, Trefonen, Oswestry	13/11/2007	1	0	1						1				0		0
OS/07/15325/REM	OS2007/15325	Adj Anvic House, Rhoswiel, Weston Rhyn, Oswestry	15/01/2008	1	0	1						1				0		0
OS/08/15427/FUL	OS2008/15427L	Land At Olden Lane, Ruyton XI Towns, Shrewsbury	21/05/2008	2	0	2						2				0		0
OS/08/15765/FUL	OS2008/15765	Babbinswood Farm, Berghill Lane, Whittington, Oswestry	26/11/2008	3	0	3						3				0		0
OS/09/15915/FUL		Part Enclosure, OS 2327, Knockin, Oswestry	11/03/2009	1	0	1						1				0		0
OS/09/15927/FUL		Little Trehowell, Chirk, Wrexham	17/03/2009	2	0	2	1		1			2				0		0
OS1960/02853		Hawkstone Park, Whittington Road, Oswestry	30/12/1960	26	19	7						7				0		0
OS1992/08058		Plot 1&2, The Wern, Weston Rhyn	01/03/1993	2	1	1	1		1			1				0		0
OS1993/08125		Wykey House, Wykey, Ruyton XI Towns	01/04/1993	4	3	1	-					1				0		0
OS1994/08715 09/03465/FUL		Brook House, Llanyblodwel Whiteladies Farm, Shackerley Lane, Cosford,	01/01/1995 12/01/2011	7	0	7						7				0		0
10/05055/FUL		Shifnal Red Hill Farm, Redhill, Shifnal	17/01/2011	7	3	4	+	1	<del>                                     </del>			4				0		0
				-			1	1	1				+	1		_		
13/01962/FUL		Sunnyside Bungalow, Lodge Hill, Shifnal, TF11 9LA  Land To Rear Of 16 Bradford Street, Shifnal,	12/08/2013	0	0	0						0				0		0
13/03420/FUL		Shropshire, TF11 8AT	07/04/2015	2	0	2						2				0		0
13/04841/FUL	1	The Uplands, Shifnal, Shropshire, TF11 9HA	17/09/2014	28	5	28			1			28		<u> </u>		0		0

		Planning Application						Years 1-	5: Forecas	ting (as at 3	1/03/2018	)	Years 6 -	8: Forecas	sting (as at 3	31/03/2018)	Beyond Pla	n Period
Planning Application	Associated References		Date of Decision	Net Dwellings	Net Completions	Net Outstanding	2018/19	2019/20	2020/21	2021/22	2022/23	Total	2023/24	2024/25	2025/26	Total	2026+	Total
13/05136/OUT		Land Between Lawton Road And Stanton Road, Shifnal, Shropshire	03/02/2016	160	0	160		15	36	36	36	123	36	1		37		0
14/04245/FUL		Land Off Tanyard Place, Shifnal, Shropshire	13/09/2016	5	0	5						5				0		0
15/00390/COU		Stockton Buildings, Stockton, Shifnal, Shropshire, TF11 9EF	27/03/2015	-1	0	-1						-1				0		0
15/00795/FUL	13/04840/FUL (Partially Superceded)	Residential Development Land South Of A464, Wolverhampton Road, Shifnal, Shropshire	15/10/2014	63	57	6	6					6				0		0
15/00795/FUL	13/04840/FUL Partially Superseded	Land South Of A464, Wolverhampton Road, Shifnal, Shropshire	31/03/2016	7	0	7						7				0		0
15/01390/REM	12/04646/OUT	Proposed Residential Development Land, N Of Haughton Road, Shifnal, Shropshire	15/07/2015	184	63	121	36	36	36	13		121				0		0
15/01741/REM	12/04646/OUT	Proposed Residential Development Land, North Of Haughton Road, Shifnal, Shropshire	17/08/2015	216	70	146	54	54	38			146				0		0
15/03337/FUL		6 Brookside Close, Shifnal, Shropshire, TF11 8HN	12/09/2016	1	0	1						1				0		0
15/03807/REM	13/02989/OUT	Land West Of Coppice Green Lane, Shifnal, Shropshire	06/11/2015	200	123	77	54	23				77				0		0
15/04034/FUL		Proposed Barn Conversions At Chadwell Court, Chadwell, Newport, Shropshire	14/03/2016	3	0	3						3				0		0
16/00646/REM 17/05982/REM	14/00062/OUT	Development Land North East Of Stone Drive, Shifnal, Shropshire	03/02/2016 25/05/2016 27/03/2018	249	21	227	52	54	54	54	13	227				0		0
16/01489/REM	12/05208/OUT	33 Park Lane, Shifnal, Shropshire, TF11 9HD	17/08/2016	1	0	1						1				0		0
16/02315/FUL		Tudor Court, Aston Road, Shifnal, Shropshire, TF11 8DU	05/09/2016	2	0	2						2				0		0
16/03128/FUL		Proposed Dwelling Adjacent 22 Park Lane, Shifnal, Shropshire, TF11 9HD	06/12/2016	1	0	1						1				0		0
16/05471/FUL		Land Adjacent To Telephone Exchange, Aston Street, Shifnal, Shropshire	24/03/2017	4	0	4						4				0		0
17/00577/FUL		Armistice, Sheriffhales Drive, Sheriffhales, Shropshire, TF11 8QX	26/09/2017	0	0	0						0				0		0
17/01001/FUL		Coach House Flat, Haughton Grange, Haughton Village, Shifnal, Shropshire, TF11 8HR	23/05/2017	1	0	1						1				0		0
17/01565/FUL		Magistrates Court, Shrewsbury Road, Shifnal, TF11 8AQ	16/08/2017	7	0	7						7				0		0
17/02516/FUL		Woodbrook, Haughton Village, Shifnal, Shropshire, TF11 8HS	02/11/2017	0	0	0						0				0		0
17/02636/FUL		Proposed Dwelling, North East Of Park Farm, Wolverhampton Road, Shifnal, Shropshire	12/01/2018	1	0	1						1				0		0
17/03311/FUL		Proposed Residential Development SE Of Kemberton Cottage, Mill Lane, Kemberton, Shifnal, Shropshire	13/03/2018	1	0	1						1				0		0
17/03387/COU		Anvil Inn, 22 Aston Road, Shifnal, TF11 8DU	22/11/2017	1	0	1						1				0		0
17/05593/FUL	16/01940/FUL	Land At Corner Of Church Street, Shifnal, Shropshire, TF11 9AB	21/03/2018	1	0	1						1				0		0
17/06101/FUL		Land To The Rear Of Tudor Court, Aston Road, Shifnal, Shropshire, TF11 8DU	22/03/2018	2	0	2						2				0		0
BR/APP/FUL/06/0208	BR2006/00208	Land Opp 3 Shrewsbury Road, Shifnal	23/05/2006	3	0	3						3				0		0
BR/APP/FUL/07/0910	BR2007/00910	7 Shrewsbury Road, Shifnal	21/12/2007	1	0	1						1				0		0
09/02101/FUL		Land At Hole Farm, Pecknall Lane, Halfway House, Shrewsbury	30/09/2009	1	0	1						1				0		0
09/02275/REM		Land At Lower Newton Farm, Yockleton, Shrewsbury	04/12/2009	1	0	1						1				0		0
09/02371/FUL		The Gables, Cross Houses, Shrewsbury	23/10/2009	2	0	2						2				0		0
09/03094/FUL		Adj TO Lornicera, Marche Lane, Halfway House, Shrewsbury	21/12/2009	2	0	2						2				0		0
10/00564/FUL		Builders Yard, Red Barn Lane, Shrewsbury	22/12/2011	1	0	1						1				0		0

		Planning Application						Years 1-	5: Forecas	ting (as at 3	1/03/2018	)	Years 6	8: Forecas	ting (as at 3	31/03/2018)	Beyond Pla	n Period
Planning Application	Associated References	Address	Date of Decision	Net Dwellings	Net Completions	Net Outstanding	2018/19	2019/20	2020/21	2021/22	2022/23	Total	2023/24	2024/25	2025/26	Total	2026+	Total
10/01008/FUL		Land Adj Daisyfields, Marche Lane, Halfway House, Shrewsbury	06/05/2010	1	0	1						1				0		0
10/03237/OUT		Flax Mill, St Michaels Street, Shrewsbury	05/11/2010	120	0	120			15	38	38	91	29			29		0
10/04564/COU		22 - 24 Frankwell, Shrewsbury	13/12/2010	2	1	1						1				0		0
10/05075/FUL		Yeaton Manor, Yeaton, Baschurch, Shrewsbury	17/01/2011	4	0	4						4				0		0
10/05179/FUL		The Poplars, Great Ness, Shrewsbury	04/03/2011	1	0	1						1				0		0
10/05192/FUL		Wheatley Farm, Battlefield, Shrewsbury	15/02/2011	2	0	2						2				0		0
10/05490/FUL		Bramleys Milford Road, Baschurch, Shrewsbury	17/06/2011	1	0	1						1				0		0
11/00696/FUL		St Davids Presbyterian Church, Belmont Bank, Shrewsbury	03/05/2011	1	0	1						1				0		0
11/00763/FUL		Coton Hill Farm, Corporation Lane, Shrewsbury	21/06/2011	1	0	1						1				0		0
11/01017/FUL		Downton Farm, Upton Magna, Shrewsbury	07/06/2011	13	0	13						13				0		0
11/02564/FUL		Adj To Gains Cottage, Welshpool Road, Bicton	01/09/2011	1	0	1						1				0		0
, , . <del>.</del> .		Heath, Shrewsbury	,,						-				-					
11/02568/FUL		Land At Former Water Tower, Wilcot Avenue, Wilcott, Shrewsbury, Shropshire	13/06/2016	4	0	4						4				0		0
11/05365/FUL		Shrubbery Farm, Hinton, Shrewsbury, SY5 9PZ	26/09/2013	2	1	1						1				0		0
12/00074/FUL		Land Adj 2 Moorland Cottages, Station Road, Baschurch, Shrewsbury	30/05/2013	11	0	11						11				0		0
12/00620/OUT		Land Off Greenfields Recreation Ground, Falstaff Street, Shrewsbury, Shropshire	23/03/2016	15	0	15						15				0		0
12/01210/FUL		Barn At Middle, Shadymoor Farm, Dorrington, Shrewsbury	24/07/2012	1	0	1						1				0		0
12/01278/FUL		Lees Farm, Walcott, Telford, Shropshire, TF6 5ER	30/04/2015	6	0	6						6				0		0
12/01317/FUL		Windy Ridge, Alderton, Nesscliffe, Shrewsbury, Shropshire, SY4 1AP	26/08/2014	2	1	1						1				0		0
12/01959/FUL		Lower House Farm, Off B4386, Yockleton, Shrewsbury, SY5 9PZ	07/03/2013	1	0	1						1				0		0
12/02933/FUL		Land Adj 1 The Cottages, Hopton, Nesscliffe, Shrewsbury, Shropshire	16/07/2014	2	0	2						2				0		0
12/03524/FUL		Land South Of Myrtle Cottage, Ford Heath, Shrewsbury, Shropshire	29/08/2014	1	0	1						1				0		0
12/03671/FUL		Land Adj 1 Quarry View, Cound, Shrewsbury, Shropshire, SY5 6EL	18/02/2014	1	0	1						1				0		0
12/03968/OUT		Land NW Of Dinthill Farm, Ford, Shrewsbury, Shropshire	13/10/2015	1	0	1						1				0		0
12/04567/FUL		Home Farm, Condover, Shrewsbury	20/12/2012	1	0	1						1				0		0
13/00022/OUT		Bromfield, 66 Spring Gardens, Shrewsbury,	16/03/2016	9	0	9						9				0		0
13/00471/REM	09/01627/OUT	Shropshire, SY1 2TE Adj To 94 London Road, Shrewsbury	29/05/2013	1	0	1						1				0		0
	03/0102//001	Ryton Grange, Longnor, Shrewsbury, Shropshire,		_		_												
13/00651/FUL		SY5 7LW	28/02/2014	2	0	2						2				0		0
13/00893/FUL		Sutton Grange, Oteley Road, Shrewsbury, SY2 6QL	09/05/2014	291	116	175	38	38	38	38	23	175				0		0
13/01024/FUL		Fitz Farm, Mytton, Shrewsbury, Shropshire, SY4 3AS	02/09/2015	4	0	4						4				0		0
13/01108/FUL		Land Adj Grafton House, Grafton, Shrewsbury, Shropshire	05/07/2016	3	0	3						3				0		0
13/01170/FUL		1 Orchard Lane, Hanwood, Shrewsbury, Shropshire, SY5 8LE	16/09/2016	1	0	1						1				0		0
13/01632/FUL		Land SW Of Pulverbatch Reservoir, Pulverbatch, Shrewsbury, Shropshire	12/05/2016	1	0	1						1				0		0
13/02067/FUL		The Cock Inn, Hanwood, Shrewsbury, Shropshire, SY5 8LJ	10/09/2014	2	0	2						2				0		0
13/02425/FUL		Land Adjacent The Brewery, Longden Coleham, Shrewsbury, Shropshire	09/06/2016	1	0	1						1				0		0

, pponant i ono		Planning Application						Years 1-	5: Forecast	ting (as at 3	31/03/2018	)	Years 6	- 8: Foreca	sting (as at	31/03/2018)	Beyond Pla	n Period
Planning Application	Associated References	Address	Date of Decision	Net Dwellings	Net Completions	Net Outstanding	2018/19	2019/20	2020/21	2021/22	2022/23	Total	2023/24	2024/25	2025/26	Total	2026+	Total
13/02861/FUL		Old Estate Yeard, Sundorne Castle, Uffington, Shrewsbury	16/09/2013	1	0	1						1				0		0
13/02865/FUL		The Saddlers Inn, Whitecroft Road, Shrewsbury, Shropshire, SY3 7TJ	22/10/2015	1	0	1						1				0		0
13/02902/FUL		The Chapel Well Lane, Nesscliffe, Shrewsbury, SY4	29/04/2015	1	0	1						1				0		0
13/03053/REM	10/03855/OUT	Land At Oakleigh, Eyton Lane, Baschurch, Shrewsbury	25/09/2013	2	0	2						2				0		0
13/03158/FUL		Bings Heath Farm, Bings Heath, Shrewsbury, SY4 4BZ	21/02/2014	1	0	1						1				0		0
13/03309/FUL		Old Bush Inn, 141 Abbey Foregate, Shrewsbury, SY2 6AP	26/01/2016	8	0	8						8				0		0
13/03463/FUL		Outbuildings Adjacent Oaks Cottages, The Oaks, Wrentall, Shrewsbury, Shropshire	07/04/2014	3	0	3						3				0		0
13/03505/FUL		Land Adj. Little Ness Village Hall, Little Ness, Shrewsbury, Shropshire, SY4 2LG	02/10/2014	2	0	2						2				0		0
13/03665/FUL		Lower New House Farm, Newhouse Farm Lane, Church Pulverbatch, Shrewsbury, Shropshire, SY5 8DE	04/06/2014	1	0	1						1				0		0
13/04318/FUL		St. Chads Farm, Nesscliffe, Shrewsbury, SY4 1DG	10/06/2016	2	0	2						2				0		0
13/04429/OUT		Land Off Forton Bank, Montford Bridge, Shrewsbury, Shropshire	24/02/2015	2	0	2						2				0		0
13/04549/FUL		Cottage NW Of Whitton Grange, Westbury, Shrewsbury, Shropshire	08/08/2016	1	0	1						1				0		0
13/04608/FUL		Vashlyn, Woodfield Road, Shrewsbury, Shropshire, SY3 8LU	14/05/2015	5	0	5						5				0		0
13/04651/FUL		Land West Of Berrington Manor, Berrington, Shrewsbury, Shropshire	22/07/2014	1	0	1						1				0		0
13/04654/FUL		The Orchard School, Halfway House, Shrewsbury, Welshpool, Shropshire, SY21 8EW	16/06/2016	1	0	1						1				0		0
13/04666/FUL		Lower Wigmore Farm , Wigmore Lane, Halfway House, Shrewsbury, SY5 9DZ	24/09/2015	1	0	1						1				0		0
13/04790/FUL		Bicton Hall, Bicton Lane, Bicton, Shrewsbury, SY3 8EU	24/04/2015	2	0	2						2				0		0
13/04844/OUT		Land Adj Creden, Oteley Road, Shrewsbury, Shropshire, SY2 6QH	16/07/2014	1	0	1						1				0		0
13/05014/OUT		Proposed Dwelling Adj Laburnum Cottage, Wattlesborough, Shrewsbury, Shropshire	21/11/2014	1	0	1						1				0		0
13/05057/COU		138 Abbey Foregate, Shrewsbury, Shropshire, SY2 6AP	02/11/2015	1	0	1						1						
13/05065/OUT		Land North Of Top Farm, Kinton, Shrewsbury, Shropshire	24/09/2015	1	0	1						1				0		0
13/05124/FUL		Land Opposite Ellesmere Drive, Ellesmere Road, Shrewsbury, Shropshire	29/05/2015	75	55	20	20					20				0		0
14/00155/FUL		Land Adjacent To Condover Fishing Pools, Condover Park, Condover, Shrewsbury, Shropshire	02/04/2015	1	0	1						1				0		0
14/00392/FUL		The Fox Inn, Ryton, Shrewsbury, Shropshire, SY5	24/02/2016	1	0	1						1				0		0
14/00412/FUL		Old Three Pigeons, Nesscliffe, Shrewsbury, SY4 1DB	16/06/2016	2	0	2						2				0		0
14/00582/FUL		Land Adj Chronicle House, Chester Street, Shrewsbury, SY1 2DJ	12/12/2014	11	6	5						5				0		0
14/00694/OUT		Mulberry Field, Great Ness, Shrewsbury, Shropshire	24/09/2015	2	0	2						2				0		0
14/00882/FUL		Gables Farm Bungalow, Uffington, Shrewsbury, Shropshire, SY4 4SE	06/05/2014	0	0	0						0				0		0
14/00973/OUT		Proposed Dwelling Adjacent Lythfield, Annscroft, Shrewsbury, Shropshire	18/02/2015	1	0	1						1				0		0

		Planning Application				_		Years 1-	5: Forecas	ting (as at 3	31/03/2018		Years 6 -	- 8: Forecas	ting (as at 3	31/03/2018)	Beyond Plan	n Period
Planning Application	Associated References	Address	Date of Decision	Net Dwellings	Net Completions	Net Outstanding	2018/19	2019/20	2020/21	2021/22	2022/23	Total	2023/24	2024/25	2025/26	Total	2026+	Total
14/01106/FUL		Land Adj 1 Ruyton Road, Little Ness, Shrewsbury, Shropshire	19/11/2014	1	0	1						1				0		0
14/01187/FUL		Former Stanwardine Methodist Chapel, Stanwardine In The Fields, Baschurch, Ellesmere, Shropshire, SY4 2HA	07/08/2014	1	0	1						1				0		0
14/01313/FUL		White House, Station Road, Dorrington, Shrewsbury, Shropshire, SY5 7LH	09/04/2015	2	0	2						2				0		0
14/01327/OUT		4 Felton Butler Cottages, Nesscliffe, Shrewsbury, Shropshire, SY4 1AS	07/04/2016	1	0	1						1				0		0
14/01384/FUL		Garage Opposite The Rope Walk, Lyth Hill, Shrewsbury, Shropshire	28/07/2014	1	0	1						1				0		0
14/01458/FUL		Hall Farm, Summerhouse Lane, Longden, Shrewsbury, SY5 8HA	08/12/2015	3	0	3						3				0		0
14/01559/FUL		Shalom Melverley, Oswestry, SY10 8PG	18/11/2014	1	0	1						1				0		0
14/01566/OUT		Station Bungalow, Ford, Shrewsbury, SY5 9LG	10/04/2015	1	0	1						1				0		0
14/01589/FUL		Redevelopment Of The Cygnets, Hookagate, Shrewsbury, Shropshire	19/02/2016	6	0	6						6				0		0
14/01945/FUL		Proposed Residential Development Land At Wilcott, Shrewsbury, Shropshire	10/04/2015	2	0	2						2				0		0
14/01946/FUL		North Side Of New Park Street, Shrewsbury, Shropshire	05/07/2016	1	0	1						1				0		0
14/02003/FUL		Land Adjacent To The Old School House, Weston Lullingfields, Shropshire	13/06/2016	1	0	1						1				0		0
14/02116/FUL		Vine Cottage, Uffington, Shrewsbury, SY4 4SN	04/03/2016	1	0	1						1				0		0
14/02230/OUT		Proposed Dwelling South Of The Firs, Exfords Green, Shrewsbury, Shropshire	18/09/2016	1	0	1						1				0		0
14/02265/OUT	14/02265/OUT 16/02743/REM 16/02744/REM 16/02110/REM 18/00800/FUL	Land Off Limes Paddock, Dorrington, Shrewsbury, Shropshire	23/09/2016	3	0	3						3				0		0
14/02286/OUT		Shropshire Stone & Granite, Station Road, Baschurch, Shrewsbury, SY4 2BQ	04/06/2015	50	0	50			12	38		50				0		0
14/02454/OUT		Land Off Station Road, Baschurch, Shropshire	03/12/2015	40	0	40						40				0		0
14/02661/FUL		Manor Farm, Preston Gubbals, Shrewsbury, SY4 3AN	10/12/2014	4	0	4						4				0		0
14/02747/FUL		Proposed Affordable Dwelling At Broom Hill, Wrentnall, Shrewsbury, Shropshire	14/10/2015	1	0	1						1				0		0
14/02779/FUL		Garages At Former Meb Substation, Copthorne Road, Shrewsbury, Shropshire	05/03/2015	1	0	1						1				0		0
14/03071/REM	12/02391/OUT	Proposed Dwelling South Of Hanley House, Hookagate, Shrewsbury, Shropshire	03/09/2014	1	0	1						1				0		0
14/03166/FUL		Land At Ness Strange, Great Ness, Nesscliffe, Shropshire	24/09/2015	1	0	1						1				0		0
14/03225/FUL		Land South Of Cross Houses, Shrewsbury, Shropshire	04/05/2015	2	0	2						2				0		0
14/03357/OUT		Proposed Residential Development Opposite The Crescent, Nesscliffe, Shrewsbury, Shropshire	09/10/2015	43	0	43						43				0		0
14/03421/FUL		Barn At Walford House, Dorrington, Shrewsbury, Shropshire	17/12/2015	1	0	1						1				0		0
14/03475/OUT		Salop Music Centre, St Michaels Street, Shrewsbury, Shropshire, SY1 2DE	25/09/2015	32	0	32						32				0		0
14/03844/REM	13/03534/OUT	Proposed Residential Development South Of Mytton Oak Road, Shrewsbury, Shropshire	11/12/2014	425	230	195	57	57	57	24		195				0		0
14/03858/FUL		Proposed Earth Sheltered Eco Dwelling At Hopton, Nesscliffe, Shrewsbury, Shropshire	02/07/2015	1	0	1						1				0		0

	s with Flaming Fermission as	Planning Application						Years 1	-5: Forecas	ting (as at 3	31/03/2018	)	Years 6	8: Forecas	sting (as at	31/03/2018)	Beyond Pla	an Period
Planning Application	Associated References	Address	Date of Decision	Net Dwellings	Net Completions	Net Outstanding	2018/19	2019/20	2020/21	2021/22	2022/23	Total	2023/24	2024/25	2025/26	Total	2026+	Total
14/04067/FUL		Land Adj Crosshills, Nesscliffe, Shrewsbury, Shropshire	17/06/2016	3	0	3						3				0		0
14/04076/FUL		Proposed Dwelling Adj Tythe House Farm, Ford Heath, Shrewsbury, Shropshire	08/06/2017	1	0	1						1				0		0
14/04172/OUT		Land West Of Hafod, Weston Lullingfield, Shropshire	22/09/2015	1	0	1						1				0		0
14/04383/FUL		Princess House, The Square, Shrewsbury, Shropshire	04/02/2015	50	0	50			25	25		50				0		0
14/04428/OUT		Development Land To The South Of Oteley Road, Shrewsbury, Shropshire	23/06/2015	550	0	550		57	90	90	90	327	90	90	43	223		0
14/04435/FUL		Land To The South Of Hanley House, Hookagate, Shrewsbury, Shropshire	16/11/2015	2	0	2						2				0		0
14/04586/FUL		The Red Barn, 108 Longden Road, Shrewsbury, SY3 7HS	16/06/2016	4	0	4						4				0		0
14/04630/VAR		Windmill Farm, Rowton, Shrewsbury, Shropshire, SY5 9EJ	28/05/2015	3	0	3						3				0		0
14/04662/FUL		Proposed Dwelling Adjacent Silverdale, Stretton Heath, Shrewsbury, Shropshire	14/01/2016	1	0	1						1				0		0
14/04876/OUT		Proposed Dwelling South Of Redhill Cottage, Redhill, Shrewsbury, Shropshire	05/07/2016	1	0	1						1				0		0
14/05204/REM	13/04978/OUT	Land Adjacent Grange Cottage, Holyhead Road, Bicton, Shrewsbury, Shropshire, SY3 8EQ	18/02/2015	1	0	1						1				0		0
14/05301/FUL		Agriculture House, 5 Barker Street, Shrewsbury, Shropshire, SY1 1QJ	05/03/2015	10	0	10						10				0		0
14/05343/FUL		Land West Of Ellesmere Road, Shrewsbury, Shropshire	26/03/2015	147	134	13	13					13				0		0
14/05563/FUL		8 Claremont Bank, Shrewsbury, Shropshire, SY1 1RW	02/03/2015	1	0	1						1				0		0
14/05707/FUL		Land South Of Holyhead Road, Bicton, Shrewsbury, Shropshire	28/04/2015	85	0	85	25	38	22			85				0		0
15/00036/FUL		3/4 & 5 The Square, The Fold, Dorrington, Shrewsbury, Shropshire, SY5 7JF	28/07/2015	-1	0	-1						-1				0		0
15/00155/FUL		The Stables, Limes Paddock, Dorrington, Shrewsbury, Shropshire, SY5 7LF	29/04/2015	1	0	1						1				0		0
15/00156/OUT		Proposed Dwelling East Of The Limes, Limes Paddock, Dorrington, Shrewsbury, Shropshire	07/07/2016	1	0	1						1				0		0
15/00460/OUT		Proposed Dwelling West Of Yew Tree Cottage, Valeswood, Little Ness, Shropshire	07/07/2016	1	0	1						1				0		0
15/00481/FUL		Lawnswood, 7 Condover Park, Condover, Shrewsbury, SY5 7DU	15/04/2015	1	0	1						1				0		0
15/00493/FUL		Development South Of Laburnum Cottage, Prescott Road, Prescott, Baschurch, Shropshire	07/06/2016	2	0	2						2				0		0
15/00538/FUL		Calluna Station Road, Baschurch, Baschurch, Nr Shrewsbury, Shropshire, SY4 2BB	06/06/2016	1	0	1						1				0		0
15/00547/OUT		Proposed Residential Development Opposite 41 Hawthorn Road, Shrewsbury, Shropshire	30/03/2016	2	0	2						2				0		0
15/00586/FUL		Boreatton Hall, Boreatton, Baschurch, Shrewsbury, Shropshire, SY4 2EP	01/07/2015	1	0	1						1				0		0
15/00636/FUL		Mytton Hall, Mytton, Shrewsbury, Shropshire, SY4 1EU	29/04/2015	1	0	1						1				0		0
15/00673/REM	11/03087/OUT	Development Site Off, Shillingston Drive, Berwick Grange, Shrewsbury	25/06/2015	230	154	76	40	36				76				0		0
15/00779/REM	13/03920/OUT	Development Land At Mousecroft Lane/Longden Road, Shrewsbury, Shropshire	26/10/2015	171	83	88	38	38	12			88				0		0
15/00897/FUL	13/02781/FUL	Land to rear 110-112 London Road, Shrewsbury, SY2 6PP	08/03/2016	2	0	2						2				0		0

		Planning Application						Years 1	-5: Forecas	ting (as at 3	31/03/2018		Years 6 -	- 8: Forecast	ting (as at 3	31/03/2018)	Beyond Plan	Period
Planning Application	Associated References		Date of Decision	Net Dwellings	Net Completions	Net Outstanding	2018/19	2019/20	2020/21	2021/22	2022/23	Total	2023/24	2024/25	2025/26	Total	2026+	Total
15/00939/FUL		Proposed Affordable Dwelling SE Of Green Acres, Annscroft, Shrewsbury, Shropshire	30/01/2017	1	0	1						1				0		0
15/01106/FUL		Land Adj 109 Lyth Hill Road, Bayston Hill, Shrewsbury, Shropshire	25/04/2016	1	0	1						1				0		0
15/01107/FUL		Proposed Residential Development To The South Of Cross Lane, Bayston Hill, Shrewsbury, Shropshire	18/03/2016	2	0	2						2				0		0
15/01159/FUL		Quarry View, Harnage, Shrewsbury, Shropshire, SY5 6EL	15/06/2015	1	0	1						1				0		0
15/01188/FUL		33 Grinshill Drive, Shrewsbury, Shropshire, SY2 5JF	12/05/2015	1	0	1						1				0		0
15/01235/OUT		The Chapel, Well Lane, Hopton, Shrewsbury, SY4 1DH	03/05/2016	2	0	2						2				0		0
15/01253/FUL		Land North Of Kinton Grange, Kinton, Shrewsbury, Shropshire	30/09/2015	1	0	1						1				0		0
15/01338/OUT		Stoney Lee, Ford Heath, Shrewsbury, Shropshire, SY5 9GQ	06/07/2016	0	0	0						0				0		0
15/01484/FUL		Barn Conversion Adj Rossall Barn, Bicton, Shrewsbury, Shropshire	18/09/2015	1	0	1						1				0		0
15/01684/OUT		Proposed Residential Development Land To The South Of Annscroft, Shrewsbury, Shropshire	12/08/2016	3	0	3						3				0		0
15/01692/FUL		Rosedale, Wollaston, Shrewsbury, Shropshire, SY5 9DS	21/04/2016	0	0	0						0				0		0
15/01786/FUL		Prospect House, Belle Vue Road, Shrewsbury, Shropshire, SY3 7NR	12/04/2016	34	0	34						34				0		0
15/01868/FUL		Enterprise House, Holywell Street, Shrewsbury, Shropshire, SY2 5DB	27/07/2015	1	0	1						1				0		0
15/01930/OUT		Quarry House, Hopton, Nesscliffe, Shrewsbury, Shropshire, SY4 1DG	16/12/2015	1	0	1						1				0		0
15/02276/FUL		2 The Crescent, Bomere Heath, Shrewsbury, Shropshire, SY4 3PQ	21/06/2016	1	0	1						1				0		0
15/02282/FUL		Stable North Of The Hollies, Weston Lullingfields, Shropshire	07/06/2016	1	0	1						1				0		0
15/02305/FUL		Outbuilding North Of The Hollies, Weston Lullingfields, Shropshire	08/06/2016	1	0	1						1				0		0
15/02435/FUL		Land Adj. Caradoc House, 155 Abbey Foregate, Shrewsbury, Shropshire, SY2 6AP	16/03/2016	2	0	2						2				0		0
15/02536/FUL		36 Castle Street, Shrewsbury, Shropshire, SY1 2BW	02/10/2015	5	0	5						5				0		0
15/02680/FUL		69 Castle Foregate, Shrewsbury, Shropshire, SY1 2EJ	23/02/2016	3	0	3						3				0		0
15/03037/FUL		The Orchard, 79 Monkmoor Road, Shrewsbury, Shropshire, SY2 5AT	16/10/2015	1	0	1						1				0		0
15/03231/FUL		The Stables, Leighton, Shropshire	20/10/2015	2	0	2						2				0		0
15/03481/FUL		Home Farm, Pulverbatch, Shrewsbury, Shropshire, SY5 8DS	12/11/2015	1	0	1						1				0		0
15/03628/REM	14/00540/OUT	Development Land Adjacent The Old Shop, Halfway House, Shrewsbury, Shropshire	19/10/2015	2	0	2						2				0		0
15/03651/FUL		Workshop North East Of The Rope Walk, Lyth Hill, Shrewsbury, Shropshire	19/02/2016	1	0	1						1				0		0
15/03653/FUL		Merrington Grange, 9 Merrington, Shrewsbury, SY4 3QJ	30/11/2015	1	0	1						1				0		0
15/03766/FUL		1 Sabrina Court, Longden Coleham, Shrewsbury, Shropshire, SY3 7EL	01/02/2016	3	0	3						3				0		0
15/03894/FUL		Land Off Telford Way, Opposite Footbridge, Telford Way, Shrewsbury, Shropshire	18/01/2016	0	0	0						0				0		0
15/03919/FUL		8-16 Castle Foregate, Shrewsbury, Shropshire, SY1 2EE	24/06/2016	1	0	1						1				0		0
15/04118/REM	14/00823/OUT	Land To The Rear Of 21 Hanley Lane, Bayston Hill, Shrewsbury, Shropshire, SY3 OJN	04/02/2016	13	9	4						4				0		0

		Planning Application						Years 1-	5: Forecas	ting (as at 3	1/03/2018	)	Years 6	- 8: Forecas	ting (as at 3	31/03/2018)	Beyond Pla	n Period
Planning Application	Associated References	Address	Date of Decision	Net Dwellings	Net Completions	Net Outstanding	2018/19	2019/20	2020/21	2021/22	2022/23	Total	2023/24	2024/25	2025/26	Total	2026+	Total
15/04119/REM	13/04967/OUT	Development West Of Caradoc View, Hanwood, Shrewsbury, Shropshire	15/03/2016	20	0	20						20				0		0
15/04192/FUL		6 Crowmere Road, Shrewsbury, Shropshire, SY2 5HS	17/11/2015	1	0	1						1				0		0
15/04206/FUL		New Dwelling To Rear Of 98 London Road, London Road, Shrewsbury, Shropshire	13/04/2016	1	0	1						1				0		0
15/04310/FUL		Proposed Barn Conversion Adjacent Holly Bush Cottage, Shoothill, Ford, Shrewsbury, Shropshire	13/06/2016	1	0	1						1				0		0
15/04542/FUL		Land South West Of Longden Common, Shrewsbury, Shropshire	30/01/2017	1	0	1						1				0		0
15/04590/FUL		Tankerville Arms, Shrewsbury Road, Longden, Shrewsbury, SY5 8EX	07/06/2016	4	0	4						4				0		0
15/04627/REM	14/00743/OUT	Proposed Residential Development West Of Bryn Road, The Mount, Shrewsbury, Shropshire	17/03/2016	20	0	20						20				0		0
15/04691/FUL		Land At Home Farm, Ebrey Wood, Astley, Shropshire	01/08/2016	1	0	1						1				0		0
15/04703/FUL		Hilley Farm, Pentre, Shrewsbury, Shropshire, SY4	01/09/2016	3	0	3						3				0		0
15/04704/FUL		Hilley Farm, Pentre, Shrewsbury, Shropshire, SY4	22/09/2016	2	0	2						2				0		0
15/04731/FUL		Land West Of 18 The Mount, Shrewsbury, Shropshire	23/06/2016	1	0	1						1				0		0
15/04916/FUL		Buildings At Albion Hayes Farm, Bomere Heath, Shrewsbury, Shropshire	13/06/2016	2	0	2						2				0		0
15/05284/REM	14/03549/OUT	Proposed Dwelling, South Of Pen-Y-Pont, Hookagate, Shrewsbury, Shropshire	05/02/2016	1	0	1						1				0		0
15/05292/FUL		Albrightlee House, Albrightlee, Shrewsbury, Shropshire, SY4 4EE	07/06/2016	1	0	1						1				0		0
15/05337/OUT		Land To The West Of Battlefield Road, Shrewsbury, Shropshire	08/09/2016	100	0	100			25	38	37	100				0		0
15/05364/FUL		Proposed Dwelling North Of Myrtle Bank, Exfords Green, Shrewsbury, Shropshire, SY5 8HQ	16/03/2016	1	0	1						1				0		0
15/05389/FUL		Proposed Dwelling To The North Of Ridgebourne Road, Shrewsbury, Shropshire	17/06/2016	1	0	1						1				0		0
15/05501/REM	14/01819/OUT	Development Land North Of A458, Ford, Shrewsbury, Shropshire	24/09/2015	25	0	25						25				0		0
15/05530/FUL		Proposed Dwelling At Former Shelton Hospital, Welshpool Road, Bicton Heath, Shrewsbury, Shropshire, SY3 8DN	13/09/2016	1	0	1						1				0		0
16/00143/FUL		Barn To The North East Of Manor Farm, Preston Gubbals, Shrewsbury, Shropshire	27/07/2016	2	0	2						2				0		0
16/00185/FUL		Land Adj. 6 Corndon Drive, Shrewsbury, Shropshire	03/06/2016	1	0	1						1				0		0
16/00188/REM	14/02406/OUT	Land South Of Holcroft Way, Cross Houses, Shrewsbury, Shropshire	08/06/2016	40	0	40						40				0		0
16/00189/REM	15/00539/OUT	Land Adj. To Holcroft Way, Cross Houses, Shrewsbury, Shropshire	16/09/2015	30	0	30						30				0		0
16/00314/REM	13/01193/OUT	Kingston House, Forton Bank, Montford Bridge, Shrewsbury, Shropshire, SY4 1ER	04/04/2016	1	0	1						1				0		0
16/00327/REM	14/03619/OUT	Proposed Dwellings At Wilcot, Kinton, Shrewsbury, Shropshire	09/09/2016	2	0	2						2				0		0
16/00434/FUL		23A Wyle Cop, Shrewsbury, Shropshire, SY1 1XB	22/03/2016	1	0	1						1				0		0
16/00462/REM	15/02396/OUT	Proposed Dwelling South Of Lythfield, Annscroft, Shrewsbury, Shropshire, SY5 8AN	03/06/2016	1	0	1						1				0		0
16/00476/OUT		Land West Of Lesley Owen Way, Shrewsbury, Shropshire	22/02/2018	40	0	40						40				0		0
16/00513/FUL		Fitz Manor, Fitz, Shrewsbury, Shropshire, SY4 3AS	08/04/2016	1	0	1						1				0		0

		Planning Application						Years 1	-5: Forecas	ting (as at 3	1/03/2018	3)	Years 6	8: Forecas	ting (as at 3	31/03/2018)	Beyond Pla	n Period
Planning Application	Associated References	Address	Date of Decision	Net Dwellings	Net Completions	Net Outstanding	2018/19	2019/20	2020/21	2021/22	2022/23	Total	2023/24	2024/25	2025/26	Total	2026+	Total
16/00544/FUL		Fir Tree Day Nursery 281 Monkmoor Road, Shrewsbury, Shropshire, SY2 5TF	17/06/2016	8	0	8						8				0		0
16/00670/REM	12/00821/OUT	Proposed Development Land West Of Nesscliffe Hotel, Nesscliffe, Shrewsbury, Shropshire	26/05/2017	10	0	10						10				0		0
16/00706/FUL		107 Rowton Road, Shrewsbury, Shropshire, SY2 6JA	24/06/2016	1	0	1						1				0		0
16/00709/REM	14/00629/OUT	Proposed Dwelling Adj Lower Wigmore Farm, Wigmore Lane, Wattlesborough Heath, Shrewsbury, Shropshire	23/05/2016	1	0	1						1				0		0
16/00714/FUL		Lower Trefnant Farm, Winnington, Halfway House, Shrewsbury, Shropshire, SY5 9DL	24/05/2017	2	0	2						2				0		0
16/00725/FUL		Mytton Mill, Forton Heath, Montford Bridge, Shrewsbury, SY4 1HA	28/02/2017	12	0	12						12				0		0
16/00818/FUL		The Haughmond, Pelham Road, Upton Magna, Shrewsbury, SY4 4TZ	10/05/2016	1	0	1						1				0		0
16/00831/FUL		15 Hills Lane, Shrewsbury, Shropshire, SY1 1QU	20/05/2016	-1	0	-1						-1				0		0
16/01008/REM	14/02138/OUT	Proposed Residential Development, East Of Welbatch Farm, Hookagate, Shrewsbury, Shropshire	03/06/2016	2	0	2						2				0		0
16/01009/REM	14/03486/OUT	Development Land Adj The Old School, Cardeston, Shrewsbury, Shropshire	18/11/2016	1	0	1						1				0		0
16/01016/REM	13/02694/OUT	2 South View, Betley Lane, Bayston Hill, Shrewsbury, Shropshire, SY3 OHG	30/11/2016	1	0	1						1				0		0
16/01122/REM	14/00188/OUT	Land At Jubilee Farm, Church Road, Dorrington, Shrewsbury, SY5 7JL	07/10/2016	1	0	1						1				0		0
16/01123/REM	14/00188/OUT 17/05205/FUL	Land At Jubilee Farm, Church Road, Dorrington, Shrewsbury, SY5 7JL	30/03/2015	1	0	1						1				0		0
16/01137/FUL		Proposed Affordable Dwelling South Of Lawnswood, Wattlesborough, Halfway House, Shrewsbury, Shropshire	05/10/2016	1	0	1						1				0		0
16/01230/FUL		Land To The East Of Lyons Lane, Condover, Shrewsbury, Shropshire	08/09/2016	1	0	1						1				0		0
16/01296/FUL		Land North Of The Old Smithy, Shepherds Lane, Bicton Heath, Shrewsbury, Shropshire	17/06/2016	1	0	1						1				0		0
16/01299/FUL		117 Wenlock Road, Shrewsbury, Shropshire, SY2 6JX	16/06/2016	1	0	1						1				0		0
16/01320/REM	14/01728/OUT	Development Land North Of Holyhead Road, Montford Bridge, Shrewsbury, Shropshire	29/06/2016	1	0	1						1				0		0
16/01359/REM	14/01728/OUT	Development Land North Of Holyhead Road, Montford Bridge, Shrewsbury, Shropshire	29/06/2016	1	0	1						1				0		0
16/01360/REM	14/01728/OUT	Development Land North Of Holyhead Road, Montford Bridge, Shrewsbury, Shropshire	29/06/2016	1	0	1						1				0		0
16/01361/REM	14/01728/OUT	Development Land North Of Holyhead Road, Montford Bridge, Shrewsbury, Shropshire	29/06/2016	1	0	1						1				0		0
16/01362/REM	14/01728/OUT	Development Land North Of Holyhead Road, Montford Bridge, Shrewsbury, Shropshire	29/06/2016	1	0	1						1				0		0
16/01383/FUL		Land Adj. 1B Racecourse Avenue, Shrewsbury, Shropshire	17/06/2016	1	0	1						1				0		0
16/01418/FUL		Former Chapel At Shelton Hospital, Welshpool Road, Bicton Heath, Shrewsbury, Shropshire	03/06/2016	4	0	4						4				0		0
16/01437/REM	14/01875/OUT	South Of The Squirrels, Ford, Shrewsbury, Shropshire	07/10/2016	1	0	1						1				0		0
16/01477/FUL		Proposed Dwelling West Of The White House, Station Road, Dorrington, Shrewsbury, Shropshire	02/08/2016	1	0	1						1				0		0
16/01487/FUL		Rowton Bank Cottage, Rowton, Halfway House, Shrewsbury, Shropshire, SY5 9EN	02/06/2016	-1	0	-1						-1				0		0
16/01543/FUL		Leasowes Farm, Cressage, Shrewsbury, Shropshire, SY5 6AF	28/06/2016	1	0	1						1				0		0

		Planning Application						Years 1-	5: Forecas	ting (as at 3	31/03/2018		Years 6	8: Forecas	ting (as at 3	31/03/2018)	Beyond Pla	n Period
Planning Application	Associated References		Date of Decision	Net Dwellings	Net Completions	Net Outstanding	2018/19	2019/20	2020/21	2021/22	2022/23	Total	2023/24	2024/25	2025/26	Total	2026+	Total
16/01651/OUT		Proposed Residential Development Land Off Washford Road, Shrewsbury, Shropshire	24/10/2016	7	0	7						7				0		0
16/01747/REM	14/04174/OUT	Land Rear Of Medley Vale, Prescott Road, Prescott, Baschurch, Shropshire	18/09/2015	40	17	23						23				0		0
16/01752/FUL		18-20 Castle Street, Shrewsbury, Shropshire, SY1 2AZ	19/09/2016	3	0	3						3				0		0
16/01763/REM	13/02241/OUT	50 Roman Road, Shrewsbury, SY3 9AS	18/10/2016	1	0	1						1				0		0
16/01808/REM	15/01330/OUT	Land East Of Green Meadow, Little Ness, Shrewsbury, Shropshire	26/07/2016	1	0	1						1				0		0
16/01827/REM	13/03841/OUT	Land Opposite The Rowans, Mytton, Shrewsbury, Shropshire	23/12/2016	3	0	3						3				0		0
16/01845/REM	14/03132/OUT	Proposed Residential Development North Of Limes Paddock, Dorrington, Shrewsbury, Shropshire	03/11/2016	5	0	5						5				0		0
16/01849/FUL		Rear Of Manor Farm, Preston Gubbals, Shrewsbury, Shropshire, SY4 3AN	10/08/2016	0	0	0						0				0		0
16/01854/REM	14/04672/OUT	Kinton House, Kinton, Nesscliffe, Shrewsbury, SY4 1AZ	28/10/2016	1	0	1						1				0		0
16/01988/OUT		9 Arden Close, Shrewsbury, Shropshire, SY2 5YP	04/10/2016	1	0	1						1				0		0
16/02032/OUT		Proposed Dwelling North Of 18 Valeswood, Little Ness, Shropshire	23/09/2016	1	0	1						1				0		0
16/02121/FUL		Proposed Dwelling North Of 24 Ditherington Road, Shrewsbury, Shropshire	27/06/2016	1	0	1						1				0		0
16/02251/FUL		The Methodist Chapel, Newtown, Baschurch, Shrewsbury, Shropshire, SY4 2AZ	29/06/2016	2	0	2						2				0		0
16/02308/FUL		Land To The East Of Racecourse Lane, Shrewsbury, Shropshire	04/08/2016	1	0	1						1				0		0
16/02312/FUL		9 - 10 Castle Gates, Shrewsbury, Shropshire, SY1 2AE	07/10/2016	1	0	1						1				0		0
16/02343/FUL		Land East Of Shamrock Cottage, Cross Lane, Bayston Hill, Shrewsbury, Shropshire	12/08/2016	1	0	1						1				0		0
16/02361/REM	14/03070/OUT	Land At Wilcott, Shrewsbury, Shropshire	01/11/2016	2	0	2						2				0		0
16/02448/REM 16/02449/REM 16/02450/REM 16/02451/REM	14/01649/OUT	Development Adj Jubilee Gardens, Westbury, Shrewsbury, Shropshire	30/03/2017	4	0	4						4				0		0
16/02481/FUL		Thohebro Court, Longden Road, Longden, Shrewsbury, Shropshire, SY5 8EX	16/08/2016	1	0	1						1				0		0
16/02618/FUL		Land At Weeping Cross South Of Oteley Road, Shrewsbury, Shropshire	19/12/2016	159	0	159	8	38	38	38	37	159				0		0
16/02636/FUL		Oteley Island, Oteley Road, Shrewsbury, Shropshire, SY2 6QP	07/09/2016	1	0	1						1				0		0
16/02684/FUL		Land At 67 Mytton Oak Road, Shrewsbury, SY3 8UQ	15/12/2016	9	0	9						9				0		0
16/02832/FUL	14/02796/FUL	Derelict Garages Off Havelock Road, Shrewsbury, Shropshire	16/09/2016	1	0	1						1				0		0
16/02894/FUL		Land NW Of Montford Bridge, Montford, Shrewsbury, Shropshire	07/03/2017	7	0	7						7				0		0
16/02898/FUL		23 - 25 Chester Street, Shrewsbury, Shropshire, SY1 1NX	10/02/2017	3	0	3						3				0		0
16/02931/FUL		Land Adj Manor Field, Uffington, Shrewsbury, Shropshire	25/08/2016	1	0	1						1				0		0
16/02961/FUL		Barn Opposite Fenemere Manor, Milford Road, Baschurch, Shropshire, SY4 2JG	13/09/2016	1	0	1						1				0		0
16/03100/REM	14/04876/OUT	Proposed Dwelling South Of Redhill Cottage, Redhill, Shrewsbury, Shropshire	21/12/2016	1	0	1						1				0		0
16/03210/FUL		Land To The South Of Cross Houses, Shrewsbury, Shropshire	22/06/2017	2	0	2						2				0		0
16/03221/FUL		Barns At Winnington Lodge Farm, Winnington, Westbury, Shropshire	20/02/2017	2	0	2						2				0		0

	s with Flamming Fermission as	Planning Application						Years 1	-5: Forecas	ting (as at	31/03/2018	)	Years 6	- 8: Forecas	ting (as at 3	31/03/2018)	Beyond Pla	n Period
Planning Application	Associated References	Address	Date of Decision	Net Dwellings	Net Completions	Net Outstanding	2018/19	2019/20	2020/21	2021/22	2022/23	Total	2023/24	2024/25	2025/26	Total	2026+	Total
16/03237/FUL		Proposed Dwelling South Of Lythfield, Annscroft, Shrewsbury, Shropshire, SY5 8AN	17/11/2016	1	0	1						1				0		0
16/03278/FUL		Stapleton Grange, Longden, Shrewsbury, Shropshire, SY5 8HF	21/12/2016	1	0	1						1				0		0
16/03289/FUL		Land North Of Mayfield Close, Shrewsbury, Shropshire	18/01/2017	16	0	16						16				0		0
16/03312/OUT		Land North Of The Red Lion, Longden Common, Shrewsbury, Shropshire	28/09/2016	2	0	2						2				0		0
16/03347/FUL		Tankerville Arms, Shrewsbury Road, Longden, Shrewsbury, SY5 8EX	21/10/2016	1	0	1						1				0		0
16/03366/FUL		35A Windsor Place, Off Castle Street, Shrewsbury, Shropshire, SY1 2BW	23/09/2016	1	0	1						1				0		0
16/03399/REM	14/02026/OUT	Land Adjacent Hill View, Little Ness, Shrewsbury, Shropshire	23/11/2016	3	0	3						3				0		0
16/03413/REM	13/04757/OUT	Development Land Opposite The Crescent, Nesscliffe, Shrewsbury, Shropshire	15/02/2016	24	0	24						24				0		0
16/03436/FUL		Land North East Of Vine Cottage, Uffington, Shrewsbury, Shropshire	27/09/2016	1	0	1						1				0		0
16/03480/FUL		Proposed Dwelling South Of Condover House, Condover, Shrewsbury, Shropshire	08/12/2016	1	0	1						1				0		0
16/03488/REM	14/03338/OUT	Land West Of Mulberry House, Great Ryton, Shrewsbury, Shropshire, SY5 7LW	13/10/2017	2	0	2						2				0		0
16/03505/FUL		Proposed Dwelling And Beauty Salon, Land Adj To 6 Holyhead Road, Nesscliffe, Shrewsbury, Shropshire	01/11/2016	1	0	1						1				0		0
16/03635/FUL		Land Between 117 & 125 Wenlock Road, Shrewsbury, Shropshire	03/11/2016	4	0	4						4				0		0
16/03659/FUL		Holland Broadbridge Agriculture House, 5 Barker Street, Shrewsbury, SY1 1QJ	27/02/2017	10	0	10						10				0		0
16/03825/FUL		Oak Cottage, Hanwood Road, Shrewsbury, Shropshire, SY5 8NT	05/12/2016	2	0	2						2				0		0
16/03879/FUL		Proposed Affordable Dwelling, Westbury, Shrewsbury, Shropshire	14/12/2017	1	0	1						1				0		0
16/03937/FUL		15 Castle Street, Shrewsbury, SY1 2BB	24/10/2016	3	0	3						3				0		0
16/03945/OUT		New Dwelling Plot 1 At Hunkington Nurseries, Walford Heath, Shrewsbury, Shropshire	28/10/2016	1	0	1						1				0		0
16/03946/OUT		New Dwelling Plot 2 At Hunkington Nurseries, Walford Heath, Shrewsbury, Shropshire, SY4 2HT	28/10/2016	1	0	1						1				0		0
16/03975/FUL		Proposed Dwelling South Of Hollies Farm, 16 Valeswood, Little Ness, Shropshire	07/02/2017	1	0	1						1				0		0
16/03987/FUL		Goosehill, Bowbrook, Shrewsbury, Shropshire, SY5 8PG	05/01/2017	2	0	2						2				0		0
16/04075/VAR	13/03667/FUL	Wilcot House, Wilcott, Shrewsbury, Shropshire, SY4 1BJ	13/12/2013	1	0	1						1				0		0
16/04126/FUL		Barn At Walford House, Dorrington, Shrewsbury, Shropshire	24/11/2016	1	0	1						1				0		0
16/04146/FUL		Proposed Dwelling East Of Little Ness Village Hall, Little Ness, Shrewsbury, Shropshire	14/12/2016	1	0	1						1				0		0
16/04169/REM	14/05719/OUT 17/04540/FUL	Proposed Dwelling To The South Of Little Ness, Shrewsbury, Shropshire	22/12/2016	1	0	1						1				0		0
16/04203/REM 17/03436/REM	14/00391/OUT	Development Land Adj Highfield, Orchard Lane, Hanwood, Shrewsbury, Shropshire	27/01/2017 15/09/2017	2	0	2						2				0		0
16/04211/FUL		The Garret, 15C Swan Hill, Shrewsbury, SY1 1NL	01/11/2016	-1	0	-1						-1				0		0
16/04228/OUT		Former Copthorne Barracks, Copthorne Road, Shrewsbury, Shropshire, SY3 8LZ	21/12/2017	216	0	216		15	38	57	57	167	49			49		0
16/04232/REM	14/03426/OUT	Proposed Dwelling West Of Ryton Villa Court, Little Ryton, Shrewsbury, Shropshire	31/10/2016	1	0	1						1				0		0

		Planning Application						Years 1-	5: Forecas	ting (as at 3	31/03/2018		Years 6	- 8: Forecas	ting (as at 3	31/03/2018)	Beyond Pla	n Period
Planning Application	Associated References	Address	Date of Decision	Net Dwellings	Net Completions	Net Outstanding	2018/19	2019/20	2020/21	2021/22	2022/23	Total	2023/24	2024/25	2025/26	Total	2026+	Total
16/04233/OUT		Land South Of Mytton, Shrewsbury, Shropshire	09/01/2017	2	0	2						2				0		0
16/04328/FUL		Westside Workshops, Welshpool Road, Bicton Heath, Shrewsbury, Shropshire, SY3 8HA	04/04/2017	2	0	2						2				0		0
16/04348/FUL		Land West Of Betley Lane, Bayston Hill, Shrewsbury, Shropshire	25/11/2016	1	0	1						1				0		0
16/04590/FUL		Land At 117/125 Wenlock Road, Shrewsbury, Shropshire	24/11/2017	32	0	32						32				0		0
16/04591/FUL		Land And Barn At Betton Abbots Farm, Betton Abbots, Shrewsbury, Shropshire	02/02/2017	2	0	2						2				0		0
16/04693/FUL		Land North Of West View Main Road, Dorrington, Shrewsbury, Shropshire	16/06/2017	2	0	2						2				0		0
16/04720/REM	13/00847/OUT	Site Opposite Walford Heath Nurseries, Walford Heath, Shrewsbury, Shropshire	08/12/2016	4	0	4						4				0		0
16/04722/FUL		Prospect House, Belle Vue Road, Shrewsbury, Shropshire, SY3 7NR	06/07/2017	3	0	3						3				0		0
16/04743/FUL		1 Mill Cottages, Hanwood, Shrewsbury, Shropshire, SY5 8NA	27/01/2017	1	0	1						1				0		0
16/04780/FUL		18-20 Castle Street, Shrewsbury, Shropshire, SY1 2AZ	12/01/2017	1	0	1						1				0		0
16/04883/FUL		Radbrook Hall Court, Radbrook Road, Shrewsbury, Shropshire	06/09/2017	10	0	10						10				0		0
16/04969/FUL		Land East Of The Wheat House, Ryton, Dorrington, Shropshire	25/09/2017	1	0	1						1				0		0
16/05007/FUL		Outbuilding At Saltbox Cottage, Forton Heath, Shrewsbury, Shropshire	23/01/2017	1	0	1						1				0		0
16/05157/REM	16/02107/OUT	Land Adjacent 5 Robin Close, Shrewsbury, Shropshire	21/12/2016	1	0	1						1				0		0
16/05179/FUL		Land To The North Of Copthorne Road, Shrewsbury, Shropshire	05/05/2017	1	0	1						1				0		0
16/05214/REM	14/03544/OUT	Land At The Shrewsbury Club, Sundorne Road, Shrewsbury, Shropshire	14/02/2017	20	0	20						20				0		0
16/05264/FUL		The Rowans, 46 Upper Road, Shrewsbury, SY3 9JQ	16/02/2017	1	0	1						1				0		0
16/05311/REM	14/03072/OUT 17/04693/FUL	Land At Weston Common, Weston Lullingfields, Shropshire	17/05/2017	4	0	4						4				0		0
16/05383/FUL		Barns At Bridge Farm, Uffington, Shrewsbury, Shropshire, SY4 4ST	19/01/2017	1	0	1						1				0		0
16/05413/REM	13/00464/OUT 16/05413/REM	Land Adj Oaklands, Holyhead Road, Montford Bridge, Shrewsbury, Shropshire	22/02/2017	5	0	5						5				0		0
16/05445/FUL		Land North Of Fairholme, Mytton Park, Shrewsbury, Shropshire	06/02/2017	1	0	1						1				0		0
16/05548/FUL		Marycourt, 10 Kennedy Road, Shrewsbury, Shropshire, SY3 7AD	13/02/2017	1	0	1						1				0		0
16/05558/FUL		Land Adj 1 Ruyton Road, Little Ness, Shrewsbury, Shropshire	06/03/2017	1	0	1						1				0		0
16/05637/OUT		Land West Of Home Farm, Little Ness, Shrewsbury, Shropshire	21/02/2017	3	0	3						3				0		0
16/05797/FUL		Former Shelton Hospital, Welshpool Road, Bicton Heath, Shrewsbury, Shropshire	02/05/2017	12	0	12						12				0		0
16/05818/FUL		Proposed Residential Development South Of Laburnum Cottage, Prescott Road, Prescott, Baschurch, Shropshire	02/02/2017	2	0	2						2				0		0
16/05819/OUT		Land Adj Harry Hotspur, Harlescott Lane, Shrewsbury, Shropshire	18/05/2017	3	0	3						3				0		0
17/00081/FUL		Land Adj. 34 Dale Road, Shrewsbury, SY2 5TE	17/03/2017	1	0	1		<del>                                     </del>	-			1	+			0		0
17/00130/FUL		Land North Of The Cottage, Lower Common, Longden, Shropshire	17/05/2017	2	0	2						2				0		0
17/00196/COU		5 Claremont Bank, Shrewsbury, SY1 1RW	24/03/2017	1	0	1						1				0		0

	_	Planning Application						Years 1-	5: Forecas	ting (as at 3	31/03/2018	)	Years 6	- 8: Forecas	ting (as at	31/03/2018)	Beyond Pla	n Period
Planning Application	Associated References	Address	Date of Decision	Net Dwellings	Net Completions	Net Outstanding	2018/19	2019/20	2020/21	2021/22	2022/23	Total	2023/24	2024/25	2025/26	Total	2026+	Total
17/00207/FUL		Westley House Farm, Hem Lane, Westley, Minsterley, Shrewsbury, Shropshire, SY5 OAL	14/03/2017	1	0	1						1				0		0
17/00282/FUL		Proposed Residential Development Land Adj Crosshills, Nesscliffe, Shrewsbury, Shropshire	27/06/2017	3	0	3						3				0		0
17/00324/FUL		39 St Johns Hill, Shrewsbury, Shropshire, SY1 1JQ	26/04/2017	3	0	3						3				0		0
17/00415/FUL		101 Underdale Road, Shrewsbury, SY2 5EF	29/03/2017	0	0	0						0				0		0
17/00531/REM	14/03386/OUT	Land East Of The White House, Exfords Green, Shrewsbury, Shropshire	11/07/2017	1	0	1						1				0		0
17/00558/REM		Land North Of The Red Lion, Longden Common, Shrewsbury, Shropshire	19/06/2017	1	0	1						1				0		0
17/00576/REM	14/03195/OUT	Land Adj Talwern Cottage, Weston Lullingfields, Shropshire	29/06/2017	5	0	5						5				0		0
17/00700/FUL		Proposed Dwelling West Of The White House, Exfords Green, Shrewsbury, Shropshire	14/09/2017	1	0	1						1				0		0
17/00768/REM	14/04110/OUT	Land To West Of Shrewsbury Road, Bomere Heath, Shrewsbury, Shropshire	26/05/2017	34	0	34						34				0		0
17/00803/OUT		Land South Of 166 Abbey Foregate, Shrewsbury, Shropshire	29/09/2017	1	0	1						1				0		0
17/00821/REM	15/00491/OUT	Radbrook Centre Radbrook Road, Shrewsbury, Shropshire, SY3 9BJ	11/09/2017	104	0	104			38	38	28	104				0		0
17/00822/REM	15/00490/OUT	Radbrook Campus, College Gardens, Shrewsbury, Shropshire	11/09/2017	22	0	22						22				0		0
17/00862/OUT		Proposed Residential Development Land North Of Pyepit Cottages, Condover, Shrewsbury, Shropshire	20/04/2017	2	0	2						2				0		0
17/00863/OUT		Proposed Residential Development Land, Condover, Shrewsbury, Shropshire	26/05/2017	5	0	5						5				0		0
17/00877/COU		Plas Newydd, 34 Hereford Road, Belle Vue, Shrewsbury, SY3 7RD	21/04/2017	1	0	1						1				0		0
17/00878/FUL		Land East Of 62 Middlegate, Shrewsbury, Shropshire	20/04/2017	1	0	1						1				0		0
17/00889/REM	15/04215/OUT	Greenfields Nurseries, Ellesmere Road, Shrewsbury, Shropshire, SY1 3PA	05/05/2017	9	0	9						9				0		0
17/00898/FUL		9 Roushill, Shrewsbury, SY1 1PQ	11/05/2017	2	0	2						2				0		0
17/00908/FUL		Proposed Dwelling SW Of Fieldside Guesthouse, London Road, Shrewsbury, Shropshire	05/06/2017	1	0	1						1				0		0
17/01010/FUL		The Shrubbery, 35 Hereford Road, Belle Vue, SY3	14/08/2017	1	0	1						1				0		0
17/01022/OUT		Development Plot, Sharpstones Lane, Bayston Hill, Shrewsbury, Shropshire	23/06/2017	1	0	1						1				0		0
17/01108/FUL		Proposed Dwelling, Warehouse, Longner Street, Shrewsbury, Shropshire, SY3 8QS	25/08/2017	1	0	1						1				0		0
17/01120/FUL	13/02072/FUL	The Red Lion Inn, 32 Shrewsbury Road, Bomere Heath, Shrewsbury, SY4 3PD	26/05/2017	5	0	5						5				0		0
17/01181/FUL		Residential Development Site, Land Off Falkland Road, Dorrington, Shrewsbury, Shropshire, SY5 7DX	19/06/2017	2	0	2						2				0		0
17/01231/FUL		Kempsfield Primrose Drive, Shrewsbury, SY3 7TP	10/05/2017	1	0	1						1				0		0
17/01234/FUL		58-59 St Michaels Street, Shrewsbury, SY1 2HA	14/05/2017	-10	0	-10						-10				0		0
17/01320/FUL		Land Off Limes Paddock, Dorrington, Shrewsbury, Shropshire	01/08/2017	1	0	1						1				0		0
17/01433/FUL		Priory House, Priory Road, Shrewsbury, Shropshire, SY1 1RU	21/06/2017	6	0	6						6				0		0
17/01559/FUL		Salop Leisure Ltd, Emstrey Bank, Atcham, Shrewsbury, SY5 6QS	25/08/2017	0	0	0						0				0		0

''	s with Flaming Fermission as	Planning Application						Years 1-	5: Forecast	ting (as at 3	1/03/2018	)	Years 6	- 8: Forecas	sting (as at	31/03/2018)	Beyond Pla	n Period
Planning Application	Associated References	Address	Date of Decision	Net Dwellings	Net Completions	Net Outstanding	2018/19	2019/20	2020/21	2021/22	2022/23	Total	2023/24	2024/25	2025/26	Total	2026+	Total
17/01560/REM	14/02804/OUT	162A Ellesmere Road, Shrewsbury, Shropshire, SY1 2RQ	08/06/2017	1	0	1						1				0		0
17/01574/REM	16/04092/OUT	Proposed Dwelling West Of Greenwood Meadow, Hanwood, Shrewsbury, Shropshire	26/06/2017	1	0	1						1				0		0
17/01646/REM	14/04154/OUT	Baxters Farm, Eaton Constantine, Shrewsbury, SY5 6SF	06/10/2017	1	0	1						1				0		0
17/01742/FUL		84 Belle Vue Road, Shrewsbury, SY3 7NH	25/07/2017	1	0	1						1				0		0
17/01779/FUL		Marcheville, Marche Lane, Halfway House, Shrewsbury, SY5 9DE	28/09/2017	1	0	1						1				0		0
17/01796/FUL		Meole Brace Hall, Church Road, Shrewsbury, SY3 9HF	16/03/2018	1	0	1						1				0		0
17/01807/FUL		North West Of 21 Merlin Road, Shrewsbury, Shropshire	22/06/2017	1	0	1						1				0		0
17/01851/FUL		South Of Westside, Welshpool Road, Bicton Heath, Shrewsbury, Shropshire	28/06/2017	1	0	1						1				0		0
17/01858/FUL		South Of Westside, Welshpool Road, Bicton Heath, Shrewsbury, Shropshire	28/06/2017	2	0	2						2				0		0
17/01918/FUL		Land Adj 109 Lyth Hill Road, Bayston Hill, Shrewsbury, Shropshire	28/07/2017	1	0	1						1				0		0
17/01920/FUL		Proposed Dwelling To The South Of Stapleton, Shrewsbury, Shropshire	01/02/2018	1	0	1						1				0		0
17/01942/FUL		Adj 84 Comet Drive, Shrewsbury, Shropshire	04/07/2017	1	0	1	<u>L</u>					1				0		0
17/01958/FUL		6 Pengwern Road, Shrewsbury, SY3 8JD	29/09/2017	0	0	0						0				0		0
17/02170/OUT		Land To The East Of Woodhouse Cottages, Longden Common, Shrewsbury, Shropshire, SY5 8AF	14/07/2017	2	0	2						2				0		0
17/02230/FUL		Land To Rear Of Number 155 Abbey Foregate, Shrewsbury, Shropshire, SY2 6AP	11/07/2017	2	0	2						2				0		0
17/02237/FUL		Greenfields Nurseries, Ellesmere Road, Shrewsbury, Shropshire, SY1 3PA	08/08/2017	1	0	1						1				0		0
17/02316/OUT		Land Adj 2 Spring Cottages, Hookagate, Shrewsbury, Shropshire	03/08/2017	1	0	1						1				0		0
17/02365/FUL		St Winifreds Gardens, 37 Underdale Road, Shrewsbury, SY2 5DT	02/08/2017	1	0	1						1				0		0
17/02525/REM	13/04525/OUT	Land Adj 23 Valeswood Lane, Hopton, Shrewsbury, Shropshire, SY4 2LH	16/08/2017	2	0	2						2				0		0
17/02657/OUT		South Of The Old Police House, Nesscliffe, Shrewsbury, Shropshire	07/08/2017	1	0	1						1				0		0
17/02751/OUT		Proposed Dwelling East Of Creden, Oteley Road, Shrewsbury, Shropshire	09/08/2017	1	0	1						1				0		0
17/02809/OUT	17/05765/VAR	H M Prison, The Dana, Shrewsbury, Shropshire, SY1 2HR	14/09/2017	126	0	126		19	38	57	12	126				0		0
17/02810/FUL		Proposed Residential Development Land West Of Hafod, Weston Lullingfields, Shropshire	03/01/2018	1	0	1						1				0		0
17/02886/FUL		Proposed Dwelling To The North Of Gorse Lane, Bayston Hill, Shrewsbury, Shropshire	08/08/2017	1	0	1						1				0		0
17/02909/FUL		Proposed Dwelling To The East Of Racecourse Lane, Shrewsbury, Shropshire	08/09/2017	1	0	1						1				0		0
17/02954/REM	14/01123/OUT	Land North Of Milford Road, Baschurch, Shropshire	13/12/2017	34	0	34						34				0		0
17/03202/FUL		Milns Bridge, Shepherds Lane, Shrewsbury, Shropshire, SY3 8BT	21/09/2017	0	0	0						0				0		0
17/03372/FUL		Rosemount Cottage, 1 Canonbury, Shrewsbury, SY3 7AG	19/01/2018	0	0	0						0				0		0
17/03473/FUL		24 Valeswood, Little Ness, Shrewsbury, Shropshire, SY4 2LH	04/10/2017	1	0	1						1				0		0
17/03689/FUL		The Castle Inn, Old Coleham, Shrewsbury, Shropshire, SY3 7BU	15/12/2017	4	0	4						4				0		0
17/03920/FUL		Land North Of Jubilee Farm, Church Road, Dorrington, Shrewsbury, Shropshire	22/03/2018	1	0	1						1				0		0

		Planning Application						Years 1-	5: Forecas	ting (as at 3	1/03/2018	)	Years 6	- 8: Forecas	ting (as at 3	31/03/2018)	Beyond Pla	n Period
Planning Application	Associated References	Address	Date of Decision	Net Dwellings	Net Completions	Net Outstanding	2018/19	2019/20	2020/21	2021/22	2022/23	Total	2023/24	2024/25	2025/26	Total	2026+	Total
17/04073/FUL		Land East Of Jessamine Cottage, Walford Heath, Shrewsbury, Shropshire	08/01/2018	3	0	3						3				0		0
17/04095/FUL		1st Floor, 24 Castle Street, Shrewsbury, Shropshire, SY1 2BQ	02/11/2017	6	0	6						6				0		0
17/04219/REM	15/00984/OUT	Land North Of 4 Shepherds Lane, Bicton Heath, Shrewsbury, Shropshire	14/12/2017	1	0	1						1				0		0
17/04223/FUL		Abbey Court, Abbey Foregate, Shrewsbury, SY2	03/11/2017	1	0	1						1				0		0
17/04319/REM	15/00560/OUT	Development East Of Stoneycroft Valeswood, Little Ness, Shrewsbury, Shropshire, SY4 2LH	03/01/2018	1	0	1						1				0		0
17/04343/FUL		10 Roushill Bank, Shrewsbury, SY1 1PN	01/11/2017	1	0	1						1				0		0
17/04465/FUL		Proposed Residential Development Land SW Of Montpelier House, Alton Terrace, Belle Vue Road, Shrewsbury, Shropshire	19/01/2018	1	0	1						1				o		0
17/04493/FUL		First Floor Flat, Bowdlers House, Town Walls, Shrewsbury, Shropshire, SY1 1TP	23/11/2017	-1	0	-1						-1				0		0
17/04610/OUT		Davies Memorials, 94 Longden Road, Shrewsbury, SY3 7HS	23/11/2017	4	0	4						4				0		0
17/04614/REM	14/03259/OUT 16/03843/REM	Proposed Residential Development East Of Wilcot Lane, Nesscliffe, Shrewsbury, Shropshire	05/12/2017	1	0	1						1				0		0
17/04616/REM	14/03259/OUT 16/03843/REM	Proposed Residential Development East Of Wilcot Lane, Nesscliffe, Shrewsbury, Shropshire	05/12/2017	1	0	1						1				0		0
17/04617/REM	14/03259/OUT 16/03843/REM	Proposed Residential Development East Of Wilcot Lane, Nesscliffe, Shrewsbury, Shropshire	05/12/2017	1	0	1						1				0		0
17/04618/REM	14/03259/OUT 16/03843/REM	Proposed Residential Development East Of Wilcot Lane, Nesscliffe, Shrewsbury, Shropshire	05/12/2017	1	0	1						1				0		0
17/04619/REM	14/03259/OUT 16/03843/REM	Proposed Residential Development East Of Wilcot Lane, Nesscliffe, Shrewsbury, Shropshire	05/12/2017	1	0	1						1				0		0
17/04620/REM	14/03259/OUT 16/03843/REM	Proposed Residential Development East Of Wilcot Lane, Nesscliffe, Shrewsbury, Shropshire	05/12/2017	1	0	1						1				0		0
17/04621/REM	14/03259/OUT 16/03843/REM	Proposed Residential Development East Of Wilcot Lane, Nesscliffe, Shrewsbury, Shropshire	05/12/2017	1	0	1						1				0		0
17/04622/REM	14/03259/OUT 16/03843/REM	Proposed Residential Development East Of Wilcot Lane, Nesscliffe, Shrewsbury, Shropshire	05/12/2017	1	0	1						1				0		0
17/04623/REM	14/03259/OUT 16/03843/REM	Proposed Residential Development East Of Wilcot Lane, Nesscliffe, Shrewsbury, Shropshire	05/12/2017	1	0	1						1				0		0
17/04709/FUL		62 Abbey Foregate, Shrewsbury, SY2 6BQ	21/12/2017	4	0	4						4				0		0
17/04760/FUL		68 Mardol, Shrewsbury, SY1 1PZ	09/02/2018	2	0	2						2	1			0		0
17/04769/OUT		Harlyn, Pulley Lane, Bayston Hill, Shrewsbury, SY3  OJH  Control Serve Board Shrewsbury, Sharpshire, SY2	21/03/2018	2	0	2						2				0		0
17/04817/FUL		5 Swiss Farm Road, Shrewsbury, Shropshire, SY3 8XB	14/12/2017	-1	0	-1						-1				0		0
17/04956/REM	14/03618/OUT	Proposed Dwelling West Of 24 Valeswood, Little Ness, Shropshire	05/02/2018	1	0	1						1				0		0
17/04957/FUL	14/03953/OUT	Proposed Dwelling North Of 3 Pyepit Cottages, Condover, Shrewsbury, Shropshire	28/02/2018	1	0	1						1				0		0
17/05049/FUL		Coton Hill Glass Works, Coton Hill, Shrewsbury, Shropshire, SY1 2DP	29/11/2017	5	0	5						5				0		0
17/05113/OUT		Land To Rear Of Sutton Farm Shopping Centre, Tilstock Crescent, Shrewsbury, Shropshire	22/12/2017	6	0	6						6				o		0

, фронали опос	•	Planning Application						Years 1-	5: Forecast	ting (as at 3	31/03/2018	)	Years 6	8: Forecas	sting (as at	31/03/2018)	Beyond Pla	n Period
Planning Application	Associated References	Address	Date of Decision	Net Dwellings	Net Completions	Net Outstanding	2018/19	2019/20	2020/21	2021/22	2022/23	Total	2023/24	2024/25	2025/26	Total	2026+	Total
17/05163/FUL		Proposed Dwelling South Of 170 Monkmoor Road, Shrewsbury, Shropshire	12/01/2018	1	0	1						1				0		0
17/05171/FUL	15/03580/FUL	Proposed Mixed Use Development Barker Street, Shrewsbury, Shropshire	02/03/2018	25	0	25	25					25				0		0
17/05255/OUT		Heathgates Works, 67A Ditherington Road, Shrewsbury, SY1 4BD	21/12/2017	8	0	8						8				0		0
17/05329/VAR	14/02402/FUL 15/04825/VAR 15/02751/VAR	Former Shelton Hospital, Somerby Drive, Shrewsbury, Shropshire, SY3 8DN	02/07/2015	235	106	129	57	57	15			129				0		0
17/05428/FUL		Proposed Dwelling To The East Of 1 Westwood Drive, Shrewsbury, Shropshire	30/01/2018	1	0	1						1				0		0
17/05437/FUL		Land Adj Clan Keith Stables, Valeswood, Little Ness, Shrewsbury, Shropshire, SY4 2LH	12/02/2018	1	0	1						1				0		0
17/05601/OUT		1 Glenburn Gardens, Shrewsbury, SY2 5SY	20/02/2018	4	0	4						4				0		0
17/05639/FUL		Barn Cottages, Red Barn Lane, Shrewsbury, Shropshire, SY3 7HR	16/02/2018	1	0	1						1				0		0
17/05769/COU		Bridge Inn, Dorrington, Shrewsbury, Shropshire, SY5 7ED	21/03/2018	1	0	1						1				0		0
17/05868/FUL		23A Swan Hill, Shrewsbury, SY1 1NQ	15/02/2018	1	0	1						1				0		0
17/05948/OUT		West Of Raby Crescent, Shrewsbury, Shropshire	12/02/2018	1	0	1						1				0		0
17/06061/FUL		The Oaks, Preston Gubbals Road, Bomere Heath, Shrewsbury, Shropshire, SY4 3LU	16/03/2018	0	0	0						0				0		0
17/06135/FUL		Proposed Residential Development Between Mousecroft Lane And Longden Road, Shrewsbury, Shropshire	29/03/2018	6	0	6						6				0		0
18/00193/COU		81 Wyle Cop, Shrewsbury, Shropshire, SY1 1UT	09/03/2018	1	0	1						1				0		0
18/00235/FUL		2 - 3 St Austins Friars, Shrewsbury, Shropshire, SY1 1RY	09/03/2018	6	0	6						6				0		0
18/00362/REM	15/01930/OUT	Plot 2 South Of Quarry House, Hopton, Nesscliffe, Shrewsbury, Shropshire	29/03/2018	1	0	1						1				0		0
18/00555/REM	17/00862/OUT	Plot 1 - Scott House, High Beach, Shrewsbury Road, Condover, Shrewsbury, Shropshire, SY5 7AB	23/03/2018	1	0	1						1				0		0
N/02/412/BA/657	NS2002/00412	Part Os 3387, Baschurch, Shrewsbury	27/06/2002	1	0	1						1				0		0
SA/02/1110/F	SY2002/01110	Church House Farm, Little Ness, Shrewsbury	07/02/2003	1	0	1						1				0		0
SA/04/1429/F		Timberline, Old Coleham, Shrewsbury, Shropshire, SY3 7BP	12/01/2005	21	0	21						21				0		0
SA/05/1059/F	SY2005/01059	Butlers House, Harnage, Shrewsbury	15/09/2005	3	0	3						3				0		0
SA/06/0333/F	SY2006/00333	Radbrook Hall Hotel, Radbrook Road, Shrewsbury	21/07/2006	5	0	5						5				0		0
SA/06/1793/F	SY2006/01793	Land R/O 57 Port Hill Road, Shrewsbury	29/03/2007	4	0	4						4				0		0
SA/07/1307/F	SY2007/01307	The Coach House, Wilcot Hall, Wilcot, Shrewsbury	27/11/2007	2	0	2						2				0		0
SA/07/1812/F	SY2007/01812	Adj To Severn House, Holyhead Road, Montford Bridge, Shrewsbury	05/03/2008	1	0	1						1				0		0
SA/07/1813/F	SY2007/01813	The Allies, Newhouse Farm Lane, Church Pulverbatch, Shrewsbury, SY5 8DE	10/03/2008	1	0	1						1				0		0
SA/08/0330/F	SY2008/00330	5, 6 & 7 St Austins Street, Shrewsbury	23/05/2008	7	0	7						7				0		0
SA/08/0940/F	SY2008/00940	3 Drury Lane, Upton Magna, Shrewsbury	26/09/2008	0	0	0						0				0		0
SA/08/1520/F	SY2008/01520	Marche Manor, Marche Lane, Halfway House, Shrewsbury	26/06/2009	7	0	7						7				0		0
SA/08/1570/F	SY2008/01570	New Bungalow, Charlton Hill Farm, Wroxeter, Shrewsbury, Sy5 6Ps	27/02/2009	2	1	1						1				0		0
SA/09/0171/F	SY2009/00171	Dorrington Grove, Leebotwood, Church Stretton	26/06/2009	1	0	1						1				0		0
09/01981/FUL		Common Wood Farm, Common Wood, Wem, Shrewsbury	18/12/2009	3	0	3						3				0		0
09/03968/FUL		Moston Grange, Moston, Stanton, Shrewsbury	23/02/2010	4	0	4						4				0		0
10/01997/FUL		Grafton Farm, Loppington, Shrewsbury	26/05/2011	3	0	3						3				0		0

		Planning Application						Years 1-	5: Forecas	ting (as at 3	1/03/2018	)	Years 6	8: Forecas	ting (as at 3	31/03/2018)	Beyond Pla	an Period
Planning Application	Associated References	Address	Date of Decision	Net Dwellings	Net Completions	Net Outstanding	2018/19	2019/20	2020/21	2021/22	2022/23	Total	2023/24	2024/25	2025/26	Total	2026+	Total
10/03678/FUL		Moss Lane Farm, Moss Lane, Whixall, Shropshire, SY13 2QE	20/10/2010	1	0	1						1				0		0
11/03525/FUL		Firdene, Ellesmere Road, Harmer Hill, Shrewsbury	16/12/2011	5	1	4						4				0		0
11/03706/FUL		Rye Bank Farm, Rye Bank, Wem, Shrewsbury, SY4 5RA	01/11/2012	4	0	4						4				0		0
11/05507/FUL		Holly Farm, Whixall, Whitchurch	16/09/2013	2	0	2						2				0		0
12/02120/REM		Brandwood Farm, Brandwood, Myddle, Shrewsbury	17/10/2012	1	0	1						1				0		0
12/02276/FUL		Outbuildings At Manor Farm, Wem, Shrewsbury	25/07/2013	2	0	2						2				0		0
12/04313/FUL		Adj To 3 Myddle, Shrewsbury	08/07/2013	2	1	1						1				0		0
13/00199/FUL		61 The Hill, Grinshall, Shrewsbury	07/06/2013	1	0	1						1				0		0
13/00507/FUL		Land at Hill Farm Newton On The Hill, Harmer Hill, Shrewsbury, SY4 3EH	11/07/2014	1	0	1						1				0		0
13/02553/FUL		Bank Farm, Wem, Shrewsbury, SY4 5QZ	02/10/2014	1	0	1						1				0		0
13/03471/FUL		The Old Wharf, Edstaston, Wem, Shrewsbury, Shropshire, SY4 5RF	12/08/2014	2	0	2						2				0		0
13/03891/FUL		Mill Bank, Mill Street, Wem, Shrewsbury, Shropshire, SY4 5EX	14/10/2014	5	0	5						5				0		0
13/04974/VAR	12/03657/FUL	14 Aston Street, Wem, Shrewsbury, SY4 5AY	15/02/2013	1	0	1						1				0		0
14/00834/FUL		Little Acorn Farm, Dobsons Bridge, Whixall, Whitchurch, Shropshire, SY13 2QD	08/06/2016	1	0	1						1				o		0
14/01216/FUL		The Oaklands, Shrewsbury Road, Wem, Shrewsbury, Shropshire, SY4 5PA	13/02/2015	1	0	1						1				0		0
14/01477/FUL		Corner House, 8 Acton Burnell, Shrewsbury, SY5 7PE	18/06/2015	1	0	1						1				0		0
14/01530/REM	11/00588/OUT	67 Aston Street, Wem, Shropshire, SY4 5AU	28/01/2015	6	0	6						6				0		0
14/02021/OUT		Development Land SE Of Yorton Station, Yorton, Shrewsbury, Shropshire	20/07/2015	6	0	6						6				0		0
14/02483/FUL		Land At Harmer Hill, Shropshire	31/10/2014	1	0	1						1				0		0
14/02498/FUL		Land Adjacent To 10 Sungrove, Wem, Shropshire	15/07/2015	2	0	2						2				0		0
14/02851/OUT		Land Off Roden Grove, Wem, Shropshire	22/05/2015	25	0	25						25				0		0
14/04893/REM	13/04939/OUT	Land Adjacent Orchard House, Wem Road, Harmer Hill, Shropshire	29/07/2014	7	2	5						5				0		0
14/05192/REM	11/00592/OUT	Jubilee Cottage, Jubilee Street, Clive, Shrewsbury, Shropshire, SY4 3JZ	25/02/2015	2	0	2						2				0		0
15/00379/FUL		Meadowcroft, Shrewsbury Road, Shawbury, Shropshire, SY4 4NL	11/08/2015	1	0	1						1				0		0
15/01261/FUL		Stubbs Parkin And South 4 High Street, Wem, Shrewsbury, Shropshire, SY4 5AA	05/05/2015	1	0	1						1				0		0
15/01387/OUT		Proposed Dwelling Adjacent Maymyo, Shawbury Road, Wem, Shropshire	03/09/2015	1	0	1						1				0		0
15/01404/FUL		Affordable Dwelling At Northwood Hall, Northwood, Wem, Shrewsbury, Shropshire, SY4 5NU	28/08/2016	1	0	1						1				0		0
15/01939/FUL		Proposed Dwelling Adjacent 13 The Grove, Wem, Shropshire	08/06/2016	1	0	1						1				0		0
15/02496/FUL		School House, Quina Brook, Wem, Shrewsbury, Shropshire, SY4 5RJ	15/09/2015	1	0	1						1				0		0
15/02687/FUL		Proposed Barn Conversion At Six Oaks Farm, Sandy Bank, Whixall, Shropshire	22/12/2015	1	0	1						1				0		0
15/04101/FUL		Southern Ash Gilberts Lane, Whixall, Shropshire, SY13 2PR	30/10/2015	1	0	1						1				0		0
15/04105/REM	14/02922/OUT	Land At Village Farm, Booley Road, Stanton Upon Hine Heath, Shropshire	17/11/2015	3	0	3						3				0		0
15/04265/FUL		Proposed Barn Conversions, Newton House Farm, Newton On The Hill, Harmer Hill, Shropshire	29/04/2016	3	0	3						3				0		0
15/04379/FUL		Whixall United Reform Church, Stanley Green, Whixall, Shropshire, SY13 2NE	07/06/2016	1	0	1						1				0		0

	s with Flaming Fermission as	Planning Application						Years 1-	5: Forecast	ting (as at 3	31/03/2018	)	Years 6 -	8: Forecas	ting (as at	31/03/2018)	Beyond Pla	n Period
Planning Application	Associated References	Address	Date of Decision	Net Dwellings	Net Completions	Net Outstanding	2018/19	2019/20	2020/21	2021/22	2022/23	Total	2023/24	2024/25	2025/26	Total	2026+	Total
15/04679/REM	14/03995/OUT	Residential Development Land To The North Of Station Road, Hadnall, Shropshire	14/04/2016	40	22	18						18				0		0
15/04918/FUL		The Saracens, Shrewsbury Road, Hadnall, Shropshire, SY4 4AG	09/02/2016	0	0	0						0				0		0
15/05061/REM	14/01872/OUT	Land South Of Hermitage Farm, Shrewsbury Road, Hadnall, Shropshire	29/03/2016	28	0	28						28				0		0
15/05062/COU		Loppington House, Loppington, Shrewsbury, Shropshire, SY4 5NF	14/01/2016	1	0	1						1				0		0
15/05450/REM	14/03159/OUT	Proposed Dwelling SW Of Leondari Manor, Station Road, Hadnall, Shropshire	07/09/2016	1	0	1						1				0		0
15/05564/FUL		Land West Of Holly Bank, Ellesmere Road, Harmer Hill, Shropshire	02/09/2016	1	0	1						1				0		0
16/00228/FUL		58 Noble Street, Wem, Shrewsbury, Shropshire, SY4 5DT	11/07/2016	1	0	1						1				0		0
16/00994/FUL		Roseville, New Street, Wem, Shropshire, SY4 5AB	09/11/2016	4	0	4						4				0		0
16/01226/OUT		Silverbriars Lower Road, Myddle, Shropshire, SY4 3QS	23/05/2016	1	0	1						1				0		0
16/01417/REM	14/00247/OUT	2 Summerfield Road, Wem, Shrewsbury, Shropshire, SY4 5BW	21/09/2016	1	0	1						1				0		0
16/01462/FUL		Linden Scholars Lane, Loppington, SY4 5RE	08/07/2016	1	0	1						1				0		0
16/01802/FUL		Land Adjacent Orchard House, Wem Road, Harmer Hill, Shrewsbury, Shropshire, SY4 3DS	17/06/2016	1	0	1						1				0		0
16/01843/FUL		Trentham Garage, 22B Noble Street, Wem, SY4 5DZ	06/07/2016	1	0	1						1				0		0
16/02461/FUL		Arran House, Myddle, Shrewsbury, Shropshire, SY4 3RP	17/08/2016	1	0	1						1				0		0
16/02598/FUL		The Westlands, Station Road, Wem, Shrewsbury, Shropshire, SY4 5BL	21/09/2016	32	22	10						10				0		0
16/02630/FUL		Marton Hall Cottage & Stable Cottage, Marton, Baschurch, Shrewsbury, Shropshire, SY4 2BU	10/11/2016	1	0	1						1				0		0
16/02772/FUL		Land To The South Of Drayton Road, Shawbury, Shropshire	12/09/2016	1	0	1						1				0		0
16/02959/FUL		Tony Moss Motor Cycles, 56 Aston Street, Wem, Shrewsbury, Shropshire, SY4 5AU	29/03/2017	3	0	3						3				0		0
16/03150/FUL		Outbuildings At The Rookery, Northwood, Shrewsbury, Shropshire	25/04/2017	2	0	2						2				0		0
16/03175/FUL		Park House, Loppington, Shrewsbury, Shropshire, SY4 5NG	08/11/2016	0	0	0						0				0		0
16/03711/REM	14/03548/OUT 16/02355/VAR	The Buildings, Myddlewood, Myddle, Shrewsbury, Shropshire, SY4 3RY	07/10/2016	3	1	2						2				0		0
16/03758/FUL		3 And 4 The Shrubbery And The Poplars, Loppington, Shropshire	20/01/2017	0	0	0						0				0		0
16/04125/FUL		Hatton Barns, High Hatton, Shrewsbury, Shropshire, SY4 4EZ	08/06/2017	1	0	1						1				0		0
16/04297/FUL		High Hatton Village Hall, High Hatton, Shrewsbury, Shropshire	10/02/2017	1	0	1						1				0		0
16/04363/FUL		Land To East Of Bridge Farm, Platt Lane, Whixall, Whitchurch, Shropshire, SY13 2PA	24/11/2016	1	0	1						1				0		0
16/04865/FUL		Land South Of The Red Castle, Harmer Hill, Shropshire	06/07/2017	2	0	2						2				0		0
16/05183/VAR		Islington House, 79 New Street, Wem, SY4 5AF	19/01/2017	1	0	1						1				0		0
16/05474/FUL		Development Land East Of A53, Shrewsbury Road, Shawbury, Shropshire	04/10/2017	50	0	50		25	25			50				0		0
16/05549/FUL		Redundant Farm Buildings, Spring Farm, Muckleton, Telford, Shropshire, TF6 6RQ	15/03/2017	1	0	1						1				0		0
16/05727/FUL		Mill House Farm, Whitchurch Road, Wem, SY4 5QR	15/02/2017	1	0	1						1				0		0

· · · · · · · · · · · · · · · · · · ·	Warr laming r omiocion ac	Planning Application						Years 1-	5: Forecast	ting (as at 3	1/03/2018	)	Years 6	- 8: Foreca	sting (as at	31/03/2018)	Beyond Pla	n Period
Planning Application	Associated References	Address	Date of Decision	Net Dwellings	Net Completions	Net Outstanding	2018/19	2019/20	2020/21	2021/22	2022/23	Total	2023/24	2024/25	2025/26	Total	2026+	Total
16/05869/FUL		Islington House, 79 New Street, Wem, SY4 5AF	20/02/2017	1	0	1						1				o		0
17/00485/REM	14/01670/OUT	Land Adjacent Beech Tree Lodge, Shrewsbury Road, Hadnall, Shropshire	04/05/2017	3	0	3						3				0		0
17/00895/FUL		Top House, Northwood, Wem, Shrewsbury, Shropshire, SY4 5NN	11/10/2017	2	0	2						2				0		0
17/01435/FUL		Manor Farm, Lee Brockhurst, Shrewsbury, Shropshire, SY4 5QH	13/12/2017	5	0	5						5				0		0
17/01723/FUL		Barns North West Of Clivewood Farm, Wem Road, Clive, Shropshire	22/09/2017	0	0	0						0				0		0
17/01978/REM	16/00606/OUT	Coppice Farm, Burlton, Shrewsbury, Shropshire, SY4 5SU	18/12/2017	1	0	1						1				0		0
17/02241/REM	14/03268/OUT	Land Adjacent Ash Grove, Wem, Shropshire	18/10/2017	10	0	10						10				0		0
17/02623/FUL		The Woodlands, Wolverley, Wem, Shrewsbury, Shropshire, SY4 5NQ	01/08/2017	1	0	1						1				0		0
17/02951/REM	14/04296/OUT	Land At Lowe Hill, The Lowe, Wem, Shropshire	16/08/2017	1	0	1						1				0		0
17/03172/REM	16/04872/OUT	Proposed Dwelling South Of Tilley Lodge Tilley Road, Wem, Shropshire	25/09/2017	1	0	1						1				0		0
17/03245/REM	13/05119/OUT	Land Adj Creamore Villa, Whitchurch Road, Wem, Shropshire	02/11/2017	3	0	3						3				0		0
17/03247/REM	13/05119/OUT	Land Adj Creamore Villa, Whitchurch Road, Wem, Shropshire	01/02/2018	1	0	1						1				0		0
17/03264/VAR	10/04241/FUL	31 High Street, Wem, Shrewsbury	17/08/2017	1	0	1						1	-			0		0
17/03581/FUL		Garages And Parking Area, Cordwell Park, Wem, Shropshire	07/12/2017	2	0	2						2				0		0
17/03582/FUL		Proposed Residential Development Land To The East Of New Street, Wem, Shropshire	19/01/2018	6	0	6						6				0		0
17/03609/FUL		Hollins Farm, Merrington, Bomere Heath, Shrewsbury, Shropshire, SY4 3QF Land Adjacent To Shawbury Medical Practice,	01/11/2017	1	0	1						1				0		0
17/03698/FUL		Poynton Road, Shawbury, Shrewsbury, Shropshire, SY4 4JS	06/02/2018	20	0	20						20				0		0
17/03802/FUL		The Small Barn, Coton Park Farm, Coton, Whitchurch, Shropshire	10/01/2018	1	0	1						1				0		0
17/03830/FUL		Roden Lodge, Mill Street, Wem, SY4 5DD	29/09/2017	1	0	1						1				0		0
17/04308/FUL		Proposed Dwelling Adjacent Riverside, Mill Street, Wem, Shropshire	02/11/2017	1	0	1						1				0		0
17/04365/FUL		Proposed Conversion Of Storage Building, Foxholes, Wem, Shropshire	05/12/2017	1	0	1						1				0		0
17/04394/FUL		Outbuilding At Rear Of The White Lion, 1 High Street, Wem, Shropshire	07/12/2017	4	0	4						4				0		0
17/04814/FUL		Proposed Dwelling To The South Of Hazles Road, Shawbury, Shropshire	17/01/2018	1	0	1						1				0		0
17/05164/FUL		Proposed Residential Development Land North Of Robin Hill, Myddle, Shropshire, SY4 3QS	26/01/2018	4	0	4						4				0		0
17/05550/FUL		1 Cordwell Villas, Aston Road, Wem, SY4 5JE	11/01/2018	1	0	1						1				0		0
NS/05/00423/FUL	NS2005/00300	Northwood Farm, Northwood, Wem, Shrewsbury	10/05/2005	3	0	3						3				0		0
NS/07/00152/FUL	NS2007/00065	Islington House, 79 New Street, Wem, Shrewsbury	12/04/2007	2	0	2						2				0		0
NS/07/01589/FUL	NS2007/01589	Barn At Hazels Road, Stanton Upon Hine Heath, Shropshire	03/10/2007	1	0	1						1				0		0
NS/07/02302/FUL	NS2007/02302	Coton House Farm, Station Road, Prees, Whitchurch	31/01/2008	5	0	5						5				0		0
NS/08/00160/FUL		Manor Farm, Lee Brockhurst, Shrewsbury	29/07/2011	6	0	6						6				0		0
NS/08/00570/FUL	NS2008/00570	Wytheford Hall, Wytheford, Shawbury, Shrewsbury	29/05/2008	5	0	5						5				0		0
NS/08/01959/FUL	NS2008/01959	The Barns, Shooters Hill, Wem Road, Clive, Shrewsbury	09/09/2009	1	0	1						1				0		0
NS/08/01981/FUL	NS2008/01981	Myrtle Villa, New Street, Wem, Shrewsbury	07/01/2009	3	0	3						3				0		0

		Planning Application						Years 1-	5: Forecas	ting (as at 3	31/03/2018	)	Years 6	- 8: Foreca	sting (as at 3	31/03/2018)	Beyond Pla	n Period
Planning Application	Associated References	Address	Date of Decision	Net Dwellings	Net Completions	Net Outstanding	2018/19				2022/23				2025/26		2026+	Total
NS/99/10689/FUL	NS1999/00874	The Maltings, High Street, Wem	01/01/2000	10	2	8						8				0		0
10/01959/FUL		Plot At Chester Avenue, Whitchurch	07/07/2010	1	0	1						1				0		0
10/02454/FUL		Yew Tree Cottage, Church Lane, Ash, Whitchurch	04/08/2010	0	0	0						0				0		0
10/04536/FUL		Land Adj. 8 Calverhall, Whitchurch, SY13 4PE	08/12/2010	1	0	1						1				0		0
10/05220/FUL		Land At Gilmor, Adderley Lane, Whitchurch	05/09/2011	1	0	1						1				0		0
10/05259/FUL		Tilstock Hall, Tilstock, Whitchurch, SY13 3NR	04/04/2011	7	0	7	-					7				0		0
10/05416/FUL		Sandford House, Tilstock Park, Whitchurch	01/11/2011	4	0	4						4				0		0
11/00369/FUL		Oxhaven, Burleydam, Ightfield, Whitchurch, SY13 4BW	06/09/2011	2	0	2						2				0		0
11/01945/FUL		Land Adj Rivendell, Burleydam Road, Ightfield, Whitchurch	27/07/2011	4	0	4						4				0		0
11/02976/FUL		Church Farm, Bletchley Road, Calverhall, Whitchurch	06/09/2013	5	0	5						5				0		0
11/05484/FUL		Land Adj Wood View, Lacon Street, Prees, Whitchurch	24/05/2012	2	1	1						1				0		0
12/00059/FUL		Barns At Oaklands Farm, Weston Under Redcastle, Shrewsbury	23/04/2013	4	0	4						4				0		0
12/02248/FUL		122 Wrexham Road, Whitchurch, Shropshire, SY13 1HU	07/06/2016	1	0	1						1				0		0
12/02721/FUL		Pine Lodge Tyre Services, A41, Higher Heath, Whitchurch, SY13 2JA	17/09/2012	1	0	1						1				0		0
12/03083/FUL		The Bungalow, Prees, Whitchurch, SY13 2HZ	21/06/2013	0	0	0						0				0		0
12/03618/FUL		Barns At Broughall House Farm, Ash Road, Whitchurch	12/02/2013	3	0	3						3				0		0
12/04454/FUL		United Reformed Church, Dodington, Whitchurch	30/08/2013	4	0	4						4				0		0
13/02533/FUL		Proposed Agricultural Workers Dwelling At Fields Farm, Broadhay Lane, Lower Heath, Prees, Shropshire	26/01/2016	1	0	1						1				0		0
13/03458/FUL		Land Adj Lambert Cottage, Ash, Whitchurch, Shropshire	07/05/2014	1	0	1						1				0		0
13/03481/OUT		Storage Land And Premises (former Dairy) Mile Bank Road, Whitchurch, Shropshire	17/09/2015	70	0	70			25	25	20	70				0		0
13/03490/REM	11/04837/OUT	Land At Black Park Road, Whitchurch	07/01/2014	1	0	1						1				0		0
13/04664/OUT		Land Adjacent 2 Sunset View, Alkington Road, Whitchurch, Shropshire	12/01/2016	1	0	1						1				0		0
13/05056/FUL		Land North Of The Raven, Prees Heath, Whitchurch, Shropshire	08/06/2016	2	0	2						2				0		0
14/00375/FUL		Bradburys, 42 High Street, Whitchurch, Shropshire, SY13 1BB	13/08/2014	2	0	2						2				0		0
14/00462/FUL		Land Opposite Sunnyside, Off Wrexham Road, Whitchurch, Shropshire	26/11/2014	40	22	18						18				0		0
14/00937/FUL		Oak Hollow, Whixall, Whitchurch, Shropshire, SY13 2NZ	18/05/2015	1	0	1						1				0		0
14/01264/FUL		Mount Farm Tarporley Road, Whitchurch, Shropshire, SY13 1LS	23/12/2014	100	86	14	14					14				0		0
14/01571/OUT		Land Adj Berwick Heathwood Road, Higher Heath, Whitchurch, SY13 2HF	04/09/2014	10	0	10						10				0		0
14/01981/FUL		Land To The East Of Burleydam Road, Ightfield, Shropshire	21/11/2014	2	0	2						2				0		0
14/02208/REM	11/00297/OUT	Land Adjacent To Windrush, Tilstock, Shropshire, SY13 3NR	25/11/2014	1	0	1						1				0		0
14/02482/OUT		Moreton Grange, Moreton Street, Prees, Whitchurch, SY13 2EF	13/07/2015	1	0	1						1				0		0
14/03013/OUT		Land To North Christ Church, Tilstock, Shropshire	13/01/2016	17	0	17						17				0		0
14/03484/OUT		Proposed Residential Development South Of Ash Hall, Ash Magna, Whitchurch, Shropshire	07/04/2017	6	0	6						6				0		0
14/03648/OUT		Proposed Dwelling North Of Church Barn, Church Street, Ightfield, Shropshire	29/07/2015	1	0	1						1				0		0
		-																

		Planning Application						Years 1-	5: Forecast	ting (as at 3	31/03/2018)		Years 6 -	8: Forecas	ting (as at 3	31/03/2018)	Beyond Plai	n Period
Planning Application	Associated References	Address	Date of Decision	Net Dwellings	Net Completions	Net Outstanding	2018/19	2019/20	2020/21	2021/22	2022/23	Total	2023/24	2024/25	2025/26	Total	2026+	Total
14/03831/FUL		Proposed Dwelling Adjacent 15 Burleydam Road, Ightfield, Shropshire	23/12/2015	1	0	1						1				0		0
14/03860/FUL		Land At Ash Parva, Whitchurch, SY13 4DT	02/11/2015	8	3	5						5				0		0
14/04069/FUL		Willaston Farm, Willaston, Whitchurch, SY13 4PP	18/01/2016	1	0	1						1				0		0
14/04751/FUL		Oaklands Nook Lane, Weston, Shrewsbury, SY4 5LP	11/09/2015	1	0	1						1				0		0
15/00680/FUL		Land Between 18 And 30 Pear Tree Lane, Whitchurch, Shropshire, SY13 1NQ	24/09/2015	4	0	4						4				0		0
15/02438/REM		Land To Rear Of Number 5 Hollins Lane, Tilstock, Shropshire, SY13 3NT	04/12/2015	1	0	1						1				0		0
15/03028/FUL		31 Chemistry, Whitchurch, Shropshire, SY13 1BZ	07/04/2016	1	0	1						1				0		0
15/03200/REM	14/00459/OUT	Proposed Residential Development East Of 163 Wrexham Road, Whitchurch, Shropshire	26/11/2015	20	8	12						12				0		0
15/03326/FUL		Proposed Dwelling Rear Of 26 Edgeley Road, Off Rydal Avenue, Whitchurch, Shropshire	10/12/2015	1	0	1						1				0		0
15/03868/REM	14/05116/OUT	Fenns Bank Pumping Station, Fenns Bank, Whitchurch, Shropshire	03/12/2015	3	0	3						3				0		0
15/04217/FUL		Yockings Gate Farm, Black Park Road, Black Park, Whitchurch, SY13 4JP	20/12/2016	4	0	4						4				0		0
15/04573/FUL		19 Burleydam Road And Adjoining Land Ightfield, Whitchurch, SY13 4BW	23/06/2016	2	0	2						2				0		0
15/05047/REM	14/02222/OUT	Development Land South Of Chester Road, Whitchurch, Shropshire	20/02/2017	52	0	52		15	25	12		52				0		0
15/05307/REM	09/00111/OUT NS/09/00111/OUT	Gro Continental Ltd, Heathwood Road, Higher Heath, Whitchurch	06/01/2017	115	0	115		6	6	6	6	24	10	10	10	30	61	61
15/05325/REM	14/02830/OUT	Land Adj No. 33 Chester Road, Whitchurch, Shropshire, SY13 1NB	06/12/2016	15	7	8						8				0		0
15/05386/REM	13/04268/OUT	Proposed Housing Site West Of Chester Road, Whitchurch, Shropshire	19/07/2016	14	4	10						10				0		0
15/05517/OUT		Residential Development At Silver Birch Mill Lane, Higher Heath, Whitchurch, SY13 2HR	28/04/2016	1	0	1						1				0		0
16/00605/VAR		Land Opposite Sunnyside Off Wrexham Road, Whitchurch, Shropshire	25/08/2016	1	0	1						1				0		0
16/00749/REM	14/02131/OUT	Land Adjacent To Heathfields, Golf House Lane, Prees Heath, Shropshire	07/06/2016	2	0	2						2				0		0
16/01047/REM	14/02895/OUT	Residential Development Land South Of Longwood Park, Higher Heath, Prees, Shropshire	23/05/2016	4	0	4						4				0		0
16/01707/FUL		Land Adjacent To White Lion, Ash Magna, Whitchurch, Shropshire	18/10/2016	2	0	2						2				0		0
16/02104/FUL		Outbuildings At Heathgates Farm, Lower Heath, Prees, Shropshire	25/08/2016	2	0	2						2				0		0
16/02159/REM	14/05154/OUT	Proposed Residential Development Off Mile Bank Road, Whitchurch, SY13 4JY	19/07/2016	2	0	2						2				0		0
16/02160/REM 13/05077/OUT		Land At Tilstock Road, Whitchurch, Shropshire, SY13 3JG	21/05/2015	500	0	500		35	35	55	75	200	75	75	75	225	75	75
16/02309/FUL		Land Off Shrewsbury Street, Prees, Shropshire, SY13 2DH	24/08/2016	2	0	2						2				0		0
16/02528/FUL		Garage At The Rear Of The Old Constable House, Shrewsbury Street, Prees, Shropshire	10/03/2017	3	0	3						3				0		0
16/02549/FUL		Barns To The West Of Hollins House Farm, Hollins Lane, Tilstock, Shropshire	05/10/2016	2	0	2						2				0		0
16/02599/REM	14/05182/OUT	The Pines, Mill Lane, Higher Heath, Whitchurch, Shropshire, SY13 2HR	21/10/2016	20	0	20						20				0		0

••	s with Flaming Fermission as	Planning Application						Years 1	-5: Forecas	ting (as at 3	31/03/2018	)	Years 6 -	8: Forecas	ting (as at 3	31/03/2018)	Beyond Pla	n Period
Planning Application	Associated References	Address	Date of Decision	Net Dwellings	Net Completions	Net Outstanding	2018/19	2019/20	2020/21	2021/22	2022/23	Total	2023/24	2024/25	2025/26	Total	2026+	Total
16/02703/REM 16/02710/REM 16/02711/REM to 16/02720/REM 17/01986/REM 17/03721/REM 17/03722/REM 17/02392/REM 17/02432/REM	14/05325/OUT	8 Oak Tree Way, Whitchurch, Shropshire, SY13 1RZ	23/03/2017	12	1	11						11				0		0
17/04689/REM																		
16/02933/FUL		Proposed Dwelling West Of The Spinney, Heathwood Road, Higher Heath, Whitchurch, Shropshire	22/09/2016	1	0	1						1				0		0
16/02938/FUL		Proposed Dwelling Adjacent 14 Chester Avenue, Whitchurch, Shropshire	08/03/2017	1	0	1						1				0		0
16/03129/REM	15/00689/OUT	Land Adjacent To Northside Mill Lane, Higher Heath, Whitchurch, SY13 2HR	18/10/2016	2	0	2						2				0		0
16/03186/FUL		Proposed Residential Development North Of Chester Road, Whitchurch, Shropshire	24/01/2017	2	1	1						1				0		0
16/03337/FUL		Land Adjoining Russell House, Tilstock, Shropshire	22/09/2016	1	0	1						1				0		0
16/03874/REM	14/02242/OUT	Land Adjoining Oakleigh, Golf House Lane, Prees Heath, Shropshire	21/12/2016	2	0	2						2				0		0
16/03978/REM	11/04793/OUT	Church Farm, Calverhall, Whitchurch	21/12/2016	16	0	16		-				16	-			0		0
16/04040/REM	14/01877/OUT	Development To The North Of Station Road, Prees, Whitchurch, Shropshire	17/02/2017	13	0	13						13				0		0
16/04615/OUT		The Vicarage, Tilstock, Whitchurch, Shropshire, SY13 3JL Land At Edward German Drive, Whitchurch,	05/07/2017	24	0	24						24				0		0
16/04803/FUL		Shropshire First Floor, 16 Station Road, Whitchurch,	02/12/2016	2	0	2						2				0		0
16/04830/FUL		Shropshire, SY13 1RF Alkington Road Stores, Alkington Road,	01/12/2016	1	0	1						1				0		0
16/05300/COU		Whitchurch, SY13 1SU	01/02/2017	0	0	0						0				0		0
16/05652/FUL		31 Chemistry, Whitchurch, Shropshire, SY13 1BZ Land To The Rear Walford House, 24 Shrewsbury	06/02/2017	1	0	1						1				0		0
16/05870/FUL		Street, Prees, Shropshire	31/10/2017	1	0	1						1				0		0
17/00489/FUL		Herald Printers, Newtown, Whitchurch, SY13 1BH	06/06/2017	9	0	9						9				0		0
17/00657/FUL		Fenns Bank Pumping Station, Fenns Bank, Whitchurch, Shropshire, SY13 3NY	26/07/2017	1	0	1						1				0		0
17/00667/FUL		Proposed Barn Conversion At Aychley Farm, Aychley, Market Drayton, Shropshire	21/04/2017	1	0	1						1				0		0
17/00673/FUL		Land To The North Of Caldecott Crescent, Whitchurch, Shropshire	15/05/2017	1	0	1						1				0		0
17/01035/FUL		Proposed Barn Conversion At New Street Lane, Market Drayton, SY13 4PJ	26/05/2017	1	0	1						1				0		0
17/01214/FUL		Land To The North Of Beech Avenue, Whitchurch, Shropshire	19/12/2017	5	0	5						5				0		0
17/02772/FUL		34 High Street, Whitchurch, Shropshire, SY13 1BB	28/09/2017	2	0	2						2				0		0
17/03076/REM	14/01263/OUT	Land Off Alport Road, Whitchurch, Shropshire, SY13 1NR	31/01/2018	90	0	90		15	25	25	25	90				0		0
17/03528/REM	14/02480/OUT	Land At Chester Road, Whitchurch, Shropshire	17/10/2017	1	0	1						1				0		0
17/03615/FUL		Land To The Rear Midway Truckstop, Heath Road, Prees Heath, Whitchurch, Shropshire, SY13 3JT	17/01/2018	1	0	1						1				0		0
17/03639/FUL		Aychley Farm, Aychley, Market Drayton, Shropshire, TF9 3SA	20/10/2017	1	0	1						1				0		0

Appendix A. Sites with Planning Permission as at 31st March 2018

		Planning Application						Years 1	5: Forecas	ing (as at 3	1/03/2018)		Years 6 -	8: Forecas	ting (as at 3	1/03/2018)	Beyond Pla	an Period
Planning Application	Associated References	Address	Date of Decision	Net Dwellings	Net Completions	Net Outstanding	2018/19	2019/20	2020/21	2021/22	2022/23	Total	2023/24	2024/25	2025/26	Total	2026+	Total
17/03775/OUT		Proposed Residential Development To The West Of Shrewsbury Street, Prees, Shropshire	11/01/2018	5	0	5						5				0		0
17/03955/REM	14/00513/OUT	Land Adjacent To The Croft, Towers Drive, Higher Heath, Whitchurch, Shropshire	13/08/2014	1	0	1						1				0		0
17/04086/FUL		Corner House, Ash, Whitchurch, Shropshire, SY13 4DL	07/11/2017	1	0	1						1				0		0
17/04287/FUL		Church Farm, Calverhall, Whitchurch, Shropshire, SY13 4PE	20/02/2018	5	0	5						5				0		0
17/05068/FUL		Rose Villa, 91 Twemlows Avenue, Higher Heath, Whitchurch, Shropshire, SY13 2HD	16/01/2018	1	0	1						1				0		0
17/05092/FUL		Broughall Fields, Ash Road, Whitchurch, SY13 4DE	23/01/2018	0	0	0						0				0		0
17/05222/OUT		Proposed Dwelling Adjacent The Woodlands House, Calverhall, Whitchurch, Shropshire	12/12/2017	1	0	1						1				0		0
17/05425/FUL		United Reform Church, Mill Street, Prees, Whitchurch, Shropshire, SY13 2DL	23/03/2018	1	0	1						1				0		0
NS/02/00850/FUL	NS2002/00849	Barn Adj To Firestone House, Shrewsbury Street, Prees, Whitchurch	28/11/2002	2	1	1						1				0		0
NS/02/01074/FUL	NS2002/01065	Hinton Bank Farm, Hinton, Whitchurch	27/06/2003	3	0	3						3				0		0
NS/04/00702/FUL	NS2004/00697	Dearnford Hall, Tilstock Road, Whitchurch	17/09/2004	2	0	2						2				0		0
NS/05/00664/DET	NS2005/00421	Land Adj The Dell, Shrewsbury Street, Prees, Whitchurch	08/06/2005	1	0	1						1				0		0
NS/06/01915/FUL	NS2006/00816	Field O.S. 8775 Broadhay Lane, Prees, Lower Heath	16/11/2006	1	0	1						1				0		0
NS/07/00834/FUL	NS2007/00400	Brades Farm, Brades Road, Prees, Whitchurch, Shropshire, SY13 2DX	10/07/2007	5	2	3						3				0		0
NS/07/01484/FUL	NS2007/00746	7 The Hermitage, Church Street, Whitchurch	17/09/2007	1	0	1						1				0		0
NS/08/00428/FUL		Fauls Farm, Fauls, Whitchurch	25/04/2008	3	0	3						3				0		0
NS1999/00692		Plot 19 Birchwood Grove, Higher Heath	01/01/2000	1	0	1						1				0		0
	•	-			•	10,449	680	832	1,165	1,089	782	9,235	487	286	237	1,010	204	204

 10% Reduction:
 924
 10% Reduction:
 101
 10% Reduction:
 20

 Total:
 8,311
 Total:
 909
 Total:
 184



Appendix B. Deliverability of Sites for Major Development with Outline Planning Permission as at 31st March 2018

	Major Outline Plan	ning Applications	
Planning Application	Address	Date of Decision	Deliverability
13/01854/OUT	Residential Development Land West Of Mill Green, Knighton, Powys	27/01/2015	Complex brownfield site crossing Local Authority and national boundaries (completions forecast on the site reflect the extended development anticipated on the element of the site in Shropshire).  Reflecting this complexity 5 years was allowed for submission of the Reserved Matters Application. Site is considered deliverable towards the end of the five year period.
14/00030/OUT	Davro Iron & Steel Co Ltd, Ridgewell Works, Stourbridge Road, Wootton, Bridgnorth, WV15 6ED	18/07/2016	Full Planning Application (18/05486/FUL) pending consideration for 18 dwellings on the site.
14/02943/OUT	Residential Development Land To The South Of Station Road, Ditton Priors, Shropshire	19/08/2015	Reserved Mattera Application (18/03830/REM) granted after the 31st March 2018 for development of the site.
15/05357/OUT	Former Central Garage, Kidderminster Road, Alveley, Shropshire, WV15 6LL	13/02/2017	Full Planning Application (18/01358/FUL) pending consideration for 24 dwellings on the site.
14/04019/OUT	Proposed Development Land To The East Of Avenue Road, Broseley, Shropshire	31/08/2016	Consent granted at Planning Appeal.  Appellants confirmed deliverability of the site during the appeal process.
14/04891/OUT	Rosewood Pet Products Ltd, 45 Coalport Road, Broseley, Shropshire, TF12 5AN	08/09/2015	Reserved Matters Application (18/03235/REM) pending consideation for development of the site.
14/03189/OUT	Development Land South Of Little Stocks Close, Kinlet, Shropshire	06/05/2015	Reserved Mattera Application (17/06014/REM) granted after the 31st March 2018 for development of the site.
14/01744/OUT	Old Station Yard, Brownlow Road, Ellesmere, Shropshire	13/11/2015	Hybrid Application (18/01027/OUT) pending decision for development of the site. This would involve Outline Planning Permission for development of the wider site and Full Planni Permission for conversion of the former railway building.
14/04047/OUT	Proposed Marina South Of Canal Way, Ellesmere, Shropshire	20/12/2016	A strategic site to be delivered in phases. Reserved Matters Application (19/001187/REM) received for the first phase (50 dwellings) of residential development.
13/03862/OUT	Proposed Residential Development South Of A49, Ludlow, Shropshire	30/11/2015	Reserved Matters Application (18/05461/REM) gpending consideration for development of the site.
14/01012/OUT	Development Land North Side Of Sheet Road, Ludlow, Shropshire	12/09/2016	Full Planning Application for formation of the access road an attenuation pond (17/05983/FUL) granted after the 31st March 2018.
14/02846/OUT	Coach Depot, Fishmore Road, Ludlow, Shropshire, SY8 2LU	07/02/2017	Reserved Matters Application (19/00242/REM) pending consideration for development of the site.
14/04608/OUT	Proposed Residential Development Land At Foldgate Lane, Ludlow, Shropshire	10/11/2016	Reserved Matters Application (18/02413/REM) pending consideration for development of the site.
14/03782/OUT	Land Off Greenfields Lane, Market Drayton, Shropshire	09/03/2018	Strategic site to be implemented in phases. Full Planning Application (18/05406/FUL) pending consideration for phase 1 (28 dwellings) of this development
14/04926/OUT	Land Adjoining Towers Lawn, Market Drayton, Shropshire, TF9 3AA	23/12/2015	Full Application (18/01934/FUL) granted consent after the 3: March 2018 for development of the site.
15/00415/OUT	Land At 18 Dutton Close, Stoke Heath, Market Drayton, Shropshire, TF9 2JN	05/02/2016	Reserved Matters Application (19/00471/REM) pending consideration for development of the site.

Appendix B. Deliverability of Sites for Major Development with Outline Planning Permission as at 31st March 2018

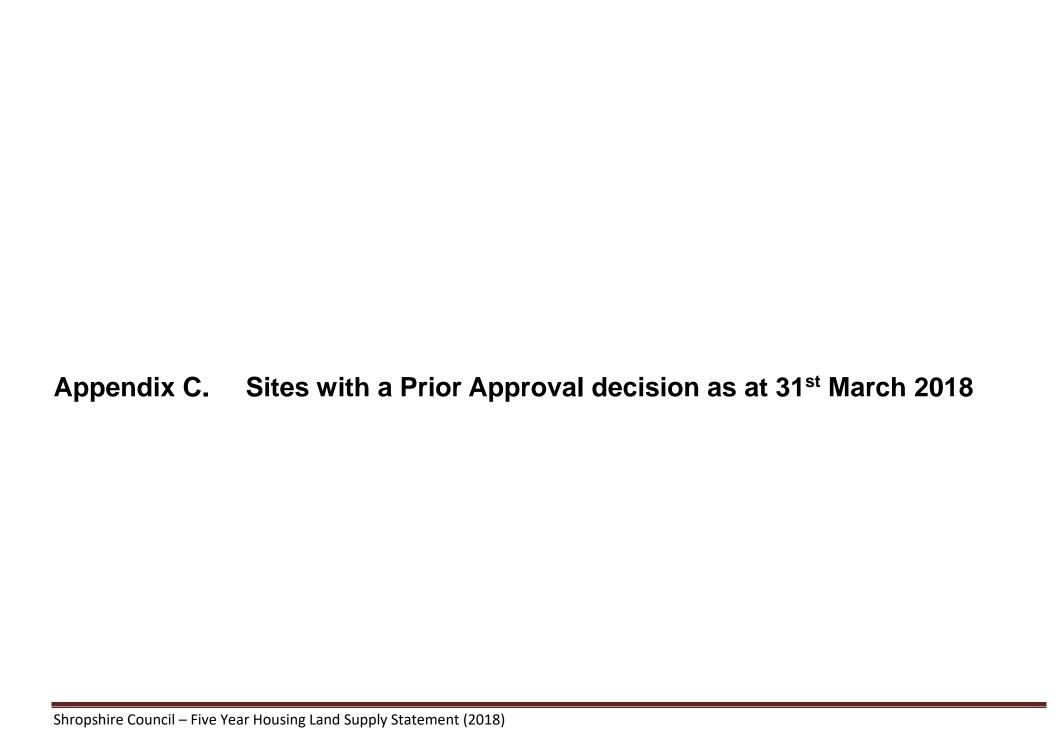
	Major Outline Plan	ning Applications	
Planning Application	Address	Date of Decision	Deliverability
15/03969/OUT	Stoke Heath Camp, Warrant Road, Stoke Heath, Shropshire	25/05/2016	Site being actively promoted for development with known interest in bringing forward the site for development.  Site has been sold for development and a Reserved Matters Application expected shortly.
14/01233/OUT	Land At Minsterley Road, Pontesbury, Shrewsbury, Shropshire	17/03/2015	Reserved Matters Application (17/05709/REM) pending consideration for development of the site.
14/03670/OUT	Land Off Horsebridge Road, Minsterley, Shrewsbury, Shropshire, SY5 0AA	29/01/2016	Landowners agent has submitted an alternative proposal on the site but also confirmed that if not granted the existing permission will be implemented.
13/02217/OUT	Land On North Side Of Whittington Road, Gobowen, Oswestry, Shropshire	20/10/2014	Reserved Matters Application (15/04473/REM) granted after the 31st March 2018 for development of the site.
13/04954/OUT	104 Llwyn Road, Oswestry, Shropshire, SY11 1EW	25/06/2015	Reserved Matters Application (18/02681/REM) pending consideration for development of the site.
14/03027/OUT	Development Land SE Of Whittington Primary School, Station Road, Whittington, Shropshire	29/03/2016	Development to be implemented in phases. Full Planning Application (18/01990/FUL) for phase 1 (34 dwellings) pending decision.
14/03665/OUT	Garage Adjacent To The Last Inn, Hengoed, Shropshire	09/05/2017	The site is considered suitable, available, achievable and viable. Relatively small scheme which could easily be built ou within a year.
14/05708/OUT	The Sawmills, Rhoswiel, Weston Rhyn, Oswestry, Shropshire, SY10 7TG	18/09/2017	Site allocated within the SAMDev Plan. Recent consent granted and considered deliverable. The site is considered viable and is being marketed for development.
15/03726/OUT	Land At Rhosyllan Farm, Overton Road, St Martins, Oswestry, Shropshire, SY11 3ER	15/08/2016	Site allocated within the SAMDev Plan. When considered for allocation, the sites suitability, availability and achievability was confirmed. Outline Planning Permission has subsequently been secured and it is understood that the land owner is proactively working towards submission of a Reserved Matters Application.
15/03779/OUT	Lower House Farm, Knockin, Oswestry, Shropshire, SY10 8HJ	1 15/07/701/	Reserved Matters Application (18/00939/REM) granted after the 31st March 2018 for development of the site.
16/01735/OUT	Land South Of Aspen Grange, Weston Rhyn, Shropshire	21/12/2017	Site allocated within the SAMDev Plan and a recent consent has been granted.  The site is considered viable and is being actively marketed for development.
13/05136/OUT	Land Between Lawton Road And Stanton Road, Shifnal, Shropshire	03/02/2016	Development to be implemented in phases. Reserved Matters Application (16/05492/REM) granted for formation of green infrastructure and SUDs. Reserved Matters Application (18/00726/REM) for phase 1 o development (99 dwellings) granted after the 31st March 2018. Reserved Matters Application (19/00494/REM) for phase 2 o development (70 bed self-contained extra care unit) pending consideration.

Appendix B. Deliverability of Sites for Major Development with Outline Planning Permission as at 31st March 2018

	Major Outline Plan	ning Applications	
Planning Application	Address	Date of Decision	Deliverability
10/03237/OUT	Flax Mill, St Michaels Street, Shrewsbury	05/11/2010	Significant investment and works have occurred on site under a series of Planning Applications including demolition of existing buildings not being retained and restoration of other buildings (including works associated with the main mill). Parts of the site now in active use.
14/02286/OUT	Shropshire Stone & Granite, Station Road, Baschurch, Shrewsbury, SY4 2BQ	04/06/2015	Reserved Matters Application (17/02174/REM) pending decision for development of the site.
14/02454/OUT	Land Off Station Road, Baschurch, Shropshire	03/12/2015	Reserved Matters Application (18/05447/REM) pending consideration for development of the site.
14/03357/OUT	Proposed Residential Development Opposite The Crescent, Nesscliffe, Shrewsbury, Shropshire	09/10/2015	Reserved Matters Application (17/01576/REM) granted after the 31st March 2018 for development of the site.
14/03475/OUT	Salop Music Centre, St Michaels Street, Shrewsbury, Shropshire, SY1 2DE	25/09/2015	Full Planning Application (18/00501/FUL) granted after the 31st March 2018 for development of the site.
14/04428/OUT	Development Land To The South Of Oteley Road, Shrewsbury, Shropshire	23/06/2015	A strategic site to be delivered in phases. A series of Reserved Matters Applications have been granted post 31st March 2018 for the implementation of necessary engineering works (18/05232/REM) and the first phase (164 dwellings) of residential development (17/06149/REM). A further Reserved Matters Application is currently pending consideration for the second phase (49 dwellings) of residential development (19/00048/REM).  Development commenced.
15/05337/OUT	Land To The West Of Battlefield Road, Shrewsbury, Shropshire	08/09/2016	Site allocated within the SAMDev Plan. Site is being actively marketed for development. Promoter is confident that this marketing will be successful and early delivery will occur.
16/00476/OUT	Land West Of Lesley Owen Way, Shrewsbury, Shropshire	22/02/2018	Reserved Matters Application (18/04674/REM) granted after the 31st March 2018 for development of the site.
16/04228/OUT	Former Copthorne Barracks, Copthorne Road, Shrewsbury, Shropshire, SY3 8LZ	21/12/2017	Reserved Matters Application (18/03637/REM) granted post 31st March 2018 for development of the site.
17/02809/OUT	H M Prison, The Dana, Shrewsbury, Shropshire, SY1 2HR	14/09/2017	A large site to be implemented in phases.  A Reserved Matters Application (18/03025/REM) has been granted for formation of the access.  A Reserved Matters Application (18/03643/REM) granted post 31st March 2018 for the first phase (conversion of school to 11 dwellings and demolition of school grage building to form 8 dwellings and parking) of residential development.
14/02851/OUT	Land Off Roden Grove, Wem, Shropshire	22/05/2015	Reserved Matters Application (18/00846/REM) granted after the 31st March 2018 for development of the site.
13/03481/OUT	Storage Land And Premises (former Dairy) Mile Bank Road, Whitchurch, Shropshire	17/09/2015	On-site demolition works commenced under (18/01740/FUL). Reserved Matters Application (18/00552/REM) pending consideration for development of the site.
14/01571/OUT	Land Adj Berwick Heathwood Road, Higher Heath, Whitchurch, SY13 2HF	04/09/2014	Reserved Matters Application (17/04236/REM) granted after the 31st March 2018 for development of the site.

Appendix B. Deliverability of Sites for Major Development with Outline Planning Permission as at 31st March 2018

Major Outline Planning Applications												
Planning Application	Address	Date of Decision	Deliverability									
14/03013/OUT	Land To North Christ Church, Tilstock, Shropshire	1 13/01/2016	Reserved Matters Application (18/05370/REM) pending consideration for development of the site.									
16/04615/OUT	The Vicarage, Tilstock, Whitchurch, Shropshire, SY13 3JL	1 05/07/2017	Reserved Matters Application (17/06154/REM) pending consideration for development of the site.									



	Prior Appro	oval					Years 1-5	: Forecast	ting (as at	31/03/20	18)	Years 6 -	8: Forecast	ing (as at 31	1/03/2018)	Beyond	Plan Period
Prior Approval	Address	Date of Decision	Net Dwellings	Net Completions	Net Outstanding	2018/19	2019/20	2020/21	2021/22	2022/23	Total	2023/24	2024/25	2025/26	Total	2026+	Total
14/05673/PMBPA	Potato Store And Stables Adj Parkside Farm, Holyhead Road, Albrighton, Shropshire	25/02/2015	2	0	2						2				0		0
18/00758/P3JPA	Workshop 1 & 2, The Old Estate Yard, Badger, Wolverhampton, Shropshire, WV6 7JX	21/03/2018	2	0	2						2				0		0
16/02133/PMBPA	Agricultural Building At Beecho Cwmago, Banks Head, Shropshire	30/06/2016	1	0	1						1				0		0
17/05576/PMBPA	Little Woodbatch Barn, Woodbatch, Bishops Castle, Shropshire, SY9 5JT	05/02/2018	1	0	1						1				0		0
14/05547/PMBPA	Barn Adjacent Farmcote Cottage, Farmcote, Claverley, Shropshire	05/02/2015	2	1	1						1				0		0
15/00652/PMBPA	Barn North Of B4364, Faintree, Bridgnorth, Shropshire	24/03/2015	2	0	2						2				0		0
15/02604/PMBPA	Sydnall Barn, Middleton Priors, Bridgnorth, Shropshire, WV16 6UN	26/08/2015	3	0	3						3				0		0
15/03450/PMBPA	Brantley Farm, Broughton, Claverley, Wolverhampton, Shropshire, WV5 7AR	12/10/2015	1	0	1						1				0		0
15/03541/PMBPA	Morfe Valley Farm, Quatford, Bridgnorth, Shropshire, WV15 5QB	08/10/2015	3	0	3						3				0		0
15/04168/PMBPA	The Piggery, Agricultural Building SW Of Cottage Farm, Barnsley, Bridgnorth, Shropshire	16/12/2015	1	0	1						1				0		0
16/02785/PMBPA	Barn Adjacent To The Wain House, Glazeley, Bridgnorth, Shropshire, WV16 6AA	17/08/2016	1	0	1						1				0		0
17/00920/PMBPA	Barn At Farmcote Farm, Farmcote, Claverley, Shropshire	20/04/2017	1	0	1						1				0		0
17/01159/PMBPA	Barn North Of Fairfields Farm, Middleton Priors, Bridgnorth, Shropshire	24/05/2017	1	0	1						1				0		0
17/04248/PMBPA	Agricultural Building, Hilton, Bridgnorth, Shropshire	23/11/2017	2	0	2						2				0		0
17/05528/P3JPA	M Dady Associates, Office And Premises, 25 Salop Street, Bridgnorth, Shropshire, WV16 5BH	05/01/2018	1	0	1						1				0		0
14/03302/PMBPA	Sunnywood, Padmore, Leebotwood, Church Stretton, Shropshire, SY6 6NH	06/10/2014	1	0	1						1				0		0
15/02410/PMBPA	Barns To The North West Of 29 Walkmills, Church Stretton, Shropshire	15/09/2015	2	0	2						2				0		0
16/05758/PMBPA	Ruckley Oak Barn, Acton Burnell, Shrewsbury, Shropshire	10/02/2017	1	0	1						1				0		0
14/04670/PMBPA	Lower Neen, Neen Savage, Cleobury Mortimer, Kidderminster, Shropshire, DY14 8JU	26/01/2015	1	0	1						1				0		0
15/04890/PMBPA	Agricultural Building, Inellan, Clee Hill Road, Burford, Tenbury Wells, Shropshire, WR15 8HL	08/01/2016	1	0	1						1				0		0
16/00259/PMBPA	Barns At Redthorne Farm, Cleobury Mortimer, Shropshire	16/03/2016	3	0	3						3				0		0
16/01221/PMBPA	Upper Northwood Farm, Northwood Lane, Northwood, Chorley, Bridgnorth, Shropshire, WV16 6PT	13/05/2016	3	0	3						3				0		0
16/04786/PMBPA	Barn At Neen House Farm, Neen Savage, Cleobury Mortimer, Shropshire	11/01/2017	1	0	1						1				0		0
16/04986/PMBPA	Barn A Fastings Farm, Button Bridge Lane, Buttonbridge, Kinlet, Shropshire	22/02/2017	2	0	2						2				0		0
17/03866/PMBPA	Barn, Chorley, Bridgnorth, Shropshire	12/10/2017	1	0	1						1				0		0
17/04968/PMBPA	Former Cattle Building At Bowens Cottage, Baveney Wood, Cleobury Mortimer, Shropshire	22/11/2017	1	0	1						1				0		0
15/00125/PMBPA	Barn At Pool Cottage, Seifton Lane, Seifton, Shropshire	20/03/2015	1	0	1	_					1				0		0

	2. Sites with Prior Approval as at 31st March 2018  Prior Appro	oval					Years 1-5	: Forecast	ting (as at	31/03/201	18)	Years 6 -	8: Forecast	ing (as at 31	1/03/2018)	Beyond	Plan Period
Prior Approval	Address	Date of Decision	Net Dwellings	Net Completions	Net Outstanding	2018/19	2019/20	2020/21	2021/22	2022/23	Total	2023/24	2024/25	2025/26	Total	2026+	Total
16/01029/PIAPA 16/02661/PIAPA	Seifton Village Hall, Seifton, Craven Arms, Shropshire, SY8 2DH	16/08/2016	1	0	1						1				0		0
17/04047/PMBPA	Proposed Dwelling North East Of New House Farm, Seifton, Craven Arms, Shropshire	24/10/2017	1	0	1						1				0		0
14/01912/P3JPA	The Old School House, 3A Wharf Road, Ellesmere, Shropshire, SY12 0EJ	24/06/2014	1	0	1						1				0		0
14/02288/PMBPA	Barns At Middle House Farm, Perthy, Ellesmere, Shropshire, SY12 9HT	17/07/2014	3	1	2						2				0		0
15/02591/PMBPA	Proposed Dwelling Barn At Lee Tetchill, Ellesmere, Shropshire	14/09/2015	1	0	1						1				0		0
15/01903/PMBPA	Agricultural Building NW Of Coombys Farm, Severn Side, Highley, Shropshire	28/07/2015	2	0	2						2				0		0
15/01191/PMBPA	Burnt House, Mitnell Lane, Richards Castle, Ludlow, Shropshire, SY8 4EJ	08/05/2015	3	0	3						3				0		0
15/02165/PMBPA	Barn Adjacent Crown Farm, Knowbury, Shropshire	12/08/2015	1	0	1						1				0		0
15/04725/PMBPA	Barn Adjacent To The Long House, Angel Bank, Bitterley, Shropshire	11/01/2016	1	0	1						1				0		0
15/04792/PMBPA	Agricultural Building At Mill Farm, Bitterley, Shropshire	03/12/2015	1	0	1						1				0		0
16/05772/PMBPA	Walks Farm, Greete, Ludlow, Shropshire, SY8 3BS	14/02/2017	1	0	1						1				0		0
17/00029/PMBPA	Mill Farm Barns, Bitterley, Shropshire, SY8 3HF	06/03/2017	1	0	1						1				0		0
14/04626/PMBPA	Land Adjacent To Garbruck, Bellaport Road, Norton In Hales, Shropshire	19/11/2014	1	0	1						1				0		0
15/00305/PMBPA	Park Heath Farm, Soudley, Market Drayton, Shropshire, TF9 2NP	11/02/2015	1	0	1						1				0		0
15/02535/PMBPA	Agricultural Building South East Of Colehurst, Market Drayton, Shropshire	04/09/2015	1	0	1						1				0		0
16/02072/PMBPA	Dairy Shed, Tunstall Farm, Hodnet, Market Drayton, Shropshire, TF9 3JJ	02/09/2016	1	0	1						1				0		0
16/04120/PMBPA	Cherry Tree Arboretum, Cherry Tree Lane, Woore, Shropshire	25/10/2016	1	0	1						1				0		0
17/00627/PMBPA	Barn At Hall Farm, Tern Hill, Market Drayton, Shropshire, TF9 3PU	22/03/2017	1	0	1						1				0		0
17/03341/PMBPA	Proposed Barn Conversion At Springs Farm, Spoonley, Shropshire	28/09/2017	1	0	1						1				0		0
15/01084/PIAPA	Unit 3, Enterprise House, Main, Road, Pontesbury, Shrewsbury, Shropshire, SY5 OPY.	27/05/2015	1	0	1						1				0		0
15/05529/P3MPA	Hedgefields Barn, Edge Farm, East Wall, Shropshire	10/02/2016	1	0	1						1				0		0
17/00263/P3JPA	Ground Floor, 64 High Street, Much Wenlock, Shropshire, TF13 6AE	21/03/2017	1	0	1						1				0		0
17/04186/P3JPA	Former Police Station, Smithfield Road, Much Wenlock, Shropshire, TF13 6BD	08/11/2017	1	0	1						1				0		0
14/03608/P3JPA	1 Cabin Lane, Oswestry, Shropshire, SY11 2DZ	30/09/2014	3	0	3						3				0		0
17/00597/PMBPA	Halston Hall, Whittington, Oswestry, Shropshire, SY11 4NS	28/03/2017	1	0	1						1				0		0

	2. Sites with Prior Approval as at 31st March 2018  Prior Appro	oval					Years 1-5	: Forecast	ing (as at	31/03/201	18)	Years 6 -	8: Forecasti	ing (as at 31	1/03/2018)	Beyond	Plan Period
Prior Approval	Address	Date of Decision	Net Dwellings	Net Completions	Net Outstanding	2018/19	2019/20	2020/21	2021/22	2022/23	Total	2023/24	2024/25	2025/26	Total	2026+	Total
13/03135/P3JPA	The Square, Market Place, Shifnal, Shropshire, TF11 9AX	05/03/2014	6	0	6						6				0		0
13/03254/P3JPA	20 Bradford Street, Shifnal, ShropshireTF11 8AU	07/10/2013	4	0	4						4				0		0
14/03494/PMBPA	Barn At Longmeadow, The Wyke, Shifnal, Shropshire	07/10/2014	1	0	1						1				0		0
14/03590/PMBPA	Barn At Lower Upton Farm, Shifnal, Shropshire	09/10/2014	1	0	1						1				0		0
14/04692/PMBPA	Bolams Brook Farm, Chadwell, Sheriffhales, Newport, Shropshire, TF10 9BG	14/01/2015	1	0	1						1				0		0
15/02389/PIAPA	Ted's Farm Shop, Hunger Hill Farm, Sheriffhales, Shifnal, Shropshire, TF11 8SA	24/07/2015	1	0	1						1				0		0
16/00197/PSDPA	Depot, Brook View Cottage, Tong Forge, Shifnal, Shropshire, TF11 8QD	18/03/2016	1	0	1						1				0		0
17/05782/PIAPA	Ted's Farm Shop, Hunger Hill Farm, Sheriffhales, Shifnal, Shropshire, TF11 8SA	31/01/2018	1	0	1						1				0		0
13/03205/P3JPA	28 Castle Street, Shrewsbury, Shropshire, SY1 2BQ	20/09/2013	6	0	6						6				0		0
13/04982/P3JPA	The Coach House, Crescent Lane, Shrewsbury, Shropshire, SY1 1TR	14/02/2014	1	0	1						1				0		0
14/03023/P3JPA	Wheatland Services Ltd, Showroom, Ford, Shrewsbury, Shropshire, SY5 9LE	08/10/2014	2	0	2						2				0		0
14/04602/PMBPA	School House Farm, Ford Heath, Shrewsbury, Shropshire, SY5 9GD	11/12/2014	2	0	2						2				0		0
15/00389/PMBPA 16/05259/PMBPA	Barn At Moor House Farm, Shoot Hill, Shrewsbury, Shropshire	13/01/2017	1	0	1						1				0		0
15/01827/PMBPA	Barn North West Of Sascott Farm, Ford, Shrewsbury, Shropshire	22/06/2015	1	0	1						1				0		0
15/04721/PMBPA	Hilley Farm, Pentre, Shrewsbury, Shropshire, SY4 1BP	29/04/2016	2	0	2						2				0		0
16/01140/P3JPA	18-20 Castle Street, Shrewsbury, Shropshire, SY1 2AZ	15/04/2016	3	0	3						3				0		0
16/02258/PMBPA	Red House Farm, Little Ness, Shrewsbury, Shropshire, SY4 2LG	18/08/2016	1	0	1						1				0		0
17/00872/P3JPA	22A Castle Street, Shrewsbury, Shropshire, SY1 2AZ	03/05/2017	2	0	2						2				0		0
17/02896/PMBPA	Agricultural Building At Church Farm, Yockleton Road, Cardeston, Ford, Shropshire	11/08/2017	1	0	1						1				0		0
17/03067/PMBPA	Agricultural Building Conversion, Astley, Shrewsbury, Shropshire	04/09/2017	1	0	1						1				0		0
14/05605/PMBPA	Shawbury Grove Farm, Bings Heath, Astley, Shrewsbury, Shropshire, SY4 4BY	11/02/2015	1	0	1						1				0		0
15/01800/PMBPA	Barns Adjacent To Aprocto, Aston, Wem, Shropshire, SY4 5JH	26/06/2015	2	0	2						2				0		0
15/02578/PMBPA	Barn At Silverdale, Butlers Bank, Shawbury, Shropshire	01/10/2015	1	0	1						1				0		0
16/01380/PMBPA	Painsbrook Farm, Painsbrook Lane, Hadnall, Shrewsbury, Shropshire, SY4 4BA	02/06/2016	1	0	1						1				0		0
16/01435/PMBPA	Barn At 14 Myddlewood, Myddle, Shropshire	26/05/2016	2	0	2						2				0		0
16/05832/PMBPA	Building At Moss Farm, Muckleton Lane, Edgebolton, Shrewsbury, Shropshire, SY4 4HF	21/02/2017	1	0	1						1				0		0
17/03710/P3JPA	118 Church Street, Shawbury, Shropshire, SY4 4NH	04/10/2017	3	0	3						3				0		0
15/04370/PMBPA	Ash Wood, Church Lane, Ash Magna, Whitchurch, Shropshire, SY13 4EA	16/12/2015	3	0	3						3				0		0

Appendix C. Sites with Prior Approval as at 31st March 2018

	Prior Appro	val					Years 1-5	: Forecast	ing (as at	31/03/201	.8)	Years 6 -	8: Forecast	ing (as at 31	./03/2018)	Beyond	Plan Period
Prior Approval	Address	Date of Decision	Net Dwellings	Net Completions	Net Outstanding	2018/19	2019/20	2020/21	2021/22	2022/23	Total	2023/24	2024/25	2025/26	Total	2026+	Total
16/03679/PMBPA	Chinnel Farm, Mile Bank, Whitchurch, Shropshire, SY13 4JY	14/11/2016	1	0	1						1				0		0
Agricultural Building At Bank House, Dark Lane, Old Woodhouses, Whitchurch, Shropshire		07/11/2017	1	0	1						1				0		0
											127				0		0

10% Reduction: 13 10% Reduction: 0 10% Reduction: 0

Total: 114 Total: 0 Total: 0

## Appendix D. Sites with a 'resolution to grant' Planning Permission as at 31st March 2018

						Years 1-5	Forecast	ing (as at	31/03/201	8)	Years 6 - 8	8: Forecasti	ng (as at 31	/03/2018)	Beyond Pl	an Period	
Planning Application	Address	Deliverability	Net Dwellings	Net Completions	Net Outstanding	2018/19	2019/20	2020/21	2021/22	2022/23	Total	2023/24	2024/25	2025/26	Total	2026+	Total
18/00106/FUL	Whiteladies Farm, Shackerley Lane, Cosford, Albrighton, Wolverhampton, Shropshire, WV8 1QZ	Conversion of an existing building. Resolution to grant subject to completion of a S106 Legal Agreement (completed post 31/03/2018).	1	0	1						1				0		0
12/01319/FUL	3 Market Square, Bishops Castle, Shropshire, SY9 5BN	Selected redevelopment of brownfield sites. Site within a settlements development boundary where the settlement has been identified as a suitable location for infill/windfall development within the SAMDev Plan.	2	0	2						2				0		0
17/03644/FUL	Proposed Affordable Dwelling Field North Of Lower Farm, Medlicott, Bishops Castle, Shropshire	Affordable housing / rural worker / agricultural dwellings. Resolution to grant subject to completion of a S106 Legal Agreement (completed post 31/03/2018).	1	0	1						1				0		0
14/02693/OUT	Shropshire Council Offices, Westgate, Bridgnorth, Shropshire, WV16 5AA	Brownfield site within a settlement development boundary. Landowner has confirmed that they are continuing to seek to secure the site for development.	40	0	40						40				0		0
16/05142/OUT	Dudmaston Stud, Tuckhill, Six Ashes, Bridgnorth, Shropshire, WV15 6EW	Affordable housing / rural worker / agricultural dwellings. Resolution to grant subject to completion of a S106 Legal Agreement (completed post 31/03/2018).	1	0	1						1				0		0
16/05343/FUL	Proposed Agricultural Workers Dwelling At Manor Farm, Manor Farm Lane, Oldbury, Bridgnorth, Shropshire	Affordable housing / rural worker / agricultural dwellings.	1	0	1						1				0		0
17/00273/FUL	Proposed Development Land To The East Of Old Mill Lane, Oldbury, Bridgnorth, Shropshire	Affordable housing / rural worker / agricultural dwellings. Resolution to grant subject to completion of a S106 Legal Agreement (completed post 31/03/2018).	1	0	1						1				0		0
17/00275/FUL	Proposed Development Land To The East Of Old Mill Lane, Oldbury, Bridgnorth, Shropshire	Affordable housing / rural worker / agricultural dwellings. Resolution to grant subject to completion of a S106 Legal Agreement (completed post 31/03/2018).	1	0	1						1				0		0
17/01556/FUL	Hermitage Cottage, Bridgnorth, Shropshire, WV15 5HW	Conversion of an existing building.	7	0	7						7				0		0
17/02756/FUL	Proposed Affordable Dwelling NW Of High House Farm, Fenn Green, Alveley, Shropshire	Affordable housing / rural worker / agricultural dwellings. Resolution to grant subject to completion of a S106 Legal Agreement (completed post 31/03/2018).	1	0	1						1				0		0
17/02852/FUL	Proposed Affordable Dwelling At Woundale, Bridgnorth, Shropshire	Affordable housing / rural worker / agricultural dwellings. Resolution to grant subject to completion of a S106 Legal Agreement (completed post 31/03/2018).	1	0	1						1				0		0
17/02864/FUL	Proposed Affordable Dwelling Land NE Of Monkhopton, Bridgnorth, Shropshire	Affordable housing / rural worker / agricultural dwellings.	1	0	1						1				0		0
17/06146/FUL	Gatacre Hall, Gatacre, Claverley, Wolverhampton, Shropshire, WV5 7AW	Conversion of an existing building. Resolution to grant subject to completion of a S106 Legal Agreement (completed post 31/03/2018).	7	0	7						7				0		0

		Planning Application					Years 1-5	: Forecast	ing (as at	31/03/201	.8)	Years 6 -	8: Forecasti	ing (as at 31	/03/2018)	Beyond P	lan Period
Planning Application	Address	Deliverability	Net Dwellings	Net Completions	Net Outstanding	2018/19	2019/20	2020/21	2021/22	2022/23	Total	2023/24	2024/25	2025/26	Total	2026+	Total
16/05366/FUL	Hall Farm, Picklescott, Shrewsbury, Church Stretton, Shropshire, SY6 6NR	Conversion of an existing building. Resolution to grant subject to completion of a S106 Legal Agreement (completed post 31/03/2018).	3	0	3						3				0		0
17/04907/FUL	Land Adj Heath House, Leebotwood, Church Stretton, Shropshire, SY6 7JP	Affordable housing / rural worker / agricultural dwellings. Resolution to grant subject to completion of a S106 Legal Agreement (completed post 31/03/2018).	1	0	1						1				0		0
17/05225/FUL	Affordable Dwelling Opposite Yules Bank, Soudley, Shropshire	Affordable housing / rural worker / agricultural dwellings. Resolution to grant subject to completion of a S106 Legal Agreement (completed post 31/03/2018).	1	0	1						1				0		0
14/02608/FUL	Sunnyside, Kinlet, Bewdley, DY12 3BU	Affordable housing / rural worker / agricultural dwellings.	1	0	1						0				0		0
17/04272/FUL	Proposed Affordable Dwelling NW Of Rose Cottage, Neen Sollars, Shropshire	Affordable housing / rural worker / agricultural dwellings.	1	0	1						1				0		0
17/03158/FUL	Proposed Affordable Dwelling East Of Red House, Upper Hayton, Shropshire	Affordable housing / rural worker / agricultural dwellings. Resolution to grant subject to completion of a S106 Legal Agreement (completed post 31/03/2018).	1	0	1						1				0		0
17/05915/OUT	Proposed Residential Development Land North Of Garage Cottage, Westhope, Shropshire	Resolution to grant subject to completion of a S106 Legal Agreement (completed post 31/03/2018).	5	0	5						5				0		0
16/05509/FUL	Brooklands Farm, Dudleston, Ellesmere, Shropshire, SY12 9JG	Affordable housing / rural worker / agricultural dwellings.	1	0	1						1				0		0
17/02540/FUL	Proposed Local Needs Dwelling East Of Brookfields, Lyneal, Ellesmere, Shropshire	Affordable housing / rural worker / agricultural dwellings. Resolution to grant subject to completion of a S106 Legal Agreement (completed post 31/03/2018).	1	0	1						1				0		0
15/05079/OUT	Land To The East Of Covert Lane, Chelmarsh, Bridgnorth, Shropshire	Affordable housing / rural worker / agricultural dwellings.	1	0	1						1				0		0
16/03096/OUT	Proposed Residential Development East Of Fishmore Road, Ludlow, Shropshire	Sites within a settlements development boundary where the settlement has been identified as a suitable location for infill/windfall development within the SAMDev Plan. Selected redevelopment of brownfield sites. Planning Permission granted after the 31st March 2018.	74	0	74					36	36	36	2		38		0
17/01015/FUL	Proposed Affordable Dwelling North Of The Nook, Clee Hill Road, Burford, Shropshire	Affordable housing / rural worker / agricultural dwellings. Resolution to grant subject to completion of a S106 Legal Agreement (completed post 31/03/2018).	1	0	1						1				0		0
16/02085/FUL	Land East Of New House Farm, Hatton, Hinstock, Shropshire	Affordable housing / rural worker / agricultural dwellings.	1	0	1						1				0		0
18/00137/FUL	Sandyford Farm, Audlem Road, Woore, CW3 9RN	Conversion of an existing building. Resolution to grant subject to completion of a S106 Legal Agreement (completed post 31/03/2018).	3	0	3						3				0		0
09/01742/FUL	Erection Of An Affordable Dwelling, Drury Lane, Minsterley, Shrewsbury, Shropshire	Conversion of an existing building. Resolution to grant subject to completion of a S106 Legal Agreement (completed post 31/03/2018).	1	0	1						1				0		0

		Planning Application Years 1-5: Forecasting (as at 31/03/2018) Years 6 - 8: Forecasting (as at 31/03/2018) Beyond Plan Period				lan Period											
Planning Application	Address	Deliverability	Net Dwellings	Net Completions	Net Outstanding	2018/19	2019/20	2020/21	2021/22	2022/23	Total	2023/24	2024/25	2025/26	Total	2026+	Total
14/04998/OUT	Land Adj To 2 & 3 Brook Villas, Brookside, Pontesbury, Shrewsbury, Shropshire, SY5 ORY	Site within a settlements development boundary where the settlement has been identified as a suitable location for infill/windfall development within the SAMDev Plan.  Resolution to grant subject to completion of a \$106 Legal Agreement (completed post 31/03/2018).	1	0	1						1				0		0
17/03490/FUL	Proposed Affordable Dwelling To The East Of Bourton Road, Much Wenlock, Shropshire	Affordable housing / rural worker / agricultural dwellings. Resolution to grant subject to completion of a S106 Legal Agreement (completed post 31/03/2018).	1	0	1						1				0		0
13/04770/FUL	(Miners Cottage), Middle Forest, Wern Y Wiel, Treflach, Oswestry, Shropshire, SY10 9HT	Conversion of existing building.	1	0	1						1				0		0
14/02994/FUL	Lynstead, Bellan Lane, Trefonen, Oswestry, Shropshire, SY10 9DQ	Conversion of existing building.	1	0	1						1				0		0
17/01399/OUT	The Elms, Middleton, Oswestry, Shropshire, SY11 4LT	Affordable housing / rural worker / agricultural dwellings.	1	0	1						1				0		0
12/04143/FUL	Shackerley Mill House, Mill Lane, Albrighton, Shropshire, WV7 3ND	Conversion of existing building.	1	0	1						1				0		0
17/01145/FUL	Barn At Village Farm, Sheriffhales, Shifnal, Shropshire, TF11 8RD	Conversion of an existing building. Resolution to grant subject to completion of a S106 Legal Agreement (completed post 31/03/2018).	1	0	1						1				0		0
12/00331/FUL	86 The Mount, Shrewsbury, Shropshire, SY3 8PL	Conversion of existing building.	1	0	1						1				0		0
13/01893/FUL	43 The Crescent, Montford Bridge, Shrewsbury, SY4 1EA	Conversion of existing building.	1	0	1						1				0		0
14/05257/FUL	Proposed Dwelling Adj Hopton Farm, Nesscliffe, Shrewsbury, Shropshire	Affordable housing / rural worker / agricultural dwellings.	1	0	1						1				0		0
15/00921/OUT	146 Whitchurch Road, Shrewsbury, Shropshire, SY1 4EJ	Site within a settlements development boundary where the settlement has been identified as a suitable location for infill/windfall development within the SAMDev Plan.  Resolution to grant subject to completion of a \$106 Legal Agreement (completed post 31/03/2018).	1	0	1						1				0		0
15/02594/FUL	Basement At Hairdressing Studio, 1A Fish Street, Shrewsbury, Shropshire, SY1 1UR		1	0	1						1				0		0
17/02021/FUL	Land North East Of Upper House Farm, Longnor, Shrewsbury, Shropshire	Affordable housing / rural worker / agricultural dwellings.	2	0	2						2				0		0
17/02154/OUT	Land Adj Station Bungalow, Ford, Shrewsbury, Shropshire	Resolution to grant subject to completion of a \$106 Legal Agreement (completed post 31/03/2018).	1	0	1						1				0		0
17/02420/FUL	Proposed Affordable Dwelling To The East Of Rodefern Lane, Great Ness, Montford Bridge, Shropshire	Affordable housing / rural worker / agricultural dwellings.	1	0	1						1				0		0
17/02705/FUL	Dovecote Barn, Fitz, Shrewsbury, Shropshire, SY4 3AS	Conversion of an existing building. Resolution to grant subject to completion of a S106 Legal Agreement (completed post 31/03/2018).	1	0	1						1				0		0

Appendix D. Sites with a 'resolution to grant' Planning Permission as at 31st March 2018

						Years 1-5	: Forecasti	ing (as at	31/03/201	8)	Years 6 -	8: Forecasti	ng (as at 31	/03/2018)	Beyond P	lan Period	
Planning Application	Address	Deliverability	Net Dwellings	Net Completions	Net Outstanding	2018/19	2019/20	2020/21	2021/22	2022/23	Total	2023/24	2024/25	2025/26	Total	2026+	Total
17/03171/FUL	Proposed Conversion, Outbuilding At Cound Cottage, Cound, Shrewsbury, Shropshire	Conversion of an existing building. Resolution to grant subject to completion of a S106 Legal Agreement (completed post 31/03/2018).	1	0	1						1				0		0
17/04556/FUL	Proposed Barn Conversions At Bayston Farm, Burgs Lane, Bayston Hill, Shrewsbury, Shropshire	Conversion of an existing building. Resolution to grant subject to completion of a S106 Legal Agreement (completed post 31/03/2018).	6	0	6						6				0		0
17/05409/FUL	Proposed Local Needs Dwelling SE Of Lawnswood, Wattlesborough, Halfway House, Shropshire	Affordable housing / rural worker / agricultural dwellings. Resolution to grant subject to completion of a \$106 Legal Agreement (completed post 31/03/2018).	1	0	1						1				0		0
18/00553/FUL	Mereside Butchers, 33 Mereside, Shrewsbury, Shropshire, SY2 6LF	Conversion of an existing building. Resolution to grant subject to completion of a S106 Legal Agreement (completed post 31/03/2018).	2	0	2						2				0		0
16/03056/OUT	The Farms, Whixall, Whitchurch, Shropshire, SY13 2SB	Affordable housing / rural worker / agricultural dwellings.	1	0	1						1				0		0
17/04766/FUL	Land Adjacent To St Andrews Church, Stanton Upon Hine Heath, Shropshire	Affordable housing / rural worker / agricultural dwellings.	1	0	1						1				0		0
13/01405/OUT	Land East Of Black Park Road, Black Park, Whitchurch, Shropshire	Selected redevelopment of brownfield sites.	60	0	60			10	25	25	60				0		0
14/00086/FUL	Holiday Cottage, Ivy Farm, Broughall, Whitchurch, Shropshire, SY13 4EE	Conversion of existing building. Resolution to grant subject to completion of a S106 Legal Agreement (completed post 31/03/2018).	1	0	1						1				0		0
17/04470/FUL	Land To The North Of Station Road, Prees, Shropshire	Resolution to grant subject to completion of a S106 Legal Agreement (completed post 31/03/2018).	13	0	13						13				0		0
18/00002/VAR	Bon Accueil, The Broadlands, Alkington, Whitchurch, Shropshire, SY13 3NE	Conversion of an existing building.	1	0	1						1				0		0
18/01038/FUL	Dunroamin, Wem Lane, Soulton, Wem, SY4 5RT	Resolution to grant subject to completion of a S106 Legal Agreement (completed post 31/03/2018).	0	0	0						0				0		0
					265						226				38		0

 10% Reduction:
 23
 10% Reduction:
 4
 10% Reduction:
 0

 Total:
 203
 Total:
 34
 Total:
 0

## Justification:

Existing Local Plan sites or proposed SAMDev Plan sites.

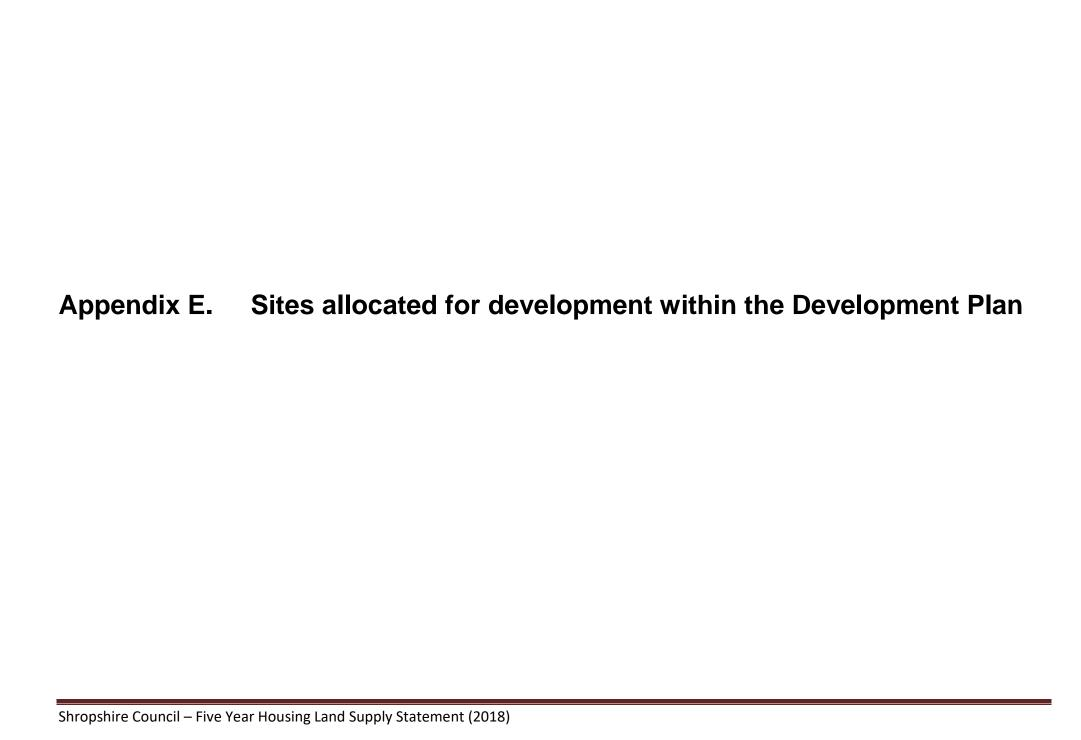
Sites within a settlements development boundary where the settlement has been identified as a suitable location for infill/windfall development within the SAMDev Plan.

Affordable housing / rural worker / agricultural dwellings.

Conversion of an existing building, including barns.

Selected redevelopment of brownfield sites.

Resolution to grant subject to completion of a S106 Legal Agreement (completed post 31/03/2018).



Allocation Reference	ocation Address	Suitability	Availability	Deliverability Assessment Achievability	Viability	Summary	Net	Net	Net	2018/19	2019/20	: Forecastin	2021/22		Total	2023/24	2024/25	ing (as at 31/ 2025/26		2026+	Plan Period Total
Allocation Reference	Address	Suitability	Availability	Achievability	Viability	Summary	Dwellings	Completions	Outstanding	2010/19	2019/20	2020/21	2021/22	2022/23	Total	2023/24	2024/23	2023/20	TOTAL	2020+	TOTAL
ALB002	Land at White Acres, Albrighton	Allocated site.	Permission in 2015. A further part of the site has subsequently been	Represented through the site allocation process.  No known impediments to the availability of the site.  Development company established. Willing landowners for whole site. Part of the site was granted Planning Permission in 2015. A further part of the site has subsequently been granted Planning Permission after the 31st March 2018.	No known viability concerns.	Represented through the site allocation process.  No known impediments to the availability of the site.  Development company established.  Willing landowners for whole site.  Part of the site was granted Planning  Permission in 2015. A further part of the site has subsequently been granted Planning  Permission after the 31st March 2018.	131	0	131				19	25	44	25	25	25	75	12	12
ALB003	Land East of Shaw Lane, Albrighton	Allocated site.	Site promoted through the site allocation process.  No known impediments to the availability of the site.  Site in single ownership.	Site promoted through the site allocation process. Planning Application granted for first phase of the development. Second phase expected to follow on.	No known viability concerns.	Small greenfield site within village development boundary. Sustainable development. No fundamental planning issues. Likely to be delivered. Planning Permission granted for first phase of the development (3 dwellings). Second phase expected to follow on.	17	0	17				17		17				0		0
BISH013	Schoolhouse Lane East, Bishop's Castle	Allocated site.	Site promoted through the site allocation process.  No known impediments to the availability of the site.  Single landowner.	Site promoted through the site allocation process. Indicative layout submitted to demonstrate delivery.	No known viability concerns	Straightforward greenfield site. Town Council support. Site deliverable, with expected delivery over years 3-5.	40	0	40			15	15	10	40				0		0
BUCK001	Timber/Station Yard, Bucknell	Allocated site.	Site promoted through the site allocation process. Site in Clun catchment area, so potentially subject to waste water treatment constraint, however the applicant has undertaken further discussions with Severn Trent Water and it is believed that the discharge standards at Bucknell could enable development to proceed. Detailed evidence to satisfy HRA being developed to supplement the Planning Application.	Site promoted through the site allocation process. Full Planning Application pending consideration for 50 dwellings. Applicant has undertaken further discussions with Severn Trent Water and it is believed that the discharge standards at Bucknell could enable development to proceed. Detailed evidence to satisfy HRA being developed to supplement the Planning Application. Total site capacity 70 dwellings.	Known viability constraints. Any issues have been overcome by increasing number of dwellings through an extension of the site.	Brownfield site within settlement. Phosphate stripping technology designed to reduce phosphate by 75% from sewage treatment works discharging to the Clun river catchment now installed at the Clun sewage works. Planning Application (13/03241/FUL) currently pending consideration. Development consortium promoting site. Likely to be delivered 2020/21 onwards.	70	0	70			10	10	10	30	10	10	10	30	10	10
CHIR001	Land to the rear of Horseshoe Road, Chirbury	Allocated site.	Site promoted through the site allocation process.  No known impediments to the availability of the site.  One landowner (Estate).	Site promoted through the site allocation process. Landowner proposes two phases of development.	No known viability concerns. Straightforward greenfield site	Straightforward sustainable greenfield site in single land ownership (Estate) with Parish Council support. Landowner proposing development in 2 phases.	30	0	30				15	15	30				0		0
CLUN002	Land at Turnpike Meadow, Clun	Allocated site.	Site promoted through the site allocation process. Site in Clun catchment area, so waste water treatment constraint awaiting investment by STW - in a current	Site promoted through the site allocation process. Outline Planning Application pending consideration for 38 dwellings. Application will not be progressed pending STW treatment works upgrade programmed for 2018.	Known viability constraints overcome by increasing the number of dwellings within the development through an extension of the site.	Greenfield site on edge of settlement. Phosphate stripping technology designed to reduce phosphate by 75% from sewage treatment works discharging to the Clun river catchment now installed at the Clun sewage works. Outline Planning Application has been subject to a HRA which concluded that "Planning applications connecting to sewage treatment works in the Clun Catchment are considered to have no likely significant effect alone or in combination due to the upgraded phosphate stripping now installed".	60	0	60			10	25	25	60				0		0
LYD007	South of the Telephone Exchange, Lydbury North	Allocated site.	Site promoted through the site allocation process. Site in Clun catchment area, so waste water treatment constraint awaiting investment by STW - in a current programme and due at 2018. Single landowner. Planning Application pending decision for 8 dwellings.	Site promoted through the site allocation process. Indicative layout provided for the development. Likely to be delivered from 2018 onward, following the programmed improvements to the Clun waste water treatment works. Planning Application pending decision for 8 dwellings.	No known viability concerns. Planning Application pending decision for 8 dwellings.	Small greenfield site on edge of settlement. Highway junction improvement required. Phosphate stripping technology designed to reduce phosphate by 75% from sewage treatment works discharging to the Clun river catchment now installed at the Clun sewage works.  Outline Planning Application has been subject to a HRA which concluded that "Planning applications connecting to sewage treatment works in the Clun Catchment are considered to have no likely significant effect alone or in combination due to the upgraded phosphate stripping now installed". Planning Application pending decision for 8 dwellings.	8	0	8			4	4		8				O		O

Allo	ocation			Deliverability Assessment	t						Years 1-5	: Forecastin	ng (as at 31/0	03/2018)		Years 6 -	8: Forecastin	ng (as at 31/0	)3/2018)	Beyond F	Plan Period
Allocation Reference	Address	Suitability	Availability	Achievability	Viability	Summary	Net Dwellings	Net Completions	Net Outstanding	2018/19	2019/20	2020/21	2021/22	2022/23	Total	2023/24	2024/25	2025/26	Total	2026+	Total
LYD008	North of the Telephone Exchange, Lydbury North	Allocated site.	Site promoted through the site allocation process.  Site in Clun catchment area, so waste water treatment constraint awaiting investment by STW - in a current programme and due at 2018.  Single landowner.	Site promoted through the site allocation process. Indicative layout provided for the development. Likely to be delivered from 2018 onward, following the programmed improvements to the Clun waste water treatment works.	No known viability concerns.	Small greenfield site on edge of settlement. Phosphate stripping technology designed to reduce phosphate by 75% from sewage treatment works discharging to the Clun river catchment now installed at the Clun sewage works.  Highway junction improvement required.  Likely to be delivered.	5	0	5					5	5				0		0
LYD009	Former Garage, Lydbury North	Allocated site.	Site promoted through the site allocation process.  Site in Clun catchment area, so waste water treatment constraint awaiting investment by STW - in a current programme and due at 2018. Single landowner.  Former garage site so ground contamination requiring remediation but small site. Garage in short term storage use - no legal impediment.	Site promoted through the site allocation process. Owner intends to pursue redevelopment once water quality issue resolved (2018). Likely to be delivered after 2018 and beyond the current five year period, following the programmed improvements to the Clun waste water treatment works.	Contaminated site. Viability addressed by type and layout of residential development.	Small brownfield site within settlement. No planning issues of principle except overall Clun Catchment water quality issue – to be resolved by upgrade of STW treatment works. Contaminated site. Viability addressed by type and layout of residential development. Likely to be delivered outside the five year period, after 2018 when treatment works programmed for implementation are completed and other sites in the settlement are built out.	2	0	2						0		2		2		0
LYD011	Land adjacent to Church Close, Lydbury North	Allocated site.	Site promoted through the site allocation process. Site in Clun catchment area, so waste water treatment constraint awaiting investment by STW - in a current programme and due at 2018. Single landowner. Highway and culvert improvement required alongside development.	Site promoted through the site allocation process. Indicative layout provided for the development. Likely to be delivered from 2018 onward, following the programmed improvements to the Clun waste water treatment works.	No known viability concerns.	Small greenfield site within settlement boundary. No planning issues of principle except overall Clun Catchment water quality issue – to be resolved by upgrade of STW treatment works. Highway and culvert improvement required alongside development but achievable. Likely to be delivered from 2018 onward, following the programmed improvements to the Clun waste water treatment works.	4	0	4						0	4			4		0
BRID001/BRID020b	Land North of Wenlock Road, Tasley, Bridgnorth	Allocated site.	Site promoted through the site allocation process.  New junction onto A458 required. Linked to relocation of Livestock Market although redevelopment of BRID20b (and associated BRID020a) not dependent on the relocation happening in advance. The intention is to first develop BRID020b to provide the capital for further works. Residential development on this component of the site to progress before the relocation of the Livestock Market. Single major landowner (Tasley Estates) including site for relocation of Livestock Market.	Site promoted through the site allocation process. Site promoter is the principal employment land/buildings provider in Bridgnorth with track record of delivery.	Major project but housing cross-subsidises infrastructure investment, relocation of livestock market and provision of serviced employment land. Residential development on part of this site (BRID020b) can occur prior to the relocation of the livestock market.	Site on edge of town including redevelopment of Livestock Market site - sustainable development with no fundamental planning issues affecting suitability. New junction onto A458 required.  Whilst linked to relocation of Livestock Market, redevelopment of BRID20b (and associated BRID020a) not dependent on the relocation happening in advance. Site promoted by principal employment land/buildings provider in Bridgnorth with track record of delivery. Detailed site investigations in hand prior to submission of planning application. Likely to be delivered over years 3-6. Build rates are informed by the deliverability statement produced by the landowner.	200	0	200			20	63	63	146	54			54		0
BRID020a	Land North of Church Lane, Tasley, Bridgnorth	Allocated site.	Site promoted through the site allocation process.  Access to the site through BRIDO01/BRIDO20b.  The intention is to first develop BRID020b to provide the capital for further works. Residential development on this component of the site to progress before the relocation of the Livestock Market. Single major landowner (Tasley Estates).	Site promoted through the site allocation process. Access to the site through BRID001/BRID020b. Site promoted by principal employment land/buildings provider in Bridgnorth with track record of delivery.	Major project linked to BRID001 and BRID020b but housing cross-subsidises infrastructure investment, relocation of livestock market and provision of serviced employment land. Residential development on this site can commence before relocation of the livestock market.	Site on edge of town - sustainable development with no fundamental planning issues affecting suitability. Access to the site through BRID001/BRID020b. Intention is to commence BRID020b, with BRID001 and BRID020a following on. Works can commence prior to the relocation of the Livestock Market. Single major landowner (Tasley Estates) including site for relocation of Livestock Market. Housing cross-subsidises infrastructure investment, relocation of livestock market and provision of serviced employment land. Likely to be delivered from year 6 onwards, following BRID20b and BRID001. Build rates are informed by the deliverability statement produced by the landowner.	300	0	300						0	9	63	63	135	165	165
DITT005	Land opposite 6 Station Road, Ditton Priors	Allocated site.	Site promoted through the site allocation process.  No known impediments to the	Site promoted through the site allocation process. Outline Planning Application granted	No known viability concerns.	Straightforward small greenfield site in sustainable settlement. Outline Planning	0	0	0						0				0		0
	inoad, Dittoir i nors		availability of the site.	for up to 16 dwellings.		Application granted. High likelihood of delivery.												<u>                                     </u>			

Allo	ocation		nt within the Development Plan	Deliverability Assessment	1						Years 1-5	: Forecastin	g (as at 31/0	03/2018)		Years 6 -	8: Forecastii	ng (as at 31/0	03/2018)	Beyond F	Plan Period
Allocation Reference	Address	Suitability	Availability	Achievability	Viability	Summary	Net Dwellings	Net Completions	Net Outstanding	2018/19	2019/20	2020/21	2021/22	2022/23	Total	2023/24	2024/25	2025/26	Total	2026+	Total
CSTR018	School Playing Fields, Church Stretton	Allocated site.	Shropshire Council owned school playing field – development dependent on provision of replacement facilities involving land exchange. Application pending consideration on the site. Revised scheme layout indicates capacity for 37 dwellings.	Site promoted through the site allocation process. Revised scheme layout indicates capacity for 37 dwellings.	Dependent on land exchange values, cost of provision of replacement facilities and housing yield. Discussions suggest that the development will be viable.	Shropshire Council owned school playing field – development dependent on provision of replacement facilities involving land exchange. Application pending consideration on the site. Revised scheme layout indicates capacity for 37 dwellings.	37	0	37				20	17	37				0		0
CSTR019	Battlefield to rear of Oaks Road/Alison Road, Church Stretton	Allocated site.	Site promoted through the site allocation process. Two landowners - agreement in place. No known impediments to the availability of the site. Outline Planning Permission granted on this site. Reserved Matters Application pending consideration.	Outline Planning Application granted for up to 52 dwellings. Reserved	Outline Planning Application granted for up to 52 dwellings. Reserved Matters Application pending consideration.	Greenfield site on the edge of the settlement, within the settlement boundary. Outline Planning Application granted for up to 52 dwellings. Reserved Matters Application pending consideration.	0	0	0						0				0		0
СМО002	Land off Tenbury Road, Cleobury Mortimer	Allocated site.	Site promoted through the site allocation process.  No known impediments to the availability of the site.	Site promoted through the site allocation process. Outline Planning Application granted for 12 dwellings. Reserved Matters Application pending consideration for the erection of 22 dwellings.	No known viability concerns.	Straightforward small greenfield site on edge of settlement, within the settlement boundary. Single land ownership. No fundamental planning issues. Parish Council support. Outline Planning Application granted and Reserved Matters Application pending consideration for the development. Likely to be delivered.	0	0	0						0				0		0
СМО005	Land at New House Farm, Cleobury Mortimer	Allocated site.	Site promoted through the site allocation process.  Development subject to access off Tenbury Road or via adjoining site off Tenbury Road (CMO002).	Site promoted through the site allocation process. Planning application expected within the next year with build out complete within the next 5 years.		Straightforward small greenfield site on edge of settlement, within the settlement boundary. Single land ownership. No fundamental planning issues. Parish Council support. Likely to be delivered following completion of CMO002, which recently had Reserved Matters Approved.	7	0	7				7		7				0		0
KLT001	Land off Little Stocks Close, Kinlet	Allocated site.	Site promoted through the site allocation process. Part of site has been transferred to a Registered Social Landlord (RSL), the remainder is owned by the Estate. Planning Permissions granted on both aspects of the site and phase 1 has been built out. No known impediments to the availability of the site.	Site promoted through the site allocation process. Full Planning Application (14/00897/FUL) granted for 8 dwellings. Approved development has been completed. Outline Application (14/03189/OUT) granted for a further 15 dwellings. Likely to be delivered. Total site capacity 23 dwellings.	No known viability concerns.	Straightforward greenfield site on edge of settlement. RSL involvement. Full Application granted for 8 dwellings has been completed. Outline Application granted for 15 dwellings likely to be delivered.	0	0	0						0				0		0
CRAV002	Land off Watling Street, Craven Arms	Allocated site.	Development completed.	Development completed.	Development completed.	Development completed.	0	0	0						0				0		0
CRAV003 & CRAV009	Land between Watling Street and Brook Road, Craven Arms	Allocated site.	Site promoted through the site allocation process. Surface water flood risk affects part of combined site but can be accommodated through a SUDS scheme requiring all of CRAV009 for provision of swales and balancing ponds for flood storage capacity.	Site promoted through the site allocation process. Indicative layout and other supporting information provided. No developer involvement but willing landowner with track record of releasing land for development of the town. Development linked to provision of northern highway access to town, and landowners to form part of delivery partnership.	Significant constraints but supporting information provided, therefore the site is still considered viable.	Greenfield site within settlement - sustainable development subject to widening of Watling Street and provision of new junction (landowners to form part of delivery partnership), retention of veteran trees and flood storage capacity provision.  Site promoted with indicative layout and other supporting information.  No developer involvement but willing landowner with track record of releasing land for development of the town.  Town Council support.  Likely to be delivered from 2021/22.	235	0	235				20	36	56	36	36	36	108	71	71
CRAV004 & CRAV010	Land off Watling Street East, Craven Arms	Allocated site.	Site promoted through the site allocation process.  No highway access constraint at this point on Watling Street.  No known impediments to the availability of the site.  Planning Application for phase 1 pending consideration.	Site promoted through the site allocation process. The site is now owned by a developer (Shropshire Housing Group) who are pursuing development of the site. Planning Application for phase 1 pending consideration.	Some viability risk resulting from archaeological interest, but earlier evaluation indicates no fundamental constraints - potential impact limited to reduction in site capacity.	Greenfield site on edge of settlement. Planning Application 18/04931/FUL pending consideration for phase 1 of the development. Known archaeological interest not considered to raise fundamental concerns in view of earlier evaluation (1991). Town Council support. Likely to be delivered.	60	0	60		10	25	25		60				0		0
CRAV024	Land adjoining Clun Road / Sycamore Close, Craven Arms		Site promoted through the site allocation process.  No highway access constraint at this point on Watling Street.  No known impediments to the availability of the site.	Site promoted through the site allocation process.  No developer involvement but willing landowner with track record of releasing land for development of the town.	constraints.	Greenfield site within edge of settlement. Sustainable development. No fundamental planning issues. Town Council support. Likely to be delivered following other allocations in the town.	25	0	25						0				0	25	25

Appendix E. Sites allocated for development within the Development Plan

	ocation	·	it within the Development Plan	Deliverability Assessment							Years 1-5	: Forecastir	ng (as at 31/	03/2018)		Years 6 -	8: Forecasti	ing (as at 31/	03/2018)	Beyond P	Plan Period
Allocation Reference	Address	Suitability	Availability	Achievability	Viability	Summary	Net Dwellings	Net Completions	Net Outstanding	2018/19	2019/20	2020/21	2021/22	2022/23	Total	2023/24	2024/25	2025/26	Total	2026+	Total
CRAV030	Land at Newington Farmstead, Craven Arms	Allocated site.	Site promoted through the site allocation process.  No known impediments to the availability of the site.	Site promoted through the site allocation process. Detailed submission including indicative layout provided. Owners in negotiation with Highways Agency regarding A49 junction to serve adjoining abattoir development, with scope to also serve this site (but site has separate access in any event). Development likely to follow first phase of adjoining abattoir development which provides replacement livestock storage and releases site for redevelopment - so towards end of years 1-5.	No known viability constraints.	Brownfield site on edge of settlement. No fundamental issues subject to suitable scheme safeguarding heritage value of existing buildings. Likely to be delivered. Development likely to follow first phase of adjoining abattoir development which provides replacement livestock storage and releases site for redevelopment - so towards end of years 1-5.	5	0	5						0			5	5		0
СО002а & СО002Ь	Land to the West of Cockshutt	Allocated site.	Site promoted through the site allocation process. Straightforward small greenfield site. No known impediments to the availability of the site.	Site promoted through the site allocation process. Full Application granted for 4 dwellings on CO002b. Total site capacity considered to be 10 dwellings. Site promoter identified and likely to be delivered.	No major viability issues noted to date.	Straightforward small greenfield site. Updated Highway evidence assessed and found to demonstrate delivery. Parish Council support. Full Planning Application on CO002b granted with remainder of the site to follow on. Likely to be delivered.	6	0	6			6			6				0		0
CO005 & CO0023	Land at Cockshutt House Farm and Land South of Kenwick Road, Cockshutt	Allocated site.	Site promoted through the site allocation process. Site considered deliverable. No known impediments to the availability of the site. Two outline applications (two and three dwellings respectively) have been approved on the site.	Site promoted through the site allocation process. Two outline applications (two and three dwellings respectively) have been approved on the site.	Two outline applications (two and three dwellings respectively) have been approved on the site.	Straightforward small greenfield site with no fundamental planning issues and Parish Council support. Two outline applications (two and three dwellings respectively) have been approved on the site. Likely to be delivered.	0	0	0						0				0		0
CO018	Land South of Chapel House Farm, Cockshutt	Allocated site.	Site promoted through the site allocation process. Site considered deliverable. No known impediments to the availability of the site. Planning Permission granted on the site.	Site promoted through the site allocation process. Planning Permission granted on the site. Site sponsored and likely to be delivered towards the end of the first 5 year tranche.	Planning Permission granted on the site.	Straightforward small greenfield site with no fundamental planning issues and Parish Council support. Planning Permission granted on the site. Likely to be delivered.	0	0	0						0				0		0
DUDH006	Ravenscroft Haulage Site, Dudleston Heath	Allocated site.	Site promoted through the site allocation process. Land in single ownership. No known impediments to the availability of the site.	Site promoted through the site allocation process. Landowners agent advises that a Planning Application for development of the site will be shortly submitted for 29 dwellings, full delivery expected in next 5 years.	No known viability concerns	Straightforward small part brownfield site with no fundamental planning issues and Parish Council support. Developer indicates that a Planning Application for development of the site will shortly be submitted for 29 dwellings, full delivery expected in next 5 years.	29	0	29			9	10	10	29				0		0
ELL003a & ELL003b	Land South of Ellesmere	Allocated site.	Site promoted through the site allocation process.  No known impediments to the availability of the site.  Outline Planning Application granted for up to 250 dwellings.	Site promoted through the site allocation process. Outline Planning Application granted for up to 250 dwellings.	No known viability concerns	Major greenfield site linked to development of adjoining land for leisure & tourism use consistent with Town Council views. No fundamental planning issues and site FRA completed in support of Outline Application (14/04047/OUT) which has been granted for up to 250 dwellings.	0	0	0						0				0		0
TET001	Land South of Cairndale, Tetchill	Allocated site.	Site promoted through the site allocation process. Site in single ownership. No known impediments to the availability of the site. Full Planning Application granted for 10 dwellings.	Site promoted through the site allocation process. Full Planning Application granted for 10 dwellings.	Viability secured within Planning Permission.	Straightforward greenfield site with no fundamental planning issues. Parish Council support. Full Planning Application granted. Likely to be delivered.	0	0	0						0				0		0
WFTN002	Land adjacent to St Andrew's Church, Welsh Frankton	Allocated site.	Site promoted through the site allocation process. Site in single ownership. No known impediments to the availability of the site.	Site promoted through the site allocation process. Full Planning Application granted for 16 dwellings	No known viability concerns.	Greenfield site with no fundamental planning issues. Parish Council support. Full Planning Application granted for the development. Likely to be delivered.	0	0	0						0				0		0
HIGH003	Land off Rhea Hall/Coronation Street, Highley	Allocated site.	Development completed.	Development completed.	Development completed.	Development completed.	0	0	0						0				0		0

	ocation			Deliverability Assessmen	t						Years 1-5	: Forecastin	g (as at 31/	03/2018)		Years 6 -	8: Forecasti	ng (as at 31/	03/2018)	Beyond P	Plan Period
Allocation Reference	Address	Suitability	Availability	Achievability	Viability	Summary	Net Dwellings	Net Completions	Net Outstanding	2018/19	2019/20	2020/21	2021/22	2022/23	Total	2023/24	2024/25	2025/26	Total	2026+	Total
LUD017	Land south of Rocks Green, Ludlow	Allocated site.	Site promoted through the site allocation process.  No fundamental impediments to the availability of the site. Known infrastructure requirements identified from the outset and linked to the allocation of the land.  Environmental screening/scoping opinions submitted for development of the site.  Part Full and Part Outline Planning Application pending decision for up to 200 dwellings.	allocation process.  Development Company has option on site - in discussion with Council on infrastructure contributions and delivery of development.  Part Full and Part Outline Planning Application pending decision for up to 200 dwellings.	Infrastructure requirements identified from outset linked to allocation, so no viability issues.	Greenfield site outside bypass identified as most appropriate from alternatives available. No fundamental planning issues. Sustainable development subject to site development guidelines, including contributions to enable future provision of improved pedestrian/cycle links over A49, if required, and to Eco Park to the south. Development Company has option on land and in discussion with Council. No viability issues. Environmental screening/scoping opinions submitted for development of the site.  Part Full and Part Outline Planning Application granted after the 31st March 2018 for up to 200 dwellings.  Very likely to be delivered.	200	0	200			36	36	36	108	36	36	20	92		0
LUD034	Land east of Eco Park, Ludlow	Allocated site.	Site promoted through the site allocation process.  No known impediments to the availability of the site.  Outline Planning Application granted for 80 dwellings and employment land. Also provides details of access.	Site promoted through the site allocation process.  Known developer interest in the site. Outline Planning Application granted for 80 dwellings and employment land. Also provides details of access.	Infrastructure requirements identified from outset linked to allocation, so no viability issues. Outline Planning Application granted for 80 dwellings and employment land. Also provides details of access.	Greenfield site close to Eco Park to east of Bypass, forming part of a mixed use land allocation and providing access to potential future development area - sustainable development delivering benefits for town. Known developer interest in the site. Outline Planning Application pending decision for 80 dwellings and employment land. Also provides details of access. Likely to be delivered.	0	0	0						0				0		0
ОМВУ003	Onibury Farm, Onibury	Allocated site.	Site promoted through the site allocation process. Site owned by Onibury Estate. No known impediments to the availability of the site.	Site promoted through the site allocation process. Indicative layout showing site capable of delivering 8 dwellings.	No known viability concerns (existing modern farm building to be removed).	Small site within village. Sustainable development. No fundamental planning issues. Estate owned and promoted site - indicative layout showing site capable of delivering 8 dwellings. Likely to be delivered.	8	0	8			4	4		8				0		0
HIN002	Land West of Manor Farm Drive, Hinstock	Allocated site.	Site promoted through the site allocation process.  No known impediments to the availability of the site.  Outline Planning Permission granted for 6 dwellings.	Site promoted through the site allocation process. Outline Planning Application granted for 6 dwellings. Six full planning applications now pending consideration on this site.	No known viability concerns.	Straightforward small greenfield site on edge of village inside bypass, within the settlement boundary. Outline Planning Application granted for 6 dwellings. Likely to be delivered.	0	0	0						0				0		0
HIN009	Land at Bearcroft, Hinstock	Allocated site.	Site promoted through the site allocation process.  No known impediments to the availability of the site.  Outline and Reserved Matters Planning Applications granted for 36 dwellings.	Site promoted through the site allocation process. Outline and Reserved Matters Planning Applications granted for 36 dwellings.	No known viability concerns.	Greenfield site on edge of village inside bypass and close to facilities. Outline and Reserved Matters Planning Applications granted for 36 dwellings.	0	0	0						0				0		0
HOD009, HOD010 & HOD011	Land to rear of Shrewsbury Street; Land off Station Road; and Shrewsbury Street Farm, Hodnet	Allocated site.	Site promoted through the site allocation process.  No known impediments to the availability of the site.  Full Planning Application granted for 44 dwellings after the 31st March 2018.	Site promoted through the site allocation process.  No known impediments to the availability of the site. Full Planning Application granted for 44 dwellings after the 31st March 2018.	No known viability concerns.	Greenfield site. No known impediments to the availability of the site. Full Planning Application granted for 44 dwellings after the 31st March 2018.	44	0	44		25	19			44				0		0
MD030, MD010 & MD028	Land off Rush Lane; and Land between Croft Way and Greenfields Lane, Market Drayton	Allocated site.	Site promoted through the site allocation process.  No known impediments to the availability of the site.  Complex land ownerships - Development Company coordinating delivery.  Highway Authority requiring single point of access off A53 for the three allocations that form this site.  Two Outline Planning Applications and a Reserved Matters granted for up to 162 dwellings.  Outline Planning Application pending decision for up to 250 dwellings.	Site promoted through the site allocation process. Development Company (Danbank Developments) involved with promotion of coordinated scheme over many years. Two Outline Planning Applications and a Reserved Matters granted for up to 162 dwellings. Outline Planning Application pending decision for up to 250 dwellings. Total site capacity 412 dwellings.	dwellings. Overall development of	Greenfield site on edge of town within A53 Bypass - sustainable development. Single point of access off A53 required for all the allocations	0	0	0						0				0		0
STH002	Part of land off Dutton Close, Stoke Heath	Allocated site.	Site promoted through the site allocation process.  No known impediments to the availability of the site.	Site promoted through the site allocation process. Outline Planning Application granted for 25 dwellings phase 1 of the development.	Cost of demolition of former social club building but no known viability concerns.	Straightforward part brownfield site with no fundamental planning issues. Outline Planning Application granted and Reserved Matters Application pending for first phase of the site. Application secured by a developer.	15	0	15				15		15				0		0

Allo	ocation		t within the Development Plan	Deliverability Assessment							Years 1-5	: Forecastin	g (as at 31/0	03/2018)		Years 6 -	8: Forecasti	ng (as at 31/0	3/2018)	Beyond P	Plan Period
Allocation Reference	Address	Suitability	Availability	Achievability	Viability	Summary	Net Dwellings	Net Completions	Net Outstanding	2018/19	2019/20	2020/21	2021/22	2022/23	Total	2023/24	2024/25	2025/26	Total	2026+	Total
MIN002 & MIN015	Hall Farm, Minsterley	Allocated site.	Site promoted through the site allocation process. Single landowner. Phase 1: Full Planning Permission granted for conversion of existing buildings to 7 dwellings. Phase 2: Outline Planning Permission pending decision for up to 14 dwellings on the remainder of the site.	Site promoted through the site allocation process. Single landowner. Phase 1: Full Planning Permission granted for conversion of existing buildings to 7 dwellings. Phase 2: Outline Planning Permission pending decision for up to 14 dwellings on the remainder of the site.	Cost of appropriate conversion and buildings clearance, however this has been addressed as part of the consideration of the planning application.	Phase 1: Full Planning Permission granted for conversion of existing buildings to 7 dwellings. Phase 2: Outline Planning Permission pending decision for up to 14 dwellings on the remainder of the site.	14	0	14				10	4	14				0		0
MIN007	Callow Lane, Minsterley	Allocated site.	Site promoted through the site allocation process. Large greenfield site within the settlement boundary. No known impediments to the availability of the site. Planning Permission granted and development is currently being built out.	Site promoted through the site allocation process. Full Planning Application granted for 55 dwellings which is currently being built out.		Greenfield site with some constraints but no fundamental planning issues. HCA funding now secured, therefore must be completed before 2018. Full Planning Application granted and is being built out.	0	0	0						0				0		0
PBY018 & PBY029	Hall Bank, Pontesbury	Allocated site.	Site promoted through the site allocation process. Land in single ownership (Hereford Diocesan Board). Outline Planning Application granted Planning Permission for 72 dwellings granted after 31st March 2018. Full Planning Application granted for 86 dwellings granted after 31st March 2018.	Site promoted through the site allocation process. Outline Planning Application granted Planning Permission for 72 dwellings granted after 31st March 2018. Full Planning Application granted for 86 dwellings granted after 31st March 2018.	No known viability concerns.	Straightforward, largely greenfield site in single ownership with Parish Council support. Outline Planning Application granted Planning Permission for 72 dwellings granted after 31st March 2018. Full Planning Application granted for 86 dwellings granted after 31st March 2018. Enabling works now commenced and development started on site.	86	0	86			25	25	25	75	11			11		0
PBY019	Land off Minsterley Road, Pontesbury	Allocated site.	Site promoted through the site allocation process. Greenfield site on edge of village - topographical considerations. No known impediments to the availability of the site. Outline Planning Application granted for 26 dwellings.	Site promoted through the site allocation process. Outline Planning Application granted for 26 dwellings.	No known viability concerns.	Straightforward greenfield site on edge of village with Parish Council support. Some constraints but no fundamental planning issues. Outline Planning Application granted. Likely to be delivered.	0	0	0						0				0		0
GOB008	Land at Southlands Avenue, Gobowen	Allocated site.	Site promoted through the site allocation process.  No known impediments to the availability of the site.  Outline Planning Permission granted for 27 dwellings after the base date for this assessment.		No known viability concerns. Outline Planning Permission granted for 27 dwellings after the base date for this assessment.	Small greenfield site, re-allocated from Oswestry Local Plan. No fundamental planning issues or significant outstanding objections. Parish Council support. Outline Planning Permission (18/00018/OUT) granted for 27 dwellings after the base date for this assessment. Delivery anticipated in year five of the period.	27	0	27				27		27				0		0
GOB012	Land between A5 and Shrewsbury railway line, Gobowen	Allocated site.	Site promoted through the site allocation process. Single landowner. No known impediments to the availability of the site.	Site promoted through the site allocation process. This site will extend and follow on from the existing Fletcher Homes Wat's Meadow site (recently built out).	No known viability concerns	Large greenfield site extending existing Fletcher Homes Wat's Meadow site (recently built out). No fundamental planning issues or significant outstanding objections. Parish Council support. This site will extend and follow on from the existing Fletcher Homes Wat's Meadow site (recently built out) (OS/05/13887/REM).	90	0	90			25	25	25	75	15			15		0
КК001	Land north of Lower House, Knockin	Allocated site.	Site promoted through the site allocation process. Straightforward small greenfield site. No known impediments to the availability of the site. Outline Application granted for 17 dwellings. Reserved Matters Application expected shortly.	Site promoted through the site allocation process. Outline Application granted for 17 dwellings. Reserved Matters Application expected shortly. Agent has confirmed the site will be completed in the five year period.	No known viability concerns. Outline Application granted for 17 dwellings. Reserved Matters Application expected shortly.		0	0	0						0				0		0
KYN001	Land adjacent Kinnerley Primary School, Kinnerley	Allocated site.	Development completed.	Development completed.	Development completed.	Development completed.	0	0	0						0				0		0
KYN002	Land west of School Road, Kinnerley	Allocated site.	Site promoted through the site allocation process. Land in single ownership. No known impediments to the availability of the site.	Site promoted through the site allocation process. Outline Planning Application granted for 12 dwellings. Full Planning Application pending decision for 18 dwellings.	No known viability concerns.	Outline Planning Application granted for 12 dwellings. Full Planning Application pending decision for 18 dwellings.	18	0	18			18			18				O		0

Appendix E. Sites allocated for development within the Development Plan

Allo	ocation		·	Deliverability Assessment							Years 1-5	: Forecastin	g (as at 31/	03/2018)		Years 6 -	8: Forecasti	ng (as at 31/0	3/2018)	Beyond P	lan Period
Allocation Reference	Address	Suitability	Availability	Achievability	Viability	Summary	Net Dwellings	Net Completions	Net Outstanding	2018/19	2019/20	2020/21	2021/22	2022/23	Total	2023/24	2024/25	2025/26	Total	2026+	Total
LLAN001	Former Railway Land, Station Road, Llanymynech and Pant	Allocated site.	Site promoted through the site allocation process. Site in single ownership. No known impediments to the availability of the site.	Site promoted through the site allocation process.	No known viability concerns.	Straightforward small greenfield site with no fundamental planning issues and Parish Council support. Site likely to be delivered following development on adjacent land (LLAN009).	32	0	32				12	20	32				0		0
LLAN009	Land north of playing fields, Llanymynech and Pant	Allocated site.	Site promoted through the site allocation process. Site in single ownership. No known impediments to the availability of the site.	Site promoted through the site allocation process. Outline and Reserved Matters Applications granted for 35 dwellings. Agent has confirmed the site will be completed in the five year period.	No known viability concerns.	Straightforward small greenfield site with no fundamental planning issues and Parish Council support. Likely to be delivered.  Outline and Reserved Matters Applications granted for 35 dwellings.  Site promoter endorses the assumed rate of delivery.	0	0	0						0				0		0
МВК001	Land at Greenfields Farm, Maesbrook	Allocated site.	Site promoted through the site allocation process. Site in single ownership. No known impediments to the availability of the site.	Site promoted through the site allocation process.	No known viability concerns.	Straightforward small greenfield site with no fundamental planning issues and Parish Council support. Likely to be delivered.	4	0	4				2	2	4				0		0
МВК009	Land adj. to The Smithy, Maesbrook	Allocated site.	Site promoted through the site allocation process. Site in single ownership. No known impediments to the availability of the site.	Site promoted through the site allocation process.	No known viability concerns.	Straightforward small greenfield site with no fundamental planning issues and Parish Council support. Likely to be delivered.	5	0	5				5		5				0		0
OSW004	Land off Whittington Road, Oswestry	Allocated site.	Site promoted through the site allocation process.  Greenfield site with some physical constraints to be addressed as part of layout.  No known impediments to the availability of the site.	Site promoted through the site allocation process.	No known viability concerns	Greenfield site subject to comprehensive development guidelines. Known developer interest and application expected imminently.	117	0	117				10	25	35	25	25	25	75	7	7
OSW024	Eastern Gateway Sustainable Urban Extension, Oswestry	Allocated site.	Site promoted through the site allocation process. Very large scale multiple land ownership site. No known impediments to the availability of the site.	Site promoted through the site allocation process. Outline planning application (16/02594/OUT) pending consideration for up to 600 dwellings (covering two phases of the Oswestry SUE). Reserved Matters Application expected to immediately follow grant of outline consent. There is known interest in bringing forward other phases of the development. The developer is very keen to commence development on the site.	No major viability issues noted to date.	Very large strategic sustainable urban extension to Oswestry.  Application is by a Developer. Multiple developers likely to be on-site.  Outline planning application (16/02594/OUT) pending consideration for up to 600 dwellings (covering two phases of the Oswestry SUE).  Reserved Matters Application expected to immediately follow grant of outline consent.  There is also known interest in bringing forward other phases of the development.  The developer is very keen to commence development on the site.	800	0	800			50	50	50	150	75	75	75	225	425	425
OSW029	Former Oswestry Leisure Centre, Oswestry	Allocated site.	Site promoted through the site allocation process. Site in single ownership. No known impediments to the availability of the site. Full Planning Application granted for 46 dwellings.	Site promoted through the site allocation process. Active and current Registered Social Landlord (RSL) interest in the site. Full Planning Application granted for 46 dwellings.	No known viability concerns.	Brownfield site. Active and current Registered Social Landlord (RSL) interest in the site. Full Planning Application granted for 46 dwellings.	0	0	0						0				0		0
OSW030	The Cottams, Morda Road, Oswestry	Allocated site.	Full Planning Application granted for 65 dwellings. Development has commenced.	Site promoted through the site allocation process. Full Planning Application granted for 65 dwellings. Development has commenced.	No known viability concerns. Development has commenced	Greenfield site with national housebuilder involvement. Full Planning Application granted and development has commenced.	0	0	0						0				0		0
OSW033	Alexandra Road Depot, Oswestry	Allocated site.	Full Planning Application granted for 61 dwellings.	Site promoted through the site allocation process. Full Planning Application granted for 61 dwellings. Development has commenced.	From the information available the site is economically viable and the capacity of a develope to complete and sell the housing in this area is good. Full Planning Application granted for 61 dwellings.  Development has commenced	development has commenced. Likely to be delivered.	0	0	0						0				0		0
OSW034, OSW035 & OSW045	Land South of the Cemetery, Oswestry	Allocated site.	Site promoted through the site allocation process. Site considered deliverable in the medium term. No known impediments to the availability of the site.	Site promoted through the site allocation process. Site considered deliverable in the medium term. No known impediments to the availability of the site.	No major viability issues noted to date.	Greenfield site. No fundamental planning issues. Town Council support. Access dependent on land exchange agreement with Town Council so delivery expected within years 6-9.	80	0	80						0	25	25	25	75	5	5

Alle	ocation		_	Deliverability Assessment							Years 1-5	: Forecastin	g (as at 31/	03/2018)		Years 6 -	8: Forecasti	ng (as at 31/	03/2018)	Beyond F	Plan Period
Allocation Reference	Address	Suitability	Availability	Achievability	Viability	Summary	Net Dwellings	Net Completions	Net Outstanding	2018/19	2019/20	2020/21	2021/22	2022/23	Total	2023/24	2024/25	2025/26	Total	2026+	Total
OSW042	Richard Burbidge, Oswestry	Allocated site.	construction. The part located off Unicorn Road is currently in employment use, but	Site promoted through the site allocation process. Known developer interest in the site. A Full Planning Application for 53 dwellings has been granted and development has commenced on the element of the site off Whittington Road. The second part is likely to follow on from the completion of this element of the site - forecast as years 3-8 of the supply statement.	No major viability issues noted to date - but brownfield site requiring clearance and/or re- use of existing buildings. Known developer interest.	Brownfield site with no fundamental planning issues.  A Full Planning Application for 53 dwellings has been granted and development has commenced on the element of the site off Whittington Road.  The second part is likely to follow on from the completion of this element of the site - forecast as years 3-8 of the supply statement.	130	0	130			22	25	25	72	25	25	8	58		0
PARKOO1	Land at Artillery/Larkhill/Park Crescent, Park Hall	Allocated site.	Site promoted through the site allocation process. Site in single ownership. No known impediments to the availability of the site. Outline Planning Application granted for 23 dwellings. A series of Reserved Matters Applications have sunce been submitted and are pending consideration for a total of 30 dwellings.	Site promoted through the site allocation process. Outline Planning Application granted for 23 dwellings. A series of Reserved Matters Applications have sunce been submitted and are pending consideration for a total of 30 dwellings.	No known viability concerns.	Straightforward part brownfield site. Outline Planning Application granted. A series of Reserved Matters Applications have sunce been submitted and are pending consideration for a total of 30 dwellings. Likely to be delivered.	0	0	0						0				0		0
STM029	Land at Rhos y Llan Farm, St Martins	Allocated site.	Site promoted through the site allocation process. Large site allocated for a mixed use development, comprising of housing; employment; land for community recreation; and sports pitches. No fundamental legal or physical impediments. Outline Application granted for up to 80 dwellings.	Site promoted through the site allocation process. Outline Application granted for up to 80 dwellings.	-	Straightforward greenfield site with no fundamental planning issues. Outline Application granted for up to 80 dwellings. Development likely to be delivered.	0	0	0						0				0		0
WGN001, WGN004, WGN005 & WGN021	Land adjacent to Oakland's Drive; Land to rear of Hershell House; Land to south east of School; and Land adjacent to Big House, Whittington	Allocated site.	Site promoted through the site allocation process. Straightforward greenfield site. No known impediments to the availability of the site. Outline Planning Application granted for 56 dwellings.	Site promoted through the site allocation process. Outline Planning Application granted for 56 dwellings. Total site capacity around 80 dwellings.	No known viability concerns.	Straightforward greenfield site with no fundamental planning issues. Parish Council support. Outline Application granted for part of the site, remainder of the site likely to follow on from completion of the element with permission. Likely to be delivered.	25	0	25					25	25				0		0
WRN010	Land South of Brookfield's and Aspen Grange, Weston Rhyn	Allocated site.	Site promoted through the site allocation process. Site in single ownership. No known impediments to the availability of the site.	Site promoted through the site allocation process. Outline Planning Application covering this site and a significant portion of land outside the settlement development boundary refused (appeal dismissed) for 50 dwellings. A new Outline Planning Application for 32 dwellings on the allocated site has now been received and is pending decision. A scheme remains achievable on the allocated site.	No known viability concerns.	Straightforward greenfield site with no fundamental planning issues. Likely to be delivered.  Outline Planning Application covering this site and a significant portion of land outside the settlement development boundary refused (appeal dismissed) for 50 dwellings.  A new Outline Planning Application for 32 dwellings on the allocated site has now been received and is pending decision.  An achievable scheme remains possible on the allocated site.	0	0	0						0				0		0
WRN016	Land at the Sawmills, Rhoswiel	Allocated site.	Site promoted through the site allocation process. Site in single ownership. No known impediments to the	Site promoted through the site allocation process. Outline Planning Application pending decision for 33 dwellings.	No known viability concerns.	Brownfield site with no fundamental planning issues. Parish Council support. Outline Planning Application pending decision for 33 dwellings. Likely to be delivered.	0	0	0						0				0		0
SHI004a	Land south of Aston Road, Shifnal	Allocated site.	Site promoted through the site allocation process.  No known impediments to the availability of the site.	Site promoted through the site allocation process. Full Planning Application granted for 115 dwellings. Further Full Planning Application granted for the modification of 32 plots. Site is currently being built out at pace.	No known viability concerns.	Brownfield site. Planning Permission granted for development of the site. Site is currently being built out at pace.	0	0	0						0				0		0
SHI004b & SHI004c	Land between Lawton Road and Stanton Road, Shifnal	Allocated site.	Site promoted through the site allocation process.  No known impediments to the availability of the site.	Site promoted through the site allocation process. Outline Planning Application granted for 160 dwellings.	No known viability concerns.	Greenfield site on edge of the town. Outline Planning Application granted for 100 dwellings + 60 extra care apartments. Reserved Matters Application subsequently granted for the green infrastucture and SUDs. Delivery likely following completion of adjacent site (SHI004a).	0	0	0						0				0		0

	ocation	'	t within the Development Plan	Deliverability Assessment							Years 1-5	: Forecastin	g (as at 31/	03/2018)		Years 6 -	8: Forecasti	ing (as at 31/	03/2018)	Beyond P	Plan Period
Allocation Reference	Address	Suitability	Availability	Achievability	Viability	Summary	Net Dwellings	Net Completions	Net Outstanding	2018/19	2019/20	2020/21	2021/22	2022/23	Total	2023/24	2024/25	2025/26	Total	2026+	Total
SHI006	Land north of Wolverhampton Road, Shifnal	Allocated site.	allocation process.  No known impediments to the availability of the site.  Outline Planning Application granted for 250 dwellings and subsequently a further Outline Application was granted for dwellings not yet subject to a Reserved Matters Application.  Reserved Matters Application granted for 75 dwellings (phase 1 of the development).  Resered Matters Application granted for 70 dwellings (phase 3).  Reserved Matters Applications	Site promoted through the site allocation process.  No known impediments to the availability of the site.  Outline Planning Application granted for 250 dwellings and subsequently a further Outline Application was granted for dwellings not yet subject to a Reserved Matters Application.  Reserved Matters Application granted for 75 dwellings (phase 1 of the development).  Reserved Matters Application granted for 70 dwellings (phase 3).  Reserved Matters Applications granted for the site infrastrucutre and landscaping.  The remainder of the site to follow on.		Sustainable development subject to suitable highways and transport mitigation measures. Outline Planning Application granted for 250 dwellings and subsequently a further Outline Application was granted for dwellings not yet subject to a Reserved Matters Application. Reserved Matters Application granted for 75 dwellings (phase 1 of the development). Resered Matters Application granted for 70 dwellings (phase 3). Reserved Matters Applications granted for the site infrastrucutre and landscaping. Likely to be delivered.	0	0	0						0				0		0
BAS005	Land at rear of Wheatland's Estate, Shrewsbury	Allocated site.	allocation process. Outline and Reserved Matters Applications granted for 40 dwellings and a single dwelling on different elements of the site.	Site promoted through the site allocation process. Outline and Reserved Matters Applications granted for 40 dwellings and a single dwelling on different elements of the site. The single dwellings scheme is complete, the wider development is ongoing.	No known viability concerns	Small greenfield site on the edge of village within the settlement boundary. No fundamental planning issues. Outline and Reserved Matters Applications granted for 40 dwellings and a single dwelling on different elements of the site. The single dwellings scheme is complete, the wider development is ongoing.	0	0	0						0				0		0
BAS017	Land to the west of Shrewsbury Road, Baschurch	Allocated site.	Site promoted through the site allocation process.  No known impediments to the	Site promoted through the site allocation process. Outline Planning Application granted for 30 dwellings and a medical centre. Full Application for access subsequently approved.	No known viability concerns. Land for medical centre offered by landowners linked to allocation of site.	Straightforward greenfield site in centre of village. Outline Planning Application granted for 30 dwellings (including provision of land for new medical centre). Full Application for access subsequently approved. Parish Council support. Likely to be delivered.	0	0	0						0				0		0
BAS025	Land to rear of Medley Farm, Shrewsbury	Allocated site.	Site promoted through the site allocation process.  No known impediments to the availability of the site.  Developer involvement on the site.  Outline and Reserved Matters  Planning Permissions granted for 25 dwellings. Build out expected over 18 months.	Site promoted through the site allocation process. Outline and Reserved Matters Planning Permissions granted for 25 dwellings. Build out expected over 18 months.	No known viability concerns	Straightforward greenfield site with developer involvement and no fundamental planning issues raised in representations. Outline and Reserved Matters Planning Permissions granted for 25 dwellings. Build out expected over 18 months. Likely to be delivered.	0	0	0						0				0		0
BAS035	Land at Station Road, Shrewsbury	Allocated site.		Site promoted through the site allocation process. Outline Planning Application approved for up to 40 dwellings.	No known viability concerns	Greenfield site with access available from Station Road. Scope to provide school drop off zone, if required. Outline Planning Application granted for up to 40 dwellings, Parish Council support. Site likely to be delivered.	0	0	0						0				0		0
BOM004/R	Land off Shrewsbury Road, Bomere Heath	Allocated site.	Site promoted through the site allocation process.  No known impediments to the availability of the site.	Site promoted through the site allocation process. Outline and Reserved Matters Planning Applications granted for up to 34 dwellings. Developer involvement (Gallier Homes).	No known viability concerns	Development of former recreation ground. Parish Council support. Developer involvement. Outline and Reserved Matters Planning Applications granted for up to 34 dwellings. Likely to be delivered.	0	0	0						0				0		0
CON005	Land east of the Shrewsbury Road, Condover	Allocated site.	Site promoted through the site allocation process. Land in single ownership. No known impediments to the availability of the site. Outline Planning Permission granted for 3 dwellings after the base date for the assessment.	Site promoted through the site allocation process. Outline Planning Permission granted for 3 dwellings, Reserved Matters Permission secured for one of these dwelling before the base date for this assessment and for the other two dwellings after the base date for this assessment.	No known viability concerns. Outline Planning Permission granted for 3 dwellings, Reserved Matters Permission secured for one of these dwelling before the base date for this assessment and for the other two dwellings after the base date for this assessment.	dwellings, Reserved Matters Permission secured for one of these dwelling before the base date for this assessment and for the other two dwellings after the base date for this	0	0	0						0				0		0
CON006	Land opposite School, Condover	Allocated site.	Site promoted through the site allocation process. Land in single ownership. No known impediments to the availability of the site. Outline Planning Permission granted for 5 dwellings. Reserved Matters Application now pending consideration for four of the proposed dwellings.	Site promoted through the site allocation process. Outline Planning Permission granted for 5 dwellings. Reserved Matters Application now pending consideration for four of the proposed dwellings.	No known viability concerns. Outline Planning Permission granted for 5 dwellings. Reserved Matters Application now pending consideration for four of the proposed dwellings	nending consideration for four of the proposed	0	0	0						0				0		0

Appendix E. Sites allocated for development within the Development Plan

	ocation	satou for dovolopinioni	within the Development Plan	Deliverability Assessment							Years 1-5	: Forecastin	g (as at 31/	03/2018)		Years 6 -	8: Forecasti	ng (as at 31/0	3/2018)	Beyond P	lan Period
Allocation Reference	Address	Suitability	Availability	Achievability	Viability	Summary	Net Dwellings	Net Completions	Net Outstanding	2018/19	2019/20	2020/21	2021/22	2022/23	Total	2023/24	2024/25	2025/26	Total	2026+	Total
DOR004	Land off Forge Way, Dorrington	Allocated site.	Site promoted through the site allocation process. Preferred access is by a spur road off Forge Way through adjoining site, but Development Company controlling this confirms that this access is negotiable and not an impediment. Therefore no known impediments to the availability of the site.	Site promoted through the site allocation process. Developer which promoted the site no longer actively pursuing site, but Development Company controlling preferred access assures Council that this is negotiable, therefore site remains achievable.	Negotiation of preferred access, not considered insurmountable.	Small greenfield site within the settlement boundary. Parish Council support. Full Planning Application (17/04926/FUL) for 26 dwellings pending consideration.	15	0	15			15			15				0		0
DOR017	Land to the rear of the Old Vicarage, Dorrington	Allocated site.	Site promoted through the site allocation process. Land in single ownership. No known impediments to the availability of the site.	Site promoted through the site allocation process.	No known viability concerns.	Straightforward small greenfield site with no fundamental planning issues and Parish Council support. Site likely to be delivered.	15	0	15				15		15				0		0
HAN011/R	Land west of school, Hanwood	Allocated site.	Site promoted through the site allocation process. Single landowner. No known impediments to the availability of the site. Outline Planning Application granted for up to 29 dwellings. Reserved Matters Application pending consideration.	Site promoted through the site allocation process. Outline Planning Application granted for up to 29 dwellings. Reserved Matters Application pending consideration.	No known viability concerns.	Straightforward small greenfield site. Outline Planning Application granted for up to 29 dwellings. Reserved Matters Application pending consideration. Likely to be delivered.	0	0	0						0				0		0
NESS004 & NESS012	Land West of Holyhead Road, Nesscliffe	Allocated site.	Site promoted through the site allocation process. Single landowner. Outline Planning Application granted for up to 26 dwellings. Reserved Matters Application pending consideration. No known impediments to the availability of the site.	Site promoted through the site allocation process. Outline Planning Application granted for up to 26 dwellings. Reserved Matters Application pending consideration.	No known viability concerns.	Straightforward small greenfield site. Outline Planning Application granted for up to 26 dwellings. Reserved Matters Application pending consideration. Likely to be delivered.	0	0	0						0				0		0
SHREW001	Land north of London Road, Shrewsbury	Allocated site.	Site promoted through the site allocation process. Single landowner. No known impediments to the availability of the site. Full Planning Permission granted for a single dwelling on the site.	Site promoted through the site allocation process. Council leading self-build housing project. Indicative layout for 48 dwellings (excluding the one dwelling already approved/completed). Funding obtained. Full Planning Permission granted for a single dwelling on the site. Outline planning application to be submitted shortly.	Viability of individual units will depend upon build method. However it is considered that the site will be delivered.	Straightforward greenfield site owned by Shropshire Council. Self-build housing scheme being actively progressed. Extended delivery period to reflect gradual development through self-build. Full Planning Permission granted for a single dwelling on the site. Outline planning application to be submitted shortly for the development of the wider site.	48	0	48		6	6	6	6	24	6	6	6	18	6	6
SHREW002, SHREW035, SHREW083, SHREW128, ELR64, ELR67 & ELR68	Shrewsbury West Sustainable Urban Extension	Allocated site.	Yes, although a major development requiring complex S106 Agreements and involvement of a number of landowners, the primary landowners are working collaboratively to deliver the development. Highways Authority has accepted principle of up to 400 dwellings accessed off Welshpool Road prior to construction of new Link Road, so no legal or physical impediment to first phases of development.	Site promoted through the site allocation process. Infrastructure costs and contributions agreed, with main landowners (including Shropshire Council) working collaboratively towards delivery. Outline Planning Application pending decision for 296 dwellings. This represents phase 1 of the site and has national housebuilder involvement. Total site capacity 750 dwellings. Phase 1 build out over years 2-9, with Phase 2 following on (same developer) but other phases to be marketed and developed separately and alongside. Local Economic Partnership (LEP) grant offer towards elements of highways costs, subject to detailed business case approval.	Major infrastructure requirements, including provision of new Oxon Link Road, but land identified in Core Strategy on this basis and	Strategy. Comprehensive development in accordance with adopted masterplan to include 750 dwellings and the provision of new Oxon Link Road and other infrastructure.  An Outline Application for Phase 1 of the site currently pending decision (only landscaping reserved).  National housebuilder involvement in phases 1 and 2.  Infrastructure costs and contributions agreed, with main landowners (including Shropshire Council) working collaboratively towards delivery.  Development is forecast to commence in year 2 as follows: Year 2 - Half a years build by a single developer on phase 1. Years 4-5 - Full years build by a single developer on phase 1 and 2 (cautious rate of delivery assumed for the two developers). Years 6-9 - Full years build by a single developer on phase 1. Full years build by a single developer on phase 1. Full years build by a single developer on phase 1. Full years build by a single developer on phase 1. Full years build by a single developer on phase 2. Full years build by a single developer on phase 3. Full years build by a single developer on phase 4. Full years build by a single developer on phase 5. Full years build by a single developer on phase 6. Full years build by a single developer on phase 6. Full years build by a single developer on phase 6. Full years build by a single developer on phase 6. Full years build by a single developer on phase 9. Full years build by a single developer on phase 9. Full years build by a single developer on phase 9. Full years build by a single developer on phase 9. Full years build by a single developer on phase 9. Full years build by a single developer on phase 9. Full years build by a single developer on phase 9. Full years build by a single developer on phase 9. Full years build by a single developer on phase 9. Full years build by a single developer on phase 9. Full years build by a single developer on phase 9.	750	0	750		15	38	57	57	167	76	76	76	228	374	374

Appendix E. Sites allocated for development within the Development Plan

	ocation	cated for development	within the Development Plan	Deliverability Assessment							Vears 1-5	: Forecastin	g (as at 31/	03/2018)		Vears 6 -	8· Forecasti	ng (as at 31/0	13/2018)	Revond P	lan Period
Allocation Reference	Address	Suitability	Availability	Achievability	Viability	Summary	Net	Net	Net	2018/19	2019/20		2021/22		Total	2023/24	2024/25	2025/26	Total	2026+	Total
SHREW016	Land off Hillside Drive, Belvidere, Shrewsbury	Allocated site.	Site promoted through the site allocation process. Full Planning Application granted for 25 dwellings and development commenced and the majority of the dwellings are now complete. Galliers Homes/Cameron Homes has advised of intention to build out the site over 2 years. No known impediments to the availability of the site.	Site promoted through the site allocation process. Full Planning Application granted for 25 dwellings and development commenced and the majority of the dwellings are now complete.	No known viability concerns.	Straightforward small greenfield site with developer involvement. Full Planning Application granted for 25 dwellings and development commenced and the majority of the dwellings are now complete. Galliers Homes/Cameron Homes has advised of intention to build out the site over 2 years. High likelihood of delivery.	Dwellings 0	Completions  0	Outstanding 0	2016/19	2013/20	2020/21	2021/22	2022/23	0	2023/24	2024/23	2023/20	0	20201	0
SHREW023	Land at Corner Farm Drive, Shrewsbury	Allocated site.	Development completed.	Development completed.	Development completed.	Development completed.	0	0	0						0				0		0
SHREW027	Land at Weir Hill Farm/Robertsford House, Preston Street and adjoining Land off London Road, Shrewsbury	Allocated site.	Site promoted through the site allocation process. Land in ownership of two national house builders (Taylor Wimpey and Persimmon Homes). Hybrid Planning Application granted permission after the 31st March 2018 (total of 600 dwellings, 353 of which are full and 247 outline).	the site	Hybrid Planning Application granted permission after the 31st March 2018 (total of 600 dwellings, 353 of which are ful and 247 outline). Work started on site.	Major greenfield site for coordinated development in two linked parts. Hybrid Planning Application now granted permission after the 31st March 2018 for a total of 600 dwellings, phase 1 for 353 dwellings has full consent and phase 2 for 247 dwellings has outline consent).  Work started on site.	600	0	600		50	90	90	90	320	90	90	90	270	10	10
SHREW028, SHREW029, SHREW075, SHREW1107, SHREW114, SHREW127, ELR02 & ELR66	Shrewsbury South Sustainable Urban Extension, Shrewsbury	Allocated site.	Site promoted through the site allocation process. Infrastructure costs and contributions identified and apportioned. No legal or physical impediments to development. Ph	Site promoted through the site allocation process. Development consists of three phases. A full planning application for 291 dwellings (phase 1) has been approved and development commenced. Work is progressing at pace. An outline planning application was approved (phase 2) for 500 dwellings. Reserved Matters Applications for engineering works, access, attenuation ponds etc have subsequently been granted and works have commenced. There are expected to be at least two, possibly three developers on this part of the site and work is expected to commence imminently. A further full planning application (phase 3) for 159 dwellings has been granted and development commenced.	requirements but land identified in Core Strategy on this basis and costs to be reflected in land values so no viability issues.	Principle of development established in Core Strategy. Comprehensive development in accordance with adopted masterplan to include approximately 950 dwellings, employment land and related infrastructure.  An outline planning application was approved (phase 2) for 500 dwellings. Reserved Matters Applications for engineering works, access, attenuation ponds etc have subsequently been granted and works have commenced. There are expected to be at least two, possibly three developers on this part of the site and work is expected to commence imminently.  A further full planning application (phase 3) for 159 dwellings has been granted and development commenced.	0	0	0						0				0		0
SHREW073	Land off Ellesmere Road, Shrewsbury	Allocated site.	Site promoted through the site allocation process. This site comprises land associated with the railway line and railway sidings which are no longer in use. Surrounding uses comprise mainly two storey terraced and semi detached dwellings. No known impediments to the availability of the site.	Site promoted through the site allocation process. Full Planning Application granted for 147 dwellings and development is under construction and progressing at pace.	No known viability concerns.	Full Planning Application granted for 147 dwellings and development is under construction and progressing at pace.	0	0	0						0				0		0

Allo	ocation		·	Deliverability Assessment							Years 1-5	Forecastin	g (as at 31/0	03/2018)		Years 6 -	8: Forecasti	ng (as at 31/0	3/2018)	Beyond P	Plan Period
Allocation Reference	Address	Suitability	Availability	Achievability	Viability	Summary	Net Dwellings	Net Completions	Net Outstanding	2018/19	2019/20	2020/21	2021/22	2022/23	Total	2023/24	2024/25	2025/26	Total	2026+	Total
SHREW095 and SHREW115	Land west of Battlefield Road, Shrewsbury	Allocated site.	Site promoted through the site allocation process. Greenfield site within built up area – sustainable development. Part of mixed use allocation subject to some constraints including flood risk and existing industry on southern edge and railway to west, but no fundamental planning issues to prevent delivery of housing on site. Outline Planning Application for 100 dwellings granted.	Site promoted through the site allocation process. Development will occur independently of the adjacent employment allocation. Outline Planning Application for 100 dwellings granted.	No know viability concerns. Access to the site can be achieved and public transport infrastructure incorporated to increase the sustainability of any development. The southern boundary of the allocation adjoins a separate employment site expected to be developed as part of the existing employment area. Investigation of flood risk in relation to Battlefield Brook required. No fundamental planning issues to prevent delivery of housing on site. Outline Planning Application for 100 dwellings granted.	Greenfield site within a built up area - sustainable development. Outline Planning Application for 100 dwellings granted.	0	0	0						0				0		0
SHREW105	Land off Shillingston Drive, Shrewsbury	Allocated site.	No known impediments to the availability of the site. Outline and Reserved Matters Planning Applications granted for 250 dwellings and development has	Site promoted through the site allocation process. Outline and Reserved Matters Planning Applications granted for 250 dwellings and development has commenced and is progressing at pace.	Planning Applications granted for 250 dwellings and	Greenfield site within the settlement boundary and a built up area - sustainable development. Outline and Reserved Matters Planning Applications granted for 250 dwellings and development has commenced and is progressing at pace.	0	0	0						0				0		0
SHREW120/R	Land East of Woodcote Way, Shrewsbury	Allocated site.	Site promoted through the site allocation process. Site layout defined by flooding constraints within the area	Site promoted through the site allocation process. Full Planning Application granted for 42 dwellings and development has commenced.	No known viability concerns.	Greenfield site within the settlement boundary and a built up area - sustainable development. Full Planning Application granted for development of the site and development has commenced.	0	0	0						0				0		0
SHREW198	Land at Ditherington Flaxmill, Shrewsbury	Allocated site.	allocation process. Historic England is leading the project, which will be delivered in phases. Phase 1 - a new build element. Phase 2 - restoration of the Main Mill and redevelopment of the remaining historic buildings has commenced and some elements have been completed. The phases can occur alongside each other. Outline Planning Application granted for 120 dwellings. Further Full Planning Applications granted for works to the main mill, dye and stove houses and silos. Works on each of these buildings have either commenced or been completed. No known impediments to the	Historic England is leading the project, which will be delivered in phases. Phase 1 - a new build element. Phase 2 - restoration of the Main Mill and redevelopment of the remaining historic buildings has commenced and some elements have been completed. The phases can occur alongside each other. Outline Planning Application granted for 120 dwellings. Further Full Planning Applications granted for works to the main mill, dye and stove houses and silos. Works on each of these buildings have either commenced or been completed.	to ensure the renovation and safeguarding of the mill by providing an appropriate use of the mill and the surrounding land.  Significant funding has been secured for this project and works to many of the existing buildings have commenced and/or been completed. Historic England is now leading the project, which will be delivered in phases: phase 1 - a new build element; phase 2 - restoration of the Main Mill and redevelopment of the remaining historic buildings.	The Council consider this scheme continues to be NPPF Footnote 11 compliant. A masterplan for the site has been agreed. Historic England is leading the project, which will be delivered in phases. Phase 1 - a new build element. Phase 2 - restoration of the Main Mill and redevelopment of the remaining historic buildings has commenced and some elements have been completed. The marketing of the Main Mill scheme and the new build commenced in 2017 with delivery expected in 2019/20 on both these phases of the scheme. £12.8m of Heritage Lottery Funding has already been offered and the Marches LEP has identified the scheme as a priority project. The 10 year period for Reserved Matters reflects the potential for a phased approach to delivery rather than an indication of the likely commencement of development. It is considered the inclusion of two years' delivery in years 2019/20 and 2020/21 is therefore robust and cautious.	0	0	0						0				0		0
SHREW210/09, SHREW030/R, SHREW094 & SHREW019	Bowbrook/Radbrook, land between Mytton Oak Road and Hanwood Road, Shrewsbury	Allocated site.	No known impediments to the availability of the site. Outline and Reserved Matters Planning Applications granted for 425 dwellings. Full Planning Application granted for the erection of 118 dwellings.	Site promoted through the site allocation process. Outline and Reserved Matters Planning Applications granted for 425 dwellings. Full Planning Application granted for the erection of 118 dwellings. Works have commenced and are progressing at pace.	so no viability issues. Outline and Reserved Matters Planning Applications granted for 425 dwellings. Full Planning Application	Large greenfield site, within the settlement boundary. Outline and Reserved Matters Planning Applications granted for 425 dwellings. Full Planning Application granted for the erection of 118 dwellings. Works have commenced and are progressing at pace.	0	0	0						0				0		0

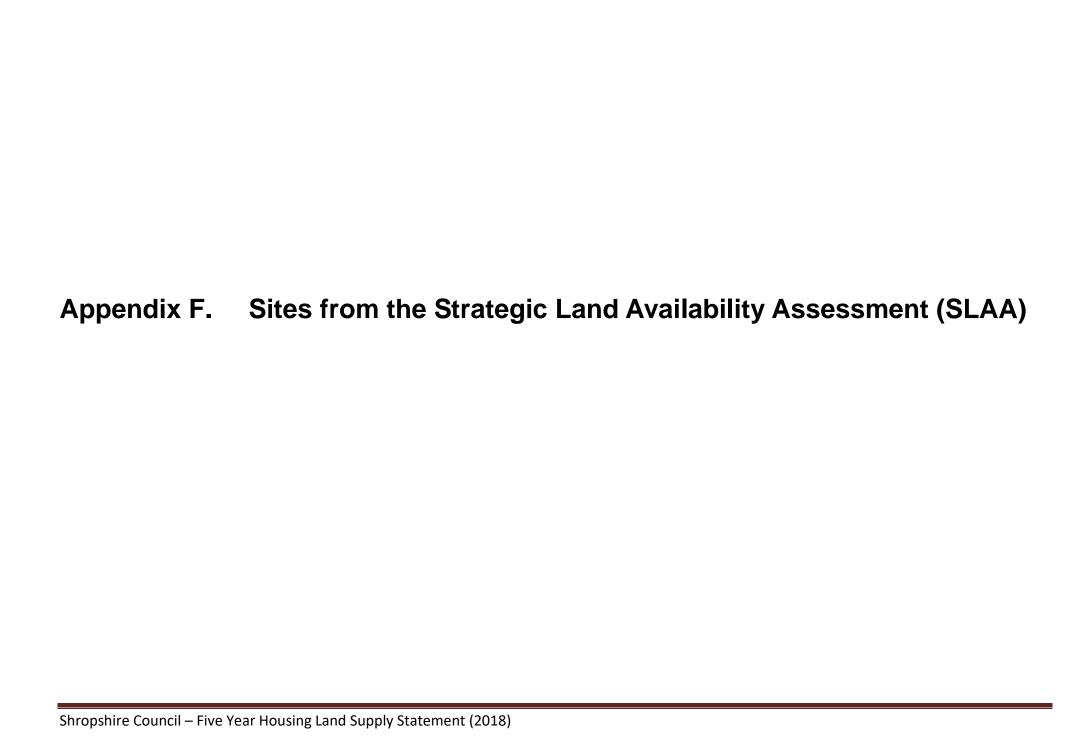
	ocation			Deliverability Assessment			Net	Net	Net				g (as at 31/					ng (as at 31/0			Plan Period
Allocation Reference	Address	Suitability	Availability	Achievability	Viability	Summary	Net Dwellings		Net Outstanding	2018/19	2019/20	2020/21	2021/22	2022/23	Total	2023/24	2024/25	2025/26	Total	2026+	Total
SHREW212/09	Land west of Longden Road, Shrewsbury	Allocated site.	Site promoted through the site allocation process. Large greenfield site. No known impediments to the availability of the site.	IPlanning Applications granted for 175	No major viability issues raised by the applicant.	Large greenfield site. Developer involvement – Wyro Homes has secured Outline and Reserved Matters Planning Applications for 175 dwellings. Development has commenced and is progressing at pace. High likelihood of delivery.	0	0	0						0				0		0
UFF006/10	Land between Manor Farm and Top Cottages, Uffington	Allocated site.	Site promoted through the site allocation process.  No known impediments to the availability of the site.	Site promoted through the site allocation process. Two Full Planning Applications granted for single dwellings. The first of which is completed.	No known viability concerns.	Greenfield site to the south of the village within the settlement boundary. Two Full Planning Applications granted for single dwellings. The first of which is completed.	0	0	0						0				0		0
SHAW004	Land to the rear of Brickyard Farm, Poynton Road, Shawbury	Allocated site.	Site promoted through the site allocation process. Site in single ownership. No known impediments to the availability of the site. Outline Planning Permission granted for up to 50 dwellings. Full Planning Application for 50 dwellings granted.	Site promoted through the site allocation process. Outline Planning Permission granted for up to 50 dwellings. Full Planning Application for 50 dwellings granted.	No known viability concerns.	Greenfield site. Full Planning Application for 50 dwellings granted. Likely to be delivered.	0	0	0						0				0		0
WEM003	Land off Pyms Road, Wem	Allocated site.	Site promoted through the site allocation process. Site in single ownership. No known impediments to the availability of the site.	Site promoted through the site allocation process. Active interest in developing a scheme for the site which is likely to result in a Planning Application shortly.	No known viability concerns.	Greenfield site with no fundamental planning issues. Likely to be delivered. Active interest in developing a scheme for the site which is likely to result in a Planning Application shortly. First completions anticipated to follow quickly behind achieving consent.	100	0	100			25	25	25	75	25			25		0
WEM012	Land off Roden Grove, Wem	Allocated site.	Site promoted through the site allocation process. Site in single ownership. Outline Planning Application granted for 25 dwellings.	Site promoted through the site allocation process. Outline Planning Application granted for 25 dwellings.	No known viability concerns.	Straightforward greenfield site. Outline Planning Application granted for 25 dwellings. Likely to be delivered.	0	0	0						0				0		0
ASHP002	Land West of Ash Parva	Allocated site.	Site promoted through the site allocation process.  No known impediments to the availability of the site.  Site in single ownership.	Site promoted through the site allocation process. Full Planning Application granted for the erection of 8 dwellings.	No known viability concerns.	Small greenfield site on edge of village within the settlement boundary. No fundamental planning issues. Full Planning Application granted for 8 dwellings. Likely to be delivered.	0	0	0						0				0		0
PH004	Former Cherry Tree Hotel and adjoining land, Prees Heath	Allocated site.	Site promoted through the site allocation process. Site in single ownership. No known impediments to the availability of the site.	Site promoted through the site allocation process. Willing landowner. A Planning Application covering this site and a significant additional area withdrawn. A Planning Application covering this site and a significant additional area has been refused. It is considered that a viable scheme remains possible on the allocated site.	Brownfield site but no significant viability issues known. A Planning Application covering this site and a significant additional area withdrawn. A Planning Application covering this site and a significant additional area has been refused. It is considered that a viable scheme remains possible on the allocated site.	Primarily brownfield site in Community Cluster located on A41/A49. Development subject to use of existing vehicular access off A41/A49. Parish Council support.  A Planning Application covering this site and a significant additional area withdrawn.  A Planning Application covering this site and a significant additional area has been refused. It is considered that a viable scheme remains possible on the allocated site.  Likely to be delivered, but likely to be towards the end of the 5 year period.	5	0	5					5	5				0		0
PRE002-011-012	Land West of Shrewsbury Street, Prees	Allocated site.	Site promoted through the site allocation process. Access off Shrewsbury Street subject to demolition of existing dwelling owned by Shropshire Housing Group, which has confirmed its support. Multiple ownerships but jointly promoted, therefore no legal or physical impediments. Full Planning Application granted for 2 dwellings on the site.	Site promoted through the site allocation process. Full Planning Application granted for 2 dwellings on the site. Total site capacity 30 dwellings.	No known viability concerns.	Greenfield site centrally located in village - sustainable development. No fundamental planning issues.  Access off Shrewsbury Street subject to demolition of existing dwelling owned by Shropshire Housing Group, which has confirmed its support.  Multiple ownerships but jointly promoted. Full Planning Permissions granted for 1 and 2 dwellings respectively and an Outline Planning Permission granted for 5 dwellings, total site capacity 30 dwellings.	22	0	22			2	10	10	22				0		0
PRE008	Land at Moreton Street, Prees	Allocated site.	Site promoted through the site allocation process.  Development dependent on legal agreement for restoration of Prees Hall.  Willing landowner.	Site promoted through the site allocation process. Willing landowner. Scheme supported by Viability Report	Development linked to restoration of Prees Hall. Number of dwellings increased from 30 to 40 to reflect viability issues raised in independent Viability Report.	Greenfield development in centre of village and close to facilities. No fundamental planning issues. Development subject to suitable scheme delivering restoration of Prees Hall and provision of replacement open space. Parish Council support. Delivery spread over years 6 and 7.		0	40						0	20	20		40		0
TIL001	Land at the Vicarage, Tilstock	Allocated site.	Site promoted through the site allocation process. Outline Planning Application granted for 25 dwellings.	Site promoted through the site allocation process. Outline Planning Application granted for 25 dwellings.	No known viability concerns.	Greenfield site within the settlement boundary. Outline Planning Application granted for the development.	0	0	0						0				0		0

Appendix E. Sites allocated for development within the Development Plan

Allo	ocation			Deliverability Assessment	:						Years 1-	5: Forecastii	ng (as at 31/	03/2018)		Years 6 -	8: Forecastir	ig (as at 31/0	3/2018)	Beyond F	Plan Perio
llocation Reference	Address	Suitability	Availability	Achievability	Viability	Summary	Net Dwellings	Net Completions	Net Outstanding	2018/19	2019/20	2020/21	2021/22	2022/23	Total	2023/24	2024/25	2025/26	Total	2026+	Total
TIL002	Land at Tilstock Close, Tilstock	Allocated site.	No known impediments to the	Site promoted through the site allocation process. Outline Planning Application granted for 17 dwellings.	Potential access ownership issue - could affect viability.	Greenfield site to the north of the village within the settlement boundary. Outline Planning Application granted. Delivery likely in years 4-5.	0	0	0						0				0		0
TIL008	Land at Russell House, Tilstock	Allocated site.	Site promoted through the site allocation process. Site in single ownership. Full Planning Application granted for 12 dwellings.	Site promoted through the site allocation process. Full Planning Application granted for 12 dwellings.	No known viability concerns.	Greenfield site on eastern edge of village within the settlement boundary. Full Planning Application granted for 12 dwellings. Delivery likely.	0	0	0						0				0		0
WHIT009	Land at Tilstock Road, Whitchurch	Allocated site.	Site promoted through the site allocation process.	Site promoted through the site allocation process. Outline Planning Application granted for up to 500 dwellings. Agreement regarding foul sewerage capacity - permits commencement of development pending permanent upgrade by Welsh Water or developer. Reserved matters application pending consideration. First completions expected early 2018.	No viability concerns as infrastructure requirements identified from outset and linked to allocation of site, so reflected in land values.	Major greenfield site. Outline Planning Permission granted and Reserved Matters Application pending consideration. First completions expected early 2018, then build out over Plan period with two developers on site. Full build out subject to permanent foul sewerage capacity upgrade.	0	0	0						0				0		0
WHIT021	Land at Alport Road, Whitchurch	Allocated site.	Site promoted through the site allocation process. Outline Planning Application granted for up to 90 dwellings. Reserved Matters Application pending consideration.	Site promoted through the site allocation process. Outline Planning Application granted for up to 90 dwellings. Reserved Matters Application pending consideration. Includes condition regarding foul sewerage capacity.	Foul sewerage capacity upgrade required for complete build out of development.	Sustainable development. Outline Planning Application granted. Reserved Matters Application pending consideration. Likely to be delivered, but full build out subject to permanent foul sewerage capacity upgrade.	0	0	0						0				0		0
WHIT033/10	Land North of Mill Park, Whitchurch	Allocated site.	Development completed.	Development completed.	Development completed.	Development completed.	0	0	0						0				0		0
WHIT046	Land at Mount Farm, Whitchurch	Allocated site.	Site promoted through the site allocation process.  No known impediments to the availability of the site.  Full Planning Application granted for 100 dwellings and site is under construction and progressing at pace.	Site promoted through the site allocation process. Full Planning Application granted for 100 dwellings and site is under construction and progressing at pace.	No known viability concerns.	Greenfield site within the settlement boundary. Full Planning Application granted for 100 dwellings and site is under construction and progressing at pace.	0	0	0						0				0		0
WHIT051	Land West of Oaklands Farm, Whitchurch	Allocated site.	Site promoted through the site allocation process. Part of mixed use scheme linked to ELR033. Development guidelines specified for the site. No known impediments to the availability of the site.	Site promoted through the site allocation process.	No known viability concerns - linkage with employment land to be addressed at application stage.	Greenfield site on edge of town. Sustainable development. No fundamental planning issues. Town Council support. Part of mixed use scheme linked to ELR033 with site development guidelines, including phasing, so delivery indicated over years 4-6.	60	0	60				25	25	50	10			10		0

Approved Application on at least part of the site.

Aproved Application on all of the site.



	Site	the Strategic Land Availability Assessment (SLAA	Strategic Land Availability Assessment				Years 1-	5: Forecastir	ng (as at 31/	03/2018)		Years 6 - 1	3: Forecasting	g (as at 31/03/2018)	Beyond P	an Period
SLAA Site Reference	Address	Suitability	Availability	Achievability/Viability	Summary	2018/19	2019/20	2020/21	2021/22	2022/23	Total	2023/24	2024/25	2025/26 Total	2026+	Total
ALB003	Caravan storage, Station Road, Albrighton	The site is suitable for residential development, subject to appropriate management of any physical, heritage and environmental constraints present. For instance provision of an appropriate access to the site and management of the sites relationship with the railway line (e.g. noise). Furthermore the site is located within proximity of several TPO's therefore development is subject to an assessment of impact on this/these protected tree(s) in order to demonstrate how it/they can be safeguarded. However, the site is considered suitable for development in relation to this matter, subject to acceptable safeguarding. The site is also in proximity of one or more listed buildings, therefore development is subject to an assessment of impact on the significance of the setting of these heritage assets. Where this shows that substantial harm or a total loss of significance is likely then development must meet a number of tests set out in national policy. If less than substantial harm is likely, then this should be weighed against the public benefits of development. However, the site is considered suitable for development in relation to this matter, subject to acceptable safeguarding.	Shropshire Council Officers understand that the site is likely to become available for the relevant use, but the site is currently occupied (the user has not confirmed that they can/will vacate the site to allow its development, but their lease will expire at a specified point in the future or there is confidence that they will vacate the site) and/or it is subject to some other form of constraint (time limited or can be removed). It is however understood that it is owned by a willing landowner and/or developer; and that there are no legal or ownership problems which could limit development, beyond those which mean the site is not immediately available. Therefore information gathered for the purposes of this study suggests that there is confidence in the site becoming available for development in the future.	For a scheme to be 'viable' it must make financial sense to both the developer and the landowner, within the constraints imposed by the market; planning policies; and any required infrastructure obligations. It is within this context that the NPPF defines a viable scheme as one that provides competitive returns to a willing landowner and developer.  Shropshire's geographical location and rural character make it a desirable place to live. Like many other Counties, Shropshire has a diverse housing market. However, despite this within Shropshire residential development is generally considered viable, unless there are site specific issues which impact upon any site is generally considered achievable and viable unless there are site specific issues evident. However, to support this conclusion on the achievability and viability of development, a separate viability assessment will be undertaken.	The site is considered suitable; available; achievable; and viable (subject to any further necessary viability assessment) for residential development. Suitability of the site for residential development is subject to appropriate management of the physical, heritage and environmental constraints present (informed by input from relevant service areas and infrastructure providers) and where appropriate the outcome of a visual impact and landscape sensitivity assessment. Furthermore the associated settlement offers a range of services and facilities suitable to meet the needs of potential occupiers of the site.						0			6		0
BISO16	Field adj. Blunden Hall, Brampton Road, Bishop's Castle	The site is within a settlement boundary and so suitable for development in principle. Any proposed development design and layout should complement the adjacent employment allocation. The site lies within 300m of a Conservation Area and several Listed Buildings. Development is subject to an assessment of impact on the significance of the setting of these heritage assets Where this shows that substantial harm or a total loss of significance is likely then development must meet a number of tests set out in national policy. If less than substantial harm is likely, then this should be weighed against the public benefits of development. However, the site is considered suitable for development in relation to this matter, subject to acceptable safeguarding. Effort should be made to retain mature trees and hedgerows on the site.	develop now; there are no legal or ownership problems which	For a scheme to be 'viable' it must make financial sense to both the developer and the landowner, within the constraints imposed by the market; planning policies; and any required infrastructure obligations. It is within this context that the NPPF defines a viable scheme as one that provides competitive returns to a willing landowner and developer.  Shropshire's geographical location and rural character make it a desirable place to live. Like many other Counties, Shropshire has a diverse housing market. However, despite this within Shropshire residential development is generally considered viable, unless there are site specific issues which impact upon any site is generally considered achievable and viable unless there are site specific issues evident. However, to support this conclusion on the achievability and viability of development, a separate viability assessment will be undertaken.	The site is considered suitable; available; viable and achievable. Where necessary, this will be informed by further discussions with landowners; their representatives; and any further necessary viability assessment work. Suitability of the site for residential development is subject to appropriate management of the physical, heritage and environmental constraints present (informed by input from relevant service areas and infrastructure providers) and where appropriate the outcome of a visual impact and landscape sensitivity assessment.  Furthermore the associated settlement offers a range of services and facilities suitable to meet the needs of potential occupiers of the site.						0			15		0
BIS020	Rear of surgery, Schoolhouse Lane, Bishop's Castle	Site is suitable for residential development subject to satisfactory access. The site is within 300m of a Scheduled Monument, a Conservation Area and several Listed Buildings, therefore development is subject to an assessment of impact on the significance of the setting of these heritage assets Where this shows that substantial harm or a total loss of significance is likely then development must meet a number of tests set out in national policy. If less than substantial harm is likely, then this should be weighed against the public benefits of development. However, the site is considered suitable for development in relation to this matter, subject to acceptable safeguarding.	Shropshire Council Officers understand that the site is likely to become available for the relevant use, but the site is currently occupied (the user has not confirmed that they can/will vacate the site to allow its development, but their lease will expire at a specified point in the future or there is confidence that they will vacate the site) and/or it is subject to some other form of constraint (time limited or can be removed). It is however understood that it is owned by a willing landowner and/or developer; and that there are no legal or ownership problems which could limit development, beyond those which mean the site is not immediately available. Therefore information gathered for the purposes of this study suggests that there is confidence in the site becoming available for development in the future.	For a scheme to be 'viable' it must make financial sense to both the developer and the landowner, within the constraints imposed by the market; planning policies; and any required infrastructure obligations. It is within this context that the NPPF defines a viable scheme as one that provides competitive returns to a willing landowner and developer.  Shropshire's geographical location and rural character make it a desirable place to live. Like many other Counties, Shropshire has a diverse housing market. However, despite this within Shropshire residential development is generally considered viable, unless there are site specific issues which impact upon any site is generally considered achievable and viable unless there are site specific issues evident. However, to support this conclusion on the achievability and viability of development, a separate viability assessment will be undertaken.	The site is considered likely to become available in the future; viable; and achievable. Where necessary, this will be informed by further discussions with landowners; their representatives; and any further necessary viability assessment work. The site is also considered suitable for residential development subject to appropriate management of the physical, heritage and environmental constraints present (informed by input from relevant service areas and infrastructure providers) and where appropriate the outcome of a visual impact and landscape sensitivity assessment. Furthermore the associated settlement offers a range of services and facilities suitable to meet the needs of potential occupiers of the site.						0			13		0
BKL001	Field opposite the Junior School, Bucknell	The site is within the development boundary so development is acceptable in policy terms. Suitability is subject to appropriate management of any physical, heritage or environmental constraints present. For instance the site is in proximity to the River Redlake Wildlife Site, therefore development is subject to an assessment of the impact on this locally designated site. Where this assessment shows a significant and unavoidable adverse effect, there will be a need to consider whether the social and economic benefits of development outweigh the harm. The site is also within 300m of a Scheduled Monument, a Conservation Area and one or more Listed Buildings, therefore development is subject to an assessment of impact on the significance of the setting of these heritage assets. Where this shows that substantial harm or a total loss of significance is likely then development must meet a number of tests set out in national policy. If less than substantial harm is likely, then this should be weighed against the public benefits of development.	Shropshire Council Officers have investigated the availability of this site, but it remains unclear as to whether the site is available for this form of development. Therefore information gathered for the purpose of this study is unable to confirm that the site is available for this form of development.	For a scheme to be 'viable' it must make financial sense to both the developer and the landowner, within the constraints imposed by the market; planning policies; and any required infrastructure obligations. It is within this context that the NPPF defines a viable scheme as one that provides competitive returns to a willing landowner and developer.  Shropshire's geographical location and rural character make it a desirable place to live. Like many other Counties, Shropshire has a diverse housing market. However, despite this within Shropshire residential development is generally considered viable, unless there are site specific issues which impact upon any site is generally considered achievable and viable unless there are site specific issues evident. However, to support this conclusion on the achievability and viability of development, a separate viability assessment will be undertaken.	The site is considered suitable, available, viable and achievable (subject to any further necessary viability assessment). Suitability of the site for open market residential development is subject to appropriate management of the physical, heritage and environmental constraints present (informed by input from relevant service areas and infrastructure providers) and where appropriate the outcome of a visual impact and landscape sensitivity assessment. Furthermore the associated settlement offers a range of services and facilities suitable to meet the needs of potential occupiers of the site.						0			44		0

Appendix F. Sites from the Strategic Land Availability Assessment (SLAA)

	Site		Strategic Land Availability Assessment				Years 1	-5: Forecas	ting (as at 31	/03/2018)		Years 6 -	8: Forecastin	ng (as at 31/0	3/2018)	Beyond	Plan Period
SLAA Site Reference	Address	Suitability	Availability	Achievability/Viability	Summary	2018/19	2019/20	2020/2	1 2021/22	2022/23	Total	2023/24	2024/25	2025/26	Total	2026+	Total
BKL002	The Old Farm, Bucknell	The site is within the development boundary so development is acceptable in principle subject to material considerations. However, part of the site is within the River Redlake Wildlife Site, consequently development of this element of the site and an appropriate buffer is likely to lead to a significant adverse effect on one or more locally designated site(s) and as such is contrary to policy, therefore this part of the site is unsuitable for development. Additionally, part of the site is also within Flood Zones 2 and/or 3, therefore this element of the site would only be considered appropriate if it is considered necessary (through the sequential and/or exception test); the risk can be mitigated; and it will not increase risk elsewhere. The suitability of the remainder of the site is subject to appropriate management of any physical, heritage and environmental constraints present. For instance part of the site is within and the remainder is in proximity of a Conservation Area. The site is also within proximity of a Scheduled Monument and one or more listed buildings, therefore development of this site is subject to a heritage impact assessment. Where this shows that substantial harm to or a total loss of significance of the designated heritage asset is likely then development needs to meet the tests set out in paragraph 133 of the NPPF. If less than substantial harm is likely, then this should be weighed against the public benefits of development. This site's suitability is therefore dependent on the necessary assessment(s) being undertaken and the conclusions reached. The element of the site that is not within a Local Wildlife Site is in proximity of this site, therefore development is subject to an assessment of the impact on this locally designated site. Where this assessment shows a significant and unavoidable adverse effect, there will be a need to consider whether the social and economic benefits of development outweigh the harm.	for the purposes of this study suggests that there is confidence in the site being available and will come forward for development.	For a scheme to be 'viable' it must make financial sense to both the developer and the landowner, within the constraints imposed by the market; planning policies; and any required infrastructure obligations It is within this context that the NPPF defines a viable scheme as one that provides competitive returns to a willing landowner and developer.  Shropshire's geographical location and rural character make it a desirable place to live. Like many other Counties, Shropshire has a diverse housing market. However, despite this within Shropshire residential development is generally considered viable, unless there are site specific issues which impact upon any site is generally considered achievable and viable unless there are site specific issues evident. However, to support this conclusion on the achievability and viability of development, a separate viability assessment will be undertaken.	The site is available, achievable and viable. Whilst the site is located within the development boundary, there are a number of constraints that apply. This includes the fact that part of the site is within the River Redlake Wildlife Site, consequently development of this element of the site and an appropriate buffer is likely to lead to a significant adverse effect on one or more locally designated site(s) and as such is contrary to policy, therefore this part of the site is unsuitable for development. Additionally, part of the site is unsuitable for development. Additionally, part of the site is unsuitable for development. Additionally, part of the site is unsuitable for development. Additionally, part of the site is unsuitable modern that the site would only be considered appropriate if it is considered necessary (through the sequential and/or exception test); the risk can be mitigated; and it will not increase risk elsewhere. Suitability of the site for open market residential development is therefore subject to appropriate management of the physical, heritage and environmental constraints present (informed by input from relevant service areas and infrastructure providers) and where appropriate the outcome of a visual impact and landscape sensitivity assessment. Furthermore the associated settlement offers a range of services and facilities suitable to meet the needs of potential occupiers of the site.						0				60		0
CGD002	Land west of Broome Road, Clungunford	The site is located within an existing Community Cluster, specifically Clungunford within the Abcot, Beckjay, Clungunford, Hopton Heath, Shelderton and Twitchen (Three Ashes) Community Cluster. Within Clungunford appropriate development is limited to small scale infilling/conversion or larger development sites close to key community services on suitable sites within or adjoining the settlements. Part of the site now benefits from Planning Permission, the remainder of the site may be considered suitable for open market residential development consisting of small scale infilling, subject to material considerations including the application of SAMDev Plan Policy MD3 and any suitable management of physical, heritage and environmental constraints present. For instance a small portion of the site is located within a conservation area and the remainder of the site is in proximity of this conservation area. The site is also in proximity of a scheduled monment and one or more listed buildings, therefore development is subject to an assessment of impact on the significance of the setting of these heritage assets. Where this shows that substantial harm or a total loss of significance is likely then development must meet a number of tests set out in national policy. If less than substantial harm is likely, then this should be weighed against the public benefits of development. The ability to provide an appropriate access is also subject to highway approval. Furthermore, Clungunford has not been identified as a proposed Strategic/Principal/Key Centre or Community Hub within the Local Plan Review and the site size threshold for inclusion within the SLAA is likely to exceed those which are considered appropriate within any future Community Clusters proposed as part of the Local Plan Review.	Shropshire Council Officers have confidence that the site is owned by a willing landowner and/or developer; it is available to develop now; there are no legal or ownership problems which could limit development. Therefore information gathered for the purposes of this study suggests that there is confidence in the site being available and will come forward for development.	For a scheme to be 'viable' it must make financial sense to both the developer and the landowner, within the constraints imposed by the market; planning policies; and any required infrastructure obligations It is within this context that the NPPF defines a viable scheme as one that provides competitive returns to a willing landowner and developer.  Shropshire's geographical location and rural character make it a desirable place to live. Like many other Counties, Shropshire has a diverse housing market. However, despite this within Shropshire residential development is generally considered viable, unless there are site specific issues which impact upon viability. Consequently, residential development upon any site is generally considered achievable and viable unless there are site specific issues evident. However, to support this conclusion on the achievability and viability of development, a separate viability assessment will be undertaken.	limited to small scale infilling/conversion or larger development sites close to key community services on suitable sites within or adjoining the settlements. Part of the site now benefits from Planning Permission, the remainder of the site may be considered suitable for open market residential development consisting of small-scale infilling, subject to material considerations including the application of SAMDev Plan Policy MD3 and any suitable management of physical, heritage and environmental constraints present. Furthermore, Clungunford has not been identified as a						10				0		0

	Site		Strategic Land Availability Assessment				Years 1-5:	Forecastin	ng (as at 31/	(03/2018)		Years 6 - 8	3: Forecasting	(as at 31/03/2018)	Beyond	l Plan Period
SLAA Site Reference	Address	Suitability	Availability	Achievability/Viability	Summary	2018/19 20	019/20	2020/21	2021/22	2022/23	Total	2023/24	2024/25	2025/26 Total	2026+	Total
CLU003	Land adjacent to The Hall, Vicarage Road, Clun	The site is within the development boundary so development is acceptable in policy terms, subject to material considerations such as the ability to suitably manage any physical, heritage or environmental constraints present. For instance the site is in a Conservation Area, therefore development of this site is subject to a heritage impact assessment. Where this shows that substantial harm to or a total loss of significance of this/these designated heritage asset(s) is likely then development needs to meet the tests set out in paragraph 133 of the NPPF. If less than substantial harm is likely, then this should be weighed against the public benefits of development. This site's suitability is therefore dependent on the necessary assessment(s) being undertaken and the conclusions reached. The site is densely wooded, which will require due consideration. The site is also within 300m of a Scheduled Monument and one or more Listed Buildings, therefore development is subject to an assessment of impact on the significance of the setting of these heritage assets. Where this shows that substantial harm or a total loss of significance is likely then development must meet a number of tests set out in national policy. If less than substantial harm is likely, then this should be weighed against the public benefits of development. However, the site is considered suitable for development in relation to this matter, subject to acceptable safeguarding. The site is in the Shropshire Hills AONB, therefore major development of this Site is subject to an assessment of impact on the special qualities of this AONB. Where this assessment shows a significant and unavoidable adverse effect, there will be a need to consider whether the public interest of the development outweighs the harm, in line with paragraph 116 of NPPF. However, as the site is also within a settlement development boundary it is considered suitable for development in principle. The site is within 250m of a Wildlife Site, therefore development is subject to an assessmen	The site has been submitted through the 'call for sites' for a relevant use, and this submission confirms that the site is available now; that there is a willing landowner/developer; and no legal or ownership problems which could limit development. Therefore information gathered for the purposes of this study suggests that there is confidence in the site being available and will come forward for development.	For a scheme to be 'viable' it must make financial sense to both the developer and the landowner, within the constraints imposed by the market; planning policies; and any required infrastructure obligations. It is within this context that the NPPF defines a viable scheme as one that provides competitive returns to a willing landowner and developer.  Shropshire's geographical location and rural character make it a desirable place to live. Like many other Counties, Shropshire has a diverse housing market. However, despite this within Shropshire residential development is generally considered viable, unless there are site specific issues which impact upon viability.  Consequently, residential development upon any site is generally considered achievable and viable unless there are site specific issues evident. However, to support this conclusion on the achievability and viability of development, a separate viability assessment will be undertaken.	The site is considered available; achievable; and viable (subject to any further necessary viability assessment). The site is within the development boundary so development is acceptable in policy terms, subject to a heritage assessment of the impact of development on the Conservation Area will be required. If this shows no adverse effect, or that any such effect can be adequately mitigated, the site's development potential would also depend on suitable management of any other physical, heritage and environmental constraints present (informed by input from relevant service areas and infrastructure providers); and the outcome of a visual impact and landscape sensitivity assessment. These include the site's location in the Shropshire Hills AONB; the wooded character of the site; and its proximity to a Wildlife Site, Scheduled Monument and one or more Listed Buildings.						2			0		0
НРНОО1	Site 1 Land adjacent the railway line	Plan Policy MD3 and any suitable management of physical, heritage and	The site has been submitted through the 'call for sites' for a relevant use, and this submission confirms that the site is available now; that there is a willing landowner/developer; and no legal or ownership problems which could limit development. Therefore information gathered for the purposes of this study suggests that there is confidence in the site being available and will come forward for development.	For a scheme to be 'viable' it must make financial sense to both the developer and the landowner, within the constraints imposed by the market; planning policies; and any required infrastructure obligations. It is within this context that the NPPF defines a viable scheme as one that provides competitive returns to a willing landowner and developer.  Shropshire's geographical location and rural character make it a desirable place to live. Like many other Counties, Shropshire has a diverse housing market. However, despite this within Shropshire residential development is generally considered viable, unless there are site specific issues which impact upon viability.  Consequently, residential development upon any site is generally considered achievable and viable unless there are site specific issues evident. However, to support this conclusion on the achievability and viability of development, a separate viability assessment will be undertaken.	The site is considered available, achievable and viable. The site is located within an existing Community Cluster, specifically Clungunford within the Abcot, Beckjay, Clungunford, Hopton Heath, Shelderton and Twitchen (Three Ashes) Community Cluster. Within Clungunford appropriate development is limited to small scale infilling/conversion or larger development sites close to key community services on suitable sites within or adjoining the settlements. Part of the site now benefits from Planning Permission, the remainder of the site may be considered suitable for open market residential development, subject to material considerations including the application of SAMDev Plan Policy MD3 and any suitable management of physical, heritage and environmental constraints present.  Furthermore, Clungunford has not been identified as a proposed Strategic/Principal/Key Centre or Community Hub within the Local Plan Review and the site size threshold for inclusion within the SLAA is likely to exceed those which are considered appropriate within any future Community Clusters proposed as part of the Local Plan Review.						10			0		0
HPH002	Site 2 Land adjacent the railway line	The site is located within an existing Community Cluster, specifically Clungunford within the Abcot, Beckjay, Clungunford, Hopton Heath, Shelderton and Twitchen (Three Ashes) Community Cluster. Within Clungunford appropriate development is limited to small scale infilling/conversion or larger development sites close to key community services on suitable sites within or adjoining the settlements. Part of the site now benefits from Planning Permission, the remainder of the site may be considered suitable for open market residential development, subject to material considerations including the application of SAMDev Plan Policy MD3 and any suitable management of physical, heritage and environmental constraints present.  Furthermore, Clungunford has not been identified as a proposed Strategic/Principal/Key Centre or Community Hub within the Local Plan Review and the site size threshold for inclusion within the SLAA is likely to exceed those which are considered appropriate within any future Community Clusters proposed as part of the Local Plan Review.	The site has been submitted through the 'call for sites' for a relevant use, and this submission confirms that the site is available now; that there is a willing landowner/developer; and no legal or ownership problems which could limit development. Therefore information gathered for the purposes of this study suggests that there is confidence in the site being available and will come forward for development.	For a scheme to be 'viable' it must make financial sense to both the developer and the landowner, within the constraints imposed by the market; planning policies; and any required infrastructure obligations. It is within this context that the NPPF defines a viable scheme as one that provides competitive returns to a willing landowner and developer.  Shropshire's geographical location and rural character make it a desirable place to live. Like many other Counties, Shropshire has a diverse housing market. However, despite this within Shropshire residential development is generally considered viable, unless there are site specific issues which impact upon viability.  Consequently, residential development upon any site is generally considered achievable and viable unless there are site specific issues evident. However, to support this conclusion on the achievability and viability of development, a separate viability assessment will be undertaken.	The site is considered available, achievable and viable. The site is located within an existing Community Cluster, specifically Clungunford within the Abcot, Beckjay, Clungunford, Hopton Heath, Shelderton and Twitchen (Three Ashes) Community Cluster. Within Clungunford appropriate development is limited to small scale infilling/conversion or larger development sites close to key community services on suitable sites within or adjoining the settlements. Part of the site now benefits from Planning Permission, the remainder of the site may be considered suitable for open market residential development, subject to material considerations including the application of SAMDev Plan Policy MD3 and any suitable management of physical, heritage and environmental constraints present. Furthermore, Clungunford has not been identified as a proposed Strategic/Principal/Key Centre or Community Hub within the Local Plan Review and the site size threshold for inclusion within the SLAA is likely to exceed those which are considered appropriate within any future Community Clusters proposed as part of the Local Plan Review.						5			0		0

	Site		Strategic Land Availability Assessment				Years 1-	5: Forecast	ing (as at 31,	/03/2018)		Years 6 -	8: Forecastin	g (as at 31/03/2	2018)	Beyond Pl	an Period
SLAA Site Reference	Address	Suitability	Availability	Achievability/Viability	Summary	2018/19	2019/20	2020/21	2021/22	2022/23	Total	2023/24	2024/25	2025/26	Total	2026+	Total
WBR008	Land at Bank Farm, Worthen	Agricultural buildings within an existing Community Cluster settlement, as such conversions/infilling may be appropriate subject to material considerations and suitable management of any physical, heritage or environmental constraints present. For instance comments will be needed from highway department regarding highway access. The site is within 300m of several grade 2 listed buildings and a grade 1 listed building, therefore development is subject to an assessment of impact on the significance of the setting of these heritage assets. Where this shows that substantial harm or a total loss of significance is likely then development must meet a number of tests set out in national policy. If less than substantial harm is likely, then this should be weighed against the public benefits of development. It is also proposed that Worthen will be a Community Hub, which may impact on suitability for other uses.	The site has been submitted through the 'call for sites' for a relevant use, and this submission confirms that the site is available now; that there is a willing landowner/developer; and no legal or ownership problems which could limit development. Therefore information gathered for the purposes of this study suggests that there is confidence in the site being available and will come forward for development.	The site has been promoted during the 2017 Call for Sites for residential development.  For a scheme to be 'viable' it must make financial sense to both the developer and the landowner, within the constraints imposed by the market; planning policies; and any required infrastructure obligations. It is within this context that the NPPF defines a viable scheme as one that provides competitive returns to a willing landowner and developer.  Shropshire's geographical location and rural character make it a desirable place to live. Like many other Counties, Shropshire has a diverse housing market. However, despite this within Shropshire residential development is generally considered viable, unless there are site specific issues which impact upon viability.  Consequently, residential development upon any site is generally considered achievable and viable unless there are site specific issues evident. However, to support this conclusion on the achievability and viability of development, a separate viability assessment will be undertaken.	The site is considered suitable (infilling/conversion); available; achievable; and viable (subject to any further necessary viability assessment) for residential development. Suitability of the site for open market residential development (infilling/conversion) is subject to appropriate management of the physical, heritage and environmental constraints present (informed by input from relevant service areas and infrastructure providers) and where appropriate the outcome of a visual impact and landscape sensitivity assessment. It is also proposed that Worthen will be a Community Hub, which may impact on suitability for other uses. Furthermore the associated settlement offers a range of services and facilities suitable to meet the needs of potential occupiers of the site.						5				0		0
BRD012	Land off Stourbridge Road, Bridgnorth	safeguarded. However, the site is considered suitable for development in relation to this matter, subject to acceptable safeguarding. The site is also within proximity of a Conservation and Listed Buildings, therefore development is subject to an assessment of impact on the significance of the setting of these heritage assets. Where this shows that substantial harm or a total loss of significance is likely then	The site has been submitted through the 'call for sites' for a relevant use, and this submission confirms that the site is not currently available but will become so in the future; that there is a willing landowner/developer; and no legal or ownership problems which could limit development beyond those which mean the site is not immediately available. Therefore information gathered for the purposes of this study suggests that there is confidence in the site becoming available for development in the future.	For a scheme to be 'viable' it must make financial sense to both the developer and the landowner, within the constraints imposed by the market; planning policies; and any required infrastructure obligations. It is within this context that the NPPF defines a viable scheme as one that provides competitive returns to a willing landowner and developer.  Shropshire's geographical location and rural character make it a desirable place to live. Like many other Counties, Shropshire has a diverse housing market. However, despite this within Shropshire residential development is generally considered viable, unless there are site specific issues which impact upon viability. Consequently, residential development upon any site is generally considered achievable and viable unless there are site specific issues evident. However, to support this conclusion on the achievability and viability of development, a separate viability assessment will be undertaken.	The site is considered available; achievable; and viable (subject to any further necessary viability assessment). The site is also considered suitable for development subject to appropriate assessment and management of any impact on the physical; environmental; or heritage constraints to the site. Specifically access to the site and mitigation of the impact of development on the trees subject to TPO protection both on the site and in proximity; and the Conservation and Listed Buildings within proximity. If suitable mitigation of this identified constraint were possible, the sites development potential would also depend on suitable management of any other physical, heritage and environmental constraints present (informed by input from relevant service areas and infrastructure providers) and the outcome of a visual impact and landscape sensitivity assessment. Furthermore the associated settlement offers a range of services and facilities suitable to meet the needs of potential occupiers of the site.						0				40		0
BRD027		The site is located within the Bridgnorth development boundary. As such open market residential development is suitable in principle. Suitability is subject to appropriate management of any physical, heritage and environmental constraints present. For instance, the ability to provide an appropriate access to and into the site is subject to highway approval. A small portion of the site is located within a conservation area and the site is also located in proximity of a conservation area and a number of listed buildings, therefore development of this site is subject to a heritage impact assessment. Where this shows that substantial harm to or a total loss of significance of the designated heritage asset is likely then development needs to meet the tests set out in paragraph 133 of the NPPF. If less than substantial harm is likely, then this should be weighed against the public benefits of development. This site's suitability is therefore dependent on the necessary assessment(s) being undertaken and the conclusions reached. The site is in close proximity of sensitive uses and therefore a sensitive layout, landscaping and buffering is required.	The site has been submitted through the 'call for sites' for a relevant use, and this submission confirms that the site is available now; that there is a willing landowner/developer; and no legal or ownership problems which could limit development. Therefore information gathered for the purposes of this study suggests that there is confidence in the site being available and will come forward for development.	For a scheme to be 'viable' it must make financial sense to both the developer and the landowner, within the constraints imposed by the market; planning policies; and any required infrastructure obligations. It is within this context that the NPPF defines a viable scheme as one that provides competitive returns to a willing landowner and developer.  Shropshire's geographical location and rural character make it a desirable place to live. Like many other Counties, Shropshire has a diverse housing market. However, despite this within Shropshire residential development is generally considered viable, unless there are site specific issues which impact upon viability.  Consequently, residential development upon any site is generally considered achievable and viable unless there are site specific issues evident. However, to support this conclusion on the achievability and viability of development, a separate viability assessment will be undertaken.	The site is considered available; achievable; and viable (subject to any further necessary viability assessment). The site is also considered suitable for development subject to appropriate assessment and management of any impact on the physical; environmental; or heritage constraints to the site. Specifically part of the site is located within a conservation area and it is in proximity of sensitive uses (hospital). If suitable mitigation of this identified constraint were possible, the sites development potential would also depend on suitable management of any other physical, heritage and environmental constraints present (informed by input from relevant service areas and infrastructure providers) and the outcome of a visual impact and landscape sensitivity assessment. Furthermore the associated settlement offers a range of services and facilities suitable to meet the needs of potential occupiers of the site.						5				11		0
DNP005	Land north-west of South Road, Ditton Priors	The site is within the development boundary so development is acceptable in policy terms, subject to material considerations and suitable management of any physical, heritage or environmental constraints present. For instance these include the presence of a Listed Building within the site the site's location in a Conservation Area, therefore development of this site is subject to a heritage impact assessment. Where this shows that substantial harm to or a total loss of significance of this/these designated heritage asset(s) is likely then development needs to meet the tests set out in paragraph 133 of the NPPF. If less than substantial harm is likely, then this should be weighed against the public benefits of development. This site's suitability is therefore dependent on the necessary assessment(s) being undertaken and the conclusions reached. The site is also in the Shropshire Hills AONB, therefore major development of this site is subject to an assessment of impact on the special qualities of this AONB. Where this assessment shows a significant and unavoidable adverse effect, there will be a need to consider whether the public interest of the development outweighs the harm, in line with paragraph 116 of NPPF. However, as the site is also within a settlement development boundary it is considered suitable for development in principle. The site is within 250m of a Wildlife Site, therefore development is subject to an assessment of the impact on this locally designated site. Where this assessment shows a significant and unavoidable adverse effect, there will be a need to consider whether the social and economic benefits of development outweigh the harm.	The site has been submitted through the 'call for sites' for a relevant use, and this submission confirms that the site is available now; that there is a willing landowner/developer; and no legal or ownership problems which could limit development. Therefore information gathered for the purposes of this study suggests that there is confidence in the site being available and will come forward for development.	For a scheme to be 'viable' it must make financial sense to both the developer and the landowner, within the constraints imposed by the market; planning policies; and any required infrastructure obligations. It is within this context that the NPPF defines a viable scheme as one that provides competitive returns to a willing landowner and developer.  Shropshire's geographical location and rural character make it a desirable place to live. Like many other Counties, Shropshire has a diverse housing market. However, despite this within Shropshire residential development is generally considered viable, unless there are site specific issues which impact upon viability.  Consequently, residential development upon any site is generally considered achievable and viable unless there are site specific issues evident. However, to support this conclusion on the achievability and viability of development, a separate viability assessment will be undertaken.	The site is considered available, achievable and viable (subject to any further necessary viability assessment). The site is within the development boundary so development is acceptable in policy terms, subject to material considerations and management of any physical, heritage of environmental constraints present (informed by input from relevant service areas and infrastructure providers) and the outcome of a visual impact and landscape sensitivity assessment.						20				20		0

Appendix F. Sites from the Strategic Land Availability Assessment (SLAA)

	Site		Strategic Land Availability Assessment				Years	L-5: Forecast	ing (as at 31	/03/2018)		Years 6 -	8: Forecasting (as at 31	(03/2018)	Beyond	Plan Period
SLAA Site Reference	Address	Suitability	Availability	Achievability/Viability	Summary	2018/19	2019/2	2020/21	2021/22	2022/23	Total	2023/24	2024/25 2025/26	Total	2026+	Total
MVE002	site 2	The site is located adjacent to an existing Community Cluster, specifically Morville is located within the Actor Round, Aston Eyre, Monkhopton, Morville and Upton Cressett Community Cluster Community Cluster. Within Morville open market residential development is limited to infilling, conversions and small groups of dwellings on suitable sites within or immediately adjoining the village. The housing guideline for the Community cluster is around 15 dwellings, current commitments and completions total around 28 dwellings (as at 31st March 2017). As such a small group of open market dwellings on the site may be acceptable, subject to material considerations including the application of SAMDev Plan Policy MD3 and any suitable management of physical, heritage and environmental constraints present. For instance the site is located in proximity of a conservation area and one or more listed buildings, therefore development is subject to an assessment of impact on the significance of the setting of these heritage assets. Where this shows that substantial harm or a total loss of significance is likely then development must meet a number of tests set out in national policy. If less than substantial harm is likely, then this should be weighed against the public benefits of development. The ability to provide an appropriate access is also subject to highway approval. however, Morville has not been identified as a proposed Strategic/Principal/Key Centre or Community Hub within the Local Plan Review and the site size threshold for inclusion within the SLAA is likely to exceed those which are considered appropriate within any future Community Clusters proposed as part of the Local Plan Review.	The site has been submitted through the 'call for sites' for a relevant use, and this submission confirms that the site is available now; that there is a willing landowner/developer; and no legal or ownership problems which could limit development. Therefore information gathered for the purposes of this study suggests that there is confidence in the site being available and will come forward for development.	For a scheme to be 'viable' it must make financial sense to both the developer and the landowner, within the constraints imposed by the market; planning policies; and any required infrastructure obligations It is within this context that the NPPF defines a viable scheme as one that provides competitive returns to a willing landowner and developer.  Shropshire's geographical location and rural character make it a desirable place to live. Like many other Counties, Shropshire has a diverse housing market. However, despite this within Shropshire residential development is generally considered viable, unless there are site specific issues which impact upon any site is generally considered achievable and viable unless there are site specific issues evident. However, to support this conclusion on the achievability and viability of development, a separate viability assessment will be undertaken.	The site is considered available, achievable and viable. The site is located adjacent to an existing Community Cluster, specifically Morville is located within the Acton Round, Aston Eyre, Monkhopton, Morville and Upton Cressett Community Cluster Community Cluster Service of the Community Cluster Service of the Service of the Service of the Service of the Service of Servi						10			0		O
BRO034	Adj. Brook Cottage, 4 Bridge Rd, Broseley	Within development boundary so site sultable for development. Discussion will be needed with highway authority about vehicle access and Coal Authority regarding land conditions. The site is within 500m of an Ancient Woodland site. Development is subject to an assessment of impact on this natural asset. Where deterioration or loss is likely, national policy states that the need for, and benefits of, the development should clearly outweigh the loss if development is to be acceptable. However, the site is considered suitable for development in relation to this matter, subject to acceptable safeguarding. The site is within 250m of 3 Local Wildlife Sites, so development is subject to an assessment of the impact on this locally designated site. Where this assessment shows a significant and unavoidable adverse effect, there will be a need to consider whether the social and economic benefits of development outweigh the harm. However, the site is considered suitable for development in relation to this matter, subject to acceptable safeguarding. The site is within 30m of a Veteran Tree/ tree protected by a Tree Preservation Order so development is subject to an assessment of impact on this/these protected tree(s) in order to demonstrate how it/they can be safeguarded. However, the site is considered suitable for development in relation to this matter, subject to acceptable safeguarding. The site is located within a Conservation Area, therefore development of this site is subject to a heritage impact assessment. Where this shows that substantial harm to or a total loss of significance of the designated heritage asset is likely then development needs to meet the tests set out in paragraph 133 of the NPPF. If less than substantial harm is likely, then this should be weighed against the public benefits of development. This site's suitability is therefore dependent on the necessary assessment(s) being undertaken and the conclusions reached. The site is within proximity of a World Heritage Site and a number of listed buildings	The site has been submitted through the 'call for sites' for a relevant use, and this submission confirms that the site is available now; that there is a willing landowner/developer; and no legal or ownership problems which could limit development. Therefore information gathered for the purposes of this study suggests that there is confidence in the site being available and will come forward for development.	The site has been promoted during the 2017 Call for Sites for residential development.  For a scheme to be 'viable' it must make financial sense to both the developer and the landowner, within the constraints imposed by the market; planning policies; and any required infrastructure obligations It is within this context that the NPPF defines a viable scheme as one that provides competitive returns to a willing landowner and developer.  Shropshire's geographical location and rural character make it a desirable place to live. Like many other Counties, Shropshire has a diverse housing market. However, despite this within Shropshire residential development is generally considered viable, unless there are site specific issues which impact upon viability.  Consequently, residential development upon any site is generally considered achievable and viable unless there are site specific issues evident. However, to support this conclusion on the achievability and viability of development, a separate viability assessment will be undertaken.	The site is considered available; achievable; and viable (subject to any further necessary viability assessment). The site is also considered suitable for development subject to appropriate assessment and management of any impact on the physical; environmental; or heritage constraints to the site. Specifically potential impacts on environmental and heritage assets.  If suitable mitigation of this identified constraint were possible, the sites development potential would also depend on suitable management of any other physical, heritage and environmental constraints present (informed by input from relevant service areas and infrastructure providers) and the outcome of a visual impact and landscape sensitivity assessment.  Furthermore the associated settlement offers a range of services and facilities suitable to meet the needs of potential occupiers of the site.						6			0		0

Appendix F. Sites from the Strategic Land Availability Assessment (SLAA)

	Site		Strategic Land Availability Assessment				Years 1	1-5: Forecas	ting (as at 31	/03/2018)		Years 6 -	8: Forecastin	ng (as at 31/0	3/2018)	Beyond I	Plan Period
SLAA Site Reference	Address	Suitability	Availability	Achievability/Viability	Summary	2018/19	2019/2	2020/2	2021/2	2022/23	Total	2023/24	2024/25	2025/26	Total	2026+	Total
JKD002	Land off Calcutts Road, Jackfield, Broseley	The site is located within the Broseley development boundary. Therefore the site is suitable for development subject to management of any physical, heritage and environmental constraints present. For instance the site contains a wooded strip along its southern boundary which is subject to TPO protection, therefore development is subject to an assessment of impact on this/these protected tree(s) in order to demonstrate how it/they can be safeguarded. However, the site is considered suitable for development in relation to this matter, subject to acceptable safeguarding. The site is also located within a world heritage site and a conservation area, therefore development of this site is subject to a heritage impact assessment. Where this shows that substantial harm to or a total loss of significance of the designated heritage asset is likely then development needs to meet the tests set out in paragraph 133 of the NPPF. If less than substantial harm is likely, then this should be weighed against the public benefits of development. This site's suitability is therefore dependent on the necessary assessment(s) being undertaken and the conclusions reached. The site is also in proximity of ancient woodland, therefore development is subject to an assessment of impact on this natural asset. Where deterioration or loss is likely, national policy states that the need for, and benefits of, the development should clearly outweigh the loss if development is to be acceptable. However, the site is considered suitable for development in relation to this matter, subject to acceptable safeguarding. The site is also in proximity of a local wildlife site, therefore development is subject to an assessment of the impact on this locally designated site. Where this assessment shows a significant and unavoidable adverse effect, there will be a need to consider whether the social and economic benefits of development outweigh the harm. However, the site is considered suitable for development in relation to this matter, subject to acceptable	The site was represented during the SAMDev Site Allocations process for a relevant use, and it is understood that it is owned by a willing landowner and/or developer; it is available to develop now; and there are no legal or ownership problems which could limit development. Therefore information gathered for the purposes of this study suggests that there is confidence in the site being available and will come forward for development.	For a scheme to be 'viable' it must make financial sense to both the developer and the landowner, within the constraints imposed by the market; planning policies; and any required infrastructure obligations. It is within this context that the NPPF defines a viable scheme as one that provides competitive returns to a willing landowner and developer.  Shropshire's geographical location and rural character make it a desirable place to live. Like many other Counties, Shropshire has a diverse housing market. However, despite this within Shropshire residential development is generally considered viable, unless there are site specific issues which impact upon any site is generally considered achievable and viable unless there are site specific issues evident. However, to support this conclusion on the achievability and viability of development, a separate viability assessment will be undertaken.	The site is considered available; achievable; and viable (subject to any further necessary viability assessment). The site is also considered suitable for development subject to appropriate assessment and management of any impact on the physical; environmental; or heritage constraints to the site. Specifically the site contains a wooded strip along its southern boundary which is subject to TPO protection. The site is also located within a world heritage site and a conservation area. If suitable mitigation of this identified constraint were possible, the sites development potential would also depend on suitable management of any other physical, heritage and environmental constraints present (informed by input from relevant service areas and infrastructure providers) and the outcome of a visual impact and landscape sensitivity assessment. Furthermore the associated settlement offers a range of services and facilities suitable to meet the needs of potential occupiers of the site.						0				0		5
CST001	Church Stretton Car Sales, Burway Road, Church Stretton	The site is within the development boundary of the settlement so residential development is acceptable in principle subject to material considerations. development in relation to this matter, subject to acceptable safeguarding. The site is within a Conservation Area, therefore development of this site is subject to a heritage impact assessment. Where this shows that substantial harm to or a total loss of significance of the designated heritage asset is likely then development needs to meet the tests set out in paragraph 133 of the NPPF. If less than substantial harm is likely, then this should be weighed against the public benefits of development. This site's suitability is therefore dependent on the necessary assessment(s) being undertaken and the conclusions reached. The site is located within the Shropshire Hills AONB. Major development of this site is subject to an assessment of impact on the special qualities of this AONB. Where this assessment shows a significant and unavoidable adverse effect, there will be a need to consider whether the public interest of the development outweighs the harm, in line with paragraph 116 of NPPF. However, as the site is also within a settlement development boundary it is considered suitable for development in principle. The site is also within proximity of a SSSI, therefore development is subject to an assessment of impact on the notified special interest features of the SSSI. Where an adverse impact is likely, there will be a need to consider whether the benefits outweigh both the harm to the special features and any broader impacts on the national network of SSSIs. However, the site is considered suitable for development in relation to this matter, subject to acceptable safeguarding. Furthermore the site is within proximity of ancient woodland, therefore development is subject to an assessment of impact on this natural asset. Where deterioration or loss is likely, national policy states that the need for, and benefits of, the development should clearly outweigh the loss i	Shropshire Council Officers understand that the site is likely to become available for the relevant use, but the site is currently occupied (the user has not confirmed that they can/will vacate the site to allow its development, but their lease will expire at a specified point in the future or there is confidence that they will vacate the site) and/or it is subject to some other form of constraint (time limited or can be removed). It is however understood that it is owned by a willing landowner and/or developer; and that there are no legal or ownership problems which could limit development, beyond those which mean the site is not immediately available. Therefore information gathered for the purposes of this study suggests that there is confidence in the site becoming available for development in the future.		range of services and facilities suitable to meet the needs of potential occupiers of the site. The sites suitability for development is subject to appropriate assessment and management of any impact on the physical; environmental; or heritage constraints to the site. Specifically its location within the AONB and a Conservation Area. If no significant adverse impacts on this asset was identified or if suitable mitigation is possible, the site's development potential would also depend on suitable management of any other physical, heritage and environmental constraints present (informed by input from						0				5		0

	Site	the Strategic Land Availability Assessment (SLAA	Strategic Land Availability Assessment			Years	1-5: Forecast	ing (as at 31,	(03/2018)		/ears 6 - 8: Foreca	sting (as at 31/03/2018)	Beyond	Plan Period
SLAA Site Reference	Address	Suitability	Availability	Achievability/Viability	Summary	2018/19 2019/2	2020/21	2021/22	2022/23	Total 20	23/24 2024/2	25 2025/26 Total	2026+	Total
CST002	Crown Carpets, Burway Road, Church Stretton	Site is within the development boundary of Church Stretton so is suitable subject to material considerations. The site is within a Conservation Area, therefore development of this site is subject to a heritage impact assessment. Where this shows that substantial harm to or a total loss of significance of the designated heritage asset is likely then development needs to meet the tests set out in paragraph 133 of the NPPF. If less than substantial harm is likely, then this should be weighed against the public benefits of development. This site's suitability is therefore dependent on the necessary assessment(s) being undertaken and the conclusions reached. The site is located within the Shropshire Hills AONB. Major development of this site is subject to an assessment of impact on the special qualities of this AONB. Where this assessment shows a significant and unavoidable adverse effect, there will be a need to consider whether the public interest of the development outweighs the harm, in line with paragraph 116 of NPPF. However, as the site is also within a settlement development boundary it is considered suitable for development in principle. The site is also within proximity of a SSSI, therefore development is subject to an assessment of impact on the notified special interest features of the SSSI. Where an adverse impact is likely, there will be a need to consider whether the benefits outweigh both the harm to the special features and any broader impacts on the national network of SSSIs. However, the site is considered suitable for development in relation to this matter, subject to acceptable safeguarding. Furthermore the site is within proximity of ancient woodland, therefore development is subject to an assessment of impact on this natural asset. Where deterioration or loss is likely, national policy states that the need for, and benefits of, the development in relation to this matter, subject to acceptable safeguarding. The site is also within development is subject to an assessment of impact on this fithes	Shropshire Council Officers understand that the site is likely to become available for the relevant use, but the site is currently occupied (the user has not confirmed that they can/will vacate the site to allow its development, but their lease will expire at a specified point in the future or there is confidence that they will vacate the site) and/or it is subject to some other form of constraint (time limited or can be removed). It is however understood that it is owned by a willing landowner and/or developer; and that there are no legal or ownership problems which could limit development, beyond those which mean the site is not immediately available. Therefore information gathered for the purposes of this study suggests that there is confidence in the site becoming available for development in the future.	For a scheme to be 'viable' it must make financial sense to both the developer and the landowner, within the constraints imposed by the market; planning policies; and any required infrastructure obligations. It is within this context that the NPPF defines a viable scheme as one that provides competitive returns to a willing landowner and developer.  Shropshire's geographical location and rural character make it a desirable place to live. Like many other Counties, Shropshire has a diverse housing market. However, despite this within Shropshire residential development is generally considered viable, unless there are site specific issues which impact upon viability.  Consequently, residential development upon any site is generally considered achievable and viable unless there are site specific issues evident. However, to support this conclusion on the achievability and viability of development, a separate viability assessment will be undertaken.	The site is considered likely to become available; achievable; and viable (subject to any further necessary viability assessment). Furthermore the associated settlement offers a range of services and facilities suitable to meet the needs of potential occupiers of the site. The site is also considered suitable for development subject to appropriate assessment and management of any impact on the physical; environmental; or heritage constraints to the site. Specifically its location within a Conservation Area and the AONB. If no significant adverse impacts on this assets was identified or if suitable mitigation is possible, the site's development potential would also depend on suitable management of any other physical, heritage and environmental constraints present (informed by input from relevant service areas and infrastructure providers) and the outcome of a visual impact and landscape sensitivity assessment.					0		5		0
CST008	Land at Woodbank House, Church Stretton	The site is within the Church Stretton development boundary so the principle of development is accepted. The site is located within the Shropshire Hills AONB. Major development of this site is subject to an assessment of impact on the special qualities of this AONB. Where this assessment shows a significant and unavoidable adverse effect, there will be a need to consider whether the public interest of the development outweighs the harm, in line with paragraph 116 of NPPF. However, as the site is also within a settlement development boundary it is considered suitable for development in principle. The site is within 500m of an Ancient Woodland site. Development is subject to an assessment of impact on this natural asset. Where deterioration or loss is likely, national policy states that the need for, and benefits of, the development should clearly outweigh the loss if development is to be acceptable. However, the site is considered suitable for development in relation to this matter, subject to acceptable safeguarding. The site is within 250m of a Wildlife Site. Development is subject to an assessment of the impact on this locally designated site. Where this assessment shows a significant and unavoidable adverse effect, there will be a need to consider whether the social and economic benefits of development outweigh the harm. However, the site is considered suitable for development in relation to this matter, subject to acceptable safeguarding. The site is adjacent to a Conservation Area. Development is subject to an assessment of impact on the significance of the setting of these heritage assets. Where this shows that substantial harm or a total loss of significance is likely then development must meet a number of tests set out in national policy. If less than substantial harm or a total loss of significance is likely then development must meet a number of tests set out in national policy. If less than substantial harm is likely, then this should be weighed against the public benefits of development. However, th	for the purposes of this study suggests that there is confidence in	It is within this context that the NPPF defines a viable scheme as one that provides competitive returns to a willing landowner and developer.  Shropshire's geographical location and rural character make it a desirable place to live. Like many other Counties, Shropshire has a diverse housing market. However, despite this within Shropshire residential development is generally considered viable, unless there are site specific issues which impact upon viability.  Consequently, residential development upon any site is generally considered achievable and viable unless there are site specific issues	The site is considered suitable; available; achievable; and viable (subject to any further necessary viability assessment) for residential development. Suitability of the site for residential development is subject to appropriate management of the physical, heritage and environmental constraints present (informed by input from relevant service areas and infrastructure providers) and where appropriate the outcome of a visual impact and landscape sensitivity assessment. Furthermore the associated settlement offers a range of services and facilities suitable to meet the needs of potential occupiers of the site.					6		0		0
CRA001	Abattoir site, Craven Arms	the Craven Arms settlement boundary. This potential is subject to the appropriate management of any physical, heritage and environmental constraints present. For instance the site is within 300m of a Conservation Area and several Listed Buildings, therefore development is subject to an assessment of impact on the significance of the setting of these heritage assets Where this shows that substantial harm or a total loss of significance is likely then development must meet a number of tests set out in national policy. If less than substantial harm is likely, then this should be weighed against the public benefits of	user has not confirmed that they can/will vacate the site to allow its development, but their lease will expire at a specified point in the future or there is confidence that they will vacate the site) and/or it is subject to some other form of constraint (time limited or can be removed). It is however understood that it is	For a scheme to be 'viable' it must make financial sense to both the developer and the landowner, within the constraints imposed by the market; planning policies; and any required infrastructure obligations. It is within this context that the NPPF defines a viable scheme as one that provides competitive returns to a willing landowner and developer.  Shropshire's geographical location and rural character make it a desirable place to live. Like many other Counties, Shropshire has a diverse housing market. However, despite this within Shropshire residential development is generally considered viable, unless there are site specific issues which impact upon any site is generally considered achievable and viable unless there are site specific issues evident. However, to support this conclusion on the achievability and viability of development, a separate viability assessment will be undertaken.	The site is considered suitable; available (following the relocation of the existing abattoir); achievable; and viable (subject to any further necessary viability assessment) for residential development. Suitability of the site for residential development is subject to appropriate assessment and management of the impact on physical, heritage and environmental constraints present (informed by input from relevant service areas and infrastructure providers) and where appropriate the outcome of a visual impact and landscape sensitivity assessment. Such constraints include: Flood Zones 2 and/or 3; proximity to a Conservation Area and to several Listed Buildings. Furthermore the associated settlement offers a range of services and facilities suitable to meet the needs of potential occupiers of the site.					0		26		0

	Site	the Strategic Land Availability Assessment (SLAA	Strategic Land Availability Assessment				Years 1	5: Forecastir	ng (as at 31/03/2	2018)		Years 6 -	8: Forecasting	g (as at 31/03	3/2018)	Beyond P	Plan Period
SLAA Site Reference	Address	Suitability	Availability	Achievability/Viability	Summary	2018/19	2019/20	2020/21	2021/22 20	22/23	Total	2023/24	2024/25	2025/26	Total	2026+	Total
CRA029	Garage Corvedale Rd, Craven Arms	The site is a brownfield site within the development boundary. Suitable in principle for residential development. A positively designed scheme could enhance the site and its setting, which is a gateway into the town. Therefore the site is suitable subject to appropriate management of any physical, heritage and environmental constraints present. For instance the site is brownfield and in use as a garage, therefore there are potential contamination issues. The site is also in proximity of a conservation area and listed buildings, therefore development is subject to an assessment of impact on the significance of the setting of these heritage assets. Where this shows that substantial harm or a total loss of significance is likely then development must meet a number of tests set out in national policy. If less than substantial harm is likely, then this should be weighed against the public benefits of development. However, the site is considered suitable for development in relation to this matter, subject to acceptable safeguarding.	Shropshire Council Officers have confidence that the site is owned by a willing landowner and/or developer; it is available to develop now; there are no legal or ownership problems which	For a scheme to be 'viable' it must make financial sense to both the developer and the landowner, within the constraints imposed by the market; planning policies; and any required infrastructure obligations It is within this context that the NPPF defines a viable scheme as one that provides competitive returns to a willing landowner and developer.  Shropshire's geographical location and rural character make it a desirable place to live. Like many other Counties, Shropshire has a diverse housing market. However, despite this within Shropshire residential development is generally considered viable, unless there are site specific issues which impact upon any site is generally considered achievable and viable unless there are site specific issues evident. However, to support this conclusion on the achievability and viability of development, a separate viability assessment will be undertaken.	The site is considered suitable; available; achievable; and viable (subject to any further necessary viability assessment) for residential development. Suitability of the site for residential development is subject to appropriate management of the physical, heritage and environmental constraints present (informed by input from relevant service areas and infrastructure providers) and where appropriate the outcome of a visual impact and landscape sensitivity assessment. Furthermore the associated settlement offers a range of services and facilities suitable to meet the needs of potential occupiers of the site.						0				0		8
HNN021	Off Netherton Lane, Highley	The site is located within the Highley development boundary. As such the principle of residential development on the site is established. Suitability is subject to appropriate management of the physical, heritage and environmental constraints. For instance part of the site was subject to previous quarrying and subsequent landfill uses, this will require due consideration. The site is adjacent to existing commercial units. The relationship between these units and any residential development on this site will require due consideration. The site contains and is in proximity of trees subject to TPO protection, development is subject to an assessment of impact on this/these protected tree(s) in order to demonstrate how it/they can be safeguarded. The site is also in proximity of a conservation area and a number of listed buildings, therefore development is subject to an assessment of impact on the significance of the setting of these heritage assets. Where this shows that substantial harm or a total loss of significance is likely then development must meet a number of tests set out in national policy. If less than substantial harm is likely, then this should be weighed against the public benefits of development.	there remains development interest; the site is owned by a willing landowner and/or developer; it is available to develop now; and there are no legal or ownership problems which could limit development. Therefore information gathered for the purposes of this study suggests that there is confidence in the site being available and will come forward for development.	For a scheme to be 'viable' it must make financial sense to both the developer and the landowner, within the constraints imposed by the market; planning policies; and any required infrastructure obligations It is within this context that the NPPF defines a viable scheme as one that provides competitive returns to a willing landowner and developer.  Shropshire's geographical location and rural character make it a desirable place to live. Like many other Counties, Shropshire has a diverse housing market. However, despite this within Shropshire residential development is generally considered viable, unless there are site specific issues which impact upon any site is generally considered achievable and viable unless there are site specific issues evident. However, to support this conclusion on the achievability and viability of development, a separate viability assessment will be undertaken.	The site is considered suitable; available; achievable; and viable (subject to any further necessary viability assessment) for residential development. Suitability of the site for residential development is subject to appropriate management of the physical, heritage and environmental constraints present (informed by input from relevant service areas and infrastructure providers) and where appropriate the outcome of a visual impact and landscape sensitivity assessment. Furthermore the associated settlement offers a range of services and facilities suitable to meet the needs of potential occupiers of the site.						0				20		0
BUR001	Field adjacent to the Aspire Centre, Burford	The site is located within the development boundary. As such open market residential development is suitable in principle. Suitability is subject to appropriate management of any physical, heritage or environmental constraints present. For instance surrounding uses are primarily employment based, the relationship between any development on this site (and resultant sensitive users) and surrounding uses will require due consideration. The site is within 500m of a SSSI, therefore development is subject to an assessment of impact on the notified special interest features of the SSSI. Where an adverse impact is likely, there will be a need to consider whether the benefits outweigh both the harm to the special features and any broader impacts on the national network of SSSIs. The site is also within 300m of a number of G2 listed buildings and Castle Tump, a scheduled monument, therefore development is subject to an assessment of impact on the significance of the setting of these heritage assets. Where this shows that substantial harm or a total loss of significance is likely then development must meet a number of tests set out in national policy. If less than substantial harm is likely, then this should be weighed against the public benefits of development.	develop now; there are no legal or ownership problems which could limit development. Therefore information gathered for the purposes of this study suggests that there is confidence in the site being available and will come forward for development.	For a scheme to be 'viable' it must make financial sense to both the developer and the landowner, within the constraints imposed by the market; planning policies; and any required infrastructure obligations It is within this context that the NPPF defines a viable scheme as one that provides competitive returns to a willing landowner and developer.  Shropshire's geographical location and rural character make it a desirable place to live. Like many other Counties, Shropshire has a diverse housing market. However, despite this within Shropshire residential development is generally considered viable, unless there are site specific issues which impact upon viability.  Consequently, residential development upon any site is generally considered achievable and viable unless there are site specific issues evident. However, to support this conclusion on the achievability and viability of development, a separate viability assessment will be undertaken.	The site is considered available; achievable; and viable (subject to any further necessary viability assessment). The site is also considered suitable for open market residential development subject to appropriate assessment and management of any physical; environmental; or heritage constraints to the site (informed by input from relevant service areas and infrastructure providers) and the outcome of a visual impact and landscape sensitivity assessment. Specifically the sites setting is primarily employment based. Furthermore the associated settlement offers a range of services and facilities suitable to meet the needs of potential occupiers of the site.						0				36		0
LUD005	21 New Street, Ludlow	The site is located within the Ludlow development boundary and is considered to represent a suitable location for residential development, subject to appropriate management of any physical, heritage and environmental constraints. For instance, the site is located within proximity of one or more listed buildings and a conservation area, therefore development is subject to an assessment of impact on the significance of the setting of these heritage assets Where this shows that substantial harm or a total loss of significance is likely then development must meet a number of tests set out in national policy. If less than substantial harm is likely, then this should be weighed against the public benefits of development. However, the site is considered suitable for development in relation to this matter, subject to acceptable safeguarding.	Shropshire Council Officers understand that the site is likely to become available for the relevant use, but the site is currently occupied (the user has not confirmed that they can/will vacate the site to allow its development, but their lease will expire at a specified point in the future or there is confidence that they will vacate the site) and/or it is subject to some other form of constraint (time limited or can be removed). It is however understood that it is owned by a willing landowner and/or developer; and that there are no legal or ownership problems which could limit development, beyond those which mean the site is not immediately available. Therefore information gathered for the purposes of this study suggests that there is confidence in the site becoming available for development in the future.	For a scheme to be 'viable' it must make financial sense to both the developer and the landowner, within the constraints imposed by the market; planning policies; and any required infrastructure obligations It is within this context that the NPPF defines a viable scheme as one that provides competitive returns to a willing landowner and developer.  Shropshire's geographical location and rural character make it a desirable place to live. Like many other Counties, Shropshire has a diverse housing market. However, despite this within Shropshire residential development is generally considered viable, unless there are site specific issues which impact upon any site is generally considered achievable and viable unless there are site specific issues evident. However, to support this conclusion on the achievability and viability of development, a separate viability assessment will be undertaken.	achievable; and viable (subject to any further necessary viability assessment) for residential development. Suitability of the site for residential development is subject to appropriate management of the physical, heritage and environmental constraints present (informed by input from relevant service areas and infrastructure providers) and where appropriate the outcome of a visual impact and landscape sensitivity assessment. Furthermore the associated settlement offers a range of services and facilities suitable to meet the needs of potential						5				0		0

	Site		Strategic Land Availability Assessment				Years 1-5	: Forecasti	ng (as at 31/	03/2018)		Years 6 -	8: Forecasting	g (as at 31/03/2018)	Beyond I	Plan Period
SLAA Site Reference	Address	Suitability	Availability	Achievability/Viability	Summary	2018/19	2019/20	2020/21	2021/22	2022/23	Total	2023/24	2024/25	2025/26 Total	2026+	Total
LUD022	Morris Bufton Galdeford, Ludlow	the public benefits of development. However, the site is considered suitable for development in relation to this matter, subject to acceptable safeguarding. The site is also within 500m of a SSSI, therefore development is subject to an assessment of impact on the notified special interest features of the SSSI. Where an adverse impact	Shropshire Council Officers understand that the site is likely to become available for the relevant use, but the site is currently occupied (the user has not confirmed that they can/will vacate the site to allow its development, but their lease will expire at a specified point in the future or there is confidence that they will vacate the site) and/or it is subject to some other form of constraint (time limited or can be removed). It is however understood that it is owned by a willing landowner and/or developer; and that there are no legal or ownership problems which could limit development, beyond those which mean the site is not immediately available. Therefore information gathered for the purposes of this study suggests that there is confidence in the site becoming available for development in the future.	For a scheme to be 'viable' it must make financial sense to both the developer and the landowner, within the constraints imposed by the market; planning policies; and any required infrastructure obligations. It is within this context that the NPPF defines a viable scheme as one that provides competitive returns to a willing landowner and developer.  Shropshire's geographical location and rural character make it a diserable place to live. Like many other Counties, Shropshire has a diverse housing market. However, despite this within Shropshire residential development is generally considered viable, unless there are site specific issues which impact upon viability. Consequently, residential development upon any site is generally considered achievable and viable unless there are site specific issues evident. However, to support this conclusion on the achievability and viability of development, a separate viability assessment will be undertaken.	The site is considered viable and achievable (subject to any further necessary viability assessment). Its availability is unknown. Where necessary, this will be informed by further discussions with landowners and/or their representatives. Furthermore, the associated settlement offers a range of services and facilities suitable to meet the needs of potential occupiers of the site. The site is currently suitable for development as it is located within the development boundary where the principle of development is accepted subject to management of any physical, heritage and environmental constraints. These include the implications of any loss of employment; and the site's proximity to a SSSI, a Scheduled Monument, a Conservation Area and several Listed Buildings. Additionally, If the consent for a retail unit on part of the site is implemented, this will need to be excluded from the developable area.						0			41		0
ONY005	Land at the Quarry	The site is located adjacent to an existing Community Hub, however within Onibury open market residential development is limited to infilling, groups of houses and conversions on suitable sites within the village. The housing guideline for Onibury is around 25 dwellings. As a former quarry, the sites topography may be challenging, contamination may be present and ground investigations are likely to be required.  The site is also located within the AONB, therefore any major development of this site is subject to an assessment of impact on the special qualities of this AONB. Where this assessment shows a significant and unavoidable adverse effect, there will be a need to consider whether the public interest of the development outweighs the harm, in line with paragraph 116 of NPPF. This site's suitability is therefore dependent on the necessary assessment(s) being undertaken and the conclusions reached.  The site is also in proximity of a conservation area and one or more listed buildings, therefore development is subject to an assessment of impact on the significance of the setting of these heritage assests. Where this shows that substantial harm or a total loss of significance is likely then development must meet a number of tests set out in national policy. If less than substantial harm is likely, then this should be weighed against the public benefits of development.  The ability to provide an appropriate access is subject to highway approval.  Subject to these factors, a suitably sized scheme, appropriate consideration of the identified housing guideline for the settlement, and any other material considerations, including any other physical, heritage and environmental constraints present, the site may currently be suitable for development.  However, Onibury has not been identified as a proposed Strategic/Principal/Key Centre or Community Hub within the Local Plan Review and the site size threshold for inclusion within the SLAA is likely to exceed those which are considered appropriate within any future	The site was represented during the SAMDev Site Allocations process for a relevant use, and it is understood that it is owned by a willing landowner and/or developer; it is available to develop now; and there are no legal or ownership problems which could limit development. Therefore information gathered for the purposes of this study suggests that there is confidence in the site being available and will come forward for development.	For a scheme to be 'viable' it must make financial sense to both the developer and the landowner, within the constraints imposed by the market; planning policies; and any required infrastructure obligations. It is within this context that the NPPF defines a viable scheme as one that provides competitive returns to a willing landowner and developer.  Shropshire's geographical location and rural character make it a desirable place to live. Like many other Counties, Shropshire has a diverse housing market. However, despite this within Shropshire residential development is generally considered viable, unless there are site specific issues which impact upon any site is generally considered achievable and viable unless there are site specific issues evident. However, to support this conclusion on the achievability and viability of development, a separate viability assessment will be undertaken.	The site is considered suitable; available; achievable; and viable (subject to any further necessary viability assessment) for open market residential development. Suitability of the site for open market residential development is subject to appropriate management of the physical, heritage and environmental constraints present (informed by input from relevant service areas and infrastructure providers) and where appropriate the outcome of a visual impact and landscape sensitivity assessment. Particularly the fact the site is located within the AONB, site topography/stability, appropriate development size/design/layout and consideration of the settlement guideline.  However, Onibury has not been identified as a proposed Strategic/Principal/Key Centre or Community Hub within the Local Plan Review and the site size threshold for inclusion within the SLAA is likely to exceed those which are considered appropriate within any future Community Clusters proposed as part of the Local Plan Review. As such under this policy approach open market residential development on the site would be contrary to policy in the future.						3			0		0
ONY006	Land south east of Church Close	The site is located adjacent to an existing Community Hub, however within Onibury open market residential development is limited to infilling, groups of houses and conversions on suitable sites within the village. The housing guideline for Onibury is around 25 dwellings. The site is also partly within and partly in proximity of a conservation area and in proximity of one or more listed buildings, therefore development of this site is subject to a heritage impact assessment. Where this shows that substantial harm to or a total loss of significance of the designated heritage asset is likely then development needs to meet the tests set out in paragraph 133 of the NPPF. If less than substantial harm is likely, then this should be weighed against the public benefits of development. This site's suitability is therefore dependent on the necessary assessment(s) being undertaken and the conclusions reached.  The ability to provide an appropriate access is subject to highway approval.  Subject to these factors, a suitably sized scheme, appropriate consideration of the identified housing guideline for the settlement, and any other material considerations, including any other physical, heritage and environmental constraints present, the site may currently be suitable for development.  However, Onibury has not been identified as a proposed  Strategic/Principal/Key Centre Community Hub within the Local Plan Review and the site size threshold for inclusion within the SLAA is likely to exceed those which are considered appropriate within any future Community Clusters proposed as part of the Local Plan Review. As such under this policy approach open market residential development on the site size under this policy.	The site was represented during the SAMDev Site Allocations process for a relevant use, and it is understood that it is owned by a willing landowner and/or developer; it is available to develop now; and there are no legal or ownership problems which could limit development. Therefore information gathered for the purposes of this study suggests that there is confidence in the site being available and will come forward for development.	For a scheme to be 'viable' it must make financial sense to both the developer and the landowner, within the constraints imposed by the market; planning policies; and any required infrastructure obligations. It is within this context that the NPPF defines a viable scheme as one that provides competitive returns to a willing landowner and developer.  Shropshire's geographical location and rural character make it a desirable place to live. Like many other Counties, Shropshire has a diverse housing market. However, despite this within Shropshire residential development is generally considered viable, unless there are site specific issues which impact upon any site is generally considered achievable and viable unless there are site specific issues evident. However, to support this conclusion on the achievability and viability of development, a separate viability assessment will be undertaken.	The site is considered suitable; available; achievable; and viable (subject to any further necessary viability assessment) for open market residential development. Suitability of the site for open market residential development is subject to appropriate management of the physical, heritage and environmental constraints present (informed by input from relevant service areas and infrastructure providers) and where appropriate the outcome of a visual impact and landscape sensitivity assessment. Particularly the fact the site is located within a conservation area, appropriate development size/design/layout and consideration of the settlement guideline.  However, Onibury has not been identified as a proposed Strategic/Principal/Key Centre or Community Hub within the Local Plan Review and the site size threshold for inclusion within the SLAA is likely to exceed those which are considered appropriate within any future Community Clusters proposed as part of the Local Plan Review. As such under this policy approach open market residential development on the site would be contrary to policy in the future.						5			0		0

	Site	the Strategic Land Availability Assessment (SLAA	Strategic Land Availability Assessment				Years 1-5	: Forecasti	ng (as at 31/	(03/2018)		Years 6 -	8: Forecastin	g (as at 31/03/2018)	Beyond	Plan Period
SLAA Site Reference	Address	Suitability	Availability	Achievability/Viability	Summary	2018/19 2	019/20	2020/21	2021/22	2022/23	Total	2023/24	2024/25	2025/26 Total	2026+	Total
BLEOO2	Land north of A41, Bletchley	The site is located within an existing Community Cluster, specifically Bletchley is located within the Bletchley, Longford, Longslow and Moreton Say Community Cluster. Within Bletchley open market residential development is limited to infilling, groups of houses and conversions on suitable sites within the village. The guideline across the Community Cluster is 20 additional dwellings during the plan period, current commitments and completions total around 33 dwellings (as at 31st March 2017). As such conversion of the existing buildings on the site to open market dwellings may be acceptable, subject to material considerations including the application of SAMDev Plan Policy MD3 and any suitable management of physical, heritage and environmental constraints present. For instance the site is in proximity of one or more listed buildings, therefore development is subject to an assessment of impact on the significance of the setting of these heritage assests. Where this shows that substantial harm or a total loss of significance is likely then development must meet a number of tests set out in national policy. If less than substantial harm is likely, then this should be welved against the public benefits of development. The ability to provide an appropriate access is also subject to highway approval. However, Bletchley has not been identified as a proposed Strategic/Principal/Key Centre or Community Hub within the Local Plan Review and the site size threshold for inclusion within the SLAA is likely to exceed those which are considered appropriate within any future Community Clusters proposed as part of the Local Plan Review.		For a scheme to be 'viable' it must make financial sense to both the developer and the landowner, within the constraints imposed by the market; planning policies; and any required infrastructure obligations. It is within this context that the NPPF defines a viable scheme as one that provides competitive returns to a willing landowner and developer.  Shropshire's geographical location and rural character make it a desirable place to live. Like many other Counties, Shropshire has a diverse housing market. However, despite this within Shropshire residential development is generally considered viable, unless there are site specific issues which impact upon any site is generally considered achievable and viable unless there are site specific issues evident. However, to support this conclusion on the achievability and viability of development, a separate viability assessment will be undertaken.	The site is considered available, achievable and viable. The site is located within an existing Community Cluster, specifically Bletchley is located within the Bletchley, Longford, Longslow and Moreton Say Community Cluster. Within Bletchley open market residential development is limited to infilling, groups of houses and conversions on suitable sites within the village. The guideline across the Community Cluster is 20 additional dwellings during the plan period, current commitments and completions total around 33 dwellings (as at 31st March 2017). As such conversion of the existing buildings on the site to open market dwellings may be acceptable, subject to material considerations including the application of SAMDev Plan Policy MD3 and any suitable management of physical, heritage and environmental constraints present.  However, Bletchley has not been identified as a proposed Strategic/Principal/Key Centre or Community Hub within the Local Plan Review and the site size threshold for inclusion within the SLAA is likely to exceed those which are considered appropriate within any future Community Clusters proposed as part of the Local Plan Review.						5			0		0
ннноо1	Land adjacent to County Primary School, Hodnet	The site is within the development boundary so the principle of development is accepted subject to material considerations and suitable management of any physical, heritage or environmental constraints present. For instance, the site is located within a Conservation Area and its proximity to a Scheduled Monument, a Registered Park or Garden and one or more Listed Buildings, therefore development of this site is subject to a heritage impact assessment. Where this shows that substantial harm to or a total loss of significance of the designated heritage asset is likely then development needs to meet the tests set out in paragraph 133 of the NPPF. If less than substantial harm is likely, then this should be weighed against the public benefits of development. This site's suitability is therefore dependent on the necessary assessment(s) being undertaken and the conclusions reached.	develop now; there are no legal or ownership problems which	For a scheme to be 'viable' it must make financial sense to both the developer and the landowner, within the constraints imposed by the market; planning policies; and any required infrastructure obligations. It is within this context that the NPPF defines a viable scheme as one that provides competitive returns to a willing landowner and developer.  Shropshire's geographical location and rural character make it a desirable place to live. Like many other Counties, Shropshire has a diverse housing market. However, despite this within Shropshire residential development is generally considered viable, unless there are site specific issues which impact upon viability.  Consequently, residential development upon any site is generally considered achievable and viable unless there are site specific issues evident. However, to support this conclusion on the achievability and viability of development, a separate viability assessment will be undertaken.	The site is considered available, viable and achievable (subject to any further necessary viability assessment). Furthermore, the associated settlement offers a range of services and facilities suitable to meet the needs of potential occupiers of the site. The site is also suitable in principle for open market residential development as it is within the development boundary, subject to material considerations; suitable management of any other physical, heritage and environmental constraints present (informed by input from relevant service areas and infrastructure providers) and the outcome of a visual impact and landscape sensitivity assessment.						10			0		0
нннооз	Divisional Surveyors Office & Depot, Hearne Lane, Hodnet	The site is within the development boundary so the principle of development is accepted subject to material considerations and suitable management of any physical, heritage or environmental constraints present. For instance, the site is located within a Conservation Area and its proximity to a Scheduled Monument, a Registered Park or Garden and one or more Listed Buildings, therefore development of this site is subject to a heritage impact assessment. Where this shows that substantial harm to or a total loss of significance of the designated heritage asset is likely then development needs to meet the tests set out in paragraph 133 of the NPPF. If less than substantial harm is likely, then this should be weighed against the public benefits of development. This site's suitability is therefore dependent on the necessary assessment(s) being undertaken and the conclusions reached.	The site has been submitted through the 'call for sites' for a relevant use, and this submission confirms that the site is available now; that there is a willing landowner/developer; and no legal or ownership problems which could limit development. Therefore information gathered for the purposes of this study suggests that there is confidence in the site being available and will come forward for development.	For a scheme to be 'viable' it must make financial sense to both the developer and the landowner, within the constraints imposed by the market; planning policies; and any required infrastructure obligations. It is within this context that the NPPF defines a viable scheme as one that provides competitive returns to a willing landowner and developer.  Shropshire's geographical location and rural character make it a desirable place to live. Like many other Counties, Shropshire has a diverse housing market. However, despite this within Shropshire residential development is generally considered viable, unless there are site specific issues which impact upon viability.  Consequently, residential development upon any site is generally considered achievable and viable unless there are site specific issues evident. However, to support this conclusion on the achievability and viability of development, a separate viability assessment will be undertaken.	The site is considered available; achievable; and viable (subject to any further necessary viability assessment). furthermore, the associated settlement offers a range of services and facilities suitable to meet the needs of potential occupiers of the site. The site is also suitable in principle for open market residential development as it is within the development boundary, subject to material considerations; suitable management of any other physical, heritage and environmental constraints present (informed by input from relevant service areas and infrastructure providers) and the outcome of a visual impact and landscape sensitivity assessment.						9			O		0
MDR001	77 - 83 Shropshire Street, Market Drayton	constraints present. For instance the site is within proximity of one or more listed buildings and a conservation area, as such development is subject to an assessment of impact on the significance of the setting of these heritage assets Where this shows that substantial harm or a total loss of significance is likely then development must meet a number of tests set out in national policy. If less than substantial harm is likely, then this should be weighed against the public benefits of	Shropshire Council Officers understand that the site is likely to become available for the relevant use, but the site is currently occupied (the user has not confirmed that they can/will vacate the site to allow its development, but their lease will expire at a specified point in the future or there is confidence that they will vacate the site) and/or it is subject to some other form of constraint (time limited or can be removed). It is however understood that it is owned by a willing landowner and/or developer; and that there are no legal or ownership problems which could limit development, beyond those which mean the site is not immediately available. Therefore information gathered for the purposes of this study suggests that there is confidence in the site becoming available for development in the future.		The site is considered suitable; will likely become available; achievable; and viable (subject to any further necessary viability assessment) for residential development. Suitability of the site for residential development is subject to appropriate management of the physical, heritage and environmental constraints present (informed by input from relevant service areas and infrastructure providers) and where appropriate the outcome of a visual impact and landscape sensitivity assessment.  Furthermore the associated settlement offers a range of services and facilities suitable to meet the needs of potential occupiers of the site.						5			O		0

Appendix F. Sites from the Strategic Land Availability Assessment (SLAA)

	Site	the Strategic Land Availability Assessment (SLAA	Strategic Land Availability Assessment				Years 1-5:	Forecasting (a	at 31/03/2018)		Years 6 -	8: Forecasting (as at 31/	03/2018)	Beyond F	Plan Period
SLAA Site Reference	Address	Suitability	Availability	Achievability/Viability	Summary	2018/19 2	019/20 2	020/21 202	1/22 2022/2	Total	2023/24	2024/25 2025/26	Total	2026+	Total
MDR002	Car Sales Area, Salisbury Road, Market Drayton	The site is considered suitable for residential development. Suitability is subject to appropriate management of any physical, heritage and environmental constraints present. For instance there is a TPO adjacent to the site, therefore development is subject to an assessment of impact on the protected tree(s) on/in proximity of the site in order to demonstrate how they can be safeguarded. Thus, the site is considered suitable for development in relation to this matter, subject to these safeguarding measures being deemed acceptable. Additionally the site is located within proximity of one or more listed buildings, consequently development is subject to an assessment of impact on the significance of the setting of this heritage asset(s). Where this shows that substantial harm or a total loss of significance is likely then development must meet a number of tests set out in national policy. If less than substantial harm is likely, then this should be weighed against the public benefits of development. Thus, the site is considered suitable for development in relation to this matter, subject to acceptable safeguarding.	Application for a relevant use, but the site is currently occupied (the user has not confirmed that they can/will vacate the site to allow its development, but their lease will expire at a specified point in the future or there is confidence that they will vacate the site) and/or it is subject to some other form of constraint (time limited or can be removed). It is however understood that it is owned by a willing landowner and/or developer; and that there are no legal or ownership problems which could limit development, beyond those which mean the site is not immediately available. Therefore information gathered for the purposes of this study suggests that there is confidence in the	For a scheme to be 'viable' it must make financial sense to both the developer and the landowner, within the constraints imposed by the market; planning policies; and any required infrastructure obligations. It is within this context that the NPPF defines a viable scheme as one that provides competitive returns to a willing landowner and developer.  Shropshire's geographical location and rural character make it a desirable place to live. Like many other Counties, Shropshire has a diverse housing market. However, despite this within Shropshire residential development is generally considered viable, unless there are site specific issues which impact upon viability. Consequently, residential development upon any site is generally considered achievable and viable unless there are site specific issues evident. However, to support this conclusion on the achievability and viability of development, a separate viability assessment will be undertaken.	The site is considered suitable; available; achievable; and viable (subject to any further necessary viability assessment) for residential development. Suitability of the site for residential development is subject to appropriate management of the physical, heritage and environmental constraints present (informed by input from relevant service areas and infrastructure providers) and where appropriate the outcome of a visual impact and landscape sensitivity assessment. Furthermore the associated settlement offers a range of services and facilities suitable to meet the needs of potential occupiers of the site.					0			5		0
MDR003	Haulage Yard, Newcastle Road, Market Drayton	The site is considered suitable for open market residential development. Suitability is also subject to appropriate management of any physical, heritage and environmental constraints present. For instance the site is within 300m of a Conservation Area, accordingly the impact of any proposed development will need to be appropriately assessed and considered. Notwithstanding this there are few other constraints and the site is considered suitable for development.	Shropshire Council Officers understand that the site is likely to become available for the relevant use, but the site is currently occupied (the user has not confirmed that they can/will vacate the site to allow its development, but their lease will expire at a specified point in the future or there is confidence that they will vacate the site) and/or it is subject to some other form of constraint (time limited or can be removed). It is however understood that it is owned by a willing landowner and/or developer; and that there are no legal or ownership problems which could limit development, beyond those which mean the site is not immediately available. Therefore information gathered for the purposes of this study suggests that there is confidence in the site becoming available for development in the future.	Iconsidered achievable and viable unless there are site specific issues	The site is considered suitable, likely to become available, achievable; and viable (subject to any further necessary viability assessment) and appropriate management of the physical, heritage and environmental constraints present (informed by input from relevant service areas and infrastructure providers) and where appropriate the outcome of a visual impact and landscape sensitivity assessment. Furthermore the associated settlement offers a range of services and facilities suitable to meet the needs of potential occupiers of the site.					0			7		0
MDR004	Cricket Club, Betton Road, Market Drayton	The site falls within the development boundary of Market Drayton. As such it is a suitable location for residential development. Although the site is included within the cricket club open space, the site itself does not include any green space (it is a brownfield site) although it does include the club house, any development would therefore need to demonstrate that this facility is no longer required or include a replacement facility. Any development on the site would need to address any physical, heritage and environmental constraints present. For instance, the site is within 300m of a Conservation Area and a number of listed buildings, therefore development is subject to an assessment of impact on the significance of the setting of these heritage assets. Where this shows that substantial harm or a total loss of significance is likely then development must meet a number of tests set out in national policy. If less than substantial harm is likely, then this should be weighed against the public benefits of development. However, the site is considered suitable for development in relation to this matter, subject to acceptable safeguarding.	there is confidence in the site being available and will come forward for development.	For a scheme to be 'viable' it must make financial sense to both the developer and the landowner, within the constraints imposed by the market; planning policies; and any required infrastructure obligations. It is within this context that the NPPF defines a viable scheme as one that provides competitive returns to a willing landowner and developer.  Shropshire's geographical location and rural character make it a desirable place to live. Like many other Counties, Shropshire has a diverse housing market. However, despite this within Shropshire residential development is generally considered viable, unless there are site specific issues which impact upon viability.  Consequently, residential development upon any site is generally considered achievable and viable unless there are site specific issues evident. However, to support this conclusion on the achievability and viability of development, a separate viability assessment will be undertaken.	The site is considered suitable, available, achievable; and viable (subject to any further necessary viability assessment) and appropriate management of the physical, heritage and environmental constraints present (informed by input from relevant service areas and infrastructure providers) and where appropriate the outcome of a visual impact and landscape sensitivity assessment. Suitability is subject to the development including a replacement club house facility or demonstrating that this facility is no longer required as although the site is included within the cricket club open space, the site itself does not include any green space (it is a brownfield site) only the club house. Furthermore the associated settlement offers a range of services and facilities suitable to meet the needs of potential occupiers of the site.					0			5		0
MDR025	Land to rear of Salopian Star, Stafford Street, Market Drayton	The site is located within the Market Drayton development boundary. Consequently open market residential development on the site is suitable in principle. Suitability is subject to suitable management of any physical, heritage and environmental constraints present. For instance the ability to provide a suitable access to the site would be subject to approval by the Highways Team. Additionally the site is located within proximity of a conservation area and one or more listed buildings, therefore development is subject to an assessment of impact on the significance of the setting of this heritage asset(s). Where this shows that substantial harm or a total loss of significance is likely then development must meet a number of tests set out in national policy. If less than substantial harm is likely, then this should be weighed against the public benefits of development.	Shropshire Council Officers understand that the site is likely to become available for the relevant use, but the site is currently occupied and there is no obvious point at which this occupation will end or that the site is subject to another form of constraint that is not time limited and there is not confidence that it can be removed. Therefore information gathered for the purposes of this study suggests that the site is not currently available and is unlikely to become so for this form of development.	For a scheme to be 'viable' it must make financial sense to both the developer and the landowner, within the constraints imposed by the market; planning policies; and any required infrastructure obligations. It is within this context that the NPPF defines a viable scheme as one that provides competitive returns to a willing landowner and developer.  Shropshire's geographical location and rural character make it a desirable place to live. Like many other Counties, Shropshire has a diverse housing market. However, despite this within Shropshire residential development is generally considered viable, unless there are site specific issues which impact upon viability.  Consequently, residential development upon any site is generally considered achievable and viable unless there are site specific issues evident. However, to support this conclusion on the achievability and viability of development, a separate viability assessment will be undertaken.	achievable; and viable (subject to any further necessary viability assessment) for residential development. Suitability of the site for residential development is subject to appropriate management of the physical, heritage and environmental constraints present (informed by input from relevant service areas and infrastructure providers); and where appropriate the outcome of a visual impact and landscape sensitivity assessment. Furthermore the associated settlement offers a range of services and facilities suitable to meet the needs of potential					0			5		0

	Site		Strategic Land Availability Assessment				Years 1-	5: Forecasti	ng (as at 31/	(03/2018)		Years 6	8: Forecastin	g (as at 31/03/2018)	Beyond	Plan Period
SLAA Site Reference	Address	Suitability	Availability	Achievability/Viability	Summary	2018/19	2019/20	2020/21	2021/22	2022/23	Total	2023/24	2024/25	2025/26 Total	2026+	Total
MDR026	Pet Market, Shrewsbury Road, Market Drayton	The site is considered suitable for residential development. Suitability is subject to appropriate management of any physical, heritage and environmental constraints present.	The site has been the subject of either a refused or withdrawn Planning Application for a relevant use, but it is understood that there remains development interest; the site is owned by a willing landowner and/or developer; it is available to develop now; and there are no legal or ownership problems which could limit development. Therefore information gathered for the purposes of this study suggests that there is confidence in the site being available and will come forward for development.	For a scheme to be 'viable' it must make financial sense to both the developer and the landowner, within the constraints imposed by the market; planning policies; and any required infrastructure obligations. It is within this context that the NPPF defines a viable scheme as one that provides competitive returns to a willing landowner and developer.  Shropshire's geographical location and rural character make it a desirable place to live. Like many other Counties, Shropshire has a diverse housing market. However, despite this within Shropshire residential development is generally considered viable, unless there are site specific issues which impact upon any site is generally considered achievable and viable unless there are site specific issues evident. However, to support this conclusion on the achievability and viability of development, a separate viability assessment will be undertaken.	viable (subject to any further necessary viability assessment) for residential development. Suitability of the site for residential development is subject to appropriate management of the physical, heritage and environmental constraints present (informed by input from relevant service areas and infrastructure providers); and where appropriate the outcome of a visual impact and landscape sensitivity assessment. Furthermore the associated settlement offers a range of services and facilities suitable to meet the needs of potential						0			5		0
MDR031	Longford Turning, Market Drayton	The site is located within the Market Drayton development boundary. However, the north western corner of the site is a protected employment site. As such residential development is suitable in principle apart from the element of the site which is protected for employment (suitability of which would be dependent on appropriate policy changes). Suitability on the site is subject to appropriate management of any physical, heritage and environmental constraints present. For instance the ability to provide an appropriate access into the site is subject to highway approval. The site is adjacent (and partly contains) the Tern Park Business Park a protected employment site, consideration of residential amenity is therefore necessary. The site is within proximity of a number of veteran trees, therefore development is subject to an assessment of impact on this/these protected tree(s) in order to demonstrate how it/they can be safeguarded. The site is also within proximity of a wildlife site, therefore development is subject to an assessment of the impact on this locally designated site. Where this assessment shows a significant and unavoidable adverse effect, there will be a need to consider whether the social and economic benefits of development outweigh the harm. The site is also within proximity of a listed building, therefore development is subject to an assessment of impact on the significance of the setting of these heritage assets. Where this shows that substantial harm or a total loss of significance is likely then development must meet a number of tests set out in national policy. If less than substantial harm is likely, then this should be weighed against the public benefits of development. Approximately half of the site is densely wooded and this will require due consideration.	Shropshire Council Officers have confidence that the site is owned by a willing landowner and/or developer; it is available to develop now; there are no legal or ownership problems which could limit development. Therefore information gathered for the purposes of this study suggests that there is confidence in the site being available and will come forward for development.	For a scheme to be 'viable' it must make financial sense to both the developer and the landowner, within the constraints imposed by the market; planning policies; and any required infrastructure obligations. It is within this context that the NPPF defines a viable scheme as one that provides competitive returns to a willing landowner and developer.  Shropshire's geographical location and rural character make it a desirable place to live. Like many other Counties, Shropshire has a diverse housing market. However, despite this within Shropshire residential development is generally considered viable, unless there are site specific issues which impact upon viability.  Consequently, residential development upon any site is generally considered achievable and viable unless there are site specific issues evident. However, to support this conclusion on the achievability and viability of development, a separate viability assessment will be undertaken.	The site is considered available; achievable; and viable (subject to any further necessary viability assessment). The site is also considered suitable (apart from the element of the site which is protected for employment, for which suitability is also dependent on appropriate policy changes) subject to appropriate management of the physical, heritage and environmental constraints present (informed by input from relevant service areas and infrastructure providers); and where appropriate the outcome of a visual impact and landscape sensitivity assessment. Key constraints include proximity to and presence of mature trees / trees subject to TPO protection; highway access; and site/surrounding amenity.						0			0		50
MDR047	Rear of the Villas, Shrewsbury Road, Market Drayton	The site is located within the Market Drayton development boundary. As such the principle of residential development is established. Suitability is subject to suitable management of any physical, heritage and environmental constraints present. For instance the ability to provide an appropriate access to and into the site is subject to highway approval.	The site has been submitted through the 'call for sites' for a relevant use, and this submission confirms that the site is available now; that there is a willing landowner/developer; and no legal or ownership problems which could limit development. Therefore information gathered for the purposes of this study suggests that there is confidence in the site being available and will come forward for development.	For a scheme to be 'viable' it must make financial sense to both the developer and the landowner, within the constraints imposed by the market; planning policies; and any required infrastructure obligations. It is within this context that the NPPF defines a viable scheme as one that provides competitive returns to a willing landowner and developer.  Shropshire's geographical location and rural character make it a desirable place to live. Like many other Counties, Shropshire has a diverse housing market. However, despite this within Shropshire residential development is generally considered viable, unless there are site specific issues which impact upon viability.  Consequently, residential development upon any site is generally considered achievable and viable unless there are site specific issues evident. However, to support this conclusion on the achievability and viability of development, a separate viability assessment will be undertaken.	viable (subject to any further necessary viability assessment) for residential development. Suitability of the site for residential development is subject to appropriate management of the physical, heritage and environmental constraints present (informed by input from relevant service areas and infrastructure providers) and where appropriate the outcome of a visual impact and landscape sensitivity assessment. Furthermore the associated settlement offers a range of services and facilities suitable to meet the needs of potential						0			5		0
SKH001	Land at Rosehill Road Stoke Heath	This brownfield site is located within proximity of an existing Community Hub, within Stoke Heath open market development will be delivered upon the allocated site together with limited infilling, groups of houses and conversions on suitable sits within Stoke Heath. This particular site has also been identified within the emerging Neighbourhood Plan as an appropriate location for residential development.  Suitability of the site for open market residential development is subject to appropriate management of the physical, heritage and environmental constraints present (informed by input from relevant service areas and infrastructure providers) and where appropriate the outcome of a visual impact and landscape sensitivity assessment. Particularly contamination.	The site has been submitted through the 'call for sites' for a relevant use, and this submission confirms that the site is available now; that there is a willing landowner/developer; and no legal or ownership problems which could limit development. Therefore information gathered for the purposes of this study suggests that there is confidence in the site being available and will come forward for development.	For a scheme to be 'viable' it must make financial sense to both the developer and the landowner, within the constraints imposed by the market; planning policies; and any required infrastructure obligations. It is within this context that the NPPF defines a viable scheme as one that provides competitive returns to a willing landowner and developer.  Shropshire's geographical location and rural character make it a desirable place to live. Like many other Counties, Shropshire has a diverse housing market. However, despite this within Shropshire residential development is generally considered viable, unless there are site specific issues which impact upon any site is generally considered achievable and viable unless there are site specific issues evident. However, to support this conclusion on the achievability and viability of development, a separate viability assessment will be undertaken.	This brownfield site is considered suitable; available; achievable; and viable (subject to any further necessary viability assessment) for open market residential development. Specifically the site is located within proximity of an existing Community Hub, within Stoke Heath open market development will be delivered upon the allocated site together with limited infilling, groups of houses and conversions on suitable sits within Stoke Heath. This particular site has also been identified within the emerging Neighbourhood Plan as an appropriate location for residential development. Suitability of the site for open market residential development is subject to appropriate management of the physical, heritage and environmental constraints present (informed by input from relevant service areas and infrastructure providers) and where appropriate the outcome of a visual impact and landscape sensitivity assessment. Particularly contamination.						15			0		0

	Site	the Strategic Land Availability Assessment (SLAA	Strategic Land Availability Assessment				Years 1-5:	Forecastin	ng (as at 31/	03/2018)		Years 6 -	8: Forecasting	g (as at 31/03/2018)	Beyond I	Plan Period
SLAA Site Reference	Address	Suitability	Availability	Achievability/Viability	Summary	2018/19	2019/20	2020/21	2021/22	2022/23	Total	2023/24	2024/25	2025/26 Total	2026+	Total
SKH002	Land at the 'Old Camp'	The site is located within proximity of an existing Community Hub, within Stoke Heath open market development will be delivered upon the allocated site together with limited infilling, groups of houses and conversions on suitable sits within Stoke Heath. This particular site has also been identified within the emerging Neighbourhood Plan as an appropriate location for residential development. Suitability of the site for open market residential development is subject to appropriate management of the physical, heritage and environmental constraints present (informed by input from relevant service areas and infrastructure providers) and where appropriate the outcome of a visual impact and landscape sensitivity assessment.	The site was represented during the SAMDev Site Allocations process for a relevant use, and it is understood that it is owned by a willing landowner and/or developer; it is available to develop now; and there are no legal or ownership problems which could limit development. Therefore information gathered for the purposes of this study suggests that there is confidence in the site being available and will come forward for development.	For a scheme to be 'viable' it must make financial sense to both the developer and the landowner, within the constraints imposed by the market; planning policies; and any required infrastructure obligations. It is within this context that the NPPF defines a viable scheme as one that provides competitive returns to a willing landowner and developer.  Shropshire's geographical location and rural character make it a desirable place to live. Like many other Counties, Shropshire has a diverse housing market. However, despite this within Shropshire residential development is generally considered viable, unless there are site specific issues which impact upon any site is generally considered achievable and viable unless there are site specific issues evident. However, to support this conclusion on the achievability and viability of development, a separate viability assessment will be undertaken.	The site is considered suitable; available; achievable; and viable (subject to any further necessary viability assessment) for open market residential development. Specifically the site is located within proximity of an existing Community Hub, within Stoke Heath open market development will be delivered upon the allocated site together with limited infilling, groups of houses and conversions on suitable sits within Stoke Heath.  Suitability of the site for open market residential development is subject to appropriate management of the physical, heritage and environmental constraints present (informed by input from relevant service areas and infrastructure providers) and where appropriate the outcome of a visual impact and landscape sensitivity assessment.						10			10		0
MIN004	Land at The Coach Depot and The White House, Minsterley	Site is within the development boundary for Minsterley but a small section of the site is classified as protected employment land and the site adjoins a large area in existing employment use. As such open market residential development on the small element of the site that is protected employment is contrary to policy, but residential development on the remainder of the site is suitable in principle, subject to material considerations, including the suitable management of any physical, heritage and environmental constraint present. For instance the site is subject to contamination issues which require addressing. The site adjoins an existing large food processing operation (Muller) the potential impacts of which were recognised at appeal with a requirement for an acoustic fence to protect the amenities of the occupants of proposed dwellings, this relationship and the need to mitigate any impact remain key considerations. The site is also within proximity of a SSSI, therefore development is subject to an assessment of impact on the notified special interest features of the SSSI. Where an adverse impact is likely, there will be a need to consider whether the benefits outweigh both the harm to the special features and any broader impacts on the national network of SSSIs.	The site has had the benefit of Planning Permission for a relevant use (residential as part of a mixed use), is subject to a current outstanding renewal application. The site has also been promoted as part of 2017 call for sites. On this basis it is understood that it is owned by a willing landowner and/or developer; it is available to develop now; and there are no legal or ownership problems which could limit development. Therefore information gathered for the purposes of this study suggests that there is confidence in the site being available and will come forward for development.	For a scheme to be 'viable' it must make financial sense to both the developer and the landowner, within the constraints imposed by the market; planning policies; and any required infrastructure obligations. It is within this context that the NPPF defines a viable scheme as one that provides competitive returns to a willing landowner and developer.  Shropshire's geographical location and rural character make it a desirable place to live. Like many other Counties, Shropshire has a diverse housing market. However, despite this within Shropshire residential development is generally considered viable, unless there are site specific issues which impact upon viability. Consequently, residential development upon any site is generally considered achievable and viable unless there are site specific issues evident. However, to support this conclusion on the achievability and viability of development, a separate viability assessment will be undertaken.	Part of the site is considered suitable; available; achievable; and viable (subject to any further necessary viability assessment) for open market residential development. Suitability of the site for residential development is subject to appropriate management of the physical and environmental constraints present (informed by input from relevant service areas and infrastructure providers) and where appropriate the outcome of a visual impact and landscape sensitivity assessment. Furthermore the associated settlement offers a range of services and facilities suitable to meet the needs of potential occupiers of the site.						10			0		0
MUW001	Smithfield Works, Much Wenlock	of the setting of these heritage assets. Where this shows that substantial harm or a total loss of significance is likely then development must meet a number of tests set out in national policy. If	SAMDev Plan; and the Much Wenlock Neighbourhood Plan. Shropshire Council Officers understand that the site is likely to become available for the relevant use, but the site is currently occupied (the user has not confirmed that they can/will vacate the site to allow its development, but their lease will expire at a specified point in the future or there is confidence that they will vacate the site) and/or it is subject to some other form of	For a scheme to be 'viable' it must make financial sense to both the developer and the landowner, within the constraints imposed by the market; planning policies; and any required infrastructure obligations. It is within this context that the NPPF defines a viable scheme as one that provides competitive returns to a willing landowner and developer.  Shropshire's geographical location and rural character make it a desirable place to live. Like many other Counties, Shropshire has a diverse housing market. However, despite this within Shropshire residential development is generally considered viable, unless there are site specific issues which impact upon viability.  Consequently, residential development upon any site is generally considered achievable and viable unless there are site specific issues evident. However, to support this conclusion on the achievability and viability of development, a separate viability assessment will be undertaken.	The site is considered suitable; likely to become available; achievable; and viable (subject to any further necessary viability assessment) for residential development. Suitability of the site for residential development is subject to appropriate assessment and management of impact on heritage and environmental constraints in proximity (informed by input from relevant service areas and infrastructure providers) and where appropriate the outcome of a visual impact and landscape sensitivity assessment. Furthermore the associated settlement offers a range of services and facilities suitable to meet the needs of potential occupiers of the site.						0			17		0
кск001	The Old Post Office, Knockin	The site is located within the development boundary for Knockin. As such development by infilling and conversions of buildings may be acceptable subject to material considerations. Knockin also represents a proposed Community Hub. Material considerations include suitable consideration and management of any physical, heritage and environmental constraints. For instance the ability of the current access to serve the redevelopment of the site is subject to highway approval. The site is within a conservation area and in proximity of a number of listed buildings and a scheduled monument, therefore development of this site is subject to a heritage impact assessment. Where this shows that substantial harm to or a total loss of significance of the designated heritage asset is likely then development needs to meet the tests set out in paragraph 133 of the NPPF. If less than substantial harm is likely, then this should be weighed against the public benefits of development. This site's suitability is therefore dependent on the necessary assessment(s) being undertaken and the conclusions reached. The site is also in proximity of trees subject to TPO protection, therefore development is subject to an assessment of impact on this/these protected tree(s) in order to demonstrate how it/they can be safeguarded.	The site was represented during the SAMDev Site Allocations process for a relevant use, and it is understood that it is owned by a willing landowner and/or developer; it is available to develop now; and there are no legal or ownership problems which could limit development. Therefore information gathered for the purposes of this study suggests that there is confidence in the site being available and will come forward for development.	For a scheme to be 'viable' it must make financial sense to both the developer and the landowner, within the constraints imposed by the market; planning policies; and any required infrastructure obligations. It is within this context that the NPPF defines a viable scheme as one that provides competitive returns to a willing landowner and developer. Shropshire's geographical location and rural character make it a desirable place to live. Like many other Counties, Shropshire has a diverse housing market. However, despite this within Shropshire residential development is generally considered viable, unless there are site specific issues which impact upon viability. Consequently, residential development upon any site is generally considered achievable and viable unless there are site specific issues evident. However, to support this conclusion on the achievability and viability of development, a separate viability assessment will be undertaken.	The site is considered suitable; available; achievable; and viable (subject to any further necessary viability assessment) for open market residential development. Suitability of the site for open market residential development is by infilling and conversions of buildings, subject to material considerations; appropriate management of the physical, heritage and environmental constraints present (informed by input from relevant service areas and infrastructure providers); and where appropriate the outcome of a visual impact and landscape sensitivity assessment. For instance the site is located within a conservation area.  Furthermore the associated settlement offers a range of services and facilities suitable to meet the needs of potential occupiers of the site.						6			O		0

	Site	the Strategic Land Availability Assessment (SLAA	Strategic Land Availability Assessment				Years 1-	5: Forecasti	ng (as at 31/	03/2018)		Years 6 - 8	3: Forecasting	(as at 31/03/2018)	Beyond I	Plan Period
SLAA Site	Address	Suitability	Availability	Achievability/Viability	Summary	2018/19	2019/20	2020/21	2021/22	2022/23	Total	2023/24	2024/25	2025/26 Total	2026+	Total
OSW002	Health Centre/ Adult Training Centre, Victoria Rd, Oswestry	Suitable location subject to appropriate design and necessary assessments. Specifically the site is located within proximity of a scheduled monument, conservation area and one or more listed buildings, therefore development is subject to an assessment of impact on the significance of the setting of these heritage assets. Where this shows that substantial harm or a total loss of significance is likely then development must meet a number of tests set out in national policy. If less than substantial harm is likely, then this should be weighed against the public benefits of development. However, the site is considered suitable for development in relation to this matter, subject to acceptable safeguarding. The site is within proximity of a number of TPO's, therefore development is subject to an assessment of impact on these protected trees in order to demonstrate how they can be safeguarded. However, the site is considered suitable for development in relation to this matter, subject to acceptable safeguarding.	Shropshire Council Officers understand that the site is likely to become available for the relevant use, but the site is currently occupied (the user has not confirmed that they can/will vacate the site to allow its development, but their lease will expire at a specified point in the future or there is confidence that they will vacate the site) and/or it is subject to some other form of constraint (time limited or can be removed). It is however understood that it is owned by a willing landowner and/or developer; and that there are no legal or ownership problems which could limit development, beyond those which mean the site is not immediately available. Therefore information gathered for the purposes of this study suggests that there is confidence in the site becoming available for development in the future.	For a scheme to be 'viable' it must make financial sense to both the developer and the landowner, within the constraints imposed by the market; planning policies; and any required infrastructure obligations. It is within this context that the NPPF defines a viable scheme as one that provides competitive returns to a willing landowner and developer. Shropshire's geographical location and rural character make it a desirable place to live. Like many other Counties, Shropshire has a diverse housing market. However, despite this within Shropshire residential development is generally considered viable, unless there are site specific issues which impact upon viability. Consequently, residential development upon any site is generally considered achievable and viable unless there are site specific issues evident. However, to support this conclusion on the achievability and viability of development, a separate viability assessment will be undertaken.	The site is considered suitable; achievable; and viable (subject to any further necessary viability assessment) for residential development. The site is considered to be not currently available, but is likely to become so. Where necessary, this will be informed by further discussions with landowners and/or their representatives.  Suitability of the site for residential development is subject to appropriate management of the physical, heritage and environmental constraints present (informed by input from relevant service areas and infrastructure providers) and where appropriate the outcome of a visual impact and landscape sensitivity assessment.  Furthermore the associated settlement offers a range of services and facilities suitable to meet the needs of potential occupiers of the site.						0			22		0
OSW003	Oakfield Middleton Rd, Oswestry	these heritage assets. Where this shows that substantial harm or a total loss of significance is likely then development must meet a number of tests set out in national policy. If less than substantial harm is likely, then this should be weighed against the public benefits of	The site was represented during the SAMDev Site Allocations process for a relevant use, and it is understood that it is owned by a willing landowner and/or developer; it is available to develop now; and there are no legal or ownership problems which could limit development. Therefore information gathered for the purposes of this study suggests that there is confidence in the site being available and will come forward for development.	For a scheme to be 'viable' it must make financial sense to both the developer and the landowner, within the constraints imposed by the market; planning policies; and any required infrastructure obligations. It is within this context that the NPPF defines a viable scheme as one that provides competitive returns to a willing landowner and developer.  Shropshire's geographical location and rural character make it a desirable place to live. Like many other Counties, Shropshire has a diverse housing market. However, despite this within Shropshire residential development is generally considered viable, unless there are site specific issues which impact upon any site is generally considered achievable and viable unless there are site specific issues evident. However, to support this conclusion on the achievability and viability of development, a separate viability assessment will be undertaken.	The site is considered suitable; available; achievable; and viable (subject to any further necessary viability assessment) for residential development. Suitability of the site for residential development is subject to appropriate management of the physical, heritage and environmental constraints present (informed by input from relevant service areas and infrastructure providers) and where appropriate the outcome of a visual impact and landscape sensitivity assessment. Furthermore the associated settlement offers a range of services and facilities suitable to meet the needs of potential occupiers of the site.						0			11		0
OSW005	Roy Evans Garage, Oak Street	The site is in a suitable location for residential development, subject to appropriate assessment and management of physical, heritage and environmental factors. Specifically, the site is located within a conservation area, therefore development of this site is subject to a heritage impact assessment. Where this shows that substantial harm to or a total loss of significance of the designated heritage asset is likely then development needs to meet the tests set out in paragraph 133 of the NPPF. If less than substantial harm is likely, then this should be weighed against the public benefits of development. This site's suitability is therefore dependent on the necessary assessment(s) being undertaken and the conclusions reached. The site is also in proximity of a scheduled monument; one or more listed buildings; and a registered park/garden, therefore development is subject to an assessment of impact on the significance of the setting of these heritage assets. Where this shows that substantial harm or a total loss of significance is likely then development must meet a number of tests set out in national policy. If less than substantial harm is likely, then this should be weighed against the public benefits of development. However, the site is considered suitable for development in relation to this matter, subject to acceptable safeguarding.	The site has previously been submitted for inclusion within the SHLAA. Shropshire Council Officers understand that the site is likely to become available for the relevant use, but the site is currently occupied (the user has not confirmed that they can/will vacate the site to allow its development, but their lease will expire at a specified point in the future or there is confidence that they will vacate the site) and/or it is subject to some other form of constraint (time limited or can be removed). It is however understood that it is owned by a willing landowner and/or developer; and that there are no legal or ownership problems which could limit development, beyond those which mean the site is not immediately available. Therefore information gathered for the purposes of this study suggests that there is confidence in the site becoming available for development in the future.	For a scheme to be 'viable' it must make financial sense to both the developer and the landowner, within the constraints imposed by the market; planning policies; and any required infrastructure obligations. It is within this context that the NPPF defines a viable scheme as one that provides competitive returns to a willing landowner and developer.  Shropshire's geographical location and rural character make it a desirable place to live. Like many other Counties, Shropshire has a diverse housing market. However, despite this within Shropshire residential development is generally considered viable, unless there are site specific issues which impact upon any site is generally considered achievable and viable unless there are site specific issues evident. However, to support this conclusion on the achievability and viability of development, a separate viability assessment will be undertaken.	The site is considered available; achievable; and viable (subject to any further necessary viability assessment). The site is also considered suitable for development subject to appropriate assessment and management of any impact on the physical; environmental; or heritage constraints to the site. Specifically If suitable mitigation of this identified constraint were possible, the sites development potential would also depend on suitable management of any other physical, heritage and environmental constraints present (informed by input from relevant service areas and infrastructure providers) and the outcome of a visual impact and landscape sensitivity assessment. Furthermore the associated settlement offers a range of services and facilities suitable to meet the needs of potential occupiers of the site.						0			5		0
OSW006	Garages site, Whittington Road	The site is a windfall redevelopment site within the urban boundary that is considered suitable for residential development, subject to management of any physical, heritage and environmental constraints. Specifically the site contains two TPO's and is in proximity of a number of other TPO's, therefore development is subject to an assessment of impact on this/these protected tree(s) in order to demonstrate how it/they can be safeguarded. However, the site is considered suitable for development in relation to this matter, subject to acceptable safeguarding.	Shropshire Council Officers understand that the site is likely to become available for the relevant use, but the site is currently occupied (the user has not confirmed that they can/will vacate the site to allow its development, but their lease will expire at a specified point in the future or there is confidence that they will vacate the site) and/or it is subject to some other form of constraint (time limited or can be removed). It is however understood that it is owned by a willing landowner and/or developer; and that there are no legal or ownership problems which could limit development, beyond those which mean the site is not immediately available. Therefore information gathered for the purposes of this study suggests that there is confidence in the site becoming available for development in the future.	For a scheme to be 'viable' it must make financial sense to both the developer and the landowner, within the constraints imposed by the market; planning policies; and any required infrastructure obligations. It is within this context that the NPPF defines a viable scheme as one that provides competitive returns to a willing landowner and developer.  Shropshire's geographical location and rural character make it a desirable place to live. Like many other Counties, Shropshire has a diverse housing market. However, despite this within Shropshire residential development is generally considered viable, unless there are site specific issues which impact upon any site is generally considered achievable and viable unless there are site specific issues evident. However, to support this conclusion on the achievability and viability of development, a separate viability assessment will be undertaken.	viable (subject to any further necessary viability assessment) for residential development. Suitability of the site for residential development is subject to appropriate management of the physical, heritage and environmental constraints present (informed by input from relevant service areas and infrastructure providers) and where appropriate the outcome of a visual impact and landscape sensitivity assessment. Furthermore the associated settlement offers a range of services and facilities suitable to meet the needs of potential						0			7		0

	Site	the Strategic Land Availability Assessment (SLAA	Strategic Land Availability Assessment				Years 1	-5: Forecasti	ng (as at 31,	/03/2018)		Years 6 -	8: Forecastin	g (as at 31/03/2018)	Beyond	Plan Period
SLAA Site Reference	Address	Suitability	Availability	Achievability/Viability	Summary	2018/19	2019/20	2020/21	2021/22	2022/23	Total	2023/24	2024/25	2025/26 Total	2026+	Total
OSW021	Llys Hill, Middleton Road, Oswestry	The site is located within a residential area of Oswestry. It is located within the development boundary and therefore its redevelopment would be consistent with policy - subject to the specific scheme. The site is within proximity of a listed building, therefore development is subject to an assessment of impact on the significance of the setting of these heritage assets. Where this shows that substantial harm or a total loss of significance is likely then development must meet a number of tests set out in national policy. If less than substantial harm is likely, then this should be weighed against the public benefits of development. However, the site is considered suitable for development in relation to this matter, subject to acceptable safeguarding.	The site has been the subject of either a refused or withdrawn Planning Application for a relevant use, but it is understood that there remains development interest; the site is owned by a willing landowner and/or developer; it is available to develop now; and there are no legal or ownership problems which could limit development. Therefore information gathered for the purposes of this study suggests that there is confidence in the site being available and will come forward for development.	For a scheme to be 'viable' it must make financial sense to both the developer and the landowner, within the constraints imposed by the market; planning policies; and any required infrastructure obligations. It is within this context that the NPPF defines a viable scheme as one that provides competitive returns to a willing landowner and developer.  Shropshire's geographical location and rural character make it a desirable place to live. Like many other Counties, Shropshire has a diverse housing market. However, despite this within Shropshire residential development is generally considered viable, unless there are site specific issues which impact upon any site is generally considered achievable and viable unless there are site specific issues evident. However, to support this conclusion on the achievability and viability of development, a separate viability assessment will be undertaken.	The site is considered suitable; available; achievable; and viable (subject to any further necessary viability assessment) for residential development. Suitability of the site for residential development is subject to appropriate management of the physical, heritage and environmental constraints present (informed by input from relevant service areas and infrastructure providers) and where appropriate the outcome of a visual impact and landscape sensitivity assessment. Furthermore the associated settlement offers a range of services and facilities suitable to meet the needs of potential occupiers of the site.						0			11		0
OSW043	Welsh Border Meats, Willow Street	The site is located on the edge of the town centre within the Oswestry development boundary. The surrounding area contains a mix of uses including many residential properties. As such it is an appropriate location for residential development. The site is within proximity of one or more listed buildings; a conservation area; a scheduled monument; and a registered park and garden. Development is subject to an assessment of impact on the significance of the setting of these heritage assets Where this shows that substantial harm or a total loss of significance is likely then development must meet a number of tests set out in national policy. If less than substantial harm is likely, then this should be weighed against the public benefits of development. However, the site is considered suitable for development in relation to this matter, subject to acceptable safeguarding.	specified point in the future or there is confidence that they will vacate the site) and/or it is subject to some other form of constraint (time limited or can be removed). It is however	For a scheme to be 'viable' it must make financial sense to both the developer and the landowner, within the constraints imposed by the market; planning policies; and any required infrastructure obligations. It is within this context that the NPPF defines a viable scheme as one that provides competitive returns to a willing landowner and developer.  Shropshire's geographical location and rural character make it a desirable place to live. Like many other Counties, Shropshire has a diverse housing market. However, despite this within Shropshire residential development is generally considered viable, unless there are site specific issues which impact upon any site is generally considered achievable and viable unless there are site specific issues evident. However, to support this conclusion on the achievability and viability of development, a separate viability assessment will be undertaken.	The site is considered suitable; available; achievable; and viable (subject to any further necessary viability assessment) for residential development. Suitability of the site for residential development is subject to appropriate management of the physical, heritage and environmental constraints present (informed by input from relevant service areas and infrastructure providers) and where appropriate the outcome of a visual impact and landscape sensitivity assessment. Furthermore the associated settlement offers a range of services and facilities suitable to meet the needs of potential occupiers of the site.						0			5		0
OSW045	Autocare, King Street, Oswestry	This brownfield site is suitable for development, subject to assessment and management of identified constraints. Specifically the site is located within a conservation area. Therefore development of this site is subject to an assessment of impact on the specified asset(s). Where this shows that substantial harm to or a total loss of significance of the designated heritage asset(s) is likely then development needs to meet the tests set out in paragraph 133 of the NPPF. If less than substantial harm is likely, then this should be weighed against the public benefits of development. The site is in proximity of one or more listed buildings and a scheduled monument. Development is therefore subject to an assessment of impact on the significance of the setting of this heritage asset(s). Where this shows that substantial harm or a total loss of significance is likely then development must meet a number of tests set out in national policy. If less than substantial harm is likely, then this should be weighed against the public benefits of development. Thus, the site is considered suitable for development in relation to this matter, subject to acceptable safeguarding. The site is in proximity of a wildlife site. Development is subject to an assessment of the impact on this locally designated site Where this assessment shows a significant and unavoidable adverse effect, there will be a need to consider whether the social and economic benefits of development outweigh the harm. Thus, the site is considered suitable for development in relation to this matter, subject to acceptable safeguarding.	The site has been the subject of a series of lapsed Planning Permissions for a relevant use, but the site is currently occupied (the user has not confirmed that they can/will vacate the site to allow its development, but their lease will expire at a specified point in the future or there is confidence that they will vacate the site) and/or it is subject to some other form of constraint (time limited or can be removed). It is however understood that it is owned by a willing landowner and/or developer; and that there are no legal or ownership problems which could limit development, beyond those which mean the site is not immediately available. Therefore information gathered for the purposes of this study suggests that there is confidence in the site becoming available for development in the future.	For a scheme to be 'viable' it must make financial sense to both the developer and the landowner, within the constraints imposed by the market; planning policies; and any required infrastructure obligations. It is within this context that the NPPF defines a viable scheme as one that provides competitive returns to a willing landowner and developer.  Shropshire's geographical location and rural character make it a desirable place to live. Like many other Counties, Shropshire has a diverse housing market. However, despite this within Shropshire residential development is generally considered viable, unless there are site specific issues which impact upon viability. Consequently, residential development upon any site is generally considered achievable and viable unless there are site specific issues evident. However, to support this conclusion on the achievability and viability of development, a separate viability assessment will be undertaken.	The site is considered available; achievable; and viable (subject to any further necessary viability assessment). The site is also considered suitable for development subject to appropriate assessment and management of any impact on the physical; environmental; or heritage constraints to the site. Specifically the sites location within a conservation area. If suitable mitigation of this identified constraint were possible, the sites development potential would also depend on suitable management of any other physical, heritage and environmental constraints present (informed by input from relevant service areas and infrastructure providers) and the outcome of a visual impact and landscape sensitivity assessment. Furthermore the associated settlement offers a range of services and facilities suitable to meet the needs of potential occupiers of the site.						0			5		0
OSW051	Weston Lane, Oswestry	The site is located within the Oswestry development boundary adjacent to sites allocated for housing development. Therefore open market residential development on the site is likely to be appropriate. However, the ability to provide an appropriate access into the site is subject to highway approval. Furthermore, the site is within proximity of a listed building, therefore development is subject to an assessment of impact on the significance of the setting of these heritage assets. Where this shows that substantial harm or a total loss of significance is likely then development must meet a number of tests set out in national policy. If less than substantial harm is likely, then this should be weighed against the public benefits of development. However, the site is considered suitable for development in relation to this matter, subject to acceptable safeguarding.	The site has been submitted through the 'call for sites' for a relevant use, and this submission confirms that the site is available now; that there is a willing landowner/developer; and no legal or ownership problems which could limit development. Therefore information gathered for the purposes of this study suggests that there is confidence in the site being available and	The site has been promoted during the 2017 Call for Sites for residential development.  For a scheme to be 'viable' it must make financial sense to both the developer and the landowner, within the constraints imposed by the market; planning policies; and any required infrastructure obligations. It is within this context that the NPPF defines a viable scheme as one that provides competitive returns to a willing landowner and developer.  Shropshire's geographical location and rural character make it a desirable place to live. Like many other Counties, Shropshire has a diverse housing market. However, despite this within Shropshire residential development is generally considered viable, unless there are site specific issues which impact upon viability.  Consequently, residential development upon any site is generally considered achievable and viable unless there are site specific issues evident. However, to support this conclusion on the achievability and viability of development, a separate viability assessment will be undertaken.	The site is considered suitable; available; achievable; and viable (subject to any further necessary viability assessment) for residential development. Suitability of the site for residential development is subject to appropriate management of the physical, heritage and environmental constraints present (informed by input from relevant service areas and infrastructure providers) and where appropriate the outcome of a visual impact and landscape sensitivity assessment. Specifically, the ability to provide an appropriate access into the site is subject to highway approval. Furthermore the associated settlement offers a range of services and facilities suitable to meet the needs of potential occupiers of the site.						0			10		0

Appendix F. Sites from the Strategic Land Availability Assessment (SLAA)

	Site	the Strategic Land Availability Assessment (SLAA	Strategic Land Availability Assessment				Year	s 1-5: Fore	casting (as at	1 31/03/2018)		Years 6 -	8: Forecastin	ng (as at 31/0	03/2018)	Beyond I	Plan Period
SLAA Site	Address	Suitability	Availability	Achievability/Viability	Summary	2018/1	9 2019/	20 2020	/21 2021/	/22 2022/2	Total	2023/24	2024/25	2025/26	Total	2026+	Total
PWN009	Address  Land east of Kiln Side	Suitability  The site is located adjacent to an existing Community Cluster, specifically Porth y waen is located within the Llanyblodwel, Porthywaen, Dolgoch, Llynchys and Bryn Melyn Community Cluster. Within Porth y waen open market residential development is limited to allocated sites and infilling, groups of houses and conversions on suitable sites within the identified development boundaries. The guideline across the Community Cluster is 15 additional dwellings during the plan period, current commitments and completions total around 6 dwellings (as at 31st March 2017).  As such open market residential development on this site may be acceptable, subject to material considerations including the application of SAMDev Plan Policy MD3 and any suitable management of physical, heritage and environmental constraints present. For instance the ability to provide an appropriate access is subject to highway approval. The site is located within proximity of one or more listed buildings therefore development is subject to an assessment of impact on the significance of the setting of these heritage assets. Where this shows that substantial harm or a total loss of significance is likely then development must meet a number of tests set out in national policy. If less than substantial harm is likely, then this should be weighed against the public benefits of development. The site is also located within proximity of a SSSI, therefore development is subject to an assessment of impact on the notified special interest features of the SSSI. Where an adverse impact is likely, there will be a need to consider whether the benefits outweigh both the harm to the special features and any broader impacts on the national network of SSSIs. The site is located within proximity of a Local Wildlife Site, therefore development is subject to an assessment of the impact on this locally designated site. Where this assessment shows a significant and unavoidable adverse effect, there will be a need to consider whether the social and economic benef	Shropshire Council Officers have confidence that the site is owned by a willing landowner and/or developer; it is available to develop now; there are no legal or ownership problems which could limit development. Therefore information gathered for the purposes of this study suggests that there is confidence in the site being available and will come forward for development.	For a scheme to be 'viable' it must make financial sense to both the developer and the landowner, within the constraints imposed by the market; planning policies; and any required infrastructure obligations. It is within this context that the NPPF defines a viable scheme as one that provides competitive returns to a willing landowner and developer. Shropshire's geographical location and rural character make it a desirable place to live. Like many other Counties, Shropshire has a diverse housing market. However, despite this within Shropshire residential development is generally considered viable, unless there are site specific issues which impact upon viability. Consequently, residential development upon any site is generally considered achievable and viable unless there are site specific issues evident. However, to support this conclusion on the achievability and viability of development, a separate viability assessment will be undertaken.	The site is considered available, achievable and viable. The site is located adjacent to an existing Community Cluster, specifically Porth y waen is located within the Llanyblodwel, Porthywaen, Dolgoch, Llynchys and Bryn Melyn Community Cluster. Within Porth y waen open market residential development is limited to allocated sites and infilling, groups of houses and conversions on suitable sites within the identified development boundaries. The guideline across the Community Cluster is 15 additional dwellings during the plan period, current commitments and completions total around 6 dwellings (as at 31st March 2017).  As such open market residential development on this site may be acceptable, subject to material considerations including the application of SAMDev Plan Policy MD3 and any suitable management of physical, heritage and environmental constraints present.  However, Porth y waen has not been identified as a proposed Strategic/Principal/Key Centre or Community Hub within the Local Plan Review and the site size threshold for inclusion within the SLAA is likely to exceed those which are considered appropriate within any future Community Clusters proposed as part of the Local Plan Review.	2018/1	9 2019/	20 2020	/21 2021/	/22 2022/2:	4	2023/24	2024/25	2025/26	Total	2026+	O
PYC002	Penylan, Penygarreg Lane, Pant	Brownfield site within development boundary so suitable in principle, subject to material considerations. Material considerations include any physical, environmental or heritage constraints present. For instance the site is within 500m of a SSSI, therefore development is subject to an assessment of impact on the notified special interest features of the SSSI. Where an adverse impact is likely, there will be a need to consider whether the benefits outweigh both the harm to the special features and any broader impacts on the national network of SSSIs. The site is within 250m of a Wildlife Site, therefore development is subject to an assessment of the impact on this locally designated site Where this assessment shows a significant and unavoidable adverse effect, there will be a need to consider whether the social and economic benefits of development outweigh the harm. The site is within 300m of grade 2 listed buildings, therefore development is subject to an assessment of impact on the significance of the setting of these heritage assets. Where this shows that substantial harm or a total loss of significance is likely then development must meet a number of tests set out in national policy. If less than substantial harm is likely, then this should be weighed against the public benefits of development.	The site has been the subject of a lapsed Planning Application for a relevant use, but it is understood that there remains development interest; the site is owned by a willing landowner and/or developer; it is available to develop now; and there are no legal or ownership problems which could limit development. Therefore information gathered for the purposes of this study suggests that there is confidence in the site being available and will come forward for development.	For a scheme to be 'viable' it must make financial sense to both the developer and the landowner, within the constraints imposed by the market; planning policies; and any required infrastructure obligations. It is within this context that the NPPF defines a viable scheme as one that provides competitive returns to a willing landowner and developer.  Shropshire's geographical location and rural character make it a desirable place to live. Like many other Counties, Shropshire has a diverse housing market. However, despite this within Shropshire residential development is generally considered viable, unless there are site specific issues which impact upon any site is generally considered achievable and viable unless there are site specific issues evident. However, to support this conclusion on the achievability and viability of development, a separate viability assessment will be undertaken.	The site is considered suitable; available; achievable; and viable (subject to any further necessary viability assessment) for open market residential development. Suitability of the site for open market residential development is subject to appropriate management of the physical, heritage and environmental constraints present (informed by input from relevant service areas and infrastructure providers) and where appropriate the outcome of a visual impact and landscape sensitivity assessment. Furthermore the associated settlement offers a range of services and facilities suitable to meet the needs of potential occupiers of the site.						0				5		0
RUY007	Land to rear of Riversdale, Church St, Ruyton XI Towns	Greenfield infill site within development boundary. As such suitable in principle, subject to material considerations. Suitability is also subject to suitable management of any physical, heritage and environmental constraints present. For instance comments from highway department regarding highway access. The site is also within 300m of several grade 2 listed buildings and scheduled monument, therefore development is subject to an assessment of impact on the significance of the setting of these heritage assets Where this shows that substantial harm or a total loss of significance is likely then development must meet a number of tests set out in national policy. If less than substantial harm is likely, then this should be weighed against the public benefits of development. The site contains trees subject to TPO protection, therefore development is subject to an assessment of impact on this/these protected tree(s) in order to demonstrate how it/they can be safeguarded.	The site has been the subject of a lapsed Planning Application for a relevant use, but it is understood that there remains development interest; the site is owned by a willing landowner and/or developer; it is available to develop now; and there are no legal or ownership problems which could limit development. Therefore information gathered for the purposes of this study suggests that there is confidence in the site being available and will come forward for development.	For a scheme to be 'viable' it must make financial sense to both the developer and the landowner, within the constraints imposed by the market; planning policies; and any required infrastructure obligations. It is within this context that the NPPF defines a viable scheme as one that provides competitive returns to a willing landowner and developer.  Shropshire's geographical location and rural character make it a desirable place to live. Like many other Counties, Shropshire has a diverse housing market. However, despite this within Shropshire residential development is generally considered viable, unless there are site specific issues which impact upon viability.  Consequently, residential development upon any site is generally considered achievable and viable unless there are site specific issues evident. However, to support this conclusion on the achievability and viability of development, a separate viability assessment will be undertaken.	viable (subject to any further necessary viability assessment) for open market residential development. Suitability of the site for open market residential development is subject to material considerations and appropriate management of the physical, heritage and environmental constraints present (informed by input from relevant service areas and infrastructure providers) and where appropriate the outcome of a visual impact and landscape sensitivity assessment. Furthermore the associated settlement offers a range of services and facilities suitable to meet the needs of potential						0				8		0

	Site		Strategic Land Availability Assessment				Years 1-	5: Forecasti	ng (as at 31/	(03/2018)		Years 6 -	8: Forecastin	ng (as at 31/03/2018)	Beyond	d Plan Period
SLAA Site Reference	Address	Suitability	Availability	Achievability/Viability	Summary	2018/19	2019/20	2020/21	2021/22	2022/23	Total	2023/24	2024/25	2025/26 Tota	2026+	Total
RUY019	Former Dairy Site, School Road, Ruyton XI Towns	Site is considered suitable for open market residential development. Suitability is subject to material considerations and suitable management of any physical, heritage or environmental considerations. For instance the site is within 300m of several grade 2 listed buildings, therefore development is subject to an assessment of impact on the significance of the setting of these heritage assets. Where this shows that substantial harm or a total loss of significance is likely then development must meet a number of tests set out in national policy. If less than substantial harm is likely, then this should be weighed against the public benefits of development.	The site has been the subject of a lapsed Planning Application for a relevant use, but it is understood that there remains development interest; the site is owned by a willing landowner and/or developer; it is available to develop now; and there are no legal or ownership problems which could limit development. Therefore information gathered for the purposes of this study suggests that there is confidence in the site being available and will come forward for development	For a scheme to be 'viable' it must make financial sense to both the developer and the landowner, within the constraints imposed by the market; planning policies; and any required infrastructure obligations. It is within this context that the NPPF defines a viable scheme as one that provides competitive returns to a willing landowner and developer.  Shropshire's geographical location and rural character make it a desirable place to live. Like many other Counties, Shropshire has a diverse housing market. However, despite this within Shropshire residential development is generally considered viable, unless there are site specific issues which impact upon viability.  Consequently, residential development upon any site is generally considered achievable and viable unless there are site specific issues evident. However, to support this conclusion on the achievability and viability of development, a separate viability assessment will be undertaken.	viable (subject to any further necessary viability assessment) for residential development. Suitability of the site for residential development is subject to material considerations and appropriate management of the physical, heritage and environmental constraints present (informed by input from relevant service areas and infrastructure providers) and where appropriate the outcome of a visual impact and landscape sensitivity assessment. Furthermore the associated settlement offers a range of services and facilities suitable to meet the needs of potential						0			65		0
SMH002	Darjeeling, School Lane, St Martins	Brownfield site within development boundary. Therefore the site is considered suitable in principle for residential development. Suitability is subject to appropriate management of any physical, heritage or environmental constraints present. For instance comments will be required from highway department regarding highway access.	The site has been the subject of a lapsed Planning Application for a relevant use (granted 2011). It is however understood that it is owned by a willing landowner and/or developer; and that there are no legal or ownership problems which could limit development, beyond those which mean the site is not immediately available. Therefore information gathered for the purposes of this study suggests that there is confidence in the site becoming available for development in the future.		The site is considered suitable; available; achievable; and viable (subject to any further necessary viability assessment) for residential development. Suitability of the site for residential development is subject to appropriate management of the physical, heritage and environmental constraints present (informed by input from relevant service areas and infrastructure providers) and where appropriate the outcome of a visual impact and landscape sensitivity assessment.  Furthermore the associated settlement offers a range of services and facilities suitable to meet the needs of potential occupiers of the site.						0			12		0
SHF004	Land to the rear of Jaspers, Shrewsbury Road	The site is located on the edge of the town centre of Shifnal, within its development boundary. As such it is a suitable location for open market residential development. However, this excludes a small portion of the site, along its eastern boundary which is located within flood zones 2 and/or 3. Suitability is subject to appropriate management of any physical, heritage and environmental constraints present. For instance the site is located within a conservation area, therefore development of this site is subject to a heritage impact assessment. Where this shows that substantial harm to or a total loss of significance of this/these designated heritage asset(s) is likely then development needs to meet the tests set out in paragraph 133 of the NPPF. If less than substantial harm is likely, then this should be weighed against the public benefits of development. This site's suitability is therefore dependent on the necessary assessment(s) being undertaken and the conclusions reached. Additionally the site is adjacent to a TPO, therefore development is subject to an assessment of impact on this/these protected tree(s) in order to demonstrate how it/they can be safeguarded. However, the site is considered suitable for development in relation to this matter, subject to acceptable safeguarding. The site is also in proximity of a number of listed buildings, therefore development is subject to an assessment of impact on the significance of the setting of these heritage assets. Where this shows that substantial harm or a total loss of significance is likely then development must meet a number of tests set out in national policy. If less than substantial harm is likely, then this should be weighed against the public benefits of development. However, the site is considered suitable for development in relation to this matter, subject to acceptable safeguarding. The ability to provide an appropriate access is subject to highway approval.	This site has previously been the subject of Planning Applications (most recently refused in 2005) for the demolition of existing buildings (beyond the identified site area) and erection of 28 dwellings. Shropshire Council Officers understand that the site is likely to become available for the relevant use, but the site is currently occupied (the user has not confirmed that they can/will vacate the site to allow its development, but their lease will expire at a specified point in the future or there is confidence that they will vacate the site) and/or it is subject to some other form of constraint (time limited or can be removed). It is however understood that it is owned by a willing landowner and/or developer; and that there are no legal or ownership problems which could limit development, beyond those which mean the site is not immediately available. Therefore information gathered for the purposes of this study suggests that there is confidence in the site becoming available for development in the future.	For a scheme to be 'viable' it must make financial sense to both the developer and the landowner, within the constraints imposed by the market; planning policies; and any required infrastructure obligations. It is within this context that the NPPF defines a viable scheme as one that provides competitive returns to a willing landowner and developer.  Shropshire's geographical location and rural character make it a desirable place to live. Like many other Counties, Shropshire has a diverse housing market. However, despite this within Shropshire residential development is generally considered viable, unless there are site specific issues which impact upon viability.  Consequently, residential development upon any site is generally considered achievable and viable unless there are site specific issues evident. However, to support this conclusion on the achievability and viability of development, a separate viability assessment will be undertaken.	The site is considered likely to become available, viable and achievable. Where necessary, this will be informed by further discussions with landowners and/or their representatives; and any further necessary viability assessment work. The site is however considered suitable for residential development (excluding the small portion of the site located within flood zones 2 and/or 3), subject to assessment and management of the physical; environmental; or heritage constraints. Such as the ability to access the site and its location within a conservation area. If suitable mitigation of this identified constraint were possible, the sites development potential would also depend on appropriate changes to policies affecting this location; suitable management of any other physical, heritage and environmental constraints present (informed by input from relevant service areas and infrastructure providers); and the outcome of a visual impact and landscape sensitivity assessment.  Furthermore the associated settlement offers a range of services and facilities suitable to meet the needs of potential occupiers of the site.						0			5		0
SHF016	St Peter's Youth Club, Bridgnorth Road, Shifnal	The site is located within the development boundary and a predominantly residential area therefore the principle of open market residential uses on the site is accepted. Suitability is subject to appropriate management of any physical, heritage and environmental constraints present. For instance the site is in proximity of a conservation area and several listed buildings, therefore development is subject to an assessment of impact on the significance of the setting of these heritage assets. Where this shows that substantial harm or a total loss of significance is likely then development must meet a number of tests set out in national policy. If less than substantial harm is likely, then this should be weighed against the public benefits of development.	The site has been submitted through the 'call for sites' for a relevant use, and this submission confirms that the site is not currently available but will become so in the future; that there is a willing landowner/developer; and no legal or ownership problems which could limit development beyond those which mean the site is not immediately available. Therefore information gathered for the purposes of this study suggests that there is confidence in the site becoming available for development in the future.	For a scheme to be 'viable' it must make financial sense to both the developer and the landowner, within the constraints imposed by the market; planning policies; and any required infrastructure obligations. It is within this context that the NPPF defines a viable scheme as one that provides competitive returns to a willing landowner and developer.  Shropshire's geographical location and rural character make it a desirable place to live. Like many other Counties, Shropshire has a diverse housing market. However, despite this within Shropshire residential development is generally considered viable, unless there are site specific issues which impact upon viability. Consequently, residential development upon any site is generally considered achievable and viable unless there are site specific issues evident. However, to support this conclusion on the achievability and viability of development, a separate viability assessment will be undertaken.	The site is considered suitable; available; achievable; and viable (subject to any further necessary viability assessment) for residential development. Suitability of the site for residential development is subject to appropriate management of the physical, heritage and environmental constraints present (informed by input from relevant service areas and infrastructure providers) and where appropriate the outcome of a visual impact and landscape sensitivity assessment. Furthermore the associated settlement offers a range of services and facilities suitable to meet the needs of potential occupiers of the site.						0			12		0

Appendix F. Sites from the Strategic Land Availability Assessment (SLAA)

	Site	the Strategic Land Availability Assessment (SLAA	Strategic Land Availability Assessment				Years :	l-5: Forecas	sting (as at 31	/03/2018)		Years 6 -	8: Forecastin	g (as at 31/0	3/2018)	Beyond F	Plan Period
SLAA Site Reference	Address	Suitability	Availability	Achievability/Viability	Summary	2018/1	2019/2	2020/2	1 2021/22	2022/23	Total	2023/24	2024/25	2025/26	Total	2026+	Total
SHF021	West of Lamledge Lane and Shifnal College and North of Shifnal Industrial Estate	The site is located within the Shifnal development boundary. The eastern portion of the site is unallocated. The western portion of the site is allocated for employment uses and the preference would be for employment uses upon it, however it is recognised that the wider employment allocation has been granted Planning Permission for a mixed residential and care home scheme, therefore open market residential uses on this component of the site is also likely to be appropriate. The ability to provide an appropriate access is subject to highway approval.	The site has been submitted through the 'call for sites' for a relevant use, and this submission confirms that the site is available now; that there is a willing landowner/developer; and no legal or ownership problems which could limit development. Therefore information gathered for the purposes of this study suggests that there is confidence in the site being available and will come forward for development.	The site has been promoted during the 2017 Call for Sites for residential development.  For a scheme to be 'viable' it must make financial sense to both the developer and the landowner, within the constraints imposed by the market; planning policies; and any required infrastructure obligations. It is within this context that the NPPF defines a viable scheme as one that provides competitive returns to a willing landowner and developer.  Shropshire's geographical location and rural character make it a desirable place to live. Like many other Counties, Shropshire has a diverse housing market. However, despite this within Shropshire residential development is generally considered viable, unless there are site specific issues which impact upon viability.  Consequently, residential development upon any site is generally considered achievable and viable unless there are site specific issues evident. However, to support this conclusion on the achievability and viability of development, a separate viability assessment will be undertaken.	The site is considered suitable; available; achievable; and viable (subject to any further necessary viability assessment) for residential development. Suitability of the site for residential development is subject to appropriate management of the physical, heritage and environmental constraints present (informed by input from relevant service areas and infrastructure providers) and where appropriate the outcome of a visual impact and landscape sensitivity assessment.						0				6		0
SHF027	Garage off Bradford Street, Shifnal	The site is located within the Shifnal development boundary and its frontage is within the town centre. As a result there would be an expectation that ground floor uses may be more appropriate for retail and town centre uses. Open market residential uses on upper floors would be supported. The site does have potential for open market residential on the ground floor subject to demonstration of compliance with current policy (that residential uses on the ground floor would support the regeneration of the town centre) or long term potential subject to appropriate policy changes. Suitability is also subject to and management of any physical, heritage and environmental constraints. For instance as a former garage site investigation and remediation or any contamination would be required. The site is within proximity of a conservation area and a number of listed buildings, therefore development is subject to an assessment of impact on the significance of the setting of these heritage assets. Where this shows that substantial harm or a total loss of significance is likely then development must meet a number of tests set out in national policy. If less than substantial harm is likely, then this should be weighed against the public benefits of development. However, the site is considered suitable for development in relation to this matter, subject to acceptable safeguarding.	The site has been submitted through the 'call for sites' for a relevant use, and this submission confirms that the site is available now; that there is a willing landowner/developer; and no legal or ownership problems which could limit development. Therefore information gathered for the purposes of this study suggests that there is confidence in the site being available and	The site has been promoted during the 2017 Call for Sites for residential development.  For a scheme to be 'viable' it must make financial sense to both the developer and the landowner, within the constraints imposed by the market; planning policies; and any required infrastructure obligations. It is within this context that the NPPF defines a viable scheme as one that provides competitive returns to a willing landowner and developer.  Shropshire's geographical location and rural character make it a desirable place to live. Like many other Counties, Shropshire has a diverse housing market. However, despite this within Shropshire residential development is generally considered viable, unless there are site specific issues which impact upon any site is generally considered achievable and viable unless there are site specific issues evident. However, to support this conclusion on the achievability and viability of development, a separate viability assessment will be undertaken.	The site is considered suitable, available; achievable; and viable (subject to any further necessary viability assessment) for open market residential development. Suitability of the site for open market residential development above the ground floor is subject to appropriate management of the physical, heritage and environmental constraints present (informed by input from relevant service areas and infrastructure providers); and where appropriate the outcome of a visual impact and landscape sensitivity assessment. Suitability of open market residential development one the ground floor is also subject to demonstration that this would support the regeneration of the town centre. Furthermore the associated settlement offers a range of services and facilities suitable to meet the needs of potential occupiers of the site.						0				7		0
SHF028	27 Shrewsbury Road, adjacent to St Mary's Church, Shifnal	The site is located within the Shifnal development boundary and near the town centre, therefore the site is suitable for open market residential development subject to appropriate management of any physical, heritage and environmental constraints. For instance the ability to access the site is subject to highway approval. The site is located within a conservation area, therefore development of this site is subject to a heritage impact assessment. Where this shows that substantial harm to or a total loss of significance of the designated heritage asset is likely then development needs to meet the tests set out in paragraph 133 of the NPPF. If less than substantial harm is likely, then this should be weighed against the public benefits of development. This site's suitability is therefore dependent on the necessary assessment(s) being undertaken and the conclusions reached. The site is also within proximity of a listed building, therefore development is subject to an assessment of impact on the significance of the setting of these heritage assets. Where this shows that substantial harm or a total loss of significance is likely then development must meet a number of tests set out in national policy. If less than substantial harm is likely, then this should be weighed against the public benefits of development. However, the site is considered suitable for development in relation to this matter, subject to acceptable safeguarding. The buildings fronting onto Shrewsbury Road may have heritage value.	The site has been submitted through the 'call for sites' for a relevant use, and this submission confirms that the site is available now; that there is a willing landowner/developer; and no legal or ownership problems which could limit development. Therefore information gathered for the purposes of this study suggests that there is confidence in the site being available and	The site has been promoted during the 2017 Call for Sites for residential development.  For a scheme to be 'viable' it must make financial sense to both the developer and the landowner, within the constraints imposed by the market; planning policies; and any required infrastructure obligations. It is within this context that the NPPF defines a viable scheme as one that provides competitive returns to a willing landowner and developer.  Shropshire's geographical location and rural character make it a desirable place to live. Like many other Counties, Shropshire has a diverse housing market. However, despite this within Shropshire residential development is generally considered viable, unless there are site specific issues which impact upon viability.  Consequently, residential development upon any site is generally considered achievable and viable unless there are site specific issues evident. However, to support this conclusion on the achievability and viability of development, a separate viability assessment will be undertaken.	The site is considered available; achievable; and viable (subject to any further necessary viability assessment). The site is also considered suitable for development subject to appropriate assessment and management of any impact on the physical; environmental; or heritage constraints to the site. Specifically the site is located within a conservation area. If suitable mitigation of this identified constraint were possible, the sites development potential would also depend on suitable management of any other physical, heritage and environmental constraints present (informed by input from relevant service areas and infrastructure providers); and the outcome of a visual impact and landscape sensitivity assessment. Furthermore the associated settlement offers a range of services and facilities suitable to meet the needs of potential occupiers of the site.						0				5		0

Appendix F. Sites from the Strategic Land Availability Assessment (SLAA)

	Site		Strategic Land Availability Assessment				Years 1	-5: Forecas	ting (as at 31	/03/2018)		Years 6 -	8: Forecasting (as at 31,	(03/2018)	Beyond	Plan Period
SLAA Site Reference	Address	Suitability	Availability	Achievability/Viability	Summary	2018/19	2019/20	2020/2	1 2021/22	2022/23	Total	2023/24	2024/25 2025/26	Total	2026+	Total
ANN003	Land adjoining Longden Road, Annscroft	The site is located within an existing Community Cluster, specifically Annscroft is located within the Longden, Hook-a-Gate, Annscroft, Longden Common, and Lower Common/Exfords Green Community Cluster. Within Annscroft open market residential development is limited to infilling, groups of houses and conversions on suitable sites within the village. The guideline across the Community Cluster is 10-50 additional dwellings during the plan period, current commitments and completions total around 50 dwellings (as at the 31st March 2017). As such open market residential development on this site may be acceptable, subject to material considerations including the application of SAMDev Plan Policy MD3 and any suitable management of physical, heritage and environmental constraints present. For instance the ability to provide an appropriate access is also subject to highway approval. However, Annscroft has not been identified as a proposed Strategic/Principal/Key Centre or Community Hub within the Local Plan Review and the site size threshold for inclusion within the SLAA is likely to exceed those which are considered appropriate within any future Community Clusters proposed as part of the Local Plan Review.	The site has been submitted through the 'call for sites' for a relevant use, and this submission confirms that the site is available now; that there is a willing landowner/developer; and no legal or ownership problems which could limit development. Therefore information gathered for the purposes of this study suggests that there is confidence in the site being available and will come forward for development.	The site has been promoted during the 2017 Call for Sites for residential development.  For a scheme to be 'viable' it must make financial sense to both the developer and the landowner, within the constraints imposed by the market; planning policies; and any required infrastructure obligations It is within this context that the NPPF defines a viable scheme as one that provides competitive returns to a willing landowner and developer.  Shropshire's geographical location and rural character make it a desirable place to live. Like many other Counties, Shropshire has a diverse housing market. However, despite this within Shropshire residential development is generally considered viable, unless there are site specific issues which impact upon viability.  Consequently, residential development upon any site is generally considered achievable and viable unless there are site specific issues evident. However, to support this conclusion on the achievability and viability of development, a separate viability assessment will be undertaken.	The site is considered available, achievable and viable. The site is located within an existing Community Cluster, specifically Annscroft is located within the Longden, Hook-a-Gate, Annscroft, Longden Common, and Lower Common/Exfords Green Community Cluster. Within Annscroft open market residential development is limited to infilling, groups of houses and conversions on suitable sites within the village. The guideline across the Community Cluster is 10-50 additional dwellings during the plan period, current commitments and completions total around 50 dwellings (as at 31st March 2017). As such open market residential development consisting of a group of dwellings on this site may be acceptable, subject to material considerations including the application of SAMDev Plan Policy MD3 and any suitable management of physical, heritage and environmental constraints present.  However, Annscroft has not been identified as a proposed Strategic/Principal/Key Centre or Community Hub within the Local Plan Review and the site size threshold for inclusion within the SLAA is likely to exceed those which are considered appropriate within any future Community Clusters proposed as part of the Local Plan Review.						5			0		0
ВІТО2О	Land adj. Brockway, Four Crosses		process for a relevant use, and it is understood that it is owned by a willing landowner and/or developer; it is available to	For a scheme to be 'viable' it must make financial sense to both the developer and the landowner, within the constraints imposed by the market; planning policies; and any required infrastructure obligations It is within this context that the NPPF defines a viable scheme as one that provides competitive returns to a willing landowner and developer.  Shropshire's geographical location and rural character make it a desirable place to live. Like many other Counties, Shropshire has a diverse housing market. However, despite this within Shropshire residential development is generally considered viable, unless there are site specific issues which impact upon viability.  Consequently, residential development upon any site is generally considered achievable and viable unless there are site specific issues evident. However, to support this conclusion on the achievability and viability of development, a separate viability assessment will be undertaken.	The site is considered suitable; available; achievable; and viable (subject to any further necessary viability assessment) for residential development. Suitability of the site for open market residential development is subject to appropriate management of the physical, heritage and environmental constraints present (informed by input from relevant service areas and infrastructure providers) and where appropriate the outcome of a visual impact and landscape sensitivity assessment.  However, Four Crosses has not been identified as a proposed Strategic/Principal/Key Centre or Community Hub within the Local Plan Review and the site size threshold for inclusion within the SLAA is likely to exceed those which are considered appropriate within any future Community Clusters proposed as part of the Local Plan Review.						0			7		0
BNP014	Newtown Garage, Baschurch	Site is suitable for residential development subject to brownfield remediation issues and any site contamination as a result of previous use history. The site is also contains part of a Conservation Area. Therefore development of this site is subject to a heritage impact assessment. Where this shows that substantial harm to or a total loss of significance of the designated heritage asset is likely then development needs to meet the tests set out in paragraph 133 of the NPPF. If less than substantial harm is likely, then this should be weighed against the public benefits of development. This site's suitability is therefore dependent on the necessary assessment(s) being undertaken and the conclusions reached. The site is also within 300m of a Listed Building. Development is subject to an assessment of impact on the significance of the setting of the listed building where this shows that substantial harm or a total loss of significance is likely then development must meet a number of tests set out in national policy. If less than substantial harm is likely, then this should be weighed against the public benefits of development. However, the site is considered suitable for development in relation to this matter, subject to acceptable safeguarding.	Site has previous permissions for residential development in 2011 and 2007 both now lapsed. The site has been the subject of a lapsed Planning Application for a relevant use, but the site is currently occupied (the user has not confirmed that they can/will vacate the site to allow its development, but their lease will expire at a specified point in the future or there is confidence that they will vacate the site) and/or it is subject to some other form of constraint (time limited or can be removed). It is however understood that it is owned by a willing landowner and/or developer; and that there are no legal or ownership problems which could limit development, beyond those which mean the site is not immediately available. Therefore information gathered for the purposes of this study suggests that there is confidence in the site becoming available for development in the future.	For a scheme to be 'viable' it must make financial sense to both the developer and the landowner, within the constraints imposed by the market; planning policies; and any required infrastructure obligations It is within this context that the NPPF defines a viable scheme as one that provides competitive returns to a willing landowner and developer.  Shropshire's geographical location and rural character make it a desirable place to live. Like many other Counties, Shropshire has a diverse housing market. However, despite this within Shropshire residential development is generally considered viable, unless there are site specific issues which impact upon viability.  Consequently, residential development upon any site is generally considered achievable and viable unless there are site specific issues evident. However, to support this conclusion on the achievability and viability of development, a separate viability assessment will be undertaken.	The site is considered available; achievable; and viable (subject to any further necessary viability assessment). The site is also considered suitable for development subject to appropriate assessment and management of any impact on the physical; environmental; or heritage constraints to the site. Specifically part of the site is within a Conservation Area and the site is within 300m of one or more Listed Buildings. If the assessment shows no adverse effect or suitable mitigation were possible, the sites development potential would also depend on suitable management of any other physical, heritage and environmental constraints present (informed by input from relevant service areas and infrastructure providers) and the outcome of a visual impact and landscape sensitivity assessment. Furthermore the associated settlement offers a range of services and facilities suitable to meet the needs of potential occupiers of the site.						0			7		0

Appendix F. Sites from the Strategic Land Availability Assessment (SLAA)

	Site		Strategic Land Availability Assessment				Years 1	-5: Forecas	ting (as at 3	1/03/2018)		Years 6 -	8: Forecasting (as at 31/	(03/2018)	Beyond	Plan Period
SLAA Site Reference	Address	Suitability	Availability	Achievability/Viability	Summary	2018/19	2019/20	2020/2	2021/2	2 2022/23	Total	2023/24	2024/25 2025/26	Total	2026+	Total
CON001	Land at Home Farm, Condover	The site is located adjacent to an existing Community Cluster settlement, specifically Condover within the Dorrington, Stapleton and Condover Community Cluster. Within Condover, development is limited to infilling, groups of houses and conversions within the development boundary. As such open market residential development on this site may be acceptable, subject to material considerations including the application of SAMDev Plan Policy MD3 and any suitable management of physical, heritage and environmental constraints present. For instance part of the site is located within a conservation area, the remainder is in proximity of a conservation area. the site is also in proximity of a registered park and one or more listed buildings, therefore development of this site is subject to a heritage impact assessment. Where this shows that substantial harm to or a total loss of significance of the designated heritage asset is likely then development needs to meet the tests set out in paragraph 133 of the NPPF. If less than substantial harm is likely, then this should be weighed against the public benefits of development. This site's suitability is therefore dependent on the necessary assessment(s) being undertaken and the conclusions reached. The site is also in proximity of a local wildlife site, therefore development is subject to an assessment of the impact on this locally designated site. Where this assessment shows a significant and unavoidable adverse effect, there will be a need to consider whether the social and economic benefits of development outweigh the harm. The site is also in proximity of trees subject to TPO protection, therefore development is subject to an assessment of impact on this/these protected tree(s) in order to demonstrate how it/they can be safeguarded. The ability to provide an appropriate access is also subject to highway approval.  Furthermore, Condover has not been identified as a proposed Strategic/Principal/Key Centre or Community Hub within the Local Plan Review and the site size thresh	develop now; there are no legal or ownership problems which	For a scheme to be 'viable' it must make financial sense to both the developer and the landowner, within the constraints imposed by the market; planning policies; and any required infrastructure obligations. It is within this context that the NPPF defines a viable scheme as one that provides competitive returns to a willing landowner and developer. Shropshire's geographical location and rural character make it a desirable place to live. Like many other Counties, Shropshire has a diverse housing market. However, despite this within Shropshire residential development is generally considered viable, unless there are site specific issues which impact upon viability. Consequently, residential development upon any site is generally considered achievable and viable unless there are site specific issues evident. However, to support this conclusion on the achievability and viability of development, a separate viability assessment will be undertaken.	The site is considered available, achievable and viable. The site is located within an existing Community Cluster, specifically Condover within the Dorrington, Stapleton and Condover Community Cluster. As such open market residential development on this site may be acceptable, subject to material considerations including the application of SAMDev Plan Policy MD3 and any suitable management of physical, heritage and environmental constraints present. Furthermore, Condover has not been identified as a proposed Strategic/Principal/Key Centre or Community Hub within the Local Plan Review and the site size threshold for inclusion within the SLAA is likely to exceed those which are considered appropriate within any future Community Clusters proposed as part of the Local Plan Review.						25			0		0
EXG005	Land at the Works, Exford Green	The site is located within an existing Community Cluster, specifically Exford Green is located within the Longden, Hook-a-Gate, Annscroft, Longden Common, and Lower Common/Exfords Green Community Cluster. Within Exford Green open market residential development is limited to infilling, groups of houses and conversions on suitable sites within the village. The guideline across the Community Cluster is 10-50 additional dwellings during the plan period, current commitments and completions total around 50 dwellings (as at the 31st March 2017). As such open market residential development consisting of a group of houses and/or conversions on this site may be acceptable, subject to material considerations including the application of SAMDev Plan Policy MD3 and any suitable management of physical, heritage and environmental constraints present. For instance the ability to provide an appropriate access is also subject to highway approval. The site is also in proximity of ancient woodland, therefore development is subject to an assessment of impact on this natural asset. Where deterioration or loss is likely, national policy states that the need for, and benefits of, the development should clearly outweigh the loss if development is to be acceptable. However, Exford Green has not been identified as a proposed Strategic/Principal/Key Centre or Community Hub within the Local Plan Review and the site size threshold for inclusion within the SLAA is likely to exceed those which are considered appropriate within any future Community Clusters proposed as part of the Local Plan Review.	The site has been submitted through the 'call for sites' for a relevant use, and this submission confirms that the site is available now; that there is a willing landowner/developer; and no legal or ownership problems which could limit development. Therefore information gathered for the purposes of this study suggests that there is confidence in the site being available and will come forward for development.	For a scheme to be 'viable' it must make financial sense to both the developer and the landowner, within the constraints imposed by the market; planning policies; and any required infrastructure obligations. It is within this context that the NPPF defines a viable scheme as one that provides competitive returns to a willing landowner and developer.  Shropshire's geographical location and rural character make it a desirable place to live. Like many other Counties, Shropshire has a diverse housing market. However, despite this within Shropshire residential development is generally considered viable, unless there are site specific issues which impact upon viability.  Consequently, residential development upon any site is generally considered achievable and viable unless there are site specific issues evident. However, to support this conclusion on the achievability and viability of development, a separate viability assessment will be undertaken.							10			0		0

Appendix F. Sites from the Strategic Land Availability Assessment (SLAA)

	Site		Strategic Land Availability Assessment				Years 1-	-5: Forecasti	ing (as at 31/	03/2018)		Years 6	- 8: Forecasti	ng (as at 31/0	03/2018)	Beyond F	Plan Period
SLAA Site Reference	Address	Suitability	Availability	Achievability/Viability	Summary	2018/19	2019/20	2020/21	2021/22	2022/23	Total	2023/24	2024/25	2025/26	Total	2026+	Total
HKE004	junction Longden Rd & Hanley Lane	The site is located within an existing Community Cluster, specifically Hook-a-Gate is located within the Longden, Hook-a-Gate, Annscroft, Longden Common, and Lower Common/Exfords Green Community Cluster. Within Hook-a-Gate open market residential development is limited to infilling, groups of houses and conversions on suitable sites within the village. The guideline across the Community Cluster is 10-50 additional dwellings during the plan period, current commitments and completions total around 50 dwellings (as at 31st March 2017). As such open market residential development consisting of a group of dwellings on the elements of this site that are not located within flood zones 2 and/or 3, may be acceptable, subject to material considerations including the application of SAMDev Plan Policy MD3 and any suitable management of physical, heritage and environmental constraints present. The element of the site located in flood zones 2 and/or 3 would only be considered to have development potential if it is considered necessary (through the sequential and/or exception test); the risk can be mitigated; and will not increase risk elsewhere. Other such considerations include the fact that the site is in proximity of a Local Wildlife Site, therefore development is subject to an assessment of the impact on this locally designated site. Where this assessment shows a significant and unavoidable adverse effect, there will be a need to consider whether the social and economic benefits of development outweigh the harm. The site is also within proximity of one or more listed buildings, therefore development is subject to an assessment of impact on the significance of the setting of these heritage assets. Where this shows that substantial harm or a total loss of significance is likely then development must meet a number of tests set out in national policy. If less than substantial harm or a total loss of significance is likely then development must meet a number of tests set out in national policy. If less than substantial harm i	The site has been submitted through the 'call for sites' for a relevant use, and this submission confirms that the site is available now; that there is a willing landowner/developer; and no legal or ownership problems which could limit development. Therefore information gathered for the purposes of this study suggests that there is confidence in the site being available and will come forward for development.	For a scheme to be 'viable' it must make financial sense to both the developer and the landowner, within the constraints imposed by the market; planning policies; and any required infrastructure obligations. It is within this context that the NPPF defines a viable scheme as one that provides competitive returns to a willing landowner and developer.  Shropshire's geographical location and rural character make it a desirable place to live. Like many other Counties, Shropshire has a diverse housing market. However, despite this within Shropshire residential development is generally considered viable, unless there are site specific issues which impact upon viability.  Consequently, residential development upon any site is generally considered achievable and viable unless there are site specific issues evident. However, to support this conclusion on the achievability and viability of development, a separate viability assessment will be undertaken.	The site is considered available, achievable and viable. Its availability is unknown. The site is located within an existing Community Cluster, specifically Hook-a-Gate is located within the Longden, Hook-a-Gate, Annscroft, Longden Common, and Lower Common/Exfords Green Community Cluster. Within Hook-a-Gate open market residential development is limited to infilling, groups of houses and conversions on suitable sites within the village. The guideline across the Community Cluster is 10-50 additional dwellings during the plan period, current commitments and completions total around 50 dwellings (as at 31st March 2017).  As such open market residential development consisting of a group of dwellings on the elements of this site that are not located within flood zones 2 and/or 3, may be acceptable, subject to material considerations including the application of SAMDev Plan Policy MD3 and any suitable management of physical, heritage and environmental constraints present. The element of the site located in flood zones 2 and/or 3 would only be considered to have development potential if it is considered necessary (through the sequential and/or exception test); the risk can be mitigated; and will not increase risk elsewhere.  However, Hook-a-Gate has not been identified as a proposed Strategic/Principal/Key Centre or Community Hub within the Local Plan Review and the site size threshold for inclusion within the SLAA is likely to exceed those which are considered appropriate within any future Community Clusters proposed as part of the Local Plan Review.						3				0		0
HPV001	Land at St Chads Farm	Within Hopton open market residential development is limited to infilling/conversions on suitable sites within the village. The guideline across the Community Cluster is 10-15 additional dwellings during the plan period, current commitments and completions total around 60 dwellings (as at 31st March 2017). As such infill development on the site may be acceptable, subject to material considerations including the application of SAMDev Plan Policy MD3 and any suitable management of physical, heritage and environmental constraints present. For instance the site is in proximity of a Local Wildlife Site, therefore development is subject to an assessment of the impact on this locally designated site. Where this assessment shows a significant and unavoidable adverse effect, there will be a need to consider whether the social and economic benefits of development outweigh the harm. The site is also in prioximity of a scheduled monument, therefore development is subject to an assessment of impact on the significance of the setting of these heritage assets. Where this shows that substantial harm or a total loss of significance is likely then development must meet a number of tests set out in national policy. If less than substantial harm is likely, then this should be weighed against the public benefits of development.  However, Hopton has not been identified as a proposed Strategic/Principal/Key Centre or Community Hub within the Local Plan Review and the site size threshold for inclusion within the SLAA is likely to exceed those which are considered appropriate within any future Community Clusters proposed as part of the Local Plan Review.	The site has been submitted through the 'call for sites' for a relevant use, and this submission confirms that the site is available now; that there is a willing landowner/developer; and no legal or ownership problems which could limit development. Therefore information gathered for the purposes of this study suggests that there is confidence in the site being available and will come forward for development.	For a scheme to be 'viable' it must make financial sense to both the developer and the landowner, within the constraints imposed by the market; planning policies; and any required infrastructure obligations. It is within this context that the NPPF defines a viable scheme as one that provides competitive returns to a willing landowner and developer.  Shropshire's geographical location and rural character make it a desirable place to live. Like many other Counties, Shropshire has a diverse housing market. However, despite this within Shropshire residential development is generally considered viable, unless there are site specific issues which impact upon viability.  Consequently, residential development upon any site is generally considered achievable and viable unless there are site specific issues evident. However, to support this conclusion on the achievability and viability of development, a separate viability assessment will be undertaken.	The site is considered available, achievable and viable. The site is located within an existing Community Cluster, specifically Hopton is located within the Great Ness, Little Ness, Wilcott, Hopton/Valeswood, Kinton, and Felton Butler Community Cluster. Within Hopton open market residential development is limited to infilling/conversions on suitable sites within the village. The guideline across the Community Cluster is 10-15 additional dwellings during the plan period, current commitments and completions total around 60 dwellings (as at 31st March 2017). As such infill development on the site may be acceptable, subject to material considerations including the application of SAMDev Plan Policy MD3 and any suitable management of physical, heritage and environmental constraints present.  However, Hopton has not been identified as a proposed Strategic/Principal/Key Centre or Community Hub within the Local Plan Review and the site size threshold for inclusion within the SLAA is likely to exceed those which are considered appropriate within any future Community Clusters proposed as part of the Local Plan Review.						5				0		0

Appendix F. Sites from the Strategic Land Availability Assessment (SLAA)

	Site	the Strategic Land Availability Assessment (SLAA	Strategic Land Availability Assessment				Years	1-5: Foreca	sting (as at 3	1/03/2018)		Years 6 -	8: Forecasting	as at 31/03	/2018)	Beyond F	Plan Period
SLAA Site	Address	Suitability	Availability	Achievability/Viability	Summary	2018/1	9 2019/2	0 2020/2	21 2021/2	2 2022/23	Total	2023/24	2024/25 2	025/26	Total	2026+	Total
SHR002	The Hollies, Sutton Road, Shrewsbury	As a brownfield site within the settlement boundary, it is a suitable location in principle for open market residential development. Suitability is subject to appropriate management of any physical, heritage and environmental constraints. For instance the existing building is attractive and of historic interest and as such should be retained. Furthermore the site is located within Shrewsbury Conservation Area. Therefore development of this site is subject to an assessment of impact on the specified asset(s). Where this shows that substantial harm to or a total loss of significance of the designated heritage asset(s) is likely then development needs to meet the tests set out in paragraph 133 of the NPPF. If less than substantial harm is likely, then this should be weighed against the public benefits of development. The site is also located within proximity of one or more listed buildings and scheduled monuments. Consequently development is subject to an assessment of impact on the significance of the setting of this heritage asset(s). The site is considered suitable for development in relation to this matter, subject to acceptable safeguarding. Where this shows that substantial harm or a total loss of significance is likely then development must meet a number of tests set out in national policy. If less than substantial harm is likely, then this should be weighed against the public benefits of development. The site contains numerous trees subject to TPO's there are also numerous trees subject to TPO's there are also numerous trees subject to a proximity of the site. Therefore development is subject to an assessment of impact on the protected tree(s) on/in proximity of the site in order to demonstrate how they can be safeguarded. The site is considered suitable for development in relation to this matter, subject to these safeguarding measures being deemed acceptable. As a result the suitability of the site is dependent on the outcome of necessary supporting assessments.	The site has been recently promoted for sale for residential development.	For a scheme to be 'viable' it must make financial sense to both the developer and the landowner, within the constraints imposed by the market; planning policies; and any required infrastructure obligations It is within this context that the NPPF defines a viable scheme as one that provides competitive returns to a willing landowner and developer.  Shropshire's geographical location and rural character make it a desirable place to live. Like many other Counties, Shropshire has a diverse housing market. However, despite this within Shropshire residential development is generally considered viable, unless there are site specific issues which impact upon viability. Consequently, residential development upon any site is generally considered achievable and viable unless there are site specific issues evident. However, to support this conclusion on the achievability and viability of development, a separate viability assessment will be undertaken.	The site is considered available; achievable; and viable (subject to any further necessary viability assessment). The site is also considered suitable for development subject to appropriate assessment and management of any impact on the physical; environmental; or heritage constraints to the site. Specifically the site contains an attractive existing building and is located within the Shrewsbury Conservation Area.  If suitable mitigation of this identified constraint were possible, the sites development potential would also depend on suitable management of other physical, heritage and environmental constraints present (informed by input from relevant service areas and infrastructure providers) and the outcome of a visual impact and landscape sensitivity assessment. Such constraints include the presence of TPO's on the site; and the sites proximity to one or more listed buildings and scheduled monuments. Furthermore the associated settlement offers a range of services and facilities suitable to meet the needs of potential occupiers of the site.						13				0		0
SHR003	Richmond House, Harlescott, Shrewsbury	development is subject to an assessment of impact on the significance of the setting of this heritage asset(s). The site is considered suitable for development in relation to this matter, subject to acceptable safeguarding. Where this shows that substantial harm or a total loss of	The site was represented during the SAMDev Site Allocations process for a relevant use, and it is understood that it is owned by a willing landowner and/or developer; it is available to develop now; and there are no legal or ownership problems which could limit development. Therefore information gathered for the purposes of this study suggests that there is confidence in the site being available and will come forward for development.	For a scheme to be 'viable' it must make financial sense to both the developer and the landowner, within the constraints imposed by the market; planning policies; and any required infrastructure obligations It is within this context that the NPPF defines a viable scheme as one that provides competitive returns to a willing landowner and developer.  Shropshire's geographical location and rural character make it a desirable place to live. Like many other Counties, Shropshire has a diverse housing market. However, despite this within Shropshire residential development is generally considered viable, unless there are site specific issues which impact upon viability.  Consequently, residential development upon any site is generally considered achievable and viable unless there are site specific issues evident. However, to support this conclusion on the achievability and viability of development, a separate viability assessment will be undertaken.	The site is considered available, achievable and viable (subject to any further necessary viability assessment). The site is considered suitable for development subject to appropriate assessment and management of any impact on the physical; environmental; or heritage constraints to the site. Specifically the site is located within proximity of a Ramsar site, conservation area and scheduled monument. The ability to provide an appropriate access for an alternative use is subject to highway comments. If suitable mitigation of this identified constraint were possible, the sites development potential would also depend on suitable management of any other physical, heritage and environmental constraints present (informed by input from relevant service areas and infrastructure providers) and the outcome of a visual impact and landscape sensitivity assessment. Furthermore the associated settlement offers a range of services and facilities suitable to meet the needs of potential occupiers of the site.						0				11		0
SHR011	Land at the Elms, Belvidere, Shrewsbury	As a part brownfield and part greenfield site within the development boundary, the site is considered suitable in principle for open market residential development. However, suitability is subject to appropriate management of any physical, heritage and environmental constraints present. For instance the need to provide an alternative location for the Scout Group. The ability to provide an appropriate access into the site is subject to highway approval. The site is within proximity of 'The Elms' Grade 2 Listed Building and a Conservation Area, therefore development is subject to an assessment of impact on the significance of the setting of these heritage assets. Where this shows that substantial harm or a total loss of significance is likely then development must meet a number of tests set out in national policy. If less than substantial harm is likely, then this should be weighed against the public benefits of development. The site also contains and is in proximity to TPO's, therefore development is subject to an assessment of impact on the protected tree(s) on/in proximity of the site in order to demonstrate how they can be safeguarded.	there is confidence in the site becoming available for	For a scheme to be 'viable' it must make financial sense to both the developer and the landowner, within the constraints imposed by the market; planning policies; and any required infrastructure obligations It is within this context that the NPPF defines a viable scheme as one that provides competitive returns to a willing landowner and developer.  Shropshire's geographical location and rural character make it a desirable place to live. Like many other Counties, Shropshire has a diverse housing market. However, despite this within Shropshire residential development is generally considered viable, unless there are site specific issues which impact upon any site is generally considered achievable and viable unless there are site specific issues evident. However, to support this conclusion on the achievability and viability of development, a separate viability assessment will be undertaken.	The site is considered available; achievable; and viable (subject to any further necessary viability assessment). The site is also considered suitable for development subject to appropriate assessment and management of any impact on the physical; environmental; or heritage constraints to the site. Specifically TPO's on site, impact on Grade 2 Listed Building 'The Elms' and satisfactory access. If suitable mitigation of the identified constraints were possible, the sites development potential would also depend on suitable management of any other physical, heritage and environmental constraints present (informed by input from relevant service areas and infrastructure providers) and the outcome of a visual impact and landscape sensitivity assessment. Furthermore the associated settlement offers a range of services and facilities suitable to meet the needs of potential occupiers of the site.						15				0		0

	Site	the Strategic Land Availability Assessment (SLAA	Strategic Land Availability Assessment				Years 1-5	: Forecastir	ng (as at 31/	03/2018)		Years 6 -	8: Forecasting	(as at 31/03/2018)	Beyond F	Plan Period
SLAA Site Reference	Address	Suitability	Availability	Achievability/Viability	Summary	2018/19	2019/20	2020/21	2021/22	2022/23	Total	2023/24	2024/25	2025/26 Total	2026+	Total
SHR014	Site at New Zealand House, Abbey Foregate, Shrewsbury	The portion of the site located within flood zones 2 and/or 3 is unsuitable for development. This portion of site would only be considered appropriate if it is considered necessary (through the sequential and/or exception test); the risk can be mitigated; and it will not increase risk elsewhere. The remainder of the site is suitable for development subject to appropriate management of any physical, heritage and environmental constraints present. For instance the suitability of the access to serve the redevelopment of the site is subject to highway approval. The site is located within a Conservation Area and adjacent to a Grade 2 listed building, therefore development of this site is subject to a heritage impact assessment. Where this shows that substantial harm to or a total loss of significance of the designated heritage asset is likely then development needs to meet the tests set out in paragraph 133 of the NPPF. If less than substantial harm is likely, then this should be weighed against the public benefits of development. This site's suitability is therefore dependent on the necessary assessment(s) being undertaken and the conclusions reached. Furthermore, the site contains and is within proximity of TPO's. Consequently development is subject to an assessment of impact on the protected tree(s) on/in proximity of the site in order to demonstrate how they can be safeguarded. The site is also within 100m of a Local Nature Reserve so development is subject to an assessment of the impact on this locally designated site. Where this assessment shows a significant and unavoidable adverse effect, there will be a need to consider whether the social and economic benefits of development outweigh the harm.	Shropshire Council Officers understand that the site is likely to become available for the relevant use, but the site is currently occupied (the user has not confirmed that they can/will vacate the site to allow its development, but their lease will expire at a specified point in the future or there is confidence that they will vacate the site) and/or it is subject to some other form of constraint (time limited or can be removed). It is however understood that it is owned by a willing landowner and/or developer; and that there are no legal or ownership problems which could limit development, beyond those which mean the site is not immediately available. Therefore information gathered for the purposes of this study suggests that there is confidence in the site becoming available for development in the future.	For a scheme to be 'viable' it must make financial sense to both the developer and the landowner, within the constraints imposed by the market; planning policies; and any required infrastructure obligations. It is within this context that the NPPF defines a viable scheme as one that provides competitive returns to a willing landowner and developer.  Shropshire's geographical location and rural character make it a desirable place to live. Like many other Counties, Shropshire has a diverse housing market. However, despite this within Shropshire residential development is generally considered viable, unless there are site specific issues which impact upon viability. Consequently, residential development upon any site is generally considered achievable and viable unless there are site specific issues evident. However, to support this conclusion on the achievability and viability of development, a separate viability assessment will be undertaken.	The site is considered viable and achievable (subject to any further necessary viability assessment). It is not currently considered to be available, but is it considered that it is likely to become available in the future. Where necessary, this will be informed by further discussions with landowners; their representatives; and any further necessary viability assessment work. The element of the site located outside flood zones 2 and/or 3 is considered suitable for development subject to appropriate assessment and management of any impact on the physical; environmental; or heritage constraints to the site. Specifically heritage assists and satisfactory access. If suitable mitigation of this identified constraint were possible, the sites development potential would also depend on suitable management of any other physical, heritage and environmental constraints present (informed by input from relevant service areas and infrastructure providers) and the outcome of a visual impact and landscape sensitivity assessment. The element of the site located in flood zones 2 and/or 3 would only be considered appropriate if it is considered necessary (through the sequential and/or exception test); the risk can be mitigated; and it will not increase risk elsewhere.  Furthermore the associated settlement offers a range of services and facilities suitable to meet the needs of potential occupiers of the site.						0			14		0
SHR015	Land at Whitehall	Site is located in a longstanding established residential area and would be suitable for open market residential development subject to assessment and management of physical, environmental and/or heritage constraints. For instance the site contains and is in proximity of a listed buildings; it is also located in a conservation area; and proximity of a scheduled monument, therefore development of this site is subject to a heritage impact assessment. Where this shows that substantial harm to or a total loss of significance of the designated heritage asset is likely then development needs to meet the tests set out in paragraph 133 of the NPPF. If less than substantial harm is likely, then this should be weighed against the public benefits of development. This site's suitability is therefore dependent on the necessary assessment(s) being undertaken and the conclusions reached.	confirms that the site is available now; that there is a willing landowner/developer; and no legal or ownership problems which could limit development. Therefore information gathered for the purposes of this study suggests that there is confidence in	desirable place to live. Like many other Counties, Shropshire has a diverse housing market. However, despite this within Shropshire residential development is generally considered viable, unless there	The site is considered likely to become available; achievable; and viable (subject to any further necessary viability assessment). The site is also considered suitable for development subject to appropriate assessment and management of any impact on the physical; environmental; or heritage constraints to the site. Specifically the site contains listed buildings, is located in a conservation area and proximity of other heritage assets. If suitable mitigation of this identified constraint were possible, the sites development potential would also depend on suitable management of any other physical, heritage and environmental constraints present (informed by input from relevant service areas and infrastructure providers) and the outcome of a visual impact and landscape sensitivity assessment. Furthermore the associated settlement offers a range of services and facilities suitable to meet the needs of potential occupiers of the site.						0			30		0
SHR016	Shrewsbury Training and Development Centre, Racecourse Crescent, Shrewsbury	Site is located in a longstanding established residential area and would be suitable for open market residential development subject to assessment and management of physical, environmental and/or heritage constraints. For instance the ability to provide an appropriate access is subject to highway approval. The site is also within 300m of conservation area and 100m of Grade 2 listed building, therefore development is subject to an assessment of impact on the significance of the setting of these heritage assets. Where this shows that substantial harm or a total loss of significance is likely then development must meet a number of tests set out in national policy. If less than substantial harm is likely, then this should be weighed against the public benefits of development. However, the site is considered suitable for development in relation to this matter, subject to acceptable safeguarding.	The site has been submitted through the 'call for sites' for a relevant use, but this submission does not specify that the site is available for this form of development and subsequent investigations have not been able to clarify whether the site is available for this form of development. Therefore information gathered for the purpose of this study is unable to confirm that the site is available for this form of development.	For a scheme to be 'viable' it must make financial sense to both the developer and the landowner, within the constraints imposed by the market; planning policies; and any required infrastructure obligations. It is within this context that the NPPF defines a viable scheme as one that provides competitive returns to a willing landowner and developer.  Shropshire's geographical location and rural character make it a desirable place to live. Like many other Counties, Shropshire has a diverse housing market. However, despite this within Shropshire residential development is generally considered viable, unless there are site specific issues which impact upon viability.  Consequently, residential development upon any site is generally considered achievable and viable unless there are site specific issues evident. However, to support this conclusion on the achievability and viability of development, a separate viability assessment will be undertaken.	The site is considered suitable; available; achievable; and viable (subject to any further necessary viability assessment) for open market residential development. Suitability of the site for open market residential development is subject to appropriate management of the physical, heritage and environmental constraints present (informed by input from relevant service areas and infrastructure providers) and where appropriate the outcome of a visual impact and landscape sensitivity assessment. Furthermore the associated settlement offers a range of services and facilities suitable to meet the needs of potential occupiers of the site						9			0		0
SHR064	Land at Shillingston Drive, Shrewsbury	Greenfield site within development boundary no in principle policy objections. Previous Planning Permission for Care Home has established principle of development on this site. Suitability is subject to appropriate management of any physical, heritage and environmental constraints present. For instance the ability to provide an appropriate access into the site is subject to highway approval. The site contains a significant number of trees, many of which are subject to TPO protection. There are also a number of other TPOs in proximity of the site, particularly the wooded area to the north of the site, therefore development is subject to an assessment of impact on this/these protected tree(s) in order to demonstrate how it/they can be safeguarded.	The site has been submitted through the 'call for sites' for a relevant use, and this submission confirms that the site is not currently available but will become so in the future; that there is a willing landowner/developer; and no legal or ownership problems which could limit development beyond those which mean the site is not immediately available. Therefore information gathered for the purposes of this study suggests that there is confidence in the site becoming available for development in the future.	For a scheme to be 'viable' it must make financial sense to both the developer and the landowner, within the constraints imposed by the market; planning policies; and any required infrastructure obligations. It is within this context that the NPPF defines a viable scheme as one that provides competitive returns to a willing landowner and developer.  Shropshire's geographical location and rural character make it a desirable place to live. Like many other Counties, Shropshire has a diverse housing market. However, despite this within Shropshire residential development is generally considered viable, unless there are site specific issues which impact upon any site is generally considered achievable and viable unless there are site specific issues evident. However, to support this conclusion on the achievability and viability of development, a separate viability assessment will be undertaken.	The site is considered suitable; likely to become available; achievable; and viable (subject to any further necessary viability assessment) for residential development. Suitability of the site for residential development is subject to appropriate management of the physical, heritage and environmental constraints present (informed by input from relevant service areas and infrastructure providers) and where appropriate the outcome of a visual impact and landscape sensitivity assessment. Furthermore the associated settlement offers a range of services and facilities suitable to meet the needs of potential occupiers of the site.						10			0		0

	Site	the Strategic Land Availability Assessment (SLAA	Strategic Land Availability Assessment				Years 1-	5: Forecastin	ng (as at 31/03/201	)	Years	6 - 8: Forecast	ng (as at 31/0	03/2018)	Beyond P	Plan Period
SLAA Site	Address	Suitability	Availability	Achievability/Viability	Summary	2018/19	2019/20	2020/21	2021/22 2022	23 Tot	al 2023/2	24 2024/25	2025/26	Total	2026+	Total
SHR080	Land at Oteley Road, Shrewsbury	The site is located within the development boundary and forms part of the Shrewsbury South SUE. Therefore open market residential development is suitable in principle. Suitability is subject to appropriate management of any physical, heritage and environmental constraints present. For instance the need to provide an appropriate highway access using Sutton Grange Drive, approved by Highway Authority. The site is just within 300m of Grade 2* Listed Building - the Greek Orthodox Church, therefore development is subject to an assessment of impact on the significance of the setting of these heritage assets. Where this shows that substantial harm or a total loss of significance is likely then development must meet a number of tests set out in national policy. If less than substantial harm is likely, then this should be weighed against the public benefits of development. The site is in a prominent location and adjacent to residential dwellings and open space, therefore site design and layout must reflect this location.	Shropshire Council Officers have confidence that the site is owned by a willing landowner and/or developer; it is available to develop now; there are no legal or ownership problems which could limit development. Therefore information gathered for the purposes of this study suggests that there is confidence in the site being available and will come forward for development.	For a scheme to be 'viable' it must make financial sense to both the developer and the landowner, within the constraints imposed by the market; planning policies; and any required infrastructure obligations. It is within this context that the NPPF defines a viable scheme as one that provides competitive returns to a willing landowner and developer.  Shropshire's geographical location and rural character make it a desirable place to live. Like many other Counties, Shropshire has a diverse housing market. However, despite this within Shropshire residential development is generally considered viable, unless there are site specific issues which impact upon any site is generally considered achievable and viable unless there are site specific issues evident. However, to support this conclusion on the achievability and viability of development, a separate viability assessment will be undertaken.	The site is considered suitable; available; achievable; and viable (subject to any further necessary viability assessment) for residential development. Suitability of the site for residential development is subject to appropriate management of the physical, heritage and environmental constraints present (informed by input from relevant service areas and infrastructure providers) and where appropriate the outcome of a visual impact and landscape sensitivity assessment. Furthermore the associated settlement offers a range of services and facilities suitable to meet the needs of potential occupiers of the site.					3.	2			0		0
SHR165	Land to north-west of Hazeldine Way, Shrewsbury	Greenfield site within development boundary, so no in principle restrictions. However, approximately 66% of the site is located within flood zone 2 and/or 3, therefore this element of the site would only be considered appropriate if it is considered necessary (through the sequential and/or exception test); the risk can be mitigated; and it will not increase risk elsewhere. The remainder of the site may be suitable for development subject to confirmation of the ability to provide an appropriate access to and into the site (which is currently unclear), any proposed access is subject to highway approval. Suitability is also subject to appropriate management of any physical, heritage and environmental constraints present. For instance, the site is adjacent to Reabrook Valley Local Nature Reserve, therefore development is subject to an assessment of the impact on this locally designated site. Where this assessment shows a significant and unavoidable adverse effect, there will be a need to consider whether the social and economic benefits of development outweigh the harm. The site is also in proximity of a conservation area, therefore development is subject to an assessment of impact on the significance of the setting of these heritage assets. Where this shows that substantial harm or a total loss of significance is likely then development must meet a number of tests set out in national policy. If less than substantial harm is likely, then this should be weighed against the public benefits of development.	The site has been submitted through the 'call for sites' for a relevant use, and this submission confirms that the site is available now; that there is a willing landowner/developer; and no legal or ownership problems which could limit development. Therefore information gathered for the purposes of this study suggests that there is confidence in the site being available and will come forward for development.	The site has been promoted during the 2017 Call for Sites for residential development. For a scheme to be 'viable' it must make financial sense to both the developer and the landowner, within the constraints imposed by the market; planning policies; and any required infrastructure obligations. It is within this context that the NPPF defines a viable scheme as one that provides competitive returns to a willing landowner and developer. Shropshire's geographical location and rural character make it a desirable place to live. Like many other Counties, Shropshire has a diverse housing market. However, despite this within Shropshire residential development is generally considered viable, unless there are site specific issues which impact upon viability. Consequently, residential development upon any site is generally considered achievable and viable unless there are site specific issues evident. However, to support this conclusion on the achievability and viability of development, a separate viability assessment will be undertaken.	The site is considered available; achievable; and viable (subject to any further necessary viability assessment). Approximately 66% of the site is located within flood zone 2 and/or 3, therefore this element of the site would only be considered appropriate if it is considered necessary (through the sequential and/or exception test); the risk can be mitigated; and it will not increase risk elsewhere. The remainder of the site may be suitable for development subject to confirmation of the ability to provide an appropriate access to and into the site (which is currently unclear), any proposed access is subject to highway approval. Suitability is also subject to appropriate management of the physical, heritage and environmental constraints present (informed by input from relevant service areas and infrastructure providers); and where appropriate the outcome of a visual impact and landscape sensitivity assessment.					C				10		0
SHR178	Reman Services Sports and Social Club off Albert Road, Shrewsbury	The site is located within the Shrewsbury development boundary. However, two elements of the site (totalling approximately 80% of the site) comprises an identified outdoor sports facility. Development on this element of the site is therefore not appropriate unless an assessment has been undertaken which clearly indicates that the open space or facility is surplus to requirements or the loss would be replaced by equivalent or better provision. The remainder of the site is suitable for development subject to management of any physical, heritage and environmental constraints present. For instance the site is in proximity of a Local Wildlife Site, development is therefore subject to an assessment of the impact on this locally designated site. Where this assessment shows a significant and unavoidable adverse effect, there will be a need to consider whether the social and economic benefits of development outweigh the harm. However, the site is considered suitable for development in relation to this matter, subject to acceptable safeguarding. The site also contains a Veteran Tree/tree protected by a Tree Preservation Order, development is therefore subject to an assessment of impact on this/these protected tree(s) in order to demonstrate how it/they can be safeguarded. However, the site is considered suitable for development in relation to this matter, subject to acceptable safeguarding. The site is within 300m of a Listed Building so development is subject to an assessment of impact on the significance of the setting of these heritage assests. Where this shows that substantial harm or a total loss of significance is likely then development must meet a number of tests set out in national policy. If less than substantial harm is likely, then this should be weighed against the public benefits of development. However, the site is considered suitable for development in relation to this matter, subject to acceptable safeguarding.	The site has been submitted through the 'call for sites' for a relevant use, and this submission confirms that the site is available now; that there is a willing landowner/developer; and no legal or ownership problems which could limit development. Therefore information gathered for the purposes of this study suggests that there is confidence in the site being available and will come forward for development.	The site has been promoted during the 2017 Call for Sites for residential development.  For a scheme to be 'viable' it must make financial sense to both the developer and the landowner, within the constraints imposed by the market; planning policies; and any required infrastructure obligations. It is within this context that the NPPF defines a viable scheme as one that provides competitive returns to a willing landowner and developer.  Shropshire's geographical location and rural character make it a desirable place to live. Like many other Counties, Shropshire has a diverse housing market. However, despite this within Shropshire residential development is generally considered viable, unless there are site specific issues which impact upon any site is generally considered achievable and viable unless there are site specific issues evident. However, to support this conclusion on the achievability and viability of development, a separate viability assessment will be undertaken.	The site is considered available; achievable; and viable (subject to any further necessary viability assessment). However, two elements of the site (totalling approximately 80% of the site) comprises an identified outdoor sports facility. Development on this element of the site is therefore not appropriate unless an assessment has been undertaken which clearly indicates that the open space or facility is surplus to requirements or the loss would be replaced by equivalent or better provision. The remainder of the site is suitable for development subject to management of any physical, heritage and environmental constraints present. Specifically proximity of environmental and heritage assets. If suitable mitigation of this identified constraint were possible, the sites development potential would also depend on suitable management of any other physical, heritage and environmental constraints present (informed by input from relevant service areas and infrastructure providers) and the outcome of a visual impact and landscape sensitivity assessment. Furthermore the associated settlement offers a range of services and facilities suitable to meet the needs of potential occupiers of the site.					d				5		0

Appendix F. Sites from the Strategic Land Availability Assessment (SLAA)

	Site	n the Strategic Land Availability Assessment (SLAA	Strategic Land Availability Assessment				Years 1	l-5: Forecas	ting (as at 31	./03/2018)		Years 6 -	8: Forecastin	g (as at 31/0	3/2018)	Beyond P	Plan Period
SLAA Site	Address	Suitability	Availability	Achievability/Viability	Summary	2018/19	2019/20	2020/2	1 2021/22	2022/23	Total	2023/24	2024/25	2025/26	Total	2026+	Total
Reference SHR211	Land at Hollydene, Shrewsbury	The site is located within the development boundary. Therefore open market residential development is suitable in principle. Suitability is subject to appropriate management of any physical, heritage and environmental constraints present. For instance the ability to provide an appropriate access is subject to highway approval. The site is in proximity to trees subject to TPO protection, therefore development is subject to an assessment of impact on this/these protected tree(s) in order to demonstrate how it/they can be safeguarded.	The site has been submitted through the 'call for sites' for a relevant use, and this submission confirms that the site is available now; that there is a willing landowner/developer; and no legal or ownership problems which could limit development. Therefore information gathered for the purposes of this study suggests that there is confidence in the site being available and will come forward for development.	For a scheme to be 'viable' it must make financial sense to both the developer and the landowner, within the constraints imposed by the market; planning policies; and any required infrastructure obligations It is within this context that the NPPF defines a viable scheme as one that provides competitive returns to a willing landowner and developer.  Shropshire's geographical location and rural character make it a desirable place to live. Like many other Counties, Shropshire has a diverse housing market. However, despite this within Shropshire residential development is generally considered viable, unless there are site specific issues which impact upon any site is generally considered achievable and viable unless there are site specific issues evident. However, to support this conclusion on the achievability and viability of development, a separate viability assessment will be undertaken.	The site is considered suitable; available; achievable; and viable (subject to any further necessary viability assessment) for residential development. Suitability of the site for residential development is subject to appropriate management of the physical, heritage and environmental constraints present (informed by input from relevant service areas and infrastructure providers) and where appropriate the outcome of a visual impact and landscape sensitivity assessment. Furthermore the associated settlement offers a range of services and facilities suitable to meet the needs of potential occupiers of the site.						5				9		0
SHR217	The Pitch and Putt, Shrewsbury	The site is located within the development boundary. However approximately 50% of the site is identified as an outdoor sports facility. Therefore this area of the site is not appropriate for development unless an assessment has been undertaken which clearly indicates that the open space or facility is surplus to requirements or the loss would be replaced by equivalent or better provision. The remainder of the site is suitable in principle for open market residential development subject to material considerations and management of any physical, heritage and environmental constraints present. For instance the suitability of the access to serve alternative uses of the site will require highways approval. The site is in proximity of a conservation area, therefore development is subject to an assessment of impact on the significance of the setting of these heritage assets. Where this shows that substantial harm or a total loss of significance is likely then development must meet a number of tests set out in national policy. If less than substantial harm is likely, then this should be weighed against the public benefits of development.	Shropshire Council Officers have confidence that the site is owned by a willing landowner and/or developer; it is available to develop now; there are no legal or ownership problems which could limit development. Therefore information gathered for the purposes of this study suggests that there is confidence in the site being available and will come forward for development.	For a scheme to be 'viable' it must make financial sense to both the developer and the landowner, within the constraints imposed by the market; planning policies; and any required infrastructure obligations It is within this context that the NPPF defines a viable scheme as one that provides competitive returns to a willing landowner and developer.  Shropshire's geographical location and rural character make it a desirable place to live. Like many other Counties, Shropshire has a diverse housing market. However, despite this within Shropshire residential development is generally considered viable, unless there are site specific issues which impact upon viability.  Consequently, residential development upon any site is generally considered achievable and viable unless there are site specific issues evident. However, to support this conclusion on the achievability and viability of development, a separate viability assessment will be undertaken.	The site is considered available; achievable; and viable (subject to any further necessary viability assessment) for open market residential development. Approximately 50% of the site is identified as an outdoor sports facility. Therefore this area of the site is not appropriate for development unless an assessment has been undertaken which clearly indicates that the open space or facility is surplus to requirements or the loss would be replaced by equivalent or better provision. The remainder of the site is suitable in principle for open market residential development subject to appropriate management of the physical, heritage and environmental constraints present (informed by input from relevant service areas and infrastructure providers) and where appropriate the outcome of a visual impact and landscape sensitivity assessment.  Furthermore the associated settlement offers a range of services and facilities suitable to meet the needs of potential occupiers of the site.						0				35		15
STA003	Court Farm	The site is located adjacent to an existing Community Cluster, specifically Stapleton is located within the Dorrington, Stapleton and Condover Community Cluster. Within Stapleton open market residentia development is limited to infilling, groups of houses and conversions on suitable sites within the identified development boundary. The guideline across the Community Cluster is 5 additional dwellings during the plan period, current commitments and completions total around 10 dwellings (as at 31st March 2017). As such open market residential development consisting of a group of dwellings on this site may be acceptable, subject to material considerations including the application of SAMDev Plan Policy MD3 and any suitable management of physical, heritage and environmental constraints present. For instance the ability to provide an appropriate access is subject to highway approval. The site is located within proximity of a Local Wildlife Site, therefore development is subject to an assessment of the impact on this locally designated site. Where this assessment of the impact on this locally designated site. Where this assessment of development outweigh the harm. The site is also within proximity of a scheduled monument and one or more listed buildings, therefore development is subject to an assessment of impact on the significance of the setting of these heritage assets. Where this shows that substantial harm or a total loss of significance is likely then development must meet a number of tests set out in national policy. If less than substantial harm or a total loss of significance is likely then development must meet a number of tests set out in national policy. If less than substantial harm or a total loss of significance is likely then development must meet a number of tests set out in national policy. If less than substantial harm or a total loss of significance is likely then development must meet a number of tests set out in still be a necessary to the evolopment within the SLAA is likely to exceed those whic	The site has been submitted through the 'call for sites' for a relevant use, and this submission confirms that the site is available now; that there is a willing landowner/developer; and no legal or ownership problems which could limit development. Therefore information gathered for the purposes of this study suggests that there is confidence in the site being available and will come forward for development.	For a scheme to be 'viable' it must make financial sense to both the developer and the landowner, within the constraints imposed by the market; planning policies; and any required infrastructure obligations It is within this context that the NPPF defines a viable scheme as one that provides competitive returns to a willing landowner and developer.  Shropshire's geographical location and rural character make it a desirable place to live. Like many other Counties, Shropshire has a diverse housing market. However, despite this within Shropshire residential development is generally considered viable, unless there are site specific issues which impact upon any site is generally considered achievable and viable unless there are site specific issues evident. However, to support this conclusion on the achievability and viability of development, a separate viability assessment will be undertaken.	The site is located adjacent to an existing Community Cluster, specifically Stapleton is located within the Dorrington, Stapleton and Condover Community Cluster. Within Stapleton open market residential development is limited to infilling, groups of houses and conversions on suitable sites within the identified development boundary.  The guideline across the Community Cluster is 5 additional dwellings during the plan period, current commitments and completions total around 10 dwellings (as at 31st March 2017). As such open market residential development consisting of a group of dwellings on this site may be acceptable, subject to material considerations including the application of SAMDev Plan Policy MD3 and any suitable management of physical, heritage and environmental constraints present.  Furthermore, Stapleton has not been identified as a proposed Strategic/Principal/Key Centre or Community Hub within the Local Plan Review and the site size threshold for inclusion within the SLAA is likely to exceed those which are considered appropriate within any future Community Clusters proposed as part of the Local Plan Review.						5				0		0

Appendix F. Sites from the Strategic Land Availability Assessment (SLAA)

	Site	,	Strategic Land Availability Assessment				Years 1	-5: Forecast	ing (as at 31	/03/2018)		Years 6 -	8: Forecasting (as at 31	/03/2018)	Beyond	Plan Period
SLAA Site Reference	Address	Suitability	Availability	Achievability/Viability	Summary	2018/19	2019/20	2020/21	2021/22	2022/23	Total	2023/24	2024/25 2025/26	Total	2026+	Total
STA006	Ye Olde Farm	The site is located adjacent to an existing Community Cluster, specifically Stapleton is located within the Dorrington, Stapleton and Condover Community Cluster. Within Stapleton open market residential development is limited to infilling, groups of houses and conversions on suitable sites within the identified development boundary. The guideline across the Community Cluster is 5 additional dwellings during the plan period, current commitments and completions total around 10 dwellings (as at 31st March 2017). Furthermore a small portion of the site is located within flood zones 2 and/or 3, therefore this element of the site would only be considered appropriate if it is considered necessary (through the sequential and/or exception test); the risk can be mitigated; and it will not increase risk elsewhere. The remainder of the site may be suitable for open market residential development consisting of a group of dwellings on this site may be acceptable, subject to material considerations including the application of SAMDev Plan Policy MD3 and any suitable management of physical, heritage and environmental constraints present. For instance the ability to provide an appropriate access is subject to highway approval. The site is located within proximity of a Local Widlife Site, therefore development is subject to an assessment of the impact on this locally designated site. Where this assessment shows a significant and unavoidable adverse effect, there will be a need to consider whether the social and economic benefits of development outweigh the harm. The site is also within proximity of a scheduled monument and one or more listed buildings, therefore development is subject to an assessment of impact on the significance of the setting of these heritage assets. Where this shows that substantial harm or a total loss of significance is likely then development must meet a number of tests set out in national policy. If less than substantial harm is likely, then this should be weighed against the public benefits of developm	The site has been submitted through the 'call for sites' for a relevant use, and this submission confirms that the site is available now; that there is a willing landowner/developer; and no legal or ownership problems which could limit development. Therefore information gathered for the purposes of this study suggests that there is confidence in the site being available and will come forward for development.	For a scheme to be 'viable' it must make financial sense to both the developer and the landowner, within the constraints imposed by the market; planning policies; and any required infrastructure obligations It is within this context that the NPPF defines a viable scheme as one that provides competitive returns to a willing landowner and developer.  Shropshire's geographical location and rural character make it a desirable place to live. Like many other Counties, Shropshire has a diverse housing market. However, despite this within Shropshire residential development is generally considered viable, unless there are site specific issues which impact upon viability.  Consequently, residential development upon any site is generally considered achievable and viable unless there are site specific issues evident. However, to support this conclusion on the achievability and viability of development, a separate viability assessment will be undertaken.	The site is located adjacent to an existing Community Cluster, specifically Stapleton is located within the Dorrington, Stapleton and Condover Community Cluster. Within Stapleton open market residential development is limited to infilling, groups of houses and conversions on suitable sites within the identified development boundary. The guideline across the Community Cluster is 5 additional dwellings during the plan period, current commitments and completions total around 10 dwellings (as at 31st March 2017). As such open market residential development consisting of a group of dwellings on the element of the site located outside flood zones 2 and/or 3 may be acceptable, subject to material considerations including the application of SAMDev Plan Policy MD3 and any suitable management of physical, heritage and environmental constraints present. Furthermore, Stapleton has not been identified as a proposed Strategic/Principal/Key Centre or Community Hub within the Local Plan Review and the site size threshold for inclusion within the SLAA is likely to exceed those which are considered appropriate within any future Community Clusters proposed as part of the Local Plan Review.						5			0		0
WLU001	adjacent Ash Grove	The site is located adjacent to an existing Community Cluster, specifically Weston Lullingfields is located within the Weston Lullingfields, Weston Wharf and Weston Common Community Cluster. Within Weston Lullingfields open market residential development is limited to infilling, conversions and small-groups of up to 5 dwellings on suitable sites within the village. The guideline across the Community Cluster is 15-20 additional dwellings during the plan period, current commitments and completions total around 16 dwellings (as at 31st March 2017).  As such a small group of up to 5 dwellings on the site may be suitable subject to material considerations including the application of SAMDev Plan Policy MD3 and any suitable management of physical, heritage and environmental constraints present. for instance the ability to provide an appropriate access is subject to highway approval. the site is also in proximity of one or more listed buildings, therefore development is subject to an assessment of impact on the significance of the setting of these heritage assets. Where this shows that substantial harm or a total loss of significance is likely then development must meet a number of tests set out in national policy. If less than substantial harm is likely, then this should be weighed against the public benefits of development.  However, Weston Lullingfields has not been identified as a proposed Strategic/Principal/Key Centre or Community Hub within the Local Plan Review and the site size threshold for inclusion within the SLAA is likely to exceed those which are considered appropriate within any future Community Clusters proposed as part of the Local Plan Review.	The site has been submitted through the 'call for sites' for a relevant use, and this submission confirms that the site is available now; that there is a willing landowner/developer; and no legal or ownership problems which could limit development. Therefore information gathered for the purposes of this study suggests that there is confidence in the site being available and will come forward for development.	The site has been promoted during the 2017 Call for Sites for residential development. For a scheme to be 'viable' it must make financial sense to both the developer and the landowner, within the constraints imposed by the market; planning policies; and any required infrastructure obligations it is within this context that the NPPF defines a viable scheme as one that provides competitive returns to a willing landowner and developer.  Shropshire's geographical location and rural character make it a desirable place to live. Like many other Counties, Shropshire has a diverse housing market. However, despite this within Shropshire residential development is generally considered viable, unless there are site specific issues which impact upon viability. Consequently, residential development upon any site is generally considered achievable and viable unless there are site specific issues evident. However, to support this conclusion on the achievability and viability of development, a separate viability assessment will be undertaken.	The guideline across the Community Cluster is 15-20 additional dwellings during the plan period, current commitments and completions total around 16 dwellings (as at 31st March 2017).  As such a small group of up to 5 dwellings on the site may be suitable subject to material considerations including the application of SAMDev Plan Policy MD3 and any suitable management of physical, heritage and environmental constraints present.  However, Weston Lullingfields has not been identified as a						5			O		0

	Site	the Strategic Land Availability Assessment (SLAA	Strategic Land Availability Assessment			١	/ears 1-5:	: Forecasti	ng (as at 31,	/03/2018)		Years 6 -	8: Forecasting	(as at 31/03/2018)	Beyond	l Plan Period
SLAA Site	Address	Suitability	Availability	Achievability/Viability	Summary	2018/19 20					Total		2024/25		2026+	Total
MTN004	Site B	The site is located adjacent to an existing Community Cluster, specifically Marton is located within the Brompton, Marton, Middleton, Pentreheyling, Priest Weston, Stockton and Rorrington Community Cluster: Within Marton open market residential development is limited to infilling and conversions on suitable sites. The housing guideline for the Community cluster is around 20 dwellings. This site may be suitable for infill development, subject to material considerations including the application of SAMDev Plan Policy MD3 and any suitable management of physical, heritage and environmental constraints present. For instance the ability to provide an appropriate access is subject to highway approval. The site is in proximity of a local wildlife site, therefore development is subject to an assessment of the impact on this locally designated site. Where this assessment shows a significant and unavoidable adverse effect, there will be a need to consider whether the social and economic benefits of development outweigh the harm. The site is also in proximity of a SSSI, therefore development is subject to an assessment of impact on the notified special interest features of the SSSI. Where an adverse impact is likely, there will be a need to consider whether the benefits outweigh both the harm to the special features and any broader impacts on the national network of SSSIs. The site is within proximity of a Ramsar Site, therefore development is subject to an asperopriate assessment under the Habitats Regulations. The site is also in proximity of one or more listed buildings, therefore development is subject to an assessment of impact on the significance of the setting of these heritage assets. Where this shows that substantial harm or a total loss of significance is likely then development must meet a number of tests set out in national policy. If less than substantial harm or a total loss of significance is likely then the public benefits of development. Furthermore, Marton has not been identified as a proposed Strategic/P	The site has been submitted through the 'call for sites' for a relevant use, and this submission confirms that the site is available now; that there is a willing landowner/developer; and no legal or ownership problems which could limit development. Therefore information gathered for the purposes of this study suggests that there is confidence in the site being available and will come forward for development.	For a scheme to be 'viable' it must make financial sense to both the developer and the landowner, within the constraints imposed by the market; planning policies; and any required infrastructure obligations. It is within this context that the NPPF defines a viable scheme as one that provides competitive returns to a willing landowner and developer. Shropshire's geographical location and rural character make it a desirable place to live. Like many other Counties, Shropshire has a diverse housing market. However, despite this within Shropshire residential development is generally considered viable, unless there are site specific issues which impact upon viability. Consequently, residential development upon any site is generally considered achievable and viable unless there are site specific issues evident. However, to support this conclusion on the achievability and viability of development, a separate viability assessment will be undertaken.	The site is considered available, achievable and viable. The site is located adjacent to an existing Community Cluster, specifically Marton is located within the Brompton, Marton, Middleton, Pentreheyling, Priest Weston, Stockton and Rorrington Community Cluster. Within Marton open market residential development is limited to infilling and conversions on suitable sites. The housing guideline for the Community cluster is around 20 dwellings. This site may be suitable for infill development, subject to material considerations including the application of SAMDev Plan Policy MD3 and any suitable management of physical, heritage and environmental constraints present.  Furthermore, Marton has not been identified as a proposed Strategic/Principal/Key Centre or Community Hub within the Local Plan Review and the site size threshold for inclusion within the SLAA is likely to exceed those which are considered appropriate within any future Community Clusters proposed as part of the Local Plan Review.						5			0		0
WEM018	Land behind 18-34 Aston Road, Wem	Suitable location subject to appropriate design and management of the physical, heritage and environmental constraints present. For instance the ability to provide an appropriate access to and into the site is subject to highway approval. Access to services and facilities in the town may be constrained by highway and traffic issues associated with the rail crossing, this will require due consideration. The site is within proximity of a conservation Area and one or more listed buildings, therefore development is subject to an assessment of impact on the significance of the setting of these heritage assets. Where this shows that substantial harm or a total loss of significance is likely then development must meet a number of tests set out in national policy. If less than substantial harm is likely, then this should be weighed against the public benefits of development. However, the site is considered suitable for development in relation to this matter, subject to acceptable safeguarding.	The site was represented during the SAMDev Site Allocations process for a relevant use, and it is understood that it is owned by a willing landowner and/or developer; it is available to develop now; and there are no legal or ownership problems which could limit development. Therefore information gathered for the purposes of this study suggests that there is confidence in the site being available and will come forward for development.	For a scheme to be 'viable' it must make financial sense to both the developer and the landowner, within the constraints imposed by the market; planning policies; and any required infrastructure obligations. It is within this context that the NPPF defines a viable scheme as one that provides competitive returns to a willing landowner and developer.  Shropshire's geographical location and rural character make it a desirable place to live. Like many other Counties, Shropshire has a diverse housing market. However, despite this within Shropshire residential development is generally considered viable, unless there are site specific issues which impact upon viability.  Consequently, residential development upon any site is generally considered achievable and viable unless there are site specific issues evident. However, to support this conclusion on the achievability and viability of development, a separate viability assessment will be undertaken.	The site is considered suitable; available; achievable; and viable (subject to any further necessary viability assessment) for residential development. Suitability of the site for residential development is subject to appropriate management of the physical, heritage and environmental constraints present (informed by input from relevant service areas and infrastructure providers); and where appropriate the outcome of a visual impact and landscape sensitivity assessment.  Furthermore the associated settlement offers a range of services and facilities suitable to meet the needs of potential occupiers of the site.						0			38		0
PRH004	Land at Invictus	The site is located within an existing Community Cluster, specifically Prees Heath within the Whitchurch Rural & Ightfield and Calverhall Community Cluster. Within Prees Heath appropriate development is limited to the allocated sites, infilling, groups of houses and conversions on suitable sites well related to the built form of Prees Heath. However, the south-west corner of the site is located within flood zones 2 and/or 3, therefore this element of the site would only be considered appropriate if it is considered necessary (through the sequential and/or exception test); the risk can be mitigated; and it will not increase risk elsewhere.  The remainder of the site may be considered suitable for open market residential development, subject to material considerations including the application of SAMDev Plan Policy MD3 and any suitable management of physical, heritage and environmental constraints present. For instance comments will be needed from highway department regarding highway capacity and access. The site is also within proximity of a SAC and Ramsar site, therefore development is subject to an appropriate assessment under the Habitats Regulations. However, Prees Heath has not been identified as a proposed Strategic/Principal/Key Centre or Community Hub within the Local Plan Review and the site size threshold for inclusion within the SLAA is likely to exceed those which are considered appropriate within any future Community Clusters proposed as part of the Local Plan Review. Therefore due to uncertainty about availability and the status of Prees Heath within the Local Plan Review, the site is rejected.	The site has been the subject of a lapsed Planning Application for a relevant use, but it is understood that there remains development interest; the site is owned by a willing landowner and/or developer; it is available to develop now; and there are no legal or ownership problems which could limit development. Therefore information gathered for the purposes of this study	For a scheme to be 'viable' it must make financial sense to both the developer and the landowner, within the constraints imposed by the market; planning policies; and any required infrastructure obligations. It is within this context that the NPPF defines a viable scheme as one that provides competitive returns to a willing landowner and developer.  Shropshire's geographical location and rural character make it a desirable place to live. Like many other Counties, Shropshire has a diverse housing market. However, despite this within Shropshire residential development is generally considered viable, unless there are site specific issues which impact upon viability. Consequently, residential development upon any site is generally considered achievable and viable unless there are site specific issues evident. However, to support this conclusion on the achievability and viability of development, a separate viability assessment will be undertaken.	The site is considered achievable and viable. Its availability is unknown. The site is located within an existing Community Cluster, specifically Prees Heath within the Whitchurch Rural & Ightfield and Calverhall Community Cluster. Within Prees Heath appropriate development is limited to the allocated sites, infilling, groups of houses and conversions on suitable sites well related to the built form of Prees Heath. The site may be considered suitable for open market residential development, excluding the element of the site located within flood zones 2 and/or 3, subject to material considerations including the application of SAMDev Plan Policy MD3 and any suitable management of physical, heritage and environmental constraints present. The element of the site located within flood zones 2 and/or 3 would only be considered appropriate if it is considered necessary (through the sequential and/or exception test); the risk can be mitigated; and it will not increase risk elsewhere. However, Prees Heath has not been identified as a proposed Strategic/Principal/Key Centre or Community Hub within the Local Plan Review and the site size threshold for inclusion within the SLAA is likely to exceed those which are considered appropriate within any future Community Clusters proposed as part of the Local Plan Review.						10			0		0

March   Sample   Sa		Site		Strategic Land Availability Assessment				Years	1-5: Foreca	sting (as at 31	/03/2018)		Years 6	- 8: Forecastin	g (as at 31/0	3/2018)	Beyond P	Plan Period
Ment best of the property of t		Address	Suitability	Availability	Achievability/Viability	Summary	2018/19	9 2019/	2020/	21 2021/22	2022/23	Total	2023/24	2024/25	2025/26	Total	2026+	Total
WHITTON  We will be a set between the first in extracting required and the set as a billion of the set of the		Heath Road	Prees Heath within the Whitchurch Rural & Ightfield and Calverhall Community Cluster. Within Prees Heath appropriate development is limited to the allocated sites, infilling, groups of houses and conversions on suitable sites well related to the built form of Prees Heath. However, the south-west corner of the site is located within flood zones 2 and/or 3, therefore this element of the site would only be considered appropriate if it is considered necessary (through the sequential and/or exception test); the risk can be mitigated; and it will not increase risk elsewhere.  The remainder of the site may be considered suitable for open market residential development, subject to material considerations including the application of SAMDev Plan Policy MD3 and any suitable management of physical, heritage and environmental constraints present. For instance comments will be needed from highway department regarding highway capacity and access. The site is also within proximity of a SAC and Ramsar site, therefore development is subject to an appropriate assessment under the Habitats Regulations. The site is also in proximity of a SSSI, therefore development is subject to an assessment of impact on the notified special interest features of the SSSI. Where an adverse impact is likely, there will be a need to consider whether the benefits outweigh both the harm to the special features and any broader impacts on the national network of SSSIs. The site also contains and is in proximity of trees subject to TPO protection, therefore development is subject to an assessment of impact on this/these protected tree(s) in order to demonstrate how it/they can be safeguarded.  However, Prees Heath has not been identified as a proposed Strategic/Principal/Key Centre or Community Hub within the Local Plan Review and the site size threshold for inclusion within the SLAA is likely to exceed those which are considered appropriate within any future Community Clusters proposed as part of the Local Plan Review.	The site has been submitted through the 'call for sites' for a relevant use, and this submission confirms that the site is available now; that there is a willing landowner/developer; and no legal or ownership problems which could limit development. Therefore information gathered for the purposes of this study suggests that there is confidence in the site being available and will come forward for development.	residential development. For a scheme to be 'viable' it must make financial sense to both the developer and the landowner, within the constraints imposed by the market; planning policies; and any required infrastructure obligations. It is within this context that the NPPF defines a viable scheme as one that provides competitive returns to a willing landowner and developer.  Shropshire's geographical location and rural character make it a desirable place to live. Like many other Counties, Shropshire has a diverse housing market. However, despite this within Shropshire residential development is generally considered viable, unless there are site specific issues which impact upon any site is generally considered achievable and viable unless there are site specific issues evident. However, to support this conclusion on the achievability and viability of development, a separate viability assessment will be	unknown. The site is located within an existing Community Cluster, specifically Prees Heath within the Whitchurch Rural & Ightfield and Calverhall Community Cluster. Within Prees Heath appropriate development is limited to the allocated sites, infilling, groups of houses and conversions on suitable sites well related to the built form of Prees Heath. The site may be considered suitable for open market residential development, subject to material considerations including the application of SAMDev Plan Policy MD3 and any suitable management of physical, heritage and environmental constraints present.  However, Prees Heath has not been identified as a proposed Strategic/Principal/Key Centre or Community Hub within the Local Plan Review and the site size threshold for inclusion within the SLAA is likely to exceed those which are considered appropriate within any future Community Clusters proposed						10				0		0
development is in line with policy, however, approximately 40% of the site is considered excessively through the sequented within floor and except in the site was untable for development, subject to appropriate management of any physical, hereafter and miscrate for instance the site is within 250 and 5 a Wildle Step, and so development is subject to an assessment of him eaps of the site of within 250 and several contracting speech is development and of merciplos that is the same service of the site of the	WHT001	- '	Whitchurch development boundary, consequently it is considered a suitable site for residential development. However the site is within proximity of a wildlife site, therefore development is subject to an assessment of the impact on this locally designated site. Where this assessment shows a significant and unavoidable adverse effect, there will be a need to consider whether the social and economic benefits of development outweigh the harm. However, the site is considered suitable for development in relation to this matter, subject to	become available for the relevant use, but the site is currently occupied (the user has not confirmed that they can/will vacate the site to allow its development, but their lease will expire at a specified point in the future or there is confidence that they will vacate the site) and/or it is subject to some other form of constraint (time limited or can be removed). It is however understood that it is owned by a willing landowner and/or developer; and that there are no legal or ownership problems which could limit development, beyond those which mean the site is not immediately available. Therefore information gathered for the purposes of this study suggests that there is confidence in	developer and the landowner, within the constraints imposed by the market; planning policies; and any required infrastructure obligations. It is within this context that the NPPF defines a viable scheme as one that provides competitive returns to a willing landowner and developer.  Shropshire's geographical location and rural character make it a desirable place to live. Like many other Counties, Shropshire has a diverse housing market. However, despite this within Shropshire residential development is generally considered viable, unless there are site specific issues which impact upon any site is generally considered achievable and viable unless there are site specific issues evident. However, to support this conclusion on the achievability and viability of development, a separate viability assessment will be	achievable. Where necessary, this will be informed by further discussions with landowners and/or their representatives and any further necessary viability assessment. The site is also considered suitable for development subject to appropriate management of the physical, heritage and environmental constraints present (informed by input from relevant service areas and infrastructure providers) and where appropriate the outcome of a visual impact and landscape sensitivity assessment.  Furthermore the associated settlement offers a range of services and facilities suitable to meet the needs of potential						5				0		O
	WHT005		development is in line with policy. However, approximately 40% of the site is located within flood zone 2, therefore this part of the site would only be considered appropriate if it is considered necessary (through the sequential and/or exception test); the risk can be mitigated; and it will not increase risk elsewhere. The remainder of the site is considered suitable for development, subject to appropriate management of any physical, heritage and environmental constraints present. For instance the site is within 250m of a Wildlife Site, and so development is subject to an assessment shows a significant and unavoidable adverse effect, there will be a need to consider whether the social and economic benefits of development outweigh the harm. However, the site is considered suitable for development in relation to this matter, subject to acceptable safeguarding. The site is also within 30m of multiple Veteran Trees/ trees protected by a Tree Preservation Order. Development is subject to an assessment of impact on these protected trees in order to demonstrate how they can be safeguarded. However, the site is considered suitable for development in relation to this matter, subject to acceptable safeguarding. The site is within 300m of a Conservation Zone. Development is subject to an assessment of impact on the significance of the setting of this heritage asset. Where this shows that substantial harm or a total loss of significance is likely then development must meet a number of tests set out in national policy. If less than substantial harm is likely, then this should be weighed against the public benefits of development. However, the site is considered suitable for development.	The site was represented during the SAMDev Site Allocations process for a relevant use, and it is understood that it is owned by a willing landowner and/or developer; it is available to develop now; and there are no legal or ownership problems which could limit development. Therefore information gathered for the purposes of this study suggests that there is confidence in the site being available and will come forward for development.	developer and the landowner, within the constraints imposed by the market; planning policies; and any required infrastructure obligations. It is within this context that the NPPF defines a viable scheme as one that provides competitive returns to a willing landowner and developer.  Shropshire's geographical location and rural character make it a desirable place to live. Like many other Counties, Shropshire has a diverse housing market. However, despite this within Shropshire residential development is generally considered viable, unless there are site specific issues which impact upon any site is generally considered achievable and viable unless there are site specific issues evident. However, to support this conclusion on the achievability and viability of development, a separate viability assessment will be	to any further necessary viability assessment). The site is located within the development boundary, and so residential development is in line with policy. However, approximately 40% of the site is located within flood zone 2, therefore this part of the site would only be considered appropriate if it is considered necessary (through the sequential and/or exception test); the risk can be mitigated; and it will not increase risk elsewhere. The remainder of the site is considered suitable for development, subject to appropriate management of any physical, heritage and environmental constraints present (informed by input from relevant service areas and infrastructure providers); and the outcome of a visual impact and landscape sensitivity assessment. Furthermore the associated settlement offers a range of services and facilities suitable to meet the needs of potential						0				9		0



Appendix G. Affordable Housing Sites Seeking Homes England (HE) Funding

	Site Details				,	Years 1-5:	Forecastii	ng (as at 3	1/03/2018	8)	Years 6 - 8	3: Forecasti	ng (as at 31,	/03/2018)	Beyon	d Plan Period
Reference	Address	Net Dwellings	Net Completions	Net Outstanding	2018/19	2019/20	2020/21	2021/22	2022/23	Total	2023/24	2024/25	2025/26	Total	2026+	Total
Bishop's Castle	West Of Oak Meadow, Bishops Castle	24	0	24						24				0		0
West Gate	Westgate, Bridgnorth	8	0	8						8				0		0
Doddington	Adj Village Hall	14	0	14						14				0		0
Craven Arms	Land To The South Of Roman Downs, Craven Arms	10	0	10						10				0		0
Lacy Rd	Lacy Rd, Ludlow	2	0	2						2				0		0
St Marys St	6 St Marys St, Market Drayton	5	0	5						5				0		0
Mount Close	Mount Close, Pontsbury	18	0	18						18				0		0
Condover	North Of Condover, Condover	20	0	20						20				0		0
Whitchurch	Pauls Moss, Whitchurch	67	0	67						67				0		0
				168						168				0		0

## **Appendix H. Windfall Sites** Shropshire Council – Five Year Housing Land Supply Statement (2018)

Appendix H. Windfall Sites

Reference		Years 1-5	: Forecastin	ng (as at 31/	(03/2018)		Years 6 -	8: Forecasti	ng (as at 31/0	03/2018)
Reference	2018/19	2019/20	2020/21	2021/22	2022/23	Total	2023/24	2024/25	2025/26	Total
Windfall Allowance				299	299	598	299	299	299	897

## Appendix I. **Lapsed Permissions** Shropshire Council – Five Year Housing Land Supply Statement (2018)

## Appendix I. Lapsed Permissions

	Appendix I. Lapsed Permiss  Site Reference	510113	Δ	ssessment			Net		Years 1-	5· Forecas	ting (as at	31/03/201	7)	Years	6 - 9· For	ecasting (	as at 31/03/2017)	Beyond Plan Period
Reference	Address	Suitability	Availability	Achievability	Viability	Summary	Dwellings						-				2025/26 Total	2026+ Total
09/01500/FUL	Adj To Worfield Primary School, Worfield, Bridgnorth	Application previously approved on the site at appeal (09/01500/FUL). Site in ownership of an RSL.	The site is in the ownership of an RSL and there is known interest in bringing the site forward for development.		Subject to the development of a suitable and viable scheme, the development is achievable. Likely to come forward in the longer term.	Previously approved application for 14 dwellings. Known interest in developing the site. Likely in the longer term.	14	2017/10	2010/1	2013/120	2020/22		0	2021/23	2020/21	2021/23	14	0
13/02623/FUL	Bank House, High Street, Broseley, Shropshire, TF12	Application previously approved on the site (13/02623/FUL). Brownfield site within the settlement boundary.	Site is currently in use, however it has been represented through the Planning Application process. Site is considered deliverable in the medium to long term.	Subject to the development of a suitable and viable scheme, the development is achievable. Likely to come forward in the longer term.	Subject to the development of a suitable and viable scheme, the development is achievable. Likely to come forward in the longer term.	Application previously approved on the site (13/02623/FUL). Brownfield site within the settlement boundary.	6						0				6	0
10/01319/FUL	Land At 1 Pinkham, Cleobury Mortimer	Application previously approved on the site (10/01319/FUL)	Site is currently in use, however it has been represented through the Planning Application process. Site is considered deliverable in the medium to long term.	Site is considered achievable and likely to be delivered in the long term.	No major viability issues noted to date.	Application previously approved on the site (10/01319/FUL)	9						0				9	0
11/02801/OUT	Land at Wilton Lodge, Clun		Known interest in developing the site in the past. Likely in the longer term.	Subject to the development of a suitable and viable scheme, the development is achievable. Likely to come forward in the longer term.	Subject to the development of a suitable and viable scheme, the development is achievable. Likely to come forward in the longer term.	Previously approved application for 10 dwellings.	10						0				10	0
10/00968/FUL	Phoenix Garage, Great Hales Street, Market Drayton	Application previously approved on the site (10/00968/FUL). More recent application (13/01162/FUL) withdrawn in 2013, but Officer Report at the time recommenced approval. Brownfield site within the settlement boundary.		suitable and viable scheme, the	A detailed viability report has previously been undertaken which indicated that developer profit margins were marginal. In order to make the development viable, no affordable housing contribution was to be sought - however an overage clause would have been required which will allow for the provision of an affordable housing provision should the profit margins increase due to an increase in the housing market. It is felt that in these circumstances the development would have been viable.  As market conditions improve, the development will become increasigly viable.	Previously approved application for 14 dwellings. The site is likely to come forward in the longer term.	14						0				14	0
10/01264/FUL	The Stables, Prospect Road, Market Drayton	approved on the site (10/01264/FUL). Site within the settlement	Building Control Application submitted and an approved inspector has been appointed (12/02280/DOMFPC). Application may still be extant.	suitable and viable scheme, the		Previously approved application for 6 dwellings. Building Control Application submitted and an approved inspector has been appointed (12/02280/DOMFPC). Application may still be extant.	6						0				6	0

	ite Reference		A	ssessment			Net		Years 1-5	: Forecasting	(as at 31/	3/2017)		Years	6 - 9: For	ecasting (a	as at 31/03	/2017)	Beyond Pla	an Period
Reference	Address	Suitability	Availability	Achievability	Viability	Summary	Dwellings	2017/18	2018/19	2019/20 2	20/21 20	21/22	Total	2022/23	2023/24	2024/25	2025/26	Total	2026+	Total
10/04004/OUT	Land adjacent to St Marys Croft, Berrisford Road, Market Drayton	Application previously approved on the site (10/04004/OUT). Site located within the settlement boundary.	The site is an undeveloped parcel of land within the settlement boundary which has previously been used for grazing of cattle but is currently vacant. Subject to the the development of an appropriate and viable scheme, the site would be available.	Subject to the development of a suitable and viable scheme, the development is achievable. Likely to come forward in the longer term.	Subject to the development of a suitable and viable scheme, the development is achievable. Likely to come forward in the longer term.	Previously approved application for 6 dwellings. Subject to the development of a suitable and viable scheme, the development is achievable. Likely to come forward in the longer term.	6						0					6		0
11/00983/FUL	6 St Marys Street, Market Drayton	Application previously approved on the site (11/00983/FUL). Brownfield site within the settlement boundary.	Site was previously used by the Citizen Advice Bureau. The site is currently vacant. Known interest in developing the site in the past. Likely in the longer term.	Subject to the development of a suitable and viable scheme, the development is achievable. Likely to come forward in the longer term.	Subject to the development of a suitable and viable scheme, the development is achievable. Likely to come forward in the longer term.	Previously approved application for 5 dwellings. Subject to the development of a suitable and viable scheme, the development is achievable. Likely to come forward in the longer term.	5						0					5		0
11/03859/OUT	Coach Garage, Village Road, Childs Ercall, Market Drayton	Application previously approved on the site (11/03859/OUT). Subsequent application (16/01958/FUL) withdrawn due to concerns regarding viability. Site within the settlement boundary.	Known interest in developing the site in the past. Likely in the longer term.	Subject to the development of a suitable and viable scheme, the development is achievable. Likely to come forward in the longer term.	Subject to the development of a suitable and viable scheme, the development is achievable. Likely to come forward in the longer term.	Previously approved application for 5 dwellings. Known interest in developing the site in the past. Likely in the longer term.	5						0					5		0
13/03051/FUL		Application previously approved on the site (13/03051/FUL). Site located within the development boundary.		Subject to the development of a suitable and viable scheme, the development is achievable. Likely to come forward in the longer term.	Subject to the development of a suitable and viable scheme, the development is achievable. Likely to come forward in the longer term.	Previously approved application for 6 dwellings. Known interest in developing the site. Likely in the longer term.	6													
10/04555/FUL	Hall Farm, Lutwyche, Much Wenlock	Application previously approved on the site (10/04555/FUL). Development involves the conversion of existing barns.	Site currently used for agricultural purposes. Likely to be available in the longer term.	Subject to the development of a suitable and viable scheme, the development is achievable. Likely to come forward in the longer term.	Subject to the development of a suitable and viable scheme, the development is achievable. Likely to come forward in the longer term.	Previously approved application for 6 dwellings. Subject to the development of a suitable and viable scheme, the development is achievable. Likely to come forward in the longer term.	6						0					0		6
10/00540/OUT	Land Between 94A Willow Street and Oak Street, Oswestry	Application previously approved on the site (10/00540/OUT). Brownfield site located within the settlement boundary.	The site is currently occupied by a large metal corrugated shed that is used for retailing meat.  Known interest in developing the site in the past. Likely in the longer term.	Subject to the development of a suitable and viable scheme, the development is achievable. Likely to come forward in the longer term.	suitable and viable scheme, the	Previously approved application for 6 dwellings. Brownfield site located within the settlement boundary. Subject to the development of a suitable and viable scheme, the development is achievable. Likely to come forward in the longer term.	6						0					0		6
10/04143/OUT	Coldstore School Road	Brownfield site. Application previously approved on the site (10/04143/OUT)		Site is considered achievable and likely to be delivered in the medium to long term.	Brownfield site, but no major	Brownfield site. Application previously approved on the site (10/04143/OUT)	80						0	25	25	25	5	80		o
10/05548/OUT	Land Adjacent to Glen Havon, Dudelston Heath, Ellesmere	Application previously approved on the site (10/05548/OUT). Site within the settlement boundary.	Known interest in developing the site in the past. Likely in the longer term.	Subject to the development of a suitable and viable scheme, the development is achievable. Likely to come forward in the longer term.	Subject to the development of a suitable and viable scheme, the development is achievable. Likely to come forward in the longer term.	Previously approved application for 9 dwellings. Subject to the development of a suitable and viable scheme, the development is achievable. Likely to come forward in the longer term.	9						0					0		9

## Appendix I. Lapsed Permissions

11/01476/FUL Oa Shi	Dakshall Farm, Plealey, hrewsbury and at 1 Forge Way, Dorrington, Shrewsbury	''	Building Control Application submitted and an approved inspector has been appointed (12/02280/DOMFPC). Application may still be extant.  The site is currently in commercial use. However, the has been interest in	suitable and viable scheme, the	to come forward in the longer term.	Summary  Previously approved application for 5 dwellings. Subject to the development of a suitable and viable scheme, the development is achievable. Likely to come forward in the longer term.  Previously approved application	<b>Dwellings</b> 5	2017/18 2	2018/19	2019/20	2020/21 2	2021/22	Total 0	2022/23	2023/24	2024/25	2025/26	Total 5	2026+	Total 0
11/01476/FUL Shi	Dakshall Farm, Plealey, hrewsbury and at 1 Forge Way, Dorrington, Shrewsbury	approved on the site (11/01476/FUL). Barn conversion.  Application previously approved on the site (11/02325/FUL).	submitted and an approved inspector has been appointed (12/02280/DOMFPC). Application may still be extant.  The site is currently in commercial use. However, the has been interest in	suitable and viable scheme, the development is achievable. Likely to come forward in the longer term.	suitable and viable scheme, the development is achievable. Likely to come forward in the longer term.	for 5 dwellings. Subject to the development of a suitable and viable scheme, the development is achievable. Likely to come forward in the longer term.	5						0					5		0
	and at 1 Forge Way, Porrington, Shrewsbury	approved on the site (11/02325/FUL).	commercial use. However, the has been interest in	Subject to the development of a		Previously approved application													1	
			bringing the site forward for residential development in the past. Likely to come forward in the longer term.	suitable and viable scheme, the development is achievable. Likely to come forward in the longer term.	suitable and viable scheme, the development is achievable. Likely to come forward in the longer	for 5 dwellings. Subject to the development of a suitable and viable scheme, the development is achievable. Likely to come forward in the longer term.	5						0					0		5
<b>11/04258/OUT</b> Ch	and Adjacent to Riverdale, Church Street, Ruyton XI Towns, Shrewsbury	(11/04258/OUT). Planning Application 19/00560/OUT pending consideration on the site. Site within the settlement	Known interest in developing the site in the past. Planning Application 19/00560/OUT pending consideration on the site. Likely to come forward for development in the future.	Subject to the development of a suitable and viable scheme, the development is achievable. Likely to come forward in the medium term.	suitable and viable scheme, the development is achievable. Likely to come forward in the medium	Previously approved application for 6 dwellings. Planning Application 19/00560/OUT pending consideration on the site for up to 5 dwellings. Known interest in developing the site in the past. Likely in the medium term.	5						0					5		0
<b>11/03574/FUL</b> Up	Jeath House Fam, Stanton  Jpon Hine Heath,  Shrewshury	Application previously approved on the site (11/03574/FUL). Barn conversion scheme .	Known interest in developing	Subject to the development of a suitable and viable scheme, the development is achievable. Likely to come forward in the longer term.	to come forward in the longer	Previously approved application for 6 dwellings. Barn conversion scheme. Subject to the development of a suitable and viable scheme, the development is achievable. Likely to come forward in the longer term.	6						0					6		0