

JANET T. MILLS governor

STATE OF MAINE DEPARTMENT OF ECONOMIC AND COMMUNITY DEVELOPMENT



HEATHER JOHNSON COMMISSIONER

April 8, 2022

Thomas Hall Town Manager TOWN OF SCARBOROUGH 295 US Route One Scarborough, Maine 04070

RE: The Gateway at Scarborough- Haigis Parkway Municipal *Tax Increment Financing* (TIF) District and Development Program *Second Amendment* (AMD-2)

APPROVED

Dear Mr. Hall,

The Maine Department of Economic and Community Development (DECD) reviewed and <u>EFFECTIVE</u> <u>TODAY APPROVED</u> the application to amend the above-referenced Municipal TIF District and Development Program (Program). Based on the application, DECD notes/approves:

- a. District term of 30 years, ending June 30, 2033;
- b. Real property Increased Assessed Value (IAV) capture of 100%, effective July 1, 2022;

Per March 19, 2003 original designation and previous amendment approvals, DECD restates:

- a. District taxable Original Assessed Value of \$8,563,500, as of March 31, 2003 (April 1, 2002)—acreage 375.80;
- b. District revenues deposited/held in dedicated accounts and applied <u>ONLY</u> toward approved activities/projects due completion <u>BEFORE/BY JUNE 30, 2033</u>,
 - i) Project Cost accounts to reimburse The New England Expedition-Scarborough, LLC, for costs authorized by 30-A M.R.S.A. § 5225(1)(A) and DECD rules as amended from time to time <u>AND/OR</u> fund public activities/projects,
 - ii) Sinking Fund Account to retire associated public debt, if any;
- c. New England Expedition-Scarborough, LLC, reimbursement limited to incremental taxes from <u>NEW</u> actual value of up to \$825,000 annually, for a term that reaches the global cap of \$8,250,000, within the District term;
- d. <u>AFTER EXECUTION, TOWN MUST FORWARD A COPY</u> of any associated credit enhancement agreement and its amendment(s) or assignment(s) to DECD;
- e. TOWN may <u>NOT</u> negotiate/execute reimbursement agreements with any other company/developer, other than The New England Expedition-Scarborough, LLC, without due public process and future amendment;
- f. Any non-captured incremental property values resulting in General Fund revenue/deposits <u>MUST</u> be included/reported with Town equalized assessed value;
- g. Any future amendment <u>MUST</u> comply with 30-A M.R.S.A. §§ 5221-5235 and DECD rules;
- h. When District expires, or is terminated, <u>SCARBOROUGH MUST NOTIFY DECD IN WRITING</u>.

As further described in the Program, Town revenue allocation may facilitate funding for public costs and associated debt—if any. This funding <u>MUST</u> comply with already established Scarborough appropriation process—with activities/projects due completion <u>BEFORE/BY JUNE 30, 2033</u>. Please note, pursuant to 30-A M.R.S.A. § 5227(D), the Town shall annually return to the General Fund any tax increment revenues remaining in development program fund, in excess of those estimated to be required to

Page 1 of 2





JANET T. MILLS

HEATHER JOHNSON COMMISSIONER

satisfy payment of approved project costs, outlined in the Program, plus any related debt service. * DECD restates/approves public activities/projects costs listed below:

WITHIN DISTRICT $\boldsymbol{\Psi}$

- Sewer installation on Payne Road and along Haigis Parkway/ Wastewater pumping stations; Route 1-Oak Hill area interceptor sewer of a 15-inch interceptor sewer installation on northerly side of Route 1, including a new sewerage force main from Willowdale Road pumping station along Route 1 to a new interceptor sewer near Commerce Drive \$7,021,000;
- j. Water main installation along Haigis Parkway from existing water main on Payne Road to existing main near Scottow Hill Road \$500,000;
- k. Power & communications of conduits for underground power, telephone, and cable installation along Haigis Parkway from Payne Road to Scottow Hill Road \$1,375,000;
- I. Natural gas line installation along Haigis Parkway, from Payne Road to existing main in the Industrial Park \$475,000;

WITHIN MUNICIPALITY

m. SEDCO personnel and operational costs as it relates to the development, oversight, marketing, and business attraction efforts for this District's projects.

DECD notes <u>Scarborough</u> is obligated to verify proper statutory authorization for each project cost to be undertaken. DECD advises Town to plan for debt retirement to coincide with District term end of June 30, 2033.

Please contact Development Program Officer Tina Mullins with questions about this certification. The Department extends best wishes for the District's success.

Sincerely,

Heather Johnson Commissioner

cc: via e-mail only

Senator Anne Carney (SD-29)—130th Legislature Senator Stacy Brenner (SD-30)—130th Legislature Representative James A. Boyle (HD-27)—130th Legislature Representative Christopher James Caiazzo (HD-28)—130th Legislature Representative Sophia B. Warren (HD-29)—130th Legislature Peter Lacy, MRS Director Property Tax Division Nicholas Cloutier, Scarborough Assessor Shana Cook Mueller, Bernstein, Shur, Sawyer & Nelson, P.A.

* Please refer to 30-A M.R.S.A. § 5227(D) for further procedures related to managing excess tax increment revenues. Additional options include, by vote of Town council, to decrease the annual captured assessed value, or formally amend Program to add allowable projects costs.

EXCLUDING FOLLOWING COSTS/FUNDING:

Ψ Private residential distribution line(s)

MTIF: Application Synopsis for Commissioner Consideration

ſ	UNICIPALITY	Scarborou	gh 🗌		CO	UNTY	Cum	berla	nd	TEF	RM 2	5 30
DI	STRICT NAME	The Gatew	ay at S	carborougl	n- Haigis	Park	way					
ORI	GINAL DISTRIC	CT (OD): Y/N	N	AMENDED: Y	/N '	Y			#	AMD	2	
D0\		MPT: Y/N	N	TRANSIT -OR	IENTED DIST	RICT:	Y/N	N	PAPER MIL	L EXEM	PT: Y/N	N
APF	BASIS ext	adopt/design end term to l vn approved	oy 5 yea	irs, to total	-				municipa	l projec	ts, ar	ıd to
HISTORY	Haigis Parkv Expedition (Assessor co approved D [6/3/2003] telecommun private devo] AMD-1: Dis way," extend (NEX) Gatewa rrected/adjust ecember 20, OD: To provinication facili elopment of 0 988,850. No 0	District ay to su sted Dis 2006. ide publ ties in a commer	term by 5 y pport its con trict OAV & ic infrastruc n area of Pa cial and indu	/ears, and nstruction/ acreage to ture: sewe nyne Road ustrial proj	to au finan o mat er, wa and t jects.	uthori cing ch Di ater, e he Ha 20-y	ize a C costs strict electri aigis F rear te	CEA with N related to footprint. city, natur Parkway to erm. Acrea	lew Eng its Dist Town A ral gas allow age of 3	aland rict p MD-1 and for th	rojec
RP CAPTURE	AMD-1: One Town will re OD, page 9 will generat amount, to §5231 and earnings on	0%, effective ce the munici- etain 50% of Section IV (I ce tax increm (a) satisfy al the Financial the Financial the amount, spected to av	pal deb the IAV 3): Each ent reve I annual Plan of , to satis	t service is p year the To nues in an a debt servic this Prograr sfy all other	own shall r amount su e on bond n; and (b) annual pro	retain Ifficie s and an a oject	as C nt, to note mour	AV tha gethe s issu	at percent r with any ed under icient, tog	age of earnin 30-A M ether w	IAV tl gs on .R.S./ /ith a	hat the A. ny
TER	M DATES STA	RT: July 1, 20)03- Jun	e 30, 2004 (FY 2004)	- NID.	,		7 June 30 2- June 30		-	

ENTITY The New England Expedition-Scarborough, LLC, owned by Feldco Scarborough, LLC ADDRESS 220 Elm Street, Suite 104, New Canaan, CT 06840 A 396,600 square foot development on 84.11 acres within the District to consist of 2 sections: 1. The first called The Gateway Shoppes at Scarborough, featuring 130,000 square feet Cabela's Superstore, as well as 48,000 square feet of in-line retail stores, a full-service, 4,000 square foot ECT bank facility and a 6,000 square foot family-style, sit-down restaurant; and 2. The second called Gateway Square at Scarborough, featuring a 200 room, four story hotel, 3 x PROJ 20,000 square feet office buildings, a full-service 4,000 square foot bank facility, 20,000 square foot of in-line retail stores, 2 free-standing 6,000 square foot family-style restaurants, and a fullservice 33,000 square foot banguet and catering facility. Total project located on Tax Map 40, Lots 5-9, 11A, 13, 14 and 27. **NEW INVSTMNT** \$74,000,000 FT JOBS NEW 60 50 120 395 **AVG WAGE/YR** \$75,000 \$60,000 \$40,000 **NEW PAYROLL** \$31,850,000 \$40,000

MTIF: Application Synopsis for Commissioner Consideration

#NEW JOBS	800	FT JOBS NEW	75	100	FT JOBS RETAINED	n/app
AVGE WAGE	\$39,812.50	AVG WAGE/YR	\$30,000	\$15,000	AVG WAGE/YR	n/app

Company (CO); Developer (DEV)

■ STATUTORY REQUIREMENTS

 WITHIN ACREAGE CAP?
 OD: 365 [3/31/2003] AMD-1*: 375.80
 Y
 MUNICIPAL BONDS ISSUED? Y/N/MAY
 Y

 ON SUITABLE PROPERTY?
 Y
 TAX SHIFTS CALCULATED?
 Y

 OAV CERTIFIED?
 OD: \$5,988,850 AMD-1*: \$8,563,500
 Y
 PUBLIC NOTICE AND HEARING?
 Y

 WITHIN VALUE CAP?
 Y
 PASSED BY MAJORITY VOTE? 7/0
 Y

Downtown; Transit-Oriented Development; Community Wind Power; Single Taxpayer/High Valuation exemptions may apply (EX*). *A correction by the Assessor to proper acreage & OAV for the District footprint.

PLANNED REVENUE DISTRIBUTION

1	то о	GENERAL FUND (NON- TIF)?	\$3,793,559 \$516,958	Actual for FY Projected for	r FY 2007-2019			
	FC	OR MUNICIPAL DEBT?	AMD-1: \$15,698,531	IF AMD, AN	Y BONDS TO DATE? A	MD-1: \$15,698,53	1	
FOF	r Cf	REDIT ENHANCEMENT AGREEMENT?		7,702,811)	OMNIBUS DISTRICT	N TIF POLICY		
AMD-1: New England Expedition for a 10- year term, capped at a total of \$8,250,00 Payments as follows, beginning with the first fiscal year after the April 1, 2008 asset date on which the Current Project values is \$55,000,000 or more, in each FY an am IAV equal to: the lesser of (i) \$825,000, or (ii) all (100%) of the Tax Increment Re Term FY 2009-2018. [6/26/2008] CEA amended to remove valuation threshold of \$55,000,000 [3/18/2009]: CEA amended to remove 10-year term. CEA ends when the capped a reimbursed, or FY 2028, which ever one comes first.								
FO	R B	ONA-FIDE ECONOMIC DEVELOPMENT?		-	′ 2004-2022 r FY 2023-2028			
PUBLIC PROJECTS/COSTS	[\$9,371,000] (T1) Sewer installation on Payne Road and along Haigis Parkway/Wastewater pumping stations/Route 1-Oak							
			DSTS/FUNDING FOR: I distribution line(s)/benefit		rs ver TIF Term (OTT); §52:		<u> </u>	

MTIF: Application Synopsis for Commissioner Consideration

STAFF RECOMMENDATION

DEVELOPMENT PROGRAM OFFICER (DPO) REVIEWED APPLICATION AND OFFERS THIS OPINION:	Recommend approval to the best of my knowledge; no concerns.		
DPO RECOMMENDS COMMISSIONER APPROVAL? Y/N/OTHER	Y	Τ.М.	4/8/2022
APPLICATION RECEIPT DATE	1/28/2022	CHECK AFTER DATA ENTRY	

Form revised 5/14/2020



Bernstein, Shur, Sawyer & Nelson, P.A. 100 Middle Street PO Box 9729 Portland, ME 04104-5029

т (207) 774 - 1200 г (207) 774 - 1127

Shana Cook Mueller (207) 228-7134 direct smueller@bernsteinshur.com

Sent via FedEx Tracking No.: 7758 8825 0306

January 27, 2022

Tina M. Mullins Department of Economic and Community Development 111 Sewall Street Burton Cross Building, 3rd Floor Augusta, ME 04330

Re: Second Amendment to The Gateway at Scarborough – Haigis Parkway Municipal Development and Tax Increment Financing District Town of Scarborough

Dear Tina:


Enclosed with this letter please find the application for the <u>Second Amendment to The</u> <u>Gateway at Scarborough – Haigis Parkway Municipal Development and Tax Increment</u> <u>Financing District</u> as approved by the Town of Scarborough on January 19, 2022.

As always, thank you for your assistance in this regard. If you have any questions or concerns, please do not hesitate to contact me at any time.

Sincerely, Jun & Mul Shana Cook Mueller

Enclosures cc: Thomas Hall, Town Manager





January 20, 2022

Heather Johnson, Commissioner Maine Department of Economic and Community Development State House Station 59 Burton Cross Building, 3rd Floor Augusta ME 04333

Re: Second Amendment to The Gateway at Scarborough – Haigis Parkway Municipal Development Tax Increment Financing District Development Program

Dear Commissioner Johnson,

On behalf of the Town of Scarborough, I am submitting the application for the <u>Second Amendment to</u> <u>The Gateway at Scarborough – Haigis Parkway Municipal Development Tax Increment Financing</u> <u>District Development Program</u> approved by the Town of Scarborough on January 19, 2022.

With this letter, I certify that all information contained in this application is true and correct to the best of my knowledge.

Sincerely,

f. Hall Thomas Hall.

Town Manager

ECONOMIC DEVELOPMENT TOWN OF SCARBOROUGH, MAINE

An Application for a Municipal Development and Tax Increment Financing District

SECOND AMENDMENT TO THE GATEWAY AT SCARBOROUGH – HAIGIS PARKWAY MUNICIPAL DEVELOPMENT AND TAX INCREMENT FINANCING DISTRICT DEVELOPMENT PROGRAM

Approved by: TOWN OF SCARBOROUGH January 19, 2022

Presented to:

Maine Department of Economic and Community Development

TABLE OF CONTENTS

Page 1

I. Introduction	1
A. Summary of the Second Amendment to The Gateway at Scarborough – Haigis Pa	arkway
TIF District Development Program	1
B. The Existing District and Development Program	
II. Development Program Second Amendment Narrative	2
A. Duration of the Development Program	
B. Financial Plan	
III. Approval Process for Second Amendment	2
A. Notice of Public Hearing	
B. Minutes of Public Hearing	
C. Authorizing Votes	
IV. State of Maine Department of Economic and Community Development Forms	3
A. Application Cover Sheet & Employment Goals form	3
B. Statutory Requirements & Threshold form	

EXHIBITS:

EVIIDIT A	EIDET AMENIDED AND DESTATED DISTRICT AND
EAHIBIT A	FIRST AMENDED AND RESTATED DISTRICT AND
	DEVELOPMENT PROGRAM MATERIALS
EXHIBIT B	ESTIMATED INCREASED ASSESSED VALUES FOR DISTRICT &
	ESTIMATED TAX SHIFT BENEFITS
EXHIBIT C	NOTICE OF PUBLIC HEARING
EXHIBIT D	CERTIFIED COPY OF THE PUBLIC HEARING MINUTES
EXHIBIT E	TOWN COUNCIL ORDER
EXHIBIT F	DECD APPLICATION COVER SHEET
EXHIBIT G	DECD STATUTORY REQUIREMENTS AND THRESHOLDS FORM

I. Introduction

A. Summary of the Second Amendment to The Gateway at Scarborough – Haigis Parkway TIF Development Program

The Town of Scarborough (the "<u>Town</u>") seeks its second amendment ("<u>Second</u> <u>Amendment</u>") to The Gateway at Scarborough – Haigis Parkway Tax Increment Financing ("<u>TIF</u>") District ("<u>District</u>") Development Program ("<u>Development Program</u>"), attached hereto as <u>Exhibit A</u> (the "<u>First Amended and Restated Development Program</u>"). This Second Amendment adopts, designates and confirms that going forward the Town will capture 100% of the increased assessed value as captured assessed value and use all TIF revenues for municipal project costs, other than those obligated to be paid under a 2008 credit enhancement agreement with New England Expedition – Scarborough, LLC. Also, the Town will extend the term of the District to the full maximum term of 30 years through the end of Fiscal Year 2032-2033, or June 30, 2033.

Through this Second Amendment, the Town intends to further encourage and facilitate economic development within the District and in the Town at large. To the extent this Second Amendment does not address provisions of the First Amended and Restated Development Program, such previously approved document remains in full force and effect. Please note that the First Amended and Restated Development Program for the District is attached as <u>Exhibit A</u>.

This Second Amendment is structured and proposed pursuant to Chapter 206 of Title 30-A of the Maine Revised Statutes, as amended (the "<u>TIF Statute</u>").

B. The Existing District and Development Program

In March 2003 the Town designated the Haigis Parkway Municipal Development and Tax Increment Financing District and adopted the Development Program for the District. The Department of Economic and Community Development ("<u>DECD</u>") approved the District and the Development Program in June 2003. The Town created the District in order to provide public infrastructure in the area of Payne Road and Haigis Parkway to allow for private development of commercial and industrial projects. The original term of the District was twenty (20) years. The acreage of the District was 365 acres and the original assessed value was \$5,988,850.

In December 2006, the Town approved an amendment to the District and its Development Program. DECD approved the First Amended and Restated District and the First Amended and Restated Development Program in February 2007. The purpose of this first amendment was to change the name of the District to The Gateway at Scarborough – Haigis Parkway TIF, increase the term of the District by five years, totaling 25 years, and to authorize funding construction and/or financing costs of the New England Gateway Expedition project through a credit enhancement agreement with the developer of such project, New England Expedition – Scarborough, LLC. The developer is entitled to receive a capped annual payment through Fiscal Year 2028 up to a total maximum cap, currently projected to be reached during the 2022-2023 Fiscal Year. The Town Assessor prepared acreage and original assessed value (\$\$5,988,850). The acreage was increased to 375.80 acres from the initial 365 acres.

II. Development Program Second Amendment Narrative

A. Duration of Development Program

The Town is extending the term of the District by another five (5) years bringing the total District term to thirty (30) years. The amended District will terminate on June 30, 2033.

B. Financial Plan

Beginning at the start of Fiscal Year 2022-2023, the Town will "capture" one hundred percent (100%) of the assessed value above the original assessed value on District property. Real property taxes collected on that captured assessed value will create "TIF Revenues."

Attached as <u>Exhibit B</u> is a table showing the estimated increased assessed value for the District for each year of the future and extension years of the District, as well as the portion of the increased assessed value expected to be applied to the remaining obligations under the existing credit enhancement agreement, the Town's Project Cost Subaccount of the District's Development Program Fund. In addition, <u>Exhibit B</u> also includes a table showing the estimated tax shift benefits for the future and extension years of the District.

III. Approval Process for Second Amendment

A. Notice of Public Hearing

Attached as <u>Exhibit C</u> is a copy of the Notice of Public Hearing published in the Portland Press Herald, a newspaper of general circulation in the Town, a date at least ten (10) days prior to the public hearing on the First Amendment. The public hearing on the Second Amendment was held on January 19, 2022, in accordance with the requirements of 30-A M.R.S.A. § 5226(1).

B. Minutes of Public Hearing

Attached as <u>Exhibit D</u>, is a certified copy of the minutes of the public hearing held on January 19, 2022, at which time the proposed First Amendment was discussed by the public.

C. Authorizing Votes

Attached as $\underline{\text{Exhibit E}}$ is an attested copy of the Town of Scarborough Council Order, which was approved by the Town Council at a Town Council meeting duly called and held on January 19, 2022, approving the First Amendment to the Development Program.

IV. Maine Department of Economic and Community Development Forms

A. Application Cover & Employment Goals form

Attached as Exhibit F is a completed application cover sheet & employment goals form for the First Amendment.

B. Statutory Requirements & Thresholds form

Attached as <u>Exhibit G</u>, is a completed statutory requirements and thresholds form for the First Amendment.

Exhibit A

(First Amended and Restated District and Development Program Materials)

EXHIBIT A File Copy EXP. 6 - 2 - 2528



JOHN ELIAS BALDACCI

GOVERNOR

STATE OF MAINE DEPARTMENT OF ECONOMIC AND COMMUNITY DEVELOPMENT 59 STATE HOUSE STATION AUGUSTA, MAINE 04333-0059



JOHN RICHARDSON

February 23, 2007

Ronald W. Owens Town Manager Town of Scarborough PO Box 360 Scarborough, ME 04070-0360

Dear Mr. Swens: ROn!

The Maine Department of Economic and Community Development ("the department") has reviewed and approved the Town of Scarborough's designation of the first amendment to the previously approved Haigis Parkway Municipal Development & Tax Increment Financing District ("the district"). The district's original approval letter is dated June 3, 2003, and is for a period of twenty (20) years.

Based on the Town of Scarborough's amended and restated application, the department notes and approves the following: the district name is changed to The Gateway at Scarborough - Haigis Parkway Municipal Development & Tax Increment Financing District, the district term is extended by five years totaling twenty-five (25) years through and including the Town's fiscal year 2028, and approved project costs shall include a portion of the construction or financing costs of the New England Expedition (NEX) Gateway project, as set forth in the amended and restated application, subject to the following: CEA reimbursement of retained tax increment revenues for the NEX Gateway project pursuant to a credit enhancement agreement shall not exceed \$8,250,000, and all other corrective and conforming changes within the amended and restated development program.



FAX: (207) 287-2861

Ronald W. Owens February 23, 2007

Page 2

All other material aspects of the original Haigis Parkway TIF proposal not specifically amended, including its development program, its financial plan and the department's approval letter dated June 3, 2003, remain in effect.

Approval remains subject to the following provision: should any business in this district receive TIF payments that exceed \$10,000 in a calendar year, it must submit an annual written report no later than August 1st of the following year, in accordance with 5 MRSA §13070-J(3).

If you have questions regarding this approval, or the applicability of the economic development incentive reporting requirements, please do not hesitate to contact Daniel Stevenson at 624-7415.

Sincerely,

John Richardson

John Richardson Commissioner

CC:

Jerome Gerard, Acting State Tax Assessor David Ledew, Director of Property Tax F. Paul Frinsko, Esq. James M. Saffian, Esq.

TIF: DISTRICT SYNOPSIS FOR COMMISSIONER'S CONSIDERATION

District Data

Municipality:	Scarbor	ough		County: C	Cumbe	erland	Term:	25
District Name:	H	aigis P	arkw	vay - The C	Satew	ay		
Company Name	and Ad	dress:	Feld	doco Scarb	oroug	h, LLC		
Original District:	Y/N	N	0	Amended:	Y/N	Yes	#	1
Downtown Exclusion: Y/	N No	Paper N	fill Exclu	usion: Y/N	No	Pine Tree Z Y/N	one Exclusion:	N

Project Description: The proposed amended and restated application changes the district name to The Gateway at Scarborough – Haigis Parkway TIF, increases the term of the district by five years totaling 25 years, and establishes a credit enhancement agreement with the developer, Feldco Scarborough, LLC up to a maximum of \$8,250,000.

The town assessor prepared acreage and OAV adjustments establishing a higher OAV (\$8,563,500) from the initial OAV (\$5,988,850) contained within the original application. The development program and financial plan reflects these changes.

Job Goals

Full Time Jobs Created:	1,000	Average Annual Wage:	\$15,000- 75,000
Full Time Jobs Retained:	N/A	Average Annual Wage:	N/A

Statutory Requirements

Acreage Limit Met?	Yes	Value Limit Met?	Yes
Municipal Bonds Issued?	Yes	Five Year Limit in Effect?	Yes
Below County Debt Cap?	Yes	On Suitable Property?	Yes
OAV Certified?	Yes	Tax Shifts Calculated?	Yes
Public Notice & Hearing?	Yes	Passed by Majority Vote?	Yes

Planned Revenue Distribution

To General Fund (non-TIF)?	\$
For Municipal Debt?	\$ 15,698,531
For Credit Enhancement Agreement?	\$ 8,250,000
Reimbursement Schedule:	
For Bona-Fide Economic Development?	\$ 166,563 (a portion)
Brief description of municipal activities/projects	planned and associated costs:
Pay bond debt for public infrastructure & Pay p	portion of personnel costs at SEDCO

Date Received:

Date Approval Letter Prepared:

2123/07

TIF: DISTRICT SYNOPSIS FOR COMMISSIONER'S CONSIDERATION

Staff Recommendation

The **Program Manager** has reviewed the municipal TIF application and provides this advice to assist the Commissioner: Approve as submitted.

Recommend Commissioner Approval?	Yes	Initials: DBS
----------------------------------	-----	---------------

-	T 1 1	
Data	Received:	
Date	Receiveu.	
- nec	recent out	



January 30, 2007

John Richardson, Commissioner Maine Department of Economic and Community Development State House Station 59 Augusta, ME 04333-0059

> Re: The Gateway at Scarborough-Haigis Parkway, Maine Municipal Development and Tax Increment Financing District Application (Amended and Restated)

Dear Commissioner Richardson:

On behalf of the Town of Scarborough, Maine, I am pleased to enclose for your review and approval pursuant to the provisions of 30-A M.R.S.A. Section 5226(2), the following documents relating to The Gateway at Scarborough-Haigis Parkway, Maine Municipal Development and Tax Increment Financing District Application (Amended and Restated) as approved by the Town at a Town Meeting held on December 20, 2006:

- 1. Application Cover Sheet
- 2. Development Program with Supporting Exhibits A through J.

We look forward to your response and should you or your staff have any questions, please contact me at your convenience.

Very truly

yours

Ronald W. Owens, Scarborough Town Manager

cc: F. Paul Frinsko, Esq. Harvey Rosenfeld Barry Feldman James M. Saffian, Esq.

Department of Economic and Community Development

MUNICIPAL TAX INCREMENT

APPLICATION COVER SHEET

A. General Information

- 1. Municipality Name: Town of Scarborough
- 2. Address: P.O. Box 360, Scarborough, ME 04070-0360
- 3. Telephone: (207) 730-4000 Fax: (207) 730-4033 Email: ROwens@ci.scarborough.me.us
- 4. Project Contact Person: Mr. Ronald W. Owens Date:
- 5. Business Name: The New England Expedition Scarborough, LLC
- 6. Address: 220 Elm Street, Suite 104, New Canaan, CT 06840
- 7. Telephone: (203) 966-9933 Fax: (203) 966-1434 Email: feldco@optonline.net
- 8. Principal Place of Business: 220 Elm Street, Suite 104, New Canaan, CT 06840
- 9. Company Structure (e.g. Corporation, sub-chapter @, etc.): limited liability company
- 10. Place of Incorporation: Maine
- 11. Names of Officers. Barry Feldman and Gene Beaudoin, members of Feldco Scarborough, LLC
- 12. Principal Owner(s) Name and Address: Feldco Scarborough, LLC is the sole member, 220 Elm Street, Suite 104, New Canaan, CT 06840
- 13. Project Contact Person: Barry E. Feldman
- **B. Disclosure** (attach separate sheets if necessary)
- 14. Check the public purpose (any that apply) that will be served by the business through the use of the TIF incentive.
 ☑ job creation □job retention ☑ capital investment □training investment

Atax base improvement Dublic facilities improvement other:_

- 15. Check the specific use (any that apply) to which the TIF revenues will be put:
 □real estate purchase □machinery & equipment purchase □training costs ☑debt reduction □other:
- 16. List the company's goals for the number, type and wage levels of jobs to be created or retained as a result of the TIF revenues received (*please use next page*).
- 17. Does the business anticipate receiving more than \$10,000 in TIF revenues in any calendar year during the term of the TIF development program? Yes ☑ No □ (If so, please review example of annual report at back of manual).

EMPLOYMENT GOALS

Occupational Cluster*	Full-time	Part-time	Wage Level
1. Executive, Administrative & Managerial	60		\$75,000
2. Professional Specialty	50		\$60,000
3. Technicians & Related Support	120		\$40,000
4. Marketing & Sales	395		\$40,000
5. Administrative Support, including Clerical	75		\$30,000
6. Service	100		\$15,000
7. Agriculture, Forestry & Fishing			\$
8. Mechanics, Installers & Repairers			\$
9. Construction Trades & Extractive			\$
10. Production			\$
11. Transportation & Material Moving			\$
12. Handlers, Equip. Cleaners, Helpers & Lab'rs			\$

A. Job Creation Goals (Attributable to Approval of TIF District

B. Job Retention Goals (Attributable to Approval of TIF District

Occupational Cluster*	Full-time	Part-time	Wage Level
1. Executive, Administrative & Managerial			\$
2. Professional Specialty			\$
3. Technicians & Related Support			\$
4. Marketing & Sales			\$
5. Administrative Support, including Clerical			\$
6. Service			\$
7. Agriculture, Forestry & Fishing			\$
8. Mechanics, Installers & Repairers			\$
9. Construction Trades & Extractive			\$
10. Production			\$
11. Transportation & Material Moving			\$
12. Handlers, Equip. Cleaners, Helpers & Lab'rs			\$
*Please use the Occupational Cluster	descriptions on th	ne next page to comple	ete this form.

INSTRUCTIONS

A. Job Creation Goals. Please list the number, type and wage level of jobs <u>created</u> as a result of the economic development incentive. NOTE: For this form, "*full-time*" employment means 30 hours or more; "*part-time*" employment means less than 30 hours. "*Wage level*" means the average annual wage paid for jobs created within an occupational cluster, e.g. either their annual salary, or their hourly wage times their annual hours. Also, "*type*" means "*occupational cluster*" which refers to the 12 categories defined below. Please include the number of your employees (both full-time and part-time) working within the category that most closely reflects their job duties.

B. Job Retention Goals. Please list the number, type and wage level of jobs <u>retained</u> as a result of the economic development incentive. Part B should be completed using same definitions in Part A.

OCCUPATIONAL CLUSTERS

(for use in completing Parts A & B above)

- 1. *Executive, administrative and managerial.* Workers in executive, administrative and managerial occupations establish policies, make plans, determine staffing requirements, and direct the activities of businesses and other organizations. Workers in management support occupations, such as accountant and auditor or underwriter, provide technical assistance to managers.
- Professional specialty. This group includes engineers; architects and surveyors; computer, mathematical, and operations research occupations; life, physical, and social scientists; lawyers and judges; social, recreational, and religious workers; teachers, librarians, and counselors; health diagnosing, assessment, and treating occupations; and communications, visual arts, and performing arts occupations.
- 3. *Technicians and related support.* This group includes health technologists and technicians, engineering and science technicians, computer programmers, tool programmers, aircraft pilots, air traffic controllers, paralegals, broadcast technicians, and library technicians.
- 4. *Marketing and sales.* Workers in this group sell goods and services, purchase commodities and property resale, and stimulate consumer interest.
- 5. *Administrative support, including clerical.* Workers in this group prepare and record memos, letters, and reports; collect accounts; gather and distribute information; operate office machines; and handle other administrative tasks.
- 6. *Service.* This group includes a wide range of workers in protective, food and beverage preparation, health, personal, private household, and cleaning and building services.
- 7. *Agriculture, forestry and fishing.* Workers in these occupations cultivate plants, breed and raise animals, and catch fish.
- 8. *Mechanics, installers, and repairers.* Workers in this group adjust, maintain, and repair automobiles, industrial equipment, computers, and many other types of machinery.
- 9. Construction trades and extractive. Workers in this group construct, alter, and maintain buildings and other structures or operate drilling and mining equipment.
- **10.** *Production.* These workers set up, adjust, operate, and tend machinery and/or use handtools and hand-held power tools to make goods and assemble products.
- 11. *Transportation and material moving.* Workers in this group operate the equipment used to move people and materials.
- 12. *Handlers, equipment cleaners, helpers, and laborers.* Workers in these occupations assist skilled workers and perform routine tasks.

The Gateway at Scarborough

Haigis Parkway Municipal Development & Tax Increment Financing District

Application (Amended and Restated)

Prepared by:

The Scarborough Economic Development Corporation (SEDCO) 7 Oak Hill Terrace – Post Office Box 550 Scarborough, Maine 04070-0550

Originally adopted: April 8, 2003 Amended and restated: December 20, 2006

TABLE OF CONTENTS

DEVELOPMENT PROGRAM NARRATIVE	1
Introduction	1
DEVELOPMENT PROGRAM	2
The Municipal Project	
Haigis Parkway Utility Project Summary	
The NEX Gateway Project	
The Development Program	4
Statement of Means and Objectives	
Municipal Use of TIF Revenues	6
Description of Improvements to the Public Infrastructure	6
Uses of Private Property	6
Environmental Controls	6
Operation of the District	7
Other Considerations	7
PHYSICAL DESCRIPTION	7
Lot Information	7
FINANCIAL PLAN	9
Costs and Sources of Revenue	9
Table 1	9
Development Program Fund	
Financing Plan	
Financial Data	
TAX SHIFTS	

Exhibits

Exhibit A (Replacement) – TIF Projections Exhibit B – Debt Service Schedule

Exhibit C – Tax Shift Methodology

Exhibit C - Tax Shift Methodology

Exhibit D (Replacement) - Certificate of Assessor

Exhibit E - Plan Showing District

Exhibit F – Plan Showing General Location

Exhibit G-1 - Notice of Public Hearing - Original Adoption

Exhibit G-2 - Notice of Public Hearing - Amendment

Exhibit H-1 - Minutes of Public Hearing - Original Adoption

Exhibit H-2 - Minutes of Public Hearing - Amendment

Exhibit I - Haigis Parkway Project Locus

Exhibit J - Cumberland County TIF Bonds

{W0618889.5}

I. DEVELOPMENT PROGRAM NARRATIVE

Introduction

The Town of Scarborough, Maine is one of the fastest growing residential communities in Maine. Scarborough has become a magnet for residential development partly due to its unique location just to the south of Portland. As industrial and commercial development in the Greater Portland area began to grow in the early to middle 1980's, many families located in Scarborough. This unprecedented demand for improvements to the educational, municipal and recreation services was clearly recognized in 1985 and Scarborough became particularly aggressive in its economic development efforts. This effort continues today and Scarborough is now home to approximately 900 business.

Scarborough is a community covering some 54 square miles. It is bisected south to north by the Maine Turnpike. The majority of the land west of the Turnpike is residentially zoned and is not served by public infrastructure. Nonetheless, this area is seeing unprecedented residential growth. The area east of the turnpike is a mixture of residential, commercial, and industrial property. Scarborough also has the largest salt-water marsh system in the State, miles of saltwater frontage, extensive wetlands and open space that contributes to the quality of life in this community.

As residential development continues to grow, it becomes necessary for the Town to broaden its tax base in order to meet the needs of its residents. Education, public safety, public works and recreation services are continually pressed by this growth. Scarborough has attempted to meet this challenge by continuing to develop strategies for industrial and commercial development. Scarborough has utilized Tax Increment Financing ("TIF") in the past to develop the catalysts necessary to achieve its goals. Scarborough currently has three TIF districts: The Town Center, Eight Corners, and Enterprise Business Park Municipal Financing District. The three districts were created to fund the development of public infrastructure to allow the development of industrial and commercial endeavors.

Several years ago a joint project of the Maine Turnpike Authority and the State of Maine resulted in the construction of Maine Turnpike Exit 6 and the Haigis Parkway. The long awaited exit replaced a privately owned, seasonal exit and directed traffic to the Payne Road in Scarborough. The Haigis Parkway, a limited access state highway connects the Payne Road and U.S. Route One. The Parkway runs through and opened up a vast stretch of undeveloped land. Realizing the development potential, both residential and commercial of this property, the Town directed the Town staff in conjunction with the Scarborough Economic Development Corporation ("SEDCO") to study and make recommendations for the highest and best utilization of this area. Based on this research, the Scarborough Town Council determined that the highest and best use for the property would be of a commercial nature. Of concern to the Council was that the area contained fragile and valuable natural resources that should be protected and accessible. In addition, it was realized that this area would become the "gateway" to Scarborough and steps would have to be taken to insure that development would be of high quality. To this end,

the Council approved a rezoning of this area and a creation of a new district and overly to accomplish that goal. The zoning requirements have been continually upgraded.

This application will propose the development of a new TIF district, to be known as The Gateway at Scarborough - Haigis Parkway Municipal Development and Tax Increment Financing District (the "District"). The District will provide tax increment revenues to fund the Municipal Projects described in Section II.A and II.B below, including but not limited to public infrastructure; sewer, water, electricity, natural gas and telecommunication facilities in an area of Payne Road and the Haigis Parkway to allow for the private development of commercial and industrial projects. Tax increment revenues will also be used to finance a portion of the costs of the NEX Gateway Project described in Section II.C below.

II. DEVELOPMENT PROGRAM

A. The Municipal Project

The Town of Scarborough is proposing to develop infrastructure on a portion of Payne Road and the Haigis Parkway in order to promote private commercial development on properties adjacent to these two thorough fares (the "Municipal Project"). The Municipal Project will include the installation of electric, water, telephone, sanitary sewer, natural gas, and any necessary upgrades to the existing infrastructure systems to facilitate the new construction. The completion of the Municipal Project and the anticipated commercial and industrial development will:

- Provide sites for high quality commercial and industrial projects;
- Develop extensive high quality job opportunities;
- Strengthen and diversify the tax base of the community;
- Increase property tax revenue; and
- Create minimal demand for local services.

The Gateway at Scarborough - Haigis Parkway Municipal Development and Tax Increment Financing District will serve not only the interests of the Town of Scarborough and the business endeavors that locate here but will also greatly benefit the Greater Portland region and the State of Maine by providing an environment conducive to biotech, high-tech and professional office development that will foster a more diverse economy.

The Municipal Project will be financed pursuant to Maine Statute 30-A M.R.S.A.§5257 (repealed and replaced as 30-A M.R.S.A §5231), which allows the municipality to authorize, issue and sell bonds. In addition, pursuant to 30-A M.R.S.A.§5255 (repealed and replaced by 30-A M.R.S.A §5228) the Town will establish a development assessment upon the lots and property within the District.

B. Haigis Parkway Utility Project Summary

The Municipal Project involves the installation of sewer, water, power, gas and telecommunications utilities along the Haigis Parkway, running from Payne Road to Route 1; new sewers along a portion of Route 1, from Haigis Parkway to Willowdale Road; a replacement sewer interceptor from Route 1 to Scarborough Sanitary District's (the "Sanitary District") pumping station #4, and a new sewer along a short stretch of Payne Road, North and South of the Haigis Parkway intersection. Also included in the Municipal Project is a new wastewater pumping station, two replacement-pumping stations and the upgrade/expansion of another pumping station.

All of this sewer infrastructure work is necessary to convey the expected wastewater flows generated from the Haigis Parkway Zone to the Sanitary District's wastewater treatment facility.

Haigis Parkway Utility Installation

A list of the specific utilities to be installed a part of the Project follow:

Sewers- 2,600 feet of sewer will be installed on Payne Road, (the "Payne Road Sewer"), and along the entire length of the Haigis Parkway (the "Haigis Parkway Sewer"). The Payne Road Sewer will serve an area 800 ft to the north and 1,800 ft to the south of the Haigis Parkway/Payne Road intersection. This area is all within the Haigis Parkway Zone. The Haigis Parkway Sewer will service all property abutting and within the Haigis Parkway Zone along the Parkway. A new wastewater pumping station is required, and will be installed at the northern ed of the Parkway.

Water- A 12-inch diameter ductile iron water main will be installed along Haigis Parkway, from the existing water main on Payne Road, to the existing main near Scottow Hill Road.

Power & Communications- Conduits for underground power, telephone and cable will be installed along Haigis Parkway, from the existing overhead lines on Payne Road, to the existing overhead lines near the Scottow Hill Road.

Natural Gas- A new gas line will be installed by Northern Utilities along Haigis Parkway, from Payne Road to the existing main in the Industrial Park which is north of the intersection of Lincoln and Washington Avenues.

Wastewater Pumping Stations- Three (3) new wastewater pumping stations will be constructed as part of the Project. One (1) pumping station will be a new addition to the system and two (2) others will replace existing pumping stations. The Project will also include a modification of a fourth (4th) pumping station.

Route 1/Oak Hill Area Interceptor Sewer- A 15-inch interceptor sewer on the northerly side of Route 1, eastward from Haigis Parkway, will be installed as part of the

Project, as will a new sewerage force main, which will run from the replacement pumping station on Willowdale Road along Route 1, to a new interceptor sewer near Commerce Drive.

C. The NEX Gateway Project

The New England Expedition – Scarborough, LLC proposes a 396,600 square foot development on approximately eighty-four (84) acres within the District (the "NEX Gateway Project"). The NEX Gateway Project will consist of two (2) harmonious sections, the first called The Gateway Shoppes at Scarborough and the second called The Gateway Square at Scarborough. The Gateway Shoppes will be located at the southwest corner of the Haigis Parkway and Payne Road and will feature 130,000 square foot Cabela's Superstore, as well as 48,000 square feet of in-line retail stores, a full-service, 4,000 square foot bank facility and a 6,000 square foot family-style, sit-down restaurant. The Gateway Square will be located on the southeast corner of the Haigis Parkway and Payne Road and will feature a 200 room, four (4) story hotel, three (3) 20,000 square foot office buildings, a full-service 4,000 square foot bank facility, 20,000 square feet of in-line retail stores, two (2) free-standing 6,000 square foot family-style restaurants, and a full- service 33,000 square foot banquet and catering facility.

The NEX Gateway Project is currently budgeted to cost approximately \$74,000,000 and is scheduled to be completed and open for business to the public in June 2008. Upon full occupancy, the NEX Gateway Project is expected to provide 1,000 jobs and to provide substantial additional real estate tax revenue. A portion of the tax increment revenue generated by the NEX Gateway Project will be allocated to Feldco Scarborough, LLC or its designee, (the "Developer"), to help offset unusually high construction costs and financing costs associated with a project of this quality and magnitude.

D. The Development Program

The Town of Scarborough has determined that the highest and best use of the property along the Payne Road in the vicinity of the Maine Turnpike Exit 6 and the land abutting both sides of the Haigis Parkway is high quality, well-planned, environmentally friendly commercial, retail and industrial development, including but not limited to the NEX Gateway Project described below. It is envisioned that this area will attract biotech, hightech, and information technology, light industrial and office developments and supporting retail and hospitality businesses. To develop businesses of the quality and size envisioned by the Town, public infrastructure must be developed.

The Town of Scarborough's adoption of this Development Program creates a single municipal TIF District in order to capture improvements made within the District and permit tax increment financing to finance the project costs contained within the District as contemplated by the Development Program. The TIF District will apply only to a portion of the increase in assessed value as a result of this Project. The District will capture an average of 62% of the increased assessed value as captured assessed value (See Exhibit A (Replacement)). The tax increment will only be used to retire the debt for

the public improvements within the District, a portion of the costs of the NEX Gateway Project and other related costs under 30-A M.R.S.A.§5225.

The benefits to the Town of Scarborough from creating this Tax Increment Financing District include the following:

- Development of infrastructure in the public way will allow for commercial and industrial development of the Haigis Parkway District;
- The infrastructure development will not impact on the existing tax base of the municipality, since only new taxable value will be used to retire debt, and;
- Expanded tax base;
- Anticipated creation of approximately 1,000 new jobs;
- Sheltering a portion of the new municipal value from impacting overall state valuation, thereby minimizing potential decreases in school funding and state revenue sharing, and potential increases in county tax assessments.

E. Statement of Means and Objectives

The Town of Scarborough has long realized the importance of well-planned industrial and commercial development in maintaining the health and diversity of the community. Its economic development efforts have been targeted to retain and attract businesses that create jobs and enhance the municipal tax base. Scarborough has been successful in this endeavor. However, Scarborough continues to grow residentially and continues to face all of the costs associated with rapid and extensive growth. Scarborough's historic industrial and commercial areas are very close to capacity. Among the areas of concern are:

- All municipally owned lots in the Scarborough Industrial Park have been sold and built out;
- The Pleasant Hill Road area, the community's first industrial zone is close to capacity;
 - U.S. Route One, traditionally the location of retail and office development serving local needs, is quickly filling up;
 - Payne Road, from the South Portland line to Route 114 has attracted large and small retailers, a hospitality facility and is very close to capacity; and
 - The supply of vacant, built space throughout town is minimal.

Faced with this dilemma, the Town of Scarborough decided that the area surrounding Exit 6 and the Haigis Parkway is best suited for high-end industrial and commercial development.

In brief, the means and objectives of the Development Program are to provide the necessary public infrastructure to enable the private development of industrial and commercial facilities within the designated area. This will further benefit the Town of Scarborough by providing employment opportunities and taxable property.

F. Municipal Use of TIF Revenues

The Town of Scarborough currently funds the Scarborough Economic Development Corporation a quasi-public non-profit development corporation. SEDCO currently employs two full time employees and provides a full range of economic development services to the community. The budget for the corporation for FY 2003 was \$ 166,563.00 It is anticipated that for the next several years, the staff of the corporation will spend a minimum of fifty percent (50%) of their time on the development, oversight, marketing and business attraction efforts for projects within the District. Scarborough requests that a portion of annual TIF revenues from this development program be applied toward personnel and operational costs of SEDCO. The Town also intends to use tax increment revenues to retire the debt services incurred to fund the infrastructure improvements listed immediately below. The Town also plans to allocate TIF revenue to future municipal infrastructure and economic development activities that fall within the definition of "Project Costs" as defined in 30-A, §5225(1). The Town recognizes that, other than the specific municipal projects described above, such additional municipal projects will need to be reviewed and approved by DECD.

In addition, a portion of the TIF revenues from the NEX Gateway Project will be allocated to the Developer pursuant to a Credit Enhancement Agreement to be entered into by the Town and the Developer.

G. Description of Improvements to the Public Infrastructure

Sewer Construction	\$ 7,021,000.	
Water Line Construction	500,000.	
Gas Line Construction	475,000.	
Electric and Communication	1,375,000.	
Total	\$ 9,371,000.	

H. Uses of Private Property

All facilities constructed within the District will be located within the public right of way. There are no private commercial facilities, improvements or projects included in the Municipal Project.

The NEX Gateway Project will be located on Tax Map 40, Lots 5-9, 11A, 13, 14 and 27 within the District.

I. Environmental Controls

All improvements will comply with all federal, state and local rules and regulations and applicable land use requirements.

J. Operation of the District

During the life of the Exit 6/Haigis Parkway Municipal Development and Tax Increment Financing District, the Town of Scarborough Town Manager, or designee, will be responsible for the administration of the Development Program and the District.

K. Other Considerations

1. Relocation of Displaced Persons

Not applicable.

2. Transportation Improvements

Not applicable

III. PHYSICAL DESCRIPTION

Lot Information

1. Total Acreage of the Municipality	34,560 Acres
2. Total Acreage of the Proposed Municipal TIF District	375.80 Acres
3. Percentage of Total Acreage in the Proposed Municipal TIF District (cannot exceed 2%)	1.09%
4. Total Acreage of <u>all</u> Existing and Proposed Municipal TIF Districts in the Municipality	1,266.80 Acres
5. Percentage of Total Acreage in all Existing and Proposed Municipal TIF Districts (cannot exceed 5%)	3.67%
6. Not less than 25%, by area, of the real property within the Distribution Shall meet at least one of the following criteria:	rict
 a. Blighted areas b. Acreage in need of rehabilitation, redevelopment or conservation work c. Acreage suitable for commercial uses 	100%

(Must equal or exceed 25%)

HAIGIS PARKWAY DISTRICT LOT INFORMATION

Map/Lot	Area (Acres)	Current Valué (3/31/03)		
R40/5	22.89	\$188,400		
R40/6	0.62	112,200		
R40/7	1.20			
R40/8	9.30	139,900		
R40/9	0.93	70,700		
R40/11A	7.67	189,700		
R40/13	6.23	115,500		
R40/14	32.65	331,900		
R40/27	2.62	72,000		
Sub-Total	84.11	\$1,298,300		

NEX GATEWAY PROJECT

OTHER LOTS IN DISTRICT

		Current Value		
Map/Lot	Area (Acres)	(3/31/03)		
R39/1	7.53	\$595,000		
R39/1A	2.49	505,500		
R39/2	6.80	986,500		
R40/3	2.30	175,600		
R40/4	0.52	130,900		
R40/11	9.42	984,800		
R40/11B	2.35	683,100		
R40/11C	1.30	199,900		
R40/12A	2.80	263,000		
R40/12B	2.94	161,400		
R40/15	0.66	131,400		
R40/16	0.52	133,700		
R40/17	0.55	139,100		
R40/18	0.48	136,800		
R40/19	1.00	158,200		
R40/26	51.70	175,100		
R50/24, R50/24C	34.39	330,400		
R50/33, R50/34A, R51/1	78.48	681,500		
R52/4	55.00	489,500		
R52/5	17.07	144,600		
R52/6	13.39	58,900		
Sub-Total	291.69	\$7,265,200		
TOTAL	375.80	\$8,563,500		

IV. FINANCIAL PLAN

A. Costs and Sources of Revenue

The proposed Tax Increment Financing District will encompass approximately 376 acres of taxable property with a current base value of \$8,563,500 as of March 31, 2003. Industrial and commercial development in this District will produce an estimated \$260,000,000 of new value to the Town over the twenty-five (25)-year life span of the District.

The Development Program provides for an average of approximately 62% of the increased assessed value to be captured assessed value each year. All (100%) of the new tax revenue generated by the captured assessed value in the District will be designated as TIF revenues. The Town will use these TIF revenues to retire debt service related to the Project development and construction costs listed on Exhibit B, as well as to fund a portion of SEDCO's annual budget, to make Credit Enhancement Payments to the Developer and to finance other approved projects and related eligible costs in connection with the development and approval of the District. Once the municipal debt service is paid off, and the Town has been fully reimbursed, the Town will continue to retain 50% of the increased assessed value as captured assessed value and expend such monies on qualified Project Costs within the meaning of 30-A,§5225(1). The Town will obtain DECD approval for Project Costs for municipal projects not specifically described in this Development Program. The remaining tax increment revenues generated form the portion of the increased assessed value that is not captured as captured assessed value will be deposited in the Town's general fund.

Table 1 is an engineering estimate of costs of development and (including debt service costs) is included for demonstration purposes only.

Activity	Municipal TIF Proceeds	Total
1. Land Acquisition		
2. Building Acquisition		
3. Relocation Cost		
4. Clearance/Demolition		
5. Street/Site Improvements		
6. Water/Sewer*	\$15,698,531	\$15,698,531
7. Building Construction	\$ 8,250,000	\$ 8,250,000
8. Parking Facilities		and the second
9. Capital Equipment		
10. Professional Fees		
11. Administrative Costs		
12. Discretionary Payments		
13. Other Costs**	\$ 1,850,000**	\$ 1,850,000
Total	\$18,373,531	\$18,373,531

Table 1 Haigis Parkway District Development Costs

^{*}Includes other infrastructure development, electric, telecommunications and natural gas, together with the SEDCO payments.^{**} Includes debt service on the municipal debt issued for the Municipal Project. ^{**}Includes debt service on the municipal debt issued for the Municipal Project.

B. Development Program Fund

This Development Program requires the establishment of a development program fund consisting of a development sinking fund account that is pledged to and charged with the payment of other project costs in the manner outlined in 30-A M.R.S.A.§5227(3)(A)(2), and a project cost account (with appropriate subaccounting) that is pledged to and charged with the payment of the project costs in the manner outlined in 30-A M.R.S.A. §5227(3)(A)(1). The Town will agree in the Credit Enhancement Agreement with the Developer that the Town will deposit sufficient other funds in the Sinking Fund to pay debt service on the municipal debt issued to finance the Municipal Project in order to use TIF revenues to pay the Developer the amount required under the Credit Enhancement Agreement.

Thus, The Gateway at Scarborough Haigis Parkway TIF District Development Program Fund (the "Development Program Fund") is established consisting of a Sinking Fund account pledged to and charged with the payment of debt service on any municipal debt issued to finance the infrastructure improvements described in this Development Program, and a Project Cost Account (with appropriate subaccounts) pledged to and charged with the payment of a portion of the personnel and operational cost of SEDCO, to make Credit Enhancement payments to the Developer and any other non-debt service costs associated with the District.

Pursuant to 30-A M.R.S.A. Section 5227, the Town herby adopts the following method or formula for determination of the percentage of increased assessed value to be retained as captured assessed value in accordance with the Development Program: During each year of the District, the specific percentage of increased assessed value to be retained as captured assessed value shall be determined by the Town according to the following formula. Each year the Town shall retain as captured assessed value that percentage of increased assessed value that will generate tax increment revenues in an amount sufficient, together with any earnings on the amount, to (a) satisfy all annual debt service on bonds and notes issued under 30-A M.R.S.A. \$5231 and the Financial Plan of this Development Program, which sum, together with other funds available for this purpose, shall be deposited into the Sinking Fund Account; and (b) an amount sufficient, together with any earnings on the amount, to satisfy all other annual project costs to be paid from the Project Cost Account (including payments to the Developer), which sum shall be deposited into the Project Cost Account. Deposits into the Development Program Fund shall be made first to the Sinking Fund Account to the extent there are insufficient revenues on deposit to fund the Town's debt service payments, and then, if there remain additional tax increment revenues generated from the captured assessed value in the District, to the Project Cost Account.

C. Financing Plan

The TIF District will encompass approximately 376 acres of taxable property. The value of the property within the District is established as the original assessed value as certified in the Assessor's Certificate (See Exhibit D (Replacement)).

The development of the Project will add approximately \$260,000,000 in new real property value during the twenty-five (25) year life of the district.

D. Financial Data

- 1. Total value of taxable property in the municipality as of April 1, 2003: \$1,930,576,300.
- Original assessed value of all properties in all existing and proposed tax increment financing districts:

Existing Districts	\$ 10,701,800
Proposed District	8,563,500
Total	\$ 19,265,300

2a. Line 2 divided by line 1: 0.998%

- 3. Estimate of increased assessed value by year after implementation of the development program: (See Exhibit A (Replacement))
- 4. Estimated average percentage of increased assessed value to be applied to the development program fund: 62% (annual average over 25-year life of District)
- 5. Estimated annual tax increment: \$1,078,854.
- 6. Total annual value of the development sinking fund: (See Exhibit A (Replacement))
- 7. Annual principal and interest payment of bonded indebtedness: (See Exhibit B)
- 8. Statement of estimated impact of TIF on taxing jurisdictions, financial assumptions and safeguards:

The Town of Scarborough is guaranteeing payment of the debt service issued with respect to the Municipal Projects.

 Aggregate Value of municipal general obligation indebtedness financed by the proceeds from existing tax increment financing districts within Cumberland County does not exceed \$50,000,000. See Exhibit J.

V. TAX SHIFTS

The estimated tax shifts from the establishment of the District have been identified, using a formula supplied by the Department of Economic and Community Development : See Exhibit C.

Average Annual Amount

Total Average Annual Tax Shift	\$739,802
County Tax Shift	\$ 80,728
Municipal Revenue Sharing Tax Shift	\$ 32,913
General Purpose Aid to Education Tax Shift	\$ 626,161

Projected Annual Tax Shift: See Exhibit A (Replacement)

Exhibit A (Replacement)

.

Town of Scarborough The Gateway at Scarborough Haigis Parkway - Payne Road Development TIF Projections

			A	8	C	D	E	F	G	н	1	J	ĸ	L
				Pro Forma	MIII Rate		Credit	Revenues to Town					Annual V	Cumulative Net Town
TIF Year	Assessing Date	Fiscal Year	Increase In Value	Captured Value %	(3% Increase on rolling 3 year cycla)	Total New Tax Revenues	Enhancement	TIF Revenues	General Fund	TIF Assessments	Total Revenue	Haigis Parkway Debt Service	Surplus / (Shortfall)	Surplus / Shortfall
1	04/01/03	2004	\$6,700	100%	17.34	\$116		\$116			\$116	\$387,226		and the second second
2		2005	\$73,050	100%	\$11.30	\$825	1	\$825			\$825	\$504,321		
3		2006	\$2,821,200	100%	\$11.48	\$32,387	1	\$32,387		262,890	\$295,277	\$502,193		(\$1,097,52
4		2007	\$6,859,000	100%	\$11.82	\$81,104	T	\$81,104		1,336,701	\$1,417,805	\$500,567	\$917,238	\$917,23
5		2006	\$10,893,370	100%	\$12.18	\$132,672	1	\$132,672		389,501	\$522,173	\$583,615	(\$61,442)	\$855,79
6		2009	\$85,349,262	100%	\$11.30	\$964,447	\$825,000	\$139,447	margalitees.	389,501	\$528,948	\$584,278	(\$55,330)	\$800,46
7		2010	\$96,514,714	91%	\$11.64	\$1,123,335	\$825,000	\$195,829	\$101,506	389,501	\$687,836	\$586,330	\$101,506	\$901,97
8		2011	\$107,873,170	82%	\$11.99	\$1,293,202	\$825,000	\$239,426	\$228,776	389,501	\$857,703	\$628,927	\$228,776	\$1,130,74
9		2012	\$119,231,626	82%	\$11.30	\$1,347,317	\$825,000	\$284,166	\$238.152	389,501	\$911,819	\$673,667	\$238,152	\$1,368,90
10		2013	\$130,590,082	76%	\$11.64	\$1,519,938	\$825,000	\$330,596	\$364,342	389,501	\$1,084,439	\$720,097	\$364,342	\$1,733,24
11		2014	\$141,948,538	92%	\$11.99	\$1,701,703	\$825,000	\$739,351	5137,352		\$876,703	\$739,351	\$137,352	\$1,870,59
12		2015	\$153,500,000	89%	\$11.30	\$1,734,550	\$825,000	\$713,580	\$195,970		\$909,550	\$713,580	\$195,970	\$2,066,56
13		2016	\$154,719,912	83%	\$11.64	\$1,917,175	\$825,000	\$774,880	\$317,295	1	\$1,092,175	\$774,880	\$317,295	\$2,383,86
14		2017	\$190,191,903	73%	\$11,99	\$2,280,053	\$825,000	\$847,461	\$607,592		\$1,455,053	\$847,461	\$607,592	\$2,991,45
15		2018	\$190,191,903	81%	\$11.30	\$2,149,169	\$825,000	\$925,792	\$398,377		\$1,324,169	\$925,792	\$398,377	\$3,389,82
16		2019	\$190,191,903	46%	\$11.64	\$2,213,644		\$1,009,449	\$1,204,195		\$2,213,644	\$1,009,449	\$1,204,195	\$4,594,02
17		2020	\$215,932,202	42%	\$11.99	\$2,588,632		\$1,098,005	\$1,490,627		\$2,588,632	\$1,098,005	\$1,490,627	\$6,084,65
18		2021	\$215,932,202	49%	\$11,30	\$2,440,034	1	\$1,195,930	\$1,244,104		\$2,440.034	\$1,195,930	\$1,244,104	\$7,328,754
19		2022	\$215,932,202	52%	\$11.64	\$2,513,235	1	\$1,302,282	\$1,210,953		\$2,513,235	\$1,302,282	\$1,210,953	\$8,539,70
20		2023	\$236,525,202	50%	\$11.99	\$2,835,504		\$1,420,580	\$1,414,924		\$2,835,504	\$1,420,580	\$1,414,924	\$9,954,63
21		2024	\$236,525,422	50%	\$11.30	\$2,672,737		\$1,336,369	\$1,336,369		\$2,672,737		\$2,672,737	\$12,627,369
22		2025	\$236,525,422	50%	511.64	\$2,752,918	1	\$1,376,480	\$1,375,460		\$2,752,919		\$2,752,919	\$15,380,288
23		2026	\$260,177,964	50%	\$11.99	\$3,119,058	1	\$1,559,529	\$1,559,529		\$3,119,058		\$3,118,058	\$18,499,346
24		2027	\$260,177,964	50%	\$11,30	\$2,940,011		\$1,470,005	\$1,470,005		\$2,940,011		S2,940,011	\$21,439,357
25		2028	\$260,177,964	50%	\$11.64	\$3,028,211	1	\$1,514,106	\$1,514,106	1	\$3,028,211		\$3,028,211	\$24,467,568
			\$3,728,862,877	62%		\$43,381,978	\$8,250,000	\$18,721,345	\$16,410,633	\$3,936,600	\$39,068,578	515,698,531	\$24,467,568	

.

	Tax Shift Benefits		Rev.	County
TIF		Education	Sharing	Tax
Year	Total	Shift	Shift	Shift
1	\$0	\$0	\$0	\$0
2	\$0	\$0	\$0	\$0
3	\$0	\$0	\$0	\$0
4	\$0	\$0	\$0	\$0
5	\$58	\$51	\$3	\$4
6	\$633	\$555	\$30	\$47
7	\$24,486	\$21,441	\$1,158	\$1,887
8	\$59,664	\$52,128	\$2,812	\$4,724
9	\$94,975	\$82,790	\$4,459	\$7,726
10	\$744,919	\$648,654	\$34,069	\$62,195
11	\$768,137	\$667,231	\$35,016	\$65,890
12	\$778,837	\$674,801	\$35,402	\$68,634
13	\$863,127	\$745,987	\$39,014	\$78,126
14	\$875,418	\$754,577	\$39,449	\$81,392
15	\$1,153,116	\$991,733	\$51,315	\$110,068
16	\$1,206,511	\$1,034,797	\$53,443	\$118,270
17	\$1,221,592	\$1,044,685	\$53,931	\$122,976
18	\$1,243,514	\$1,060,271	\$54,699	\$128,545
19	\$1,384,933	\$1,177,524	\$60,442	\$146,967
20	\$778,677	\$659,147	\$34,604	\$84,926
21	\$824,934	\$696,089	\$36,484	\$92,361
22	\$956,175	\$804,342	\$41,959	\$109,873
23	\$1,014,250	\$850,360	\$44,271	\$119,619
24	\$1,077,828	\$900,588	\$46,783	\$130,456
25	\$1,106,392	\$898,797	\$51,163	\$156,432
26	\$1,111,083	\$898,797	\$51,163	\$161,123
27	\$1,205,795	\$988,676	\$51,163	\$165,956
Total	\$18,495,054	\$15,654,023	\$822,834	\$2,018,197
Avg. Annu	al \$739,802	\$626,161	\$32,913	\$80,728

TOWN OF SCARBOROUGH 2003 GENERAL OBLIGATION BONDS (HAIGIS PARKWAY – CONSOLIDATED)

EXHIBIT B

DEBT SERVIC SCHEDULE

DATE	PRINCIPAL	COUPON	INTEREST	PERIOD TOTAL	FISCAL TOTAL
12/01/03			213,727.44	213,727.44	
06/01/04	24,050	4.750000	213,727.44	237,777.44	451 504 89
12/01/04			213,156.25	213,156.25	451,504.88
06/01/05	25,000	4.750000	213,156.25	238,156.25	451 212 50
12/01/05			212,562.50	212,562.50	451,312.50
06/01/06	25,000	4.750000	212,562.50	212,562.50	450 125 00
12/01/06			211,968.75	211,968.75	450,125.00
06/01/07	30,000	4.750000	211,968.75	241,968.75	453,937.50
12/01/07			211,256.25	211,256.25	433,937.30
06/01/08	115,000	4.750000	211,256.25	326,256.25	537,512.50
12/01/08			208,525.00	208,525.00	557,512.50
06/01/09	120,000	4,750000	208,525.00	328,525.00	537,050.00
12/01/09			205,675.00	205,675.00	557,050.00
06/01/10	125,000	4.750000	205,675.00	330,675.00	536,350.00
12/01/10	1201000		202,706.25	202,706.25	550,550.00
06/01/11	175,000	4.750000	202,706.25	377,706.25	580,412.50
12/01/11	,		198,550.00	198,550.00	560,412.50
06/01/12	230,000	4.750000	198,550.00	428,550.00	627,100.00
12/01/12	,		193,087.50	193,087.50	027,100.00
06/01/13	290,000	4.750000	193,087.50	483,087.50	676,175.00
12/01/13			186,200.00	186,200.00	070,175.00
06/01/14	325,000	4.750000	186,200.00	511,200.00	697,400.00
12/01/14			178,481.25	178,481.25	097,400.00
06/01/15	400,000	4.750000	178,481.25	578,481.25	756,962.50
12/01/15	,		168,981.25	168,981.25	750,902.50
06/01/16	480,000	4.750000	168,981.25	648,981.25	817,962.50
12/01/16			157,581.25	157.581.25	017,902.90
06/01/17	575,000	4.750000	157,581.25	732,581.25	890,162.50
12/01/17			143,925.00	143,925.00	090,102.50
06/01/18	680,000	4.750000	143,925.00	823,925.00	967,850.00
12/01/18			127,775.00	127,775.00	507,050.00
06/01/19	795,000	4.750000	127,775.00	922,775.00	1,050,550.00
12/01/19			108,893.75	108,893.75	1,050,550.00
06/01/20	920,000	4.750000	108,893.75	2,028,893.75	1,137,787.50
12/01/20			87,043.75	87,043.75	1,157,767.50
06/01/21	1,060,000	4.750000	87,043.75	1,147,043.75	1,234,087.50
12/01/21	.,,,,,,,,,,,,,,,,,,,,,,,,,,,,,,,,,,,,,,		61,868.75	61,868.75	1,234,007.50
06/01/22	1,215,000	4.750000	61,868.75	1,276,868.75	1,338,737.50
12/01/22	.,,		33,012.50	33,012.50	1,556,757.50
06/01/23	1,390,000	4.750000	33,012.50	1,423,012.50	1,456,025.00
	8,999,050		6,649,954.88	15,649,004.88	1,430,023.00
ACCRUED		e da	29,684.37	29,684.37	
	8,999,050	* ×	6,620,270.51	15,619,320.15	

.

÷.,

• •

. .

ورجد وحجبتهم والعجر

۰.

· · · ·

11 Same 14 400

.*

. .

Exihibit C

TAX INCREMENT FINANCING TAX SHIFT FORMULAS

Creation of a Tax Increment Financing District results in tax shifts in State Aid to Education, Municipal Revenue Sharing, and Municipal Share of County Taxes, each of which use local property tax valuation as a basis for calculation. Presented below are the formulas used in the calculation of each of these tax shifts resulting from the creation of the District.

State Aid to Education Tax Shift

The current state education subsidy formula is adjusted each year of the District designation to include the increased valuation within the municipality based on the annual Captured Assessed Value. All other factors affecting the subsidy calculation are held constant. The difference in the actual education subsidy and the adjusted education represents the projected State Aid to Education Tax Shift for that year.

Revenue Sharing Shifts

To determine the Revenue Sharing Tax Shifts, collect the following information, available from the State Treasurer's office (<u>www.state.me.us/treasurer/revenue</u>):

- 1. Projected Total Municipal Revenue Share Pool for the current fiscal year;
- 2. Town's "current factor";
- Town's "computed number," and the three figures used to calculate the current computed number: Town Population, Local Assessment, and Town's State Local Valuation;

With this information in hand, proceed through the steps outlined below:

STEP ONE

Calculate the Aggregate Computed Number.

Computed Number Current Factor

STEP TWO

Calculate the Adjusted Local Computed Number. (CAV=Captured Assessed Value)

Town Population x Local Assessment

State Local Valuation + Projected Annual CAV

والمحاج والمحاج والمراجع أبار المحاج والمحاج والمحاج والمحاج والمحاج والمحاج والمحاج والمحاج والمحاج والمحاج وا

STEP THREE

Calculate the Adjusted Aggregate Computed Number.

Aggregate Computed Number- Computed Number + Adjusted Local Computed Number

STEP FOUR

Calculate the State's Adjusted Current Factor:

Adjusted Local Computed Number Adjusted Aggregate Computed Number

STEP FIVE

Calculate Town's Projected Revenue Sharing amounts:

Projected Total Municipal Revenue Sharing Pool X Town's Adjusted Current Factor

STEP SIX

Calculate the Projected Municipal Revenue Sharing for each year:

Step 5 in given TIF year - Step 5 in the Base Year

Repeat for each year's Projected Annual CAV.

Note that the Projected Municipal Revenue Sharing calculation for the base year should be the same as the Town's Current Projected Municipal Revenue Share.

County Tax Shift

Determining the County Tax Shift requires information from the State Bureau of Taxation and from the County Office within which the municipality is located.

From the State Bureau of Taxation, obtain the most recent State County Valuation and the State Local Valuation. From the County office obtain the County Tax Levy and the County budget for the current year and five or more years past.

STEP ONE

Calculate the Current Municipal Percent of County Value):

<u>Current State Local Valuation</u> Current State County Valuation

والاي حديمها بأركامه أخراص وأشارك المعربات ورأت بالماري أواحتهم وحاري والمشرك والمحاد ومحاد ومحاد ورا

STEP TWO

Calculate the Projected County Budget:

Using current budget and historic County budgets, calculate the average annual increase in the county budget. Using the average annual increase, project the annual budget for each year of the TIF.

STEP THREE

Calculate the Municipal Share of County Tax Without CAV (Captured Assessed Value):

Current Percent of County Value X Projected County Budget

STEP FOUR

Adjust the projected State County Valuation and the State Municipal Valuation to include the projected CAV.

STEP FIVE

Using values from Step Four, calculate the Adjusted Municipal Percent of County Value.

STEP SIX

Calculate the average Municipal Share of County Tax with the CAV:

والمراجع والمتحي والمتحر والمتحر والمراجع

Adjusted Municipal Percent of County Value X Projected County Budget

STEP SEVEN

a manage and a straight regardle was

Calculate the County Tax Shift:

Municipal Share of County Tax with CAV

- Municipal Share of County Tax without CAV

Repeat for each year's Projected Annual CAV.

EXHIBIT D (REPLACEMENT)

CERTIFICATE TOWN OF SCARBOROUGH, MAINE TOWN ASSESSOR

The undersigned Town Assessor for the Town of Scarborough, Maine, does hereby certify pursuant to the provisions of 30-A M.R.S.A. §5227(d) that the assessed value of The Gateway at Scarborough – Haigis Parkway Municipal Development and Tax Increment Financing District as described in the Development Program to which this Certificate is attached as of March 31, 2003 is \$8,563,500.

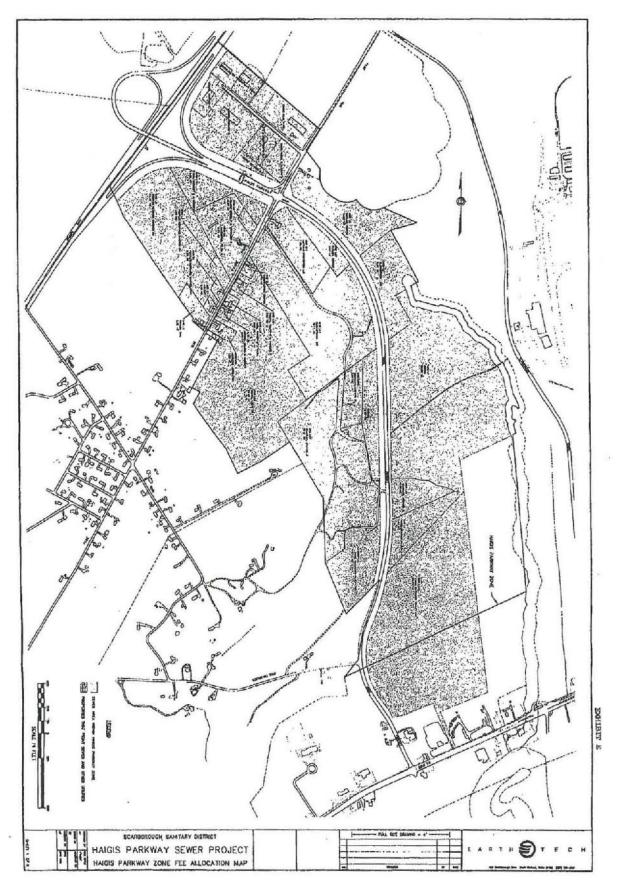
IN WITNESS WHEREOF, this Certificate has been executed as of this $\underline{\mathcal{Z}q^{\mathcal{T}_{1}}}$ day of November, 2006.

TOWN ASSESSOR

Paul Lesperance

{W0517925.1}

Exhibit E



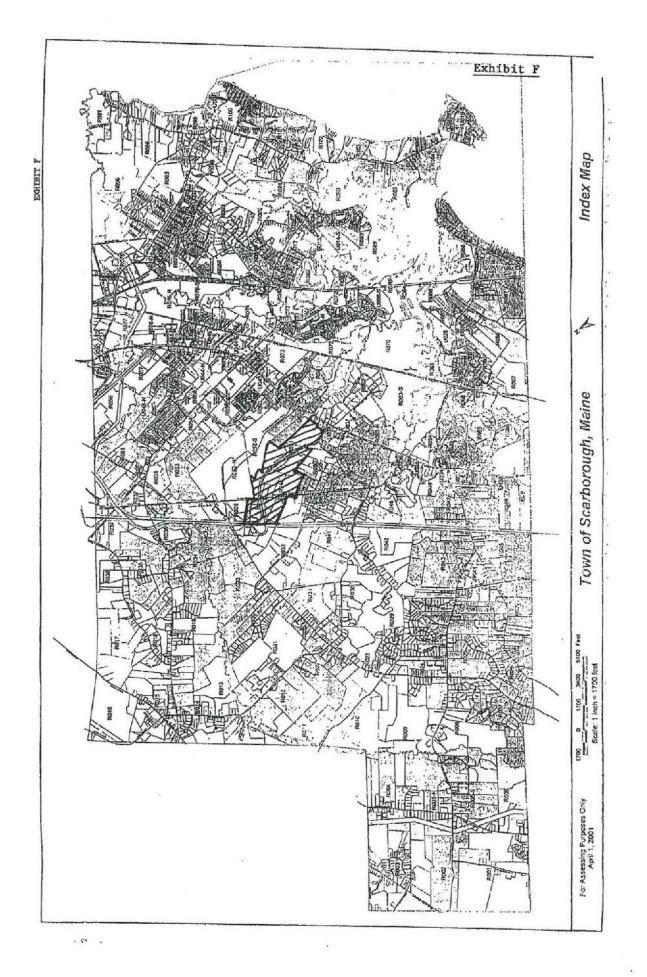


EXHIBIT G-1					
2		*		۱	5775
				AHOVAT	20 MET ANIPU
a CLASSIFIED/791-6100	Wednesday, March	12, 2003			
2661 101-	(ci) (c	<u></u>	PORTL Unos 3		124. B:
TO PLACE A CLASSIFIED AD;					
Call 24 hours a day:		CO	HO		
791-6100		ISSI			
(Toil-free in Maine 1-800-894-0041)			www.mainecl	assifie	
Fax: 791-6910	Help Wanted	Announcement	s Financial	Ani	
Email: classified@pressherald.com	Pages 6	Pages 7	Page 7	& Suj	
Mail:	0	0		Pa	
Classified	Service	Real Estate	Real Estate	Transpi	
P.O. Box 1460	Directory	for Rent	for Sale	Pa	
Portland, ME 04104	Page 7	Page 7	Page 8	- 1	
			dvertisements in the Press Herald/Friege	am liste digital e	
	LEG	AL ADVERTISEMENT	LEGAL ADVERTISEMENT TOWN OF SCARBOROUGH NOTICE OF PURING HEARING	LEGAL / PUB The Route	
NOTICE TO BUILDING CONTRACTORS (PUBLIC SCHOOL PROJECTS) LONG FORM	TOW	N OF SCARBOROUGH, MAINE	NOTICE OF PUBLIC HEARING The Scarborough Town Council will conduct a public bearing on Wednesday	Soco Riv. Bridge" b Biddelord	
(Adventisement) Sealed proposals in envelopes plainly mark	NOUCE NOUCE	is Parkway Municipal isolopment and Tax ment Financing District is hereby given that	hearing on Wednesday, March 19, 2003 at 7:30 p.m. at the Municipal Building. The purpose of the public	night Mar 10:00 PM	
Proposal For: CONSTRUCTION OF THE SABATTUS MIDDLE S	CHOOL will he	own Council of the of Scarborough, Meine old a public hearing on	hearing will be to receive comments, both oral and written on the renewal request of Robert Whiling	according	
Sabattus, Maine Addressed to: Mr. Paul Mainski, Superintendent, SU #44	si the	own Council of the of Scarborough, Maine old a public hearing on eadoy, Morch 19, 2003, o Scarborough Munici- uiding, 250 U.S. Route k Hill, Scarborough af	request of Robert Whiling d/b/a Willowdale Golf Club, Inc. for a full-time liquor license. 1212003	LEGAL . TOWN	
(971 Gardiner Road, Wales, ME 04280) P.O. Box 220 Sabstrus, Maine 04280	racei	ion public comments	LEGAL ADVERTISEMENT	PUB PAGE	÷
· Telephone: (207) 375-4273	I least (a proposed designation Heigis Parkway Munic- Development and Tax prot Financian Devel-	The Plaintiff Brandy Jones of 21 Verands St. Ponland, ME 04103 has filed an action for	Ing at Wi March 20 Io hear	
Will be opened and read aloud at the SU #44 Superintendent's Office at 1971 (Route 128), Wales, Maine at 3:00 PM, Provailog Time on Woohesday, April 9, 200 (International contents) and the accompanied by a cardinate of charles's 200	acional acional	ion of a development	divorce against the Delen-	Applicatio	
General contract proposals must be accompanied by a certified or cashier's chec proposal or a satisfactory bid bond (2-C1) in a similar amount. The owner reser waive all formalities, and reject any and all proposels or to accept any proposal, be submitted upon the form provided by the architect.	ves the right to Distile Proposals shall Vision Title	t, pursuent to the pre- s of Chapter 206 of 30-A of the Maino sed Statutes, sa	parts unknown, The Ninih District Gourt at 205 Nowbury Si., Portland, ME 04101, hes hereby ordered the Defen-	Pamela A. TOTAL AL. Use Permity at 201	\$124.8
The selected operation provides the required to fundsh a 100% contract per and a 100% contract payment band to cover the execution of the work wh contomity with the form of bonds contained in section 2-C of the specificate		ded and supplemented	hereby protected the Defen- dent to appear and earve en Answer to the Plaintiff at her sold address 41 days niter	(Property G03-E, F) On-site	+124.0
contract emount.	tingerst	proposed municipal opment lax increment ing districts consist of	the first publication of this order and to also file his Answer with the Gourt. FAILURE TO DO SO MAY RESULT IN A JUDGEMENT	19th, me tee Shop	
subconvactors submitting proposals to General contractors for work table on tors proposal form (28-1) and the noise to contractors form (2-4), see negu- deliver a copy of their proposals to the Maine Construction Bid Oppository, Wit N. Augusta, Mahe, and to be considered working, must be received in the bid of before 3:00 PM on Wednesday April 2, 2003 in accordance with the Instruction contacture of the manufactor efficient and evaluations the Maine Construction	red to send or land Itten Road, Box Parky	alinotally 323 screa of located slong Halgis way and Poyns Road in	FAILURE TO DO SO MAY RESULT IN A JUDGEMENT BY DEFAULT AGAINST HIM		AL AMOUNT DUS
Scewar 1-A, two inc general conditions and regulations of the manie construction	in this trap value	development program	BY DEFAULT AGAINST HIM FOR THE RELIEF GRANTED IN THE COMPLAINT, 1216177		
 ry, on the form provided by the architect. Subcontract proposals filed with the bid depository must be accompanied by a bond, in conformity with the form of bond contained in Section 2-D1, made out to 	A co	opment program for the st will be on the with the	LEGAL ADVERTISEMENT	NY, LLRDUG	4, -LG
5% of the sub-proposal amount, and filed separately in the WHITE envelope.	dependent will life he	Clock prior to the pub- aring and will be given portunity to be heard at	South PORYLAND, MAINE Sealed bids will be received at the Office of the Purchas-	Superior No. C' NOTICE	
The science's specification, required to the unar sub-projectas with the out also be required to themist the selected general contractor with a 100% performa 100% payment bond, for their portion of the work, in conformity with the form transf in section 2-02 and 2-03.	the bonds con-	ing. da P. Justice, Town	ing Agent, Room 102, City Hall, 25 Cellinge Road, South Portland, Maine until 2:00 P.M., on the following date,	MUSSE	t (Pharman arts of the system of th
Subcontractors required to file their sub-proposals and bid bonds with the bid de follows:	epository are as	1214555	P.M., on the following date, at which then they will be publicly opened and read aloud for:	Cation 2003, N GIVEN	*
 Silework-Division 2: All Divisions Cold Formed Metol Franking & Exterior Sheathing Section 05400, Gypsum Assembles 02655, Gypsum Board Shaft-Wall Assemblies Section 09025. Unit Masony Assembles Section 04610. Pumpling, Heating & Ventilation-Division 15: All Sections except 15500 Avi 4. Pumpling. 	Doard LEC	AL ADVERTISEMENT	Bid #203048	Compar sult aga rior Cot	
	Iomatic Fire Pices	INTENT TO FILE	BIG F203048 BIG F203048 LINE STRIPING FOR BITMI- NOUS AND PORYLAND CEMENT CONCRETE PAVEMENTS	in the County	25
 Electrical Systems-Division 18: All Scaliens Official forms and envelopes for sub-proposals may be obtained from either the office of the Maine Construction Bid Depository, Whitten Read, P.O. Box N, 	architect, or the ME	to take notice that only oritand, Daplariment of c Works, 55 Perland, 04101 Telephone (207) 9846 is Intending to file n na) Resources Protection	2:00 P.M., Mar. 27 Bid forms may be obtained at the office of the Purchas- ing Agent or may be viewed	this is altorned	•
0.1330. 1. Plans and specifications should be available on or about March 10, 200	03 and may be Ast	al Resources Protestion permit application with Moine Department of	on-line st www.southportland.org City Deportments, Purches-	AND S ANSWE	
obtained from Masterplaco Reprograpitios 605 Conpress Straet	- Final	ream and Protection	Ing, FY2002 Robert D. Coomba Controller	Yeu ou serve 3 aring a by minio	A
P.O. Box 4 Portland, Maine 04101	30 Uirou Marc	uni to the provisions of M.R.S.A. §§ 480-A ph 460-Z on or about h 7, 2003 population is for the	1216257	Cobra cue, Co 100 MU	•••
Tolophone: (207) 628-4640 Fax (207) 772-4623 E-Mail: master2@mailwo.rr.com 2. Plans and spacifications may be examined at:	inste droft Back	opplication is for the Walton of a new storm discharge pipe Into Cove adjacent to CSO ad the replacement of an	MAINE PUBLIC	Maine attome origine	
The Architect's Office The Duniop Agency Works in Program	exist	nd the replacement of an ing inter pipe with a h basin structure at the weather inter to the com-	UTILITIES COMMISSION NOTICE OF	the cr Clark (Box S	
Portland, ME 04101 Auburn, ME 04210 75 Bishop St. S Office of this Superhulendeni The Dunlop Agency Portland, ME 04 SU 144 Stoff Hardrow Street Dodge Reports	1103 binot	Streat This project is	PROPOSED CHANGE IN COST OF GAS	04112	• 1.
0/1 Gardiner Road Bangor, ME 04101 47 Allantio Plac Wales, ME 04260 Construction Summary S. Portland, ME	8 brou	ght about by future sep- un of sever/storm water s within the watershed application is in anticipa-	ADJUSTMENT BY NORTHERN UTILITIES, INC.	Berved ING: 1 Anuw: stateco	
Construction Summary of Maine 734 Chestruct Street Associated Co. 74 Gilman Road Manchestor, NH 03102 188 Williton Ro	ad Ties	of work scheduled for	Docket No. 2002-483	Dalau	

.

Exhibit G-2

+ 112 Maine Sunday Telegram/ Sunday, November 26, 2006

PUBLIC NOTICE

PUBLIC NOTICE

PUBLIC NOTICE The Town of Standish is peaking a professional professional professional professional professional design study of the standish Village area as recommended by the comprehensive Plan. The design will address such items as visual professional address such items as visual professional address such items as visual profession state pro Municipal Centro a d , Northeast Road , Standish, Maine. 2543993

Visit our Website!

www.pressherald.com/placeanad

PUBLIC NOTICE

The Town of Scarbor-ough will be accepting sealed bids to be received at the Scar-borough Municipal Building, 259 US Routa One, Scarborough, Maine 04070-0356, Bids must be received no later than December 1 2006 at 11:00am at which time they will be publicly opened for:st.

TB 0062007/GMC CAN-

Bids can also be mailed (but must be received by December 1st) to the following address:

Attention ITB#0062007/ GMC CANYON PICK-UP TRUCK PO Box 360 Scarborough, ME 04070-0360

Bid specifications may be obtained at the office of the Purchas-ing Agent, by calling (20)1730-4089, or may be viewed on-line at www.scarborough.me. us--->purchasing---> Open Bids

Keith Matherne Purchasing Agent 2634020

PUBLIC NOTICE

REQUEST FOR BID PROPOSALS RESIDENTIAL MORTCAGE WHOLE LOAN POOL PURCHASE

PURCHASE Mainestream Finance is seeking to obtain sealed bids to purchase whole residential to ans-cion as to community pevelopment Financial institution to supple-ment ioan origination activities and achieve balance sheet growth objectives sooner than by origination activities only.

This is to be a \$2 mil-lion residential whole loan pool, with Indi-vidual loans and a coi-lective pool. The spe-cific criteria is available at www.mainestream-finance.org.

Mainestream Finance, a Community Develop-ment Financial institu-tion, is a subsidiary of Penquis C.A.P., Inc., dedicated to promot-ing community devel-opment through finan-clal training and financing activities that will specifically benefit low and moderate income residents of

REOUEST FOR BID PROPOSALS POOLED LOAN FUNDING FACILITY NOTICE OF PUBLIC MEARING SCARBOROUCH, MAINE Proposed Amendment to the Halgia Parkway Municipal Development and Tax Increment Financing District MaineStream Finance is seeking to obtain sealed bids for pooled loan funding sources to complement public grant and philan-thropic capital to build its loan portfolio to a level that will support operational overhead and service initiatives.

Notice is hereby given that the Town Council of the Town of Scar-borough, Maine will hold a public hearing borougn, Maine will hold a public hearing on Wadnesday, Decem-ber 6, 2006 at the Scar-borough Municipal Building, 259 US Route 1. Oak Hill, Scarboro om or Maino at 74 Sof receiving public com-ments, on the pro-posed amendment to opment Financing Develop-ment and Tax Incre-ment Financing Develop-development program fat the doption of an amended and restated development program fat the doption of an amended and restated development program fat the doption of an amended and supple-mented to date. and service initiatives. Mainestream Finance, a Community Develop-ment Pinancial institu-tion, is a subsidiary of Pedialis C.A.P., Inc., Ing community devel-opment through finan-cial training and financing activities that Will specifically benefit Iow and moderate Income residents of Maine.

Maine. The criteria for this RFP is: Minimum term of 36 months; Secured by assignment of residen-tial first mortgage ioans; interest only, monthiv; Principal due, monthiv; as received from underlying pooled loans; balance due at maturity. The Terms and Condi-tions are available at www.mainestreamfi-mance.org.

nance.org. To obtain a bid pack-age including a full description of the pro-posal, contact Kevin Wash burn, Main-etream Finance Scorn 973-3663 or www.main-estreamfinance.org. Sealed bids must be received by 3:00 p.m. on December 15, 2006 at Mainestream Finance, P.O. Box 1162, 262 Har-jow St. Bangor ME 04402. Faxed of emailed bids are not acceptable. 2643131

PUBLIC NOTICE

A copy of the pro-posed amended devel-opment program for the District will be on file with the rown Clerk prior to the public hearing and may be reviewed at the office of the Town Clerk dur-ing normal business hours.

All interested persons are invited to attend the public hearing and will be given an oppor-tunity to be heard at that time. Yolande P. Justice Town Clerk 2643055

PUBLIC NOTICE

NOTICE TO **ARCHITECTS/ENGINEERS**

The State of Maine Bureau of General Services is interested in procuring profes sional services for the programming and renovation design of a state office building approximately 41,000 square feet in area.

Services requested for this two-phase project include, in Phase Done: an existing conditions and code analysis, site planning, space programming, schematic design, cost and schedule estimating, and presentations to the Legislature. Phase Two will include construction documents and construction administration. The selected firm may be required to coordinate work with other conrequired to coordinate work with other con-sultants contracted by the Bureau.

Interested firms should submit six copies of their qualifications package on or before 4:00 p.m., 4 December 2006 to: Peter 4:00 p.m., 4 December 2000 to: Peter Glasow, Architect, Bureau of General Ser-vices, 77 State House Station, 111 Sewoll Street, 4th floor, Augusta, Maine 04333-0077, Re: 19 Union Street Project.

Submitted responses should include the firm's qualifications and the composition hrm's qualifications and the composition of the design team, experience with cost control, recently completed similar projects clearly showing each team member's re-sponsibility, profiles of personnel and their proposed role in this project, present work-load and availability, LEED experience, and references. Include information about all firms on the proposed design team.

Responding firms will be screened and inter-



PUBLIC NOTICE Sundays.

Call

EXHIBIT H-1

PARTIAL MINUTES SCARBOROUGH TOWN COUNCIL WEDNESDAY, MARCH 19, 2003 REGULAR MEETING - 7:30 P.M.

03-36, 7:30 p.m. Public hearing and action on the proposed designation of the Haigis Parkway Municipal Development and Tax Increment Financing District, pursuant to the provisions of Chapter 207 of Title 30-A of the Maine Revised Statutes, as amended. Harvey Rosenfeld, President of Scarborough Economic Development Corporation, gave an overview. He referred to a map for further explanation of the district and the new draft application. He noted some changes that should be made to tonight's application draft which will be reflected in the ongoing draft applications. He also stated that there are two items not included in this application presently. He stated that the statute requires that he also calculate a tax shift for educational aid, county tax, and state revenuesharing by year which has not yet been completed. He stated he has included the average tax shift for the life of the project. Secondly, he stated that by statute it is required that there be documentation in the application that there is less than \$50 million of indebtedness for TIF districts in Cumberland County. He stated he has been assured by the State that a list will be forthcoming to him. He referred to Exhibit A (TIF Projections) in his overview.

Chairman O'Reilly reconvened the public hearing at 8:22 p.m.

Bradford Bowman, Attorney from the law firm of Thompson, Bull, Furey, Bass & MacColl, spoke on behalf of Scarborough Downs and referred to a map and handout. He expressed concern about the value of the utilities along Haigis Parkway to the Scarborough Downs property and respectfully asserted that the utilities will be of no benefit to the Scarborough Downs property and explained his reasons why. He further contended there are actually 25 acres of actual upland buildable Scarborough Downs property within the Haigis Parkway Zone because of a conservation easement, wetlands, and property that was taken by the State some years ago. He stated that would constitute about 6.7 or 6.8% of the total acreage in the Haigis Parkway. He asked the Town to reconsider how it will calculate the assessment on Scarborough Downs.

Chairman O'Reilly stated his comments would be addressed as the Council works through the document. He reminded attendees that what is before the Council currently is the TIF document and the makeup of how the assessment will be determined and that the Council is not specifically looking at the levy on individual parcels at this point.

Lee Lowry, Attorney with Jensen & Baird in Portland and here on behalf of Eastern Development, gave some background for Eastern Development. He stated that as a developer they understand the benefit of having infrastructure serving their property. Because property owners under this program will be expected to bear a substantial portion of the cost, they ask the Council to carefully consider the assessment costs and added it is their hope the Council will bring the Haigis Parkway owners together in committee for discussion of the methods before enactment.

As there were no further comments, Chairman O'Reilly closed the public hearing at 8:35 p.m.

Motion by Chairman O'Reilly, seconded by Councillor Messer, to move approval of the proposed designation of the Haigis Parkway Municipal Development and Tax Increment Financing District, pursuant to the provisions of Chapter 207 of Title 30-A of the Maine Revised Statutes, as amended, as follows:

्रहे के अन्तर प्रतिहरण मही, विकास कर के प्रतिहर करने के दिने के स्टब्स करने हैं। इसके कर ही है हा कर कर ही है क

ORDER AUTHORIZING ISSUANCE OF UP TO \$8,700,000 BONDS OF THE TOWN TO FUND PUBLIC UTILITY AND INFRASTRUCTURE IMPROVEMENTS FOR THE HAIGIS PARKWAY MUNICPAL DEVELOPMENT AND TAX INCREMENT FINANCING DISTRICT

BE IT ORDERED by the Town Council by the Town of Scarborough, Maine, in Town Council assembled, as follows:

That under and pursuant to the provisions of Title 30-A, Sections 5721, 5723, 5728 and 5772, as amended, and the Charter of the Town of Scarborough, Maine, a public capital improvement project consisting of the construction and equipping of public utilities and infrastructure improvements for the Haigis Parkway Municipal Development and Tax Increment Financing District (the "District"), all as more particularly described in the Development Program for the District and as presented to this meeting of the Town Council, is hereby approved; and

That a sum not to exceed \$8,700,000 is hereby appropriated to provide for the costs of this project; and

That to fund said appropriation, the Treasurer and the Chairman of the Town Council are hereby authorized to issue, at one time or from time to time, general obligation securities of the Town of Scarborough, Maine, including temporary notes in anticipation of the sale thereof, in an aggregate principal amount not to exceed \$8,700,000 and the discretion to fix the date(s), maturity(ies), denomination(s), interest rate(s), place(s) of payment call(s) for redemption, form(s), and other details of said securities, including execution and delivery of said securities against payment therefor, and to provide for the sale thereof, is hereby delegated to the Treasurer and the Chairman of the Town Council.

There was lengthy Council discussion regarding the following: The TIF application and the revised assessment reflecting the decision to use a 50-percent split between frontage and area, Mr. Rosenfeld's summary, buildable acreage, bringing owners together prior to a decision by the Council, and the fact that the special assessment is a work in progress. Mr. Owens, Town Manager, and Mr. Rosenfeld answered questions from some of the councillors. It was noted that there were a few typographical errors in the draft application this evening and Chairman O'Reilly will give the clerk his copy with noted corrections.

والمجرية العامرة والمراجع والمراجع

Vote: 7 yeas.

I hereby certify that the foregoing are partial minutes of a true and original document which is in my official custody.

cia Foster McGinnis Deputy Town Clerk

04-08-03

Exhibit H-2

MINUTES SCARBOROUGH TOWN COUNCIL WEDNESDAY – DECEMEBER 20, 2006 RECEPTION FOR MIKE WOOD – 7:00 P.M. REGULAR MEETING – 7:30 P.M.

Item 1. Call to Order. Chairman Messer called the regular meeting of the Scarborough Town Council to order at 7:34 p.m.

Item 2. Pledge of Allegiance.

Item 3. Moment in honor with respect to a fallen member, James J. Durant. Pastor Dwayne Hopkins gave a brief testament on the life of James J. Durant whom lost his life in the line of duty.

Item 4. Roll Call. Roll was called by Yolande P. Justice, Town Clerk. Ronald W. Owens, Town Manager, was also present.

Ronald D. AhlquistPatrick J. O'ReillyRichard J. Sullivan, Jr.Sylvia J. MostCarol S. RancourtShawn A. Babine, Vice ChairJeffrey A. Messer, Chair

Item 5. Minutes: December 6, 2006. Motion by Chairman Messer, seconded by Councillor Babine, to move approval of the minutes of the December 6, 2006, Town Council meeting as written.

Vote: 7 yeas.

Item 6. Items to be signed: a. Treasurer's Warrants. Treasurer's warrants were signed during the meeting.

Order No. 06-143, 7:30 p.m. Public hearing on the renewal request for a liquor license from Van Reeo, Inc., d/b/a Pizza Time/Dimitris Restaurant, located at 185 US Route One. Chairman Messer opened the public hearing. As there were no comments either for or against, the hearing was closed at 7:39 p.m.

Motion by Councillor Babine, seconded by Councillor O'Reilly, to move approval on the renewal request for a liquor license from Van Reeo, Inc., d/b/a Pizza Time/Dimitris Restaurant, located at 185 US Route One.

Vote: 7 yeas.

Order No. 06-148, 7:30 p.m. Public hearing on the following requests for a Combined Massage Establishment/Massage Therapist License: Jolene Leighton, d/b/a Majestic Massage, located at 605 U.S. Route One; Gina Cass, d/b/a Coastal Therapeutic Massage, located at 136 U.S. Route One and Debra Shaw, d/b/a Majestic Massage, 605 U.S. Route One, Corner Suite 20 and on the following request for a Massage Therapist License from Virginia L. Esposito at Calm Waters Spa & Salon, located at 144 U.S. Route One. Chairman Messer opened the public hearing. As there were no comments either for or against, the hearing was closed at 7:40 p.m.

1

Motion by Chairman Messer, seconded by Councillor Babine, to move approval on the following requests for a Combined Massage Establishment/Massage Therapist License: Jolene Leighton, d/b/a Majestic Massage, located at 605 U.S. Route One; Gina Cass, d/b/a Coastal Therapeutic Massage, located at 136 U.S. Route One and Debra Shaw, d/b/a Majestic Massage, 605 U.S. Route One, Corner Suite 20 and on the following request for a Massage Therapist License from Virginia L. Esposito at Calm Waters Spa & Salon, located at 144 U.S. Route One.

Vote: 7 yeas.

Resolution 06-17. Recognizing Mike Wood for his dedication and service to the Town of Scarborough. Motion by Chairman Messer, seconded by Councillor Babine, to move approval of the Resolution 06-17, recognizing Mike Wood for his dedication and service to the Town of Scarborough, as follows: Resolution 06-17

Recognition of Michael J. Wood For his Outstanding Contributions to The Town of Scarborough

BE IT RESOLVED, by the Council of the Town of Scarborough, Maine, in Town Council assembled that,

Whereas, from time to time an individual demonstrates an extraordinary level of commitment to the Town of Scarborough; and,

Whereas, Michael Wood has served the Town with honor and distinction as a member of the Planning Board since January, 1998 to the present; and,

Whereas, Michael Wood has displayed excellent leadership skills in his service as Chairman of the Planning Board for three years and vice chairman for an additional five years; and,

Whereas, Michael Wood has previously served the Town as a member of the Open Space Committee, Oak Hill Traffic Committee, YMCA Building Committee and currently serves as a member of the Personnel Appeals Board and School Building Committee; and,

Whereas, Michael Wood has worked diligently to help make Scarborough a better place to work and live; and,

Now, Therefore, Be It Resolved, by the Scarborough Town Council in Town Council assembled, that the Town of Scarborough does hereby recognize and honor Michael Wood for his outstanding contributions to the Scarborough Community.

Signed and dated this 20th day of December, 2006 on behalf of the Scarborough Town Council and the Town Manager of Scarborough, Maine. Signed by: Jeffrey A. Messer, Council Chair and attested by Yolande P. Justice, Town Clerk.

The following individuals spoke: Susan Auglis, current Chair of the Planning Board and Rick Shinay and Harold Clough, prior members of the Planning Board.

Vote: 7 yeas.

OLD BUSINESS:

Order No. 06-136. Second reading on a Contract Zone Application from New England Expedition. Ron Owens, Town Manager, gave a brief overview on this item. Rob Crawford, Town Attorney gave a brief overview on memorandum that had been presented to the Council this evening and on the proposed contract zone agreement and responded to questions from the Council.

Motion by Councillor Babine, seconded by Chairman Messer, to Move approval of the second reading on a Contract Zone Application from New England Expedition to include the following findings and directives:

1. that the Contract Zoning Agreement and authorizations therein are found to be consistent with the Town's Comprehensive Plan, consistent with the existing and permitted uses in the Haigis Parkway District, in the public interest, will have beneficial effects on the Town as a whole which would not result if the property were developed under the existing zoning district classification; and

2. that the Official Zoning Map be changed to show the contract zone; and

3. that the Town Manager be directed to execute the Contract Zoning Agreement, subject to any minor final changes as suggested by Town Attorney.

Motion by Chairman Messer, seconded by Councillor Babine, to move approval to amend the main motion to substitute the document received previously and use the document submitted this evening from the Town Attorney as the working document.

Vote on amendment: 7 yeas.

Vote on main motion as amended:

CONTRACT ZONING AGREEMENT BETWEEN THE TOWN OF SCARBOROUGH AND THE NEW ENGLAND EXPEDITION – SCARBOROUGH, LLC

THE GATEWAY AT SCARBOROUGH

This Contract Zoning Agreement (hereinafter, this "Agreement") is made as of the ______ day of ______, 200__ by and between the TOWN OF SCARBOROUGH, a body corporate and politic, located in the County of Cumberland and State of Maine (hereinafter, the "Town"), and THE NEW ENGLAND EXPEDITION – SCARBOROUGH, LLC, a Maine limited liability company with an office at 220 Elm Street, Suite 104, New Canaan, Connecticut 06840 (hereinafter, "New England Expedition"), pursuant to the Contract Zoning provisions of Section II, Subsection I of the Zoning Ordinance of the Town of Scarborough (hereinafter, the "Zoning Ordinance").

WHEREAS, New England Expedition intends to purchase certain lots or parcels of land located on Payne Road and Haigis Parkway in Scarborough, Maine, consisting of (a) the premises currently owned by 262 Payne Road, LLC, et al., located at 262 and 274 Payne Road comprising Lots 8 and 11A shown on Town of Scarborough Tax Map R-40 and described in deeds to 262 Payne Road, LLC, et al., recorded in the Cumberland County Registry of Deeds in Book 3630, Page 199, Book 21070, Page 169 and Book 22791, Page 266, (b) the premises currently owned by TD Banknorth, N.A., located at 246, 248 and 250 Payne Road comprising Lots 5, 6 and 7 shown on Town of Scarborough Tax Map R-40 and described in deeds to Peoples Heritage Savings Bank, predecessor to TD Banknorth, N.A.,

recorded in the Cumberland County Registry of Deeds in Book 15215, Page 204 and Book 15272, Page 261, (c) the premises currently owned by 23 Spring Street, LLC located at 264 Payne Road comprising Lot 9 shown on Town of Scarborough Tax Map R-40 and described in deed to 23 Spring Street, LLC recorded in the Cumberland County Registry of Deeds in Book 18263, Page 310, and (d) the premises currently owned by GlennDonna, Inc. located on Haigis Parkway and Payne Road comprising Lot 14 shown on Town of Scarborough Tax Map R-40 and being a portion of the premises described in deed to GlennDonna, Inc. recorded in the Cumberland County Registry of Deeds in Book 7564, Page 223 (hereinafter, collectively referred to as the "Property"), the Property containing approximately seventy-four (74) acres; and,

WHEREAS, New England Expedition intends to develop the Property as a single project to be known as "The Gateway at Scarborough" (hereinafter, the "Project"), with that portion of the Project located on the northwesterly side of Payne Road to be known as "The Gateway Shoppes at Scarborough" and that portion of the Project located on the southeasterly side of Payne Road and the southwesterly side of Haigis Parkway to be known as "The Gateway Square at Scarborough", with construction of the Project anticipated to proceed in phases commencing with The Gateway Shoppes at Scarborough and progressing to The Gateway Square at Scarborough; and,

WHEREAS, the Property is currently located in the Haigis Parkway District, HP (hereinafter, the "HP District") as described in Section XVIII B. of the Zoning Ordinance; and,

WHEREAS, the HP District presently allows, as a permitted use, among other uses, retail sales and services with less than twenty thousand (20,000) square feet of retail floor area per unit of occupancy; and,

WHEREAS, New England Expedition desires to construct multiple facilities on the Property in which will be conducted various permitted uses including, but not limited to, a facility on that portion of the Property comprising The Gateway Shoppes at Scarborough located on the northwesterly side of Payne Road for the retail sale of specialty hunting, fishing and other outdoor recreational equipment by Cabela's Incorporated or its subsidiaries (hereinafter, "Cabela's"), which facility will include, in addition to retail sales space, exhibit and education areas as well as an accessory restaurant for patrons; and,

WHEREAS, Cabela's requires a facility of one hundred thirty thousand (130,000) square feet of retail floor area in order to facilitate the manner in which such facility operates and displays its products and to accommodate the unique exhibit and educational components that are an integral part of such facility; and,

WHEREAS, Cabela's requires certain specific signage attached to and associated with such facility that varies from signage permitted under Section XII of the Zoning Ordinance; and,

WHEREAS, New England Expedition desires to install certain signage, together with related improvements, lighting and landscaping, for the purpose of identifying the Project, off-site on property in the immediate vicinity of the Property; and,

WHEREAS, the sign regulations under Section XII of the Zoning Ordinance impose limitations on the placement of off-site signage relating to the Project; and,

WHEREAS, New England Expedition has requested that, notwithstanding the requirements of Section B6 of the HP District requirements and the sign regulations set forth in Section XII of the Zoning Ordinance, in addition to the other facilities proposed to

be constructed on the Property, the Town permit New England Expedition to construct a facility to be occupied by Cabela's and utilized for the uses permitted under said Section B6 of the HP District requirements containing not more than one hundred thirty thousand (130,000) square feet of retail floor area on that portion of the Property comprising The Gateway Shoppes at Scarborough located on the northwesterly side of Payne Road, together with certain specific signage attached to and associated with such facility, and to install certain signage, together with related improvements, lighting and landscaping, for the purpose of identifying the Project, off-site on property in the immediate vicinity of the Property; and,

WHEREAS, the size, location, configuration and topography of this site permit a level of buffering, landscaping and site design which will mitigate what might otherwise be adverse impacts of the Cabela's facility, and the other facilities proposed for the Property, provided the operation is restricted to the density, scale and intensity proposed by New England Expedition and further provided that the restrictions, provisions and conditions of this Agreement and the site plan and subdivision approval are strictly observed; and,

WHEREAS, the Scarborough Planning Board, pursuant to Section II, Paragraph G Subsection 3 of the Zoning Ordinance and 30-A M.R.S.A. §4352(8), and after notice and hearing and due deliberation thereon, recommended that New England Expedition be permitted to develop the Property so as to include, in addition to the other facilities proposed for the Property, a facility on that portion of the Property comprising The Gateway Shoppes at Scarborough located on the northwesterly side of Payne Road to be occupied by Cabela's and utilized for the uses permitted under said Section B6 containing not more than one hundred thirty thousand (130,000) square feet of retail floor area, together with certain specific signage attached to and associated with such facility, and to install certain signage, together with related improvements, lighting and landscaping, for the purpose of identifying the Project, off-site on property in the immediate vicinity of the Property; and,

WHEREAS, the proposed uses of the Property, being in accordance with the requirements of the HP District, are consistent with the 2006 Update of the Comprehensive Plan of the Town of Scarborough adopted by the Scarborough Town Council on July 19, 2006 (hereinafter, the "Comprehensive Plan") for the area of the Property; and,

WHEREAS, the Town of Scarborough, by and through its Town Council, having determined that the said uses are pursuant to and consistent with the Comprehensive Plan and consistent with the permitted uses within the HP District, authorized the execution of this Agreement on ______, 200__.

NOW THEREFORE, in consideration of the mutual promises made by each party to the other, the parties covenant and agree as follows:

1. The Town will amend the Zoning Map of the Town of Scarborough by adopting the map change amendment shown on Attachment 1.

2. Notwithstanding the provisions of Section B6 of the HP District requirements, New England Expedition shall be permitted to develop the Property so as to include, in addition to the other facilities proposed for the Property, a facility on that portion of the Property comprising The Gateway Shoppes at Scarborough located on the northwesterly side of Payne Road to be occupied by Cabela's and utilized for the uses permitted under Section B6 of the HP District requirements containing not more than one hundred thirty thousand (130,000) square feet of retail floor area. 3. New England Expedition is authorized to construct the Cabela's facility to be used in accordance with the requirements of the HP District, except as amended by this Agreement, together with the other facilities proposed for the Property containing such other uses as are permitted in the HP District.

4. Notwithstanding the provisions of Section XII of the Zoning Ordinance, New England Expedition shall be permitted to include signage attached to and associated with the Cabela's facility as more particularly described and shown on Attachment 2.

5. Notwithstanding the provisions of Section XII of the Zoning Ordinance, New England Expedition shall be permitted to install certain signage, together with related improvements, lighting and landscaping, which signage is generally depicted on Attachment 3, for the purpose of identifying the Project, on the property located between that portion of the Property comprising The Gateway Square at Scarborough located on the southeasterly side of Payne Road and the southwesterly side of Haigis Parkway and said Payne Road and Haigis Parkway, or within the right of way of said Payne Road or Haigis Parkway adjacent to said property, subject, however, to the terms and provisions of any agreements entered into with the owners of said property and/or the Town of Scarborough relating to such signage including, but not limited to, the following terms and provisions:

a. Such signage shall be built in accordance with the Town of Scarborough's specifications and at the expense of New England Expedition;

b. Such signage shall be maintained by New England Expedition; and

c. Except as otherwise amended by this Agreement, such signage shall comply with the requirements of Section XII of the Zoning Ordinance and all other applicable local and state regulations applicable thereto.

The Property shall be developed and used only in accordance with the site plan 6 and subdivision plan as finally approved by the Scarborough Planning Board, and as said approved site plan and subdivision plan may be amended from time to time pursuant to the provisions of the Site Plan Review Ordinance of the Town of Scarborough (hereinafter, the "Site Plan Ordinance") and the Subdivision Ordinance of the Town of Scarborough (hereinafter, the "Subdivision Ordinance"), with construction anticipated to proceed in phases commencing with that portion of the Property comprising The Gateway Shoppes at Scarborough located on the northwesterly side of Payne Road and then progressing to that portion of the Property comprising The Gateway Square at Scarborough located on the southeasterly side of Payne Road and the southwesterly side of Haigis Parkway. The phasing of the construction as outlined above shall be subject to the additional requirement that New England Expedition shall "substantially complete" the construction of that portion of the Project which includes the ten (10) buildings and related improvements to be constructed by New England Expedition, (collectively, the "NEE Buildings"), the NEE Buildings designated and shown on Attachment 4. The NEE Buildings shall be substantially complete within two (2) years from the date that New England Expedition receives Planning Board approval for the Project. For purposes hereof, "substantially complete" shall mean the completion of the clearing and rough grading of the Project building sites and related improvement areas and the internal road system, the installation of utilities, storm drains and sanitary sewer lines and the completion and approval of the foundations for the NEE Buildings. In the event that New England Expedition requires additional time to attain substantial completion as described herein, the Town Planner, or if the Town Planner chooses, the Scarborough Planning Board, may, for good cause shown, grant New England Expedition an additional one (1) year period for such purpose.

7. New England Expedition shall record this Agreement in the Cumberland County Registry of Deeds within thirty (30) days after its approval by the Scarborough Town Council.

8. The provisions of this Agreement shall be deemed restrictions on the use of the Property except as this Agreement may be amended by future written agreement of the Town of Scarborough and New England Expedition, or their successors or assigns.

9. Except as the requirements of the HP District and Section XII of the Zoning Ordinance have been amended by this Agreement, and subject to any other restrictions, provisions and conditions set forth herein regarding the development and use of the Property, all other requirements of the underlying HP District and the requirements of Section XII of the Zoning Ordinance shall apply and shall govern the use and development of the Property. Any such restrictions, provisions and conditions are an essential part of the aforesaid modification of the HP District requirements and the requirements of Section XII of the Zoning Ordinance as set forth herein, shall run with the Property, shall bind New England Expedition, its successors and assigns of the Property or any part thereof.

10. Except as expressly modified herein, the use and occupancy of the Property shall be governed by and comply with the provisions of the Zoning Ordinance and any applicable amendments thereto and nothing contained in this Agreement shall be deemed to prohibit or limit the development of the Property in any other manner so long as such development is in compliance with the applicable provisions of the Zoning Ordinance and otherwise approved pursuant to the Site Plan Ordinance, the Subdivision Ordinance and/or other applicable Scarborough Ordinances and, if applicable, State and Federal laws, ordinances and regulations.

11. Notwithstanding anything to the contrary set forth herein or in the Zoning Ordinance, in the event that Cabela's shall, for any reason following its initial occupancy of the facility containing not more than one hundred thirty thousand (130,000) square feet of retail floor area as permitted hereunder to be located on that portion of the Property comprising The Gateway Shoppes at Scarborough located on the northwesterly side of Payne Road, fail to continue to operate its business therein, then:

a. New England Expedition shall, within sixty (60) days of the date that Cabela's ceases its business operations at the facility, remove the signage unique to Cabela's from the buildings and as otherwise permitted under this Agreement;

b. New England Expedition shall, within sixty (60) days of the date that Cabela's ceases its business operations at the facility, report to the Scarborough Town Council on the status of New England Expedition's efforts to secure a substitute tenant, and will continue to update the Council regarding such efforts at intervals not later than every sixty (60) days thereafter, so as to afford the Council the opportunity to comment on any such proposed substitute tenant; and

c. New England Expedition shall have the right to substitute another retailer in such facility so long as such substitute retailer is not a discount store, wholesale club, or home improvement center, the substitute retailer to be subject to such approvals as may be required from the Scarborough Planning Board under applicable Ordinances and regulations and any other State or Federal regulatory bodies having jurisdiction over the development, and provided further, that in the event New England Expedition should seek to substitute another retailer in such facility within the first five (5) years following the date Cabela's commences business operations at the facility, such substitute retailer

shall be subject to the review and approval of the Scarborough Town Council, which approval shall not be unreasonably withheld, conditioned or delayed.

12. Any change to the development that results in either an increase in the size of the one hundred thirty thousand (130,000) square foot retail facility permitted hereunder or changes to the signage attached thereto or associated therewith, or any change with respect to the off-site signage permitted hereunder, shall require an amendment to this Agreement approved by the Scarborough Town Council and will also be subject to further Planning Board review, as required, except for any change to signage that results in the signage being in compliance with the requirements of Section XII of the Zoning Ordinance.

13. The Town of Scarborough shall have the power to enforce all conditions and restrictions of this Agreement, both through enforcement action pursuant to Section IV of the Zoning Ordinance and through legal action for specific performance of this Agreement. In the event that New England Expedition or it successors or assigns fail to develop the Project in accordance with this Agreement, or in the event of any other breach hereof, and such failure or breach continues for a period of thirty (30) days after written notice of such failure or breach, or in the event such failure or breach cannot reasonably be remedied or cured within such thirty (30) day period, if New England Expedition, its successors or assigns, fail to commence to cure or remedy such failure or breach within said thirty (30) day period and thereafter fails to diligently prosecute such cure or remedy to completion in a reasonable time taking into account the nature of such failure or breach and the action necessary to cure or remedy same, then this Agreement may be terminated by vote of the Scarborough Town Council. In that event, the Property may then be used only for such uses and according to such zoning requirements as are otherwise allowed by law.

14. In the event any provision of this Agreement is found to be invalid or unenforceable, such finding shall not affect the validity and enforceability of the remaining provisions of this Agreement. The failure of either party to insist upon strict performance of any of the terms or conditions of this Agreement or to exercise any of its rights under the Agreement shall not waive such rights and such party shall have the right to enforce such rights at any time and take such action as may be lawful and authorized under this Agreement, either in law or in equity. This Agreement and the performance thereof shall be governed, interpreted, construed and regulated by the laws of the State of Maine.

IN WITNESS WHEREOF, the parties hereto have executed this Agreement as of the date first set forth above.

WITNESS:

TOWN OF SCARBOROUGH

By:

Ronald W. Owens, its Town Manager (duly authorized by vote of the Scarborough Town Council on ______, 200_)

WITNESS: THE NEW ENGLAND EXPEDITION – SCARBOROUGH, LLC

By:_____

Barry E. Feldman Its Member

STATE OF MAINE COUNTY OF CUMBERLAND, ss.

, 200

Personally appeared the above named Ronald W. Owens, Town Manager of the Town of Scarborough, and acknowledged the foregoing instrument to be his free act deed in his said capacity and the free act and deed of said Town of Scarborough.

Before me,

Notary Public/Attorney at Law

STATE OF MAINE COUNTY OF CUMBERLAND, ss.

Personally appeared the above named Barry E. Feldman, Member of The New England Expedition – Scarborough, LLC, and acknowledged the foregoing instrument to be his free act deed in his said capacity and the free act and deed of said The New England Expedition – Scarborough, LLC.

Before me,

Notary Public/Attorney at Law

Attachment 1

Print name

[Map Change Amendment to be attached to final Agreement]

Attachment 2

[Cabela's signage depiction to be attached to final Agreement]

Attachment 3

[Project off-site signage depiction to be attached to final Agreement]

Attachment 4

[Plan of NEE' Ten Buildings and Related Improvements]

7 yeas.

Order No. 06-137. Second reading on proposed amendments to Chapter 416, The Haigis Parkway Municipal Development and Tax Increment Finance District. Motion by Chairman Messer, seconded by Councillor Babine, to move approval on the second reading on the proposed amendments to Chapter 416, the Haigis Parkway Municipal Development and Tax Increment Finance District. [Full document on file with Town Clerk's Office]

Vote: 7 yeas.

Order No. 06-138. Act on the recommendations regarding the names pertaining to the roads identified as part of the Municipal and School campus at Oak Hill. (Tabled from 11/15/06 meeting) Motion by Chairman Messer, seconded by Councillor Babine, to move approval on the following recommendations: from Sawyer Road through Memorial Park – Durant Drive and from Route 114 to the Middle School – Quentin Drive.

Vote: 7 yeas.

NEW BUSINESS: None at this time.

Item 7. Non-Action Items. None at this time.

Item 8. Committee Reports:

- 1. Standing Committee Reports and 2. Other Committee Reports.
 - a. Appointments Committee. No report.
 - b. Finance Committee. No report.
 - c. Ordinance Committee. Councillor Most stated that the next meeting is scheduled for Wednesday, January 10, 2007, at 7:00 p.m. in Council Chambers.

Councillor Most gave a brief overview on the following:

Comprehensive Plan Implementation Committee: This committee is moving forward with several important proposals that will support the implementation of the Comprehensive Plan. The first is a development transfer proposal. The next step in that process is to hold a focus group. They are also working on density bonuses for affordable housing.

Item 9. Public Comments.

1. Peter Angis 26 Old Blue Point Road – spoke on the Rachel Carsons Refuge boat ramp portage on Spurwink Road regarding a possible boat [motarized boats] ramp for use by commercial shellfish diggers.

2. Timothy Downs, 71 Kings Street – spoke of behalf of the Shellfish Conservation Committee regarding the boat ramp issue.

Item 10. Town Manager Report. None at this time.

Item 11. Council Member Comments. Closing comments were made by Council members.

Item 12. Adjournment. Motion by Councillor Babine, seconded by Councillor Rancourt, to move approval to adjourn the regular meeting of the Scarborough Town Council.

Vote: 7 yeas.

Meeting adjourned at 8:47 p.m.

Respectfully submitted,

Yolande P. Justice, Town Clerk

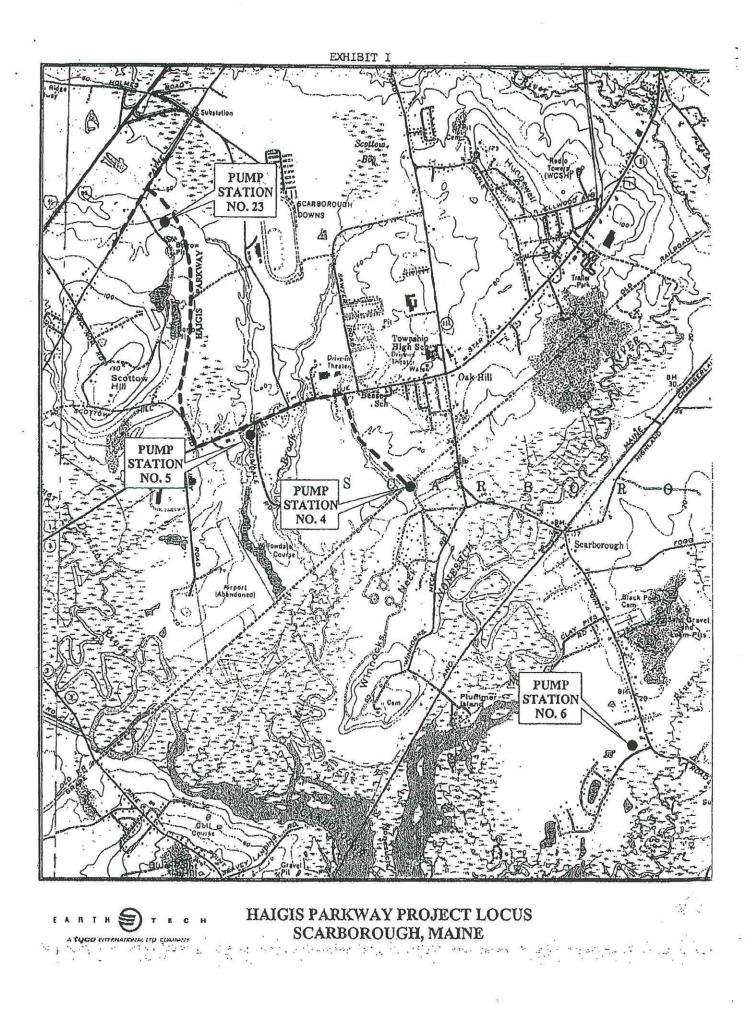


Exhibit J

:

Cumberland County TIF Bonds (1985-2000)

County	District Name	Municipal TIF Bonds
Cumberland	Pipeline	\$510,000.00
Cumberland	Lanco Assembly	\$0.00
Cumberland	Acadia/Glassworld	\$0.00
Cumberland	Eight Comers	\$7,098,270.00
Cumberland	Longfellow, Inc.	00.02
Cumberland	Cummings Rd Business Park	\$0.00
Cumberland	DeLorme Technologies	\$0.00
Cumberland	First Atlantic	\$0.00
Cumberland	Northbrook	\$0.00
Cumberland	North Windham	\$0.00
Cumberland	Desert Road & Downtown	\$3,150,000.00
Cumberland	Nichols-Portland	\$0.00
Cumberland	Durastone	\$0.00
Cumberland	National Semiconductor	\$0.00
Cumberland	Desert Road Industrial Park	\$1,315,000.00
Cumberland	Destination Freeport	\$0.00
Cumberland	D&G Machine	\$0.00
Cumberland	Bramhall Partners/Holt Hall	\$0.00
Cumberland	Westbrook Power	\$0.00
Cumberland	West Falmouth Crossing	\$0.00
Cumberland	Gorham Industrial Park	\$0.00
Cumberland	Gorham Energy Project	\$0.00
Cumberland	Auto Europe	\$0.00
Cumberland	Gambo	\$0.00
Cumberland	UNUM-Provident	\$0.00
Cumberland	Bath Road	\$1,500,000.00
Cumberland	Bookland at Bayside	\$0.00
Cumberland	Town of Cumberland	\$0.00
Cumberland	Town Center	\$2,500,000.00
Cumberland	Jordan Sysco	\$0.00
Cumberland	Stagecoach, Inc.	\$0.00
Cumberland	Route One South	\$6,750,000.00
Cumberland	Portland Regency	\$0.00
Cumberland	EnvisioNet	\$0.00
Cumberland	Fairchild Semiconductor	\$4,000,000.00
Cumberland	Cargill Park	\$500,000.00
Cumberland	Route 100	\$1,900,000.00
Cumberland	J E Goold & Co.	\$0.00
Cumberland	- Route One North	\$2,250,000.00
Cumberland	Portland Natural Gas/Pipeline	\$0.00
Cumberland	Sable Oaks	\$850,000.00
Cumberland	Brunswick Technologies	\$2,285,000.00
Cumberland	Southern Container	\$0.00

والمحاصين والمحاصين والمحاصين والمحر ومحر ومحر والمحاص والمحاص والمحاص والمحاص والمحاص

Exhibit B

(Estimated Increased Assessed Values and Tax Shift Benefits)

Exhbit B-1 - Captured Assessed Value & TIF Revenue Projections The Gateway At Scarborough - Haigis Parkway Tax Increment Financing District - Second Amendment

			TIF	Projected	Projected	Percent of	TIF District				
			Original	Total Taxable	Increased	Value	Projected	Projected	Projected	Projected Total	Projected Total
Fiscal	TIF	CEA	Assessed	Assessed	Taxable	Captured	Captured	Mil Rate	General Fund	TIF Revenue	TIF Revenue
Year	Year	Year	Value (OAV)	Value	Assessed Value	above	Assessed	(FY22	Revenue	to Dev.	to Town
						OAV	Value	15.02)	0%	for CEA	
2019-2020	17	17	\$8,563,500	\$66,019,610	\$57,456,110	91%	\$52,532,121	14.70	\$72,345	\$654,225	\$118,035
2020-2021	18	18	\$8,563,500	\$86,388,287	\$77,824,787	85%	\$65,979,854	14.86	\$176,054	\$825,000	\$155,422
2021-2022	19	19	\$8,563,500	\$92,179,298	\$83,615,798	79%	\$65,738,740	15.02	\$268,559	\$825,000	\$162,351
2022-2023	20	20	\$8,563,500	\$92,179,298	\$83,615,798	100%	\$83,615,798	15.47	\$0	\$547,190	\$746,397
2023-2024	21		\$8,563,500	\$100,475,435	\$91,141,220	100%	\$91,141,220	14.08	\$0	\$0	\$1,283,268
2024-2025	22		\$8,563,500	\$100,475,435	\$91,911,935	100%	\$91,911,935	14.50	\$0	\$0	\$1,332,944
2025-2026	23		\$8,563,500	\$100,475,435	\$91,911,935	100%	\$91,911,935	14.94	\$0	\$0	\$1,372,932
2026-2027	24		\$8,563,500	\$100,475,435	\$91,911,935	100%	\$91,911,935	15.39	\$0	\$0	\$1,414,120
2027-2028	25		\$8,563,500	\$100,475,435	\$91,911,935	100%	\$91,911,935	15.85	\$0	\$0	\$1,456,544
2028-2029	26		\$8,563,500	\$109,518,224	\$100,954,724	100%	\$100,954,724	14.42	\$0	\$0	\$1,455,767
2029-2030	27		\$8,563,500	\$109,518,224	\$100,954,724	100%	\$100,954,724	14.85	\$0	\$0	\$1,499,440
2030-2031	28		\$8,563,500	\$109,518,224	\$100,954,724	100%	\$100,954,724	15.30	\$0	\$0	\$1,544,423
2031-2032	29		\$8,563,500	\$109,518,224	\$100,954,724	100%	\$100,954,724	15.76	\$0	\$0	\$1,590,756
2032-2033	30		\$8,563,500	\$109,518,224	\$100,954,724	100%	\$100,954,724	16.23	\$0	\$0	\$1,638,479
							Future Yea	ars Totals:	\$0	\$547,190	\$15,335,069
							Future Years	Averages:	\$0	\$49,745	\$1,394,097

Assumptions:

1. Projections show anticipated increased assessed values, captured assessed values, and TIF revenues for future years and extension period of District. The first three rows show actual values and revenues for the respective years.

2. Projections assume a 3% annual mil rate increase (except in assumed Town-wide revaluation years) and Town-wide revaluations every five years which results in an assumed 9% mil rate decrease and property assessed value increase of 9%. Revaluation years are noted with gray highlighting. Assumes no new improvements within the District.

3. Projections assume 2008 Credit Enhancement Agreement with New England Expedition reaches total payment cap of \$8,250,000 during the 2022-2023 Fiscal Year and ends. For 4. Projections are much less likely to be accurate farther into the future and are for demonstrative purposes only.

Exhibit B-2 | Tax Shift Benefits

The Gateway At Scarborough Haigis Parkway Tax Increment Financing District - Second Amendment

Fiscal Year	TIF Year	State Aid to Education Benefit	County Tax Benefit	State Revenue Sharing Benefit	Total Tax Benefit
2022-2023	20	-	-	-	-
2023-2024	21	-	-	-	-
2024-2025	22	-	\$48,676	\$58,956	\$107,632
2025-2026	23	\$607,051	\$53,050	\$64,166	\$724,266
2026-2027	24	\$661,685	\$53,497	\$64,699	\$779,881
2027-2028	25	\$667,281	\$53,497	\$64,699	\$785,477
2028-2029	26	\$667,281	\$53,497	\$64,699	\$785,477
2029-2030	27	\$667,281	\$53,497	\$64,699	\$785,477
2030-2031	28	\$667,281	\$58,751	\$70,936	\$796,968
2031-2032	29	\$732,931	\$58,751	\$70,936	\$862,618
2032-2033	30	\$732,931	\$58,751	\$70,936	\$862,618
2033-2034		\$732,931	\$58,751	\$70,936	\$862,618
2034-2035		\$732,931	\$58,751	\$70,936	\$862,618
2035-2036		\$732,931	-	-	\$732,931
	Totals:	\$7,602,515	\$609,469	\$736,598	\$8,948,582
	Averages:	\$691,138	\$55,406	\$66,963	\$745,715

Assumptions:

1. Data sources include the 2021-2022 mil rate/commitment reported by the Town, Cumberland County's FY2021 Tax Distribution Schedule, the State Treasurer's Office Municipal Revenue Sharing projections for FY2022, published 07/02/2021, and the Maine Department of Education 10/20/21 2021-2022 ED 279 form for Scarborough Schools.

2. Tax shift losses are comprised of declining subsidies in revenue sharing and increasing obligations to pay county taxes. Tax shift losses occur a couple of years following the year in which the new assessed value is first recognized in the assessment. No tax shift losses occur when a TIF captures all of the new value.

3. These projections assume that the formulas and general inputs for state subsidies and county taxes do not change over time and they assume that all other values in other communities are static relative to one another except for the new value assessed. The projections are less likely to be accurate farther into the future.

4. Assumes the assessment ratio in the Town is 100% when new property value arrives, such that the market value of new property is used for assessment purposes.

5. The projections above assume that no tax increment financing district is put in place, thus the mil rate is reduced by the influx of new value in the Town. This analysis factors in tax shift impacts resulting from the project's new assessed value into future commitments and mil rate calculations to arrive at projected property tax payments.

Exhibit C

(Notice of Public Hearing)

NOTICE OF PUBLIC HEARING TOWN OF SCARBOROUGH Regarding

The Approval of the Second Amendment to "The Gateway at Scarborough – Haigis Parkway Municipal Development and Tax Increment Financing District" and the Development Program therefor.

Notice is hereby given that the Town of Scarborough will hold a public hearing at its Town Council Meeting on

Wednesday, January 19, 2022 Via Zoom and in Person At the Scarborough Municipal Building located at 259 US-1, Scarborough, ME 04074 at 7:00 p.m.

The purpose of the public hearing is to receive public comment on the item identified above, pursuant to the provisions of Chapter 206 of Title 30-A of the Maine Revised Statues, as amended.

The proposed second amendment to The Gateway at Scarborough – Haigis Parkway TIF seeks to extend the term of the district to the full maximum term of 30 years through June 30, 2033. Following the approval of the second amendment, the Town will capture 100% of the increased assessed value as captured assessed value and use the increased tax increment revenues for approved municipal project costs.

A copy of the materials relating to the amendment to The Gateway at Scarborough – Haigis Parkway TIF District will be on file with the Town Clerk prior to the public hearing. All interested persons are invited to attend the public hearing and will be given an opportunity to be heard at that time. A copy of the proposed application is available at the Town Clerk's Office and can also be obtained by calling the Town Clerk at 207-730-4000 during normal business hours and requesting that a copy be mailed to you. All interested persons are invited to participate in the public hearing and will be given an opportunity to be heard.

The Scarborough Town Council will hold this public hearing remotely using Zoom and in person. If members of the public prefer to participate remotely, allow your computer to install the free Zoom app to get the best meeting experience.

ZOOM MEETING INSTRUCTIONS: The link to the on-line meeting will be posted on the 'town calendar' on the Town's website: scarboroughmaine.org.

Public comments will be taken at the meeting and written comments should be submitted to clerksoffice@scarboroughmaine.org.

I certify that this is an original page from the Portland press Herald. Uplander Justice 01/21/2022 **BUSINESS**

ing & Donor Services Officer to support the development staff with the cultivation of planned giving donors and the documentation of planned gifts, be responsible for providing stewardship of and services to donors who have made a planned gift or be-guest intention to the Foundation, and to support the Director of Gift Planning with the administration of realized bequests This is an office position localed in Portland. Competitive benefit package, salary range \$65K-\$70K commensurate with experience, EOE, FMI www.mainecf.org Forward resume and cover letter by January 14, 2022, to Jana Robinson at resumes@ mainecf.org

SUBSCRIBE AND SAVE.



pressherald.com/ subscribe

Jaeprownmaine VANSITT MAIRLOUD gmail.com **General Help**

Distribution Drivers

The Forecaster is seeking two dependable part-time distribution drivers. This position is responsible for the loading and delivery of various free and niche publications to assigned locations in the Portland, Mid Coast and Southern Maine markets. This position is based out of our South Portland facility. A company vehicle is provided.

Approximate shift hours are Monday, Wednesday, Thursday and Friday 8 to 3 p.m., Flexibility is necessary due to print schedule.

The ideal candidates should be a responsible, reliable, eager and conscientious, able to lift and load bundles weighing from 10 up to 25 lbs. repetitively and able to get in and out of the vehicle frequently during scheduled shift. Must have had a valid driver's license for a minimum of one year, a clean driving record and be able to work as part of a team.

A benefit package is included. If you are interested, please forward resume to the address listed below.

FORECASTER Sun Media Group

104 Park Street Lewiston, ME 04240 Or email: humanresources@sunjournal.com

The Forecaster is a division of the Sun Media Group

We are an equal opportunity employer and prohibit discrimination and harassment of any kind. All applicants will be considered for employment without attention to race, color, religion, sex, gender identity, sexual orientation, national origin, veteran or disability status,

Public Notices

Public Notices are a permanent and independent record of government and court actions These include state and local government meetings, rule available contracts, making, zoning changes, and many more, as required by law. In addition, parties to some court proceedings, such as foreclosures, probate, and estate actions are required to publish notices to ensure notification of affected parties, as well as the general public. These notices also alert business owners, large and small, to potential government contractual jobs, helping to ensure economic activity across a level playing field. Public notices have existed to ensure transparency in all levels of government since the founding of the United States.

State and local notices are published in Maine newspapers and are also recorded at mainenotices.com, where anyone can browse or search notices, and sign up to receive email alerts when relevant notices appear.



LEGAL ADVERTISEMENT HISTORIC PRESERVATION BOARD **CITY OF PORTLAND** The Portland Historic Preservation Board will 2. PUBIC HEARING on Wednesday, Appropriateness for www.windhammaine. January 19, 2022 at Roofing Replacement; us/DocumentCenter/ 176 VAUGHAN STREET; View/7970/New-Liquor-

Preservation Board will 3. WORKSHOP conduct this meeting i. Staff Review of Zoom link provided

your inbox every Monda

pressherald.com/dailydothis

Your weekly guide to daily fun.

on the agenda in accordance with the requirements of 1 M.R.S. section 403-B and the City Council's Remote Participation Policy. For more information on how to access the remote meeting and how to give public comment, please go to www.portlandmaine. gov/remotePUD Public comments will be taken for each item on

the agenda during the estimated allotted time and written comments should be submitted to hp@portlandmaine. gov. Please note that the placement of each 2022 at 6:30 p.m. in the placement of each item on the agenda is subject to change - please check the at 8 School Road, to Agenda & Minutes receive comment on Center prior to the a new Liquor License meeting for the item application submitted

Portland Downtown, Applicant.

Due to the existence 176 Vaughan Street of an emergency or C o n d o m i n i u m urgent issue, the Historic Association.

by remote methods/ Recently Completed technology at the Projects



License-Linda Morrell

Town Clerk, CCM

SUBSCRIBE & SAVE pressherald.com/subscribe

Portland Press H/ Saturday, January 8, 2022 C5

Public Notice K **Public Notice** To the members of NOTICE OF PUBLIC HEARING the North Yarmouth-TOWN OF SCARBOROUGH The Approval of the Second Amendment to "The Gateway at Scarborough - Haigis Parkway Municipal Development and Tax Increment Financing District" and the Development Program therefor. Notice is hereby given that the Town of Scarborough will hold a public hearing at its Town Council Meeting op Cumberland Mutual Fire Insurance Company, you are hereby notified that the annual meeting will be held at 1250 Congress Street, Portland, ME 04102 on January 10, Scarborough Will hold a public fielding and Town Council Meeting on Wednesday, January 19, 2022 Via Zoom and in Person At the Scarborough Municipal Building located at 259 US-1, Scarborough, ME 04074 at 7:00 p.m. 2022 at 7:30 p.m. **Public Notice** TOWN OF WINDHAM Notice is hereby given that the Windham The purpose of the public hearing is to receive Town Council will hold public comment on the item identified above, pursuant to the provisions of Chapter 206 of Title 30-A of the Maine Revised Statues, as amended. The proposed second amendment to The Gateway at Scarborough – Haigis Parkway TIF seeks to extend the term of the district to the full maximum term of 30 years through June 30, 2033. Following the approval of the second amendment, the Town will capture 100% of the increased assessed value as captured assessed value and use the increased tax increment revenues for approved municipal project costs A copy of the materials relating to the amendment to The Gateway at Scarborough - Haigis Parkway TIF District will be on file with the Town Clerk prior to the public hearing. All interested persons are invited to attend the public hearing and will be given an opportunity to be heard at that time. A copy of the proposed application is available at the Town Clerk's Office and can also be obtained by calling the Town Clerk at 207-730-4000 during normal business hours and requesting that a copy be mailed to you. All interested persons are invited to participate in the public hearing and will be given an opportunity to be heard. The Scarborough Town Council will hold this public hearing remotely using Zoom and in person. If members of the public prefer to participate remotely, allow your computer to install the free Zoom app to get the best ZOOM MEETING INSTRUCTIONS: The link to the on-line meeting will be posted on the 'town calendar' on the Town's website: scarboroughmaine.org Public comments will be taken at the meeting and written comments should be submitted to: clerksoffice@scarboroughmaine.org

man in the second and the second for the second

Exhibit D

(Certified Copy of the Public Hearing Minutes)

MINUTES SCARBOROUGH TOWN COUNCIL WEDNESDAY – JANUARY 19, 2022 HYBRID REGULAR MEETING - 7:00 P.M.

Item 1. Call to Order. Chairman Cloutier called the regular meeting of the Scarborough Town Council to order at 7:02 p.m.

Item 2. Pledge of Allegiance.

Item 3. Roll Call. Roll was called by Yolande P. Justice, Town Clerk. Thomas J. Hall, Town Manager, was also present. Those Councilors present:

Councilor April V. Sither Councilor Jonathan E. Anderson Councilor Paul M. Johnson Chairman John R. Cloutier

Item 4. General Public Comments. None at this time.

Item 5. Minutes: January 5, 2022 – Regular Town Council Meeting and January 12, 2022 – Special Town Council Meeting. Motion by Councilor Caterina, seconded by Councilor Anderson, to move approval of the minutes January 5, 2022 – Regular Town Council Meeting and January 12, 2022 – Special Town Council Meeting, as written.

Roll Call Vote:

Councilor April V. Sither - Yea Councilor Jonathan E. Anderson - Yea Councilor Paul M. Johnson - Yea Chairman John R. Cloutier - Yea

Item 6. Adjustment to the Agenda. Not at this time.

Item 7. Items to be signed: a. Treasurer's Warrants. Treasurer Warrants were signed prior to the meeting.

Item 8. Town Manager Report. Thomas J. Hall, Town Manager, gave the following updates:

- The Army Corp of Engineers notify the Town that \$4.8 million in federal money had been designated to do the dredging project to start this year and will be completed next spring.
- MDOT issued their 3-year Work Plan and one of the plans would be a \$6 million project that supports the Eastern Trail.
- Public Works posted a video on line showing them plowing icebergs and snow off route one along the marsh. At some point we will need to work with MDOT to address the flooding issue along the marsh area.
- There have been numerous complaints from residents relating to inconsistency with mail delivery. He did reach out to Senator Collins office and she has sent a letter to the Post Master General pertaining to this matter. He would keep the Council posted as to what the response is.
- There are currently two large developments coming before the Planning Board: the first is the IDEXX Manufacturing and Research Development Facility and Costco is planning a

large facility on the corner of Payne and Scarborough Downs Road. Both are located in the Innovation District in the downs.

• Staff had been working with a developer on a contract zone application to build an apartment complex on the corner of Mussey Road and Gorham Road. Staff was notified that the developer would be withdrawing their application and would proceed through the regular process.

Order No. 22-005, 7:00 p.m. Public hearing and action on the new request for a Food Handlers License from Michael Alfiero, d/b/a Harbor Fish Market, located at 246 US Route One. [Town Clerk] The Town Clerk noted that everything was in order and recommended approval. Chairman Cloutier opened the public hearing. As there were no comments either for or against, the hearing was closed at 7:16 p.m.

Motion by Councilor Caterina, seconded by Councilor Anderson, to move approval on the new request for a Food Handlers License from Michael Alfiero, d/b/a Harbor Fish Market, located at 246 US Route One.

Roll Call Vote:

Councilor April V. Sither - Yea Councilor Jonathan E. Anderson - Yea Councilor Paul M. Johnson - Yea Chairman John R. Cloutier - Yea

Order No. 22-006, 7:00 p.m. Public hearing and action on Council Order Amending The Gateway at Scarborough – Haigis Parkway Municipal Development and Tax Increment Financing District and Development Program. *[Finance Committee]* Council Johnson, Chair of the Finance Committee, gave a brief overview on this Order. He then introduced the Town's Attorney.

• Shana Mueller, Town Attorney, also spoke on this Order and explained the change in the order being presented this evening.

Chairman Cloutier opened the public hearing at 7:23 p.m. As there were no comments either for or against, the hearing was closed at 7:24 p.m.

Motion by Councilor Caterina, seconded by Councilor Anderson, to move approval of Council Order Amending The Gateway at Scarborough – Haigis Parkway Municipal Development and Tax Increment Financing District and Development Program.

Motion by Councilor Johnson, seconded by Councilor Sither, to move approval to amend the main motion to accept the changes in the red-lined documents - Exhibit D, as presented this evening.

IN TOWN COUNCIL ORDER #22-006

Amendment to The Gateway at Scarborough – Haigis Parkway Municipal Development and Tax Increment Financing District and Development Program

WHEREAS, the Town of Scarborough (the "<u>Town</u>") is authorized pursuant to Chapter 206 of Title 30-A of the Maine Revised Statutes, as amended, to amend the term for the district designated as The Gateway at *Scarborough – Haigis Parkway Municipal Development and Tax Increment*

Financing District (the "<u>District</u>") and amend the development program (the "<u>Development</u> <u>Program</u>") for the District; and

WHEREAS, the District was first approved by DECD on June 3, 2003; and

WHEREAS, the First amendment to the District was approved on February 23, 2007; and

WHEREAS, the Town desires to amend the District by extending the term of the District to the full maximum term of 30 years.

WHEREAS, there is a need for economic development in the Town of Scarborough, in the surrounding region, and in the State of Maine; and

WHEREAS, there is a need to improve and broaden the tax base of the Town; and to improve the general economy of the Town and the surrounding region; and

WHEREAS, the Town has held a public hearing on the amendment to the District and its Development Program in accordance with the requirements of 30-A M.R.S.A. § 5226, upon at least ten (10) days prior notice published in a newspaper of general circulation within the Town; and

WHEREAS, it is expected that approval will be obtained from the Maine Department of Economic and Community Development (the "Department") approving the amendment to the Downtown District.

ORDERED AS FOLLOWS:

<u>Section 1.</u> The Town of Scarborough hereby approves the Second Amendment to The Gateway at Scarborough – Haigis Parkway Municipal Development and Tax Increment Financing District and the Development Program in such form and as presented to the Town Council, such amendment to be pursuant to the following findings, terms, and provisions.

Section 2. The Town Council hereby finds and determines that:

(a) The Second Amendment to The Gateway at Scarborough – Haigis Parkway Municipal Development and Tax Increment Financing District will not result in the District falling out of compliance with any of the conditions of 30-A M.R.S.A. Section 5223(3) (Pursuant to Title 30-A M.R.S.A. Section 5223(3)(D), downtown tax increment financing districts are exempt from certain statutory requirements and thresholds, including valuation and acreage caps); and); and

(b) The Town Council has considered all evidence, if any, presented to it with regard to any adverse economic effect on or detriment to any existing business and has found and determined that such adverse economic effect on or detriment to any existing business, if any, is outweighed by the contribution expected to be made through the District and the Development Program.

Section 3. The Town Manager, or his duly appointed representative, is hereby authorized, empowered and directed to submit the proposed amendment of the District and the proposed amendment to the Development Program for the District to the Department for review and approval pursuant to the requirements of 30-A M.R.S.A. § 5226.

<u>Section 4.</u> The foregoing amendment of the District and approval of the amendment to the Development Program shall automatically become final and shall take full force and effect upon receipt by the Town of approvals thereof by the Department, without requirement of further action by the Town, the Town Council, or any other party.

<u>Section 5.</u> The Town Manager, or his duly appointed representative, is hereby authorized and empowered, at his/her discretion, from time to time, to make such revisions to the Development Program as the Town Manager, or his duly appointed representative, deems reasonably necessary or convenient in order to facilitate the process for review and approval of the amendment to the District and/or the Development Program by the Department, or for any other reason, so long as such revisions are not inconsistent with these resolutions or the basic structure and intent of the Downtown District and the Downtown Development Program.

Dated: January 19, 2022

Roll Call Vote on Amendment:

Councilor April V. Sither - Yea Councilor Jonathan E. Anderson - Yea Councilor Paul M. Johnson - Yea Chairman John R. Cloutier – Yea

Councilor Jean-Marie Caterina - Yea Councilor Donald R. Hamill - Yea Councilor Kenneth M. Johnson - Yea outier – Yea

Vote on Main Motion as Amended:

IN TOWN COUNCIL ORDER #22-006

Amendment to The Gateway at Scarborough – Haigis Parkway Municipal Development and Tax Increment Financing District and Development Program

WHEREAS, the Town of Scarborough (the "<u>Town</u>") is authorized pursuant to Chapter 206 of Title 30-A of the Maine Revised Statutes, as amended, to amend the term for the district designated as The Gateway at *Scarborough – Haigis Parkway Municipal Development and Tax Increment Financing District* (the "<u>District</u>") and amend the development program (the "<u>Development Program</u>") for the District; and

WHEREAS, the District was first approved by DECD on June 3, 2003; and

WHEREAS, the First amendment to the District was approved on February 23, 2007; and

WHEREAS, the Town desires to amend the District by extending the term of the District to the full maximum term of 30 years.

WHEREAS, there is a need for economic development in the Town of Scarborough, in the surrounding region, and in the State of Maine; and

WHEREAS, there is a need to improve and broaden the tax base of the Town; and to improve the general economy of the Town and the surrounding region; and

WHEREAS, the Town has held a public hearing on the amendment to the District and its Development Program in accordance with the requirements of 30-A M.R.S.A. § 5226, upon at least ten (10) days prior notice published in a newspaper of general circulation within the Town; and

WHEREAS, it is expected that approval will be obtained from the Maine Department of Economic and Community Development (the "Department") approving the amendment to the District.

ORDERED AS FOLLOWS:

<u>Section 1.</u> The Town of Scarborough hereby approves the Second Amendment to The Gateway at Scarborough – Haigis Parkway Municipal Development and Tax Increment Financing District and the Development Program in such form and as presented to the Town Council, such amendment to be pursuant to the following findings, terms, and provisions.

Section 2. The Town Council hereby finds and determines that:

(a) The Second Amendment to The Gateway at Scarborough – Haigis Parkway Municipal **Development and Tax Increment Financing District** will not result in the District falling out of compliance with any of the conditions of 30-A M.R.S.A. Section 5223(3) (Pursuant to Title 30-A M.R.S.A. Section 5223(3)(D); and

(b) The Town Council has considered all evidence, if any, presented to it with regard to any adverse economic effect on or detriment to any existing business and has found and determined that such adverse economic effect on or detriment to any existing business, if any, is outweighed by the contribution expected to be made through the District and the Development Program.

Section 3. The Town Manager, or his duly appointed representative, is hereby authorized, empowered and directed to submit the proposed amendment of the District and the proposed amendment to the Development Program for the District to the Department for review and approval pursuant to the requirements of 30-A M.R.S.A. § 5226.

<u>Section 4.</u> The foregoing amendment of the District and approval of the amendment to the Development Program shall automatically become final and shall take full force and effect upon receipt by the Town of approvals thereof by the Department, without requirement of further action by the Town, the Town Council, or any other party.

Section 5. The Town Manager, or his duly appointed representative, is hereby authorized and empowered, at his/her discretion, from time to time, to make such revisions to the Development Program as the Town Manager, or his duly appointed representative, deems reasonably necessary or convenient in order to facilitate the process for review and approval of the amendment to the District and/or the Development Program by the Department, or for any other reason, so long as such revisions are not inconsistent with these resolutions or the basic structure and intent of the District and the Development Program.

Dated: January 19, 2022

Roll Call Vote:

Councilor April V. Sither - Yea Councilor Jonathan E. Anderson - Yea Councilor Paul M. Johnson - Yea

Anderson - YeaCouncilor Jean-Marie Caterina - YeaAnderson - YeaCouncilor Donald R. Hamill - YeaIson - YeaCouncilor Kenneth M. Johnson - YeaChairman John R. Cloutier - Yea

OLD BUSINESS:

Order No. 21-111. Act on the new request for the following Marijuana Establishment License:

• KTK Noyes Cultivation, LLC, located at 148B Pleasant Hill Road, for an Adult Use Marijuana Cultivation Facility. [Tabled from the January 5, 2022, Town Council meeting.]

[Assistant Town Manager] Liam Gallagher, Assistant Town Manager, gave a brief overview on this Order.

Motion by Councilor Caterina, seconded by Councilor Anderson, to move approval of the new request for the following Marijuana Establishment License:

• KTK Noyes Cultivation, LLC, located at 148B Pleasant Hill Road, for an Adult Use Marijuana Cultivation Facility.

Roll Call Vote:

Councilor April V. Sither - Yea Councilor Jonathan E. Anderson - Yea Councilor Paul M. Johnson - Yea Chairman John R. Cloutier – Yea

NEW BUSINESS:

Order No. 22-007. Act on the recommendation to appointment Jason Kenney of ecomaine, as the Representative from Scarborough, to serve on the Long Creek Watershed Management District Board of Directors. *[Town Manager]* Thomas J. Hall, Town Manager, gave a brief overview on this Order.

Motion by Councilor Caterina, seconded by Councilor Anderson, to move approval to appointment Jason Kenney of ecomaine, as the Representative from Scarborough, to serve on the Long Creek Watershed Management District Board of Directors.

Roll Call Vote:

Councilor April V. Sither - Yea Councilor Jonathan E. Anderson - Yea Councilor Paul M. Johnson - Yea Chairman John R. Cloutier – Yea

Item 9. Non-Action Item. None at this time.

Item 10. Standing and Special Committee Reports and Liaison Reports.

- Councilor Caterina gave an update on the MMA presentation on housing she had attended via zoom and noted that she would be attending the Legislative Policy Committee meeting via zoom tomorrow.
- Councilor Anderson gave an update on the Community Services and Rec Advisory Board, the Library Board of Trustees and the Transportation Committee. The School building committee would be having a meeting next week regarding facilitates. In response to a question from Councilor K. Johnson, Councilor Anderson noted that the Transportation Committee had agreed to have their meetings live streamed, starting next week.
- Councilor Sither gave an update on the Conservation Commission. She noted that she would be starting to meet with Department Heads and a zoom meeting with the executive of GPGOG.
- Council P. Johnson noted the Finance Committee would be meeting on Tuesday, Feb 1 4:30 p.m. Downs Bus tour Wednesday at 26th at 2:30 p.m.
- Council Hamill gave an update on the Ordinance Committee and he apologized for not having the Pest Management item on the agenda.
- Chairman Cloutier an update on the METRO Coalitions on Growth, To was keynote speaker. Very little support with what the state was bring forward.

Item 11. Council Member Comments.

• Councilor P. Johnson had been tasked with the Councilors Corner in the newspaper and he went on to read what he was going to put in the paper.

Item 12. Adjournment. Motion by Councilor Caterina, seconded by Councilor Anderson, to move approval to adjourn the regular meeting of the Scarborough Town Council.

Roll Call Vote:

Councilor April V. Sither - Yea Councilor Jonathan E. Anderson - Yea Councilor Paul M. Johnson - Yea Chairman John P

Sither - YeaCouncilor Jean-Marie Caterina - YeaE. Anderson - YeaCouncilor Donald R. Hamill - Yeaohnson - YeaCouncilor Kenneth M. Johnson - YeaChairman John R. Cloutier – Yea

Meeting adjourned at 7:54 p.m.

Respectfully submitted,

Yolande Palmer Justice Town Clerk

State of Maine County of Cumberland

I do, hereby attest, that these draft minutes reflect the action of the Town Council at their meeting held on Wednesday, January 19, 2022.

Singed and dated this 21st day of January, 2022.

lande Polistice

Yolande Palmer Justice, Town Clerk/Notary Public Commission Expires: 10/31/2022

Exhibit E

(Town Council Order)

IN TOWN COUNCIL ORDER #22-006

Amendment to The Gateway at Scarborough – Haigis Parkway Municipal Development and Tax Increment Financing District and Development Program

WHEREAS, the Town of Scarborough (the "<u>Town</u>") is authorized pursuant to Chapter 206 of Title 30-A of the Maine Revised Statutes, as amended, to amend the term for the district designated as The Gateway at *Scarborough – Haigis Parkway Municipal Development and Tax Increment Financing District* (the "<u>District</u>") and amend the development program (the "<u>Development Program</u>") for the District; and

WHEREAS, the District was first approved by DECD on June 3, 2003; and

WHEREAS, the First amendment to the District was approved on February 23, 2007; and

WHEREAS, the Town desires to amend the District by extending the term of the District to the full maximum term of 30 years.

WHEREAS, there is a need for economic development in the Town of Scarborough, in the surrounding region, and in the State of Maine; and

WHEREAS, there is a need to improve and broaden the tax base of the Town; and to improve the general economy of the Town and the surrounding region; and

WHEREAS, the Town has held a public hearing on the amendment to the District and its Development Program in accordance with the requirements of 30-A M.R.S.A. § 5226, upon at least ten (10) days prior notice published in a newspaper of general circulation within the Town; and

WHEREAS, it is expected that approval will be obtained from the Maine Department of Economic and Community Development (the "Department") approving the amendment to the District.

ORDERED AS FOLLOWS:

<u>Section 1.</u> The Town of Scarborough hereby approves the Second Amendment to The Gateway at Scarborough – Haigis Parkway Municipal Development and Tax Increment Financing District and the Development Program in such form and as presented to the Town Council, such amendment to be pursuant to the following findings, terms, and provisions.

Section 2. The Town Council hereby finds and determines that:

(a) The Second Amendment to The Gateway at Scarborough – Haigis Parkway Municipal **Development and Tax Increment Financing District** will not result in the District falling out of compliance with any of the conditions of 30-A M.R.S.A. Section 5223(3) (Pursuant to Title 30-A M.R.S.A. Section 5223(3)(D); and

(b) The Town Council has considered all evidence, if any, presented to it with regard to any adverse economic effect on or detriment to any existing business and has found and determined that such adverse economic effect on or detriment to any existing business, if any, is outweighed by the contribution expected to be made through the District and the Development Program.

Section 3. The Town Manager, or his duly appointed representative, is hereby authorized, empowered and directed to submit the proposed amendment of the District and the proposed amendment to the Development Program for the District to the Department for review and approval pursuant to the requirements of 30-A M.R.S.A. § 5226.

<u>Section 4.</u> The foregoing amendment of the District and approval of the amendment to the Development Program shall automatically become final and shall take full force and effect upon receipt by the Town of approvals thereof by the Department, without requirement of further action by the Town, the Town Council, or any other party.

<u>Section 5.</u> The Town Manager, or his duly appointed representative, is hereby authorized and empowered, at his/her discretion, from time to time, to make such revisions to the Development Program as the Town Manager, or his duly appointed representative, deems reasonably necessary or convenient in order to facilitate the process for review and approval of the amendment to the District and/or the Development Program by the Department, or for any other reason, so long as such revisions are not inconsistent with these resolutions or the basic structure and intent of the District and the Development Program.

Dated: January 19, 2022

State of Maine County of Cumberland

I do, hereby attest, that Order No. 22-006, was approved the Town Council on Wednesday, January 19, 2022, by a unanimous vote of the Council as noted below:

Roll Call Vote:

Councilor April V. Sither - Yea Councilor Jonathan E. Anderson - Yea Councilor Paul M. Johnson - Yea Chairman John R. Cloutier – Yea

Councilor Jean-Marie Caterina - Yea Councilor Donald R. Hamill - Yea Councilor Kenneth M. Johnson - Yea Cloutier – Yea

Signed and dated this 21st day of January, 2022.

ande P.

Yolande P. Justice, Town Clerk/Notary Commission Expires: 10/31/2022

Exhibit F

(DECD Application Cover Sheet)

EXHIBIT F

APPLICATION COVER SHEET

MUNICIPAL TAX INCREMENT FINANCING

A. General Information								
1. Municipality Name: Town of Scarborough								
2. Address: 259 U.S. Route 1, PO Box 360, Scarborough, ME 04070-360								
3. Telephone: 207-730-4031	4. Fax: 207-730-4033	5. Email: thall@scarboroughmaine.org						
6. Municipal Contact Person: Thomas Hall, Town Manager								
7. Business Name:								
8. Address:								
9. Telephone:	10. Fax:	11. Email:						
12. Business Contact Person:								
13. Principal Place of Business:								
14. Company Structure (e.g. corporation, sub-chapter S, etc.):								
15. Place of Incorporation:								
16. Names of Officers:								
17. Principal Owner(s) Name:								
18. Address:								

B. Disclosure

1. Check the public purpose that will be met by the business using this incentive (any that apply):						
job creation	job retention	Capital investment				
training investment	ining investment 🛛 tax base improvement 🖾 public facilities improvement					
other (list):						
2. Check the specific items for which TIF revenues will be used (any that apply):						
real estate purchase Imachinery & equipment purchase Imachinery costs						
debt reduction	debt reduction					

C. Employment Data

List the company's goals for the number, type and wage levels of jobs to be created or retained as part of this TIF development project (*please use next page*).

Exhibit G

(DECD Statutory Requirements and Thresholds Form)

EXHIBIT G

STATUTORY REQUIREMENTS AND THRESHOLDS The Gateway at Scarborough – Haigis Parkway | AMD-2

1.	Total municipal acreage;		34	,560	
2.	Acreage of proposed Municipal TIF District;		375.80		
3.	Downtown-designation ¹ acres in proposed Municipal TIF District;		5,	0	
3. 4.	Transit-Oriented Development ² acres in proposed Municipal TIF District;			0	
 5.	Total acreage [=A2-A3-A4] of proposed Municipal TIF District counted tow	vard 2% limit:	37	5.80	
6.	Percentage [=A5 ÷A1] of total acreage in proposed Municipal TIF District (0)87%		
7.	Total acreage of all <u>existing/proposed</u> Municipal TIF districts in municipalit Affordable Housing Development districts: ³	Existing	964.06		
	Avesta Housing/2.78 Bessey School Affordable Housing (I &II)/7.15 BOR Zone/6 Downtown/948.13		Proposed	375.80 ⁴	
	Haigis Parkway/375.80	,	Total:	1,339.86	
	30-A § 5223(3) EXEMPTIONS⁵				
8. Acreage of an existing/proposed Downtown Municipal TIF district;				948.13	
9. Acreage of all <u>existing/proposed</u> Transit-Oriented Development Municipal TIF districts:				0	
10. Acreage of all <u>existing/proposed</u> Community Wind Power Municipal TIF districts:				0	
11.	Acreage in all <u>existing/proposed</u> Municipal TIF districts common to ⁶ Pine T Zones per 30-A § 5250-I (14)(A) excluding any such acreage also factored i above:			0	
 Total acreage [=A7-A8-A9-A10-A11] of all <u>existing/proposed</u> Municipal TIF districts counted toward 5% limit; 			391.73		
 Percentage of total acreage [=A12÷A1] of all <u>existing/proposed</u> Municipal TIF districts (CANNOT EXCEED 5%). 			1.133%		
14.	Real property in proposed Municipal TIF District that is:	ACRES	% [=A	cres÷A2]	
	a. A blighted area;	0		0	
	b. In need of rehabilitation, redevelopment or conservation;	0		0	

Note: The acreages identified for each of the Town's TIF Districts matches the DECD application materials; however, the actual acreages on the surface of the earth may vary due to updated Town assessing and surveying records.

¹ Before final designation, the Commissioner will seek advice from MDOACF and MDOT per 30-A § 5226(2).

² For Transit-Oriented Development (TOD) definitions see 30-A § 5222 sub-§§ 19-24.

³ For AH-TIF acreage requirement see 30-A § 5247(3)(B). Alternatively, Section B. must exclude AH-TIF valuation.

⁴ Even though this District already exists, this SR&T includes its entire acreage in the "Proposed" category only.

⁵ Downtown/TOD overlap nets single acreage/valuation caps exemption.

⁶ PTDZ districts approved through December 31, 2008.

EXHIBIT F

STATUTORY REQUIREMENTS AND THRESHOLDS The Gateway at Scarborough – Haigis Parkway | AMD-2

	SECTION B. Valuation Cap		
1.	Total TAXABLE municipal valuation—use most recent April 1;	\$4,84	45,682,776
2.	Taxable Original Assessed Value (OAV) of proposed Municipal TIF District as of March 31 preceding municipal designation—same as April 1 prior to such March 31;	\$8,563,500	
3.	Taxable OAV of all existing/proposed Municipal TIF districts in municipality excluding	Existing	\$97,934,900
	Municipal Affordable Housing Development districts: BOR Zone/2,312,000 Haigis Parkway/8,563,500	Proposed	\$8,563,500
	Downtown/95,622,900	Total:	106,498,400
	30-A § 5223(3) EXEMPTIONS		
4.	Taxable OAV of an existing/proposed Downtown Municipal TIF district;	\$95,622,900	
5.	Taxable OAV of all <u>existing/proposed</u> Transit-Oriented Development Municipal TIF districts:	0	
6.	Taxable OAV of all existing/proposed Community Wind Power Municipal TIF districts:	0	
7.	Taxable OAV of all <u>existing/proposed</u> Single Taxpayer/High Valuation ⁷ Municipal TIF districts:	0	
8.	Taxable OAV in all <u>existing/proposed</u> Municipal TIF districts common to Pine Tree Development Zones per 30-A § 5250-I (14)(A) excluding any such OAV also factored in Exemptions 4-7 above:	0	
9.	Total taxable OAV [=B3-B4-B5-B6-B7-B8] of all <u>existing/proposed</u> Municipal TIF districts counted toward 5% limit;	\$1	0,875,500
10.	Percentage of total taxable OAV [=B9÷B1] of all <u>existing/proposed</u> Municipal TIF districts (CANNOT EXCEED 5%).		.224%

	COMPLETED	ΒY	
PRINT NAME	Shana Cook Mueller		
SIGNATURE	Shan Col Mel	DATE	01/04/2022
assessor must sign a	be completed by the municipal and date below, acknowledging I a, and understands the OAV sta 7 for this District.	he/she agrees wi	th the information
DDINT NAME	Mishalas Claution		
PRINT NAME	Micholas Clouder		

⁷ For this exemption see 30-A §5223(3)(C) sub-§§ 1-4.