Agenda	Yankton County Commission 6:00 PM, Tuesday, October 17, 2023 Commission Chamber Yankton County Government Center DOCUMENTS WILL BE AVAILABLE AT AUDITOR'S OFFICE FOR REVIEW BEGINNING October 13 th . COPIES AVAILABLE FOR \$1.00 PER PAGE
_	Don Kettering, Chairman
by:	6:00 PM PLEDGE OF ALLEGIANCE
01 Call to order:	John Marquardt Dan Klimisch Wanda Howey-Fox
02 Roll Call:	Ryan Heine Don Kettering
	A CENTRA TTEMS

AGENDA ITEMS

No.	Time	Item Description	Presenter
03	6:00 PM	Abstain Financial Conflict of Interest (SDCL 6-1-17) Non-Financial Interest-Must State Reason for Abstaining	Chairman Kettering
04		Approval of Agenda	
	6:03 PM	Public comment is a time for persons to address this body on any subject. No action may be taken on a matter raised under this item of the agenda until the matter itself has been specifically included on an agenda as an item upon which action will be taken. Each person has up to three minutes to speak. There shall be no personal attacks against the members of this body, county staff, individual, or organizations. The Chair has the authority to enforce this policy. Failure to adhere to these rules may result in forfeiture of the remaining speaking time.	Public Comment
05	6:05 PM	Beacon fees and tools & vehicle acquisition	Michelle Goeken
06	6:10 PM	Chiller at Government Center	Jeff Pfeifle
07	6:15 PM	Knox Box Resolution	States Attorney

08	6:20 PM	Approve Sundance Ridge Road District Auditor				
09	6:25 PM	Planning Commission & Board of Adjustments By Laws Commission				
10	6:30 PM	Yankton Land and Cattle Rezone 2 nd Reading	Gary Vetter			
11	6:35 PM	Yankton Land and Cattle - Plat	Gary Vetter			
12	6:40 PM	Bartling - Plat	Gary Vetter			
13	6:45 PM	McDonald - Plat	Gary Vetter			
14	6:50 PM	Bender - Plat Gary Vet				
15	6:55 PM	Support for the National Center for Public Land Counties	Auditor			
16	7:00 PM	October 3, 2023 Minutes	Commission			
17	7:05 PM	Claims Audi				
		Approve Employee Flu Shots				
		Auditor/Treasure Report and Pooled Cash				
18	7:10 PM	Public Comment				
19	7:15 PM	Commissioner Updates Commission				
20	7:20 PM	Executive Session/Poor Relief Issues Pursuant to SDCL 1-25-2 State Attorney & 28-13 and 28-13-1.3				
		Items for Next Meeting				



COMMISSIONER MEETING AGENDA REQUEST 321 W 3rd, Suite 100, Yankton, SD 57078 E-Mail: <u>patty@co.yankton.sd.us</u>

Submission Deadline: 3:00pm on the Wednesday before scheduled meeting

Date Request Submitted October 11, 2023
Request is for Commission Meeting Dated October 17, 2023
Name: Michelle Goeken
Address: 321 West 3 rd St, Suite 203
Phone: 605-260-4490
E-Mail Address: michelle@co.yankton.sd.us
Topic to be Addressed and Length of Presentation: Beacon fees and tools & vehicle
acquisition, 10 minutes
Specific Purpose for the Request (Please Also Attach Support Documents):
•
·
Person(s) Making Presentation to the Board: Michelle Goeken
Audio/Visual Equipment Needed: podium & microphone
For Office Use:
Approved Denied Reason(s):
Signature:
Date:



To: Yankton County Commissioners

From: Michelle Goeken, Director of Equalization

Date: October 11, 2023

Yankton County property information is available through Schneider Geospatial (Beacon). We would like to add a monthly subscription option of \$50 to the already yearly and quarterly options. This will offer another option for individuals and businesses that will better suit their needs.

Current:

Quarterly	Annually	Setup Fee
\$125	\$500	\$25

Proposed:

Monthly	Quarterly	Annually	Setup Fee
\$50	\$125	\$500	\$25

Beacon Tools - See Schneider Geospatial proposal

Yankton County Equalization strives to save the County money by spending less and saving where we are able. The first vehicle we acquired was a 2003 Jeep Liberty purchased in 2007 from Federal Surplus Properties for \$9,400. We drove it for ten years and sold it on the County online auction for \$3,550 in 2017. We have gotten a number of vehicles since 2007 - all at no cost to Equalization from the Sheriff's department as they upgraded vehicles. We currently have three vehicles, which are in need of repairs and not reliable.

- 2004 Ford Explorer
- 2016 Ford Explorer
- 2017 Ford Explorer

We would like to replace an older vehicle using the State bids. The cost would be \$26,034. Office vacancies this past year has given us one time savings to replace a non-reliable vehicle. With the purchase of this vehicle, it will save the County money in costly repairs of a declining vehicle for years to come as well as securing the safety of our staff.

Thank you for your support and consideration.

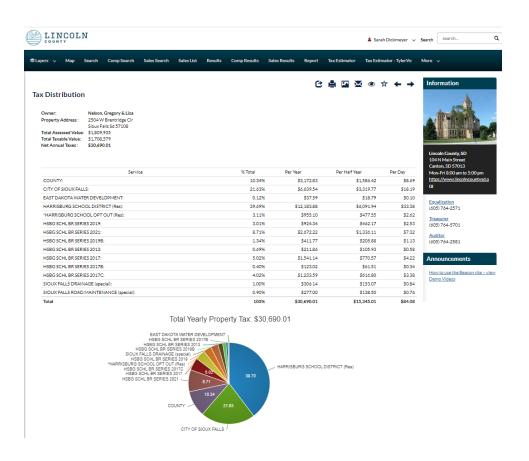


Yankton County, South Dakota

Beacon Add-Ons: Sales Search Tool and Property Tax Dollars Module

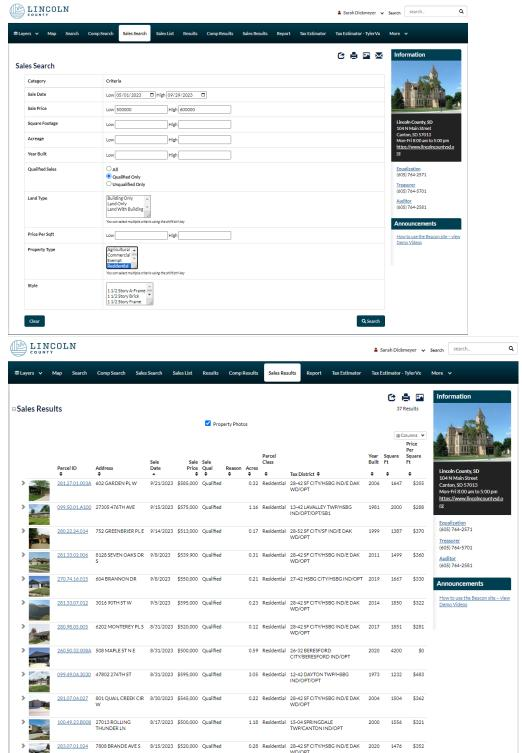
Pricing Good for 60 days

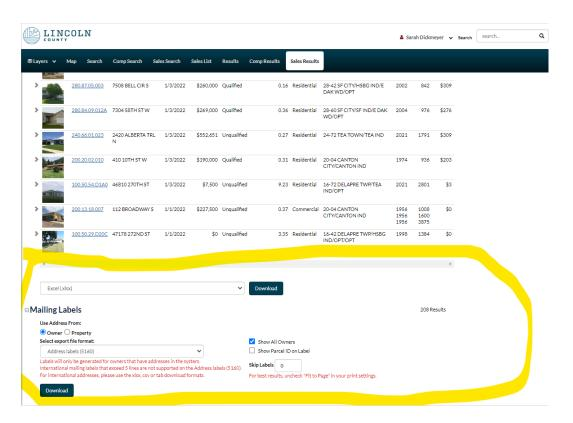
- **Sales Search Tool:** \$1,176 one-time setup cost: 3 Components: Sales search, recent sales in area and sales listing; all explained below.
- **Property Tax Dollars Module**: Annual hosting cost: \$1,032. This add-on allows the users to view the distribution of a property's tax dollars by entity.



Sales Search Components:

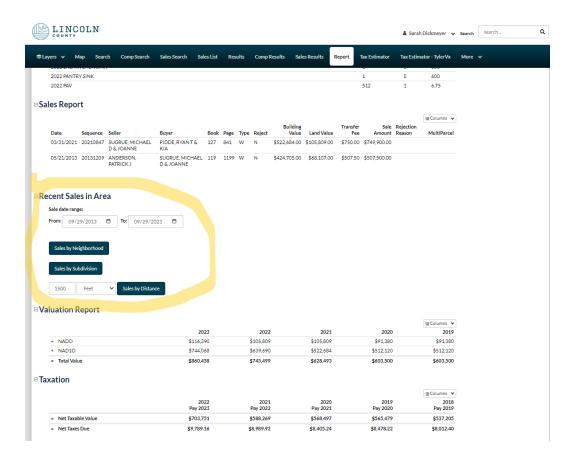
Sales Search: Ability to select certain criteria to return sales results. Results can be exported out;
 map will highlight where are the sales are:



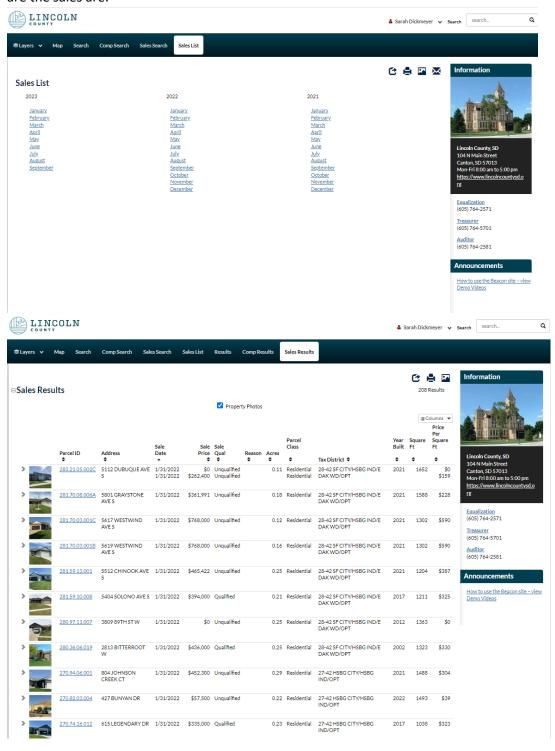




• Recent Sales in Area: From the Parcel Report Page, the "Recent Sales in Area" module will be displayed, allowing the user to pick a certain distance or neighborhood/subdivision to show sales from the specific time frame parameters, either the default setting, or the user can change the dates. Results can be exported out; map will highlight where are the sales are:



Sales Listing: Last 2 Full Years worth of sales info, broken down by month and current years'
worth of sales broken down by month. Results can be exported out; map will highlight where
are the sales are:





COMMISSIONER MEETING AGENDA REQUEST 321 W 3rd, Suite 100, Yankton, SD 57078 E-Mail: <u>patty@co.yankton.sd.us</u>

Submission Deadline: 3:00pm on the Wednesday before scheduled meeting

Date Request Submitted 10 - 10 - 2 3
Request is for Commission Meeting Dated 10-17-23
Name: Jeff Pfeifle
Address:
Phone:
E-Mail Address:
Topic to be Addressed and Length of Presentation: Chiller at Gov. Cen Possibly 15-20 minst tes
Specific Purpose for the Request (Please Also Attach Support Documents):
•
•
Person(s) Making Presentation to the Board: Jeff Pfe'sfle possibly Rep. from Johnson Control
Audio/Visual Equipment Needed:
For Office Use:
Approved Denied Reason(s):
Signature:
Date:

RESOLUTION 2023-8 THE YANKTON COUNTY COMMISSION

YANKTON COUNTY FIRE DEPARTMENT KEY BOX REQUIREMENT

WHEREAS, in accordance with the International Fire Code section 506 authorizes the fire department to require a key box to be installed in an approved location where access to or within a structure or an area is restricted because of secured openings or where immediate access is necessary for life-saving or firefighting purposes. The key box purchased by the building owner shall only be "KNOX BOX" brand to provide uniformity within each fire protection areas. The KNOX key (s) held by each fire protection area shall be for that specified protection area identifiable by the KNOX assigned system code. Placement of the Knox Box shall be coordinated with the building owner and a fire department representative.

WHEREAS, only Fire and EMS personal shall have access to keys for their perspective protection area. Yankton County Law Enforcement Agencies, Yankton County OEM, and Yankton County Search and rescue shall only have access to sub-mastered boxes as approved by all parties. Law enforcement shall not have key access to residential structures.

WHEREAS, protection area boundaries – fire areas that have border properties in Yankton County including along the Nebraska State Line may consider setting the Knox Box up with a sub-master key from the designated Knox Box protection area. The sub-master key will only allow the sub-master keyholder to enter assigned boxes by the main fire protection area provider. This would allow emergency entry across boundaries in the event of a mutual aid response.

WHEREAS, the keys shall only be used for fire and life safety incidents or welfare checks authorized or in conjunction with Law Enforcement and shall not be used for personal entry or substitute for the building owners or tenants use.

WHEREAS, KNOX BOX is required in all existing and new commercial, single family homes with fire alarms systems that are monitored by an outside party including vacation homes, and multifamily residential structures that have restricted access through exterior locked doors or have common corridors to access living units, and educational buildings. Educational buildings shall have a sub-lock installed to the Knox Box to assist law enforcement. Buildings storing hazardous materials shall be equipped with a KNOX BOX.

WHEREAS, KNOX BOX, KNOX ELECTRIC SWITCH or KNOX PADLOCK is required where any types of gates that are used to restrict vehicle access to any commercial, multiple residential homes on a street or drive, buildings, private or public campgrounds, Housing Development's, HOA's, Marina's and Boat Docks. and or property that is secured by a padlock type device

WHEREAS, Properties owned by the same owner, that have more than one building in a complex may share a KNOX BOX in a central location with the approval of the fire department.

Requirements:

- A. Required new construction shall have a lock box installed prior to issuance of an occupancy permit.
- B. Key box/switch/padlock placement shall be arranged with the fire department as to location on the building or other authorized location.
- C. Property owners shall be required to contact the fire department anytime a key change, access card update or FOB, is made on the property effecting fire and life safety operations including but not limited to egress doors, mechanical rooms, alarm pulls and panels, elevators and elevator equipment rooms or other areas that may require fire department access. Consideration for access shall be given regarding high security areas by the owner's request.

NOW, THEREFORE, The YANKTON COUNTY COMMISSION determines that an emergency exists which threatens the public health, safety and welfare of the citizens of the County of Yankton That the Knox box project is in the best interest of all for life and safety.

BE IT FURTHER RESOLVED the Knox Box program will be required on all private, commercial, and gated communities to ensure that emergency service have access to these gated-locked areas during an emergency call.

Dated this day

ATTEST:

Karen Faerber
Deputy County Auditor

Yankton County Commission

Articles of By-Laws for Yankton County Board of Adjustment

By-Lav	vs o	f the	Yankton	County	Board	of	Adjustment	in	the	State	of	South	Dakota,	as	adopted
(Date)															

Article 1: Authority

- The Yankton County Commission, shall serve as the Board of Adjustment is hereby designated to hear all requests for variances, conditional uses and appeals.
- The Yankton County Commission may also appoint a first alternate and a second alternate for a term of three years each. If a member is unable to attend a meeting, the first alternate, or second alternate, in turn, shall serve in the member's place.

Article 2: Jurisdiction

 The Board of Adjustment shall have jurisdiction in all the unincorporated areas of Yankton County, South Dakota, including organized and unorganized townships, and excluding the incorporated communities of Gayville, Irene, Lesterville, Mission Hill, Utica, Volin and Yankton, including the extraterritorial jurisdictional area as defined herein, as established on the map entitled "The Official Zoning Map of Yankton County, South Dakota" per Zoning Ordinance 2020.

Article 3: Duties of Board of Adjustment officers and members

- Chairperson Shall serve as the presiding officer by presiding at all hearings and meetings
 of the commission, assures proper order of the Board of Adjustment and the public in all
 proceedings, signs all documents of the commission, calls special meetings of the commission in accordance with the by-laws, and ensures that all actions of the commission are
 properly taken.
- Vice-chairperson performs the duties and has the responsibilities of the chairperson during the absence, disqualification, or disability of the chairperson. The vice-chairperson shall succeed the chairperson and serve the remainder of the term if the position is vacated before the term is completed.
- Board of Adjustment members General duties of the Board of Adjustment members include reading mailed materials prior to commission meetings, maintaining familiarity with the Yankton County Zoning Ordinance, attending Board of Adjustment meetings, and participating in the deliberation and decision-making processes of the Board of Adjustment.
- Zoning Officer Perform duties as outlined in the Zoning Ordinance, serve as Parliamentarian, and prepare the findings of fact as determined by the Board of Adjustment to be reviewed, to prepare and issue any letters of assurance, building permits, documentation or items associated with any decision of the Board of Adjustment
- State's Attorney Serve as legal counsel to the Commission/Board of Adjustment; prepares memoranda of law as requested by the Commission/Board of Adjustment, and reviews drafts of ordinances, resolutions, and by-laws, and their amendments.

Article 4: Meetings of the Board of Adjustment

- Meetings shall be held at the call of the chairperson and at other such times as the Board of Adjustment may determine.
- The number of meetings per month and a schedule of meeting dates and times shall be established, however said schedule may be altered or changed at the discretion of the chairperson.
- Though subject to rescheduling, the regular meeting date is hereby established on the first and third Tuesday of the month at the Yankton County Government Center. Unless otherwise posted at least twenty-four (24) hours before said meeting, the regular meeting time for meetings is established as 6:00 p.m.
- A work session is a noticed official meeting open to the public to discuss specific policies, regulations, or conduct training. The intent of the working session is informational; the Board of Adjustment may neither take a substantive vote nor deliberate a specific application during a work session.
- Special meetings can be held at any time and may be called by the chairperson. At least 24 hours' notice should be given to each member of the commission.
- Any meeting of the Board of Adjustment may be continued or adjourned from day to day or for more than one day. An adjournment can only last until the next regularly scheduled meeting.
- An executive meeting or session is closed to the public with topics of deliberation limited in the manners described in SDCL 1-25-2; and SDCL 9-34-19.
 - No vote in relation to any appeal, variance, conditional use or any other matter the Board of Adjustment is authorized to hear shall be made during executive session.
- A majority of the members of the Board entitled to vote shall constitute a quorum. If a
 quorum of the Board is present but less than five (5) members are in attendance of eligible
 to vote, the applicant may request the matter be postponed until five (5) members may be
 present, however the applicant may be responsible for any costs associated with the publication of any notices associated with the postponed matter.

Article 5: Standard Agenda for Board of Adjustment Meetings

Section 5.1: Staff Preparation of Agenda.

Staff shall be authorized to establish the order of items to be placed on the agenda. In no
way shall it be considered a violation of the By-Laws of the Board of Adjustment if any items
listed in Section 5.2 are omitted or supplemented to. However, no matter may be considered
by the Board of Adjustment if it has not been placed upon an agenda in accordance with
South Dakota Codified Law.

Section 5.2: Items to be included in Agenda.

• Call Meeting to Order (See Section 5.3)

- Approval of Minutes (See Section 5.4)
- Items to be added to the agenda by Board members or staff under matters for Board Discussion (See Section 5.7)
- Declaration of intent by members of the public to address the Board during the Open Session (See Section 5.6)
- Disclosure of Conflicts of Interest; Relationship(s) to Applicant; or Ex Parte Communication
 (See Section 5.5)
- Approval of the Agenda
- Appeals/Conditional Uses/Variances (See Articles 8 and 9)
- Open (See Section 5.6)
- Matters for Board Discussion (See Section 5.7)
- Staff Report (See Section 5.8)
- Adjourn

Section 5.3: Call Meeting to Order.

The Chairperson shall call the meeting to order. At this time the chairperson will describe
or summarize the rules for this meeting; or identify where those in attendance may review
the rules for this meeting.

Section 5.4: Approval of Minutes.

The minutes of any previously held meeting may be amended and/or approved at any meeting. The date of the minutes to be approved or amended shall be listed in the title of this agenda item.

<u>Section 5.5: Disclosure of Conflicts of Interest; Relationship(s) to Applicant; or Ex Parte Communication and Abstention.</u>

- The Chairperson will ask for the Board of Adjustment members to disclose any potential sources of conflict or ex parte communication that they are aware of which may be perceived by any person aggrieved by a decision of the Board of Adjustment to unacceptably bias that member's decision.
- Members are expected to disclose any conflicts which in his or her interpretation may be relevant to the matter before the Board of Adjustment; for example: relation, contracts, business, private clubs or organizations, etc. shared with the applicant or anyone said member is aware will be testifying at this meeting.
- Members are expected to disclose whether they have had any meetings, conversations, or
 other opportunities to review testimony or information which may not have been afforded to
 the general public regarding any specific matter before the Board of Adjustment since application was made.

- When the Board of Adjustment member does not feel a potential conflict of interest should result in the abstention from voting on a specific request it is recommended a statement similar to the following be made:
 - "John Smith is the applicant for Item "x" on the agenda and is married to my third cousin. I do not feel this relationship will bias my decision in any manner regarding this request."
 - If another member of the Board of Adjustment feels the potential conflict should result in the abstention of the above referenced member it is recommended a statement similar to the following be made:
 - "Point of order" ["State your point" by Chairperson] "Member Jones' relationship will bias her decision on this request."
 - The Chairperson shall then rule if the relationship should result in the member abstaining. The Chairperson may consult with staff or the State's Attorney prior to making the decision. The decision of the Chairperson may be appealed by the members Board of Adjustment in accordance with Robert's Rules of Order.
- When the Board of Adjustment member has engaged in discussion regarding a specific request outside of a meeting but does not feel said discussion will result in a perceived bias which should result in the abstention from voting on a specific request it is recommended a statement similar to the following be made:
 - "John Smith is the applicant for Item "x" on the agenda and spoke with me regarding his application on date. I will summarize the discussion prior to testimony regarding this matter. I do not feel this conversation included anything which will not be discussed in the public hearing, nor did it predispose me in my decision in any manner regarding this request."
 - Any disagreement on whether the specific member should abstain shall be addressed following the summary of the discussion/information received regarding the matter. See Article 8.
- When the Board of Adjustment member feels a potential conflict of interest should result in the abstention from voting on a specific request it is recommended a statement similar to the following be made:
 - "My father, *John Smith*, is a shareholder in the corporation making application in Item "x" on the agenda. This relationship may bias my decision in regarding this request, and therefore I will be abstaining from voting on that item."
- When the Board of Adjustment member has engaged in discussion regarding a specific request outside of a meeting and feels said discussion will result in a perceived bias which should result in the abstention from voting on a specific request it is recommended a statement similar to the following be made:
 - "I attended a private party at *John Smith's* residence 3 days after he made application for Item "x" on the agenda and spoke with him regarding his application. I feel this conversation may have included information which will not be discussed in the public hearing, and may have predispose me in my decision regarding this

request."

 Any member abstaining from voting on a specific item shall note such abstention prior to the motion to approve the request, leaving his/her seat to be replaced by the alternate as provided for by the Yankton County Zoning Ordinance

Section 5.6: Open.

- In order to address the Board of Adjustment any property owner in Yankton County may notify the Zoning Officer by noon on the Friday before the next scheduled meeting of the Board of Adjustment or by notifying the Board of Adjustment at the appropriate point on the Agenda of the intent to address the Board during the Open.
- The Board of Adjustment may allow up to five (5) minutes to any property owner in Yankton County to address the Board of Adjustment provided the following:
 - The topic of discussion does not relate to or request an appeal of a decision of the Board of Adjustment.
 - The topic of discussion does not relate to a "potential" application which has not been properly brought before the Board of Adjustment.
- The Board of Adjustment is unable to make any formal decisions regarding the information presented to them during the "Open" item on the Agenda.

Section 5.7: Matters for Board Discussion:

- Members of the Board of Adjustment may request a topic be placed on the Agenda prior to a meeting for Board Discussion. Items formally placed on the Agenda greater the twentyfour (24) hours prior to the meeting are not limited in their length of discussion. Board of Adjustment members or staff may request a topic to be placed on the Agenda at the appropriate point on the agenda to add items by the Board or staff.
- Members of the Board of Adjustment may discuss any topic not placed on the agenda provided the following:
 - The topic of discussion does not specifically relate to a "potential" application which has not been properly brought before the Board of Adjustment.
 - No vote or final decision may be made regarding any item which was not formally placed on the agenda greater than twenty-four (24) hours prior to a meeting.

Section 5.8: Staff Report:

Staff reports to the Board of Adjustment any matters relating to the administration, enforcement, or review of the Zoning Ordinance or provides an update to the Board of Adjustment regarding any other duty of staff.

Article 6: Establishment of Rules for Meetings of the Board of Adjustment

- The Board of Adjustment shall operate its meetings in accordance with Robert's Rules of Order unless otherwise stated within these By-Laws.
- The Chairperson is authorized to suspend the rules for meetings of the Board of Adjustment

after stating cause for such suspension.

o Appeals to said suspension may be made in accordance with Robert's Rules of Order.

Tabling:

- No matter may be tabled to a later date. If it is the intent to delay a vote to a later meeting, a motion to postpone shall be used. (See "postponing")
- Any matter tabled shall be removed from the table at the same meeting.

Postponing:

- Any motion to "Postpone Indefinitely" shall be ruled out of order when made in reference to any provision of an application before the Board of Adjustment.
- No provision relating to an application before the Board of Adjustment may be postponed beyond the date of the next scheduled regular meeting of the Board of Adjustment unless postponed pending a specific action/event or referred to a committee.

Reconsideration:

- Any decision of the Board of Adjustment may be reconsidered in accordance with Robert's Rules of Order at the same meeting in which the original decision was made.
- o Decisions of the Board of Adjustment may be reconsidered provided the following:
 - A motion to reconsider the specified action is made later in the same meeting in which the decision is made, by a member that voted on the prevailing side.
 - At the meeting in which the motion to reconsider is made, if seconded; any discussion and vote shall be postponed in accordance with Robert's Rules of Order until notice of reconsideration is provided.

Article 7: Rules for the Public in Attendance

- Any citizen in attendance should sign the attendance sheet and indicate if he/she intends to
 address the Board of Adjustment. The length of time allotted per person for testifying will
 be based upon the number of people indicating their intent to address the Board of Adjustment regarding a request before an item is addressed by the Board of Adjustment.
- Cellular phones should be turned off, silenced, or set to a "vibrate-only" mode.
- Members of the public may only address the Board upon being formally recognized by the chairperson of the Board. Upon formal recognition, by either having his or her name read to provide testimony or being requested to address the Board by the chairperson; testimony by said person will only be allowed if made from the area designated for testimony, into a microphone after stating his or her name.
- Private conversations should be held outside the Commission room. Any audience member carrying a conversation with another member of the audience that is impairing the Board of

Adjustment's ability to hear testimony or discussion, will be asked to go outside the meeting room.

- Anyone responsible for disruptive behavior or noise such as clapping, cheering, jeering, or other behavior may be required to leave the meeting.
- Anyone failing to follow the rules for public in attendance or the rules for requests and public hearings may be required to leave the meeting prior to any further testimony.

Article 8: Rules for Variance and Conditional Use Requests/Public Hearings

- Any Board of Adjustment member indicating he/she has engaged in discussion or otherwise received information outside of the public hearing regarding a specific request shall summarize the discussion or information received. If the information received is in a form (written or otherwise) that it can be made a part of the meeting record, a copy of the same should be made a part of the record and preserved.
 - a. If another member of the Board of Adjustment feels the information or discussion described should result in the abstention of the above referenced member it is recommended a statement similar to the following be made:
 - "Point of order" ["State your point" by Chairperson] "The discussions Member Jones engaged in prior to the meeting will bias her decision on this request."

AND/OR

"Mr./Madam Chair?" "I move to have Member Jones removed from the Board for the purposes of *this item* because the communication prior to the meeting/conflict of interest will bias her decision on this request."

- a. If a "second" is attained to the motion to remove the member, the Board may discuss the motion or the merits of the motion. A vote will be called by the Chairperson. A concurring vote of 2/3 of the present and voting members shall be required to remove the Board member for the purposes of an item.
- 2. Motion to approve item.
 - a. Motions are made in the affirmative
 - b. Motions are made to approve "as presented by staff"
 - c. Example: "I move to approve the request for variance/conditional use as presented by staff."
 - d. Following a "second" the chairperson will note the number of votes required to approve the request, unless the chairperson already stated the number of votes necessary at the beginning of the meeting, and the number of votes required has not changed due to abstention.
- 3. Staff presents its report and makes recommendations. At this time, the Board of Adjustment may ask the staff any questions regarding its report.
- 4. The Chairperson shall open the public hearing.

- The Chairperson reserves the right to limit or extend the amount of time allowed for testimony prior to the start of the public hearing.
- 5. Testimony by applicant or applicant's agent to describe the request.
 - a. Testimony by applicant or applicant's agent shall not exceed fifteen (15) minutes.
 - b. The Chairperson reserves the right to limit or extend the amount of time allowed for testimony prior to the start of the public hearing.
- 6. Testimony by other governmental or public entities.
 - a. Testimony on behalf of utility providers, school districts, municipalities, townships, water districts, etc. shall not exceed five (5) minutes per entity.
 - b. The Chairperson reserves the right to limit or extend the amount of time allowed for testimony prior to the start of the public hearing.

7. Proponent testimony

- a. All comments and questions are to be directed to the Board.
- b. Any dialogue between the person testifying and the applicant/applicant's agent will be ruled out of order.
- c. Repetitive testimony is discouraged. If an individual agrees with previous testimony the individual will be asked to indicate what point they agree with and asked to provide new testimony or yield the floor.
- d. For items in which five (5) or more total individuals have identified an intent testify:
 - i. Staff will call on individuals that indicated an intent to testify in favor of the request one at a time.
 - ii. Individuals representing themselves or represented individually are allowed a maximum of three (3) minutes to address the Board.
 - iii. The sharing of an individual's time to testify (one person speaks for one (1) minute and another speaks for five (5) minutes) will not be allowed.
 - iv. Representatives of a group of individuals, clubs, citizen organizations, etc. are allowed a maximum of ten (10) minutes to address the Board.
 - The representative shall indicate who is being represented either on a separate form provided by the Board; orally, or by some other means prior to starting testimony.
 - Any individual choosing to testify through a representative will not be allowed to then testify on his or her own behalf.
- e. For items in which fewer than five (5) individuals have identified an intent testify:
 - i. Individuals or representatives may, upon recognition by the Chairperson, address the

Board of Adjustment one (1) time for a maximum of three (3) minutes.

- ii. The sharing of an individual's time to testify (one person speaks for one (1) minute and another speaks for five (5) minutes) will not be allowed.
- f. Individuals that did not indicate an intent to testify will be allowed to testify upon recognition by the Chairperson one (1) time for a maximum of one (1) minute.
- 8. Opponent or other interested citizens' testimony
 - a. All comments and questions are to be directed to the Board.
 - b. Any dialogue between the person testifying and the applicant/applicant's agent will be ruled out of order.
 - c. Repetitive testimony is discouraged. If an individual agrees with previous testimony the individual will be asked to indicate what point they agree with and asked to provide new testimony or yield the floor.
 - d. Staff and Board members will record questions in reference to the application and ask them of the applicant at the appropriate time. The Chairperson reserves the ability to rule any question or testimony out of order or non-germane.
 - e. For items in which five (5) or more total individuals have identified an intent testify:
 - i. Staff will call on individuals that indicated an intent to testify in favor of the request one at a time.
 - ii. Individuals representing themselves or represented individually are allowed a maximum of three (3) minutes to address the Board.
 - iii. The sharing of an individual's time to testify (one person speaks for one (1) minute and another speaks for five (5) minutes) will not be allowed.
 - iv. Representatives of a group of individuals, clubs, citizen organizations, etc. are allowed a maximum of ten (10) minutes to address the Board.
 - The representative shall indicate who is being represented either on a separate form provided by the Board; orally, or by some other means prior to starting testimony.
 - Any individual choosing to testify through a representative will not be allowed to then testify on his or her own behalf.
 - f. For items in which fewer than five (5) individuals have identified an intent testify:
 - i. Individuals or representatives may, upon recognition by the Chairperson, address the Board of Adjustment one (1) time for a maximum of three (3) minutes.
 - ii. The sharing of an individual's time to testify (one person speaks for one (1) minute and another speaks for five (5) minutes) will not be allowed.
 - g. Individuals that did not indicate an intent to testify will be allowed to testify upon recognition

by the Chairperson one (1) time for a maximum of one (1) minute.

- 9. Written testimony is referenced and summarized by Staff. (See Requirements for the submission of applications and testimony.)
- 10. Public Hearing is closed
- 11. Board Discussion
 - a. Applicant is called back to answer questions asked by the Board and staff (including questions posed during public hearing and deemed relevant).
 - b. Board discusses application, potential conditions, policy, history, etc.
 - c. Board may ask questions of other members of the audience.
 - d. Amendments to the motion may be made.
 - e. Chairperson questions the Board in reference to findings of fact.
 - i. Lack of response by any member is assumed agreement with question or finding read.

12. Roll Call Vote.

Article 9: Rules for Appeals of the Decision of the Zoning Officer and Associated Public Hearings

- Any Board of Adjustment member indicating he/she has engaged in discussion or otherwise received information outside of the public hearing regarding a specific request shall summarize the discussion or information received. If the information received is in a form (written or otherwise) that it can be made a part of the meeting record, a copy of the same should be made a part of the record and preserved.
 - a. If another member of the Board of Adjustment feels the information or discussion described should result in the abstention of the above referenced member it is recommended a statement similar to the following be made:
 - "Point of order" ["State your point" by Chairperson] "The discussions Member Jones engaged in prior to the meeting will bias her decision on this request."

AND/OR

- "Mr./Madam Chair?" "I move to have Member Jones removed from the Board for the purposes of *this item* because the communication prior to the meeting/conflict of interest will bias her decision on this request."
- a. If a "second" is attained to the motion to remove the member, the Board may discuss the motion or the merits of the motion. A vote will be called by the Chairperson. A concurring vote of 2/3 of the present and voting members shall be required to remove the Board member for the purposes of an item.
- 2. Motion to approve the appeal.
 - a. Motions are made in the affirmative

- b. Motions are made to approve "as presented by staff"
- c. Example: "I move to approve the appeal of the decision of the zoning officer as requested by the applicant."
- d. Following a "second" the chairperson will note the number of votes (2/3 of the full membership of the Board) required to approve the request, unless the chairperson already stated the number of votes necessary at the beginning of the meeting.)
- 3. The Chair, County's Attorney, or county staff may describe the process of the hearing and introduce the appeal.
- 4. The Chairperson shall open the public hearing.
 - The hearing on an appeal of the decision of the zoning officer is a "hearing in the public." The Board is not obligated to hear testimony from any individual other than the appellant.
- 5. Testimony by the appellant(s) or appellant's agent to describe the request.
 - a. The Chairperson reserves the right to limit or extend the amount of time allowed for testimony prior to the start of the public hearing.
 - b. Testimony by applicant or applicant's agent shall not exceed fifteen (15) minutes for the first appeal.
 - c. In the event of multiple appeals, an additional ten (10) minutes may be added per additional appeal.
- 6. Written testimony is referenced by the chair or county's attorney (if not previously addressed). (See Requirements for the submission of applications and testimony.)
- 7. Public Hearing is closed
- 8. Board Discussion
 - a. Applicant is asked to answer questions posed by the Board. The Board may choose to ask other participants in the hearing (including County Staff) questions regarding the request.
 - b. Board discusses application, potential conditions, policy, history, etc.
 - c. Board may ask questions of other members of the audience.
 - d. Amendments to the motion may be made.
- 9. Roll Call Vote.

Article 10: Requirements for the submission of applications and testimony

11

- Applications for certain actions that require public hearings shall be made to the Zoning
 Officer in accordance with the Zoning Ordinance prior to the closing of the Yankton County
 Courthouse on the Friday before the first Monday of the month.
- Written testimony will be accepted until 12:00 pm (noon), on the Friday prior to the meeting.
- No written testimony provided after 12:00 pm (noon), on Friday prior to meeting will be accepted by staff, or the Board of Adjustment. (See exception below)
 - Exception: Petitions may be submitted at a meeting as testimony and admitted into the record provided the grounds for the petition are verbally presented at the meeting by the individual or entity submitting the petition in accordance with the time limits established by these By-laws or the Chairperson.

Article 11: Instruments and documents of the Board of Adjustment

- The official instruments of the Board of Adjustment are the staff reports, record of notice, the agenda, the minutes, applicant notification letter, letters of agreement/assurance, and findings of fact. Where in special cases the Board of Adjustment wishes to provide advice to the legislative body or administrative agency, it may do so by resolution
- Any and all materials submitted to the Board of Adjustment in accordance with these By-Laws and the Codington County Zoning Ordinance regarding an item shall be entered into the public record.
- All notices, agendas, requests, agency or consultant letters or reports, citizen petitions, staff
 reports, minutes of hearings and meetings, and resolutions shall constitute the documents
 of the Planning Commission/Board of Adjustment and shall be indexed as a matter of public
 record.

Article 12: Standard Findings of Fact for Approval of Conditional Uses

- 1. Yankton County adopted its Comprehensive Land Use Plan (Ref: SDCL 11-2-11; 11-2-12; 11-2-13)
- 2. Yankton County adopted its current zoning regulations with Ordinance 2020. (Ref: SDCL 11-2-13)
- 3. The Yankton County Zoning Ordinance has identified the Yankton County Board of Adjustment as the approving authority relating to conditional uses. (Ref: SDCL11-2-17.3 and Zon. Ord. Article 17.1713)
- 4. The application was received prior to the application deadline.
- 5. Required public notices per South Dakota Codified Law and Yankton County Zoning Ordinance have been met. (Ref: SDCL 11-2-57)
- 6. On the date identified in the public notice a public hearing was held before the Yankton County Board of Adjustment. (Ref: SDCL 11-2-57)
- 7. That opportunity for testimony both in support and in opposition to the request was provided.
- 8. The Board reviewed proponent, opponent, and staff testimony.

- 9. Satisfactory provision and arrangements have been made, or may be made if conditions are placed upon the operation, concerning the following recommendations:
 - A. Are the requirements of Section 1723 met?
 - B. Are the requirements of Section 1729 met?
 - C. Per section 1805, did you specifically cite, in the application, the section of the Ordinance under which the conditional use is sought and state the grounds on which it is requested?
 - D. Was notice of the public hearing given per Section 1803 (3-5)?
 - E. Attend the public hearing
 - F. Planning Commission: Make a recommendation to include: Granting of conditional use; Granting with conditions; Denial of conditional use.
 - G. Planning Commission must make written findings certifying compliance with specific rules including:
 - (a) Ingress and Egress to proposed structures thereon with particular reference to automotive and pedestrian safety and convenience, traffic flow and control, and access in case of fire or catastrophe.
 - (b) Off right of way parking and loading areas where required; with particular attention to the items in (a) above and the economic, noise, glare or odor effects of the conditional use on adjoining properties and properties generally in the district:
 - (c) Refuse and service areas, with particular reference to the items in (a) and (b) above:
 - (d) Utilities, with reference to locations, availability, and compatibility;
 - (e) Screening and buffering with reference to type, dimensions and character;
 - (f) Signs, if any, and proposed exterior lighting with reference to glare, traffic safety, economic effect;
 - (g) Required yards and other open spaces; and
 - (h) General compatibility with adjacent properties and other property in the district and that the granting of the conditional use will not adversely affect the public interest.
- 10. The findings contained herein combined with the findings of the Board of Adjustment contained in the motion to approve the conditional use permit serve as the Official Findings of Fact. The Board of Adjustment requests the zoning officer to prepare the findings of fact which are to be approved by the Chairman of the Board of Adjustment; and for the zoning officer to issue the conditional use permit and any letters of assurance, building permits or other items associated with said conditional use permit.
- 11. Unless otherwise specified by the Board of Adjustment, a Conditional Use Permit shall expire two (2) years from the date upon which it becomes effective if no actual construction has commenced.

Article 13: Standard Findings of Fact for Approval of Variances

- 1. Yankton County adopted its Comprehensive Land Use Plan (Ref: SDCL 11-2-11; 11-2-12; 11-2-13)
- 2. Yankton County adopted its current zoning regulations with Ordinance 2020. (Ref: SDCL 11-2-13)

- 3. The Yankton County Zoning Ordinance has identified the Yankton County Board of Adjustment as the approving authority relating to variances. (Ref: SDCL11-2-17.3 and Zon. Ord. Article 17.1713)
 - A. Are the requirements of Section 1723 met?
 - B. Are the requirements of Section 1729 met?
 - C. Per Section 1807, the strict application of the ordinance would produce undue hardship; Such hardship is not shared generally by other properties in the same zoning district and the same vicinity; The authorization of such variance will not be of substantial detriment to adjacent property and the character of the district will not be changed by the grant of the variance; and the granting of such variance is based upon reasons of demonstrable and exceptional hardship as distinguished from variations for purposes of convenience, profit, and caprice.
 - D. No variance shall be recommended for approval unless the Planning Commission finds the condition or situation of the property concerning or the intended use of the property concerned, or the intended use of the property is not of so general or recurring a nature as to make reasonably practicable the formulation of a general regulation to be adopted as an amendment to the ordinance.
 - E. A written application for a variance is submitted demonstrating that special conditions and circumstances exist which are peculiar to the land, structure, or building involved and which are not applicable to other lands, structures or buildings, in the same district; The literal interpretation of the provisions of this ordinance would deprive the applicant of rights commonly enjoyed by other properties in the same district under the terms of this ordinance; The special conditions and circumstances do not result from the actions of the applicant; and the granting of the variance requested will not confer on the applicant any special privilege that is denied by this ordinance to other lands, structure of buildings in the same district.
 - F. No nonconforming use of neighboring lands, structures, or buildings in the same district, and no permitted or nonconforming use of lands, structures or buildings in other districts shall be considered grounds for issuance of a variance.
 - G. Notice of public hearing shall be given, as in Section 1803 (3-5).
 - H. The public hearing shall be held. Any party may appear in person for by agent of by attorney.
 - I. The Planning Commission shall make findings that the requirements of this section have been met by the applicant for a variance; the Commission shall further make a finding that the reasons set forth in the application justify the recommendation of granting the variance, and the variance is the minimum variance that will make possible the reasonable use of the land, building or structure; the Planning Commission shall further make a finding that the granting of the variance will be in harmony with the general purpose and intent of this ordinance, and will not be injurious to the neighborhood, or otherwise detrimental to the public welfare.
 - J. In recommending approval of any variance, the Planning Commission may prescribe e appropriate conditions and safeguards in conformity with this ordinance.
 - K. Under no circumstances shall the Planning Commission recommend granting a variance to allow a use not permissible under the terms of this ordinance in the district involved, or any use expressly or by implication prohibited by the terms of this ordinance in said district.
- 4. The findings contained herein combined with the findings of the Board of Adjustment contained in the motion to approve the variance serve as the Official Findings of Fact. The Board of Adjustment requests the zoning officer to prepare the findings of fact which are to be approved by the Chairman of the Board of Adjustment; and for the zoning officer to notify the

- applicant of the Board of Adjustment's decision regarding this variance and any letters of assurance, building permits or other items associated with said variance.
- 5. Unless otherwise specified by the Board of Adjustment, a variance shall expire if it is not used within two (2) years from the date upon which it becomes effective if no actual construction has commenced.

Article 14: Conduct of the members of the Board of Adjustment

- The Board of Adjustment represents the whole community. Its principle responsibility is neither to the developer nor to the applicant. Members must be objective and make decisions in accordance with the Yankton County Zoning Ordinance and therefore in the interest of the whole county.
- Board of Adjustment members must be committed to the concept of planning and zoning.
- Members must have the ability to grasp and discern the essential facts and issues of a problem and without becoming waylaid by side issues. They must have the strength to make decisions.
- Members of the Board of Adjustment shall take such time as to prepare themselves for hearings and meetings.
- If a Board of Adjustment member makes application to the Commission on their own behalf, they will be permitted to make their presentation to the commission in the same manner that any other applicant would be allowed to do. However, they will abstain from discussion and voting related to the item.
- If at all possible, Board of Adjustment members who will not be able to attend the meeting should notify the Zoning Officer by 5:00 p.m. the day of the meeting or sooner.
- Commission/Board of Adjustment members will not accept gifts from known opponents or applicants with matters pending before the board.

Article 15: Separability

 Should any article of the Board of Adjustment by-laws be found to be illegal, the remaining articles shall remain in effect.

Article 16: Adoption and amendment of by-laws

- By-law adoption or amendment shall be made following review by the legal counsel.
- The by-laws shall be adopted or amended upon a vote of a majority of the members of the Board of Adjustment.
- Adoption or amendment of by-laws takes effect immediately following a successful vote.

Yankton County Planning Commission Yankton County Board of Adjustment

Applicant	Yankton Land and Cattle – Rezone						
District type:	AG R1-Low R2-Moderate R3-High C-Comm.	_					
	☐LC – Lakeside Commercial ☐ RT-Rural Transitional						
Section 513	Variance needed: Section 607 Section 705 Section 1709 Section 1723						
2	∑ Section 1809						

NOTE:

Applicant is requesting to rezone a parcel in a Rural Transitional District (RT) to Commercial District (C) per Article 18 Section 1809 and Article 20 Section 2003. Said property is legally described as Lot 4 in the NE1/4 of the SE1/4 of Section 24, Township 94 North, Range 56 West of the 5th Principal Meridian, Yankton County, South Dakota. Containing 130,375 SQ.FT. (2.99 Acres) More or less

PC: Article 18 Section 1809

BOA: Article 20 Section 2003

Planning Commission date: 9/12/2023 Time: 7:05 P.M.

Board of Adjustment date: 10/3/2023, 10/17/2023 Time: 6:30 P.M.

REZ-2023-97

Yankton County

	Variance	Condition	onal Use	X	Rezoning
Owner:	Yankton Land	& Company			
		<u> </u>			
Owners Address:	30651 US HW	y 81 n, yank	TON, SD, 570	078	
Owners Phone: Applicants Name, if different from	(605) 665-2999				
Owner:	Yankton Land	& Company			
Applicants Address:	_30651 US HW	y 81 n, yank	TON, SD, 57	078	
Job Address:	30651 US HW	Y 81			
Legal:	Lot 4 in the NE	E1/4 of the SE1	/4 of Section 2	24, Tov	vnship 94 North, Range
Section, Township, Range:	24-94-56				
Zoning Classification:	DZ RT/AG				
Affected Zoning Ordinance:	18091809 and 2	2003			
Reason for Request:	Selling 2.99 act with surrounding		ng to Commerc	cial to l	be more conforming
List Specific Hardships:					
SCHEDULED FOR PI	ANNING COMM	ISSION ACTION	N (DATE): 0	9/12/2	023 7:05 AM CDT
SCHEDULED FOR BO	DARD OF ADJUST	TMENT ACTION	(DATE):		
Application Fee:	\$450.00	Check #: _	232302064	R	eceipt #:
	Whaten	l showens - t	Attorney		Date:
	- -				07/25/2023
Sign	nature: Yanktor	Land & Com	pany		

Site Map



Parcel Number: 10.024.200.100

Site Description:

Waddell, Edward etux 8

UTICA TOWNSHIP SECTION 1N 1. Siebrandt, Jacob etux 5

Holdahl, Robert etux 5

1. Holtzmann Family Trust

1. Kralicek, Melissa 11

1. Grate, Leo etux 11 SECTION 3S

1. Nedved, Mark 7 SECTION 4S

Larson, Robert 8

2. Brandt Trust, Merle etal

3. Zimmerman, Steve 20 4. List Trust, Robert 18

Batcheller, Jay 8

Maska, Leann 5
 Olivier, Curtis etux 6

4. Blaha, Jon etux 5 SECTION 7N

Loecker, Mark etux 5

Anthony, Craig etux 10
 SECTION 7S

1. Philips, Timothy etux 5

Hughes, Scott etux 13

Heceky Trust, Terrance etux 11

2. Affordable Self Storage

1. Marguardt Family LP 6

Cotton, Jeffrey etux 8
 SECTION 14S

Yankton Medical Clinic

Anstine, Rodney etux 7
 SECTION 17N

1. Schenkel, Darrell etux 8

2. Tacke, WM etux 13

SECTION 18N 1. Cap LE, Stanley etal 5

Cap, Robert etux 7

1. Schenkel, Daniel etux 7

Sharpshooters Assn 12

Johnson, Michael etux

Kralicek, Frank etux 5 SECTION 21S 1. White Crane Estates

1. Taggart, William etux 9

Marquardt, Doug 13
 Keiler, Dalias etux 10

1. Barnes, David etux 7

Delozier, Darrik 6

SECTION 65 1. Fanta, Timothy etux 9

1. Christianson, David

SECTION 6N 1. Town of Utica 6

SECTION 2N

SECTION 2S

SECTION 3N

SECTION 4N

SECTION SS

SECTION 65

SECTION 8N

etux 6

SECTION 9S 1. Rokahr, Steven 9

SECTION 11S

LLC 8 SECTION 12N

SECTION 13N

PC 12 SECTION 16N

SECTION 19

SECTION 20N

SECTION 21N

LLC 18

SECTION 22N

SECTION 24

SECTION 26

SECTION 32 1. Zimmerman Trust, Henry etal 12 SECTION 33

SECTION 35

9

Yankton Co.

FINDINGS OF FACT – REZONE

Yankton Land and Cattle-REZ-2023-97

re the	requirements of Section 1723 met?	Yes	
	requirements of Section 1729 met? s paid at time of application)	Yes	
	1805:		
1.	All documents required for application for said abeen satisfactorily completed and all required fe paid in full.	Z.,	All completed
2.	 The individual petitioner provides a completed a change in zone request. Said request must clearl a. Special conditions and circumstances extrequire the land to be rezoned; b. The special conditions and circumstance from the actions of the applicant; and c. The granting of the amendment or change will not confer on the applicant any spect that is denied by this ordinance to other lastructure, or buildings in the area. 	y state: ist which s do not result te in zoning ial privilege	Special conditions do exist and are not the result of the applicant Granting the change in zoning will not confer any special privilege to applicant
3.	Notice of public hearing shall be given, as in Sec. 5).	ction 1803 (3-	Notice given Letters mailed – 8-30-2023 Published – 9-1, 9-8-2023
4.	The public hearing shall be held. Any party may person or by agent or attorney.	appear in	Held 9-12-2023, representative for applicant was present
5.	The Planning Commission shall make findings to requirements of this Section have been met by the for an amendment or change in zone, to include: a. The reasons set forth in the application is recommendation to approve the amendment in zone;	ne applicant	Rezone is justified
	b. The amendment or change in zone will not the reasonable use of the land, building,		The lot is zoned Rural Transitional which prevents development. Rezone will bring it into compliance
	 A recommendation to grant the amendm in zone will be in harmony with the gene and intent of this ordinance; and 	200	Rezone will be in harmony with surrounding properties and the general purpose and intent of the ordinance

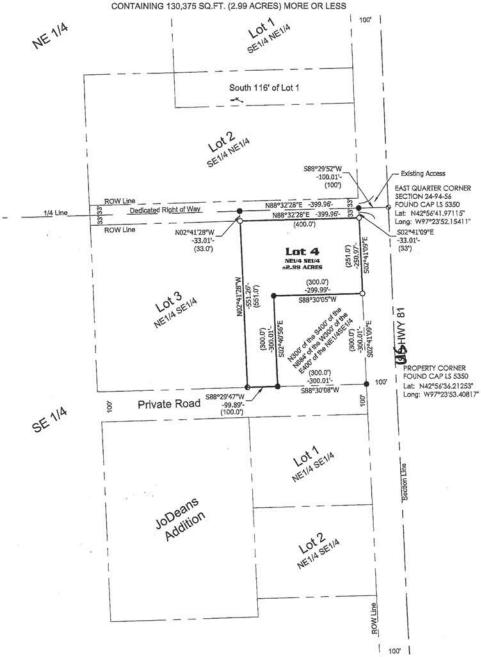
d. A recommendation of approval will not be injurious to Will not be injurious to the neighborhood or detrimental to public the neighborhood, or otherwise detrimental to the welfare public welfare as presented and testified to by the applicant. 6. No petition for amendment or change in zone shall be finds Planning Commission the situation to be unique and the rezone recommended for approval unless the Planning Commission is necessary to make practical use of finds that the condition, situation or the intended use of the the property property concerned is unique, required, or necessary as to make reasonably practicable the amendment or change in zone. 7. Before any amendment or petition for rezoning is Rezone is in compliance with the Comprehensive plan and all zoning recommended for approval, the Planning Commission shall regulations make written findings certifying compliance with: The Comprehensive Plan; b. Specific rules governing land uses; c. Zoning district regulations; and d. Satisfactory provision and arrangement has been made concerning the following, where applicable: Certification of compliance with all ordinances and Al ordinances and regulations will be 1. followed regulations regarding licensing and zoning, health, plumbing, electrical, building, fire prevention, and Ingress/egress exists all other applicable ordinances and regulations; Off right-of-way parking and loading 2. Ingress and egress to property and proposed areas exist structures thereon with particular reference to automotive and pedestrian safety and convenience, Refuse and service areas exist traffic flow and control, and access in case of fire or Utilities present catastrophe; No screening or buffering required 3. Off right-of-way parking and loading areas where required; with particular attention to the items in Signs will be in compliance with zoning (A) above and the economic, noise, glare or odor regulations effects of the amendment or rezone on adjoining properties and properties generally in the district; Required yards and open spaces will be met Refuse and service areas, with particular reference 4. to the items in (A) and (B) above; Is in general compatibility with adjacent properties in the district 5. Utilities, with reference to locations, availability,

	and compatibility;	
6.	Screening and buffering with reference to type, dimensions, and character;	
7.	Signs, if any, and proposed exterior lighting with reference to glare, traffic safety, economic effect and compatibility and harmony with properties in the district;	
8.	Required yards and other open spaces; and	
9.	General compatibility with adjacent properties and other property in the district.	
In recommending approval of any petition for amendment or change in zone, the Planning Commission may prescribe appropriate conditions and safeguards in conformity with this ordinance.		No conditions recommended

PLAT OF LOT 4

IN THE NE1/4 OF THE SE1/4 OF SECTION 24, TOWNSHIP 94 NORTH, RANGE 56 WEST OF THE 5TH PRINCIPAL MERIDIAN, YANKTON COUNTY, SOUTH DAKOTA.

CONTAINING 130,375 SQ.FT. (2.99 ACRES) MORE OR LESS





LEGEND

- Set 5/8" x 18" Rebar Stamped "KENNEDY 5350" 0
- 0 Found 3/4" Pipe
- Found Cap "KENNEDY 5350"
- Section Corner As Noted

(400.0') Record Dimension from deed or plat

This survey was performed without the benefit of a Title Report and does not purport to show easements of record,



OF3

LOT 4 IN THE NET/4 OF THE SET/4 **SECTION 24, T94N, R56W** YANKTON COUNTY, SOUTH DAKOTA




SURVEYOR'S CERTIFICATE

I, Brett R. Kennedy, a Registered Land Surveyor in the State of South Dakota, do hereby certify that at the request of the owner, and under their direction, did on or prior to March 21, 2023 I have surveyed the NE1/4 of the SE1/4 of Section 24, Township 94 North, Range 56 West of the 5th P.M., Yankton County, South Dakota, with area and dimensions as shown on the plat:

A portion shall hereafter be known and described as LOT 4 IN THE NE1/4 OF THE SE1/4 OF SECTION 24, T94N, R56W OF THE 5TH P.M., YANKTON COUNTY, SOUTH DAKOTA.

I also hereby certify that this plat is to the best of my knowledge and belief, in all respects, a true description of said property.



OWNER'S CERTIFICATE

I, the undersigned, hereby certify that Yankton Land & Cattle Company, a South Dakota Corporation is the absolute and unqualified owner of the land included in this plat being entitled:

LOT 4 IN THE NE1/4 OF THE SE1/4 OF SECTION 24, T94N, R56W OF THE 5TH P.M., YANKTON COUNTY, SOUTH DAKOTA, that the plat has been made at our request and under our direction, for the purpose of defining and describing the property as shown by this plat, that the development of this land shall conform to all existing applicable zoning, subdivision and erosion and sediment control regulations, and I hereby dedicate to the public, for public use forever as such, the right-of-ways and easements, as shown and marked on this plat.

Yankton Land & Cattle Company, a S	outh Daketa Corporation
Yankton Land & Cattle Company, a s	Outh Daxota Colporation
Ву	
Title	
	CORPORATION ACKNOWLEDGEMENT
STATE OF)	
COUNTY OF)	
Be it remembered that on thisd	lay of,before me the undersigned, a Notary Public within and for the county and state
aforesaid, personally appeared	, of Yankton Land & Cattle Company, a South
Dakota Corporation, known to me to	be the person who is described in and who executed the within and foregoing instrument and certificate and
acknowledged to me that he execute	
acknowledged to the that he execute	u u la durra.
My commission expires	
	Seal
Notary Public,	County, South Dakota
	*
	CERTIFICATE OF STREET AUTHORITY
The location of existing access roa access shall require additional approva	ds abutting or approaches entering the State/County/Township/City Road, is hereby approved. Any changes in the existing of the county of the c
Approved thisday of	
	20
State/County/Township/City Road	Authority

23064 - Sec 24-94-56 Plat.dwg COUNTY PLANNING COMMISSION APPROVAL Approval of the final plan of LOT 4 IN THE NE1/4 OF THE SE1/4 OF SECTION 24, T94N, R56W OF THE 5TH P.M., YANKTON COUNTY, SOUTH DAKOTA, is hereby granted by the Yankton County Planning Commission on this _____day of__ Chair, County Planning Commission Yankton County, South Dakota COUNTY COMMISSION APPROVAL I hereby certify that the final plan of LOT 4 IN THE NE1/4 OF THE SE1/4 OF SECTION 24, T94N, R56W OF THE 5TH P.M., YANKTON COUNTY, SOUTH DAKOTA was duly submitted to the Yankton County Board of County Commissioners, and that after due consideration the Board approved said final plan at its meeting held on the __day of __ Chairman, County Commission Yankton County, South Dakota COUNTY AUDITOR CERTIFICATE I do hereby certify that the above certificate of approval is true and correct including the signature theron. Dated this_day of_ County Auditor Yankton County, South Dakota DIRECTOR OF EQUALIZATION I, the undersigned, County Director of Equalization for Yankton County, South Dakota, do hereby certify that a copy of the above Plat has been filed at my office. Dated this ____day of__ Director of Equalization Yankton County CERTIFICATE OF COUNTY TREASURER I, the undersigned, County Treasurer for Yankton County, South Dakota, do hereby certify that all taxes which are liens upon any land included in the above and foregoing plat as shown by the records of my office have been fully paid. Dated this day of Treasurer Yankton County CERTIFICATE OF REGISTER OF DEEDS STATE OF COUNTY OF ___, 20___at ___ o'clock M. and recorded in Book of Plats on page Filed for record this _day of__ Register of Deeds Yankton County



LOT 4 IN THE NE1/4 OF THE SE1/4

SECTION 24, T94N, R56W YANKTON COUNTY, SOUTH DAKOTA



Variance, Conditional

Fees Paid \$450.00 Use and Rezoning

Application REZ-2023-97

Applicant Tanner Fitzgerald

Created July 25, 2023

Number REZ-2023-97

10.024.200.100 | Yankton Land & Company | 30651 US HWY 81, YANKTON, SD, 57078 Submitted by lawyersasst1 on 7/25/2023



Applicant

Tanner Fitzgerald

(605) 665-5550

lawyersasst1@gmail.com

Parcel search Completed On 7/25/2023 2:13 PM EST by Anonymous



Address ParcellD City OwnerName Acres

30651 US HWY 81 YANKTON 10.024.200.100 YANKTON LAND & CATTLE COMPANY (D) 94.910

Draft Building Permit Completed On 7/25/2023 2:33 PM EST by lawyersasst1

Upload Draft Building Permit 10

Submit Completed On 7/25/2023 2:42 PM EST by lawyersasst1

A notification sign shall be posted on the property upon which action is pending at least seven (7) days prior to the hearing date. Such signs shall be placed along all the property's road frontage so as to be visible from the road. If a property does not have a road frontage, then such signs shall be placed upon the closest available right-of-way and upon the property. Said signs shall not be less than one hundred and eighty seven (187) square inches in size. It shall be unlawful for any person to remove, mutilate, destroy or change such posted notice prior to such hearings.

Please pick the sign up from the zoning office on or before eight (8) days prior to the meeting.

Applicant Agreement

Please check the box to confirm you have read and agree to the notices above.

Signature

-			
\mathbf{r}	-	٠.	~

7/25/2023

Application Submitted Successfully Completed On 7/25/2023 2:48 PM EST by lawyersasst1

Your application has been submitted for review. Thank you.

Please click next at the bottom to continue. Thank you

Request Information Completed On 7/25/2023 2:48 PM EST by boonkling

Type of Request

Rezoning

Fee

\$450.00

Reason for Request

Selling 2.99 acres and rezoning to Commercial to be more conforming with surrounding properties

List Specific Hardships

Applicant Information

Are you the owner of the property?

Yes

Applicant Name

Yankton Land & Company

Applicant Address

30651 US HWY 81 N, YANKTON, SD, 57078

Applicant Phone

(605) 665-2999

Owner Information

Owner Name

Map - Mark the location of structures and other necessary information.

Sketch Layer

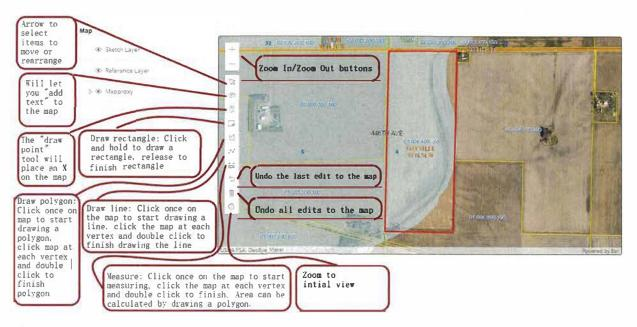
Reference Layer



Describe the location and use of adjacent structures

Upload Site Plan and/or additional plans and documents

yankton cattle plat.pdf



Planning Review Completed On 7/25/2023 2.53 PM EST by boonkling

Continue with application

Continue

Describe what the applicant is requesting

Applicant is requesting to rezone 2.99 acres from RT?AG to Commercial for the purpose of sale and to make it conforming with minimum lot size and surrounding properties

Other Planning Commission Code Reference 1809				
Board of Adjustment Code Reference	Board of Adjustment Code Reference			
Other Board of Adjustment Code Reference 1809 and 2003	e ●			
	y the applicant. If zoning is incorrect, please enterstem error. The correct zoning must be entered.		g. It is this field	that is printed
Zoning Classification ● DZ RT/AG				
Wave Fee				
Notes •				
Director Review Completed On 7/25	5/2023 2:54 PM EST by gvetter			
Zoning Director Review Approve				
Payment Completed On 7/25/2023 3: Fees Paid	10 PM EST by lawyersasst1			VIEW RECEIPT
Fee Name	Recipient		Amount	
Fee	Planning and Zoning		\$450.00	
Confirmation Data				
Payment Method		Online		
Confirmation Number		232302064		
Amount Paid \$450.00				
PC Prep Completed On 7/25/2023 3:30 PM EST by boonkling Planning Commission Meeting				
Planning Commission Meeting Date and T	ime			

Letters to be mailed 10 days prior to the public meeting:

September 12th 2023, 7:05 am CDT

09/02/2023 7:05 AM

Return the affidavit 8 days prior to the public meeting: 09/04/2023 7:05 AM
Place your zoning action sign 7 days prior to the public meeting:
09/05/2023 7:05 AM
Date to send email to applicant 08/28/2023
Upload PC Mailing Labels
Yankton Land and Cattle Labels pdf
Upload PC Affidavit of Mailing
3 Mailing affidavit 1320.pdf
Upload PC Notification Letter
Notification Letter rezone pdf
Upload PC Newspaper Publication
Legals 9-12-2023.pdf
Permit Number
REZ-2023-97
Receipt Number
PC App Form Completed On 7/25/2023 3:30 PM EST by boonkling
PC App Form External Notes

Documents

Documents

AFFIDAVIT OF MAILING

I, Michael D. Stevens, hereby certify that on the 18th day of September, 2023, I mailed by first class mail, postage prepaid, a true and correct copy of the Notice of Public Hearing to all owners of real property lying within a 1,320 feet radius of the proposed project to the most recent address of the recipient known to your Affiant.

A true and correct copy of the Notice of Public Hearing notification letters are attached as Exhibit #2.

A true and correct copy of the mailing list for owners of real property is attached as Exhibit #2A.

Dated this 18th day of September, 2023.

Michael D. Stevens

Subscribed and sworn to before me this 18th day of September, 2023.

Notary Public – South Dakota

My commission expires: 2/17/2028

NOTIFICATION

September 18, 2023

Applicant: Yankton Land and Cattle 30651 US HWY 81 Yankton, SD 57078

Dear Yankton County Property Owner:

The Yankton County Zoning Ordinance requires written notification describing a specific action be sent to the owners of real property lying within 1320 feet of the property on which the below described action is proposed. The notice shall be given to each owner of record by depositing such notice in the United States Post Office not less than 10 days prior to the hearing date. Therefore, you are hereby notified. Please take a moment to review the notice of public hearing described below.

NOTICE OF PUBLIC HEARING

Notice is hereby given that a public hearing will be held before the Yankton County Commission, Yankton County, South Dakota, at 6:30 P.M. on the 3rd day of October, 2023 and 6:30 P.M. on the 17th day of October, 2023 at the Yankton County Government Center, Commissioners Chambers, 321 West Third St., Yankton, South Dakota.

Said hearing is to consider the following:

Applicant is requesting to rezone a parcel in a Rural Transitional District (RT) to Commercial District (C) per Article 18 Section 1809 and Article 20 Section 2003. Said property is legally described as Lot 4 in the NE1/4 of the SE1/4 of Section 24, Township 94 North, Range 56 West of the 5th Principal Meridian, Yankton County, South Dakota. Containing 130,375 SQ.FT. (2.99 Acres) More or less

The application may be reviewed at the Zoning Administrators office, Yankton County Government Center, 321 West Third St., Yankton, S.D. or online at the Yankton County Website.

Sincerely, Yankton Land and Cattle Petitioner ARENS, ADAM JOSEPH (D) 4604 BROADWAY AVE YANKTON SD 57078

ARENS, SAMUEL ANDREW (C) 402 PRAIRIE HILLS DR YANKTON SD 57078

CAHOY, GREGG S (D) 117 MULLIGAN DR YANKTON SD 57078

CWACH, DANIEL (D) 30627 439 AVE YANKTON SD 57078

CWACH, JAMES REV TRUST (D) 4600 WEST CITY LIMITS RD YANKTON SD 57078

DOUBLE T TRUCK STOP LLC (D) 30649 US HWY 81 YANKTON SD 57078

FERRIS, ALAN R (D) 44006 306 ST YANKTON SD 57078 KELLER, DALLAS J (D) 30699 US HWY 81 YANKTON SD 57078

MARQUARDT, DOUG (D) 1314 GOLF VIEW LN YANKTON SD 57078

MARQUARDT, RALPH (D) PO BOX 1040 YANKTON SD 57078

MARQUARDT, RALPH J (D) PO BOX 1040 YANKTON SD 57078

MARTS, LUCAS (D) 30627 US HWY 81 YANKTON SD 57078

NELSON AG HOLDINGS LLC (D) 44023 306 ST YANKTON SD 57078

NELSON, CHRIS (D) 30693 US HWY 81 YANKTON SD 57078 NELSON, CHRIS (D) NELSON, TERESA 30693 US HWY 81 YANKTON SD 57078

NELSON, ELLA E (D) 44023 306 ST YANKTON SD 57078

NELSON, MARK E (D) 30698 US HWY 81 YANKTON SD 57078

SCHMIDT, WILLARD G (D) 43970 306 ST YANKTON SD 57078

SD DEPT OF TRANSPORTATION (D) 700 EAST BROADWAY AVE PIERRE SD 57501

507 LOCUST ST YANKTON SD 57078

SLOWEY FAMILY PROTECTION TRUST (WEVERSTAD REVOCABLE TRUST (D) 2810 DOUGLAS AVE YANKTON SD 57078

WOEHL, TOBY S (D) 4517 BROADWAY AVE YANKTON SD 57078

YANKTON LAND & CATTLE COMPANY (E PO BOX 774 YANKTON SD 57078

AFFIDAVIT OF MAILING

I, Michael D. Stevens, hereby certify that on the 30th day of August, 2023, I mailed by first class mail, postage prepaid, a true and correct copy of the Notice of Public Hearing to all owners of real property lying within a 1,320 feet radius of the proposed project to the most recent address of the recipient known to your Affiant.

A true and correct copy of the Notice of Public Hearing notification letters are attached as Exhibit #1

A true and correct copy of the mailing list for owners of real property is attached as Exhibit #1A

Dated this 30th day of August, 2023.

Michael D. Stevens

Affant

Subscribed and sworn to before me this 30th day of August, 2023.

Notary Public - South Dakota

My commission expires: 2/17/2028

NOTIFICATION

August 28, 2023

Applicant: Yankton Land and Cattle 30651 US HWY 81 Yankton, SD 57078

Dear Yankton County Property Owner:

The Yankton County Zoning Ordinance requires written notification describing a specific action be sent to the owners of real property lying within 1320 feet of the property on which the below described action is proposed. The notice shall be given to each owner of record by depositing such notice in the United States Post Office not less than 10 days prior to the hearing date. Therefore, you are hereby notified. Please take a moment to review the notice of public hearing described below.

NOTICE OF PUBLIC HEARING

Notice is hereby given that a public hearing will be held before the Yankton County Planning Commission, Yankton County, South Dakota, at 7:05 P.M. on the 12th day of September, 2023 at the Yankton County Government Center, Commissioners Chambers, 321 West Third St., Yankton, South Dakota.

Said hearing is to consider the following:

Applicant is requesting to rezone a parcel in a Rural Transitional District (RT) to Commercial District (C) per Article 18 Section 1809 and Article 20 Section 2003. Said property is legally described as Lot 4 in the NE1/4 of the SE1/4 of Section 24, Township 94 North, Range 56 West of the 5th Principal Meridian, Yankton County, South Dakota. Containing 130,375 SQ.FT. (2.99 Acres) More or less

The application may be reviewed at the Zoning Administrators office, Yankton County Government Center, 321 West Third St., Yankton, S.D. or online at the Yankton County Website.

Sincerely, Yankton Land and Cattle Petitioner ARENS, ADAM JOSEPH (D) 4604 BROADWAY AVE YANKTON SD 57078

ARENS, SAMUEL ANDREW (C) 402 PRAIRIE HILLS DR YANKTON SD 57078

CAHOY, GREGG S (D) 117 MULLIGAN DR YANKTON SD 57078

CWACH, DANIEL (D) 30627 439 AVE YANKTON SD 57078

CWACH, JAMES REV TRUST (D) 4600 WEST CITY LIMITS RD YANKTON SD 57078

DOUBLE T TRUCK STOP LLC (D) 30649 US HWY 81 YANKTON SD 57078

FERRIS, ALAN R (D) 44006 306 ST YANKTON SD 57078

KELLER, DALLAS J (D) 30699 US HWY 81 YANKTON SD 57078

MARQUARDT, DOUG (D) 1314 GOLF VIEW LN YANKTON SD 57078

MARQUARDT, RALPH (D) PO BOX 1040 YANKTON SD 57078

MARQUARDT, RALPH J (D) PO BOX 1040 YANKTON SD 57078

MARTS, LUCAS (D) 30627 US HWY 81 YANKTON SD 57078

NELSON AG HOLDINGS LLC (D) 44023 306 ST YANKTON SD 57078

NELSON, CHRIS (D) 30693 US HWY 81 YANKTON SD 57078 NELSON, CHRIS (D) NELSON, TERESA 30693 US HWY 81 YANKTON SD 57078

NELSON, ELLA E (D) 44023 306 ST YANKTON SD 57078

NELSON, MARK E (D) 30698 US HWY 81 YANKTON SD 57078

SCHMIDT, WILLARD G (D) 43970 306 ST YANKTON SD 57078

SD DEPT OF TRANSPORTATION (D) 700 EAST BROADWAY AVE PIERRE SD 57501

SLOWEY FAMILY PROTECTION TRUST (WEVERSTAD REVOCABLE TRUST (D) 507 LOCUST ST YANKTON SD 57078

2810 DOUGLAS AVE YANKTON SD 57078

WOEHL, TOBY S (D) 4517 BROADWAY AVE YANKTON SD 57078

YANKTON LAND & CATTLE COMPANY ([**PO BOX 774** YANKTON SD 57078

Yankton County, South Dakota

Payment number Date paid Payment method Receipt

232302064 July 25, 2023 03:10 PM Online

Paid by

Tanner Fitzgerald lawyersasst1@gmail.com

\$450.00 paid on July 25, 2023

Variance, Conditional Use and Rezoning Application

Application ID: REZ-2023-97

Description	Amount
Fee	\$450.00

1605 Apartment For Rent

t bedroom apartments. MEAD-OW PARK, \$575.00 per month, plus electricity with the heat be-ing electric. Water, sewer, and garbage included with sent. Security Deposit of one months rent initial six month lease then month to month, Non-sning units. 605-760-4711 or gen Company, 605-263-3941

Classifieds 665-7811

Other Employment

This position is responsible for:



3-Badroom Townhouse, Must qualify by family size and n-come Non-smoking unit. Rent based on income EHO 605-661or Skogen Company 605-263-3941



Schwartz Farms

Together, We Are Family!

We are looking for a family member to join us as a

Wean to Finish Supervisor

in the Southeastern, South Dakota area.

Providing direction and counsel to contract

growers in the raising and care of pigs

from 3 weeks of age to market weight.

Duties include optimizing production &

facilities, record keeping, and building

positive relationships with independent

Provide care to your team through

integrity, respect, and excellence

A clean motor vehicle record and fluency in English

is required for this position.

For more info, call or text (507) 794-5779, email

hr@schwartzfarms.net, or complete an application

online at www schwartzfarms.com/careers.

Join us today!

(iving plus depose 605-661-9992 Houses For Sale

42843 310th St. 2-bedroom farm

house for fent, walk-in closet 2-car garage with attached large shop. Completely frimished, BY

Water, references a must. 55+

community

Houses For Rent

\$700/month

For Sale By Owner: 1508 Peni-nah, Yankton. 5-bedroom, 2-path home \$260,000. Call 605-760-4529 for appointment



301 Spince St, Yankton SO. Home with apartments and river frontage and deck overlooking the river, 8 car garage. Owner occupied with 3 apartments, Could be converted back to single family dwelling or has the ability to cent 5 apartments 5665.000. Listed on Zillow Call 205.665.3989

Items \$100 or Less

4-8' Florescent light fixtures with 4-4' bulbs in each \$30/for all Call 605-760-3789

For Sale: Vintage Royal 440 Mechanical typewriter with manual \$75 Call 505-760-7885

Rummage Sales

120 Hideaway Dr. Friday, 9/1, 8am-5pm Saturday, 9/2, 8am-5pm Mission Hill 57046 NE on Whiting 3-1/2 miles to 444 North 3-miles to 306 West 1-1/2 miles into Jim River Hideway, follow signs at turns North of WNAX towers 3 miles.

tools, advertising wood boxes silver coins, crocks, jugs, portles, fishing equipment, knives, Many antiques. If questions call 505-

1335 Other Employment

Rummage Sales 502 North Ave

Gayville Saturday, 9/2, 8am-? Sunday, 9/3, 8am-?

Monday, 9/4, 8am-?
Monday, 9/4, 8am-?
Muge Moving Sale: Cothing
baby-adult, furniture, snowblower, riding mower, etc. Too much
to list, worth the driva!

607 Cedar Saturday, 9/2, 9am-2pm Sunday, 9/3, 9am-12Noon Women's clothing size Large to XL, books, toys, kids books Chair, mirrors art work, lots of miscetlaneous. Cash only

614 Augusta Circle Friday, 9/1, 8am-4pm Saturday, 9/2, 8am-1pm Home Jécor, glassware, garden furniture Lois Lamour book col-lection, cash only.

89740 554th Ave South of Murdo's Thursday, 8/31, 9am-5pm Friday, 9/1, 9am-5pm Saturday, 9/2, 9am-Noon Antiques and collectibles, Mid century decor. Pyrex, Wattware Hull, carrival class, handmade Hull, carnival glass, handmade quilts, stained glass doors, antique wooden storage cabinet, sleds, beer signs, clocks, lamps, tools. Misc. Huge discounts on Saturday "CASH ONLY"

Legal and Public Notices

NOTICE IS HEREBY GIVEN that an application has been received by the Board of City Commissioners of the Board of Lity Commissioners of the City of Yankton, South Dakota, for a New Retail on-off sale) Mali Bewerage & SD Farm Wine License for July 1, 2023, to Jime 30, 2023, from Event Central. (Mart Evans. Owner), 25101 Broadway Ave, Yankton, S.D.

NOTICE IS FURTHER GIVEN that a Public Hearing upon the ap-olication will be held on Monday September 11th, 2023 at 7:00 p.m. Соп at the Car facturing Technical Education Academy, i200 West 21st Street, Yunkton. South Dakota, where any person or persons interested in the

Other Employment

Legal and Public

Dated at Yankton, South Dakota this 28th day of August, 2023

FIN ANCE OFFICER

Published once at the total approxi-mate cost of \$14.24 and can be riewed tree of charge it www.sd.

Published September 1, 2023.

NOTICE OF PUBLIC HEARING

hearing will be held before the Yankton County Commission, Yankton County South Dakota, ii 6 30 P.M. on the 5th day of Septem ber 2023, and 5:30 P.M. on the 19th lay of September 2023 at the Yank ton County Government Center Too County Government Center, Commissioners Chambers, 321 Meet Third St, Yankton, South Daketa, Applicant withes to rezone a parcel from Rural Fransitional District (RT) to Lakerade Commer, real District (RT) to Lakerade Commer, real District (RT) to Lakerade Section 1809 and Article 20 Section 2001 Said property is legally described as Jackman Treat, at mice South Half or the Northwest Quarter ST/EZWIV/14) Section 16. Township 31 North, Range 56 West of the 5th PM, Yankton Courty, SD, is per plat recorded in Book \$19, Page 382, less highways and roads.

NOTICE OF PUBLIC HEARING

Notice is bereby given that a public bearing will be 1 reld before the County Commission, Vankton County Commission, Vankton County Commission, Vankton County South Dakota, at 635 P.M. on the 5th day of September 2023 at the Yankton County Government Center, Commissioners Chambers 321 West Thruf St., Vankton, South Dakota, Applicant wishes to rezone a parcel from Rural Transitional District (RT) to Moderate Density Residential District (RT) por Amoderate Density con 2003 Sad property is igally described as The West 23 Rods, South 14 Rods, in the Southwest Quarter (SW1A) excluding Lot H-2. Quarter SW1/4) excluding Lot H-2. in Section 18, Fownship 94 North. Range 55 West of the 5th P.M. Yankton County, South Dakota. E911 address is 44006 306th 5t.

1335 Other Employment

2010 Legal and Public

Yankton, South Dakota

NOTICE OF PUBLIC HEARING

Notice is hereby given that a public bearing will be held before the Yankton County Board of Adjust ment Yankton County South Dakoment Yankton County South Dakota, at 6:40 P.M. on the 5th day of
September 3023 at the Yankton
County Government Center, Com
misstoners Chambers, 121 West
Ditto St., Yankton, South Dakotta
Applicant is requesting a Condition
at Use Permut to build a un glefamily dwelling in a Lakeside Commercial District, ICO per Article 11 Section 1107 Said property is legally
described as Lot 1 Mex-Peterson
Addition, in the NI/2 of the NE1/4
of Secuon 15, 793N, R56W of EliP.M.—
Yankton County, South 5th P.M., Yankton County, South Dalketa, E911 address .: :8002 West 3th St Yankton, South Dalketa

Published twice at the total approxi-mate cost of \$-8.67 and can be viewed free of charge it www.sd-

Published August 25 & September

NOTICE OF PUBLIC HEARING

Notice is hereby given that a public hearing will be held before the Yankton County Planning Commis-sion, Yankton County South Dakosion, Yankton County South Dako-ca at 705 P.M. on the 12th day of September 2023 at the Yankton County Government Center. Com-missioners Chambers. 321, West Third St., Yankton, South Dakota, Applicant is nequesting to rezone a parcel in a Rural Transitional Dis-trict [RT) to Commercial District (C) per Atricle 18 Section 1899 and Article 30 Section 1899 and Article 30 Section 1899 and Article 30 Section 1890 and Province Section 2003 Said prop-ery is legally described as Let 3 in erry is legally described is Lat 4 in the NEI/4 of the SEI/4 of Section 24 Township 94 North. Range 56 West of the 5th Principal Mendian. Yinkton County, South Dakot Containing 130,375 SQ.FT 12.9 Acres) More or less

Notice is hereby given announced bearing and be held before the Yankton County Planning Commission. Yankton County, South Dakota, at 7:10 PM on the 12th Jay of September 2023 at the Yankton County Government Center, Commissioners Chambers 321 West Notice is hereby given that a public mussioners Chambers. 321 West Third St., Yankton. South Dakota Applicant is requesting a Condition al Use Permit to zo-locate a new wireless carrier on an existing tower in an Agricultural District per Arti-cle 25 Section 2503. Said property is cle 25 Section 2503, Saud property is legally described as the Ween hall (WI/2) of the Southwest Quarter (SW1/4) excepting Parcel A, and the North 150 Sect of the South '76.5 foet of the West 37:05 feet and Tract 2 Lucas, Addition in the Southwest Quarter (SW1/4) AND Excepting Tract one (f) Lucas Addition Lot Four 43 in the Southwest Quarter (SW1/4) and the Southwest Quarter (SW1/4) of the Southwest Quarter (IA), All in Section Thirty-coe 131), 141-141, All in Section Thirty-coe 1310, All in Section Thirty-coe 1310, All in (1/4). All in Section Thirty-one (31) Township Ninety-six 196) North, Range Fifty-five (55) west of the 5th P.M., Yanktoo County, South Dako-31. Ireac, SD

viewed free of marge at www sd

Published September J & X, 2023

2023-2024 Neb. Public **Access Atlas** Now Available

LINCOLN, Neb. - There are more than a million acres of publicly accessible lands throughout Nebraska. The recently published 2023-2024 Public Access Atlas identifies and consolidates these public access resources for the benefit of Nebraska's hunters, trappers and anglers.

Printed copies of this year's atlas are available at Nebraska Game and Parks Commission headquarters and soon will be available in its district offices and service centers, as well as wherever hunt and fish permits

之了RADIATOR, Inc. is hiring Maintenance Technician

Regular and reliable attendance.

Basic mechanical abilities to include electrical, hydraulic, and plumbing. Forklift driving skills along with ability to operate maintenance equipment.

Physical strength sufficient to perform job duties.

Understand and carry out oral and written instructions.

Electrical, HVAC, and mechanical troubleshooting necessary.

Blueprint, assembly and technical schematic reading, and documents required.

Safety orientated and follow all safety standards and regulations.

High School Diploma or GED with 3 years of experience in industrial

RESS&DAKOTAN CI ASSIFIE www.yankton.net/classifieds

to place an ad call 605-665-7811 or email ads@vankton.net

1200

*All junk cars, pickups, vana running or not WE BUY!

FREE PICKUP

McLean Auto Satvage 402-360-0756

1335 Other Employment

Cattle Feedyard in northeast Nebraska is currently looking for a payloader operator. We are a 25,000 head yard with a great benefits package. Stop by or call for more Information.

Dixon County Feedyard Allen, NE 402-835-2411, JE Meuret Grain

JE Meuret Grain
Is Hiring
FULL TIME AND PART TIME
GRAIN ELEVATOR
GENERAL LABORERS
FOR ITS CROFTON LOCATION

CDL end applicators license is preferred but willing to train. Will work outdoors in various weather and ability to litt 50 pounds. Full and part time po-

Great Pay And Full Benefit Peckage Call 402-518-3076 careers@jemeuretgrain.com To Apply

Apartment For Rent

& 2 Bedroom Orchard uare, 418 W. 15th, Yankton. Square, 418 W. 15", Yankton. Rent based on income and in-cludes utilities. Non-smoking units. Equal Housing Opportunity. Skogen Company 605-665-1322 or 605-263-3941.

& 2 Bedroom Townhouses, Ridge, Yankton. Must by lamily size and tn-Non-smoking units, 605-664-8896 or Skogen Company 605-263-3941

Classifieds 665-7811

BD Ground level for eldetty or per-sons with disabilities, No Smok-ing, close to The Center, Rent based on income. Non-smoking units. Equal Housing Opportunity 605-760-4711 or Skogen Compa ny 605-263-3941

1 bedroom apartments. MEAD-OW PARK, \$575.00 per month. OW PARK, \$575.00 per month, plus electricity with the heat being electric. Water, sewer, and garbage included with rent. Secutify Deposit of one months rent required Initial six month lease, them month to, month. Non-smoking units. 605-760-4711 or Skogen Company, 605-263-3941.

Other Employment

1705 items \$100 or Less

Compact foot revitalizer \$90. Call 605-689-0462

FOR SALE: Chest freezer, 23 cubic fl, \$50 Call 605 661-1072.

FOR SALE: White full/queen white wood headboard, \$50, call 605 364-7567.

Seat Console for car adjustable locking drink holder, visor for the sun, \$25/for all. 605-689-0462.

Vintage mission stylo desk, great condition, \$100. Call 605-660-0595.

1800 Sports Equipment

SOUTH DAKOTA

New-Renewals

Price \$65.00+lax

Class Dates 2023 & 2024

WWW.PERMIT2CARRYSD -

Rummage Sales

1000 W, 11th St. Friday, 9/8, 12Noon-5pm Saturday, 9/9, 8am-12Noon Lots of Christmas items, smoke and miscellaneous. Cash only,

109 VIOLET DR. Friday, 9/8, 9am-6pm Saturday 9/9 8am-1pm Multi-Family: Clothing Kids-Adult antiques, collectibles, China, silverware, Iced tea brewer, dishes, books, household items/decor. Fumiture, jewelry, crafts, puz-zles, sheet music, rugs, lots of miscellaneous.

1914 Walnut Saturday, 9/9, 8am-2pm Home decor, antiques, bookcase new 19" TV, Heated bird bath, boy's youth/leen name brand clothes, lootball gloves & shoes. Dogman & Wimpy kid books, much miscellaneous, Cash only.

2817 Woodbine Ave, SATURDAY, 9/ 9, 9am-Noon Rummage Sale: Vintage items, full set of chira from the 1970s. head/fool board, lamp, lots of

Legal and Public Notices

NOTICE OF PUBLIC HEARING

Notice is hereby given that a public hearing will be held before the Yankton County Planning Commission. Yankton County Plan Plan State September 2023 at the Yankton County Government Ceater, Commissioners Chambers, 321 West Third St., Yankton, South Dakota. Applicant is requesting to rezone a parcel in a Rural Transitional District (RT) to Commercial District (C) per Anticle 18 Section 1809 and

trict (RT) to Commercial District (C) per Article 18 Section 1809 and Article 20 Section 2003. Said property is legally described as Lot 4 in the NEI/4 of the SEI/4 of Section 24. Township 94 North, Range 56 West of the 5th Principal Micridian, Yankton County, South Dakota. Containing 130,375 SQ.FT. (2.99 Acres) More or less

NOTICE OF PUBLIC HEARING

NOTICE OF PUBLIC HEARING.

Notice is hereby given that a public hearing will be held before the Yankton County Planning Commission. Yankton County Poth Date of the Yankton County One of the Yankton County Government Center, Commissioners Chambers, 321 West Third St., Yankton, South Dakota Applicant is requesting a Conditional Use Permit to co-locate a new wireless carrier on an existing tower in an Agracultural District per Article 25 Section 2503. Said property is legally described as the West half (WHz) of the Southwest Quatter (SWI/4) excepting Parcel A and the North 150 feet of the South 776.5 feet of the West 370.5 feet and Tract

PŘEŠŠ&DAKOTAN

1605

1615

io.tietsort@yankton.net

Yankton Dally Press & Dakotan

319 Walnut St., Yankton, SD 57078

The Yankton Daily Press & Dakotan

is currently accepting applications for an

ADMINISTRATIVE

ASSISTANT

This position is full-time Monday-Friday. Paid time

off, dental, vision and health insurance available.

Interested applicants should stop in and fill

out an application or send a cover letter and

Must be accurate, dependable, detail oriented

and have good customer service skills.

1435 Carpentry

resume to:

Jo Tletsort

Office Manager

A Full-time Carpenter Available. Available for odd jobs. Free estimates. Lots of experience, Call Bob Edwards at 605-665-8651.

For All of Your Carpentry Needs: Custom Built Windows, Sking, Garages, Additions Patios and More. Call Andersh Carpentry at 605-661-1190.

1530

H & H ROOFING (605) 857-1472 We Install/Repair Roofs of all kinds FREE Inspections/Estimates

ocally Owned & Operated In Yankton Justus & Team have 20 Years Experience References Available

1600 Other Real Estate

EQUAL HOUSING OPPORTUNITY All real estate advertised in this newspaper is subject to the Federal Fair Housing Act,

Roofing - Siding

AVAILABLE FOR RENT New 3-bedroom, 2-bath home with full unfinished basement are now available for rent. At-lached devible garage, full kitchen appliance package, hardwood floors, central air, and much more. Located in Utica, these homes

NEW HOMES

Apartment For Rent

Houses For Rent

3-Bedroom Townhouse. Must

come. Non-smoking unit. Rent based on Income. EHO 605-661-8901 or Skogen Company 605-263-3941,

by family size and In

are income qualified under SD Housing rules (cannot exceed \$55,650/year combined for adults living in the home). Rent of \$1,100/month with tenants

paying utilities. Call 605-664-4900 for more in formation or to get a rental ap-plication. Welcome homel

1650 Houses For Sale

For Sale By Owner: 1508 Peni nah, Yankton, 5-bedroom, 2-bath home, \$260,000, Call 605-760-4529 for appointment. IN SECOND SECONDS

Basin

From Page 1

class degradation of drought conditions in the western part of the Missouri River basin in Montana, it also shows a one-to-three-class improvement in the eastern part of the basin,

"Although there have been drought improvements in the eastern portions of the basin. drought conditions remain and are projected to expand in the fall," Larsen said.

August releases from Gavins Point Dam averaged 30,900 cubic feet per second (cfs) and are currently set at 35,000 cfs. Releases will likely remain near 35,000 cfs or slightly higher oo, or slightly higher over the next several days, as needed to meet the downstream targets, said Mike Swenson, USACE, MRBWM Power Production Team Lead. duction Team Lead. The Missouri River

Mainstem System Storage Is

currently at 55.2 MAF, 0.9 MAF below the base of the annual flood control zone," he said. "System storage peaked on July 22 at 56.6 MAF feet."

Simulations based on runoff provide a range of possible reservoir elevation and release scenarios on which officials base their forecasts. Swenson

said.
"Fort Peck and Oahe are currently at 4.8 and 5.1 feet below their respective flood control zones, and Garrison is 3.5 feet above the base of its flood pool," he said. "The basic forecast shows Fort Peck declining about one foot in September and then leveling off as releases are reduced in the fall."

The basic forecast also shows Garrison reservoir levels declining through September and into the fall, so releases will be reduced accordingly. Swenson said.
"The forecast shows Oahe

Reservoir continuing to decline during September," Swenson said. "Releases will be adjusted

over the next several months to better distribute the stores in the upper three reservoirs prior to the start of next year's

According to Eileen William-son of the USACE, NWD Public Affairs Office, the total storage in the Missouri River mainstem reservoir system remains at lower-than-normal levels, "As per the criteria in the Master Manual, the winter re-

lease rate is determined based on the September I system storage," she said. "Based on (that), winter releases from Savins Point Dam will be 13,000

This release rate is slightly higher than the minimum rate of 12,000 cfs, she noted.

Cavins Point Dam releases will be set to provide navigation flow support at a level 1,500 cfs below full service at all four target locations (Sloux City, Omaha, Nebraska City, and Kansas City)," Williamson said.

MMU

From Page 1

Yankton. She received her Master's in Art from Notre Dame University and studied under renowned teachers such as Fa-ther Ed Catich, Lloyd Reynolds and Illumination under Donald

Jackson, She began her teaching career at Mount Marty High School in 1934. She continued teaching at Mount Marty College (University) until 1982 ere she shared her book Manual of Calligraphy, which featured four different writing styles. She corresponded with artist friends, Lauren Ford, Ade Bethune, Dorothy Day, and Maria von Trapp. S. Leonarda loved nature and shared her photographs and calligraphy with many.

DICK REDDY

Dick Reddy is a graduate of Brown Institute of Broadcasting in Minneapolis with a First-Class radio telephone license, FCC. He graduated with a BA from SDSU in Speech and a MA in Speech Communication.

He worked at Mount Marty from 1970 through 1983 in the Oral Communications Departments. While serving at Mount Marty he judged many speech and theatre contests, as well as making the MMC radio station an effective presence on the campus. As a professor, he was a mentor who inspired and encouraged his students who appreciated and respected Reddy's willingness to help them, His teaching career also includes Yankton College, Southeast Technical Institute and USD Mass Communications Department.

His volunteer and service activities are extensive. He is married to Nancy L

Law Reddy and they have 3 children: Qulcksilver (Tammy). Matthew (Jodi) and Geoffrey (Amanda). Dick and Nancy Reddy are now retired and live

S. CYNTHIA BINDER, OSB

Sister Cynthia Binder is a Benedictine sister of Sacred Heart Monastery. A native of Yankton, she entered Sacred Heart Monastery In 1952. She received her BA in French and Spanish from Mount Marty

College and a MA in French and English from USD in Vermillion. She taught at Mount Marty High School and College, only

the prison, Along with all of these involvements, she also shared foreign films with the Gregorian Club members (now GFAA) for 16 years.

Avery talented woman, S. Cynthia, though retired, is still busy helping out at the monastery reception desk and sews gift bags for the monastery gift shop. She also shows movies to the sisters and continues to assist in tutoring foreign students who are living at the monastery while attending MMU.

The committee is seeking

pictures and storles about the inductees that, with permission, will be utilized during the fall induction ceremony and promotion.

For more information on the MMIJ Fine Arts Hall of Fame or If you'd like to share stories and photos, contact alumnie

mountmarty.edu.

The Fine Arts Hall of Fame is sponsored by the MMU Gregorian Fine Arts Association and

its members.
To view the entire schedule of events for Lancer Days weekend, visit mountmarty.

CROSSWORD By THOMAS JOSEPH

43 Indv

44 Fra-

DOWN

1 Invented

dential

4 Eastern

"way"

pastry

7 "Do -

say!"

8 Point of

some

commer-

3 Presi-

entrant

ACROSS 1 Ship staffs 6 Stares

stupidly grance 11 Bothered 45 Garden 12 Seize by starters force

13 Home style 14 Fall sign 15 Lobed organ

16 Strike caller 18 Bar concern

19 Employ 20 "- Boot" 21 Roadhouse 22 Long-

winged seabird 24 Play parts 25 Ottoman

rulers 27 Bearing 29 Comes in 32 Hockey's Bobby

beast 34 Scoundrel 35 Fall mo. 36 Detective

33 Braying

Archer 37 Compete 38 Cartoon

genre 40 Hirsch of "Milk" 42 Kitchen



2 Relaxed 9 Wander- 28 Sly, in ing a wav protectors 10 Gives 30 Comrise to plained 17 Blue-gray bitterly 5 Fruit-filled cat 31 Takes 23 Use the 6 Swallows track wheel 24 Hill 33 Like insect sentries 26 Replies 39 Chess 27 Elemenpieces 41 West of

cials films stances

tary sub-

great beneatts package. Stol by or call for more information. Dixon County Feedyard Allen, NE 402-635-2411. 5100

JE Meuret Grain Is Hiring
FUL!. TIME AND PART TIME
GRAIN ELEVATOR/ GENERAL LABORERS FOR ITS CROFTON

LOCATION

CDL and applicators license is praterred but willing to train.

Will work outdoors in various weather and ability to lift 50 pounds. Full and part time positions available.

Great Pay And Full Benefit Package Call 402-518-3076

OrEmail

eers@jemeuretgialn.com

1 BD Apts., Memory Lane. Ground level for elderty or per-sons with disabilities. No Smok-

sons with disabilities. No Smok-ing, close to The Center. Rent based on Income. Non-smoking units. Equal Housing Opportunity. 605-760-4711 or Skogen Compa-ny 605-263-3941. 1 bedroom apartments. MEAD-OW PARK, \$575.00 per month, plus electricity with the heat be-ling electric. Water, sewer, and gerbage included with rent. Se-curity Deposit of one months rent required. Initial six month lease,

then month to month. Non-smok-ing units. 605-760-4711 or Sko-gen Company, 605-263-3941.

Other Employment

1830 Rummage Sales

New-Renewals

Price \$65,00+tax

RECEIPEN

1800

1000 W. 11" St. Friday, 9/8, 12Noon-5pm Saturday, 9/9, 8am-12Noon Lots of Christmas items, smoke and miscellaneous, Cash only.

Sports Equipment

SOUTH DAKOTA

Enhanced Permit Classes

Class Dates 2023 & 2024

WWW.PERMIT2CARRYSD.-

iali," Larsen said.

lail," harsen said.
August releases from Gavins
Point Dam averaged 30,900
cubic feet per second (cfs) and
are currently set at 35,000 cfs.
Releases will likely remain near

35,000 cfs or slightly higher over the next several days,

as needed to meet the down-

Malnstem System Storage is

Yankton. She received her Mas-

ter's in Art from Notre Dame University and studied under renowned teachers such as Fa-

ther Ed Catich, Lloyd Reynolds and Illumination under Donald

She began her teaching career at Mount Marty High School in 1934. She continued leaching at Mount Marty Col-

teaching at Mount Marry Col-lege (University) until 1982 where she shared her book Manual of Calligraphy, which featured four different writing styles. She corresponded with artist friends, Lauren Ford, Ade

Bethune, Dorothy Day, and Maria von Trapp. S. Leonarda loved nature and shared her

photographs and calligraphy

DICK REDDY

Dick Reddy is a graduate of Brown institute of Broadcasting in Minneapolis with a First-

in Minneapolis with a First-Class radio-telephone license, FCC. He graduated with a BA from SDSU in Speech and a MA in Speech Communication. He worked at Mount Marty from 1970 through 1983 in the

Oral Communications Depart-ments. While serving at Mount

Marty he judged many speech and theatre contests, as well as making the MMC radio station

campus. As a professor, he was

a mentor who inspired and encouraged his students who

appreciated and respected Reddy's willingness to help them. His teaching career also includes Yankton College,

activities are extensive.

He is married to Nancy I

S. CYNTHIA BINDER, OSB

Department.

an elfective presence on the

Production Team Lead. The Missouri River

MMU

Jackson.

with many.

stream targets, said Mike Sweenson, USACE, MRBWM Power

109 VIOLET DR. Friday, 9/8, 9am-6pm Saturday 9/9 8am-1pm Multi-Family. Clothing Kids-Adult, antiques, collectibles, China, silverware Iced tea brewer, dishes, books, household items/decor. Fumiliure, jewetry, crafts, puzzles, sheel music, rugs, lots of miscellaneous.

1914 Walnut Saturday, 9/9, 8em-2pm Home decor, antiques, bookcase, new 19" TV. Heated bird bath. boy's youth/teen name brand clothes, football gloves & shoes. Dogman & Wimpy kid books, much miscellaneous, Cash only.

2817 Woodbine Ave. SATURDAY, 9/ 9, 9am-Noon Runnnage Sale: Viritage items, full sat of china from the 1970s, head/loot board, lamp, tots of iscellaneous

2010 Legal and Public Notices

NOTICE OF PUBLIC HEARING

NOTICE OF PUBLIC HEARING.

Notice is hereby given that a public hearing will be held before the Yaakton County Planning Commission, Yaakton County Planning Commission, Yaakton County Government Center. Commissioners Chambers. 321 West Thurd St. Yankton, South Dakots. Applicant is requesting to rezone a parcel lin a Rural Transitional District (RT) to Commercial District (C) per Article 18 Section 1899 and Article 20 Section 2003. Said property is legally described as Lot 4 in the NEI/4 of the SEI/4 of Section 20.4. Township 94 North, Range 56 West of the 5th Principal Mendian, Containing 130,375 SQ.FT. (2.99 Acres) More or less

NOTICE OF PUBLIC HEARING

Notice is hereby given that a public hearing will be held before the Yankton County Planning Commission, Yankton County, South Dakota, at 7:10 P.M. on the 12th day of September 2023 at the Yankton County Government Center, Complexioners Chapter Chapter 232, Weet missioners Charobers, 321 West Third St., Yankton, South Dakota Third St. Yankton. South Dakota Applicant is requesting a Conditional Use Permit to co-locace a new wireless carrier on an existing tower in an Agricultural District per Article 25 Section 2503. Said property is legally described as the West half (WHz) of the Southwest Quarter (SWH4) excepting Parcel A and the North 150 feet of the South 776.5 feet of the West 370.5 feet and Tract 2 Lucas Addition in the Southwest feet of the West 370.5 feet and Tract 2 Lucas Addition in the Southwest Quarter (SWI/4) of the Southwest Quarter (SWI/4) of the Southwest Tract one (f) Lucas Addition Lot Four (3) in the Southwest Quarter (I/4), All in Section Thirty-one (31). Township Ninety-isi (96) Nonth, Range Fifty-five (55) west of the 5th P.M. Yanktoo County, South Dako-P.M. Yankton County, South Dako-ta E911 address is 29654 US HWY 81, Irene.SD

Published twice at the total approxi-mate cost of \$37.44 and can be viewed free of charge at www.sd-publicnotices.com

Published September 1 & 8, 2023.

Like us on

the prison.
Along with all of these
Involvements, she also shared
foreign films with the Gregorian Club members (now (FAA) for-16 years.
A very talented woman.

about one foot in September and then leveling off as releases are reduced in the fall."

The basic forecast also

will be reduced accordingly, Swenson said.

shows Garrison reservoir levels declining through September and into the fall, so releases

The forecast shows Oahe

Reservoir continuing to decline during September," Swenson said. "Releases will be adjusted

Cynthia, though retired, is still busy helping out at the monastery reception desk and sews gift bags for the monastery gift shop. She also shows movies to the sisters and continues to assist in surgring foreign students sist in tutoring foreign students who are living at the monastery while attending MMU.

The committee is seeking

pictures and stories about the inductees that, with pennis-slon, will be utilized during the fall Induction ceremony and promotion.

This release rate is slightly higher than the minimum rate

of IZ, IOU Cts, sne noted.

"Gavins Point Dam releases will be set to provide navigation flow support at a level 1,500 cts below full service at all four target locations (Sioux City, Omaha, Nebraska City, and Kan-

sas City)," Williamson said.

of 12,000 cfs, she noted.

For more information on the MMI; Fine Arts Hall of Fame or if you'd like to share stories and photos, contact alumni@ mountmarty.edu. The Fine Arts Hall of Fame is

sponsored by the MMU Grego-rian Fine Arts Association and its members.

To view the entire schedule of events for Lancer Days weekend, visit mountmarty. edu/lancerda vs.

CROSSWORD By THOMAS JOSEPH

43 Indy ACROSS 1 Ship staffs entrant 6 Stares 44 Frastupidly grance 11 Bothered 45 Garden 12 Seize by starters

force 13 Home DOWN style 1 Invented 14 Fall sign 2 Relaxed 15 Lobed 3 Presiorgan dential protectors caller 4 Eastern

"way"

pastry

7 Do -

sav!

8 Point of

some

cials

commer

16 Strike 18 Bar concern 19 Employ 20"-Boot" 21 Roadhouse 22 Longwinged seabird 24 Play parts

Southeast Technical Institute and USD Mass Communications 25 Ottoman His volunteer and service rulers 27 Bearing LawReddy and they have 3 children: Quicksilver (Tammy), Matthew (Jodi) and Geoffrey (Amanda). Dick and Nancy 29 Comes in 32 Hockey's Bobby Reddy are now retired and live in Watertown. 33 Braying

beast 34 Scoundrel 35 Fall mo. 36 Detective Archer 37 Compete

38Cartoon genre 40 Hirsch of "Milk" 42 Kitchen gadget

Yesterday's answer

9 Wander- 28 Sly, in ing a way 10 Gives 30 Comrise to plained 17 Blue-gray bitterly 5 Fruit-filled cat 31 Takes 23Use the the track wheel 6 Swallows 24 Hill 33 Like sentries insect 26 Replies 39 Chess 27 Elemenpieces 41 West of tary subfilms stances

AXYDLBAAXR is LONGFELLOW

One letter stands for another. In this sample, A is used for the three L's, X for the two O's, etc. Single letters, apostrophes, the length and formation of the words are all hints. Each day the code letters are different.

9-8 CRYPTOOUOTE

OKLFL ONWL UQF

WIDNEC RHLLMKLR. TEY

ONWL UQF CQNEC OQ ZLY.

KQWLF. "QYXRRLX" Yesterday's Cryptoquote: DO NOT LET WHAT YOU CANNOT DO INTERFERE WITH WHAT YOU CAN DO. - JOHN WOODEN

© 2018 King Features Syndicate, inc

The Yankton Daily Press & Dakotan is currently accepting applications for an

ADMINISTRATIVE ASSISTANT

Must be accurate, dependable, detail oriented and have good customer service skills.

This position is full-time Monday-Friday. Paid time off, dental, vision and health insurance available.

Interested applicants should stop in and fill out an application or send a cover letter and resume to:

In Tietsort Office Manager Yankton Daily Press & Dakotan 319 Walnut St., Yankton, SD 57078 jo.tie:tsort@yankton.net

PRESS&DAKOTAN

1605

1615

Apartment For Rent

Houses For Rent

3-Bedroom Townhousa. Must

quality by family size and in-come. Non-smoking unit. Rent based on income. EHO 605-661-

8901 or Skogen Company 605-263-3941.

NEW HOMES

AVAILABLE FOR RENT New 3-bedroom, 2-bath homes with full unfinished basements

are now available for rent. At-

are now available for ferr. Ar-tached double garage, full kitchen appliance package, hardwood floors, central air, and much more. Located in Utica, these homes

are income qualified under SD

Housing rules (cannot exceed \$55,650/year combined for adults living in the home). Rent of \$1,100/month with tenants

paying utilities. Call 605-664-4900 for more in-

1435 Carpentry

A Full-time Carpenter Available. Available for odd jobs. Free estimates. Lots of experience. Call Bob Edwards at 605-665-8651

For All of Your Carpentry Needs: Custom Built Windows, Siding, Garages. Additions, Patios and More, Call Andersh Carpentry at 605-661-1190.

1530

a

1

Roofing - Siding

H & H ROOFING (605) 857-1472 We Install/Repair Roofs of all kinds FREE

Inspections/Estimates icensed/Bonded/Insured cally Owned & Operated in Yankton
Justus & Team have 20 Years Experience References Available

1600 Other Real Estate

EQUAL HOUSING

OPPORTUNITY

All real estate advertised in this newspaper is subject to the Federal Fair Housing Act, which makes it illegal to advertise any preference, limitation discrimination based on race, color, religion, sex., handi-cap, familial status or national origin, in the sale, rental or fi-nancing of housing or an intention to make any such preference. limitation or discrimination. Femilial status Include: children under the age of 18 living with parente or legal guardians, pregnant women guardians, pregnant women and people securing custody of children under the age of 18

In addition, South Dakota State Law also prohibits dis-crimination based on ancestry and creed.

This paper will not knowingly ns paper wis not knowingly accept any advertising for real estate which is in violation of the law. All person are hereby informed that all dwellings advertised are available on a equal opportunity basis, if you equal opportunity basis, in you believe you have been discriminated against in connection with the sale, rental or financing of housing, call the South Dakota Fair Housing ombudsman at 877-832-0161.

BASSA SELECTION

formation or to get a rental ap-plication. Welcome home! 1650 Houses For Sale

For Sale By Owner: 1508 Peni-Yankton 5-bedroom bath home. \$260,000. Call 605-760-4529 for appointment



HOME FOR SALE BY OWNER 301 Spruce St, Yankton Home with apartments and river frontage and deck overlooking the river, 6 car garage. Owner occupied with 3 apartments. Could be converted back to single family dwelling or has the ability to rent 5 apartments. \$665,000. Listed on Zillow. Call

Please Recycle!

1700 Merchandise

Maytag frost free refrigerator freezer, \$150. Kenmore electric range \$100. 3-Area rugs \$50/for all. All litems in great condition,





Sister Cynthia Binder is a Benedictine sister of Sacred Heart Monastery. A native of Yankton, she entered Sacred Heart Monastery in 1952. She received her BA in French and

Spanish from Mount Marty College and a MA in French and English from USD in Vermillion. She taught at Mount Marty High School and College, only recently retiring from the Uni-versity after 58 years. She taught

French, English, Spanish, German, Business Communication, and Literature. In later years she added courses on the history of film and other topics related to film. In 1967 some of the college

faculty started a program to take students. locals and anyone interested to Europe during the summers. Later on, this adven-ture happened during Interim,

then Christmas or spring break. In 1984 she began tutoring at the Yankton Federal Prison. When the college was able to work out an educational program for the men, she taught English Comp and Literature, later bringing the History of Film class and other film courses to

facebook

2010 Legal and Public

Washer,Nuts.Bolts,Spring
\$2,236,70; Truck Trailer Sales
Parts - \$2,140,94; Truxedo - Truck
Bed Cover - \$340,00; Tuff-Go - Library Bench - \$1,505,00; Twitter Twitter (X) - \$84,00; Two Rivers
Technology - Red Optic - \$340,00;
UKG - Payrolt Software UKG - Payroll Software \$3,098.00; United Way - Employee Contributions \$172.00; UPS Store Contibutions 5172.00: UPS Store-water Sample Shipping . 534.03: US Treasury - Federal Withholding -29202.465.00: USAbluebook - Lead-er Hose For Flusher - \$278.85; USPS - Postage - \$110.40; Vanesta Rockne - Summer Program -\$60.00; Verizon - \$590.34;Verizon - Internet Access - \$1.284.18; Vid-dler-Video Hosting - \$41.49; Walgreen Summer Reading Program— \$102.59; Walman - Employee Ap-preciation - \$1.375.63; Walman -Program Supplies - \$91.68; Walman -Concessions - \$413.85; White Cap Equipment Repairs - \$1.940.99; White Castle - Travel Expense -\$19.40; Williams & Concession & \$4.13.85; White Castle - Travel Expense - \$19.40.99; \$19.40: Williams & Company - Au-dit - \$14,265.00; Xerox - Financial dit - \$14,265.00; Xerox - Financial Services - Copier Lease & Copies - \$1,288.99; Xreme Car Wash - Cat Wash - \$12,78; Yankton County Treasurer - Title - \$10,00; Yankton Development Enterprise - @FY@TID Reimbursement - \$34,874.35; Yankton Janitorial - Janitorial - Supplies - \$766.40; YMC - Pre Employment Physical - \$1.556.00; Yanktor Nurseries - Memorial Park Trees

Roll Call: All members present vot ing "AYE": voting

\$317.96; Yankton Thrive - 2nd Q 23 Sales Tax Reim - \$7,012 22; Yank

Sucs Fax Reim - \$7,012.22; Yani ton Transit - Special Appropriation \$22,500.00; Yankton Wittlelson Concealed Laub - \$120.23; Zayn Schramm - Lifeguard Class Refund \$106.50

Salaries by Department: August

dministration \$58,028.20: Finance Administration 508,020.20. Finance \$38,092.74; Community Development \$30.162.81; Police/Dispatch \$197,741.43; Fire \$15,049.46; Engi-\$197,741.43; Fire \$15,049.46; Enginering I of St. Chizzon \$51936.03; Streets \$57,547.97; Show & Ice \$0.00; Traffic Control \$4,703.33; Library \$36,552.00; Parks / SAC \$102,475.64; Haether Aquatics Cener \$114,178.07; Marne Creek \$9,690.59; Water \$47,101.78; Wastewater \$46,61.1.22; Cemetery \$7,256.04; Solid Waste \$32,150.54; Landfill / Recycle \$25,520.48; Central Garage \$8,923.16

Personnel Changes: New Hires: Po Personnel Channes: New runes: ru-lice Depaitment Cameron Voigt, Police Officer, \$2,242.46 biweekly; Julie Koller, Crossing Guard, \$15.00/hr. Library, Savanna Wat-son, Library Assistant, \$14.00/hr. Ware Channes: Environmental Ser-vices: Greg Gusso, Wastewater vices: Greg Gusso, Wastewater Supervisor. \$2,892.80 to \$2,966 16 biweekly

Lisa 'Yardley. Position Changes: Lisa 'Yardley Deputy Finance Officer to Interior Finance Officer, \$3,269.69 to \$4,038.46 biweekly

Mayor Moser read two proclamations regarding: 1. Direct Support Professionals Week; and 2. Wel-

City Manager Leon submitted a written report giving an update on community projects and items of in-

Action 23-239 Moved by Commussioner Beason, Moved by Commissioner Betson, seconded by Commissioner Webber, to approve the following consent

1. Work Sessing Setting date of September 25, 2023 at 6:00 PM in Room #114 of the Career Manufacturing Technical Edu-cation Academy for the next work session of the Yankton City Com-

2. Establishing public hearing for sale of alcoholic beverages.
Establish September 25, 2023 as the date for the public hearing on the request for a Special Events Malt Bevrage (on-sale) Retailers License for I day, October 20, 2023 from Yankton Area Arts, (Rose Hauger, Executive Director), 508 Douglas Avenue. Yankton, SD at The Meridian Venue, 101 E 3rd Street, Yankton,

3. Establishing public hearing for sale of alcoholic beverages Establish September 25, 2023 as the date for the public hearing on the re-

date for the public bearing on the re-quest for a Special Events Retail (on-sile) Liquoi License for 1 day, November 4, 2023 from Surpes, Inc. db/a Mojos 3rd Street, 106 E 3rd Sueet, Yankton, SD at The Meridian Venue, 101 E 3rd Street, Yankton, SD

Legal and Public 2010 Notices

Drive Yankton South Dakota Drive, Yankton, South Dakota.

7. Translent Merchant Lleense
Considetation of Memorandum #23175 recommending approval of the application from
Backyard Butchers to sell USDA in-

spected frozen and prepackaged steaks via a freezer truck in the parking lot of Tractor Supply, 2908 Broadway Avenue, Yankton, South Dakota from September 15 through October 15, 2023

Roll Call: All members present vot-ing "AYE"; voting "NAY"; "NONE" Motion adopted.

Action 23-236

This was the time and place for the second reading and public hearing for Ordinance No. #1074 AN ORDI-MANCE APPROPRIATING
MONIES FOR DEFRAYING THE
NECESSARY EXPENSES AND MONIES FOR DEFRATING THE NECESSARY EXPENSES AND LIABILITIES OF THE CITY OF YANKTON, SOUTH DAKOTA FOR THE FISCAL YEAR BEGIN. NING JANUARY 1, 2024 AND ENDING DECEMBER 31, 2024, AND PROVIDING FOR THE LEVY OF THE ANNUAL TAX FOR ALL FUNDS CREATED BY THE ORDINANCE WITHIN SAID CITY. No one was present to speak for or against the adoption of the or-

dinance, Moved by Commissioner Brunick. seconded by Commissioner Webber to adopt Ordinance No. # 1074,

Roll Call. All members present vot-ing "AYE"; voting "NAY": "NONE" Mntion adopted

Action 23-236
Moved by Commissioner Webber, seconded by Commissioner Miner to approve Resolution #23-48

RESOLUTION #23-48

WHEREAS. a proposed unnual budget for the fiscal year commenc-ing January 1, 2024, has been pre-pared by the City Manager; and,

WHEREAS, the City Commission has examined, studied, and reviewed said proposed annual budget; and,

WHEREAS, the City Commission WHEREAS, the City Commission has after due consideration and de liberation, made such amendment and adjustments in the proposed at nual budget as they consider necessary, desirable, or expedient.

NOW. THEREFORE, BE IT RE-SO'LVED by the City Commission of Yankson, South Dakota, that: I. The proposed annual budget at-teched beseto and made a part hereof is approved and effective January 1.

2. The City Manager is authorized to record all inter-fund transfers as contained in said approved annual budget.

3. The City Marager is authorize and directed to implement and to ad minister, within the budgetary fund ing limits and within adopted City policy and relevant State and City and regulations, said annua

Roll Call: All members present voting "AYE": voting "NAY"

Action 23-237.

Moved by Commissioner Hunhoff, and seconded by Commissioner Johnson, to have any City land sales transactions that are incentivized, require two commission meetings, with a first and sec ond reading. After some Commission discussion, and critizen coruments from Jun Means. Commissioner Hunhoff moved to amend his motion to read any City land sales transactions. any City land sales transactions, would require two meetings with a first and second reading. Commissioner Johnson seconded the amended motion. Citzen comments were received from Matt Evans. Ron Kraft. Dan Specht. Nancy Wenande and Judy Vanderhule. After Commission discussion, the amendment was vacted on. any City land sales transactions was votedon.

Roll Call. Members present voting "AYE". Commissioner Brunick and Commissioner Hunhoff; voting "NAY". Commissioners Benson, Johnson, Miner, Schramm, Vil-lanueva, Webber and Moser. Amendment fails

Then the original motion was voted on

R.oll Call: Members present voting "AYE": Compussioner Hunhoff; Voting "NAY" Commissioners

Legal and Public Notices

dith Grees Jim Means Lynn Peter Nancy Wenaude

Roll Call: Members present voting "AYE": Commissioner Illushoff; Voting "NAY": Commissioners Benson, Brunick, Johnson, Miner, Schramm, Villanueva, Webber and Mouon fails

Action 23-238.

This was the time and the place for the public hearing on the an application for a New Retail (on-off sale) Malt Beverage License for July 1, 2023 to June 30, 2024 from Event Central (Matt Evans, Owner), 2101 Broadway Ave. Yankton, S.D.

The above application is in co The shove application is in compliance with the City Code of Ordi-tances, as checked by the Depart-ment of Finance. A Police check on the applicant revealed no felony convictions or wants. The applicant is in compliance with all building and lire codes, (Memorandum 23-124). No en use research to a peak-174). No one was present to speak for or against the application.
Moved by Commissioner Schrarun, seconded by Commissioner Benson

Roll Call: All members present voing "AYE": voting "NAY"
"NONE"
Motion adopted.

Action 23-239

Action 23-239
After an informal presentation and review by Graham Forbes, an auditor with Williams & Co., P.C., of the tor with Williams & Co., P.C., of the 2021 City of Yankton Comprehea-sive Annual Financial Reports (CAFR), it was moved by Commis-sioner Johnson, seconded by Com-missioner Webber, to approve City of Yankton Comprehension April of Yankton Comprehensive Annua Finuncial Reports.

Roll Call: All members present voting "AYE"; voting "NAY" Motion adopted.

Action 23-240 Moved by Commissioner Johnson, seconded by Commissioner Webber to approve Resolution #23-54. (Memogandum #23-172)

Memorandum #23-172)

RESOLUTION #24-54

RESOLUTION FOR APPROVAL
OF INCREASE IN VOLUNTEER
PREFIGHTER CALL PAY
STIPEND RETROACTIVE TO
JANUARY, 2023

WHEREAS, the Yankton Volunteer
Fire Department continues to provide fire protection to the citizens of
Yankton and the Surrounding areas,
and

WHEREAS, the community desir to maintain a strong volunteer tra-

WHEREAS, the Yankton Volunteer Fire Department retains a strong vol-unteer force despite declining volun-teerism outside of our community,

WHEREAS, recruitment and reten WHEREAS, occutiment and reten-tion are a major contributor to vol-unteer organization success, and WHEREAS, one way to recruit and retain volunteers is to provide a nominal stipend as a relimbursement for wear and tear on vehicles and personal items during response, and WIEDEAS, the Earl Jahre Stop. WHEREAS, the Fair Labor Stan-dards Act allows for a nominal fee to be paid to volunteer firefighters without placing their status as vol-

without placing their status as vol-unteers in jeopardy, and WHEREAS, an increase in Volun-teer Crill Pay Stipend necossitates a transfer of disarribution from the Vol-unteer Firefighters Association to the City for administrative purposes. NOW THEREFORE BE IT RE-SOLVED by the Board of City Commissioners of the City of Yark-Commissioners of the City of Yank ton, SD that the Volunteer Firefight er Call Pay Stipend increase to \$30 per call and drill retroactive to Jan-

wany 1, 2023.

Roll Call: voting "AYE"; Commissioners Benson, Miner, and Schramm, voting "NAY"; "NONE" Abstain; Commissioners Villanueva, Webber, and Schramm Moner. and Mayor Moser. Motion adopted.

Action 23-241 Moved by Commissioner Brunick, seconded by Commissioner Benson, to approve Memorandum #23-173 which authorizes the sub-lease of Chan Gurney Airport Hangar #15.

Roll Call: All members present votng "AYE": voting Motion adopted.

Action 23-242 Moved by Commissioner Villanueva, seconded by Commissioner Benson, to adjourn the meeting of September 11, 2023 at 10:47 p.m.

Legal and Public

OF ORDINANCES IN CONFLICT

2010

Notice is hereby given that Ordi-nance No. 23-7.N-04 establishing permanent zoning regulations for Yankton County, South Dakota, Applicant is requesting to rezone a property from Article 12 Rural Transitional District (RT) to Article II Lakeside Commercial District (LC); Said property is described as:

Said property is described as:
Jackman Tract A, in the South Half
of the Northwest Quarter
(S1/2NW II/4) Section 16. Township
93 North, Range 56 Wess of the 5th
P.M., Yanktoo County, S.D., as per
plat recorded in Book S19, Page
382, less highways and roads

Yankton County is adopting this or-Yankton County is adopting this or-dinance and map in order to protect the public health, safety, and general welfare. This ordinance was duly adopted by the County Commission on the 19th day of September, 2023, and will become effective on the afford of the county County of the afford of the county County of the county of the polynomial of the county of the coun

First Reading: September 5, 20/23

Second Reading: September 19, 2023

Publication Date: September 22, 2023 (First Notice of Adoption)

Effective Date: October 19, 2023 (20 days after 2nd Notice of Adontion)

Dated this 19th day of September

Don Kettering, Yaakton County Commission Chair

Patry Hojem, Yankton County Audi-

Published once at the total approxi-mate cost of \$23.36 and can be viewed face of charge at www,sd-publicanotices.com

NOTICE OF ADOPTION

ORDENANCE NO. 23-ZN-05 ES-**TABLISHING** PERMANENT ZONING REGULATIONS FOR YANKTON COUNTY SOUTH DAKOTA, PROVIDING FOR THE DAKOTA, PROVIDING FOR THE ADMINISTRATION, ENFORCE-MENT, AND AMENDMENTS THEREOF: AND REPEALING ALL ORDINANCES OR PARTS OF ORDINANCES IN CONFLICT THEREWITH.

Notice is hereby given that Ordinance No. 23-2N-05 establishing pertuancal zoning regulations for Yankton County, South Dakota. Applicant is requesting to rezone a property from Article 12 Rural Transitional District (RT) to Article 7 Moderate Density Residential Dis-trict (MD): Said property is de

scribed as:
The West 23 Rods, South 14 Rods,
in the Southwest Quarter (SW1/4)
excluding Lot H-2, in Section 18.
Township 94 North, Range 55 West
of the 5th P.M., Yankton County, South Dakota.

Yankton Coumy is adopting this or-dinance and map in order to protect the public health, safety, and general welfare. This ordinance was duly adopted by the County Commission on the 19th day of September, 2023, and will become effective on the 19th day of October, 2023.

First Reading: September 5, 2023

Second Reading

Publication Date: September 22, 2023 (First Notice of Adoption)

Effective Date: October 19, 2023 (20 days after 2nd Notice of Adop

ed this 19th day of September, 2023 Don Kettering, Yankton County Commission Chair

ATTEST

Pany Hojem, Yankton County Audi-

Published once at the total approxi-mate cost of \$23.36 and can be viewed free of charge at www.sd-

Legal and Public Notices

hearing will be held before the Yankton County Board of Adjust-ment. Yankton County, South Dako-ta, at 6:35 P.M. on the 3rd day of October, 2023 at the Yankton County Government Center, Commis-sioners Chambers, 321 West Third St., Yankton, South Dakota, Applicant is requesting a Conditional Use Permit to co-locate a new wireless Permit to co-locate a new wireless carrier on an existing tower in an Agricultural District per Article 25 Section 2503. Said property is legally described as the West table (Wirz) of the Southwest Quarter (SWI/4) excepting Parcel A and the North L'50 feet of the South 776.5 feet of the West 370,5 feet and Tract 2 Lucas Addition in the Southwest Quarter. cas Addition in the Southwest Quar-ter (SWIA) of the Southwest Quarter (SWI/4) of the Southwest Quar-er (SWI/4) AND excepting Tinet one (1) Lucus Addition Lot Four (4) in the Southwest Quarter (SWI/4) of the Southwest Quarter (14), All In Section Thirty-one (31), Township Minety-six (96) Notth, Range Fifty-five (55) west of the 5th P.M., Yankton County, Sotth Dakota, E911 address is 29654 US HWY 81, Irene, SD.

Published twice at the total approxi mate cost of \$38,60 and can be viewed fire of charge at www.sd-

Published September 22 & 29,

State of South Dakota County of Yankton

Estate of Arlene Mae Altena. Deceased

TO ALL PERSONS INTERESTED IN THE ESTATE OF ARLENE MAE ALTENA, DECEASED. WHO DIED ON OR ABOUT June 25, 2023;

YOU ARE HEREBY NOTIFIED YOU ARE HEREBY NOTHING that on the 22nd day of August, 2023, an estate for Atlene Mar Alene may as admitted to informal probate in the above-named Court and that Terry Altena and Timothy Altena were appointed Personal Representatives of the estate. Notice is here-business that the restoral indebed to by given that all persons indebted to the estate are requested to make immediate payment to the undersigned, and creditors having claims against the estate shall life them with the the estate shall like them with the Clerk of the above-named Circuit Court, as provided by law, duly au-thenticated, and unless so filed with-in four months from the date of the first publication of this notice (un-less otherwise allowed or paid), then such claim is thereafter forever

Dated this 18th day of September, 2023.

/y Terry Altena Teny Ahena. Personal Representative

(4 Timothy Altena Timothy Altena, Personal Representative

Bauerly & Langel, P.L.C. 1288 Lincoln St. SW. P.O. Box 336 Le Mars, IA 51031 ATTORNEY FOR THE ESTATE

Date of Second Publication: 29a day of September, 2023.

Date of Third Publication: 6ª day of October, 2023.

Published three times at the total ap-proximate cost of \$59.91 and can be viewed free of charge at www.sd-

Published September 22 & 29, October 6, 2023,

The University of South Dakota will The University of South Dakota will be having their Surplus Sale out at the Quouset on Highway 50 here in Vermillion by the Vucurevice Children's Center, just Notto of the Dome, on October 13th starting at 9 AM, until 3 PM that day, It is a cash collected the Company of the C only sale. If you have any questions, please contact Raleigh Tialut at Raleigh. Tialut@usd.cdu, or call at 605-658-3634

Published three times at the total ap-proximate cost of \$15.81 and can be viewed free of charge at www.sd-publicnotices.com

Published September 22 & 29, & October 6, 2023.

following voting Aye: all. Motion carried. 3-0 Action No. 2024-131 conflict of interest wavers were

Legal and Public

Notices

Action No. 2024-132 No indirect conflict of interest waivers were presented.

Action No. 2024-133

Acuon No. 2024-134 Moved b) Steroquist to approve Items A-J of the consent agenda as follows:

A. Information/Reports

8 RESOLVED that the School Board approve the eash balances of August 31, 2022, as follows: Gener-al Fund 58,379,416-9; Capital Out-lay 55,998,858.91; Special Educa-tion \$1,397,549,82; Impact Aid \$61,643,65 tion \$1,397.549.82; Impact Aid \$60,643.26; Capital Projects \$25,400.991.92 School Food Serrice \$1,489,0.57.90; Concessions vice \$1,489,057,90; Concessions \$127,986.59; Solf-Insurance Fund \$4,634.059.76; Petty Cash \$175,00 and apprive fund revenues of August 2023 as follows: General Fund: Interest Earned \$37,676.38; Admissions Pupil Activities \$7,82.00; Activity Ticket Sales \$1,571.00; Student Eest \$500.00; Berul of School of dent Fees (\$90.00); Rental of School Facilities \$ 308.00; Contracted Rentals, \$1467.50; Contributions & Donations \$1 200,00; Refund of Pai or Years Expenses \$2,545.00; Other Revenue \$1,794.46; Other Revenue Revenue \$1,794.46; Other Revenue (Lin-coln) \$100.00; Revenue (Lin-coln) \$100.00; Revenue from Shared Operations \$53,603.25 State Aid \$1,013.833.00; Fund Tond; \$1,139.803.59. Capital Outlay; Penalties and loterest on Taxes, \$6,723.59. Interest Facused \$6,723.58: Interesst Farned \$26.973.63; Advertising Sponsor-\$26.973.63; Advertising Spomsoriships \$57.750.00; Fund Toxial \$57.450.00; Fund Toxial \$91.445.21. Special Education: Interest Earned \$6,283.56; Refund of Prior Years Expenses \$476.00; State Aid Exceptional Children \$159.0564.00; Fund Toxial \$157.323.56. Impact Aid Fund: Interest Earned \$272.66; School Food: Interest Earned \$72.66; School Food: Interest Earned \$6,482.50; Meal Sales to Pupils \$99.802.04; Adult Meal Sales \$1,474.90; Ala Catte Sales \$678.20; Refund of Prior Years Expenses \$444.00; NSI.P Foderal Reimbursemen \$26,483.00. Concessions Interest Earned \$575.45; Concession Sales; Concessions Con Concessions Interest Earn \$575.45; Concession Sal \$13,799.14; Self-Insurance Fu Interest Earned \$20,820.58; Self-surance Premiums \$268,807. Other Local Revenue \$14,922 Sales Trust and Agency receipts and expenditures as follows: Beginning Balance 8/1/23 \$487,476.35, Re-Balance 8/1/23 and 1/470.32, ceipts \$53,428.20. Expenditures (\$47.416.12), Receivables \$0. Investments \$7,336.00, Ending Balance \$7,360.00 and \$2.00.000 and \$2.000 a see 8/31/23 \$500.824.43

C. And that the following claims against the District for September 2023 are approved and warrants issued in favor of such claims,

General Fund:

A&B Business Equipment, Duplica-tor, \$166.07; Access Elevator & Lifts, Annual Safety Test, \$753.00; Ace Hardware, Supplies, \$887.60; Ace Hardware, Supplies, \$887.60:
AGAP. Supplies/Services,
\$3,733.27; Assoc School Boards of
\$D. Joint Conf. \$3,110.00: AT&T
Mobility. Cell Phones. \$28.76: Auto
Zotte. Supplies/Parts. \$594.97; Autonatic Building Controls,
Relays/Fire Alarm, \$61.60: Belgum,
Texas. Perind/Stimplies. \$100.84: Tessa, Remb/Supplies, \$100.84; Beste, Tiffany, Officiating/VB, \$160.00; Bomgaars, S \$433.69; Brandon Valley \$100.001 Borngaars, Supplies, \$433.659; Brandon Valley School District, Large Schools Group Dues, \$2,076.50; Building Spriish(ker, Fare Sprinkler Inspection, \$277.00.1 C&B Operations. Supplies, \$66.97; CDWG Government, MPS 6/22/23, 762/22/33, \$183.47; Christensen Radiator & Repair, RadiatorTractor, 72/22/33, \$183.47; Christensen Rama, ReimbVDL Exam, \$30.00; City of Yankton, Wood/Tree Limbs, \$64.22; City of Yankton, Water & Sewer Charges, \$15.837.02; Clarlss Rental, Lift Rental, \$180.00; Coyle III, Robert, ReimbVFirst Aid Course, \$255.00; Crescent Electric Supply, Supplies, \$75.32; Dakota Fluid Power, Lift Inspection, \$797.50. Power, Lift Inspection, \$797.50; Dakota Sports, Golf Invite Medals, \$247.50; Davison, Lukas, Reimb/Mileage, \$81.60; Diede, Haleigh, Reimb/First Aid, \$35.00; Haleigh, Reimb/First Aid, \$35.00;
Duchscher, Melanie, Officiating/VB, \$240.00; Dworsock,
Todd. Reimb/Mileage & Meal,
\$107.84; Echo Group, Suppliex,
\$336.62; Erickson, Rich, Officiatga/FB, \$60.00; Farmers Pride,
Propane Delivery, \$9,375.09; Fejfar
Plumbing & Heating, Repair Leak,
\$1,595.93; Frist Chiropractic Cen-

Services - Copier Lease & Copies -\$1,288,99; Xtreme Car Wash - Car Wash - \$12.78; Yankton County Treasurer - Title - \$10.00; Yankton Development Enterprise - @FY@ TID Reimbursement - \$34,874.35; Yankton Janitorial - Janitorial Sup-plies - \$766.40; YMC - Pre Employnent Physical - \$1,556.00; Yankton Nurseries - Memorial Park Trees -Nurseries - Memorial Park Trees -\$317.96; Yankton Thrive - 2nd Q 23 Sales Tax Reim - \$7.012.22; Yank-ton Transit - Special Appropriation -\$22,500.00; Yankton Winnelson -Concealed Latch - \$120.23; Zayne Schramm - Lifeguard Class Refund -\$106.50. \$106.50

Roll Call: All members present voting "AYE"; voting "NAY"; "NONE". Motion adopted.

Salarles by Department: August

Administration \$58,028.20, Finance \$38,092.74: Community Develop-ment \$30,162.81; Police/Dispatch \$197,741.43; Fire \$15,049.46; Engi-\$197,741.43; Fire \$15,049.46; Enginering / 5; Cilizers \$51,936.03; Streets \$57,547.97; Snow & Ice \$0.00; Traffic Control \$4,703.33; Library \$36,552.00; Patts / \$AC \$102,475.64; Huether Aquatics Cener \$114,178.07; Mame Creek \$9,690.59; Water \$47,101.78; Wastewater \$46,611.22; Cemetery \$7,256.04; Solid Waste \$32,150.54; Landfül / Engold \$2,150.54; Landfill / Recycle \$25,520.48; Cen-tral Garage \$8,923.16

Personnel Changer New Hires. Po-lice Department: Cameron Voigt, Police Officer, \$2,242.46 biweekly Julie Koller, Crossing Guard \$15.00/hr. Library: Savanna Wat son, Library Assistant, \$14.00/hr, Wave Changes: Environmental Services: Greg Gusso, Wastewater Plant Supervisor, \$2,892.80 to

\$2,966.16 biweekly.

Position Changes: Lisa Yardley,
Deputy Finance Officer to Interim Finance Officer, \$3,269.69 \$4.038.46 biweekly,

Mayor Moser read two proclama-tions regarding: I. Direct Support Professionals Week; and 2. Wel-coming Week.

City Manager Leou submitted a writen report giving an update on community projects and items of in-

Action 23-236
Moved by Commissioner Benson, seconded by Commissioner Webber, to approve the following consent agenda items:

1. Work Session
Setting date of September 25, 2023
at 6:00 PM in Room #114 of the Career Manufacturing Technical Edu-cation Academy for the next work session of the Yankton City Com-

mission

2. Establishten public hearing for sale of alcoholic beverages

Establish September 25, 2023 as that for the public hearing on the request for a Special Events Malt Beverage (on-sale) Retailers License for I day, October 20, 2023 from Yankton Area Arts, (Rose Hauger, Execu-tive Director), 508 Douglas Avenue. Yankton, SD at The Meridian Venue, 101 E 3rd Street, Yankton,

3. Establishing public bearing for

sale of alcoholic beverages
Establish September 25, 2023 as the
date for the public hearing on the request for a Special Events Retail (on-sale) Liquor License for 1 day. November 4, 2023 from Stripes, Inc. d/b/a Mojos 3rd Street, 106 E 3rd Street, Yankton, SD at The Meridian Venue, 101 E 3rd Street, Yankton,

. Establishing public hearing for

4. Ectablishing public hearing for sale of alcoholic beverages Establish September 25, 2023 as the date for the public heating on the re-quest for a Special Events Retail (on-sale) Liquor License for 1 day December 1, 2023 from Stripes, loc. dfu/a Mojos 3rd Street, 106 E 3rd Street, Yankton, SD at The Metidian Venue, 101 E 3rd Straet, Yankton, SD

5. Establishing public hearing for

5. Establishing public hearing for sale of alcoholic bevernage. Establish September 25, 2023 as the date for the public hearing on the request for a Special Events Mail Beverage (on-sale) Reinifers License and a Special (on-sale) Wine Retailers License for I day, October 6, 2023 from The Center (Kriss Thury, Exacutive Director), '900 Whiting Drive, Yankton, South Dakota 6, Establishing public hearing for

6. Establishing public hearing for

6. Establish of public hearing for sale of alcoholic

Establish September 25, 2023 as the date for the public hearing on the request for a Special Events Mall Beverage (on-sale) Retailers License and a Special (on-sale) Wine Retailers License for I day December 31. ers License for 1 day, December 31, 2023 from The Center (Kriss Thary, Executive Director), 900 Whiting

NING JANUARY 1, 2024 AND ENDING DECEMBER 31, 2024, AND PROVIDING FOR THE LEVY OF THE ANNUAL TAX FOR ALL FUNDS CREATED BY THE ORDINANCE WITHIN SAID CITY, No one was present to speak for or against the adoption of the ordinance.

Moved by Commissioner Brunick, seconded by Commissioner Webber to adopt Ordinance No. # 1074.

Roll Call: All members present vot-ing "AYE": voting "NAY": "NONE". Motion adopted.

Action 23-236
Moved by Commissioner Webber, seconded by Commissioner Miner to

approve Resolution #23-48 RESOLUTION #23-48

WHEREAS, a proposed annual budget for the fiscal year commencing January 1, 2024, has been prepared by the City Manager; and,

WHEREAS, the City Commission has examined, studied, and reviewed said proposed annual budget; and,

WHEREAS, the City Commission has after due consideration and deliberation, made such amendments and adjustments in the proposed annual budget as they consider sucessary, desirable, or expedient.

NOW, THEREFORE, BE IT RE-SOLVED by the City Commission of Yankton, South Dakota, that: tached hereto and made a part hereof is approved and effective January 1, 2024 1. The proposed annual budget an-

2. The City Manager is authorized to record all inter-fund transfers as contained in said approved annual budget.

3. The City Manager is aurhorized and directed to implement and to ad-minister, within the budgetary funding limits and within adopted City policie and relevant State and City laws and regulations, said annual

ing "AYE"; voting "NONE". Roll Call. All members prese Motion adopted,

Action 23-237
Moved by Commissioner Hunhoff, and seconded by Commissioner Johnson, to have any City land sales transactions dat are incentivized, require two commission meetings, with a first and second reading. After some Commission discussion, and citizen comments from Jim Means, Commission discussion and entire the property of th moved to a mend his motion to read any City land sales transactions would require two meetings with a first and second reading. Commissioner Johnson seconded the amended motion. Citizen comments were received from Matt Ewans. Ron Kraft, Dan Specht, Nancy Wenande and Judy Vander hule. After Commission discussion, the amendment was votedon.

Roll Call: Members present voting "AYE": Commissioner Bruoick and Commissioner Hunhoff: voting "NAY": Commissioners Benson, Johnson, Miner, Schramm, Vil-lanueva, Webber and Moser.

Then the original motion was voted

Roll Call: Members present voting "AYE": Coratuissioner Hunhoff,
Voting "NAY": Commussioners
Benson, Bruniek, Johnson, Miner,
Schramp, Villanueva, Webber and

Commissioner Hunhoff then move that any City owned land sales shall be appraised for nurket value before selling. Commissionet Johnson seconded the motion, Citizen comm were received from Matt Evans, Charlie Gross and Nancy Wenande, After Commission discussion, roll call was taken.

It Call; Members present voting "AYE": Commissioner Hunhoff; Voting "NAY": Commissioners Benson, Brunck Johason, Miner, Schramm, Villanueva, Webber and

Then Commissioner Humhoff moved that before entering into incentivized transactions, City officials hvized transactions, City officials will complete a beckground check of the Buyers. Commissioner Johnson seconded the motion, City Attorney Ross Den Herder officied some legal concurns and opinions. Citizens commenting included Juis in compliance with all building is in compliance with all building and fire codes, (Memorandum 23-174). No one was pieseni to speak for or against the application. Moved by Commissioner Schremm, seconded by Commissioner Benson

Roll Call: All members present voting "AYE"; voting "NAY": "NONE",

Motion adopted. Action 23-236

Action 23-236
After an informal presentation and review by Graham Forbes, an auditor with Williams & Co., P.C., of the 2021 City of Yankton Comprehensive Annual Financial Reports (CAFR), it was moved by Commissioner Johnson, seconded by Commissioner Webber, to approve City Yankton Comprehensive Annual Financial Reports (CAFR), it was moved by Commissioner Webber, to approve City Of Yankton Comprehensive Annual of Yaukton Comprehensive Annual Financial Reports.

Roll Call: All members present ing "AYE"; voting "No "NONE",

Action 23-240
Moved by Commissioner Johnson, seconded by Commissioner Webber to approve Resolution #23-54. randum #23-172)

(Memorandum #23-172)

RESOLUTION #23-54

RESOLUTION FOR APPROVAL
OF INCREASE IN VOLUNTEER
FIREFIGHTER CALL PAY
STIPEND RETROACTIVE TO
JANUARY J. 2023
WHEREAS, the Yankton Volunteer
Fire Department continues to protide fire protection to the citizens of
Yankton and the surrounding areas,
and

and WHEREAS, the community desires to maintain a strong volunteer tradi-

WHEREAS, the Yankton Volunteer Fite Department retains a strong vol-unteer force despite declining volun-teerism outside of our community, WHEREAS, recruitment and reten

WHEREAS, recovilment and reten-tion are a major contributor to vol-unier organization success, and WHEREAS, one way to recruit and reasin volunteers is to provide a nominal stipend as a reimbursement for wear and tear on vehicles and personal items during response, and WHEREAS, the Fair Labor Stan-WHEREAS, the Fair Labor Stan-dards Act allows for a nominal fee to be paid to volunteer firefighters

no be paid to volunteer firefighters without placing their samus as volunteers in jeopardy, and WHEREAS. an increase in Volunteer Call Pay Stipera Increases in transfer of distribution from the Volunteer Furefighters Association to the City for administrative purposes, NOW THEREFORE BE IT RESOLVED by the Board of City Commissioners of the City of Yark-oas, SD that the Volunteer Firefight-oas, SD that the Volunteer Firefightton, SD that the Volunteer Firefighter Call Pay Stipend increase to \$30 per call and duill retroactive to Jan-

per call and dirill retroactive to Jan-uary 1, 2023.

Roll Call: voting "AYE"; Commis-sioners Benson, Brunick, Huthoff, Johnson, Miner, and Schramm vot-ing "NAY": "NONE", Abstain: Commissioners Villanueva, Webber, and Mayor Moser, Mouon adopted

Action 23-241

Moved by Commissioner Brunick,
Rescon.

seconded by Commissioner Benson, to approve Memorandum #23-173 which authorizes the sub-lease of Chan Gurney Airport Hangar #15.

Roll Call: All members present voting "AYE"; voting Motion adopted

Action 23-242 Moved by Commissioner Villanue-va, seconded by Commissioner Ben-son, to adjoint the meeting of September 11, 2023 at 10:47 p.m.

Roll Call: All members presen ing "AYE"; voting Monon adopted.

Stephanie Moses Mayor

Al Viereck Finance Officer

Published once at the total approxiviewed free of charge at www.sd-publicaotices.com

Published on September 22, 2023

NOTICE OF ADOPTION

ORDINANCE NO. 23-ZN-04 ES-TABLISHING PERMANERA ZONING REGULATIONS FOR YANKTON COUNTY SOUTH DAKOTA, PROVIDING FOR THE ADMINISTRATION, ENFORCE-YANKTON COUNTY SOUTH Containing 19,375 SQF1, (299
DAKOTA, PROVIDING FOR THE Acres) More or less
ADMINISTRATION, ENFORCEMENT, AND AMENDMENTS
NOTICE OF PUBLIC HEARING
ALL ORDINANCES OR PARTS
Notice is hereby given that a public
Board Meeting as presented with the

Fits I Reading: September 5, 2023

Second Readin

Publication Date, September 22, 2023

(First Notice of Adoption)

Effective Date; October 19, 2023 (20 days after 2nd Notice of Adop-

Dated this 19th day of September 2023.

Don Kettering, Yankton County Commission Chair

ATTEST:

Patty Hojem, Yankton County Audi-

Published once at the total approxi-mate cost of \$23.36 and can be viewed free of charge at www.sdpublic notices.com

Published Seplember 22, 2023.

NOTICE OF ADOPTION

ORDINANCE NO. 23-ZN-05 ES-TABLISHING PERMANENT ZONING REGULATIONS FOR YANKTON COUNTY SOUTH DAK OTA PROVIDING FOR THE DAKOTA, PROVIDING FOR THE ADMINISTRATION, ENFORCE-MENI. AND AMENDMENTS THEREOF: AND REPEALING ALL ORDINANCES OR PARTS OF ORDINANCES IN CONFLICT THEREUTEN THEREWITH.

Notice is hereby given that Ordinance No. 23-ZN-0.5 establishing nance No. 23-2/N/D establishing permanent zoning regulations for Yankino County, South Dakota. Applicant is requesting to rezone a property from Article 12 Rural Transitional District (RT) to Article 7 Moderate Density Residential District (MD): Said property is described as:

that (MI): Sand property is described as:
The West 23 Rods, South 14 Rods, in the Southwest Quarter (SWIA) excluding Lot H-2, in Section 18, Township 94 North, Range 55 West of the 5th P.M., Yankton County, South Dakota

Yankton County is adopting this or-dinance and map in order to protect the public health, safety, and general welfare. This ordinance was duly adopted by the County Commission on the 19th day of September, 2023, and will become effective on the and will become effective on the 19th day of October, 2023.

First Reading: September 5, 2023

Second Reading September 19, 2023

Publication Date: September 22, 2023 (First Notice of Adoption)

Effective Date: October 19, 2023 (20 days after 2nd Notice of Adop-

Dated this 19th day of September, 2023.

Don Kettering, Yankton County Commission Chair

ATTEST:

Patty Hojem. Yankton County Audi-

Published once at the total approxi-mate cost of \$23.36 and can be viewed free of charge at www.sdpublicnotices.com

Published September 22, 2023.

NOTICE OF PUBLIC HEARING

Notice is hereby given that a public hearing will be held before the Yankton County Commission, Yankton County South Dakota, at 6:30 P.M. on the 3rd day of October 2023 and 6:30 P.M. on the 17th day of Corbon 2023 and 6:30 P.M. on the 17th day of October, 2023 at the Yankton County Government Center, Com-County Government Center, Commissioners Chambers, 321 West Third St., Yankton, South Dakota, Applicant is requesting to rezone a pared in a Rural Transitional District (RT) to Commercial District (C) per Article 18 Section 1809 and Article 20 Section 2003, Said propenty is legally described as Lot 4 in the NE1/4 of the SE1/4 of Section 24. Township 94 North, Range 56 West of the 5th Principal Meridian, Yankion County, South Dakota. Containing 130,375 SQFI, (2-99 Acres) More or less

E911 address is 296.54 US HWY 81, Irene. SD.

Published swice at the tottal approxi-mate cost of \$38.60 and can be viewed free of charge at www.sdpublicaotices.com

Published September 22 & 29, 2023,

State of South Dakoxa

In Circuit Court First Judicial Circuit

Arlene Mac Altena. Deceased

NOTICE IN PROBATE

TO ALL PERSONS INTERESTED IN THE ESTATE OF ARLENE MAE ALTENA, DECEASED, WHO DIED ON OR ABOUT June 25. 20231

YOU ARE HEREBY NOTIFIED YOU ARE HEREBY NOTIFIED that on the 22nd day of August, 2023, an estate for Arlene Mae Altena was admitted to informal probate in the above-named Court and that Terry Altena and Tumothy Altena were appointed Petstonal Representatives of the estate. Notice is heretatives of the estate. Notice is here-by given that all perrons indebted to the estate are requested to make im-mediate payment to the undersigned, and creditors having claims against the eriate shall file them with the Clerk of the above-named Circuit Court, as provided by law, duly au-thenticated, and unless so filed with-in four months from the date of the first publication of this sortice cur-less otherwise allowed or paid), then such claim is thereafter forever barred barred

Dated this 18th day of September, 2023.

(s/ Terry Altena Teny Altena, Personal Representative

Is Timothy Altena Timothy Altena, Personal Representative

Kimberly S. Kuchel Bauerly & Langel, P.L.C. 1288 Lincoln St. SW, P.O. Box 336 Le Mars, IA 51031 ATTORNEY FOR THE ESTATE

Date of Second Publication: 29th day September, 2023.

Published three times at the total ap-proximate cost of \$59.91 and can be viewed free of charge at www.sd-

Published September 22 & 29,

The University of South Dokota will be having their Surplus Sale out at the Quonset on Highway 50 here in Vermillion by the Vucurevich Children's Center, just North of the Done, on Cotober 13th starting at 9 AM, until 3 PM that day, It is a cash only the Information of the Cotober Informati only sale, if you have any questions, please contact Raleigh Tiahn at Raleigh. Tiahn at Raleigh. Tiahn@usd.adu, or call at 605-658-3634.

Published three times at the total ap-proximate cost of \$15.81 and can be viewed free of charge at www.sd-publicnotices.com

Published September 22 & 29, & October 6, 2023.

YANKTON SCHOOL DISTRICT 63-3 PROCEEDINGS OF REGULAR MEETING OF SCHOOL BOARD

September 11, 2023 The regular meeting of the School Board of Yankton School District 63-3 of Yankton County, South Dakota, was beld in Yankton, South Dakota, on Monday, September 11, 2023 at 5:00 p.m.

The meeting was called to order by Presidem Terry Crandall with the following members present: Sarah Carda, Terry Crandall, and Jill Sternquist and the following members absent: Kathy Greeneway and Jacklyn Mueller,

Moved by Carda and seconded by Sternquist to approve the agenda as presented with the following voting Aye: all. Motion carried 3-0

\$60,643.26: Capital Projects \$25,400,991.92 School Food Service \$1.489,057.90. Concessions \$127,986.59. Self-Insurance Fund \$4,634.059.76. Petry Cash \$175.00 and approve fund revenues of August 2023 as follows: Geoderal Funditions Entries Earned \$37,676.38. Admissions Puril Activities \$7.89.00. Accident Services Services Services Puril Activities \$7.89.00. Accident Services Services Services Puril Services \$1.500.00. \$60.643.26 sions Pupil Activities \$.782.00: Activity Ticket Sales \$1,571.00: Student Fees (\$90.00). Rental of School Facilities \$300.00: Contracted Rentals, \$1467.50: Contributions & Donations \$120.00: Refund of Priery Fees Expenses \$2,545.00: Other Revenue \$1,794.66: Other Revenue (Lincola) \$100.00: sions Pupil Activities \$,782.00; Ac-Fig. 31,013,035.00; Fund town: \$1,139,803.59. Capital Outlay: Penalties and Interest on Taxes, \$6,723,58: Interest Earned \$26,973.63: Advertising Sponsor-ships \$57,750.00; Fund Total; \$26,973.63; Advertising Sponserships \$57,750.00; Fund Total; \$91,445.21. Special Education; Interest Earned \$6,283.56; Refund of Prior Years Expenses \$476.00; State Aid Exceptional Children Aid Exceptional Children \$150,564.00: Fund Total \$157,323.56. Impact Aid Fund: In-terest Earned \$272.66; School Food: terest Earned \$272.66; School Foods Increst Earned \$6,482.50; Meal Sales to Pupils \$99,802.04; Adult Meal Sales \$1,474.90; Alla Cattle Sales \$678.20; Refund of Prior Years Expenses \$444.00; NSLP Federal Retimbursement \$50,433.00, Concessions Interest Earned \$575.45; Concession Sales; \$13,799.14; Self-insurance Fund; Interest Earned \$20,870.58; Self-insurance Fremitims \$50,68,071.19; Other Local Revenue \$14,922.49 Trust and Agency receipies and ex-Trust and Agency receipts and expenditures as follows: Beginning Balance 8/1/2,3 \$487,476.35, Receipts \$53,428.20. Expenditures (\$47,416.12), Receivables \$0, Investments \$7,336.00, Ending Balance 8/31/23 \$500,824.43.

C. And that the following claims against the District for September 2023 are approved and warrants issued in favor of such claims.

General Fund:

General Fund:

A&B Business Equipment, Duplicator, \$166.07; Access Elevator &
Lifts, Annual Safety Test, \$753.00;
Ace Hardware, Supplies, \$887.60;
AGAP, Supplies/Services,
\$3,733.27; Assoc Echoel Boards of
SD, Joint Conf, \$3,110.00; AT &T
Mobility, Cell Phones, \$28.76; Auto
Cone, Supplies/Parts, \$594.97; Automatic Building Controls,
Rehys/Fire Alarms, \$61.60; Belgum,
Tessa, Reimb/Supplies, \$100.84;
\$160.00; Bomgaars, Supplies,
\$100.00; Bomgaars,
\$2,076.50; Building Sprinkler, Fire
Sprinkler Inspection, \$270.00; C&B
Operations. Supplies, \$66.97;
CDWG Government, MPS \$22223\$72273, \$518, \$47; Christense Radistor & Repair, Radiator/Tractor,
\$214.01; Circitaterse Europe, \$250.00. ator & Repair. Radiator/Tractor, \$414.93; Christensen, Emma, Re-imb/DL Exam, \$30.00; City of imb/DL Exam, \$30.00; City of Yankton. Wood/Tue Limbs. \$64.22; City of Yankton. Water & Sewer Charges, \$15,837.02; Clarks Rental, £1ft Rental, \$180.00; Coyle III. Robert, Reimb/Farst Aid Course, \$35,00; Crescent Electric Supply, Supplies, \$75.32; Dakota Fluid Power, Lift Inspection, \$797.50; Dakota Sports, Golf lavite Medala, \$247.50. Dakota Sports, Golf lavite Medala, Laker.

\$247.50; Davison, Lakas, Reimb/Miteage, \$81.60; Diede, Haleigh, Reimb/First Aid, \$35.00; Duchscher,

Duchscher, Melanic, Officiatiog/VB, \$240.00; Dvoracek. Todd, Reimb/Mileage & Meal. \$107.84; Echo Group, Supplies, \$536.62; Etickson, Rich, Officiation of the Company of th ing/FB, \$60.00; Farmers Pride, Propane Delivery, \$9,375.09; Fejfar Plumbing & Heating, Repair Leak, \$1,595.93; First Chiropractic Cen-

\$1,595,93; Flust Chroptractic Cen-ter, DOT Physicals, \$420.00; Fote-man Sales & Service. Repair Parts, \$49.97; Fox, Jerry, Reimb/Meals, \$60.00; Gordon, Chad, Officiating/FB, \$60.00; Hans, Do-minic, Reimb/Meals, \$94.00; Han-Deling, Advantides, Spaller son Briggs Advertising, Supplies, \$1,868.04; Harding Glass, Fure Door, \$384.50; Harris, Katie, Re-

T-Shirts. \$833.00:

Terry, Reimb/First Aid. \$35.00; In-

Terry, Reiamb/First Aid. \$35.00; In-novative Office Solutions, Supplies, \$13,098.64; Interstate All Battery Center, Batteries, \$43.50; Jansseon Gorbage Service, Garbage Service, \$2,801.00; Jensen, Becky, Official-ing/VB, \$120.00; Johnson Controls, Repair Fire Alarm, \$1,195.85; John-son, Bret, Reimb/Mileage, \$172.38; Kaiter Alpat, B. Refrigeration, Stop-

son, Bret, Reimb/Mileage, \$172.35; Kaiser Appl. & Refrigeration, Sup-plies, \$49.98; Kindle, Wayne, Re-imb/Meals & Mileage, \$100.70; Kone, Maintenance, \$1,207.44; KSFY, Advertising, \$275.00; Lane.

Huber.

Invite

Door, \$384.30; Harris, Katie, Re-ionN/Supplies. \$234.62; Heartland Natural Gas, Natural Gas. \$622.92; Heirigs, Mark, Officiating/FB, \$120.00; Holzwarth, Mary. Reimb/Supplies, \$6.87; The Home Depot Pro, Supplies, \$6.89,09; Houdek, Joseph Reimb/Eirst, Aid Houdek, Jordan, Reimb/First Aid Course, \$35.00; House of Brands,

Action No. 2024-129

Yankton County Planning Commission Yankton County Board of Adjustment

Date filed: 7/25/2023

Applicant Yankton Land and Cattle - PLAT			
District type: AG R1-Low R2-Moderate R3-High C-Comm.			
☐LC – Lakeside Commercial ☐ RT-Rural Transitional			
Variance needed: Section 513 (4) – Existing Farmstead/Home Section 515 Section 705			
Section 715 Section 805			
Other 605			
North Side/ Yard lot line: feet or no closer than feet to the lot line. East Side / Yard lot line: feet or no closer than feet to the lot line. South Side / Yard lot line: feet or no closer than feet to the lot line. West Side / Yard lot line feet or no closer than feet to the lot line.			
Accessory Building Size allowed: Proposed building size: Proposed sidewall height: Affects Section:			

NOTE:

Plat of Lot 4 in the NE1/4 of the SE1/4 of Section 24, Township 94 North, Range 56 West of the 5th Principal Meridian, Yankton County, South Dakota. Containing 130,375 SQ.FT. (2.99 Acres) More or less

Planning Commission date: 9/12/2023

Board of Adjustment date: 10/17/2023

Time:

Please Check Plat Type:
☐ Final ☐ Amended ☐ Preliminary ☐ Revision
Development Information
Plat Name: Plat of Lot 4 in the NE1/4 of the
Section No: 24 Township No: 94
Range: 56 Number of Lots/Tracts: 1
Number of Acres: 94.91
How is the property currently being used?rural Transitional
What is the proposed use of the property?
Surveyor/Engineer Information————————————————————————————————————
City: Yankton State: SD Zip 57078 Contact Person: Brett Kennedy Phone: 6056658092
Property Owner Information
Name: Yankton Land and Cattle
City: Yankton State: SD Zip: 57078
Contact person: Brett Kennedy f the property owner is represented by an authorized agent, please provide the ollowing:
Agent's name:
Agents Title:

You must provide the following:		
The Yankton County Zoning Ordinance requires minimum lot		
sizes.		
1.Does this lot/tract conform? Tyes No 2.What is/are the lot size(s) 2.99 acres		
4. If a farmstead, how many acres are surrounding it?		
5. The Yankton County Zoning Ordinance requires a variance	from	
minimum lot sizes. Are you willing to apply for the variance, it	f	
necessary? X Yes No		
6. Is this property to have construction on it? Yes X No		
If yes:		
Name, address and phone number of contractor(s)		
-		
Owner certification		
This is to certify that kyle gross		
the undersigned is/are the sole owner(s) of the property describ	ed	
above on the date of this application, and that I/we have read ar	nd	
understand Section207 of the Yankton county Zoning Ordinand	ce.	
ylein	0075000	
Owner Signature	-	
Owner Signature		
This is to certify that		
acting by and through the undersigned, its duly authorized ager	ıt	
is/are the sole owner(s) of the property described above on the	date	
of this application, and that I have read and understand Section	207	
of the Yankton County Zoning Ordinance.		
Agent Signature	2	
Mark own vi of his		
Planning Office Use Only: Planning Commission Date:		

County Commission Date:

Some plats of subdivisions and additions may require a Perpetual Road Maintenance Agreement prior to consideration.

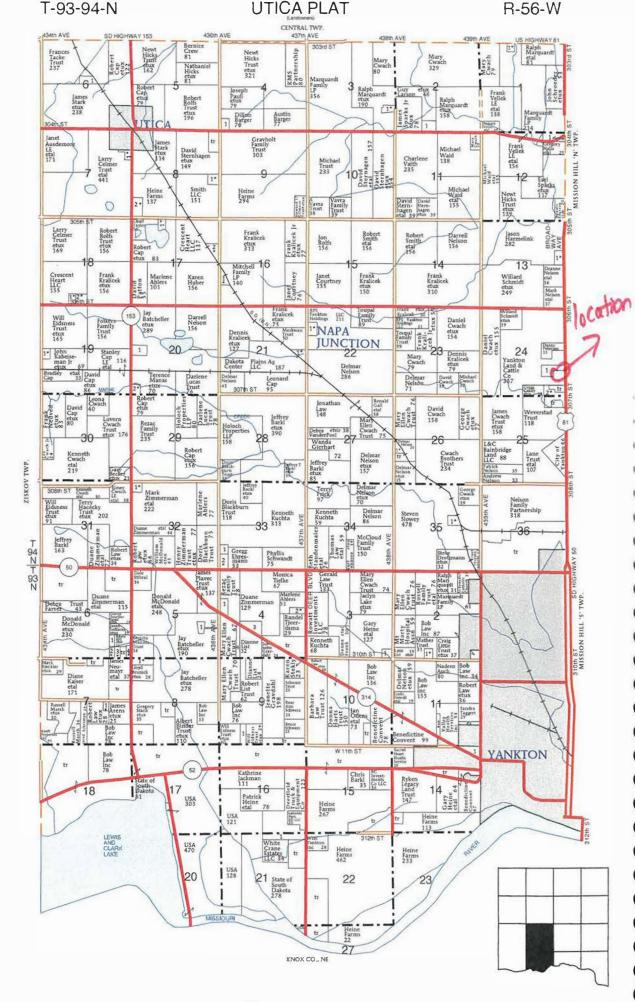
YANKTON COUNTY PLANNING

PLAT APPROVAL CHECKLIST

In order to insure prompt approval of your plat, please follow these steps:

🛛 Plat has been approved by the City of Yankton, if within the ETJ or 3 mile buffer

zon	e?
国 1.	All required signatures notarized (owner(s), surveyor)?
凶 2.	Taxes paid at County Treasures?
☑ 3.	County Treasurer's signature?
☒ 4.	Ownership verified by Director of Equalization and signed?
፟ 5.	Street authority signature (DOT, Highway, Township)?
Ճ 6.	\$100.00 Fee Paid at Zoning Office?
☒ 7.	Plat has been scheduled/approved by the Yankton County Planning Commission?
Ø 8.	County Planning Commission Chair signature?
Q 9.	Plat has been scheduled/approved by the Yankton County Board of County Commissioners?
□ 10.	County Commission Chairs signature?
□ 11.	County Auditor's signature?
□ 12.	Plat has been filed with the Register of Deeds?
	ng Commission date: 09/12/2023 of Adjustment date: 10/17/2023



UTICA TOWNSHIP SECTION 1N 1. Siebrandt, Jacob etux 5

Kralicek, Melissa 11
 SECTION 2S

1. Grate, Leo etux 11

1. Nedved, Mark 7 SECTION 4S 1. Larson, Robert 8

1. Holdahl, Robert etux 5

1. Holtzmann Family Trust

2. Brandt Trust, Merle etal

Zimmerman, Steve 20

4. List Trust, Robert 18

Batcheller, Jay 8
 SECTION 6N

1. Town of Utica 6

Maska, Leann 5
 Olivier, Curtis etux 6

Loecker, Mark etux 5

SECTION 2N

SECTION 3N

SECTION 35

SECTION 4N

11

SECTION 5S

SECTION 6S

Waddell, Edward etux 8

SECTION 24

SECTION 26

SECTION 35

Henry etal 12 SECILON 33

Marquardt, Doug 13
 Keller, Dallas etux 10

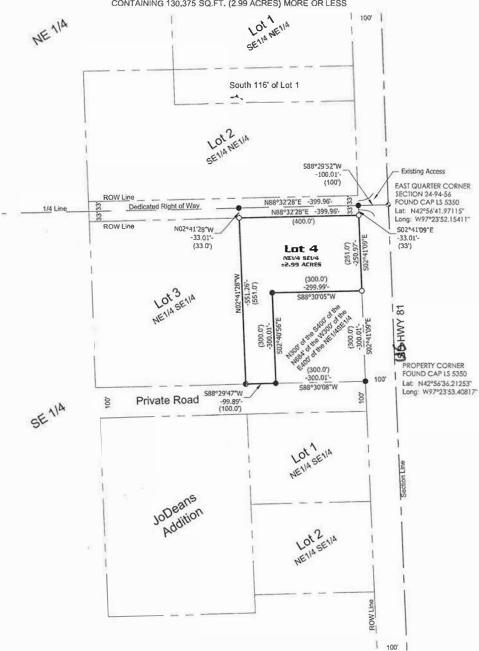
Barnes, David etux 7
 SECTION 32
 Zimmerman Trust,

Delozier, Darrik 6

PLAT OF LOT 4

IN THE NE1/4 OF THE SE1/4 OF SECTION 24, TOWNSHIP 94 NORTH, RANGE 56 WEST OF THE 5TH PRINCIPAL MERIDIAN, YANKTON COUNTY, SOUTH DAKOTA.

CONTAINING 130,375 SQ.FT. (2.99 ACRES) MORE OR LESS





1" = 200"

LEGEND

Set 5/8" x 18" Rebar Stamped "KENNEDY 5350"

- 0 Found 3/4" Pipe
- Found Cap "KENNEDY 5350"
- 3 Section Comer As Noted

(400.0') Record Dimension from deed or plat

This survey was performed without the benefit of a Title Report and does not purport to show easements of record, if any.



OF 3

LOT 4 IN THE NE1/4 OF THE SE1/4 **SECTION 24, 194N, R56W**

YANKTON COUNTY, SOUTH DAKOTA




SURVEYOR'S CERTIFICATE

I, Brett R. Kennedy, a Registered Land Surveyor in the State of South Dakota, do hereby certify that at the request of the owner, and under their direction, did on or prior to March 21, 2023 I have surveyed the NE1/4 of the SE1/4 of Section 24, Township 94 North, Range 56 West of the 5th P.M., Yankton County, South Dakota, with area and dimensions as shown on the plat:

A portion shall hereafter be known and described as LOT 4 IN THE NE1/4 OF THE SE1/4 OF SECTION 24, T94N, R56W OF THE 5TH P.M., YANKTON COUNTY, SOUTH DAKOTA.

I also hereby certify that this plat is to the best of my knowledge and belief, in all respects, a true description of said property.



OWNER'S CERTIFICATE

I, the undersigned, hereby certify that Yankton Land & Cattle Company, a South Dakota Corporation is the absolute and unqualified owner of the land included in this plat being entitled:

LOT 4 IN THE NE1/4 OF THE SE1/4 OF SECTION 24, T94N, R56W OF THE 5TH P.M., YANKTON COUNTY, SOUTH DAKOTA, that the plat has been made at our request and under our direction, for the purpose of defining and describing the property as shown by this plat, that the development of this land shall conform to all existing applicable zoning, subdivision and erosion and sediment control regulations, and I hereby dedicate to the public, for public use forever as such, the right-of-ways and easements, as shown and marked on this plat.

Yankton Land & Cattle Company, a South Dakota Corporation By	In witness whereof I have hereur	nto set my hand thisday of
CORPORATION ACKNOWLEDGEMENT STATE OF	Yankton Land & Cattle Company,	a South Dakota Corporation
CORPORATION ACKNOWLEDGEMENT STATE OF	Ву	_
STATE OF	Title	_
Be it remembered that on thisday of, before me the undersigned, a Notary Public within and for the county and state aforesaid, personally appeared, of Yankton Land & Cattle Company, a South Dakota Corporation, known to me to be the person who is described in and who executed the within and foregoing instrument and certificate and acknowledged to me that he executed the same. My commission expires		CORPORATION ACKNOWLEDGEMENT
Be it remembered that on thisday of, before me the undersigned, a Notary Public within and for the county and state aforesaid, personally appeared, of Yankton Land & Cattle Company, a South Dakota Corporation, known to me to be the person who is described in and who executed the within and foregoing instrument and certificate and acknowledged to me that he executed the same. My commission expires Seal Notary Public, County, South Dakota CERTIFICATE OF STREET AUTHORITY The location of existing access roads abutting or approaches entering the State/County/Township/City Road, is hereby approved. Any changes in the existing coess shall require additional approval. pproved thisday of,		
aforesaid, personally appeared		100
Dakota Corporation, known to me to be the person who is described in and who executed the within and foregoing instrument and certificate and acknowledged to me that he executed the same. My commission expires	Be it remembered that on this_	day of
Any commission expires	aforesaid, personally appeared	, or Yankton Land & Cattle Company, a South
Seal Notary Public, County, South Dakota CERTIFICATE OF STREET AUTHORITY The location of existing access roads abutting or approaches entering the State/County/Township/City Road, is hereby approved. Any changes in the existing access shall require additional approval. pproved thisday of		
Seal Notary Public,County, South Dakota CERTIFICATE OF STREET AUTHORITY The location of existing access roads abutting or approaches entering the State/County/Township/City Road, is hereby approved. Any changes in the existing access shall require additional approval. pproved thisday of	acknowledged to me that he exec	cuted the same.
Seal Notary Public,County, South Dakota CERTIFICATE OF STREET AUTHORITY The location of existing access roads abutting or approaches entering the State/County/Township/City Road, is hereby approved. Any changes in the existing access shall require additional approval. pproved thisday of		
CERTIFICATE OF STREET AUTHORITY The location of existing access roads abutting or approaches entering the State/County/Township/City Road, is hereby approved. Any changes in the existing ccess shall require additional approval. pproved thisday of	My commission expires	
CERTIFICATE OF STREET AUTHORITY The location of existing access roads abutting or approaches entering the State/County/Township/City Road, is hereby approved. Any changes in the existing ccess shall require additional approval. pproved thisday of	NA	
CERTIFICATE OF STREET AUTHORITY The location of existing access roads abutting or approaches entering the State/County/Township/City Road, is hereby approved. Any changes in the existing access shall require additional approval. pproved thisday of		Seal
CERTIFICATE OF STREET AUTHORITY The location of existing access roads abutting or approaches entering the State/County/Township/City Road, is hereby approved. Any changes in the existing ccess shall require additional approval. pproved thisday of		
CERTIFICATE OF STREET AUTHORITY The location of existing access roads abutting or approaches entering the State/County/Township/City Road, is hereby approved. Any changes in the existing ccess shall require additional approval. pproved thisday of	Notary Public.	County, South Dakota
The location of existing access roads abutting or approaches entering the State/County/Township/City Road, is hereby approved. Any changes in the existing ccess shall require additional approval. pproved thisday of		
The location of existing access roads abutting or approaches entering the State/County/Township/City Road, is hereby approved. Any changes in the existing ccess shall require additional approval. pproved thisday of		
pproved thisday of		CERTIFICATE OF STREET AUTHORITY
9.		
State/County/Township/City Road Authority	Approved thisday of	··
State/County/Township/City Road Authority		
State/County/Township/City Road Authority		774
State/County/Township/City Road Authority		
	State/County/Township/City Ro	ad Authority

YANKTON COUNTY, SOUTH DAKOTA

23064 - Sec 24-94-56 Plat.dwg COUNTY PLANNING COMMISSION APPROVAL Approval of the final plan of LOT 4 IN THE NE1/4 OF THE SE1/4 OF SECTION 24, T94N, R56W OF THE 5TH P.M., YANKTON COUNTY, SOUTH DAKOTA, is hereby granted by the Yankton County Planning Commission on this _____day of ________. Chair, County Planning Commission Yankton County, South Dakota COUNTY COMMISSION APPROVAL I hereby certify that the final plan of LOT 4 IN THE NE1/4 OF THE SE1/4 OF SECTION 24, T94N, R56W OF THE 5TH P.M., YANKTON COUNTY, SOUTH DAKOTA was duly submitted to the Yankton County Board of County Commissioners, and that after due consideration the Board approved said final plan at its meeting held on the __day of __ Chairman, County Commission Yankton County, South Dakota COUNTY AUDITOR CERTIFICATE I do hereby certify that the above certificate of approval is true and correct including the signature theron. Dated this_day of ____ County Auditor Yankton County, South Dakota DIRECTOR OF EQUALIZATION I, the undersigned, County Director of Equalization for Yankton County, South Dakota, do hereby certify that a copy of the above Plat has been filed at my office. Director of Equalization Yankton County CERTIFICATE OF COUNTY TREASURER I, the undersigned, County Treasurer for Yankton County, South Dakota, do hereby certify that all taxes which are liens upon any land included in the above and foregoing plat as shown by the records of my office have been fully paid. Treasurer Dated this __day of __ Yankton County CERTIFICATE OF REGISTER OF DEEDS STATE OF COUNTY OF ___ of Plats on page _ Filed for record this_____ __day of____ ____, 20___at ___ ___ o'clock____M. and recorded in Book____ therein. Register of Deeds Yankton County

3 OF 3



Plat Approval

Fees Paid \$100.00

Application 106581

Applicant

Created

Bill Conkling

March 24, 2023

Number 106581 Final | Plat of Lot 4 in the NE1/4 of the SE1/4 of Section 24, Township 94 North, Range 56 West of the 5th Principal Meridian, Yankton County. South Dakota. Containing 130,375 SQ.FT. (2.99 Acres) More or less | Yankton Land and Cattle | PO Box 774 | 10.024.200.100 Submitted by boonkling on

3/24/2023



Applicant

Bill Conkling

6052604447

Bill@co.yankton.sd.us

Parcel search Completed On 3/24/2023 1:23 PM EST by boonkling



ParcellD Address City OwnerName Acres

30651 US HWY 81 YANKTON 10.024.200.100 YANKTON LAND & CATTLE COMPANY (D) 94.910

Requested Information Completed On 3/24/2023 1:27 PM EST by boonkling

Fee

\$100.00

Plat Type

Final

Development Information

Plat Name

Section No:	
24	
Township No:	
94	
Range	
56	
Number of Lots/Tracts	
1	
Number of Acres	
94.91	
How is this property currently being used?	
rural Transitional	
What is the proposed use of the property?	
Commercial	
Commercial	
Surveyor/Engineer Information	
Firm Name	
Stockwell engineers	
Address	
201 Walnut	

Plat of Lot 4 in the NE1/4 of the SE1/4 of Section 24, Township 94 North, Range 56 West of the 5th Principal Meridian, Yankton County,

South Dakota. Containing 130,375 SQ.FT. (2.99 Acres) More or less

City Yankton

State SD

What is/are the lot size(s)

Contact Person Brett Kennedy
Phone 6056658092
Property Owner Information
Owner Name Yankton Land and Cattle
Address PO Box 774
City Yankton
State
SD
Z ip 57078
Owner Phone 6056658092
Contact Person
Brett Kennedy If the property owner is represented by an authorized agent, please provide the following:
Agent's name
Agent's Title
Plat Information
Does this lot/tract conform with Yankton County Zoning Ordinance required minimum lot sizes?

3/6

Construction contractors Name, Address, and phone number (If applicabale)

Plat Approval Items Completed On 4/12/2023 11:16 AM EST by bconkling
In order to insure prompt approval of your plat, please complete the following steps before submitting your application

Upload Copy of Plat

23064 - Lot 4 24-94-56 Plat.pdf

Plat Approval Applicant Checklist 19

Plat has been approved by the City of Yankton, if within the ETJ or 3 mile buffer zone?

All required signatures notarized (owner(s), surveyor)?

Taxes paid at County Treasures?

County Treasurer's signature?

Submit Application Completed On 4/12/2023 11 17 AM EST by boonkling

Owner Certification

Owner(s)

kyle gross

This is to certify that the aforementioned owner(s) undersigned is/are the sole owner(s) of the property described above on the date of this application, and that I/we have read and understand Section207 of the Yankton County Zoning Ordinance.

Owner Signature

Glan

Owner Signature

If represented by an Agent, please provide name and signature below

Agent Name

This is to certify that (Agent) acting by and through the undersigned, its duly authorized agent is/are the sole owner(s) of the property described above on the date of this application, and that I have read and understood Section207 of the Yankton County Zoning Ordinance.

Agent Signature

Payment Completed On 4/12/2023 11:17 AM EST by boonkling

Fees Paid

VIEW RECEIPT

Fee Name

Recipient

Amount

Fee

Planning and Zoning

\$100.00

Confirmation Data

Payment Method

Cash

Confirmation Number

Amount Paid

\$100.00

Planning Commission Review Completed On 7/25/2023 2:55 PM EST by boonkling

Plat Approval Planning Commission Checklist

Please follow these steps:

Plat has been approved by the City of Yankton, if within the ETJ or 3 mile buffer zone?

All required signatures notarized (owner(s), surveyor)?

Taxes paid at County Treasures and County Treasurer's signature?

Ownership verified by Director of Equalization and signed?

Plat name has been approved by Register of Deeds?

Street authority signature (DOT, Highway, Township)?

\$100.00 Fee Paid at Zoning Office?

Plat has been scheduled/approved by the Yankton County Planning Commission?

09/12/2023

External Notes

Documents

Internal Notes

Documents

Yankton County, South Dakota

Payment number
Date paid
Payment method

Receipt

ee8c9c57e84e43b795391c3c8c309aee April 12, 2023 11:17 AM

Paid by
Bill Conkling
Bill@co.yankton.sd.us

\$100.00 paid on April 12, 2023

Plat Approval Application

Application ID: 106581

Description	Amount
Fee	\$100.00

Yankton County Planning Commission Yankton County Board of Adjustment

Date filed: 9/13/2023

Applicant	Bartling- PLAT	
District type:	AG R1-Low R2-Moderate R3-High C-Comm.	
	LC – Lakeside Commercial RT-Rural Transitional	
Variance needed: Section 513 (4) – Existing Farmstead/Home Section 515 Section 705		
	Section 715 Section 805	
☐ Other 605		
North Side/ Yard lot line: feet or no closer than feet to the lot line.		
East Side / Yard lot line	e: feet or no closer than feet to thelot line.	
South Side / Yard lot li	ne:feet or no closer thanfeet to thelot line.	
West Side / Yard lot lin	nefeet or no closer than feet to thelot line.	
Accessory Building Size: Proposed building size: Proposed sidewall heig Affects Section:	:	

NOTE:

Plat of Lot N in the NE1/4 of the SE1/4 of Section 7, Township 93 North, Range 56 West of the 5th Principal Meridian, Yankton County, South Dakota (Formerly known as Lot I and J in the NE1/4 of the SE1/4 of Section 7, Township 93 North, Range 56 West of the 5th Principal Meridian, Yankton County, South Dakota Recorded in Book

S20 of Plats on Page 201 and in Book S18 of Plats on Page 21) Containing 149,623 SQ FT. (3.43 Acres) More or less

Planning Commission date: 10/10/2023 Board of Adjustment date: 10/17/2023

Time: Time:

Please Check Plat Type:	
☐ Final ☐ Amended ☐ Preliminary ☐ Revision	
Development Information-	
Plat Name: Plat of Lot N in the NE1/4 of the	
Section No: 7 Township No: 93	
Range: 56 Number of Lots/Tracts: 1	
Number of Acres: 3.43	
How is the property currently being used?Moderate Density Residential	
What is the proposed use of the property? Moderate Density Residential	
Surveyor/Engineer Information	
Firm Name: Stockwell Engineers	
Address: City: Yankton StateSD Zip_57078 Contact Person: Brett Kennedy Phone: 605-665-8092	
Property Owner Information	
Name: Brian Bartling Address: 637 SOUTH 80 ST City: Omaha State: NE Zip: 68114 Contact person: Brett Kennedy If the property owner is represented by an authorized agent, please provide the following: Agent's name:	
Agents Title:	

You must provide the following:		
The Yankton County Zoning Ordinance requires minimum lot		
sizes.		
1.Does this lot/tract conform? Yes No		
2. What is/are the lot size(s) 3. 4 acres 3. Is this (plat) an existing farmstead? Yes No		
		4. If a fannstead, how many acres are surrounding it?
The Yankton County Zoning Ordinance requires a variance from		
minimum lot sizes. Are you willing to apply for the variance, if necessary? X Yes No		
6. Is this property to have construction on it? X Yes No		
If yes: Single family dwellings Name, address and phone number of contractor(s)		
Owner certification		
This is to certify that bartling		
the undersigned is/are the sole owner(s) of the property described		
above on the date of this application, and that I/we have read and		
understand Section207 of the Yankton county Zoning Ordinance		
huh		
Owner Signature		
Owner Signature		
This is to certify that		
acting by and through the undersigned, its duly authorized agent		
is/are the sole owner(s) of the property described above on the da		
of this application, and that I have read and understand Section 2		
of the Yankton County Zoning Ordinance.		
Agent Signature		
Planning Office Use Only: Planning Commission Date:		

Some plats of subdivisions and additions may require a Perpetual Road Maintenance Agreement prior to consideration.

YANKTON COUNTY PLANNING

PLAT APPROVAL CHECKLIST

In order to insure prompt approval of your plat, please follow these steps:

IX Plat has been approved by the City of Yankton, if within the ETJ or 3 mile buffer

	zor	ne?
X	1.	All required signatures notarized (owner(s), surveyor)?
W.	2.	Taxes paid at County Treasures?
	3.	County Treasurer's signature?
X.	4.	Ownership verified by Director of Equalization and signed?
	5.	Street authority signature (DOT, Highway, Township)?
Ž (6.	\$100.00 Fee Paid at Zoning Office?
X	7.	Plat has been scheduled/approved by the Yankton County Planning Commission?
	8.	County Planning Commission Chair signature?
	9.	Plat has been scheduled/approved by the Yankton County Board of County Commissioners?
□ 1	10.	County Commission Chairs signature?
	11.	County Auditor's signature?
	12.	Plat has been filed with the Register of Deeds?
		ng Commission date: 10/10/2023 of Adjustment date: 10/17/2023

UTICA TOWNSHIP SECTION 1N 1. Siebrandt, Jacob etux 5

1. Kralicek, Melissa 11 SECTION 2S

1. Grate, Leo etux 11

Larson, Robert 8

4. List Trust. Robert 18

Batcheller, Jay 8

1. Town of Utica 6

1. Maska, Leann 5

4. Blaha, Jon etux 5 SECTION 7N

2. Olivier, Curtis etux 6

Loecker, Mark etux 5

Anthony, Craig etux 10

1. Philips, Timothy etux 5

Hughes, Scott etux 13

1. Christianson, David

SECTION 8S 1. Fanta, Timothy etux 9

1. Heceky Trust, Terrance etux 11

Affordable Self Storage

Marquardt Family LP 6

Yankton Medical Clinic

1. Anstine, Rodney etux 7

1. Schenkel, Darrell etux 8

Tacke, WM etux 13

SECTION 16N

1. Cap LE, Stanley et al 5 Cap, Robert etux 7

1. Schenket, Daniel etux 7

1. Taggart, William etux 9

Marquardt, Doug 13
 Keller, Dalias etux 10

Barnes, David etux 7
 SECTION 32
 Zimmerman Trust,

Delozier, Darrik 6

2. Waddell, Edward etux 8

1. Slowey, Steven etux 14

Henry etal 12 SECTION 33

Sharpshooters Assn 12 Johnson, Michael etux

1. Cotton, Jeffrey etux 8 SECTION 14S

2. Brandt Trust, Merle eta!

Zimmerman, Steve 20

1. Holdahl, Robert etux 5

1. Holtzmann Family Trust

SECTION 2N

SECTION 3N

SECTION 3S

SECTION 4N 1. Nedved, Mark 7 SECTION 4S

11

SECTION 5S

SECTION 6N

SECTION 65

SECTION 75

SECTION 8N

etux 6

SECTION GS 1. Rokahr, Steven 9

SECTION 11S

LLC 8

SECTION 12N

SECTION 13N

PC 12

SECTION 16N

SECTION 17N

SECTION 19

SECTION 20N Yankton Co

SECTION 21N

SECTION 21S 1. White Crane Estates

LLC 18

SECTION 22N

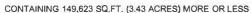
SECTION 24

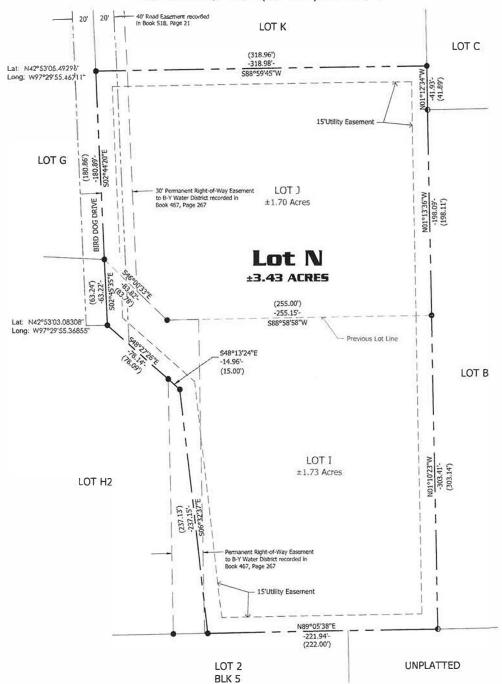
SECTION 26

SECTION 35

PLAT OF LOT N IN THE NE1/4 OF THE SE1/4 OF SECTION 7, TOWNSHIP 93 NORTH, RANGE 56 WEST OF THE 5TH PRINCIPAL MERIDIAN, YANKTON COUNTY, SOUTH DAKOTA.

(FORMERLY KNOWN AS LOT | AND LOT J IN THE NE1/4 OF THE SE1/4 OF SECTION 7, TOWNSHIP 93 NORTH, RANGE 56 WEST OF THE 5TH PRINCIPAL MERIDIAN, YANKTON COUNTY, SOUTH DAKOTA RECORDED IN BOOK \$20 OF PLATS ON PAGE 201 AND IN BOOK \$18 OF PLATS ON PAGE 21)





LEGEND

- Found rebar with Cap 2912
- Found Pipe
- O Found 5/8" Rebar

(361.38) Record Dimension

This survey was performed without the benefit of a Title Report and does not purport to show easements of record, if any.









LOCATION MAP

NACON SCHOOLE SACROSCOS I

LOT N SECTION 7, T93N, R56W YANKTON COUNTY, SOUTH DAKOTA



SURVEYOR'S CERTIFICATE

I, Brett R. Kennedy, a Registered Land Surveyor in the State of South Dakota, do hereby certify that at the request of the owner, and under their direction, did on or prior to August 10, 2023 I have surveyed Lot I and Lot J in the NE1/4 of the SE1/4 of Section 7, Township 93 North, Range 56 West of the 5TH Principal Meridian, Yankton County, South Dakota, with area and dimensions as shown on the plat:

Shall hereafter be known and described as LOT N IN THE NE1/4 OF THE SE1/4 OF SECTION 7, TOWNSHIP 93 NORTH, RANGE 56 WEST OF THE 5TH PRINCIPAL MERIDIAN, YANKTON COUNTY, SOUTH DAKOTA.

I also hereby certify that this plat is to the best of my knowledge and belief, in all respects, a true description of said property.

I have executed this document this 15th day of September, 2023.

Samuel Sa 15th day of September, 2023.

15th day of September, 2023. Brett R. Kennedy, ILS 5350

LOT N

SECTION 7, T93N, R56W YANKTON COUNTY, SOUTH DAKOTA

2 OF 3

OWNER'S CERTIFICATE

We, the undersigned, hereby certify that we are the absolute and unqualified owners of the land included in this plat being entitled:

LOT N IN THE NE1/4 OF THE SE1/4 OF SECTION 7, TOWNSHIP 93 NORTH, RANGE 56 WEST OF THE 5TH PRINCIPAL MERIDIAN, YANKTON COUNTY, SOUTH DAKOTA, that the plat has been made at our request and under our direction, for the purpose of defining and describing the property as shown by this plat, that the development of this land shall conform to all existing applicable zoning, subdivision and erosion and sediment control regulations, and we hereby dedicate to the public, for public use forever as such, the right-of-ways and easements, as shown and marked on this plat.

In witness whereof we have hereunto set n	ny hands thisday of,
Ву	Vanessa Bartling
Brian Bartling	vanessa Bartiing
	CORPORATION ACKNOWLEDGEMENT
STATE OF)	
COUNTY OF)	
aforesaid, personally appeared Brian Bartlin	before me the undersigned, a Notary Public within and for the county and state g and Vanessa Bartling, known to me to be the persons who are described in and who executed the within and knowledged to me that they executed the same.
foregoing institution and certificate and act	diowieuged to the that they executed the same.
My commission expires	_
	Seal
Notary Public,Co	unty,
	CERTIFICATE OF STREET AUTHORITY
The location of existing access roads abusecess shall require additional approval.	tting or approaches entering the State/County/Township/City Road, is hereby approved. Any changes in the existing
Approved thisday of,_	·
State/County/Township/City Road Author	ity

COUNTY PLANNING COMMISSION APPROVAL

Chair County Planning Countries	
Chair, County Planning Commission Yankton County, South Dakota	
COUNTY	COMMISSION APPROVAL
TH PRINCIPAL MERIDIAN, YANKTON COUNTY, SOUTH DAKO	HE SE1/4 OF SECTION 7, TOWNSHIP 93 NORTH, RANGE 56 WEST OF THE DTA was duly submitted to the Yankton County Board of County Commissioners, at its meeting held on the day of
hairman, County Commission ankton County, South Dakota	
COUNTY	AUDITOR CERTIFICATE
I do hereby certify that the above certificate of approval is true a	and correct including the signature theron.
Dated this_day of	
County Auditor Yankton County, South Dakota	
and the second s	DF EQUALIZATION
200 - 100 - 100 100 100 100 100 100 100 1	nty, South Dakota, do hereby certify that a copy of the above Plat has been filed at my office.
ted thisday of,,	Director of Equalization Yankton County
	© 2000-1940-00-00-00-00-00-00-00-00-00-00-00-00-0
CEPTIFICATE OF	F COUNTY TREASURER
the undersigned, County Treasurer for Yankton County, South Dal	kota, do hereby certify that all taxes which are liens upon any land included in the above and
going plat as shown by the records of my office have been fully paid	d.
tariantika eti mete. Alainteen eti talameeti malaitai almeen eti met laan laa 12. 12. 12. 12. 12. 12. 12. 12. 	
ated thisday of	Treasurer Yankton County
ated thisday of ,	
CERTIFICATE OF	
CERTIFICATE OF OF) SS	Yankton County
CERTIFICATE OF STY OF) SS	Yankton County REGISTER OF DEEDS
CERTIFICATE OF (TY OF) SS	Yankton County REGISTER OF DEEDS o'clock M. and recorded in Book of Plats on page therein
CERTIFICATE OF (TY OF) SS	Yankton County REGISTER OF DEEDS
CERTIFICATE OF STY OF) SS	PEGISTER OF DEEDS o'clock M. and recorded in Book of Plats on page therein Register of Deeds
CERTIFICATE OF STY OF) SS	PEGISTER OF DEEDS o'clock M. and recorded in Book of Plats on page thereis Register of Deeds
	PEGISTER OF DEEDS o'clock M. and recorded in Book of Plats on page thereis Register of Deeds
CERTIFICATE OF SS NTY OF)	PEGISTER OF DEEDS o'clock M. and recorded in Book of Plats on page thereis Register of Deeds
TE OF) SS	PEGISTER OF DEEDS o'clock M. and recorded in Book of Plats on page therein Register of Deeds
CERTIFICATE OF STY OF) SS	PEGISTER OF DEEDS o'clock M. and recorded in Book of Plats on page thereis Register of Deeds

EPROJECT #: 73258

LOT N SECTION 7, T93N, R56W YANKTON COUNTY, SOUTH DAKOTA



Plat Approval Application

Fees Paid \$100.00

Applicant

171087

Bill Conkling

Created

September 13,

2023

Final | Plat of Lot N in the NE1/4 of the SE1/4 of Section 7, Township 93 North, Range 56 West of the 5th Principal Meridian, Yankton County, South Dakota (Formerly known as Lot I and J in the NE1/4 of the SE1/4 of Section 7, Township 93 North, Range 56

Number 171087

West of the 5th Principal Meridian, Yankton County, South Dakota Recorded in Book S20 of Plats on Page 201 and in Book S18 of Plats on Page 21) Containing 149,623 SQ FT. (3.43 Acres) More or less | Brian Bartling | 637 SOUTH 80 ST | 09.007.200.180 Submitted by bconkling on 9/13/2023



Applicant

Bill Conkling

6052604447

Bill@co.yankton.sd.us

Parcel search Completed On 9/13/2023 1:19 PM EST by boonkling



BARTLING, BRIAN (D) | BARTLING, VANESSA (D)

Requested Information Completed On 9/13/2023 1:22 PM EST by boonkling

City

OwnerName

Address

Fee

\$100.00

ParcellD

09.007.200.180

Acres

3.430

Development Information

Plat Name

Plat of Lot N in the NE1/4 of the SE1/4 of Section 7, Township 93 North, Range 56 West of the 5th Principal Meridian, Yankton County, South Dakota

(Formerly known as Lot I and J in the NE1/4 of the SE1/4 of Section 7, Township 93 North, Range 56 West of the 5th Principal Meridian, Yankton County, South Dakota Recorded in Book S20 of Plats on Page 201 and in Book S18 of Plats on Page 21)
Containing 149,623 SQ FT. (3.43 Acres) More or less



Section No:

7

Township No:

93

Range

56

Number of Lots/Tracts

ä

Number of Acres

3.43

How is this property currently being used?

Moderate Density Residential

What is the proposed use of the property?

Moderate Density Residential

Surveyor/Engineer Information

Firm Name

Stockwell Engineers

Address

201 walnut St

City

Yankton

State
SD
Zip
57078
Contact Person
Brett Kennedy
Phone
605-665-8092
Property Owner Information
Owner Name
Brian Bartling
Address
637 SOUTH 80 ST
City
Omaha
State
NE
Zip
68114
Owner Phone
6056658092
Contact Person
Brett Kennedy
If the property owner is represented by an authorized agent, please provide the following:
Agent's name
Agent's Title

Plat Information

Does this lot/tract conform with Yankton County Zoning Ordinance required minimum lot sizes? Yes
What is/are the lot size(s) 3.43 acres
Is this plat an existing farmstead No
If a farmstead, how may acres are surrounding it
The Yankton County Zoning Ordinance requires a variance from minimum lot sizes. Are you willing to apply for the variance, if necessary? Yes
Is this property to have construction on it Yes
If Yes: Single family dwellings
Construction contractors Name, Address, and phone number (If applicabale)
Plat Approval Items Completed On 9/19/2023 1:27 PM EST by boonkling In order to insure prompt approval of your plat, please complete the following steps before submitting your application
Upload Copy of Plat 23258 - Lot N Plat.pdf
Plat Approval Applicant Checklist Plat has been approved by the City of Ventage if within the ETT or 2 mile by ffer appoint
Plat has been approved by the City of Yankton, if within the ETJ or 3 mile buffer zone? All required signatures notarized (owner(s), surveyor)?
Taxes paid at County Treasures?
County Treasurer's signature?
Submit Application completed On 9/19/2023 1:41 PM EST by boonkling Owner Certification

Owner(s) bartling This is to certify that the aforementioned owner(s) undersigned is/are the sole owner(s) of the property described above on the date of this application, and that I/we have read and understand Section 207 of the Yankton County Zoning Ordinance.

Owner Signature

Owner Signature

If represented by an Agent, please provide name and signature below

Agent Name

This is to certify that (Agent) acting by and through the undersigned, its duly authorized agent is/are the sole owner(s) of the property described above on the date of this application, and that I have read and understood Section 207 of the Yankton County Zoning Ordinance.

Agent Signature

Submittal Email Completed On 9/19/2023 1:41 PM EST by boonkling

Delivered on Tuesday, September 19, 2023 at 1:41 PM CDT

Options

Send to the applicant? Yes Send to members of the following roles:

Zoning

Recipients

To:

andrea@co.yankton.sd.us gary@co.yankton.sd.us bill@co.yankton.sd.us

Subject: Plat Approval Application Submitted

A Plat Approval Application has been submitted for review.

Number: 171087

Workflow: Plat Approval Application

Final | Plat of Lot N in the NE1/4 of the SE1/4 of Section 7, Township 93 North, Range 56 West of the 5th Principal Meridian, Yankton County, South Dakota (Formerly known as Lot I and J in the NE1/4 of the SE1/4 of Section 7, Township 93 North, Range 56 West of Description: the 5th Principal Meridian, Yankton County, South Dakota Recorded in Book S20 of Plats on Page 201 and in Book S18 of Plats on

Page 21) Containing 149,623 SQ FT. (3.43 Acres) More or less | Brian Bartling | 637 SOUTH 80 ST | 09.007.200.180

Created On: 9/13/2023

View Application

Delivered on Tuesday, September 19, 2023 at 1:41 PM CDT

Options

Send to the applicant? Yes Send to members of the following roles:

Zoning

Zoning Director

Recipients

To:

andrea@co.yankton.sd.us

gary@co.yankton.sd.us

bill@co.yankton.sd.us

Subject: Payment Required: Plat Approval Application

Your Plat Approval application has been received and payment is required. Payment can be made in person at the Zoning office. Once payment is received, we will proceed with the review process for your request. Please return to your application and make payment online.

Total Amount Due: \$100.00

Please bring the Mylar Plats and at least two original copies to the Zoning Office.

If any information is incorrect, please let me know immediately

Number:

171087

Workflow: Plat Approval Application

Final | Plat of Lot N in the NE1/4 of the SE1/4 of Section 7, Township 93 North, Range 56 West of the 5th Principal Meridian, Yankton

Description: County, South Dakota (Formerly known as Lot I and J in the NE1/4 of the SE1/4 of Section 7, Township 93 North, Range 56 West of the 5th Principal Meridian, Yankton County, South Dakota Recorded in Book S20 of Plats on Page 201 and in Book S18 of Plats on

Page 21) Containing 149,623 SQ FT. (3.43 Acres) More or less | Brian Bartling | 637 SOUTH 80 ST | 09.007.200.180

Created On: 9/13/2023

View Application

Payment Completed On 9/21/2023 11:13 AM EST by boonkling

Fee Summary

Fee	S	\$100.00
Total Fees	S	\$100.00
Total Due		\$0.00

Payments Made

Payment Method

Paid On

Confirmation Number

Amount

Check

September 21, 2023 11:13 AM

75305

\$100.00

Total Paid: \$100.00

Payment Made Email Completed On 9/21/2023 11:13 AM EST by boonkling

Delivered on Thursday, September 21, 2023 at 11:13 AM CDT

Options

Send to the applicant? Yes Send to members of the following roles: Zoning

Recipients

To:

pattyv@co.yankton.sd.us andrea@co.yankton.sd.us gary@co yankton.sd us bill@co.yankton.sd.us

Subject: Plat Approval Application: Payment Made

Payment has successfully been made for a Plat Approval Application.

Amount Paid: \$100.00

Number:

171087

Workflow: Plat Approval Application

Final | Plat of Lot N in the NE1/4 of the SE1/4 of Section 7, Township 93 North, Range 56 West of the 5th Principal Meridian, Yankton County, South Dakota (Formerly known as Lot I and J in the NE1/4 of the SE1/4 of Section 7, Township 93 North, Range 56 West of the 5th Principal Meridian, Yankton County, South Dakota Recorded in Book S20 of Plats on Page 201 and in Book S18 of Plats on

Page 21) Containing 149,623 SQ FT. (3.43 Acres) More or less | Brian Bartling | 637 SOUTH 80 ST | 09.007.200.180

Created On: 9/13/2023

View Application

Planning Commission Review Completed On 9/21/2023 11:14 AM EST by boonkling

Plat Approval Planning Commission Checklist

Please follow these steps:

Plat has been approved by the City of Yankton, if within the ETJ or 3 mile buffer zone?

All required signatures notarized (owner(s), surveyor)?

Taxes paid at County Treasures and County Treasurer's signature?

Ownership verified by Director of Equalization and signed?

Plat name has been approved by Register of Deeds?

Street authority signature (DOT, Highway, Township)?

\$100.00 Fee Paid at Zoning Office?

Plat has been scheduled/approved by the Yankton County Planning Commission?

Planning Commission date:

10/10/2023

Plat Approval Application (Planning Commission) completed On 9/21/2023 11:14 AM EST by bookling

Plat Approval Application (Planning Commission)

External Notes

Documents

Interna	Notes
---------	-------

Documents

Yankton County, South Dakota

Payment number Date paid Payment method Receipt

September 21, 2023 11:13 AM Check

Paid by

Bill Conkling
Bill@co.yankton.sd.us

\$100.00 paid on September 21, 2023

Plat Approval Application

Application ID: 171087

Description	Amount
Fee	\$100.00

Yankton County Planning Commission Yankton County Board of Adjustment

Date filed: 9/29/2023

Applicant	Jerrold McDonal	d- PLAT
District type: AG	R1-Low R2-Moderate	e R3-High C-Comm.
	akeside Commercial RT-	Rural Transitional
⊠ Section 513 (4) – Ex	Variance needed: isting Farmstead/Home	Section 515 Section 705
	Section 715 Section	on 805
	Other 605	
£		
North Side/ Yard lot line:	feet or no closer than f	feet to the lot line.
East Side / Yard lot line:	feet or no closer than	feet to thelot line.
South Side / Yard lot line:	feet or no closer than	feet to thelot line.
West Side / Yard lot line	feet or no closer than feet	t to thelot line.
Accessory Building Size allow	wed:	
Proposed building size:		
Proposed sidewall height:		
Affects Section:		
NOTE:		
	SE1/4 of the NE1/4 of Section 3	34, T96N, R55W of the 5th P.M.,

Planning Commission date: 10/10/2023

Board of Adjustment date: 10/17/2023

Yankton County, South Dakota.

Time:

Time:

	Please Check Plat T	Cype:
∑ Final ☐	Amended Prelin	ninary Revision
D	evelopment Inform	ation
Plat Name: Plat	of Mac Addition	n, in the SE1/4
Section No: 34	Township No:	96
Range: 55 N	lumber of Lots/Tract	s: 1
Number of Acres:	9.535	
How is the property	currently being use	d?
What is the propose AG	ed use of the property	/?
	eyor/Engineer Infor	mation
Firm Name: Tom	week	
Address:	om Week	Zip_57078
Pro	perty Owner Inform	nation
Name: Jerome 1 Address: 29645 4	McDonald 44 AVE	
City: Irene	State: SD	Zip: 57037
Contact person: To	om Week	
If the property owner is re following:	presented by an authorized	2 8 8
Agents Title:		

The Yankton County Zoning Ordinance requires minimum sizes.	lot
91789	101
1.Does this lot/tract conform? ☐Yes ☐No	
2. What is/are the lot size(s) 9.535	
3. Is this (plat) an existing farmstead? XYes No	25
4. If a farmstead, how many acres are surrounding it? 9.5	33
5. The Yankton County Zoning Ordinance requires a varian	nce fron
minimum lot sizes. Are you willing to apply for the variance	ce, if
necessary? X Yes No	•
 Is this property to have construction on it? Yes X N If yes: 	ю
Name, address and phone number of contractor(s)	
What is a second and a second a	
Owner certification	
MARK O A SAME AND STRUCTURE OF THE SAME AND SAME	
This is to certify that McDonald	
the undersigned is/are the sole owner(s) of the property des	cribed
above on the date of this application, and that I/we have rea	ad and
understand Section207 of the Yankton county Zoning Ordi	nance.
Thewar	
Owner Signature	
Owner Signature	
This is to certify that	
acting by and through the undersigned, its duly authorized	arrent
is/are the sole owner(s) of the property described above on	the dete
of this application, and that I have read and understand Sec	tion 200
of the Yankton County Zoning Ordinance.	tion 20
of the Tankton County Zoning Ordinance.	
Agent Signature	
Agent Signature	_

Planning Office Use Only: Planning Commission Date:

County Commission Date:

Some plats of subdivisions and additions may require a Perpetual Road Maintenance Agreement prior to consideration.

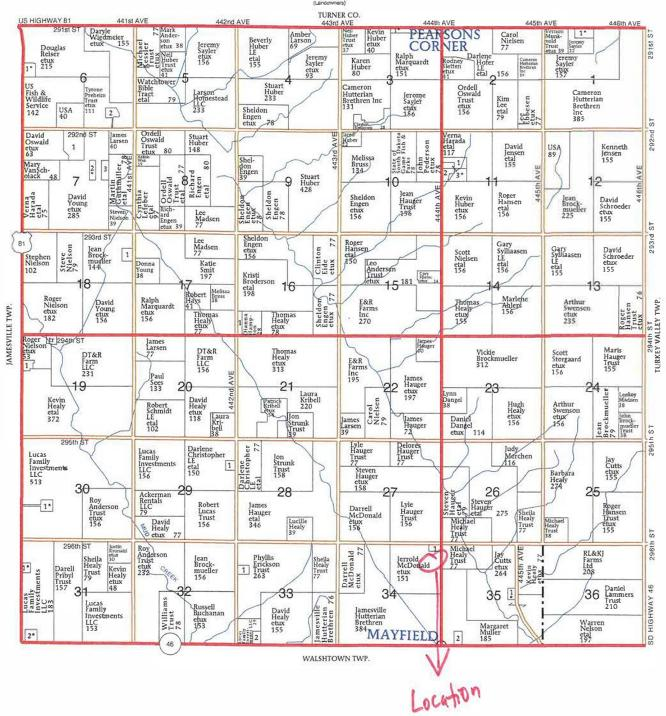
YANKTON COUNTY PLANNING

PLAT APPROVAL CHECKLIST

In order to insure prompt approval of your plat, please follow these steps:

X Plat has been approved by the City of Yankton, if within the ETJ or 3 mile buffer

zon	e?	
☑ 1.	All required signatures notarized (owner(s), surveyor)?	
☑ 2.	Taxes paid at County Treasures?	
☒ 3.	County Treasurer's signature?	
☒ 4.	Ownership verified by Director of Equalization and signed?	
፟ 5.	Street authority signature (DOT, Highway, Township)?	
🛚 6.	\$100.00 Fee Paid at Zoning Office?	
X 7.	Plat has been scheduled/approved by the Yankton County Planning Commission?	
₫ 8.	County Planning Commission Chair signature?	
☑ 9.	Plat has been scheduled/approved by the Yankton County Board of County Commissioners?	
□ 10.	County Commission Chairs signature?	
□ 11.	County Auditor's signature?	
□ 12.	Plat has been filed with the Register of Deeds?	
Planning Commission date: 10/10/2023 Board of Adjustment date: 10/17/2023		



MAYFIELD TOWNSHIP SECTION 1

1. Jensen, Corey etal 16 SECTION 3

 Skjonsberg Sr, Ronald etux 6 SECTION 6

Kopejtka, Tracy etal 7
 Massey, Larry 7

SECTION 7

State of South Dakota

Game Fish & Parks 17 2. Young, David etal 9 3. Larsen, James 8

SECTION 11

1. Kerns, Connie 14
2. Sorensen, Ethel 8

3. Kerns-Grams, Connie etal 17

SECTION 16
1. Highland, Corey 11
SECTION 18

1. Rye Trust 12 SECTION 19

Our Redeemer Lutheran
 Church 9

SECTION 29
1. Jones, Judy 7
SECTION 30

SECTION 30

1. VanBuren Sr, Lloyd etux 8

SECTION 31

1. Lucas, Benjamin etux 6

2. Kramer, Chris etux 9


SECTION 33

Brockmueller, Jean 11
 Jensen, Donald 7
 SECTION 24

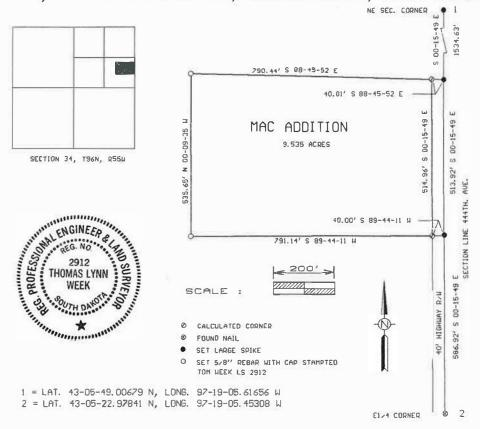
SECTION 34

1. St Columbia Church
Mayfield 5
SECTION 35

Nelson, Rory etal 6
 Nelson, Timothy 6



PLAT OF MAC ADDITION, IN THE SE1/4 OF THE NE1/4 OF SECTION 34, T96N, R55W OF THE 5TH. P.M., YANKTON COUNTY, SOUTH DAKOTA.



SURVEYORS CERTIFICATE

I, THOMAS LYNN WEEK, REGISTERED LAND SURVEYOR IN YANKTON, SOUTH DAKOTA, HAVE AT THE DIRECTION OF THE OWNERS, MADE A SURVEY OF MAC ADDITION, IN THE SEI/4 OF THE NEI/4 OF SECTION 34, T96N, R55W OF THE 5TH. P.M., YANKTON COUNTY, SOUTH DAKOTA. I HAVE SET IRON PINS AS SHOWN, AND SAID SURVEY AND PLAT ARE TRUE AND CORRECT TO THE BEST OF MY KNOWLEDGE AND BELIEF.

DATED THIS 28TH. DAY OF SEPTEMBER, 2023.

THOMAS LYNN WEEK REG. LAND SURVEYOR REG. NO. 2912

ZONING ADMINISTRATOR

THE UNDERSIGNED, COUNTY ZONING ADMINISTRATOR OF YANKTON COUNTY, SOUTH DAKOTA, HEREBY CERTIFIES THAT THIS PLAT HAS BEEN REVIEWED BY ME OR MY AUTHORIZED AGENT IN ACCORDANCE WITH SECTION 513 (FARMSTEAD, MINIMUM LOT REQUIREMENTS) OF THE YANKTON COUNTY SUBDIVISION REGULATIONS, AND MAC ADDITION DOES QUALIFY AS A FARMSTEAD.

ZONING ADMINISTRATOR

RESOLUTION OF COUNTY PLANNING COMMISSION

BE IT RESOLVED BY THE YANKTON COUNTY PLANNING COMMISSION, THAT THE ABOVE PLAT REPRESENTING MAC ADDITION, IN THE SE1/4 OF THE NE1/4 OF SECTION 34, T96N, R55W OF THE 5TH. P.M., YANKTON COUNTY, SOUTH DAKOTA, BE AND THE SAME IS HEREBY APPROVED.

CHAIRMAN, PLANNING COMMISSION

CERTIFICATE OF STREET AUTHORITY

THERE	IS	ACCESS	TO	MAC	ADDITION	FROM	444TH.	AVE.,	ANY	FURTHER	ACCESS	POINTS	WILL	REQUIRE
ADDIT	ON	AL APPRO	OVAL											

DATED THIS _____ DAY OF _____, ____COUNTY APPROVAL

SHEET 1 OF 2

PLAT OF MAC ADDITION, IN THE SE1/4 OF THE NE1/4 OF SECTION 34, T96N, R55W OF THE 5TH. P.M., YANKTON COUNTY, SOUTH DAKOTA.

OWNERS CERTIFICATE

WE, JERROLD J. McDONALD AND VICTORIA L. McDONALD, DO HEREBY CERTIFY THAT WE ARE THE ABSOLUTE AND UNQUALIFIED OWNERS OF THE ABOVE DESCRIBED PROPERTY: MAC ADDITION, IN THE SE1/4 OF THE NEI/4 OF SECTION 34, T96N, R55W OF THE 5TH. P.M., YANKTON COUNTY, SOUTH DAKOTA. THAT THE ABOVE SURVEY AND PLAT WAS MADE AT OUR REQUEST AND UNDER OUR DIRECTION FOR THE PURPOSE OF LOCATING, MARKING AND PLATTING THE SAME, AND THAT SAID PROPERTY IS FREE FROM ALL ENCUMBRANCES. THE DEVELOPMENT OF THIS LAND SHALL CONFORM TO ALL EXISTING APPLICABLE ZONING SUBDIVISION AND EROSION AND SEDIMENT CONTROL REGULATIONS.

DATED THISDAY OF,	
JERROLD	J. McDONALD VICTORIA L. McDONALD
STATE OF COUNTY OF ON THIS DAY OF, , BEFORE ME, T JERROLD J. McDONALD AND VICTORIA L. McDONALD, K SUBSCRIBED TO THE WITHIN INSTRUMENT AND WHO ACK FOR THE PURPOSES THEREIN CONTAINED. MY COMMISSION EXPIRES	NOWN TO ME TO BE THE PERSONS WHOSE NAMES ARE
MY COMMISSION EXPIRES	NOTARY PUBLIC
RESOLUTION OF	
WHEREAS, IT APPEARS THAT THE OWNERS THEREOF HAV REAL PROPERTY: MAC ADDITION, IN THE SE1/4 OF T 5TH. P.M., YANKTON COUNTY, SOUTH DAKOTA, AND HAT COMMISSION OF YANKTON COUNTY, SOUTH DAKOTA FOR THAT SUCH PLAT HAS BEEN EXECUTED ACCORDING TO T COUNTY AUDITOR IS HEREBY AUTHORIZED AND DIRECTE RESOLUTION AND CERTIFY THE SAME.	THE NEI/4 OF SECTION 34, T96N, R55W OF THE LIVE SUBMITTED SUCH PLAT TO THE COUNTY APPROVAL. NOW THEREFORE BE IT RESOLVED, THE LAW AND SAME IS HEREBY APPROVED. THE LOT TO ENDORSE ON SUCH PLAT A COPY OF THIS
THAT THE WITHIN AND FOREGOING IS A TRUE COPY OF COUNTY COMMISSIONERS OF YANKTON COUNTY, SOUTH I	THE RESOLUTION PASSED BY THE BOARD OF
	A COUNTY
COUNTY AUDITOR	HAIRMAN OF THE BOARD OF COUNTY COMMISSIONERS
DIRECTOR OF EQUALIZATION THAT I HAVE RECEIVED A COPY OF THE FOREGOING PI	ON. YANKTON COUNTY, SOUTH DAKOTA, CERTIFY
THAT I HAVE RECEIVED IT COLL IN THE TENER OF	
	DIRECTOR OF EQUALIZATION, YANKTON COUNTY
TREASURER CI	ERTIFICATE
I,, TREASURER OF YANKTON CO WHICH ARE LIEN UPON ANY LAND INCLUDED IN THE AN OFFICE, HAVE BEEN PAID. DATED THIS DAY OF	DUNTY, SOUTH DAKOTA, CERTIFY THAT ALL TAXES BOVE PLAT, AS SHOWN BY THE RECORDS OF THIS
	TREASURER, YANKTON COUNTY
REGISTER OF DEED	DS CERTIFICATE
HAVE RECEIVED THE ORIGINAL PLAT, FILED FOR RECEIVED THE O'CLOCKM., AND DULY RECORDED IN	ORD THIS DAY OF,, N BOOK NO, PAGE
PREPARED BY: TOM WEEK 407 REGAL DRIVE YANKTON, SOUTH DAKOTA 57078 605-665-8333	REGISTER OF DEEDS, YANKTON COUNTY, SD

Plat Approval Application Fees Paid \$100.00

176192

Applicant Bill Conkling Created September 28,

2023

00.00

Number 176192 Final | Plat of Mac Addition, in the SE1/4 of the NE1/4 of Section 34, T96N, R55W of the 5th P.M., Yankton County, South Dakota. | Jerome McDonald | 29645 444 AVE | 08.034.100.031 Submitted by boonkling on

9/28/2023



39.000

Applicant

Bill Conkling

6052604447

Bill@co.yankton.sd us

Parcel search Completed On 9/28/2023 9:45 AM EST by boonkling



ParcellD Address City OwnerName Acres

MCDONALD, JERROLD J (D) | MCDONALD, VICTORIA L (D)

Requested Information Completed On 9/28/2023 9:50 AM EST by boonkling

IRENE

29645 444 AVE

Fee

\$100.00

08.034.100.031

Plat Type

Final

Development Information

Plat Name

Plat of Mac Addition, in the SE1/4 of the NE1/4 of Section 34, T96N, R55W of the 5th P.M., Yankton County, South Dakota.
Section No:

Address
407 Regal Dr

City
Yankton

State
SD

34

96

Range 55

Township No:

Number of Lots/Tracts

Number of Acres

How is this property currently being used?

What is the proposed use of the property?

Surveyor/Engineer Information

9.535

AG

AG

Firm Name Tom Week

Zip

Contact Person Tom Week
Phone 6056658333
Property Owner Information
Owner Name Jerome McDonald
Address 29645 444 AVE
City Irene
State SD
Zip 57037
Owner Phone 6056658333
Contact Person Tom Week
If the property owner is represented by an authorized agent, please provide the following:
Agent's name
Agent's Title
Plat Information

Does this lot/tract conform with Yankton County Zoning Ordinance required minimum lot sizes?

What is/are the lot size(s)

Yes

Owner Signature

Is this plat an existing farmstead Yes
If a farmstead, how may acres are surrounding it 9.535
The Yankton County Zoning Ordinance requires a variance from minimum lot sizes. Are you willing to apply for the variance, if necessary? Yes
Is this property to have construction on it No
If Yes:
Construction contractors Name, Address, and phone number (If applicabale)
Plat Approval Items Completed On 10/2/2023 10:15 AM EST by boonkling In order to insure prompt approval of your plat, please complete the following steps before submitting your application
Upload Copy of Plat
McDonald Plat.pdf
Plat Approval Applicant Checklist Plat has been approved by the City of Yankton, if within the ETJ or 3 mile buffer zone?
All required signatures notarized (owner(s), surveyor)?
Taxes paid at County Treasures?
County Treasurer's signature?
Submit Application Completed On 10/2/2023 10:15 AM EST by boonkling Owner Certification
Owner(s)
McDonald
This is to certify that the aforementioned owner(s) undersigned is/are the sole owner(s) of the property described above on the date of this application, and that I/we have read and understand Section 207 of the Yankton County Zoning Ordinance.

Owner Signature

If represented by an Agent, please provide name and signature below

Agent Name

This is to certify that (Agent) acting by and through the undersigned, its duly authorized agent is/are the sole owner(s) of the property described above on the date of this application, and that I have read and understood Section 207 of the Yankton County Zoning Ordinance.

Agent Signature

Submittal Email Completed On 10/2/2023 10:15 AM EST by boonkling

Delivered on Monday, October 2, 2023 at 10:15 AM CDT

Options

Send to the applicant? Yes Send to members of the following roles:

Zoning

Recipients

To:

andrea@co.yankton.sd.us gary@co.yankton.sd.us

bill@co.yankton.sd.us

Subject: Plat Approval Application Submitted

A Plat Approval Application has been submitted for review

Number: 176192

Workflow: Plat Approval Application

Description: Final | Plat of Mac Addition, in the SE1/4 of the NE1/4 of Section 34, T96N, R55W of the 5th P.M., Yankton County, South Dakota, | Jerome McDonald | 29645 444 AVE | 08.034.100.031

Created On: 9/28/2023

View Application

Email to Pay Completed On 10/2/2023 10:15 AM EST by boonkling

Delivered on Monday, October 2, 2023 at 10:15 AM CDT

Options

Send to the applicant? Yes

Send to members of the following roles:

Zoning

Zoning Director

Recipients

To:

andrea@co.yankton.sd.us

gary@co.yankton.sd.us

bill@co.yankton.sd.us

Subject: Payment Required: Plat Approval Application

Your Plat Approval application has been received and payment is required. Payment can be made in person at the Zoning office. Once payment is received, we will proceed with the review process for your request. Please return to your application and make payment online.

Total Amount Due: \$100.00

Please bring the Mylar Plats and at least two original copies to the Zoning Office

If any information is incorrect, please let me know immediately.

Number:

176192

Workflow: Plat Approval Application

Description: Final | Plat of Mac Addition, in the SE1/4 of the NE1/4 of Section 34, T96N, R55W of the 5th P.M., Yankton County, South Dakota. | Jerome McDonald | 29645 444 AVE | 08.034.100.031

Created On: 9/28/2023

View Application

Payment Completed On 10/2/2023 1:21 PM EST by bconkling

Fee Summary

Fee

\$100.00

Total Fees

\$100.00

Total Due

\$0.00

Payments Made

Payment Method

Paid On

Confirmation Number

Amount

Check

October 2, 2023 1:21 PM

1456

\$100.00

Total Paid: \$100 00

Payment Made Email Completed On 10/2/2023 1:21 PM EST by boonkling

Delivered on Monday, October 2, 2023 at 1:21 PM CDT

Options

Send to the applicant? Yes

Send to members of the following roles:

Zoning

Recipients

To:

pattyv@co.yankton.sd.us andrea@co.yankton.sd.us gary@co.yankton.sd.us bill@co.yankton.sd.us

Subject: Plat Approval Application: Payment Made

Payment has successfully been made for a Plat Approval Application.

Amount Paid: \$100.00

Number:

176192

Workflow: Plat Approval Application

Description: Final | Plat of Mac Addition, in the SE1/4 of the NE1/4 of Section 34, T96N, R55W of the 5th P.M., Yankton County, South Dakota. | Jerome McDonald | 29645 444 AVE | 08.034,100,031

Created On: 9/28/2023

View Application

Planning Commission Review Completed On 10/2/2023 1:22 PM EST by boonkling

Plat Approval Planning Commission Checklist

Please follow these steps:

Plat has been approved by the City of Yankton, if within the ETJ or 3 mile buffer zone?

All required signatures notarized (owner(s), surveyor)?

Taxes paid at County Treasures and County Treasurer's signature?

Ownership verified by Director of Equalization and signed?

Plat name has been approved by Register of Deeds?

Street authority signature (DOT, Highway, Township)?

\$100.00 Fee Paid at Zoning Office?

Plat has been scheduled/approved by the Yankton County Planning Commission?

Planning Commission date:

10/10/2023

Plat Approval Application (Planning Commission) completed on 10/2/2023 1:22 PM EST by bookling Plat Approval Application (Planning Commission)

External Notes

Documents

Internal Notes

Yankton County, South Dakota

Payment number Date paid Payment method Receipt

October 2, 2023 01:21 PM Check

Paid by
Bill Conkling
Bill@co.yankton.sd.us

\$100.00 paid on October 2, 2023

Plat Approval Application

Application ID: 176192

Description	Amount
Fee	\$100.00

Yankton County Planning Commission Yankton County Board of Adjustment

Date filed: 9/29/2023

Applicant	Bender- PLAT				
District type	: AG R1-Low R2-Moderate R3-High C-Comm.				
	☐LC – Lakeside Commercial ☐ RT-Rural Transitional				
Section 5	Variance needed: Section 513 (4) – Existing Farmstead/Home Section 515 Section 705				
	Section 715 Section 805				
	Other 605				
North Side/ Yard lot line: feet or no closer than feet to the lot line.					
East Side / Yard lot line: feet or no closer than feet to thelot line.					
South Side / Yard	lot line:feet or no closer thanfeet to thelot line.				
West Side / Yard I	ot linefeet or no closer than feet to thelot line.				
Accessory Buildin	ng Size allowed:				
Proposed building	size:				
Proposed sidewall	height:				
Affects Section:					
=======================================					

NOTE:

Plat of Tract 1 and Tract 2 in the South 244 Feet of the Replat of Lot 1, Lake View Bluffs, in the NEI/4 of Section 16, T93N, R56W of the 5th P.M., Yankton County, South Dakota

Planning Commission date: 10/10/2023 Board of Adjustment date: 10/17/2023

Time:

Time:

Please Check Plat Type:				
☐ Final ☐ Amended ☐ Preliminary ☐ Revision				
Development Information				
Plat Name: Plat of Tract 1 and Two in the South				
Section No: 16 Township No: 93				
Range : 56 Number of Lots/Tracts: 2				
Number of Acres: 6.48				
How is the property currently being used?				
What is the proposed use of the property?				
Surveyor/Engineer Information————————————————————————————————————				
Address				
City: Yankton State: SD Zip 57078 Contact Person: Tom Week Phone: 6056658333				
Property Owner Information				
Name: Frederick Bender Address: 4402 Hillside Dr				
City: Yankton State: SD Zip: 57078				
Contact person: Tom Wcck If the property owner is represented by an a ut to bed agent, please provide the following: Agent's name:				
Agents Title:				

	You must provide the following:				
The Yankto	on County Zoning Ordinance requires minimum lot				
sizes.	on county Lonning Cramanoc requires minimum for				
01.200.	lot/tract conform? XYes \(\subseteq No				
2. What is/are the lot size(s) 4.523					
3. Is this (plat) an existing farmstead? Yes No					
	stead, how many acres are surrounding it?				
	kton County Zoning Ordinance requires a variance from				
	ot sizes. Are you willing to apply for the variance, if				
necessary?					
	operty to have construction on it? Yes X No				
If yes:					
Name, add	ress and phone number of contractor(s)				
	Owner certification				
This is to c	ertify that payer				
	gned is/are the sole owner(s) of the property described				
	ne date of this application, and that I/we have read and				
	Section 207 of the Yankton county Zoning Ordinance.				
unucistanu	Section 207 of the Tankton county Zoning Ordinance.				
- 377-	Owner Signature				
	Owner Signature				
	Owner Signature				
This is to c					
	nd through the undersigned, its duly authorized agent				
is/are the se	ole owner(s) of the property described above on the date				
	lication, and that I have read and understand Section 20				
of the Yanl	kton County Zoning Ordinance.				
	Agent Signature				
Planning Off	ice Use Only: Planning Commission Date:				
	County Commission Date:				

Some plats of subdivisions and additions may require a Perpetual Road Maintenance Agreement prior to consideration.

YANKTON COUNTY PLANNING

PLAT APPROVAL CHECKLIST

In order to insure prompt approval of your plat, please follow these steps:

🛛 Plat has been approved by the City of Yankton, if within the ETJ or 3 mile buffer

zon	6?
☒ 1.	All required signatures notarized (owner(s), surveyor)?
Ø 2.	Taxes paid at County Treasures?
☑ 3.	County Treasurer's signature?
☒ 4.	Ownership verified by Director of Equalization and signed?
☒ 5.	Street authority signature (DOT, Highway, Township)?
Ճ 6.	\$100.00 Fee Paid at Zoning Office?
☒ 7.	Plat has been scheduled/approved by the Yankton County Planning Commission?
☑ 8.	County Planning Commission Chair signature?
☑ 9.	Plat has been scheduled/approved by the Yankton County Board of County Commissioners?
□ 10.	County Commission Chairs signature?
□ 11.	County Auditor's signature?
□ 12.	Plat has been filed with the Register of Deeds?
	ng Commission date: 10/10/2023 of Adjustment date: 10/11/625

1. Delozier, Darrik 6

UTICA TOWNSHIP SECTION IN

SECTION 2N

SECTION 3N

SECTION 4N

1. Slebrandt, Jacob etux 5

1. Kralicek, Melissa 11 SECTION 2S 1. Holdahi, Robert etux 5

1. Grate, Leo etux 11 SECTION 35

1. Nedved, Mark 7 SECTION 4S

1. Larson, Robert 8

SECTION 5S 1. Batcheller, Jay 8

Maska, Leann 5

2. Olivier, Curtis etux 6

3. Loecker, Mark etux 5

Blaha, Jon etux 5

1. Anthony, Craig etux 10

Philips, Timothy etux 5
 SECTION BN

Hughes, Scott etux 13

1. Fanta, Timothy etux 9

SECTION 11S 1. Heceky Trust, Terrance

2. Affordable Self Storage

1. Marquardt Family LP 6

1. Cotton, Jeffrey etux 8 SECTION 14S

1. Yankton Medical Clinic

SECTION 16N 1. Anstine, Rodney etux 7

1. Schenkel, Darrell etux 8

Tacke, WM etux 13 SECTION 18N

Cap LE, Stanley etal 5
 Cap, Robert etux 7

1. Schenkel, Daniel etux 7

Sharpshooters Assn 12

2. Johnson, Michael etux

SECTION 21N 1. Kralicek, Frank etux 5

1. White Crane Estates LLC 18

Taggart, William etux 9
 SECTION 24

Marquardt, Doug 13 2. Keller, Dallas etux 10 SECTION 26 1. Barnes, David etux 7 SECTION 32

1. Zimmerman Trust, Henry etal 12 SECTION 33

SECTION 9S 1. Rokahr, Steven 9

1. Christianson, David

SECTION 6N 1. Town of Utica 6 SECTION 6S

SECTION 7N

SECTION 75

etux 6

SECTION 85

etux 11

LLC 8

SECTION 12N

SECTION 13N

PC 12

SECTION 17N

SECTION 19

SECTION 20N

SECTION 21S

SECTION 22N

Yankton Co

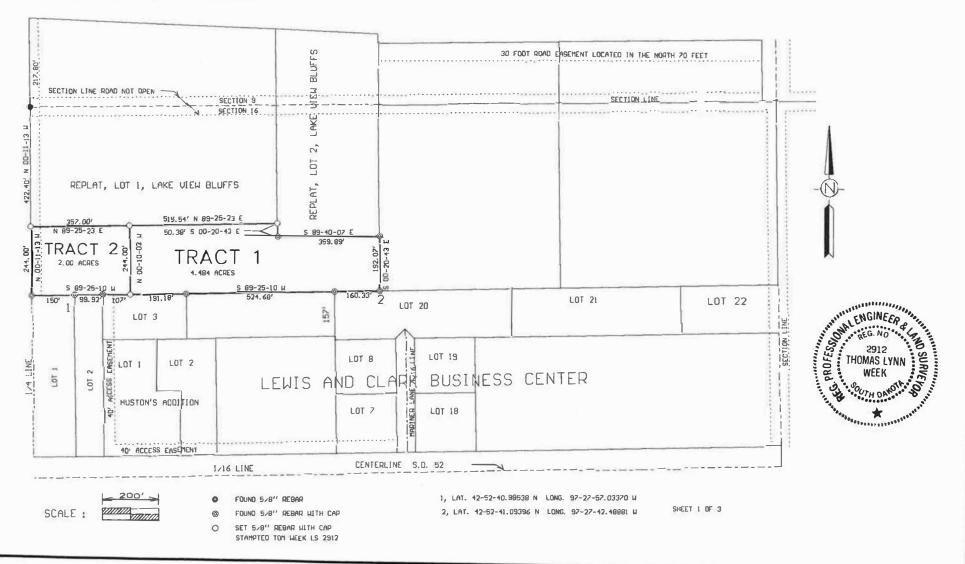
Holtzmann Family Trust

Brandt Trust, Merle etal

Zimmerman, Steve 20

List Trust, Robert 18

PLAT OF TRACT 1 AND TRACT 2 IN THE SOUTH 244 FEET OF THE REPLAT OF LOT 1, LAKE VIEW BLUFFS, IN THE NE1/4 OF SECTION 16, T93N, R56W OF THE 5TH. P.M., YANKTON COUNTY, SOUTH DAKOTA.



PLAT OF TRACT 1 AND TRACT 2 IN THE SOUTH 244 FEET OF THE REPLAT OF LOT 1, LAKE VIEW BLUFFS, IN THE NEI/4 OF SECTION 16, T93N, R56W OF THE 5TH. P.M., YANKTON COUNTY, SOUTH DAKOTA.

SURVEYORS CERTIFICATE

THOMAS LYNN WEEK, REGISTERED LAND SURVEYOR IN YANKTON, SOUTH DAKOTA, HAVE AT THE DIRECTION OF THE OWNERS, MADE A SURVEY OF TRACT 1 AND TRACT 2 IN THE SOUTH 244 FEET OF THE REPLAT OF LOT 1, LAKE VIEW BLUFFS, IN THE NE1/4 OF SECTION 16, T93N, R56W OF THE 5TH. P.M., YANKTON COUNTY, SOUTH DAKOTA.
SAID SURVEY AND PLAT ARE TRUE AND CORRECT TO THE BEST OF MY KNOWLEDGE AND BELIEF.
DATED THIS 29TH. DAY OF SEPTEMBER, 2023.

THOMAS LYNN WEEK REGISTERED LAND SURVEYOR REG. NO. 2912

OWNERS CERTIFICATE

WE, FREDERICK G. BENDER AND KATHERINE E. HANSON, AS TRUSTEES OF THE FREDERICK BENDER AND KATHERINE HANSON REVOCABLE TRUST, DO HEREBY CERTIFY THAT THE FREDERICK G. BENDER AND KATHERINE E. HANSON REVOCABLE TRUST, IS THE ABSOLUTE AND UNQUALIFIED OWNER OF THE ABOVE DESCRIBED REAL PROPERTY: TRACT 1 AND TRACT 2 IN THE SOUTH 244 FEET OF THE REPLAT OF LOT 1, LAKE VIEW BLUFFS, IN THE NE1/4 OF SECTION 16, T93N, R56W OF THE 5TH. P.M., YANKTON COUNTY, SOUTH DAKOTA.

THAT THE ABOVE SURVEY AND PLAT WAS MADE AT OUR REQUEST AND UNDER OUR DIRECTION FOR THE PURPOSE OF LOCATING, MARKING AND PLATTING THE SAME, AND THAT SAID PROPERTY IS FREE FROM ALL ENCUMBRANCES. THE DEVELOPMENT OF THIS LAND SHALL CONFORM TO ALL EXISTING APPLICABLE ZONING SUBDIVISION AND EROSION AND SEDIMENT CONTROL REGULATIONS.

DATED THIS DAY OF . 2023.		
	FREDERICK G. BENDER, TRUSTEE	KATHERINE E. HANSON, TRUSTEE
STATE OF COUNTY OF ON THIS DAY OF APPEARED FREDERICK G. BENDER AND KATHERINE NAMES ARE SUBSCRIBED TO THE WITHIN INSTRUME TRUSTEES, EXECUTED THE SAME FOR THE PURPOSE	E. HANSON, KNOWN TO ME TO NT AND WHO ACKNOWLEDGED T	BE THE PERSONS WHOSE
MY COMMISSION EXPIRES	NOTARY PUBLIC	
CERTIFICATE OF COMMUNITY DEVELOPMENT DIRECTOR OF THE CITOUND IT TO CONFORM TO THE SUBDIVISION REQUIPMENT OF YANKTON, AND PURSUANT TO THE AUTHORITY GIVEN THE SECTION 17-72, I HAVE APPROVED THIS PLAT AS DATED THIS DAY OF, 20	IREMENTS OF THE CODE OF O RANTED IN SDCL 11-3-6 AND A FINAL PLAT.	WED THIS PLAT AND HAVE RDINANCES OF THE CITY
I,, CITY FINANCE OFFICER		
THE COMMUNITY DEVELOPMENT DIRECTOR OF THE SHOWN HEREON. DATED THISDAY OF 20		VED THIS FINAL PLAT AS
	FINANCE OFFICER OF T	HE CITY OF YANKTON,

RESOLUTION OF COUNTY PLANNING COMMISSION

BE IT RESOLVED BY THE YANKTON COUNTY PLANNING COMMISSION, THAT THE ABOVE PLAT REPRESENTING TRACT 1 AND TRACT 2 IN THE SOUTH 244 FEET OF THE REPLAT OF LOT 1, LAKE VIEW BLUFFS, IN THE NE1/4 OF SECTION 16, T93N, R56W OF THE 5TH. P.M., YANKTON COUNTY, SOUTH DAKOTA, BE AND THE SAME IS HEREBY APPROVED.

CHAIRMAN, PLANNING COMMISSION

SHEET 3 OF 3

PLAT OF TRACT 1 AND TRACT 2 IN THE SOUTH 244 FEET OF THE REPLAT OF LOT 1, LAKE VIEW BLUFFS, IN THE NE1/4 OF SECTION 16, T93N, R56W OF THE 5TH. P.M., YANKTON COUNTY, SOUTH DAKOTA.

RESOLUTION OF APPROVAL

WHEREAS, IT APPEARS THAT THE OWNERS THEREOF HAVE CAUSED A PLAT TO BE MADE OF THE FOLLOWING REAL PROPERTY: TRACT 1 AND TRACT 2 IN THE SOUTH 244 FEET OF THE REPLAT OF LOT 1, LAKE VIEW BLUFFS, IN THE NEI/4 OF SECTION 16, T93N, R56W OF THE 5TH. P.M., YANKTON COUNTY, SOUTH DAKOTA, AND HAS SUBMITTED SUCH PLAT TO THE COUNTY COMMISSION OF YANKTON COUNTY, SOUTH DAKOTA FOR APPROVAL. NOW THEREFORE BE IT RESOLVED, THAT SUCH PLAT HAS BEEN EXECUTED ACCORDING TO THE LAW AND SAME IS HEREBY APPROVED. THE COUNTY AUDITOR IS HEREBY AUTHORIZED AND DIRECTED TO ENDORSE ON SUCH PLAT A COPY OF THIS RESOLUTION AND CERTIFY THE SAME.
I,, COUNTY AUDITOR OF YANKTON COUNTY, SOUTH DAKOTA, DO HEREBY CERTIFY THAT THE WITHIN AND FOREGOING IS A TRUE COPY OF THE RESOLUTION PASSED BY THE BOARD OF COUNTY COMMISSIONERS OF YANKTON COUNTY, SOUTH DAKOTA, ON THISDAY OF, 2023.
COUNTY AUDITOR CHAIRMAN OF THE BOARD OF COUNTY COMMISSIONERS
CERTIFICATE OF STREET AUTHORITY
ACCESS TO TRACT 1 WILL BE FROM THE 40 FOOT WIDE ACCESS EASEMENT ON THE WEST SIDE OF HUSTON'S ADDITION, AND FROM LOT 3 (WHICH I AM THE MANAGER OF YANKTON MOTORSPORTS, LLC.).
DATED THIS DAY OF, WAYLON J. PAYER, MANAGER OF YANKTON MOTORSPORTS, LLC.
DIRECTOR OF EQUALIZATION CERTIFICATE THE UNDERSIGNED, COUNTY DIRECTOR OF EQUALIZATION OF YANKTON COUNTY, SOUTH DAKOTA, HEREBY CERTIFIES THAT SHE HAS RECEIVED A COPY OF THE FOREGOING PLAT. DATED THISDAY OF, 2023. DIRECTOR OF EQUALIZATION, YANKTON COUNTY, S.D.
TREASURER CERTIFICATE
THE UNDERSIGNED, COUNTY TREASURER OF YANKTON COUNTY, SOUTH DAKOTA, HEREBY CERTIFIES THAT ALL TAXES WHICH ARE LIEN UPON ANY LAND INCLUDED IN THE ABOVE PLAT, AS SHOWN BY THE RECORDS OF THIS OFFICE, HAVE BEEN PAID. DATED THIS DAY OF, 2023.
TREASURER, YANKTON COUNTY, S.D.
REGISTER OF DEEDS CERTIFICATE
THE UNDERSIGNED, REGISTER OF DEEDS, YANKTON COUNTY, SOUTH DAKOTA, HEREBY CERTIFIES THAT THE ORIGINAL PLAT WAS FILED FOR RECORD THISDAY OF, 2023,O'CLOCKM., AND DULY RECORDED IN BOOK, PAGE
PREPARED BY: THOMAS LYNN WEEK 407 REGAL DRIVE YANKTON, SOUTH DAKOTA 57078 605-665-8333

Plat Approval

Fees Paid \$100.00 Application

176700

Applicant

Created

Bill Conkling

September 29,

2023

Number 176700

Final | Plat of Tract 1 and Two in the South 244 Feet of the Replat of Lot 1, Lake View Bluffs, in the NE1/4 of Section 16, T93N, R56W of the 5th P.M., Yankton County, South Dakota | Frederick Bender | 4402 Hillside Dr | 09.016.100.103 Submitted by boonkling on

9/29/2023



Applicant

Bill Conkling

6052604447

Bill@co.yankton.sd.us

Parcel search Completed On 9/29/2023 11:21 AM EST by boonkling



City ParcelID Address OwnerName Acres

09.016.100.103

BENDER, FREDERICK REV TRUST (D) | HANSON, KATHERINE REV TRUST (D)

6.480

Plat Approval Items Completed On 10/2/2023 10:15 AM EST by boonkling

In order to insure prompt approval of your plat, please complete the following steps before submitting your application

Upload Copy of Plat

Payer plat.pdf

Plat Approval Applicant Checklist 10

Plat has been approved by the City of Yankton, if within the ETJ or 3 mile buffer zone?

All required signatures notarized (owner(s), surveyor)?

Taxes paid at County Treasures?

County Treasurer's signature?

Submit Application Completed On 10/2/2023 10:16 AM EST by boonkling

Owner Certification



payer

This is to certify that the aforementioned owner(s) undersigned is/are the sole owner(s) of the property described above on the date of this application, and that I/we have read and understand Section207 of the Yankton County Zoning Ordinance.

Owner Signature



Owner Signature

If represented by an Agent, please provide name and signature below

Agent Name

This is to certify that (Agent) acting by and through the undersigned, its duly authorized agent is/are the sole owner(s) of the property described above on the date of this application, and that I have read and understood Section207 of the Yankton County Zoning Ordinance.

Agent Signature

Submittal Email completed On 10/2/2023 10:16 AM EST by boonkling

Delivered on Monday, October 2, 2023 at 10:16 AM CDT

Options

Send to the applicant? Yes Send to members of the following roles:

Zoning

Recipients

To:

andrea@co.yankton.sd.us gary@co.yankton.sd.us bill@co.yankton.sd.us

Subject: Plat Approval Application Submitted

A Plat Approval Application has been submitted for review,

Number:

176700

Workflow: Plat Approval Application

Final | Plat of Tract 1 in the South 244 Feet of the Replat of Lot 1, Lake View Bluffs, in the NE1/4 of Section 16, T93N, R56W of the 5th

Description: P.M., Yankton County, South Dakota | Frederick Bender | 4402 Hillside Dr | 09.016.100.103

Created On: 9/29/2023

Email to Pay Completed On 10/2/2023 10:16 AM EST by boonkling

Delivered on Monday, October 2, 2023 at 10:16 AM CDT

Options

Send to the applicant? Yes Send to members of the following roles:

Zoning

Zoning Director

Recipients

To:

andrea@co.yankton.sd.us

gary@co.yankton.sd.us

bill@co.yankton.sd.us

Subject: Payment Required: Plat Approval Application

Your Plat Approval application has been received and payment is required. Payment can be made in person at the Zoning office. Once payment is received, we will proceed with the review process for your request. Please return to your application and make payment online.

Total Amount Due: \$100.00

Please bring the Mylar Plats and at least two original copies to the Zoning Office.

If any information is incorrect, please let me know immediately.

Number: 176700

Workflow: Plat Approval Application

Description: Final | Plat of Tract 1 in the South 244 Feet of the Replat of Lot 1, Lake View Bluffs, in the NE1/4 of Section 16, T93N, R56W of the 5th P.M., Yankton County, South Dakota | Frederick Bender | 4402 Hillside Dr | 09.016.100.103

Created On: 9/29/2023

View Application

Requested Information Completed On 10/2/2023 1:28 PM EST by boonkling

Fee

\$100.00

Plat Type

Final

Development Information

Plat Name

Plat of Tract 1 and Two in the South 244 Feet of the Replat of Lot 1, Lake View Bluffs, in the NE1/4 of Section 16, T93N, R56W of the 5th P.M., Yankton County, South Dakota

Township No:
93
Range
56
Number of Lots/Tracts
2
Number of Acres
6.48
How is this property currently being used?
MD
MID
What is the proposed use of the property?
MD
Surveyor/Engineer Information
Surveyor/Engineer Information
Surveyor/Engineer Information
Firm Name
Firm Name
Firm Name
Firm Name Tom Week Address
Firm Name Tom Week
Firm Name Tom Week Address
Firm Name Tom Week Address
Firm Name Tom Week Address 407 Regal Dr
Firm Name Tom Week Address 407 Regal Dr
Firm Name Tom Week Address 407 Regal Dr
Firm Name Tom Week Address 407 Regal Dr
Firm Name Tom Week Address 407 Regal Dr City Yankton
Firm Name Tom Week Address 407 Regal Dr City Yankton
Firm Name Tom Week Address 407 Regal Dr City Yankton State SD
Firm Name Tom Week Address 407 Regal Dr City Yankton
Firm Name Tom Week Address 407 Regal Dr City Yankton State SD
Firm Name Tom Week Address 407 Regal Dr City Yankton State SD
Firm Name Tom Week Address 407 Regal Dr City Yankton State SD Zip 57078
Firm Name Tom Week Address 407 Regal Dr City Yankton State SD

Property Owner Information

Owner Name
Frederick Bender
Address
4402 Hillside Dr
4402 Miliside Di
City
Yankton
Tarkton
State
SD
710
Zip
57078
Owner Phone
6056658333
Contact Person
Tom Week
If the property owner is represented by an authorized agent, please provide the following:
in the property owner is represented by an authorized agent, please provide the following.
Agent's name
Agents name
Agent's Title
Plat Information
Does this lot/tract conform with Yankton County Zoning Ordinance required minimum lot sizes?
Yes
What is/are the lot size(s)
4.523
Is this plat an existing farmstead
No

The Yankton County Zoning C Yes	ordinance requires a variance from	minimum lot sizes. Are you willing t	o apply for the variance, i	if necessary?
Is this property to have const	ruction on it			
If Yes:				
Construction contractors Nar	me, Address, and phone number (If	applicabale)		
		ti.		
Payment Completed On	10/2/2023 2:14 PM EST by bconklin	ng		
Fee Summary				
Fee				\$100.00
Total Fees				\$10000
Total Due				\$0.00
Payments Made	9			
Payment Method	Paid On	Confirmation Number	Amount	
Check	October 2, 2023 2:14 PM	paid at Treasurer office	\$100,00	VIEW REGEIPT
		Tot	al Paid: \$100.00	
Payment Made Email	Completed On 10/2/2023 2:14 Pi	M EST by bconkling		
Delivered on Monday, O	ctober 2, 2023 at 2:14 PM CDT			
Options				
Send to the applican Send to members of				
Zoning				
Recipients				
To:				
pattyv@co.yankton.sd.u				
andrea@co.yankton.sd.u	JS			

gary@co.yankton.sd us bill@co.yankton.sd.us

Subject: Plat Approval Application: Payment Made Payment has successfully been made for a Plat Approval Application. Amount Paid: \$100.00 Number: 176700 Workflow: Plat Approval Application Description: Final | Plat of Tract 1 and Two in the South 244 Feet of the Replat of Lot 1, Lake View Bluffs, in the NE1/4 of Section 16, T93N, R56W of the 5th P.M., Yankton County, South Dakota | Frederick Bender | 4402 Hillside Dr | 09.016.100.103 Created On: 9/29/2023 **View Application** Planning Commission Review Completed On 10/2/2023 2:14 PM EST by boonkling Plat Approval Planning Commission Checklist Please follow these steps: Plat has been approved by the City of Yankton, if within the ETJ or 3 mile buffer zone? All required signatures notarized (owner(s), surveyor)? Taxes paid at County Treasures and County Treasurer's signature? Ownership verified by Director of Equalization and signed? Plat name has been approved by Register of Deeds? Street authority signature (DOT, Highway, Township)? \$100.00 Fee Paid at Zoning Office? Plat has been scheduled/approved by the Yankton County Planning Commission? Planning Commission date: 10/10/2023 Plat Approval Application (Planning Commission) completed On 10/2/2023 2:14 PM EST by boonkling Plat Approval Application (Planning Commission) External Notes **Documents** Internal Notes

Documents

Yankton County, South Dakota

Payment number Date paid Payment method

Receipt

paid at Treasurer office October 2, 2023 02:14 PM Check

Paid by
Bill Conkling
Bill@co.yankton.sd.us

\$100.00 paid on October 2, 2023

Plat Approval Application

Application ID: 176700

Description	Amount
Fee	\$100.00

Dear County Commissioners and Auditors,

On behalf of the SDACC Board of Directors, we are writing to urge your support for the National Association of Counties (NACo) and their initiative to establish the National Center for Public Land Counties. As stewards of your county's interests, it is crucial that we recognize the significant role NACo plays on behalf of counties at the national level and the potential benefits of this new center.

NACo has been a steadfast advocate for counties across the United States, working tirelessly to address the unique challenges and opportunities faced by county governments. With a long history of promoting effective and efficient county governance, NACo has proven itself to be an invaluable resource for counties in South Dakota and nationwide.

The establishment of the National Center for Public Land Counties represents an exciting development that holds immense promise for counties like yours. Here are some of the key reasons why contributing to this initiative is of paramount importance:

- A Unified Voice: NACo serves as the unified voice of county governments at the national level. By supporting the National Center for Public Land Counties, we strengthen our collective voice and increase our ability to influence federal policies and legislation that directly impact our counties.
- Resource Hub: The center will serve as a central hub for information, research, and
 resources related to public lands, natural resource management, and conservation. This
 will be an invaluable asset for our county as we navigate the complexities of land use
 and environmental policies.
- Policy Advocacy: NACo has a proven track record of advocating for policies that benefit
 counties, including funding for essential programs and initiatives. Contributing to the
 National Center for Public Land Counties ensures that our county's interests are
 represented and advocated for effectively.
- Networking and Collaboration: The center will facilitate collaboration and knowledgesharing among counties facing similar challenges related to public lands and natural resources. This collaborative environment can lead to innovative solutions and best practices that benefit us all.
- Economic Opportunities: Public lands play a significant role in our county's economy, whether through tourism, outdoor recreation, or resource extraction. The center can help us maximize the economic potential of these lands while ensuring responsible stewardship.
- Environmental Conservation: As caretakers of our natural resources, it is crucial that we
 actively engage in efforts to protect and conserve our public lands. The center will
 provide valuable resources and expertise in this regard.

By supporting the National Center for Public Land Counties, we not only enhance our counties' ability to navigate the complexities of public land management but also contribute to the broader well-being of counties across the nation. Our participation will help shape the policies and initiatives that impact us directly, ensuring that your county's unique needs are considered in the decision-making process.

We strongly encourage you to consider your support for the National Center for Public Land Counties. This one-time investment in our future will pay dividends for years to come by safeguarding our interests, promoting responsible land management, and fostering collaboration among counties nationwide.

This one-time payment represents only 1% of the total LACTF dollars your county received. Thanks to NACo's unwavering efforts at the national level, these funds were sent directly to counties, instead of the state, allowing you to maintain local control and assure their effective use.

Thank you for your attention to this matter, and we look forward to your positive response. If you have any questions or need further information, please do not hesitate to contact the office.



October 14, 2022

Dear state association executive,

County governments are a leading voice in the intergovernmental partnership with federal lands management agencies. We work with officials from all levels of government, private stakeholders and other interested parties to reduce fuel loads on federal lands, prudently develop our natural resources to meet the nation's economic needs, improve local economies, enhance recreational access to public lands, and conserve our lands and waters for future generations.

Understanding our unique role, Congress has invested record sums in programs to support public lands counties—including Payments in-Lieu of Taxes (PILT), Secure Rural Schools (SRS), and other revenue sharing programs—in recent years, while also granting new authorities to federal lands agencies to broaden the scope, pace and scale of their on-the-ground resource management work with local governments.

To truly benefit from these unique opportunities and investments, counties must accelerate our evidence-based research, peer information exchanges, and overall understanding of our lessons learned, emerging trends analysis, and priority public policy issues. Therefore, the National Association of Counties (NACo) and the Western Interstate Region (WIR) Boards of Directors both moved at the 2022 NACo Annual Conference in July 2022 to proceed with developing a National Center for Public Lands Counties (The Center).

The Center will weave together the narrative around public lands counties and the national interest in our prosperity by showing how public lands are interconnected with the country's needs. As just one example, a wildfire on federal land near a major water source could jeopardize water quality in a large metropolitan region. The Center will give public lands counties an enhanced opportunity to share these stories with their peers, policymakers, the media, think tanks and other key influencers to demonstrate how prosperous public lands counties create a prosperous America. The Center will also utilize digital media, such as podcasts and video interviews, and develop written county profiles focused on:

- County partnerships with federal agencies, states, tribes and other counties to reduce wildfire risk, responsibly develop energy and minerals, improve public access to federal lands, protect watersheds, conserve species and their habitat, and protect our national parks and other natural treasures
- County investments of PILT, SRS and other natural resource revenue payments to benefit our citizens and surrounding public lands
- The different economic drivers in rural vs. urban public lands counties
- Development and implementation of county natural resource management plans and baseline socioeconomic data for environmental analyses
- Resource values of federal lands compared to nearby privately owned lands

 Meeting the unique challenges facing public lands counties, such as housing affordability for residents and federal employees, ensuring a stable tax base to deliver critical services, and managing infrastructure on federal lands

For the Center to meet its mission and serve as a long-term tool for public lands counties, a voluntary investment from state associations representing public lands counties is needed. NACo staff, state associations of counties executives and county officials set a fundraising goal of \$15 million over the next two years to hire the necessary staff to conduct this critical research and keep the Center on a sustainable financial course. Initially, the Center will need 1-2 hardworking, passionate and talented writers who can help us tell the county story. We will then build staffing capacity as appropriate.

We ask that you meet with your members and determine what your state association can pledge as a voluntary contribution to the Center. NACo staff will reach out early next year to collect contributions. These funds will be managed under NACo's 501(c)(3) research foundation and will not be used for partisan political purposes.

The Center will be governed by a body consisting of the WIR Executive Committee, the NACo Public Lands Policy Steering Committee Chair and Vice Chairs, the state association executive from the WIR Immediate Past President's home state, and the NACo CEO/ Executive Director. The governing body will meet on a regular basis to provide updates to county officials, the WIR Board of Directors and the NACo Board of Directors on the Center's financial health, research priorities and media efforts. The Center will also issue an annual report on the previous year's work and vision for the future at the annual WIR Conference.

Should you have any questions, we encourage you to reach out to Jonathan Shuffield, NACo Legislative Director for Public Lands, at 512.965.7268 or jshuffield@naco.org.

Sincerely,

Matthew D. Chase CEO/Executive Director

National Association of Counties

National Center for Public Lands Counties

Advancing the policy and practice study of America's public lands counties

Powered by the Western Interstate Region and the NACo Research Foundation

FEDERAL GOVERNMENT BETTER UNDERSTANDING THE COUNTY ROLE IN RESPONSIBLE LAND, WATER AND RESOURCE MANAGEMENT

- · County governments are leaders in the intergovernmental partnership with federal lands management agencies
- We work with officials from all levels of government, private stakeholders and other interested parties to reduce fuel loads on federal lands, prudently develop our natural resources to meet the nation's economic needs, improve local economies, enhance recreational access to public lands, and conserve our lands and waters for future generations
- With improved understanding of our unique role, Congress has invested record sums recently to support public lands counties, including Payments In-Lieu of Taxes (PILT), Secure Rural Schools (SRS), and other revenue sharing programs
- Congress also granted new authorities to federal lands agencies to broaden the scope, pace and scale of their on-theground resource management work with local governments
- HOWEVER, we must continue to tell the county story, research innovation practices, nurture and build new relationships and networks, and address the mounting challenges and opportunities facing public lands counties

National Center for Public Lands Counties

Powered by NACo's Western Interstate Region and the NACo Research Foundation

October 2022 | 2

NATIONAL CENTER FOR PUBLIC LANDS COUNTIES

- Counties must research, evaluate and share lessons learned about the critical county contribution to sustainable resource management and evidenced-based practices for developing and enhancing collaborative partnerships, including public-private-community collaborations and intergovernmental coordination
- Therefore, the NACo and WIR Boards of Directors both moved at the 2022 NACo Annual Conference in July 2022 to proceed with developing the National Center for Public Lands Counties
- The Center will weave together the narrative around public lands counties and the national interest in our prosperity by showing how public lands are interconnected with the country's needs. For example, a wildfire on federal land near a major water source could jeopardize water quality in a large urban region
- The National Center for Public Lands Counties will be an essential resource for public lands counties by sharing these stories with county officials, intergovernmental partners, the media, think tanks and other key influencers to demonstrate how prosperous public lands counties create a prosperous America

National Center for Public Lands Counties

Powered by NACo's Western Interstate Region and the NACo Research Foundation

MISSION AND OBJECTIVES

- MISSION: Advance the policy and practice study, research, and learning networks for America's public lands counties
- IMPERATIVE: Enhance the long-term policy and practice research, capacity and information exchange of elected and appointed leaders from America's public lands counties, including with federal and state policymakers, key stakeholders and influencers, the media, and the general public

OBJECTIVES:

- o Enhance the understanding of national, state and county policymakers and influencers of the unique policy and practice issues facing America's county officials in areas with federal public lands
- Develop the policy and practice research, case studies, public forums, and learning networks necessary to advance and inform our nation's policies and practices (including at the federal, state and local levels) impacting public lands counties
- o Foster intergovernmental relationships and dialogue on the intersection of federal, state and local policymaking and practices across the broad range of issues facing public lands counties, such as: landscape health, wildfire risk mitigation, watershed protection, economic competitiveness and job creation, enhanced public access to federal lands and waters, species management, and biodiversity health
- o FUNDRAISING GOAL: \$15 million over two years to establish a new research fund, known as the National Center for Public Lands Counties, within the NACo Research Foundation and co-governed with NACo's Western Interstate Region (WIR) leadership

National Center for Public Lands Counties

Powered by NACo's Western Interstate Region and the NACo Research Foundation

FUNDRAISING GOAL

- For the National Center for Public Lands Counties to meet its mission and serve as a long-term tool for public lands counties, a voluntary investment from state associations representing public lands counties is needed
- NACo staff, state associations of counties executives and county officials set a fundraising goal of \$15 million over the next two years to build the staff capacity and partnerships to conduct this critical research and keep the Center on a sustainable financial course
- State association executives are asked to meet with their members and determine by January 31, 2023
 what their state association can pledge as a voluntary contribution to the Center
- These funds will be managed under a 501(c)(3) within the NACo Research Foundation to support WIR's collaboration with the National Center for Public Lands Counties. These funds will not be used for any partisan political purposes
- Initially, the Center will need 1-2 hard-working, passionate and talented writers who can help us tell the
 county story and conduct and develop key research to meet the National Center's goals. We will then build
 staffing capacity, unique programming and impactful resources as appropriate

National Center for Public Lands Counties

Powered by NACo's Western Interstate Region and the NACo Research Foundation

GOVERNANCE

- Advisory Council will consist of:
 - WIR Executive Committee (President, First Vice President, Second Vice President & Immediate Past President
 - NACo Public Lands Policy Steering Committee Chairman and Vice Chairs
 - State Association Executive from the WIR Immediate Past President's Home State
 - NACo CEO/Executive Director
 - NACo Legislative Director for Public Lands will serve as staff liaison to the Governing Board
- Governing Board will meet on a regular basis and provide updates to the WIR Board of Directors and NACo Board of Directors on the National Center's financial health, research priorities and media efforts
- The Center will also issue an annual report on the previous year's work and vision for the future at the annual WIR Conference

National Center for Public Lands Counties

Powered by NACo's Western Interstate Region and the NACo Research Foundation

October 2022 | 6

A GO

STRONGER COUNTIES. STRONGER AMERICA.

National Association of Counties 660 North Capitol Street, N.W. | Suite 400 Washington, D.C. 20001 202.393.6226 • www.NACo.org

fb.com/NACoDC

@NACoTweets
youtube.com/NACoVideo
linkedin.com/company/NACoDC

Yankton County, South Dakota

TO: South Dakota Association of County Commissioners 211 E Prospect Ave Pierre, SD 57501

National Center for Public Lands Counties (The Center) Request

FORMULA: Total LACTF Dollars received = \$100,000.00 TOTAL x .01 = \$ 1,000.00 TOTAL NATIONAL CENTER FOR PUBLIC LANDS con	ntribution = \$ 1,000.00
To: South Dakota Association of County Commissioners	
From: Yankton County	
Amount of Claim \$1,000.00	
Audited and Allowed	_, 20
	_, Chairperson
State of South Dakota) ss.	
County of Yankton	
The South Dakota Association of County Commissioners (Spayment which conforms to authority granted by law.	SDACC) certifies this to be a just and true claim for
	TOTAL CONTRIBUTION: \$1,000.00
	Total Dues Submitted:

This office will submit your payment to NACo on your behalf.

YANKTON COUNTY COMMISSION MEETING

October 3, 2023

The regular meeting of the Yankton County Commission was called to order by Vice-Chairman Wanda Howey-Fox at 6:00 p.m. on Tuesday, October 3, 2023.

Roll call was taken with the following Commissioners present: Ryan Heine, John Marquardt, Dan Klimisch, Don Kettering (via phone) and Wanda Howey-Fox.

There were no conflicts of interest reported by Commissioners.

Action 23326C: A motion was made by Marquardt and seconded by Heine to approve the meeting agenda with the following changes: move item 15 to item 4B and strike item 8. All present voted aye; motion carried, 5-0.

There were no public comments. Vice-Chair Fox closed public comment.

Action 23327C: A motion was made by Heine and seconded by Kettering to appoint Michelle Goeken to Director of Equalization at Grade 11 Step 4. Roll call vote was taken with Heine, Kettering, Marquardt and Fox voting aye; Klimisch voting nay; motion carried, 4-1.

Highway Superintendent Mike Sedlacek appeared for approval of the 5-Year Plan and to advertise for gravel bid.

Action 23328C: A motion was made by Marquardt and seconded by Klimisch to approve the Highway Superintendent to advertise for gravel bid. All present voted aye; motion carried, 5-0.

Action 23329C: A motion was made by Klimisch to approve the 5-Year Road Plan with an additional page added for "Special Projects" and listing 434th Street, Kaiser Road and 310th Street so those roads wouldn't be "forgotten". Motion died for lack of second.

Action 23330C: A motion was made by Marquardt and seconded by Heine to approve 5-Year Road Plan. All present voted aye; motion carried, 5-0.

The board discussed Knox Box Resolution presented by States Attorney Rob Klimisch. The board had concerns on where the boxes would be placed and the brand limitation. The board asked Mr. Klimisch to rewrite the resolution addressing these concerns and present it at next commission meeting.

Action 23331C: A motion was made by Marquardt and seconded by Klimisch to approve September 19, 2023 meeting minutes. All present voted aye; motion carried, 5-0.

Planning Commission: Gary Vetter appeared before the board to inform commissioners that a member of the planning commission will be on a ten (10) month work assignment and asked if there would be an issue with him calling in to be present for the planning commission meetings. The board had no issues.

Rezone: There was a first reading on the request from Yankton Land and Cattle to rezone a parcel in a Rural Transition District to a Commercial District (C). Said property is legally described as Lot 4, NE1/4, SE1/4, S24-T94-R56. The second reading of the rezone request will be at the next commission meeting on October 17, 2023.

Action 23332C: A motion was made by Klimisch and seconded by Heine to recess regular session and convene as Board of Adjustment. All present voted aye; motion carried. 5-0.

CUP Public Hearing: This was the time and place set for a public hearing for a Conditional Use Permit application from America Tower Corp. Applicant appeared telephonically. Applicant requested a permit to co-locate a new wireless carrier on an existing tower in an Agricultural District. Said property is legally described as W1/2, SW1/4 excepting Parcel A and N150 feet of the S776.5 feet of the W370.5 feet and Tract 2 Lucas Addition, SW1/4, W1/4 and excepting Tract 1 Lucas Addition Lot Four (4) SW1/4, SW1/4, in S31-T96-R55, hereinafter referred to as Mayfield Township, County of Yankton, State of South Dakota.

Action 23333Z: A motion was made by Klimisch and seconded by Heine to approve the Conditional Use Permit pursuant to Article 19, Section 1907 of the Yankton County Zoning Ordinance. Roll call vote was taken with Klimisch, Heine, Marquardt, Kettering and Fox voting aye; motion carried, 5-0.

Action 23334Z: A motion was made by Marquardt and seconded by Klimisch to recess Board of Adjustment and reconvene in regular session. All present voted aye; motion carried, 5-0.

Action 23335C: A motion was made by Marquardt and seconded Heine to approve the following claims: **Commissioners:** Don Kettering (Travel) \$82.62; Best Western Plus Ramkota Hotel (Travel) \$203.98; NFAA (Rentals) \$400.34; Dan Klimisch (Travel) \$82.62; John Marquardt (Supplies) \$64.53; AP Triton, LLC (Prof Services) \$3,932.00; Qualified Presort Services (Supplies) \$90.10; **Elections:** Qualified Presort Services (Supplies) \$63.64; Verizon (Rentals) \$280.07; **Court:** Patricia LaCroix (Minor) \$150.00; Youngberg Law, Prof. LLC (Prof Services) \$2,650.00; Youngberg Law, Prof. LLC (Prof Services) \$1,059.30; Fox Law Firm, PLLC (Prof Services) \$2,650.00; Juror (Fees) \$433.66; Horn Law Office, LLC (Prof Services) \$13,250.00; **Auditor:** McLeod's Printing & Office Supply (Supplies) \$189.90; Qualified Presort Services (Supplies) \$177.88; **Treasurer:** Qualified Presort Services (Supplies) \$168.31; **States Attorney:** Susan Adam (Prof Services) \$671.04; Lewis & Clark Behavioral Health Services (Diversion Expense) \$48.00; Qualified Presort Services (Supplies) \$4.83; Verizon (Utilities) \$90.97; **Government Center:** City of Yankton (Utilities) \$2,431.76; Mid-American Research Chemical (Supplies) \$594.29; JJ Benji (Supplies) \$88.50; JCL

Solutions (Supplies) \$114.99; Menards (Supplies) \$119.11; Menards (Maintenance) \$149.58; Olson's Pest Technicians (Maintenance) \$84.00; **Director of Equalization:** Michelle Goeken (Travel) \$579.44; Michelle Goeken (Supplies) \$23.34; Qualified Presort Services (Supplies) \$45.65; Andrea Wright (Travel) \$200.00; **Register of Deeds:** Executive Management Finance (Supplies) \$46.50; Qualified Presort Services (Supplies) \$46.55; **Veterans Service** Office: Qualified Presort Services (Supplies) \$15.64; Verizon (Utilities) \$42.07; Verizon (Rentals) \$40.01; Safety Center Building: Mark's (Maintenance) \$623.63; Bomgaars (Maintenance) \$36.77; Bomgaars (Supplies) \$358.12; City of Yankton (Utilities) \$836.63; Cole Papers, Inc. (Supplies) \$471.92; Johnson Controls, Inc. (Maintenance) \$208.79; Kaiser Appliance & Refrigeration (Maintenance) \$12.57; Menards (Supplies) \$88.47; Northwestern Energy (Utilities) \$10,384.08; Olson's Pest Technicians (Maintenance) \$137.00; Sheriff: Greq Jensen (Travel) \$140.00; Culligan (Supplies) \$4.00; Cardmember Services (Travel) \$436.48; Cardmember Services (Law Enforcement Equipment) \$218.49; Cardmember Services (Maintenance) \$27.59; Rod Pieper (Travel) \$194.65; EZ Duz It Laundry (Uniforms) \$40.00; TKK Electronics (Minor Equipment) \$24,022.00; Grafix Shoppe (Supplies) \$2,912.41; Northtown Automotive (Maintenance) \$1,072.01; Pennington County Jail (Travel) \$533.29; Qualified Presort Services (Maintenance Contract) \$155.70; County Jail: Avera Sacred Heart Hospital (Prof Services) \$262.85; Buhl's Cleaners (Uniforms) \$20.00; Scott Family Dentistry, Inc. (Prof Services) \$117.00; AARMS (Prof Services) \$175.00; Charm-Tex (Supplies) \$1,224.70; Cardmember Services (Supplies) \$253.51; Trinity Services Group (Food Services) \$9,887.26; EZ Duz It Laundry (Uniforms) \$120.00; Beadle County Sheriff's Department (Prof Services) \$190.00; Ophthalmology LTD (Prof Services) \$188.61; JCL Solutions (Supplies) \$1,785.81; SD Special Pay Plan (Salary) \$6,375.66; SD Special Pay Plan (Retirement) \$45.00; Yankton Rexall Drug Co. (Prof Services) \$4,447.36; **Juvenile Detention:** Minnehaha County Juvenile Detention Center (Rentals) \$9,268.62; Yankton Area Search and Rescue: NAPA Auto Parts of Yankton (Maintenance) \$23.97; Dive Rescue International (Maintenance) \$2,228.63; Care of Poor: Qualified Presort Services (Supplies) \$148.92; Contact Center: 2nd Half Allotment (Misc.) \$15,000.00; **Public Health Nurse:** Qualified Presort Services (Supplies) \$22.02; **Ambulance:** Sacred Heart Health Services (Prof Services) \$1,500.00; Stryker Sales Corporation (Maintenance) \$312.80; City of Yankton (Utilities) \$197.59; Credit Collection Services (Prof Services) \$206.25; Cintas (Maintenance) \$156.94; Amazon Capital Services (Supplies) \$153.33; MidAmerican Energy (Utilities) \$20.41; Northwestern Energy (Utilities) \$1,173.15; Practical Design Group (Supplies) \$2,465.00; Verizon (Utilities) \$561.45; **Mental Illness Board:** Val Larson (Hearings) \$43.50; Fox Law Firm, PLLC (Hearings) \$692.25; Mark Katterhagen (Hearings) \$43.50; Lincoln County Treasurer (Hearings) \$3,364.49; Luci Lewno (Hearings) \$221.63; County Extension: FP Mailing Solutions (Supplies) \$74.85; City of Yankton (Utilities) \$66.59; Hy-Vee (4-H) \$15.98; MidAmerican Energy (Utilities) \$9.83; Danielle Schurman (Travel) \$41.16; **Weed:** Menards (Maintenance) \$526.82; Overhead Door Company of Sioux City (Maintenance) \$365.50; Verizon (Utilities) \$24.87; Van Diest Supply Co. (Chemicals) \$2,369.95; **Planning and Zoning:** Qualified Presort Services (Supplies) \$24.03; Verizon (Utilities) \$42.07; **Highway:** Appeara (Supplies) \$158.70; Bomgaars (Supplies) \$68.60; Presto-X (Maintenance) \$144.01; City of Yankton (Utilities) \$272.13; NAPA Auto Parts of Yankton (Supplies) \$1,075.64; Coyote Chemical Company (Supplies) \$1,450.00; Knife River-South Dakota (Supplies) \$17,800.28; Dakota

Riggers (Supplies) \$122.70; CHS Inc. (Highway Fuel) \$5,006.66; Dakota Fluid Power, Inc. (Maintenance) \$187.50; Diamond Mowers, Inc. (Supplies) \$197.25; CMRS-FP (Rentals) \$25.00; Ulteig (Annual Projects) \$5,402.75; Denker Tool Services (Supplies) \$164.99; City of Yankton-Landfill (Utilities) \$11.00; Francotyp-Postalia, Inc. (Supplies) \$68.85; I State Truck Center (Supplies) \$1,069.64; Kaiser Appliance and Refrigeration (Supplies) \$122.71; Kimball Midwest (Supplies) \$157.44; LEAF (Supplies) \$124.98; Revier Pressure Washers (Supplies) \$32.60; Riverside Hydraulics & Labs (Supplies) \$269.18; SD Department of Transportation (Bridges) \$1,507.81; The Road Guy Construction Co. (Annual Projects) \$260,968.80; Verizon (Utilities) \$60.05; One Office Solution (Maintenance) \$35.00; One Office Solution (Supplies) \$59.59; B-Y Electric (Utilities) \$78.49; DirecTV (Utilities) \$95.99; Northwestern Energy (Utilities) \$767.03; **E911**: Clarity Telecom, LLC (Utilities) \$1,100.36; CenturyLink (Utilities) \$80.41; Midcontinent Communications (Utilities) \$115.39; SD Department of Public Safety (Utilities) \$3,090.00; Emergency Management: Verizon (Utilities) \$122.15; Riverside Technologies, Inc. (Minor Equipment) \$3,827.93; Marguardt/Skyway Transportation (Auto Equipment) \$3,000.00; Great America Financial Services (Rentals) \$159.72; MidAmerican Energy (Utilities) \$9.25; Two Way Solutions, Inc. (Maintenance) \$558.99; Verizon (Utilities) \$940.61; One Office Solution (Supplies) \$69.60; Yankton Computer and Network Services (LEPC Supplies) \$4,794.00; County Buildings: Menards (Misc.) \$111.59; Yankton Winnelson Company \$2,000.00; **24/7**: Precision Kiosk Technologies (Supplies) \$1,350.00; **M** & PR Fund: US Records Midwest LLC (Other) \$387.53; Non-Departmental: First National Bank (Rural Access-Mayfield) \$39,173.00; First National Bank (Rural Access-Walshtown) \$25,334.00. General Fund \$140,738.68; Road & Bridge \$297,505.37; Emergency Management \$13,482.25. All present voted aye; motion carried, 5-0.

Action 23336C: A motion was made by Kettering and seconded by Klimisch to approve the **September 2023 Gross Payroll: Commissioners:** \$6,104.70; **Court:** \$0.00; **Election:** \$0.00; Auditor: \$16,990.45; Treasurer: \$19,984.19; States Attorney: \$37,494.31; Government Buildings: \$5,968.55; Director of Equalization: \$19,152.17; Register of Deeds: \$17,806.40; Veterans Service: \$3,560.34; Courthouse & Safety Center: \$6,981.99; Sheriff: \$68,308.53; County Jail: \$90,096.53; Coroner: \$350.00; Juvenile: \$0.00; Nurse: \$2,847.46; Ambulance: \$77,083.48; WIC: \$1,549.45; Extension: \$8,573.43; **Soil Conservation:** \$2,898.83; **Weed:** \$8,119.54; **Planning & Zoning:** \$11,613.92; Road & Bridge: \$70,141.92; OEM: \$11,145.49; 24-7 Program: \$2,198.40. First Dakota National Bank \$35,353.11 (Withholding), First Dakota National Bank \$58,362.00 (FICA) First Dakota National Bank \$13,649.18 (Medicare), South Dakota Retirement System \$31,594.76 (Other Employees), South Dakota Retirement System \$27,986.36 (Sheriff/Jail/EMS), South Dakota Retirement System (Spouse Opt) \$188.46, South Dakota Retirement System (Supplemental) \$3,967.00, American Family Life Assurance Company (AFLAC) \$4,744.52, Nationwide Retirement Solutions \$69.44, Boston Mutual Life Insurance \$290.69, Colonial Life & Accident \$773.27, Medica Health Insurance \$60,291.33, Optilegra \$275.00, Delta Dental \$2,278.40, VSP Vision \$539.50, HealthEquity \$3,125.83. Gross Payroll \$489,027.08, Net Payroll \$363,775.42. All present voted aye; motion carried. All present voted aye; motion carried, 5-0.

Action 23337AUD: A motion was made by Klimisch and seconded by Marquardt to approve budgeted cash transfer of \$2,000,000.00 to Highway. All present voted aye; motion carried, 5-0.

There was no public comment. Vice-Chair Closed public comment.

Commissioner updates: Need for cyber-attack recognition and training.

Action 23338C: A motion was made by Heine and seconded by Kettering to adjourn. All present voted aye; motion carried, 5-0.

The next regular meeting will be Tuesday, October 17, 2023 at 6:00 p.m.

Wanda Howey-Fox, Vice-Chairman Yankton County Commission

ATTEST: **Patty Hojem**, County Auditor
Yankton County

10/13/2023 3:13 PM DIRECT PAYABLES DEPARTMENT PAYMENT REGISTER PAGE: 1 ITEMS PRINTED: PAID, UNPAID

VENDOR SET: 01 Yankton County

PACKET: 02299 KASI'S CLAIMS 10-17-2023

FUND : 101 GENERAL FUND DEPARTMENT: N/A NON-DEPARTMENTAL

BANK: ALL

VENDOR	NAME ITEM #	G/L ACCOUNT	DESCRIPTION	CHECK#	AMOUNT

01-18128	SD DEPARTMENT OF REVENU I-202310130715	101-4-34182	ASSESSOR COPIES		234.00
01-18128	SD DEPARTMENT OF REVENU I-202310130716	101-4-34212	FINGER PRINTS		67.27
01-18128	SD DEPARTMENT OF REVENU I-202310130717	101-4-34180	OTHER COPIES		1.17

DEPARTMENT 0000 NON-DEPARTMENTAL TOTAL: 302.44

10/13/2023 3:13 PM DIRECT PAYABLES DEPARTMENT PAYMENT REGISTER PAGE: 2 ITEMS PRINTED: PAID, UNPAID

VENDOR SET: 01 Yankton County

PACKET: 02299 KASI'S CLAIMS 10-17-2023

FUND : 101 GENERAL FUND

DEPARTMENT: 111 COMMISSIONERS BANK: ALL

VENDOR	NAME	ITEM #	G/L ACCOUNT	DESCRIPTION	CHECK#	AMOUNT

01-00975	DON KETTERING	I-202310130580	101-5-111-42600	SUPPLIES - COMMISSION		412.60
01-01200	CLARITY TELECOM, LLC	I-202310130687	101-5-111-42800	UTILITIES - COMMISSION		50.50
01-05065	FIRST BANKCARD	I-202310130597	101-5-111-42400	RENTALS - COMMISSION		51.00
01-14001	YANKTON COUNTY OBSERVER	I-202310130727	101-5-111-42300	PUBLISHING - COMMISSION		769.25
01-24003	YANKTON DAILY P & D	I-202310130722	101-5-111-42300	PUBLISHINGS - COMMISSION		441.60

DEPARTMENT 111 COMMISSIONERS TOTAL: 1,724.95

10/13/2023 3:13 PM DIRECT PAYABLES DEPARTMENT PAYMENT REGISTER PAGE: 3

VENDOR SET: 01 Yankton County

PACKET: 02299 KASI'S CLAIMS 10-17-2023

FUND : 101 GENERAL FUND

DEPARTMENT: 120 ELECTIONS BANK: ALL

VENDOR NAME ITEM # G/L ACCOUNT DESCRIPTION CHECK# AMOUNT

ITEMS PRINTED: PAID, UNPAID

01-16017 QUALIFIED PRESORT SERVI I-202310130705 101-5-120-42600 SUPPLIES - ELECTION 82.86

DEPARTMENT 120 ELECTIONS TOTAL: 82.86

10/13/2023 3:13 PM DIRECT PAYABLES DEPARTMENT PAYMENT REGISTER

PAGE: 4 ITEMS PRINTED: PAID, UNPAID

VENDOR SET: 01 Yankton County

PACKET: 02299 KASI'S CLAIMS 10-17-2023 FUND : 101 GENERAL FUND

DEPARTMENT: 130 COURT BANK: ALL

VENDOR	NAME	ITEM #	G/L ACCOUNT	DESCRIPTION	CHECK#	AMOUNT
01-01228	BLACKBURN & STEVENS PRO	I-202310130737	101-5-130-42200	PROF SERVICES - COURT		42.80
01-02892	PATRICIA LACROIX	I-202310130735	101-5-130-42230	MINOR - COURT		300.00
01-02892	PATRICIA LACROIX	I-202310130736	101-5-130-42230	MINOR - COURT		150.00
01-03977	JOSETTE LINDAHL	I-202310130534	101-5-130-42200	PROF SERVICES - COURT		1,500.00
			101-5-130-42210	JUROR FEES - COURT		57.14
			101-5-130-42210	JUROR FEES - COURT		55.10
			101-5-130-42210	JUROR FEES - COURT		50.00
			101-5-130-42210	JUROR FEES - COURT		55.10
			101-5-130-42210	JUROR FEES - COURT		55.10
			101-5-130-42210	JUROR FEES - COURT		58.16
			101-5-130-42210	JUROR FEES - COURT		55.10
			101-5-130-42210	JUROR FEES - COURT		53.06
			101-5-130-42210	JUROR FEES - COURT		52.04
			101-5-130-42210	JUROR FEES - COURT		51.02
			101-5-130-42210	JUROR FEES - COURT		52.04
			101-5-130-42210	JUROR FEES - COURT		51.02
			101-5-130-42210	JUROR FEES - COURT		52.04
			101-5-130-42210	JUROR FEES - COURT		52.04
			101-5-130-42210	JUROR FEES - COURT		52.04
			101-5-130-42210	JUROR FEES - COURT		70.40
			101-5-130-42210	JUROR FEES - COURT		67.34
01-10061	KENNEDY PIER LOFTUS & R	I-202310130738	101-5-130-42200	PROF SERVICES - COURT		1,693.35
01-10061	KENNEDY PIER LOFTUS & R	I-202310130740	101-5-130-42230	MINOR - COURT		316.05
01-11080	LACROIX LAW OFFICE	I-202310130731	101-5-130-42220	NEGLECTED - COURT		2,231.20
01-18170	DEPARTMENT OF HEALTH	I-202310130588	101-5-130-42210	LAB - COURT		955.00
01-18801	DEAN SCHAEFER	I-202310130732	101-5-130-42200	PROF SERVICES - COURT		644.00
01-18801	DEAN SCHAEFER	I-202310130733	101-5-130-42200	PROF SERVICES - COURT		531.00
01-22259	THOMSON REUTERS - WEST	I-202310130647	101-5-130-42600	SUPPLIES - COURT		1,040.42
			DEPART	CMENT 130 COURT	TOTAL:	10,342.56

10/13/2023 3:13 PM DIRECT PAYABLES DEPARTMENT PAYMENT REGISTER PAGE: 5 ITEMS PRINTED: PAID, UNPAID

VENDOR SET: 01 Yankton County

PACKET: 02299 KASI'S CLAIMS 10-17-2023

FUND : 101 GENERAL FUND

DEPARTMENT: 141 AUDITOR BANK: ALL

VENDOR	NAME	ITEM #	G/L ACCOUNT	DESCRIPTION	CHECK#	AMOUNT
01-01200	CLARITY TELECOM, LLC	I-202310130688	101-5-141-42800	UTILITIES - AUDITOR		121.00
01-05046	FARM & HOME PUBLISHERS,	I-202310130565	101-5-141-42600	SUPPLIES - AUDITOR		250.00
01-11049	LEAF	I-202310130626	101-5-141-42400	RENTALS - AUDITOR		183.35
01-16017	QUALIFIED PRESORT SERVI	I-202310130698	101-5-141-42600	SUPPLIES - AUDITOR		212.35
01-22241	ONE OFFICE SOLUTION	I-202310130633	101-5-141-42500	MAINTENANCE - AUDITOR		127.50
01-22241	ONE OFFICE SOLUTION	I-202310130634	101-5-141-42600	SUPPLIES - AUDITOR		159.75
01-22259	THOMSON REUTERS - WEST	I-202310130695	101-5-141-42600	SUPPLIES - AUDITOR		172.11
01-24003	YANKTON DAILY P & D	I-202310130723	101-5-141-42900	OTHER - AUDITOR		146.80
			DEPART	MENT 141 AUDITOR	TOTAL:	1,372.86

10/13/2023 3:13 PM DIRECT PAYABLES DEPARTMENT PAYMENT REGISTER PAGE: 6

VENDOR SET: 01 Yankton County

ITEMS PRINTED: PAID, UNPAID PACKET: 02299 KASI'S CLAIMS 10-17-2023

FUND ; 101 GENERAL FUND

DEPARTMENT: 142 TREASURER BANK: ALL

VENDOR	NAME	ITEM #	G/L ACCOUNT	DESCRIPTION	CHECK#	AMOUNT

01-01200	CLARITY TELECOM, LLC	I-202310130690	101-5-142-42800	UTILITIES - TREASURER		197.65
01-11049	LEAF	I-202310130628	101-5-142-42400	RENTALS - TREASURER		121.07
01-16017	QUALIFIED PRESORT SERVI	I-202310130697	101-5-142-42600	SUPPLIES - TREASURER		207.58

526.30 DEPARTMENT 142 TREASURER TOTAL:

10/13/2023 3:13 PM DIRECT PAYABLES DEPARTMENT PAYMENT REGISTER PAGE: 7

VENDOR SET: 01 Yankton County

PACKET: 02299 KASI'S CLAIMS 10-17-2023

FUND : 101 GENERAL FUND
DEPARTMENT: 143 DATA PROCESSING

DEPARTMENT: 143 DATA PROCESSING BANK: ALL

VENDOR	NAME	ITEM #	G/L ACCOUNT	DESCRIPTION	CHECK#	AMOUNT

01-00928	ANDERSEN TELECOM LLC	I-202310130547	101-5-143-42200	PROF SERVICES - DATA		831.64
01-01200	CLARITY TELECOM, LLC	I-202310130685	101-5-143-42800	UTILITIES - DATA		718.82
01-05065	FIRST BANKCARD	I-202310130596	101-5-143-42500	MAINTENANCE - DATA		48.09
01-12031	MILLER CONSULTING LLC	I-202310130529	101-5-143-42200	PROF SERVICES - DATA		1,100.00
			DEPART	MENT 143 DATA PROCESSING	TOTAL:	2,698.55

ITEMS PRINTED: PAID, UNPAID

10/13/2023 3:13 PM DIRECT PAYABLES DEPARTMENT PAYMENT REGISTER PAGE: 8

VENDOR SET: 01 Yankton County

PACKET: 02299 KASI'S CLAIMS 10-17-2023

FUND: 101 GENERAL FUND
DEPARTMENT: 151 STATES ATTORNEY

DEPARTMENT: 151 STATES ATTORNEY BANK: ALL

VENDOR	NAME	ITEM #	G/L ACCOUNT	DESCRIPTION	CHECK#	AMOUNT
01-00928	ANDERSEN TELECOM LLC	I-202310130551	101-5-151-42500	MAINTENANCE -	STATES ATTY	400.00
01-01404	CENTURY BUSINESS PRODUC	I-202310130555	101-5-151-42400	RENTALS - STAT	ES ATTY	200.97
01-01404	CENTURY BUSINESS PRODUC	I-202310130556	101-5-151-42500	MAINTENANCE -	STATES ATTY	282.62
01-02291	SATELLITE TRACKING OF P	I-202310130539	101-5-151-42610	DIVERSION EXPE	NSE - STATES AT	16.25
01-04361	PRESSING MATTERS	I-202310130554	101-5-151-42600	SUPPLIES - STA	TES ATTY	90.00
01-11005	LEWIS & CLARK BEHAVIORA	I-202310130587	101-5-151-42610	DIVERSION EXPE	NSE - STATES AT	48.00
01-22259	THOMSON REUTERS - WEST	I-202310130694	101-5-151-42600	SUPPLIES - STA	TES ATTY	201.58
01-24003	YANKTON DAILY P & D	I-202310130720	101-5-151-42900	OTHER - STATES	ATTY	266.44
			DEPART	MENT 151 STATES	ATTORNEY TOTAL:	1,505.86

ITEMS PRINTED: PAID, UNPAID

10/13/2023 3:13 PM DIRECT PAYABLES DEPARTMENT PAYMENT REGISTER PAGE: 9

VENDOR SET: 01 Yankton County

PACKET: 02299 KASI'S CLAIMS 10-17-2023 FUND : 101 GENERAL FUND

DEPARTMENT: 161 GOVERNMENT CENTER BANK: ALL

VENDOR	NAME	ITEM #	G/L ACCOUNT	DESCRIPTION	CHECK#	AMOUNT			
01-01200	CLARITY TELECOM, LLC	I-202310130693	101-5-161-42800	UTILITIES - GOVT CENTER		25.25			
01-03089	DETCO	I-202310130540	101-5-161-42600	SUPPLIES - GOVT CENTER		250.79			
01-04092	TRUGREEN	I-202310130532	101-5-161-42500	MAINTENANCE - GOVT CENTER		118.75			
01-07310	HANSEN LOCKSMITHING INC	I-202310130557	101-5-161-42500	MAINTENANCE - GOVT CENTER		14.00			
01-09120	JANSSEN'S GARBAGE SERVI	I-202310130524	101-5-161-42500	MAINTENANCE - GOVT CENTER		270.00			
01-09287	JCL SOLUTIONS	I-202310130609	101-5-161-42600	SUPPLIES - GOVT CENTER		179.54			
01-12167	MENARDS	I-202310130619	101-5-161-42600	SUPPLIES - GOVT CENTER		126.94			
01-12371	MIDAMERICAN ENERGY	I-202310130711	101-5-161-42800	UTILITIES - GOVT CENTER		644.89			
01-13001	NORTHWESTERN ENERGY	I-202310130713	101-5-161-42800	UTILITIES - GOVT CENTER		3,597.00			
01-22241	ONE OFFICE SOLUTION	I-202310130645	101-5-161-42600	SUPPLIES - GOVT CENTER		21.02			
			DEPARTM	MENT 161 GOVERNMENT CENTER	TOTAL:	5,248.18			

ITEMS PRINTED: PAID, UNPAID

10/13/2023 3:13 PM DIRECT PAYABLES DEPARTMENT PAYMENT REGISTER PAGE: 10

VENDOR SET: 01 Yankton County

PACKET: 02299 KASI'S CLAIMS 10-17-2023

FUND : 101 GENERAL FUND

DEPARTMENT: 162 DIRECTOR OF EQUALIZATION BANK: ALL

VENDOR	NAME	ITEM #	G/L ACCOUNT	DESCRIPTION	CHECK#	AMOUNT
01-00928	ANDERSEN TELECOM LLC	I-202310130549	101-5-162-42500	MAINTENANCE - DOE		125.00
01-01083	BEST WESTERN RAMKOTA HO	I-202310130574	101-5-162-42700	TRAVEL - DOE		605.00
01-01083	BEST WESTERN RAMKOTA HO	I-202310130575	101-5-162-42700	TRAVEL - DOE		605.00
01-01131	HANSON BRIGGS SPECIALTY	I-202310130604	101-5-162-42600	SUPPLIES - DOE		645.00
01-01200	CLARITY TELECOM, LLC	I-202310130692	101-5-162-42800	UTILITIES - DOE		193.50
01-04276	ZACH WAITER	I-202310130528	101-5-162-42700	TRAVEL - DOE		441.74
01-04360	COUNTRY INN & SUITES PI	I-202310130535	101-5-162-42700	TRAVEL - DOE		375.00
01-04363	NORTHERN PLAINS APPRAIS	I-202310130603	101-5-162-42700	TRAVEL - DOE		24.00
01-12418	MICROFILM IMAGING SYSTE	I-202310130624	101-5-162-42500	MAINTENANCE - DOE		120.00
01-16017	QUALIFIED PRESORT SERVI	I-202310130699	101-5-162-42600	SUPPLIES - DOE		61.04
01-22241	ONE OFFICE SOLUTION	I-202310130642	101-5-162-42500	MAINTENANCE - DOE		160.46
01-22241	ONE OFFICE SOLUTION	I-202310130643	101-5-162-42600	SUPPLIES - DOE		43.41

ITEMS PRINTED: PAID, UNPAID

DEPARTMENT 162 DIRECTOR OF EQUALIZATI TOTAL: 3,399.15

10/13/2023 3:13 PM DIRECT PAYABLES DEPARTMENT PAYMENT REGISTER PAGE: 11

VENDOR SET: 01 Yankton County

PACKET: 02299 KASI'S CLAIMS 10-17-2023

FUND : 101 GENERAL FUND

DEPARTMENT: 163 REGISTER OF DEEDS BANK: ALL

VENDOR NAME ITEM # G/L ACCOUNT DESCRIPTION CHEC	91//

01-01200 CLARITY TELECOM, LLC I-202310130691 101-5-163-42800 UTILITIES - ROD	172.92
01-07199 BRIAN HUNHOFF I-202310130572 101-5-163-42700 TRAVEL - ROD	82.62
01-16017 QUALIFIED PRESORT SERVI I-202310130700 101-5-163-42600 SUPPLIES - ROD	42.32
01-22241 ONE OFFICE SOLUTION I-202310130641 101-5-163-42500 MAINTENANCE - ROD	50.78

ITEMS PRINTED: PAID, UNPAID

DEPARTMENT 163 REGISTER OF DEEDS TOTAL: 348.64

10/13/2023 3:13 PM DIRECT PAYABLES DEPARTMENT PAYMENT REGISTER PAGE: 12 ITEMS PRINTED: PAID, UNPAID

VENDOR SET: 01 Yankton County

PACKET: 02299 KASI'S CLAIMS 10-17-2023

FUND : 101 GENERAL FUND

DEPARTMENT: 165 VETERANS SERVICE OFFICER BANK: ALL

VENDOR	NAME	ITEM #	G/L ACCOUNT	DESCRIPTION	CHECK#	AMOUNT
01-00928	ANDERSEN TELECOM LLC	I-202310130553	101-5-165-42500	MAINTENANCE - VSO		150.00
01-01200	CLARITY TELECOM, LLC	I-202310130686	101-5-165-42800	UTILITIES - VSO		25.25
01-11049	LEAF	I-202310130631	101-5-165-42400	RENTALS - VSO		59.15
01-16017	QUALIFIED PRESORT SERVI	I-202310130702	101-5-165-42600	SUPPLIES - VSO		15.64
01-22241	ONE OFFICE SOLUTION	I-202310130644	101-5-165-42500	MAINTENANCE - VSO		8.64

DEPARTMENT 165 VETERANS SERVICE OFFIC TOTAL: 258.68

VENDOR SET: 01 Yankton County

PACKET: 02299 KASI'S CLAIMS 10-17-2023

FUND : 101 GENERAL FUND

DEPARTMENT: 169 SAFETY CENTER BUILDING BANK: ALL

VENDOR	NAME	ITEM #	G/L ACCOUNT	DESCRIPTION	CHECK#	AMOUNT
HHARRASH						
01-01200	CLARITY TELECOM, LLC	I-202310130679	101-5-169-42800	UTILITIES - SAFETY CENTER		811.16
01-02001	CITY OF YANKTON	I-202310130613	101-5-169-42800	DUMPSTER FEES - SAFETY CENTER		128.00
01-02084	COLE PAPERS INC.	I-202310130612	101-5-169-42600	SUPPLIES - SAFETY CENTER		332.08
01-03089	DETCO	I-202310130541	101-5-169-42600	SUPPLIES - SAFETY CENTER		250.79
01-04092	TRUGREEN	I-202310130531	101-5-169-42500	MAINTENANCE - SAFETY CENTER		93.87
01-10330	KONE INC	I-202310130530	101-5-169-42500	MAINTENANCE - SAFETY CENTER		347.64
01-12167	MENARDS	I-202310130620	101-5-169-42600	SUPPLIES - SAFETY CENTER		224.29

ITEMS PRINTED: PAID, UNPAID

DEPARTMENT 169 SAFETY CENTER BUILDING TOTAL: 2,187.83

VENDOR SET: 01 Yankton County

PACKET: 02299 KASI'S CLAIMS 10-17-2023

FUND : 101 GENERAL FUND

BANK: ALL DEPARTMENT: 211 SHERIFF

VENDOR	NAME	ITEM #	G/L ACCOUNT	DESCRIPTION	CHECK#	AMOUNT

01-01131	HANSON BRIGGS SPECIALTY	I-202310130707	101-5-211-42200	PROF SERVICES - SHERIFF		109.04
01-02001	CITY OF YANKTON	I-202310130614	101-5-211-42610	FUEL - SHERIFF		2,901.71
01-02830	THE COLLISION CENTER	I-202310130559	101-5-211-42500	MAINTENANCE - SHERIFF		2,081.00
01-12167	MENARDS	I-202310130622	101-5-211-42500	MAINTENANCE - SHERIFF		5.48
01-16017	QUALIFIED PRESORT SERVI	I-202310130706	101-5-211-42520	MAINTENANCE CONTRACT - SHERII	3	169.61
01-18951	SECURITY SHREDDING SERV	I-202310130525	101-5-211-42500	MAINTENANCE - SHERIFF		35.00
01-22241	ONE OFFICE SOLUTION	I-202310130636	101-5-211-42520	MAINTENANCE CONTRACT - SHERII	7	78.24
01-22241	ONE OFFICE SOLUTION	I-202310130637	101-5-211-42600	SUPPLIES - SHERIFF		14.99
01-24004	YANKTON MEDICAL CLINIC	I-202310130545	101-5-211-42200	PROF SERVICES - SHERIFF		80.00
			DEPARTM	MENT 211 SHERIFF	TOTAL:	5,475.07

ITEMS PRINTED: PAID, UNPAID

10/13/2023 3:13 PM DIRECT PAYABLES DEPARTMENT PAYMENT REGISTER PAGE: 15 PAGE: 15 ITEMS PRINTED: PAID, UNPAID

VENDOR SET: 01 Yankton County

PACKET: 02299 KASI'S CLAIMS 10-17-2023 FUND : 101 GENERAL FUND

DEPARTMENT: 212 COUNTY JAIL BANK: ALL

VENDOR	NAME	ITEM #	G/L ACCOUNT	DESCRIPTION	CHECK#	AMOUNT
01-00269	AVERA SACRED HEART HOSP	I-202310130542	101-5-212-42200	PROF SERVICES - JAIL		926.56
01-00269	AVERA SACRED HEART HOSP	I-202310130543	101-5-212-42200	PROF SERVICES - JAIL		304.59
01-00269	AVERA SACRED HEART HOSP	I-202310130544	101-5-212-42200	PROF SERVICES - JAIL		954.61
01-00269	AVERA SACRED HEART HOSP	I-202310130576	101-5-212-42200	PROF SERVICES - JAIL		230.00
01-00402	AVERA MEDICAL GROUP	I-202310130577	101-5-212-42200	PROF SERVICES - JAIL		675.00
01-01383	SCOTT FAMILY DENTISTRY,	I-202310130570	101-5-212-42200	PROF SERVICES - JAIL		429.00
01-01383	SCOTT FAMILY DENTISTRY,	I-202310130571	101-5-212-42200	PROF SERVICES - JAIL		743.00
01-02428	JERRY SORBEL	I-202310130560	101-5-212-42200	PROF SERVICES - JAIL		440.00
01-02483	CULLIGAN	I-202310130710	101-5-212-42210	FOOD SERVICES - JAIL		53.96
01-03678	TRINITY SERVICES GROUP	I-202310130567	101-5-212-42210	FOOD SERVICES - JAIL		91.64
01-03678	TRINITY SERVICES GROUP	I-202310130568	101-5-212-42210	FOOD SERVICES - JAIL		5,000.53
01-03678	TRINITY SERVICES GROUP	I-202310130569	101-5-212-42210	FOOD SERVICES - JAIL		4,874.20
01-04354	BEADLE COUNTY SHERIFF'S	I-202310130563	101-5-212-42200	PROF SERVICES - JAIL		475.00
01-09287	JCL SOLUTIONS	I-202310130605	101-5-212-42600	SUPPLIES - JAIL		68.51
01-09287	JCL SOLUTIONS	I-202310130606	101-5-212-42600	SUPPLIES - JAIL		68.51
01-09287	JCL SOLUTIONS	I-202310130607	101-5-212-42600	SUPPLIES - JAIL		1,582.90
01-09287	JCL SOLUTIONS	I-202310130608	101-5-212-42600	SUPPLIES - JAIL		49.76
01-12167	MENARDS	I-202310130623	101-5-212-42600	SUPPLIES - JAIL		26.91
01-14005	OLSON'S PEST TECHNICIAN	I-202310130714	101-5-212-42500	MAINTENANCE - JAIL		155.00
01-15051	PHARMCHEM INC.	I-202310130564	101-5-212-42600	SUPPLIES - JAIL		2,683.80
01-15104	CORRECTIONAL RISK SERVI	I-202310130591	101-5-212-42220	INMATE INSURANCE - JAIL		2,108.00
01-15104	CORRECTIONAL RISK SERVI	I-202310130592	101-5-212-42220	INMATE INSURANCE - JAIL		2,160.00
01-22241	ONE OFFICE SOLUTION	I-202310130638	101-5-212-42600	SUPPLIES - JAIL		89.49
01-24002	YANKTON REXALL DRUG CO.	I-202310130533	101-5-212-42200	PROF SERVICES - JAIL		2,421.79
			DEPART	MENT 212 COUNTY JAIL	TOTAL:	26,612.76

VENDOR SET: 01 Yankton County

PACKET: 02299 KASI'S CLAIMS 10-17-2023

FUND : 101 GENERAL FUND

DEPARTMENT: 226 YANKTON AREA SEARCH & RES BANK: ALL

VENDOR NAME ITEM # G/L ACCOUNT DESCRIPTION CHECK# AMOUNT

ITEMS PRINTED: PAID, UNPAID

01-05065 FIRST BANKCARD I-202310130601 101-5-226-42600 SUPPLIES - YSAR 36.28

DEPARTMENT 226 YANKTON AREA SEARCH & TOTAL: 36.28

VENDOR SET: 01 Yankton County

PACKET: 02299 KASI'S CLAIMS 10-17-2023

FUND : 101 GENERAL FUND
DEPARTMENT: 411 CARE OF POOR

DEPARTMENT: 411 CARE OF POOR BANK: ALL

VENDOR NAME ITEM # G/L ACCOUNT DESCRIPTION CHECK# AMOUNT
01-16017 QUALIFIED PRESORT SERVI I-202310130704 101-5-411-42600 SUPPLIES - POOR RELIEF 72.75

PAGE: 17

ITEMS PRINTED: PAID, UNPAID

DEPARTMENT 411 CARE OF POOR TOTAL: 72.75

VENDOR SET: 01 Yankton County

PACKET: 02299 KASI'S CLAIMS 10-17-2023

FUND : 101 GENERAL FUND

DEPARTMENT: 421 PUBLIC HEALTH NURSE BANK: ALL

VENDOR	NAME	ITEM #	G/L ACCOUNT	DESCRIPTION	CHECK#	AMOUNT
	CLARITY TELECOM, LLC		101-5-421-42800	UTILITIES - NURSE		201.93
01-16017	QUALIFIED PRESORT SERVI	I-202310130703	101-5-421-42600	SUPPLIES - NURSE		23.29

ITEMS PRINTED: PAID, UNPAID

DEPARTMENT 421 PUBLIC HEALTH NURSE TOTAL: 225.22

PAGE: 19 10/13/2023 3:13 PM DIRECT PAYABLES DEPARTMENT PAYMENT REGISTER

ITEMS PRINTED: PAID, UNPAID

VENDOR SET: 01 Yankton County

PACKET: 02299 KASI'S CLAIMS 10-17-2023 FUND : 101 GENERAL FUND

DEPARTMENT: 424 AMBULANCE BANK: ALL

VENDOR	NAME	ITEM #	G/L ACCOUNT	DESCRIPTION	CHECK#	AMOUNT
01-00069	A-OX WELDING SUPPLY CO.	I-202310130582	101-5-424-42600	SUPPLIES - AMBULANCE		230.00
01-00069	A-OX WELDING SUPPLY CO.	I-202310130583	101-5-424-42600	SUPPLIES - AMBULANCE		12.90
01-00069	A-OX WELDING SUPPLY CO.	I-202310130584	101-5-424-42600	SUPPLIES - AMBULANCE		117.24
01-00069	A-OX WELDING SUPPLY CO.	I-202310130585	101-5-424-42400	RENTALS - AMBULANCE		234.95
01-00090	KOPETSKY'S ACE HARDWARE	I-202310130618	101-5-424-42600	SUPPLIES - AMBULANCE		39.89
01-00269	AVERA SACRED HEART HOSP	I-202310130521	101-5-424-42600	SUPPLIES - AMBULANCE		358.71
01-00928	ANDERSEN TELECOM LLC	I-202310130552	101-5-424-42500	MAINTENANCE - AMBULANCE		950.00
01-01200	CLARITY TELECOM, LLC	I-202310130681	101-5-424-42800	UTILITIES - AMBULANCE		141.82
01-01902	BOUND TREE MEDICAL LLC	I-202310130581	101-5-424-42600	SUPPLIES - AMBULANCE		2,029.50
01-02001	CITY OF YANKTON	I-202310130615	101-5-424-42600	SUPPLIES - AMBULANCE		868.43
01-03820	AMAZON CAPITAL SERVICES	I-202310130546	101-5-424-42600	SUPPLIES - AMBULANCE		479.70
01-04364	SDEMSA	I-202310130696	101-5-424-42700	TRAVEL - AMBULANCE		365.00
01-05065	FIRST BANKCARD	I-202310130593	101-5-424-42600	SUPPLIES - AMBULANCE		500.51
01-05065	FIRST BANKCARD	I-202310130594	101-5-424-42700	TRAVEL - AMBULANCE		256.82
01-09120	JANSSEN'S GARBAGE SERVI	I-202310130523	101-5-424-42500	MAINTENANCE - AMBULANCE		330.00
01-11049	LEAF	I-202310130629	101-5-424-42400	RENTALS - AMBULANCE		24.39
01-12167	MENARDS	I-202310130621	101-5-424-42600	SUPPLIES - AMBULANCE		131.76
01-12167	MENARDS	I-202310130718	101-5-424-42600	SUPPLIES - AMBULANCE		70.23
01-12167	MENARDS	I-202310130719	101-5-424-42600	SUPPLIES - AMBULANCE		53.97
01-19064	TIRE MUFFLER ALIGNMENT	I-202310130725	101-5-424-42500	MAINTENANCE - AMBULANCE		36.40
01-24003	YANKTON DAILY P & D	I-202310130721	101-5-424-42300	PUBLISHINGS - AMBULANCE		272.68
			DEPART	MENT 424 AMBULANCE	TOTAL:	7,504.90

VENDOR SET: 01 Yankton County

PACKET: 02299 KASI'S CLAIMS 10-17-2023

FUND : 101 GENERAL FUND

DEPARTMENT: 441 MENTLLY HANDICAPPED BANK: ALL

VENDOR NAME ITEM # G/L ACCOUNT DESCRIPTION CHECK# A

01-03276 DAKOTABILITIES I-202310130562 101-5-441-00000 MISC. - MENTALLY HANDICAPPED 540.00 01-18215 SD ACHIEVE dba LIFESCAP I-202310130526 101-5-441-00000 MISC. - MENTALLY HANDICAPPED 120.00

ITEMS PRINTED: PAID, UNPAID

DEPARTMENT 441 MENTLLY HANDICAPPED TOTAL: 660.00

DEPARTMENT 441 MENTEDI NANDICAFFED TOTAL. 000.00

PAGE: 21 10/13/2023 3:13 PM DIRECT PAYABLES DEPARTMENT PAYMENT REGISTER

VENDOR SET: 01 Yankton County

PACKET: 02299 KASI'S CLAIMS 10-17-2023 FUND : 101 GENERAL FUND

BANK: ALL DEPARTMENT: 445 MENTAL ILLNESS BOARD

VENDOR	NAME	ITEM #	G/L ACCOUNT	DESCRIPTION	CHECK#	AMOUNT
01-04100 01-04365 01-10061 01-10118 01-11005 01-11092	FOX LAW FIRM, PLLC BILL SCHAEFFER KENNEDY PIER LOFTUS & R MARK KATTERHAGEN LEWIS & CLARK BEHAVIORA LUCILLE M. LEWNO	I-202310130729	101-5-445-00000 101-5-445-00000 101-5-445-00000 101-5-445-00000 101-5-445-00000 101-5-445-00000	HEARINGS - MENTAL ILLNESS	=======================================	242.25 18.00 492.20 18.00 1,278.00 440.00
			DEPARTME	NT 445 MENTAL ILLNESS BOARD	TOTAL:	2,488.45

ITEMS PRINTED: PAID, UNPAID

VENDOR SET: 01 Yankton County

PACKET: 02299 KASI'S CLAIMS 10-17-2023

FUND : 101 GENERAL FUND

DEPARTMENT: 525 SENIOR CITIZENS

BANK: ALL

VENDOR NAME ITEM # G/L ACCOUNT DESCRIPTION CHECK# AMOUNT

ITEMS PRINTED: PAID, UNPAID

01-02001 CITY OF YANKTON I-202310130518 101-5-525-00000 3RD QTR FEES - SENIOR CITIZEN 5,114.33

DEPARTMENT 525 SENIOR CITIZENS TOTAL: 5,114.33

VENDOR SET: 01 Yankton County

PACKET: 02299 KASI'S CLAIMS 10-17-2023

FUND : 101 GENERAL FUND

DEPARTMENT: 611 COUNTY EXTENSION

BANK: ALL

VENDOR	NAME	ITEM #	G/L ACCOUNT	DESCRIPTION	CHECK#	AMOUNT
=======						
01-00090	KOPETSKY'S ACE HARDWARE	I-202310130616	101-5-611-42600	SUPPLIES - EXTENSION		31.96
01-02520	KATIE DOTY	I-202310130573	101-5-611-42700	TRAVEL - EXTENSION		227.52
01-11049	LEAF	I-202310130627	101-5-611-42400	RENTALS - EXTENSION		210.93
01-13001	NORTHWESTERN ENERGY	I-202310130712	101-5-611-42800	UTILITIES - EXTENSION		296.24
			DEDARTMEN	UT C11 COUNTY EXTENSION	TOTAL.	766 65

ITEMS PRINTED: PAID, UNPAID

DEPARTMENT 611 COUNTY EXTENSION TOTAL: 766.65

VENDOR SET: 01 Yankton County

PACKET: 02299 KASI'S CLAIMS 10-17-2023

FUND : 101 GENERAL FUND

DEPARTMENT: 615 WEED BANK: ALL

VENDOR	NAME	ITEM #	G/L ACCOUNT	DESCRIPTION	CHECK#	AMOUNT
01-05065	FIRST BANKCARD	I-202310120515	101-5-615-42700	TRAVEL - WEED		68.11
01-10007	KAISER APPLIANCE & REFR	I-202310120516	101-5-615-42600	SUPPLIES - WEED		47.56
01-22241	ONE OFFICE SOLUTION	I-202310120517	101-5-615-42600	SUPPLIES - WEED		15.66

ITEMS PRINTED: PAID, UNPAID

DEPARTMENT 615 WEED TOTAL: 131.33

10/13/2023 3:13 PM DIRECT PAYABLES DEPARTMENT PAYMENT REGISTER PAGE: 25 ITEMS PRINTED: PAID, UNPAID

VENDOR SET: 01 Yankton County

PACKET: 02299 KASI'S CLAIMS 10-17-2023

FUND : 101 GENERAL FUND

DEPARTMENT: 711 PLANNING & ZONING BANK: ALL

The State of the S							
VENDOR	NAME	TTEM #	G/I. ACCOUNT	DESCRIPTION	CHECK#	AMOUNT	

VENDOR	NAME	TIEM #	G/L ACCOUNT	DESCRIPTION	CHECK# AMOUNT
========					
01-00928	ANDERSEN TELECOM LLC	I-202310130550	101-5-711-42200	PROF SERVICES - ZONING	275.00
01-01200	CLARITY TELECOM, LLC	I-202310130689	101-5-711-42800	UTILITIES - ZONING	50.50
01-05065	FIRST BANKCARD	I-202310130595	101-5-711-42700	TRAVEL - ZONING	28.00
01-12418	MICROFILM IMAGING SYSTE	I-202310130625	101-5-711-42500	MAINTENANCE - ZONING	70.00
01-16017	QUALIFIED PRESORT SERVI	I-202310130701	101-5-711-42600	SUPPLIES - ZONING	1.57
01-24003	YANKTON DAILY P & D	I-202310130724	101-5-711-42300	PUBLISHING - ZONING	218.15

DEPARTMENT 711 PLANNING & ZONING TOTAL: 643.22

FUND 101 GENERAL FUND TOTAL: 79,729.82

VENDOR SET: 01 Yankton County

PACKET: 02299 KASI'S CLAIMS 10-17-2023

FUND : 201 ROAD & BRIDGE

DEPARTMENT: 311 HIGHWAY CONSTRUCTION & MA BANK: ALL

VENDOR	NAME	ITEM #	G/L ACCOUNT	DESCRIPTION	CHECK#	AMOUNT

01-01013	B-Y WATER DISTRICT	I-202310120497	201-5-311-42800	UTILITIES - HWY		78.00
01-01200	CLARITY TELECOM, LLC	I-202310130680	201-5-311-42800	UTILITIES - HWY		72.98
01-02008	NAPA AUTO PARTS OF YANK	I-202310120498	201-5-311-42600	SUPPLIES - HWY		111.01
01-02157	CERTIFIED LABORATORIES	I-202310120499	201-5-311-42600	SUPPLIES - HWY		1,068.38
01-03969	CM TOOLS LLC	I-202310120500	201-5-311-42600	SUPPLIES - HWY		61.50
01-04125	TITAN MACHINERY - YANKT	I-202310120501	201-5-311-42600	SUPPLIES - HWY		616.89
01-04358	PLATINUM CHEMICALS, INC	I-202310120502	201-5-311-42600	SUPPLIES - HWY		446.00
01-05242	FASTENAL INDUSTRIAL & C	I-202310120503	201-5-311-42600	SUPPLIES - HWY		133.58
01-09014	JEBRO INC.	I-202310120504	201-5-311-42900	ANNUAL PROJECTS - HWY		271,543.41
01-09120	JANSSEN'S GARBAGE SERVI	I-202310120505	201-5-311-42800	UTILITIES - HWY		50.00
01-12167	MENARDS	I-202310120506	201-5-311-42600	SUPPLIES - HWY		18.99
01-12371	MIDAMERICAN ENERGY	I-202310120507	201-5-311-42800	UTILITIES - HWY		30.71
01-17226	RIVERSIDE HYDRAULICS &	I-202310120508	201-5-311-42600	SUPPLIES - HWY		307.37
01-18310	STAN HOUSTON EQUIPMENT	I-202310120509	201-5-311-43900	SECONDARY ROADS - HWY		3,712.50
01-18541	SPENCER QUARRIES INC	I-202310120510	201-5-311-43900	SECONDARY ROADS - HWY		74,703.56
01-18745	SOUTHEASTERN ELECTRIC C	I-202310120511	201-5-311-42800	UTILITIES - HWY		32.04
01-19005	TRUCK TRAILER SALES SER	I-202310120512	201-5-311-42600	SUPPLIES - HWY		33.50
01-22241	ONE OFFICE SOLUTION	I-202310120513	201-5-311-42600	SUPPLIES - HWY		52.41
01-24003	YANKTON DAILY P & D	I-202310120514	201-5-311-42300	PUBLISHING - HWY		8.16
			DEPARTME	NT 311 HIGHWAY CONSTRUCTION	& TOTAL.	353 080 99
			DELAKTION		interestation	333,000.33
			DIMO	and pour correct	TOTAL.	252 000 00
i			FUND	201 ROAD & BRIDGE	TOTAL:	353,080.99

ITEMS PRINTED: PAID, UNPAID

PAGE: 27 10/13/2023 3:13 PM DIRECT PAYABLES DEPARTMENT PAYMENT REGISTER ITEMS PRINTED: PAID, UNPAID

VENDOR SET: 01 Yankton County

PACKET: 02299 KASI'S CLAIMS 10-17-2023 FUND : 207 EMERGENCY 911 FUND

BANK: ALL DEPARTMENT: 225 LOCAL EMERGENCY PLANNING

VENDOR	NAME	ITEM #	G/L ACCOUNT	DESCRIPTION	CHECK#	AMOUNT
01-01200 01-01200 01-02001 01-02001 01-06224	CLARITY TELECOM, LLC CLARITY TELECOM, LLC CITY OF YANKTON CITY OF YANKTON GOLDEN WEST TELECOMMUNI	I-202310130682 I-202310130683 I-202310130519 I-202310130520 I-202310130561	207-5-225-42800 207-5-225-42800 207-5-225-42200 207-5-225-42200 207-5-225-42800	UTILITIES - E911 UTILITIES - E911 3RD QTR FEES - E911 PROF SERVICES - E911 UTILITIES - E911		146.08 412.20 33,149.50 329.00 147.14
		**********	DEPARTME	NT 225 LOCAL EMERGENCY PLANN	I TOTAL:	34,183.92

FUND 207 EMERGENCY 911 FUND TOTAL: 34,183.92

10/13/2023 3:13 PM DIRECT PAYABLES DEPARTMENT PAYMENT REGISTER PAGE: 28 ITEMS PRINTED: PAID, UNPAID

VENDOR SET: 01 Yankton County

PACKET: 02299 KASI'S CLAIMS 10-17-2023 FUND : 226 EMERGENCY MANAGEMENT

BANK: ALL DEPARTMENT: 222 EMERGENCY MANAGEMENT

VENDOR	NAME	ITEM #	G/L ACCOUNT	DESCRIPTION	CHECK#	AMOUNT
========						
01-00090	KOPETSKY'S ACE HARDWARE	I-202310130617	226-5-222-42600	SUPPLIES - EDS		194.39
01-01012	B-Y ELECTRIC	I-202310130586	226-5-222-42800	UTILITIES - EDS		53.00
01-04120	VERIZON	I-202310130708	226-5-222-42800	UTILITIES - EDS		122.15
01-04295	AT & T MOBILITY	I-202310130590	226-5-222-42800	UTILITIES - EDS		40.04
01-05065	FIRST BANKCARD	I-202310130598	226-5-222-42600	SUPPLIES - EDS		987.58
01-05065	FIRST BANKCARD	I-202310130599	226-5-222-42200	PROF SERVICES - EDS		86.60
01-05065	FIRST BANKCARD	I-202310130600	226-5-222-42700	TRAVEL - EDS		1,104.16
01-05065	FIRST BANKCARD	I-202310130602	226-5-222-42620	LEPC SUPPLIES - EDS		100.77
01-11049	LEAF	I-202310130630	226-5-222-42400	RENTALS - EDS		127.44
01-12132	MIDCONTINENT COMMUNICAT	I-202310130589	226-5-222-42800	UTILITIES - EDS		172.84
01-19247	TABOR LUMBER COOPERATIV	I-202310130578	226-5-222-42600	SUPPLIES - EDS		278.18
01-19247	TABOR LUMBER COOPERATIV	I-202310130579	226-5-222-42200	MAINTENANCE - EDS		70.05
01-22241	ONE OFFICE SOLUTION	I-202310130639	226-5-222-42600	SUPPLIES - EDS		179.97
01-22241	ONE OFFICE SOLUTION	I-202310130640	226-5-222-42500	MAINTENANCE - EDS		29.60
			DEPARTME	NT 222 EMERGENCY MANAGEMENT	TOTAL:	3,546.77

			FUND	226 EMERGENCY MANAGEMENT	TOTAL:	3,546.77

VENDOR SET: 01 Yankton County

PACKET: 02299 KASI'S CLAIMS 10-17-2023

FUND : 233 COUNTY BUILDING

DEPARTMENT: 920 GOVERNMENT BUILDINGS

BANK: ALL

VENDOR	NAME	ITEM #	G/L ACCOUNT	DESCRIP	PTION	CHECK#	AMOUNT
01-02483	CULLIGAN	I-202310130709	233-5-920-00000	MISC	COUNTY BUILDINGS		219.00
01-02514	MOD PAINTING	I-202310130558	233-5-920-00000	MISC	COUNTY BUILDINGS		1,500.00
01-04023	ECHO GROUP	I-202310130610	233-5-920-00000	MISC	COUNTY BUILDINGS		1,111.20
01-04023	ECHO GROUP	I-202310130611	233-5-920-00000	MISC	COUNTY BUILDINGS		111.20
			DEPARTME	ENT 920	GOVERNMENT BUILDINGS	TOTAL:	2,941.40
			FUND	233	COUNTY BUILDING	TOTAL:	2,941.40

ITEMS PRINTED: PAID, UNPAID

PAGE: 30 DIRECT PAYABLES DEPARTMENT PAYMENT REGISTER 10/13/2023 3:13 PM ITEMS PRINTED: PAID, UNPAID

VENDOR SET: 01 Yankton County

PACKET: 02299 KASI'S CLAIMS 10-17-2023

FUND : 248 24/7 SOBRIETY FUND

BANK: ALL DEPARTMENT: 212 24/7 PROGRAM

VENDOR	NAME	ITEM #	G/L ACCOUNT	DESCRIPTION	CHECK#	AMOUNT
=======			=================		.===========	=========
01-03707	PRECISION KIOSK TECHNO	L I-202310130566	248-5-212-42600	SUPPLIES - 24/7		1,350.00

DEPARTMENT 212 24/7 PROGRAM TOTAL: 1,350.00

FUND 248 24/7 SOBRIETY FUND TOTAL: 1,350.00

VENDOR SET: 01 Yankton County

PACKET: 02299 KASI'S CLAIMS 10-17-2023

FUND : 250 M & P R FUND

DEPARTMENT: 163 MOD & PRESERV RELIEF BANK: ALL

VENDOR	NAME	ITEM #	G/L ACCOUNT	DESCRIE	PTION	CHECK#	AMOUNT
	ANDERSEN TELECOM LLC	I-202310130548		M & PR			100.00
01-22241	ONE OFFICE SOLUTION	I-202310130646	250-5-163-42900	M & PR	FUND		253.81
			DEPARTMEN	NT 163	MOD & PRESERV RELIEF	TOTAL:	353.81
			**************			******	

PAGE: 31

ITEMS PRINTED: PAID, UNPAID

FUND 250 M & P R FUND TOTAL: 353.81

VENDOR SET: 01 Yankton County

PACKET: 02299 KASI'S CLAIMS 10-17-2023

FUND: 759 CLEARING FUND
DEPARTMENT: N/A NON-DEPARTMENTAL

DEPARTMENT: N/A NON-DEPARTMENTAL BANK: ALL

 VENDOR
 NAME
 ITEM #
 G/L ACCOUNT
 DESCRIPTION
 CHECK#
 AMOUNT

 01-02291
 SATELLITE TRACKING OF P I-202310130538
 759-4-34216
 TRACKING MONITORS - JAIL
 305.50

 01-18405
 BYRON NOGELMEIER
 I-202310130536
 759-4-34216
 CAM DAILY FEE
 2,345.00

DEPARTMENT 0000 NON-DEPARTMENTAL TOTAL: 2,650.50

FUND 759 CLEARING FUND TOTAL: 2,650.50

ITEMS PRINTED: PAID, UNPAID

VENDOR SET: 01 Yankton County

PACKET: 02299 KASI'S CLAIMS 10-17-2023

FUND : 767 FIRE/ROAD DISTRICT

BANK: ALL DEPARTMENT: 000 MISC

VENDOR NAME ITEM # G/L ACCOUNT DESCRIPTION CHECK# AMOUNT

PAGE: 33

ITEMS PRINTED: PAID, UNPAID

01-14001 YANKTON COUNTY OBSERVER I-202310130726 767-5-000-00000 PUBLISHING - MISC.

DEPARTMENT 000 MISC TOTAL: 22.92

FUND 767 FIRE/ROAD DISTRICT TOTAL: 22.92

VENDOR SET: 01 Yankton County

PACKET: 02299 KASI'S CLAIMS 10-17-2023

FUND : 768 ST WIDE 24/7 SOBRIETY FUN

DEPARTMENT: N/A NON-DEPARTMENTAL

PAGE: 34

ITEMS PRINTED: PAID, UNPAID

BANK: ALL

VENDOR NAME ITEM # G/L ACCOUNT DESCRIPTION CHECK# AMOUNT
01-18405 BYRON NOGELMEIER I-202310130537 768-4-34230 STATE PARTICIPATION FEE 204.00

DEPARTMENT 0000 NON-DEPARTMENTAL TOTAL: 204.00

FUND 768 ST WIDE 24/7 SOBRIETY TOTAL: 204.00

REPORT GRA TOTAL: 478,064.13

10/13/2023 3:26 PM DIRECT PAYABLES DEPARTMENT PAYMENT REGISTER PAGE: 1 ITEMS PRINTED: PAID, UNPAID

VENDOR SET: 01 Yankton County

PACKET: 02304 10-17-2023 HARMELINK CLAI

FUND : 101 GENERAL FUND

DEPARTMENT: 130 COURT BANK: ALL

VENDOR	NAME	ITEM #	G/L ACCOUNT	DESCRIPTION	CHECK#	AMOUNT

01-02896	HARMELINK & FOX LAW OFF	I-202310130758	101-5-130-42200	PROF SERVICES - COURT		906.19
01-02896	HARMELINK & FOX LAW OFF	T-202310130759	101-5-130-42200	PROF SERVICES - COURT		471.38
			DEPARTME	NT 130 COURT	TOTAL:	1,377.57
2252222		72507073207327732 72 7				

FUND 101 GENERAL FUND TOTAL: 1,377.57

REPORT GRA TOTAL: 1,377.57

Patty Hojem

From:

Cameron, Maria < Maria. Cameron@state.sd.us>

Sent:

Friday, September 29, 2023 10:47 AM

To:

Patty Hojem

Cc:

Smith, Tracy

Subject:

Flu Clinics

Hi Patty,

Will the county be providing flu shots this year for county employees? #48 00

We are having 3 flu clinics in October. 10/03 1-4:30

10/10 1-4:30

10/24 9-12



Maria Cameron, Clerical

Community Health Office | Yankton County Office of Family & Child Services SOUTH DAKOTA DEPARTMENT OF HEALTH 605.260.4400 Option 1 | 321 West 3rd Street, Yankton SD 57078 |







Every South Dakotan Fiealthy and Strong

Confidentiality Note: The information contained in this e-mail is confidential or privileged material and is intended only for use by the individual or entity to whom they are addressed. Use or distribution of information contained in this document by any other individual or entity not intended to receive this is strictly prohibited. If you have received this e-mail in error, please notify the sender thereof and delete the message. South Dakota Department of Health.

ILLUSTRATION 18

AUDITOR'S MONTHLY SETTLEMENT WITH TREASURER

YANKTON COUNTY

September 30, 2023

	CASH ON HAND IN TREASURER'S OFFICE:	
	SILVER AND PENNIES	\$0.31
	ONES	\$12.00
	FIVES	\$15.00
	TENS	\$20.00
	TWENTIES	\$1,640.00
	FIFTIES	\$1,700.00
	HUNDREDS	\$3,300.00
	CASH ITEMS	\$170.20
	CHECKS (SEE ATTACHED TAPE)	\$107,058.59
	OFFICE CHANGE	\$1,430.00
	TOTAL CASH ON HAND	\$115,346.10
	CHECKING ACCOUNT BALANCES:	
	FIRST DAKOTA NATIONAL BANK	\$7,130,643.93
	SAVINGS ACCOUNT BALANCES:	
	1ST DAKOTA NATIONAL BANK CR CARD	\$2,547,784.21
	COR TRUST BANK GAYVILLE	\$662,765.76
	COR TRUST BANK YANKTON	
	FIRST NATIONAL BANK, YANKTON	\$604,908.35
	FIRST INTERSTATE	\$517,156.35
	WELLS FARGO BANKS	\$370,076.00
	CERTIFICATES OF DEPOSIT:	
	1ST DAKOTA NATIONAL BANK	\$1,000,000.00
	COR TRUST BANK YANKTON	\$250,616.38
	FIRST INTERSTATE	\$500,000.00
	INVESTMENTS:	
	OTHER ACCOUNT BALANCES:	
	BAD CHECKS	\$4,556.31
	GRAND TOTAL CASH AND BALANCES GENERAL LEDGER CASH AND INVESTMENT BALANCES BY FUNDS: GENERAL FUND TRUST AND AGENCY FUNDS	\$13,703,853.39
	CENERAL LEDGER CACLLAND INVESTMENT DALANCES DV FLINDS	
. 0	CENERAL LEDGER CASH AND INVESTIGIENT BALANCES BY FUNDS:	¢10.272.040.42
5	DENERAL FUND	\$10,373,848.43
1 - 8	SPECIAL FUND	\$590,131.51
100	TRUST AND AGENCY FUNDS	\$2,734,714.48
100	GRAND TOTAL GENERAL LEDGER CASH AND INVESTMENTS	\$13,698,694.42
	tattel Losen	10/11/23
	COUNTY AUDITOR SIGNATURE	DATE
	W4/2×1/	10-11-23
	lay Came	
	COUNTY TREASURER SIGNATURE	DATE

10-03-2023 11:36 AM YANKTON

YANKTON COUNTY, SOUTH DAKOTA
POOLED CASH REPORT

PAGE: 1

AS OF: SEPTEMBER 30TH, 2023

		BEGINNING	CURRENT	CURRENT	
FUND ACCOUNT	# ACCOUNT NAME	BALANCE	ACTIVITY	BALANCE	
CLAIM ON CASH					
101-10100	GENERAL CASH & DEPOSITS	10,733,445.39	(359,596.96)	10,373,848.43	
201-10100	ROAD & BRIDGE CASH & DEPOSITS	95,992.71	(1,525,425.03)	(1,429,432.32)	
07-10100	E911	363,950.19	362.74	364,312.93	
10-10100	JAIL BLDG CASH & DEPOSITS	673,676.88	1,309.32	674,986.20	
26-10100	EMERGENCY MANAGEMENT	40,836.13	3,018.87	43,855.00	
29-10100	DOMESTIC ABUSE	11,713.51	730.27	12,443.78	
33-10100	COUNTY BUILDING	184,728.63	(403.22)	184,325.41	
43-10100	HISTORICAL PRESERVATION	9,220.60	3,117.95	12,338.55	
48-10100	24/7 FUND	79,336.21	7,127.61	86,463.82	
50-10100	M & P R FUND	128,673.87	(436.56)	128,237.31	
90-10100	AMERICAN RESCUE PLAN	0.00	0.00	0.00	
95-10100	RURAL ACCESS INFRASTRUCTURE	511,606.50	994.33	512,600.83	
03-10100	CAP PROJECT SAFETY CENTER	0.00	0.00	0.00	
04-10100	CAP PROJECT ROAD & BRDGE	0.00	0.00	0.00	
06-10100	CAP PROJECT - NAPA JUNCTION	0.00	0.00	0.00	
02-10100	DEBT SERVICE-SAFETY CENTER	424,983.74		442,246.41	
03-10100	Debt Service - Highway Blq		,		
04-10100	DEBT SERVICE - NAPA JUNCTION	0.00	0.00 225,909.81	0.00	
		252,374.93		478,284.74	
04-10100	COUNTY LAW LIBRARY	73.48	243.00	316.48	
05-10100	TOWER FUND	13,358.41	0.00	13,358.41	
21-10100	DISTRICT SCHOOLS	190,082.09		612,280.18	
23-10100	CITIES & TOWNS	37,888.60		110,880.08	
25-10100	TOWNSHIPS	24,588.91	13,435.78	38,024.69	
33-10100	ROAD DISTRICTS	0.00	0.00	0.00	
34-10100	BOND DEPOSITS	0.00	0.00	0.00	
35-10100	DELINQUENT TAXES	26,787.03	(462.16)	26,324.87	
36-10100	MUNICIPALITIES	0.00	0.00	0.00	
39-10100	SPECIAL ASSESSMENTS	0.00	0.00	0.00	
40-10100	DRAINAGE DITCHES	439,588.99	1,478.00	441,066.99	
42-10100	STATE MOTOR	1,212,070.18	(702,518.87)	509,551.31	
48-10100	LOCAL EMERGENCY PLANNING	4,460.25	0.00	4,460.25	
57-10100	SPECIAL HIGHWAY	0.00	0.00	0.00	
59-10100	CLEARING FUND	121,473.01	(117,313.83)	4,159.18	
63-10100	REDEMPTION	114.85	0.00	114.85	
64-10100	RC & D LOWER JAMES	4,620.00	0.00	4,620.00	
67-10100	FIRE/ROAD DISTRICT	100.00	0.00	100.00	
68-10100	Statewide 24/7 Sobriety Prog	2,620.00	(64.00)	2,556.00	
69-10100	M & PR Fund	0.00	0.00	0.00	
70-10100	OTHER SPECIALS	11,072.59	19,194.24	30,266.83	
71-10100	W 11TH IMPROVEMENT ZONE		685.00		
OTAL CLAIM O	N CASH	15,614,855.89	(1,916,161.47)	13,698,694.42	
ASH IN BANK	- POOLED CASH				
000 10050	MOMAT CACH ON HAND	E0 000 00	E0 004 05	110 105 1	
	TOTAL CASH ON HAND		50,224.91		
	Pooled Cash Checking		(2,139,756.75)		
999-10200	CHECKING CREDIT CARD	0.00			
999-10300	SAVINGS ACCOUNT BALANCES	6,279,936.67	173,370.37	6,453,307.04	

1	0-	0	3	-2	0	2	3	1	1	:	3	6	Α

YANKTON COUNTY, SOUTH DAKOTA
POOLED CASH REPORT

PAGE: 2

AS OF: SEPTEMBER 30TH, 2023

FUND ACCOUNT# ACCOUNT NAME	BEGINNING BALANCE	CURRENT ACTIVITY	CURRENT BALANCE
999-10400 CD'S ACCOUNT BALANCE	0.00	0.00	0.00
999-10500 BAD CHECKS	4,556.31	0.00	4,556.31_
SUBTOTAL CASH IN BANK - POOLED CASH	15,614,855.89	(1,916,161.47)	13,698,694.42
WAGES PAYABLE			
999-20400 WAGES PAYABLE	0.00	0.00	0.00_
SUBTOTAL WAGES PAYABLE	0.00	0.00	0.00
TOTAL CASH IN BANK - POOLED CASH		(1,916,161.47)	, ,
DUE TO OTHER FUNDS - POOLED CASH			
999-20300 DUE TO OTHER FUNDS	15,614,855.89	(_1,916,161.47)	13,698,694.42
TOTAL DUE TO OTHER FUNDS		(1,916,161.47)	13,698,694.42
	==========	=========	=========