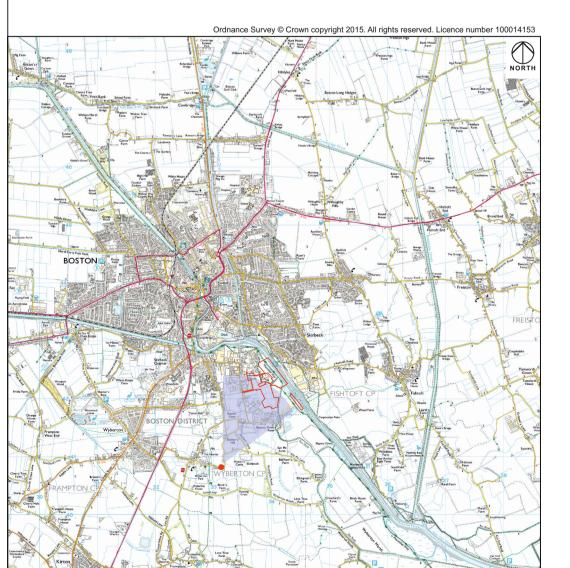
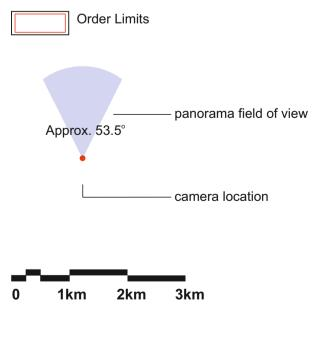


View 14: Looking north east from Church Lane at Wyberton Park near property Denemere





View 14 **Existing View**

Notes ·Print at A1 ·View flat at a comfortable arm's length

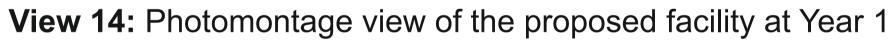
Grid reference: E533122, N340821 Elevation: 3m AOD Direction of centre of view: 34° Field of view: 53.5° (HFOV), 18.2° (VFOV) Distance to site boundary: 1.2m

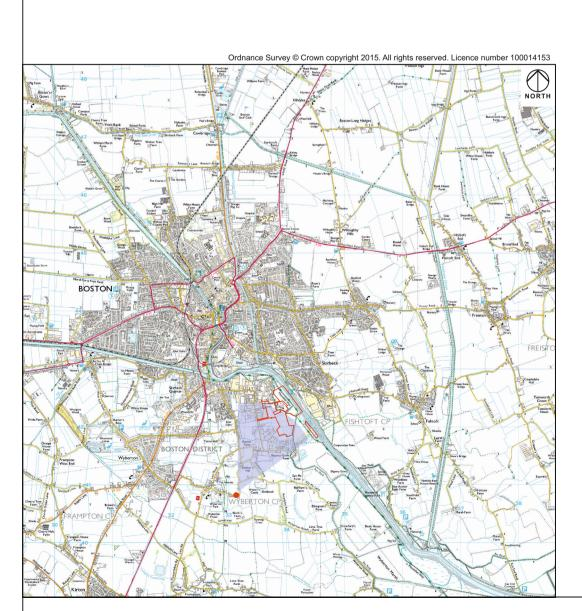
Camera body: Nikon D600 Lens: 50mm prime Camera height above ground level: 1.7m Time and date of photo: 14:37, 18/10/2018 Weather conditions: High cloud, clear visibility

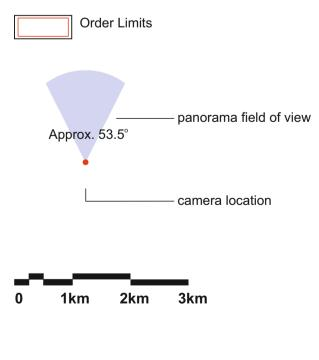


Project BOSTON ALTERNATIVE ENERGY FACILITY ENVIRONMENTAL STATEMENT Drawing Title PHOTOMONTAGE 06 VIEW 14 FROM CHURCH LANE Figure: 9.20 (sheet 1 of 3) Date: March 2021









View 14 Year 1 View

Notes ·Print at A1 ·View flat at a comfortable arm's length
·The above panoramic image has been digitally merged together from multiple photographs

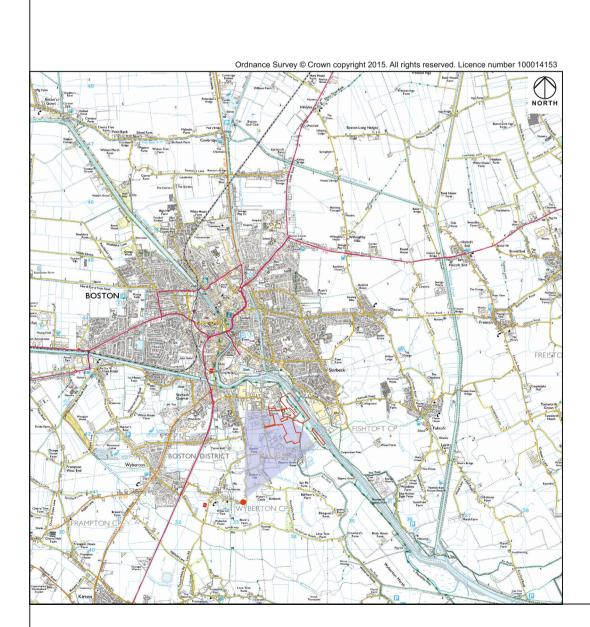
Grid reference: E533122, N340821 **Elevation:** 3m AOD **Direction of centre of view:** 34° Field of view: 53.5° (HFOV), 18.2° (VFOV) Distance to site boundary: 1.2m Camera body: Nikon D600 Lens: 50mm prime Camera height above ground level: 1.7m Time and date of photo: 14:37, 18/10/2018 Weather conditions: High cloud, clear visibility




Project BOSTON ALTERNATIVE ENERGY FACILITY ENVIRONMENTAL STATEMENT Drawing Title PHOTOMONTAGE 06 VIEW 14 FROM CHURCH LANE Date: March 2021 Figure: 9.20 (sheet 2 of 3)



View 14: Photomontage view of the proposed facility at Year 15 illustrating the potential effect of long term established woodland planting (green blocks)





View 14 Year 15 View

Notes Print at A1 ·View flat at a comfortable arm's length •The above panoramic image has been digitally merged together from multiple photographs

Grid reference: E533122, N340821 Elevation: 3m AOD Direction of centre of view: 34° Field of view: 53.5° (HFOV), 18.2° (VFOV) Distance to site boundary: 1.2m Camera body: Nikon D600 Lens: 50mm prime Camera height above ground level: 1.7m Time and date of photo: 14:37, 18/10/2018 Weather conditions: High cloud, clear visibility



Project BOSTON ALTERNATIVE ENERGY FACILITY ENVIRONMENTAL STATEMENT Drawing Title PHOTOMONTAGE 06 VIEW 14 FROM CHURCH LANE Figure: 9.20 (sheet 3 of 3) Date: March 2021