


# BLUE-GREEN ALGAL BLOOM WEEKLY UPDATE

REPORTING JUNE 4 - JUNE 10, 2021

Satellite imagery provided by NOAA - Images are impacted by cloud cover.

A value of 0.004 is nominally equivalent to approximately 20-30 ug/L chlorophyll a of cyanobacteria, and 0.06 would be in the 300-500 ug/L chlorophyll a range. Please keep in mind that bloom potential is subject to change due to rapidly changing environmental conditions or satellite inconsistencies (i.e., wind, rain, temperature or stage).

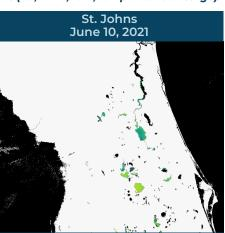


# Lake Okeechobee June 10, 2021

Lake Okeechobee was partially obscured by cloud cover in the 6/10 satellite imagery and showed moderate to high bloom potential on approximately 40% of the lake, with the heaviest accumulation along the northwestern charaline.

# St. Lucie Estuary June 10, 2021

No bloom potential was observed in visible portions of the St. Lucie river or estuary; however, algal bloom conditions were observed on the C44 canal downstream of the S308 structure.



Satellite imagery from 6/10 showed moderate bloom potential over all of Lake George and on the St. Johns River immediately downstream from Lake George to Palmo Cove and in the western portion of Doctors Lake.

There were 53 reported site visits in the past seven days (6/4 - 6/10), with 53 samples collected. Algal bloom conditions were observed by the samplers at 28 of the sites.

On 6/8 and 6/10, Florida Department of Environmental Protection (DEP) staff collected water samples at 14 locations in the area near Port Manatee in Tampa Bay in response to the Piney Point emergency release. Cyanotoxins were not detected in the 6/8 samples, and the 6/10 sample results are pending. For daily updates and sampling data results, please visit ProtectingFloridaTogether.org/PineyPointUpda

On 6/7, South Florida Water Management District (SFWMD) staff collected samples from C43 Canal – S77 (upstream); C-43 Canal – S79 (upstream); Lake Okeechobee – FEBIN. The C43 Canal – S77 (upstream) and C-43 Canal – S79 (upstream); Lake Okeechobee – FEBIN. The C43 Canal – S77 (upstream) and C-43 Canal – S79 (upstream); Lake Okeechobee – FEBIN. The C43 Canal – S79 (upstream); Lake Okeechobee

On 6/7, DEP staff sampled M-Canal - Saminole Pratt Whitney Road; L-8 Tieback Canal; Lake Okeechobee - S308 (lakeside); and C-44 Canal - S308 (canal side). Only the C-44 Canal - S308 (canal side) sample had a dominant algal taxon, Microcystis aeruginosa, or cyanotoxins detected (trace, 0.81 ppb).

On 6/7, Southwest Florida Water Management District staff collected a sample from the Withlacoochee River - Nobleton. The sample was dominated by Dolichospermum circinale and had no cyanotoxins detected.

On 6/8, SFWMD staff collected samples from the C51 – S155; C51 – Bridge at Military Trail; C44 – S80 (upstream); and Taylor Creek – 100 Yards Upstream of S390. Only the Taylor Creek – 100 Yards Upstream of S390 sample had a dominant algal taxon, Microcystis acruginosa. The C51 – S155 and C51 – Bridge at Military Trail samples had trace levels (0.13 ppb) of microcystins, respectively, while the C44 – S80 (upstream) and Taylor Creek – 100 Yards Upstream of S390 samples had no cyanotoxins detected.

On 6/8 and 6/9, SFWMD staff collected samples from Lake Okeechobee at the following stations. Cyanotoxin results follow each station name: KISSRO.0 (trace, 0.73 ppb); L22 (trace, 0.73 ppb); L201 (trace, 0.78 ppb); L201 (trace, 0.78 ppb); L004 (trace, 0.78 ppb); L004 (trace, 0.78 ppb); L005 (trace, 0.78 ppb); L005 (trace, 0.78 ppb); L006 (trace, 0.78 ppb); L006 (trace, 0.78 ppb); L201 (trace, 0.78 ppb); L202 (trace, 0.78 ppb); L203 (non-detect); L240 (non-detect); L240 (non-detect); L240 (non-detect); L254 (non-detect); L2554 (non-detect); L2554 (non-detect); L25554 (non-detect); L25555555 (non-detect); L2556 (non-detect); L2566 (trace, 0.78 ppb); L2566

On 6/8, Highlands County staff collected a sample from Huckleberry Lake - Canal Entrance. The sample was co-dominated by Microcystis aeruginosa and Microcystis wesenbergii and had a trace level (0.32 ppb) of microcystins detected.

On 6/8, St. Johns River Water Management District (SJRWMD) staff collected a sample from Lake Weir - 60 Meters North of Center. The sample was co-dominated by Cylindrospermopsis raciborskii and Planktolyngbya limnetica. No cyanotoxins were detected.

On 6/9 and 6/10, DEP staff collected samples from Lake Howell – SW Corner; Lake Eustis – NW Corner; Dead River – Residential Canal South of US 441; Orange River – Manatee Park; Caloosahatchee River – Baron Park; Caloosahatchee River – Baron Park; Caloosahatchee River – Sebastian Court; and Caloosahatchee River – South Olga Drive. The Lake Howell – SW Corner and Lake Eustis – NW Corner samples were dominated by Microcystis aeruginosa and had a trace level (0.60 ppb) and non-detect level of microcystins detected, respectively. The Dead River – Residential Canal South of US 441 sample was co-dominated by Microcystis aeruginosa and Cylindrospermopsis raciborskii and had a trace level (0.27 ppb) of microcystins detected. Sample results are pending for Orange River – Manatee Park; Caloosahatchee River – Baron Park; Caloosahatchee River – Sebastian Court; and Caloosahatchee River – South Olga Drive.

On 6/9 and 6/10, SJRWMD staff collected samples at Crescent Lake - Mouth of Dunns Creek, Stick Marsh - North and Blue Cypress Lake - Center. The Crescent Lake - Mouth of Dunns Creek sample did not have a dominant algal taxon and no cyanotoxins were detected. The Blue Cypress Lake - Center and Stick Marsh - North sample results are pending.

On 6/3, DEP staff collected samples from Caloosahatchee River - Labelle; Caloosahatchee River - Sebastian Court Canal; Caloosahatchee River - South Olga Drive; and Orange River - Manatee Park. All sites except for Orange River - Manatee Park were dominated by Microcystis aeruginosa and each had trace levels (0.65 ppb, 0.52 ppb and 0.778 ppb, respectively). The Orange River - Manatee Park sample was dominated by Cylindrospermopsis raciborskii and had a trace level (0.45 ppb) of microcystin

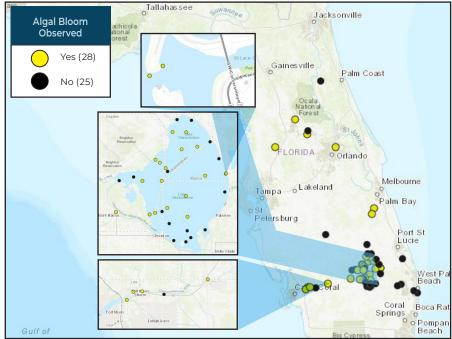
On 6/3, DEP staff collected samples at Lake Otis - Boat Ramp, Lake Haines - Four Lakes Dock and Lake Myra - 202 Baker Road. The Lake Otis - Boat Ramp and Lake Haines - Four Lakes Dock samples had no dominant algal taxon and had trace (0.78 ppb) and non-detect levels of microcystins, respectively. The Lake Myra – 202 Baker Road sample was dominated by Cylindrospermopsis raciborskii and had no cyanotoxins detected.

This is a high-level summary of the sampling events for the reported week. For all field visit and analytical result details, please refer to the complete algal bloom map with data table by clicking the "Field and Lab Details" Quick Link from the Algal Bloom Dashboard. Different types of blue-green algal bloom species can look different and have different impacts. However, regardless of species, many types of blue-green algae can produce toxins that can make you or your pets sick if swallowed or possibly cause skin and/or eye irritation due to contact. We advise staying out of water where algae is visibly present as specks or mats or where water is discolored pea-green, blue-green or brownish-red. Additionally, pets or livestock should not come into contact with the algal bloom-impacted water, or the algal bloom material or fish on the shoreline.

# LAKE OKEECHOBEE OUTFLOWS

# As of June 10 West (S-79) 1,000 Pulse Constant Atlantic Ocean \*Updates are generally made on Fridays. Weekly Inflow 5,017 Weekly Outflow -977 LAKE OKEECHOBEE

# SITE VISITS FOR BLUE-GREEN ALGAE



REPORT ALGAL BLOOMS

# REPORTS FROM HOTLINE

12

16

18

# **HUMAN ILLNESS**

Florida Poison Control Centers can be reached 24/7 at 800-222-1222 (DOH provides grant funding to the Florida Poison Control Centers)

## **OTHER PUBLIC HEALTH CONCERNS**

## 8 CONTACT DOH

(DOH county office)



FloridaHealth.gov/ all-county-locations.html

# **SALTWATER BLOOM**

- Observe stranded wildlife or a fish kill
- Information about red tide and other saltwater algal blooms

# CONTACT FWC 800-636-0511 (fish kills)

888-404-3922 (wildlife Alert)

MyFWC.com/RedTide

# **FRESHWATER BLOOM**

- Observe an algal bloom in a lake or freshwater river
- Information about bluegreen algal blooms



855-305-3903 (to report freshwater blooms)

FloridaDEP.gov/AlgalBloom