VIRGINIA:

BEFORE THE VIRGINIA GAS AND OIL BOARD

IN RE:

SUPPLEMENTAL ORDER REGARDING DOCKET NUMBER VGOB 21-0420-4237

ELECTIONS: UNIT VS-16 (herein Subject Drilling Unit)

REPORT OF BOARD

FINDINGS AND ORDER

This Supplemental Order is entered by the Board *sua sponte* in the form authorized by the Board at hearings held on February 15, 1994 and June 16, 1992; and this Supplemental Order is being recorded for the purpose of supplementing the Order previously in the captioned matter on April 20, 2021 which was recorded at Instrument 210000591 in the Office of the Clerk of the Circuit Court of Buchanan County, Virginia, on May 20, 2021 (herein "Board Order") and completing the record regarding elections.

Findings: The Board finds that:

The Board Order directed POCAHONTAS GAS LLC (herein "Designated Operator") to mail copies of the Board Order to all Respondents whose interests, if any, were pooled by the said Board Order;

The Designated Operator filed its affidavit of elections disclosing that it had mailed a true and correct copy of the Board's Order to all Respondents whose interests, if any, were pooled by said Board Order;

The Board Order required each Respondent whose interests, if any, were pooled by the terms of said Board Order to make an election within thirty (30) days after the date of mailing or recording, as applicable, of said Order; the affidavit of elections filed herein and annexed hereto as Exhibit A states: (i) whether each Respondent has made or failed to make a timely election; (ii) the nature of any election(s) made; and (iii) whether, by reason of a failure to elect or to timely elect one or more Respondents are deemed, under the terms of the Board's Order, to have leased all their rights, title, interests, estates and claims in Subject Drilling Unit to the Applicant;

That the affidavit of elections annexed hereto with the Exhibits submitted therewith identifies the Respondent(s) making a timely election, if any; identifies the Respondent(s), if any, who are deemed to have leased; identifies the conflicting interests and claims which require escrow; identifies the interests and claims, if any, requiring escrow under Virginia Code section 45.1-361.21.D.; and identifies the Respondents, if any, who may be dismissed by reason of having leased or entered into a voluntary agreement with the Applicant.

The affidavit of elections indicates whether or not the escrow of funds is required with regard to Unit VS-16

<u>Order</u>: By this Order, the Board orders the Designated Operator to tender, consistent with and in accordance with the findings set forth at paragraph 2. above and the annexed affidavit of elections with Exhibits thereto, any funds subject to escrow and instructs the Escrow Agent, First Bank & Trust Company

667 West Main Street Abingdon VA 24210 or any successor named by the Board to establish interest bearing escrow account(s), IRS Tax Identification Number 54-1629506, in accordance with the information set forth in the affidavit of elections with Exhibits thereto, to receive funds and account to the Board therefore.

<u>Mailing of Order and Filing of Affidavit</u>: The Designated Operator under the captioned Order or shall file an affidavit with the Secretary of the Board within ten (10) days after the date of receipt of this Order stating that a true and correct copy of this Order was mailed to each Respondent whose interests or claims are subject to escrow and whose address is known within seven (7) days from the date of receipt of this Order.

<u>Conclusion</u>: Therefore, the findings and all terms and provisions set forth above be and hereby are granted and IT IS SO ORDERED.

Effective Date: This Order shall be effective on the date of its execution.

210000968

DONE AND EXECUTED this 30 day of July, 2021 by a majority of the Virginia Gas and Oil Board.

) and I Katuft

Interim Chairman, Donald L. Ratliff

DONE AND PERFORMED this 30 day of July, 2021 by Order of the Virginia Gas and Oil Board.

B. Skaupa

James P. Skorupa Principal Executive to the staff, Virginia Gas and Oil Board

COMMONWEALTH OF VIRGINIA COUNTY OF RUSSELL

Acknowledged on this 30th day of 5^{uly}, 2021, personally before me a notary public in and for the Commonwealth of Virginia, appeared Donald L. Ratliff, being duly sworn did depose and say that he is the Interim Chairman of the Virginia Gas and Oil Board and James P. Skorupa, being duly sworn did depose and say that he is Principal Executive to the staff of the Virginia Gas and Oil Board, that they executed the same and was authorized to do so.

Sarah Jessee Gilmer, Notary Public 262946

My Commission expires: July 31, 2025



Page Number 3.

VIRGINIA:

210000968

Exhibit A

BEFORE THE VIRGINIA GAS AND OIL BOARD

IN RE:

Application of Pocahontas Gas LLC for Pooling of Interests in Unit VS-16 VGOB 21-0420-4237 in the Garden District of Buchanan County, Virginia

AFFIDAVIT OF POCAHONTAS GAS LLC (herein "Designated Operator") REGARDING ELECTIONS, ESCROW AND SUPPLEMENTAL ORDER

Sherri R. Scott, being first duly sworn on oath, deposes and says:

That your affiant is employed by CNX Resources, Inc., as a Manager – Land Records, Division Orders, & Pooling and is duly authorized to make this affidavit on behalf of POCAHONTAS GAS LLC, the designated operator,

That the Order entered on April 20, 2021, by the Virginia Gas and Oil Board (hereinafter "Board") regarding the captioned CBM Unit required the Applicant to mail a true and correct copy of said Order to each person pooled by the Order;

That within seven (7) days of receipt of an executed copy of the Order referred to at paragraph 2. above, your affiant caused a true and correct copy of said Order to be mailed via the United States Postal Service to each Respondent named in the captioned Application, whose address was known, and to all persons, if any, who were added as Respondents at the hearing held in the captioned matter; that proof of such mailing has previously been tendered to the Division of Gas and Oil, the Office of the Gas and Oil Inspector, at Lebanon, Virginia;

That the Order of the Board in the captioned matter required all persons pooled thereby to tender their written elections to the Unit Operator within thirty (30) days of the date the Order was recorded in the counties identified above; that said Order was recorded on May 20, 2021;

That the designated operator POCAHONTAS GAS LLC has established procedures to review all mail received and all written documents received other than by mail to ascertain whether parties whose interests have been pooled have made a written election, in a timely fashion, as required by the captioned Order; that said procedures were followed to identify the elections, if any, made with regard to the Subject Unit; that the following persons delivered, by mail or otherwise, written elections the Unit Operator, within the thirty day elections period:

None

That respondents identified in Exhibit B-3 hereto are, having failed to make any election, deemed to have leased their coalbed methane rights, interests and claims to Applicant, all as provided in the Board's Order of April 20, 2021;

See attached Exhibit B-3

That the rights, interests and claims of the following persons are subject to escrow under the Board's Order pooling the captioned Unit, Board Regulations and the Code of Virginia:

None

That after the pooling hearing held in the captioned matter, the following persons have leased or entered into a voluntary agreement with the Designated Operator:

None

That to the extent any of said persons listed in Exhibit B-2 have rights, interests and claims which are subject to escrow, they should be dismissed as respondents; the Operator requests that the following persons be dismissed as Respondents:

None

That the persons identified in Exhibit EE attached hereto have entered into royalty split agreements, which allows the Applicant/Designated Operator to pay them directly without the need to escrow funds which would otherwise be in conflict.

None

That pursuant to the provisions of VAC 25-160-70.A.10. and C. and VAC 25-160-80 the annexed supplemental order sets forth the interests and claims that require escrow of funds pursuant to Virginia Code sections 45.1-361.21.D. and 45.1-361.22.A.3. and 4.

Dated at Cedar Bluff, Virginia, this 20 day of July 2021. Sherri R. Scott

STATE OF VIRGINIA COUNTY OF TAZEWELL


Taken, subscribed and sworn to before me by Sherri R. Scott as a Manager - Land Records, Division Orders, & Pooling for CNX Resources

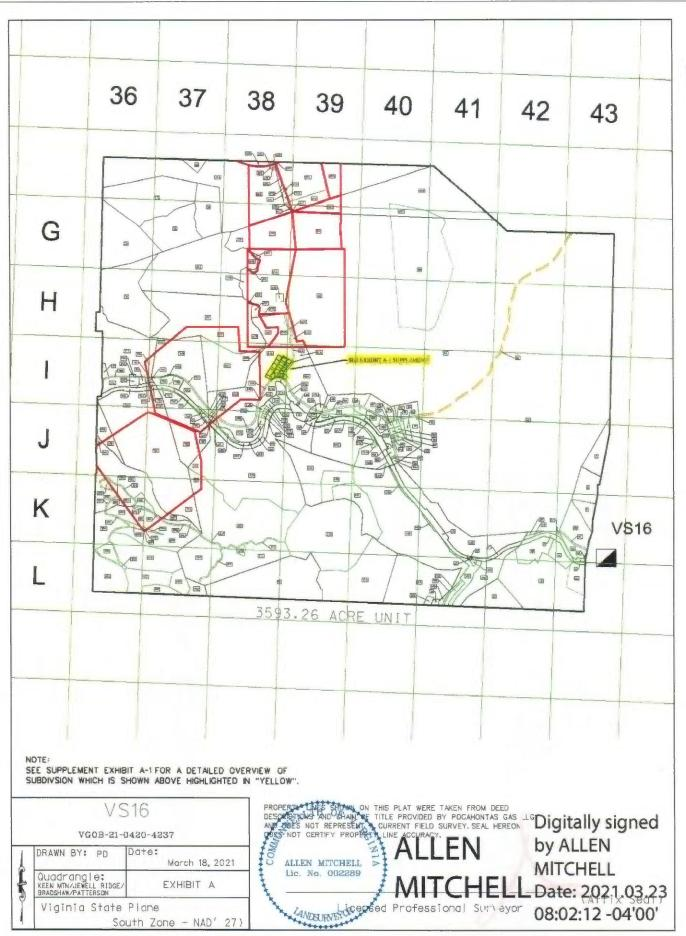
on behalf of the corporate Designated Operator, this 20 day of _______, 2021.

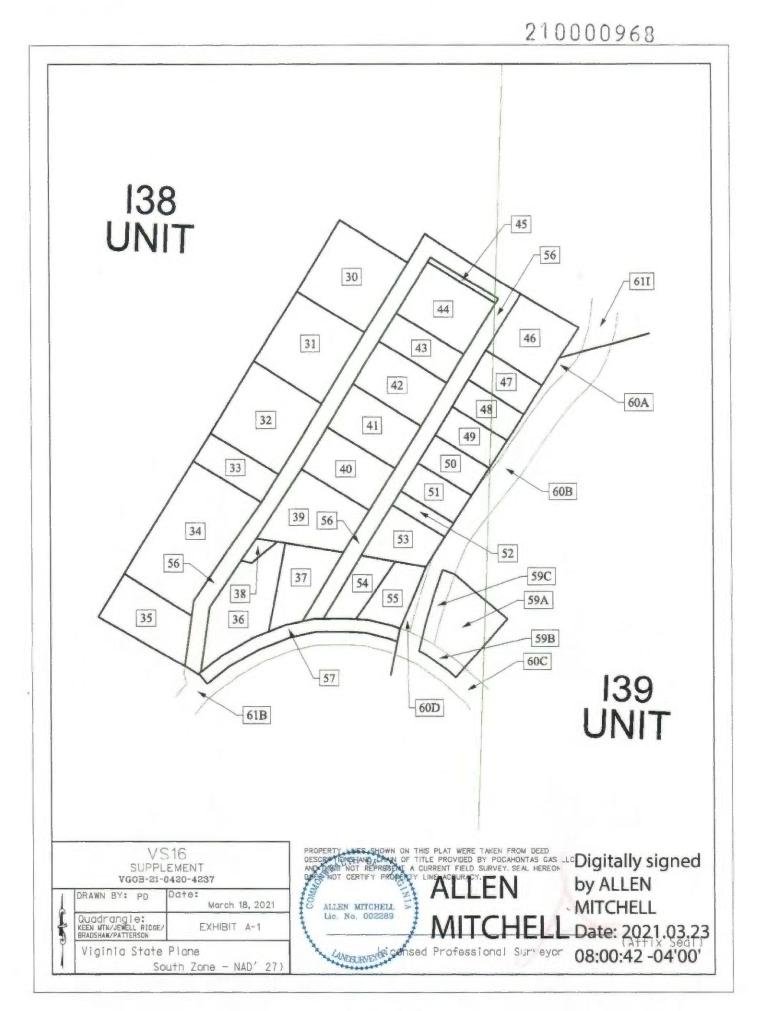
8/3112

Notary

My commission expires:







Pocahontas Gas LLC UNIT VS16 3593.26 Acre Unit Tract Identifications

- Kyle Clifton, et al (John McNeil 750.00 Acre Tract) Minerals Buchanan Mining Company LLC – Below Drainage Coal Leased Revelation Energy, LLC – Jewell and Jawbone Seams Leased Circle L Land Company, Inc. – Red Ash Seam of Coal Leased Pocahontas Gas LLC – Oil, Gas, and CBM Leased 84.89 Acres 2.3625%
- 1A. Buchanan Mining Company LLC Surface
- 1B. Kyle Clifton, et al Surface
- 1C. Betty Bishop, et al Surface
- 1D. Judy Taylor, et al Surface
- 1E. Unknown Surface Owner
- County of Buchanan Fee except coal below 800 feet Kyle Clifton, et al (John McNeil 750.00 Acre Tract) – Coal Below 800 Feet Buchanan Mining Company LLC – Coal below drainage Leased Pocahontas Gas LLC – CBM Leased 4.83 Acres 0.1344%
- County of Buchanan Fee Buchanan Mining Company LLC – P3 Seam of Coal Leased Pocahontas Gas LLC – CBM Leased 0.63 Acres 0.0175%
- Wanda White, et al (55-acre tract) Mineral Buchanan Mining Company LLC – Coal Below Drainage Leased Circle L Land Company, Inc. – Red Ash Seam of Coal Leased Pocahontas Gas LLC – CBM Leased 19.45 Acres 0.5413%
- 4A. CNX Gas Company LLC Surface
- 4B. Wanda White, et al Surface
- 4C. Commonwealth of Virginia SR 638 Surface
- Alta Cox Fee Buchanan Mining Company LLC – Coal Below Drainage Leased Buchan Minerals LLC – Jawbone and Red Ash Seams Leased Pocahontas Gas LLC – CBM Leased
 5.92 Acres 0.1648%
- Nancy Cole Fee Buchanan Mining Company LLC – Below Drainage Coal Leased Buchanan Minerals LLC – Jawbone and Red Ash Seams Leased Pocahontas Gas LLC – CBM Leased 11.63 Acres 0.3167%

"This title block is for general Informational purposes only and does not reflect an analysis of the severance deed and its effect upon coal bed methane ownership and should not be relied upon for such purpose."

Page 1 of 28

3/2/21

Page Number 8.

Pocahontas Gas LLC UNIT VS16 3593.26 Acre Unit Tract Identifications

- Bucky McConnell, et al Fee Buchanan Mining Company LLC – Coal Below Tiller Seam Leased Pocahontas Gas LLC - Oil, Gas, and CBM Leased 11.38 Acres 0.3237%
- 8A. Tazewell Coal & Gas Company LLC (1570.19-acre Tract) Fee Buchanan Mining Company LLC – Below Drainage Coal Leased Revelation Energy, LLC – Jewell and Jawbone Seams Leased Pocahontas Gas LLC – Oil, Gas, and CBM Leased 1080.48 Acres 30.0696%
- 8B. Tazewell Coal & Gas Company LLC (1570.19-acre Tract) Minerals Buchanan Mining Company LLC – Below Drainage Coal Leased Revelation Energy, LLC – Jewell and Jawbone Seams Leased Pocahontas Gas LLC – Oil, Gas, and CBM Leased Ella Thomas, et al – Surface 93.47 Acres 2.6013%
- 8C. Tazewell Coal & Gas Company LLC (1570.19-acre Tract) Minerals Buchanan Mining Company LLC – Below Drainage Coal Leased Revelation Energy, LLC – Jewell and Jawbone Seams Leased Pocahontas Gas LLC – Oil, Gas, and CBM Leased Commonwealth of Virginia SR 635 – Surface 6.39 Acres 0.1778%
- 8D. Tazewell Coal & Gas Company LLC (1570.19-acre Tract) Fee Buchanan Mining Company LLC – Below Drainage Coal Leased Revelation Energy, LLC – Jewell and Jawbone Seams Leased Appalachian Energy, Inc. – Oil and Gas Leased (retained acres) Pocahontas Gas LLC – CBM Leased 86.48 Acres 2.4067%
- 8E. Tazewell Coal & Gas Company LLC (1570.19-acre Tract) Fee Buchanan Mining Company LLC – Below Drainage Coal Leased Revelation Energy, LLC – Jewell and Jawbone Seams Leased Appalachian Energy, Inc. – Oil and Gas Leased (retained acres) Pocahontas Gas LLC – CBM Leased 28.23 Acres 0.7856%
- CL Ritter Lands LLC (101.96-acre tract) Minerals Island Creek Coal Company – All seams of coal underlying the Tiller except the P3 Seam Leased Buchanan Mining Company LLC – P3 Seam Leased Revelation Energy, Inc. – Above Drainage Coal Leased Pillar Fund 3 LLC, et al – Oil and Gas Leased Pocahontas Gas LLC – CBM Leased 94.95 Acres 2.6424%

9A. Unknown Surface Owner

9B. Buck Jewell Resources LLC - Surface

"This title block is for general informational purposes only and does not reflect an analysis of the severance deed and its effect upon coal bed methane ownership and should not be relied upon for such purpose."

Page 2 of 28

Pocahontas Gas LLC UNIT VS16 3593.26 Acre Unit Tract Identifications

- 9C. Commonwealth of Virginia Surface
- 9D. Unknown Surface Owner
- 9E. Unknown Surface Owner
- 9F. Unknown Surface Owner
- 9G. Unknown Surface Owner
- 9H. Unknown Surface Owner
- 9I. Ricky Davis Surface
- 9J. Alice Powers, et al Surface
- 9K. Alice Powers Surface
- 9L. Unknown Surface Owner
- 9M. Unknown Surface Owner
- 9N. Riley Cole, et ux
- 90. Unknown Surface Owner
- 9P. Unknown Surface Owner
- 9Q. Unknown Surface Owner
- 9R. Unknown Surface Owner
- 9S. Unknown Surface Owner
- 9T. Unknown Surface Owner
- 9U. Unknown Surface Owner
- 9V. Unknown Surface Owner
- 9W. County of Buchanan Surface
- 9X. Riley Cole Surface
- 9Y. Riley Cole Surface
- 9Z. Glenda Dotson, et al Surface
- 9AA. Harold Fuller, et ux Surface
- 9AB. Norfolk Southern Railway Company Surface
- 9AC. Norfolk Southern Railway Company Surface
- 9AD. Norfolk Southern Railway Company Surface
- 9AE. Norfolk Southern Railway Company Surface
- 9AF. Unknown Surface Owner
- 9AG. Buck Jewell Resources LLC Surface
- CONSOL RCPC LLC All Coal Seams above the Tiller Seam of Coal Buchanan Mining Company LLC – All Coal in and below the Tiller Seam of Coal Pocahontas Gas LLC – Oil, Gas, and CBM 3.87 Acres 0.1077%
- 10A. Dismal River Volunteer Rescue Squad Surface
- 10B. County of Buchanan Surface
- CONSOL RCPC LLC All Coal Seams above the Tiller Seam of Coal Buchanan Mining Company LLC – All Coal in and below the Tiller Seam of Coal Pocahontas Gas LLC – Oil, Gas, and CBM 2.97 Acres 0.0827%
- 11A. County of Buchanan Surface
- 11B. Norfolk Southern Railway Company Surface

"This title block is for general informational purposes only and does not reflect an analysis of the severance deed and its effect upon coal bed methane ownership and should not be relied upon for such purpose."

Page 3 of 28

Pocahontas Gas LLC UNIT VS16 3593.26 Acre Unit Tract Identifications

- Norfolk Southern Railway Company Fee except coal below 800 Feet CL Ritter Lands LLC (101.96-acre tract) – Coal Below 800 Feet Buchanan Mining Company LLC – P3 Seam of Coal Subleased Island Creek Coal Company – Coal Below 800 Feet Leased except P3 Pocahontas Gas LL – CBM Leased 5.20 Acres 0.1447%
- Norfolk Southern Railway Company Fee except coal below 800 Feet CL Ritter Lands LLC (101.96-acre tract) – Coal Below 800 Feet Buchanan Mining Company LLC – P3 Seam of Coal subleased Island Creek Coal Company – Coal Below 800 Feet Leased except P3 Pocahontas Gas LL – CBM Leased 2.53 Acres 0.0704%
- 14. CL Ritter Lands LLC (230.57-acre tract) –Minerals Island Creek Coal Company – All Seams of coal underlying the Tiller Except the P3 Seam Leased Buchanan Mining Company LLC – P3 Seam Leased Revelation Energy, LLC – Above Drainage Coal Leased Pillar Fund 3 LLC, et al – Oil and Gas Leased Pocahontas Gas LLC – CBM Leased 204.96 Acres 5.7040%
- 14A. Buck Jewell Resources LLC Surface
- 14B. Brenda Horton Surface
- 14C. Danny Hylton, et al Surface
- 14D. CL Ritter Lands LLC Surface
- 14E. Norfolk Southern Railway Company Surface
- 14F. Norfolk Southern Railway Company Surface
- 14G. Norfolk Southern Railway Company Surface
- 14H. Commonwealth of Virginia SR 635 Surface
- 15. Norfolk Southern Railway Company Fee Buchanan Mining Company LLC – P3 Seam of Coal Leased Pocahontas Gas LLC – CBM Leased 0.02 Acres 0.0006%
- County of Buchanan Fee except coal below 800 Feet CL Ritter Lands LLC (230.57-acre tract) – Coal Below 800 Feet Island Creek Coal Company – All seams of Coal underlying the Tiler except the P3 seam leased Buchanan Mining Company LLC – P3 Seam Leased Pocahontas Gas LLC – CBM Leased 0.12 Acres 0.0033%

"This title block is for general informational purposes only and does not reflect an analysis of the severance deed and its effect upon coal bed methane ownership and should not be relied upon for such purpose."

Page 4 of 28

- County of Buchanan Fee except coal below 800 Feet CL Ritter Lands LLC (230.57-acre tract) – Coal Below 800 Feet Island Creek Coal Company – All seams of Coal underlying the Tiler except the P3 seam leased Buchanan Mining Company LLC – P3 Seam Leased Pocahontas Gas LLC – CBM Leased 3.22 Acres 0.0896%
- Norfolk Southern Railway Company Fee except coal below 800 Feet CL Ritter Lands LLC (230.57-acre tract) – Coal Below 800 Feet Island Creek Coal Company – All seams of Coal underlying the Tiler except the P3 seam leased Buchanan Mining Company LLC – P3 Seam Leased Pocahontas Gas LLC – CBM Leased 8.93 Acres 0.2485%
- Brenda Horton, et al (p/o 200-acre tract) Minerals Buchanan Mining Company LLC – Coal Below Drainage Leased Pocahontas Gas LLC – Oil, Gas, and CBM Leased 43.58 Acres 1.2128%
- 19A. Brenda Horton, et al
- 19B. Unknown Surface Owner (cemetery)
- 20. Buchanan Mining Company LLC Coal Pocahontas Gas LLC – Oil, Gas, and CBM Buchanan Mining Company LLC – Surface 0.70 Acres 0.0195%
- Buchanan Mining Company LLC, et al (Big Vein Tract 33 442.57-acre tract) Coal Island Creek Coal Company – Coal Below Tiller Seam Leased Buchanan Mining Company LLC, et al – P3 Seam Leased Revelation Energy, LLC – Tiller and Above Coal Leased Weyerhaeuser NR Company, et al – Oil, Gas, and CBM Pocahontas Gas LLC – CBM Leased 381.03 Acres 10.6040%
- 21A. Brenda Horton, et al Surface
- 21B. Danny Hylton, et al Surface
- 21C. Harold Boyd, et al Surface
- 21D. Gay Maxwell, et al Surface
- 21E. Harold Boyd, et ux Surface
- 21F. Commonwealth of Virginia (SR 633 and 628) Surface
- 21G. Unknown Surface Owner
- 21H. Unknown Surface Owner
- 211. Unknown Surface Owner
- 21J. Unknown Surface Owner
- 21K. Unknown Surface Owner 21L. Unknown Surface Owner
- 21M Unknown Surface Owner
- 21M. Unknown Surface Owner
- 21N. Unknown Surface Owner

"This title block is for general informational purposes only and does not reflect an analysis of the severance deed and its effect upon coal bed methane ownership and should not be relied upon for such purpose."

Page 5 of 28

Page Number 12,

Pocahontas Gas LLC UNIT VS16 3593.26 Acre Unit Tract Identifications

- 210. Unknown Surface Owner
- 21P. Unknown Surface Owner
- 21Q. Unknown Surface Owner 21R. Unknown Surface Owner
- 21S. Unknown Surface Owner 21S. Unknown Surface Owner
- 215. Unknown Surface Owner 21T. Unknown Surface Owner
- 21U. Unknown Surface Owner
- 22. Buchanan Mining Company LLC, et al (Big Vein Tract 33 442.57-acre tract) Coal Island Creek Coal Company – Coal Below Tiller Seam Leased Buchanan Mining Company LLC, et al – P3 Seam Leased Revelation Energy, LLC – Tiller and Above Coal Leased Weyerhaeuser NR Company, et al – Oil, Gas, and CBM Appalachian Energy, Inc. – Oil and Gas Leased (retained acres) Pocahontas Gas LLC – CBM Leased Harold Boyd, et al – Surface 3.46 Acres 0.0963%
- 23. Buchanan Mining Company LLC, et al (Big Vein Tract 33 442.57-acre tract) Coal Island Creek Coal Company – Coal Below Tiller Seam Leased Buchanan Mining Company LLC, et al – P3 Seam Leased Revelation Energy, LLC – Tiller and Above Coal Leased Weyerhaeuser NR Company, et al – Oil, Gas, and CBM Appalachian Energy, Inc. – Oil and Gas Leased (retained acres) Pocahontas Gas LLC – CBM Leased Gay Maxwell, et al – Surface 2.69 Acres 0.0749%
- 24. Caroline Keen, et al (79.10 acres) Coal Except 1/9 in P3 and 8/9 in Jawbone Seams Buchanan Mining Company LLC – P3 seam of Coal (1/9) Buchanan Mining Company LLC – Coal Below the Tiller Seam Leased Revelation Energy, LLC – Jawbone Seam of Coal (8/9) Island Creek Coal Company – Below Drainage Coal Leased Except Jawbone and P3 Caroline Keen, et al – Oil and Gas Appalachian Energy Inc. – Oil and Gas Leased (retained acres) Appalachian Energy, Inc. – CBM Leased (81.481480%) Pocahontas Gas LLC - CBM Leased (12.83951%) Norfolk Southern Railway Company – Surface 0.43 Acres 0.0120%
- 25. Norfolk Southern Railway Company Fee Buchanan Mining Company LLC – P3 Seam of Coal subleased Island Creek Coal Company – All Seams of Coal underlying the Tiller Except the P3 Pocahontas Gas LLC – CBM Leased 3.20 Acres 0.0890%
- 26. EJ Compton, et al Trustees Fee 0.10 Acre 0.0258%

"This title block is for general informational purposes only and does not reflect an analysis of the severance deed and its effect upon coal bed methane ownership and should not be relied upon for such purpose."

Page 6 of 28

Page Number 13.

210000968

- 27. Buck Jewell Resources LLC (2.02-acre tract) Minerals Buchanan Mining Company LLC – Coal in the Tiller and Below leased 2.65 Acres 0.0737%
- 27A. Buck Jewell Resources LLC Surface
- 27B. Commonwealth of Virginia SR 638 Surface
- Norfolk Southern Railway Company Fee Buchanan Mining Company LLC – P3 Seam of Coal subleased Island Creek Coal Company – All seams of coal underlying the Tiller Except the P3 Seam Leased Pocahontas Gas LLC – CBM Lease 0.45 Acres 0.1252%
- 29. Norfolk Southern Railway Company Fee Buchanan Mining Company LLC – P3 Seam of Coal subleased Island Creek Coal Company – All seams of coal underlying the Tiller Except the P3 Seam Leased Pocahontas Gas LLC – CBM Lease 0.86 Acres 0.0239%
- 30. Roger Sanders Fee 0.34 Acres 0.0094%
- 31. WB Day Heirs, et al Fee 0.34 Acres 0.0094%
- 32. Roger Sanders Fee 0.34 Acres 0.0094%
- 33. Roger Sanders Fee 0.14 Acres 0.0039%
- 34. Sandra Coleman Fee 0.53 Acres 0.0147%
- 35. Buchanan Mining Company LLC Fee 0.23 Acres 0.0064%
- Buchanan Mining Company LLC Surface and Coal Pocahontas Gas LLC – Oil and Gas 0.28 Acres 0.0077%
- Buchanan Mining Company LLC Surface and Coal Pocahontas Gas LLC – Oil and Gas 0.18 Acres 0.0050%
- 38. George and Colby Wimmer Heirs- Fee 0.02 Acres 0.0005%

"This title block is for general informational purposes only and does not reflect an analysis of the severance deed and its effect upon coal bed methane ownership and should not be relied upon for such purpose."

Page 7 of 28

Page Number 14.

Pocahontas Gas LLC UNIT VS16 3593.26 Acre Unit Tract Identifications

- 39. Ricky Goodman, et al Fee 0.28 Acres 0.0077%
- 40. Ricky Goodman, et al Fee 0.21 Acres 0.0058%
- 41. Billy Brian Channing Wimmer, et al Fee 0.21 Acres 0.0058%
- 42. Gale Wimmer Fee Pocahontas Gas LLC – Oil, Gas, and CBM Leased 0.21 Acres 0.0058%
- 43. James Keene Fee 0.14 Acres 0.0039%
- Deborah S. Kelly Fee Appalachian Energy, Inc. – CBM Leased (deemed leased JV) 0.25 Acres 0.0069%
- 45. James Keene Fee 0.02 Acres 0.0005%
- 46. David Henry Sparks, et al Fee
 Pocahontas Gas LLC Oil, Gas, and CBM Leased (60%)
 0.24 Acres
 0.0066%
- 47. Christopher Wimmer, et al Fee 0.12 Acres 0.0033%
- 48. James Keene Fee 0.11 Acres 0.0030%
- 49. Belva Jean Justus Fee 0.11 Acres 0.0030%
- 50. Archie White, et ux Fee 0.11 Acres 0.0030%
- 51. Jerry Brewster, et ux Fee 0.11 Acres 0.0030%
- 52. Jerry Brewster, et ux Fee 0.05 Acres 0.0013%
- 53. Vicky Lynn Justus, et al Fee 0.15 Acres 0.0041%

"This title block is for general informational purposes only and does not reflect an analysis of the severance deed and its effect upon coal bed methane ownership and should not be relied upon for such purpose."

Page 8 of 28

Pocahontas Gas LLC UNIT VS16 3593.26 Acre Unit Tract Identifications

- 54. Nancy Lester, et al Fee 0.11 Acres 0.0030%
- 55. Nancy Lester, et al Fee 0.12 Acres 0.0033%
- 56. County of Buchanan CR 5185 Fee 0.83 Acres 0.0231%
- 57. Caroline Keen, et al (79.10 acres) Coal Except 1/9 in P3 and 8/9 in Jawbone Seams Buchanan Mining Company LLC – P3 seam of Coal (1/9) Buchanan Mining Company LLC – Coal Below the Tiller Seam Leased Revelation Energy, LLC – Jawbone Seam of Coal (8/9) Island Creek Coal Company – Below Drainage Coal Leased Except Jawbone and P3 Caroline Keen, et al – Oll and Gas Appalachian Energy Inc. – Oil and Gas Leased (82.71605%) Pocahontas Gas LLC – Oil and Gas Leased (10.37037%) Appalachian Energy, Inc. – CBM Leased (81.481480%) (deemed leased JV) Pocahontas Gas LLC – CBM Leased (12.83951%) Commonwealth of Virginia SR 638– Surface 0.15 Acres 0.0041%
- 58. PJ Brown Heirs, et al (889-acre tract) Fee Buchanan Mining Company LLC – Coal Below Drainage Leased Revelation Energy, LLC – Coal Above Drainage Leased Pocahontas Gas LLC – Oil, Gas, and CBM Leased (99.8677%) 17.07 Acres 0.4750%
- 59. Caroline Keen (0.21-acre tract) Minerals 0.27 Acres 0.0075%
- 59A. Caroline Keen Surface
- 59B. Commonwealth of Virginia SR 638 Surface
- 59C. Commonwealth of Virginia SR 690 Surface
- 60. Caroline Keen, et al (33.04 acres) Coal Except 1/9 in P3 and Jawbone Seams Buchanan Mining Company LLC – P3 seam of Coal (1/9) Buchanan Mining Company LLC – Coal Below the Tiller Seam Leased Revelation Energy, Inc. – Jawbone Seam of Coal Revelation Energy Inc. – Above Drainage Coal Leased Except Jawbone and P3 Caroline Keen, et al – Oil and Gas Appalachian Energy Inc. – Oil and Gas Leased (82.71605%) Pocahontas Gas LLC – Oil and Gas Leased (10.37037%) Appalachian Energy, Inc. – CBM Leased (81.481480%) (deemed leased JV) Pocahontas Gas LLC - CBM Leased (12.83951%) 27.78 Acres 0.7731%

60A. Caroline Keen, et al - Surface

60B. Commonwealth of Virginia SR 690- Surface

"This title block is for general informational purposes only and does not reflect an analysis of the severance deed and its effect upon coal bed methane ownership and should not be relied upon for such purpose."

Page 9 of 28

210000968

60C. Commonwealth of Virginia SR 638- Surface

60D. Unknown Surface Owner

61A. Caroline Keen, et al (79.10 acres) Coal Except 1/9 in P3 and 8/9 in Jawbone Seams Buchanan Mining Company LLC – P3 seam of Coal (1/9) Buchanan Mining Company LLC – Coal Below the Tiller Seam Leased Revelation Energy, LLC – Jawbone Seam of Coal (8/9) Island Creek Coal Company – Below Drainage Coal Leased Except Jawbone and P3 Caroline Keen, et al – Oil and Gas Appalachian Energy Inc. – Oil and Gas Leased (82.71605%) Pocahontas Gas LLC – Oil and Gas Leased (10.37037%) Appalachian Energy, Inc. – CBM Leased (81.481480%) (deemed leased JV) Pocahontas Gas LLC - CBM Leased (12.83951%) Caroline Keen, et al – Surface 38.80 Acres 1.0798%

61B. Caroline Keen, et al (79.10 acres) Coal Except 1/9 in P3 and 8/9 in Jawbone Seams Buchanan Mining Company LLC – P3 seam of Coal (1/9) Buchanan Mining Company LLC – Coal Below the Tiller Seam Leased Revelation Energy, LLC – Jawbone Seam of Coal (8/9) Island Creek Coal Company – Below Drainage Coal Leased Except Jawbone and P3 Caroline Keen, et al – Oil and Gas Appalachian Energy Inc. – Oil and Gas Leased (82.71605%) Pocahontas Gas LLC – Oil and Gas Leased (10.37037%) Appalachian Energy, Inc. – CBM Leased (81.481480%) (deemed leased JV) Pocahontas Gas LLC – CBM Leased (12.83951%) Commonwealth of Virginia SR 638 – Surface 2.23 Acres 0.0621%

61C. Caroline Keen, et al (79.10 acres) Coal Except 1/9 in P3 and 8/9 in Jawbone Seams Buchanan Mining Company LLC – P3 seam of Coal (1/9) Buchanan Mining Company LLC – Coal Below the Tiller Seam Leased Revelation Energy, LLC – Jawbone Seam of Coal (8/9) Island Creek Coal Company – Below Drainage Coal Leased Except Jawbone and P3 Caroline Keen, et al – Oil and Gas Appalachian Energy Inc. – Oil and Gas Leased (retained acres) Appalachian Energy, Inc. – CBM Leased (81.481480%) (deemed leased JV) Pocahontas Gas LLC - CBM Leased (12.83951%) Caroline Keen, et al – Surface 0.53 Acres 0.0147%

"This title block is for general informational purposes only and does not reflect an analysis of the severance deed and its effect upon coal bed methane ownership and should not be relied upon for such purpose."

Page 10 of 28

210000968

61D. Caroline Keen, et al (79.10 acres) Coal Except 1/9 in P3 and 8/9 in Jawbone Seams Buchanan Mining Company LLC – P3 seam of Coal (1/9) Buchanan Mining Company LLC – Coal Below the Tiller Seam Leased Revelation Energy, LLC – Jawbone Seam of Coal (8/9) Island Creek Coal Company – Below Drainage Coal Leased Except Jawbone and P3 Caroline Keen, et al – Oil and Gas Appalachian Energy Inc. – Oil and Gas Leased (retained acres) Appalachian Energy, Inc. – CBM Leased (81.481480%) (deemed leased JV) Pocahontas Gas LLC - CBM Leased (12.83951%) Commonwealth of Virginia SR 638 – Surface 0.40 Acres 0.0111%

61E. Caroline Keen, et al (79.10 acres) Coal Except 1/9 in P3 and 8/9 in Jawbone Seams Buchanan Mining Company LLC – P3 seam of Coal (1/9) Buchanan Mining Company LLC – Coal Below the Tiller Seam Leased Revelation Energy, LLC – Jawbone Seam of Coal (8/9) Island Creek Coal Company – Below Drainage Coal Leased Except Jawbone and P3 Caroline Keen, et al – Oil and Gas Appalachian Energy Inc. – Oil and Gas Leased (retained acres) Appalachian Energy, Inc. – CBM Leased (81.481480%) (deemed leased JV) Pocahontas Gas LLC - CBM Leased (12.83951%) Caroline Keen, et al – Surface 20.46 Acres 0.5694%

61F. Caroline Keen, et al (79.10 acres) Coal Except 1/9 in P3 and 8/9 in Jawbone Seams Buchanan Mining Company LLC – P3 seam of Coal (1/9) Buchanan Mining Company LLC – Coal Below the Tiller Seam Leased Revelation Energy, LLC – Jawbone Seam of Coal (8/9) Island Creek Coal Company – Below Drainage Coal Leased Except Jawbone and P3 Caroline Keen, et al – Oil and Gas Appalachian Energy Inc. – Oil and Gas Leased (retained acres) Appalachian Energy, Inc. – CBM Leased (81.481480%) (deemed leased JV) Pocahontas Gas LLC - CBM Leased (12.83951%) Caroline Keen, et al – Surface 5.66 Acres 0.1575%

61G. Caroline Keen, et al (79.10 acres) Coal Except 1/9 in P3 and 8/9 in Jawbone Seams Buchanan Mining Company LLC – P3 seam of Coal (1/9) Buchanan Mining Company LLC – Coal Below the Tiller Seam Leased Revelation Energy, LLC – Jawbone Seam of Coal (8/9) Island Creek Coal Company – Below Drainage Coal Leased Except Jawbone and P3 Caroline Keen, et al – Oil and Gas Appalachian Energy Inc. – Oil and Gas Leased (retained acres) Appalachian Energy, Inc. – CBM Leased (81.481480%) (deemed leased JV) Pocahontas Gas LLC - CBM Leased (12.83951%) Caroline Keen, et al – Surface 13.04 Acres 0.3629%

"This title block is for general informational purposes only and does not reflect an analysis of the severance deed and its effect upon coal bed methane ownership and should not be relied upon for such purpose."

Page 11 of 28

- 61H. Caroline Keen, et al (79.10 acres) Coal Except 1/9 in P3 and 8/9 in Jawbone Seams Buchanan Mining Company LLC – P3 seam of Coal (1/9) Buchanan Mining Company LLC – Coal Below the Tiller Seam Leased Revelation Energy, LLC – Jawbone Seam of Coal (8/9) Island Creek Coal Company – Below Drainage Coal Leased Except Jawbone and P3 Caroline Keen, et al – Oil and Gas Appalachian Energy Inc. – Oil and Gas Leased (retained acres) Appalachian Energy, Inc. – CBM Leased (81.481480%) (deemed leased JV) Pocahontas Gas LLC - CBM Leased (12.83951%) Commonwealth of Virginia SR 690 – Surface 0.87 Acres 0.0242%
- 611. Caroline Keen, et al (79.10 acres) Coal Except 1/9 in P3 and 8/9 in Jawbone Seams Buchanan Mining Company LLC – P3 seam of Coal (1/9) Buchanan Mining Company LLC – Coal Below the Tiller Seam Leased Revelation Energy, LLC – Jawbone Seam of Coal (8/9) Island Creek Coal Company – Below Drainage Coal Leased Except Jawbone and P3 Caroline Keen, et al – Oil and Gas Appalachian Energy Inc. – Oil and Gas Leased (82.71605%) Appalachian Energy, Inc. – CBM Leased (81.481480%) (deemed leased JV) Pocahontas Gas LLC - CBM Leased (12.83951%) Commonwealth of Virginia SR 690 – Surface 0.39 Acres 0.0109%
- 62A. Katherine Cole, et al (114-acre Tract) Minerals Buchanan Mining Company LLC – Coal Below Tiller Seam Leased Revelation Energy, Inc. – Jewell and Jawbone Seam of Coal Leased Appalachian Energy Oil and Gas Leased (retained acres) Pocahontas Gas LLC – CBM Leased Unknown Surface Owner 33.26 Acres 0.9256%
- 62B. Katherine Cole, et al (114-acre Tract) Minerals Buchanan Mining Company LLC – Coal Below Tiller Seam Leased Revelation Energy, Inc. – Jewell and Jawbone Seam of Coal Leased Appalachian Energy Oil and Gas Leased (retained acres) Pocahontas Gas LLC – CBM Leased Unknown Surface Owner 16.35 Acres 0.4550%
- 62C. Katherine Cole, et al (114-acre Tract) Minerals Buchanan Mining Company LLC – Coal Below Tiller Seam Leased Revelation Energy, Inc. – Jewell and Jawbone Seam of Coal Leased Pocahontas Gas LLC – CBM Leased Unknown Surface Owner 58.48 Acres 1.6275%

"This title block is for general informational purposes only and does not reflect an analysis of the severance deed and its effect upon coal bed methane ownership and should not be relied upon for such purpose."

Page 12 of 28

- 62D. Katherine Cole, et al (114-acre Tract) Minerals Buchanan Mining Company LLC – Coal Below Tiller Seam Leased Revelation Energy, Inc. – Jewell and Jawbone Seam of Coal Leased Pocahontas Gas LLC – CBM Leased Unknown Surface Owner 0.46 Acres 0.0128%
- 62E. Katherine Cole, et al (114-acre Tract) Minerals Buchanan Mining Company LLC – Coal Below Tiller Seam Leased Revelation Energy, Inc. – Jewell and Jawbone Seam of Coal Leased Appalachian Energy Oil and Gas Leased (retained acres) Pocahontas Gas LLC – CBM Leased Unknown Surface Owner 7.05 Acres 0.1962%
- 62F. Katherine Cole, et al (114-acre Tract) Minerals Buchanan Mining Company LLC – Coal Below Tiller Seam Leased Revelation Energy, Inc. – Jewell and Jawbone Seam of Coal Leased Appalachian Energy Oil and Gas Leased (retained acres) Pocahontas Gas LLC – CBM Leased Unknown Surface Owner 0.11 Acres 0.0031%
- Buchanan Mining Company LLC, et al (Big Vein Tract 51 71.85-acre tract) Coal Island Creek Coal Company Coal Below Tiller Seam Leased Buchanan Ming Company LLC P3 Seam Leased Revelation Energy, Inc. Tiller and Above Coal Leased Weyerhaeuser NR Company, et al Oil, Gas, and CBM Cabot Oil and Gas Oil and Gas Leased (retained acres) Pocahontas Gas LLC CBM Leased Unknown Surface owner 39.58 Acres 1.1015%
- Buchanan Mining Company LLC, et al (Big Vein Tract 51 71.85-acre tract) Coal Island Creek Coal Company Coal Below Tiller Seam Leased Buchanan Ming Company LLC P3 Seam Leased Revelation Energy, Inc. Tiller and Above Coal Leased Weyerhaeuser NR Company, et al Oil, Gas, and CBM Cabot Oil and Gas Oil and Gas Leased (retained acres) Pocahontas Gas LLC CBM Leased Unknown Surface owner 0.98 Acres 0.0273%

"This title block is for general informational purposes only and does not reflect an analysis of the severance deed and its effect upon coal bed methane ownership and should not be relied upon for such purpose."

Page 13 of 28

Page Number 20.

Pocahontas Gas LLC UNIT VS16 3593.26 Acre Unit Tract Identifications

- 63C. Buchanan Mining Company LLC, et al (Big Vein Tract 51 71.85-acre tract) Coal Island Creek Coal Company – Coal Below Tiller Seam Leased Buchanan Ming Company LLC – P3 Seam Leased Revelation Energy, Inc. – Tiller and Above Coal Leased Weyerhaeuser NR Company, et al – Oil, Gas, and CBM Cabot Oil and Gas – Oil and Gas Leased (retained acres) Pocahontas Gas LLC – CBM Leased Unknown Surface owner 1.66 Acres 0.0462%
- 63D. Buchanan Mining Company LLC, et al (Big Vein Tract 51 71.85-acre tract) Coal Island Creek Coal Company – Coal Below Tiller Seam Leased Buchanan Ming Company LLC – P3 Seam Leased Revelation Energy, Inc. – Tiller and Above Coal Leased Weyerhaeuser NR Company, et al – Oil, Gas, and CBM Pocahontas Gas LLC – CBM Leased Unknown Surface owner 3.31 Acres 0.0921%
- 63E. Buchanan Mining Company LLC, et al (Big Vein Tract 51 71.85-acre tract) Coal Island Creek Coal Company – Coal Below Tiller Seam Leased Buchanan Ming Company LLC – P3 Seam Leased Revelation Energy, Inc. – Tiller and Above Coal Leased Weyerhaeuser NR Company, et al – Oil, Gas, and CBM Cabot Oil and Gas – Oil and Gas Leased (retained acres) Pocahontas Gas LLC – CBM Leased Unknown Surface owner 22.76 Acres 0.6634%
- 63F. Buchanan Mining Company LLC, et al (Big Vein Tract 51 71.85-acre tract) Coal Island Creek Coal Company – Coal Below Tiller Seam Leased Buchanan Ming Company LLC – P3 Seam Leased Revelation Energy, Inc. – Tiller and Above Coal Leased Weyerhaeuser NR Company, et al – Oil, Gas, and CBM Pocahontas Gas LLC – CBM Leased Unknown Surface owner 6.90 Acres 0.1920%
- 63G. Buchanan Mining Company LLC, et al (Big Vein Tract 51 71.85-acre tract) Coal Island Creek Coal Company Coal Below Tiller Seam Leased Buchanan Ming Company LLC P3 Seam Leased Revelation Energy, Inc. Tiller and Above Coal Leased Weyerhaeuser NR Company, et al Oil, Gas, and CBM Cabot Oil and Gas Oil and Gas Leased (retained acres) Pocahontas Gas LLC CBM Leased Unknown Surface owner 0.68 Acres 0.0189%

"This title block is for general informational purposes only and does not reflect an analysis of the severance deed and its effect upon coal bed methane ownership and should not be relied upon for such purpose."

Page 14 of 28

Page Number 21.

210000968

- 63H. Buchanan Mining Company LLC, et al (Big Vein Tract 51 71.85-acre tract) Coal Island Creek Coal Company – Coal Below Tiller Seam Leased Buchanan Ming Company LLC – P3 Seam Leased Revelation Energy, Inc. – Tiller and Above Coal Leased Weyerhaeuser NR Company, et al – Oil, Gas, and CBM. Appalachian Energy, Inc. – Oil and Gas Leased (retained acres) Pocahontas Gas LLC – CBM Leased Unknown Surface owner 0.58 Acres 0.0161%
- 64A. Anise Jean Jones, et al Minerals Buchanan Mining Company LLC- Coal in and below the Tiller Seam Leased Appalachian Energy, Inc. – Oil, Gas, and CBM Leased (deemed Leased JV) Unknown Surface Owner 80.09 Acres 2.2289%
- 64B. Anise Jean Jones, et al Minerals Buchanan Mining Company LLC- Coal in and below the Tiller Seam Leased Cabot Oil and Gas – Oil and Gas Leased (retained acres) Appalachian Energy, Inc. –CBM Leased (deemed Leased JV) Unknown Surface Owner 2.24 Acres 0.0623%
- 64C. Anise Jean Jones, et al Minerals Buchanan Mining Company LLC- Coal in and below the Tiller Seam Leased Cabot Oil and Gas – Oil and Gas Leased (retained acres) Appalachian Energy, Inc. – CBM Leased (deemed Leased JV) Unknown Surface Owner 0.48 Acres 0.0134%
- 65A. LBR Holdings, LLC (Tract 70 1232.67 acres) Fee Island Creek Coal Company – Coal Below Jawbone Seam Leased Buchanan Mining Company LL – P3 Seam Subleased Revelation Energy, LLC – Coal in Jawbone and Above Seams Leased Summit Appalachian Operating LLC – CBM Leased 75.81 Acres 2.1098%
- 65B. LBR Holdings, LLC (Tract 70 1232.67 acres) Fee Island Creek Coal Company – Coal Below Jawbone Seam Leased Buchanan Mining Company LL – P3 Seam Subleased Revelation Energy, LLC – Coal in Jawbone and Above Seams Leased Appalachian Energy, LLC – Oil and Gas Leased (retained acres) Summit Appalachian Operating LLC – CBM Leased 30.36 Acres 0.8449%

"This title block is for general informational purposes only and does not reflect an analysis of the severance deed and its effect upon coal bed methane ownership and should not be relied upon for such purpose."

Page 15 of 28

Page Number 22.

Pocahontas Gas LLC UNIT VS16 3593.26 Acre Unit Tract Identifications

- 65C. LBR Holdings, LLC (Tract 70 1232.67 acres) Minerals Island Creek Coal Company – Coal Below Jawbone Seam Leased Buchanan Mining Company LL – P3 Seam Subleased Revelation Energy, LLC – Coal in Jawbone and Above Seams Leased Appalachian Energy, LLC – Oil and Gas Leased (retained acres) Summit Appalachian Operating LLC – CBM Leased Unknown Surface Owner 0.08 Acres 0.0022%
- 65D. LBR Holdings, LLC (Tract 70 1232.67 acres) Fee Island Creek Coal Company – Coal Below Jawbone Seam Leased Buchanan Mining Company LL – P3 Seam Subleased Revelation Energy, LLC – Coal in Jawbone and Above Seams Leased Appalachian Energy, LLC – Oil and Gas Leased (retained acres) Summit Appalachian Operating LLC – CBM Leased Unknown Surface Owner 0.19 Acres 0.0053%
- 65E. LBR Holdings, LLC (Tract 70 1232.67 acres) Fee Island Creek Coal Company – Coal Below Jawbone Seam Leased Buchanan Mining Company LL – P3 Seam Subleased Revelation Energy, LLC – Coal in Jawbone and Above Seams Leased Appalachian Energy, LLC – Oil and Gas Leased (retained acres) Summit Appalachian Operating LLC – CBM Leased Unknown Surface Owner 0.01 Acres 0.0003%
- 65F. LBR Holdings, LLC (Tract 70 1232.67 acres) Fee Island Creek Coal Company – Coal Below Jawbone Seam Leased Buchanan Mining Company LL – P3 Seam Subleased Revelation Energy, LLC – Coal in Jawbone and Above Seams Leased Appalachian Energy, LLC – Oil and Gas Leased (retained acres) Summit Appalachian Operating LLC – CBM Leased Unknown Surface Owner 0.21 Acres 0.0058%
- 65G. LBR Holdings, LLC (Tract 70 1232.67 acres) Fee Island Creek Coal Company – Coal Below Jawbone Seam Leased Buchanan Mining Company LL – P3 Seam Subleased Revelation Energy, LLC – Coal in Jawbone and Above Seams Leased Appalachian Energy, LLC – Oil and Gas Leased (retained acres) Summit Appalachian Operating LLC – CBM Leased 2.29 Acres 0.0637%
- 66. Dorothy Hill, et al Minerals Unknown Surface Owner 2.72 Acres 0.0757%

"This title block is for general informational purposes only and does not reflect an analysis of the severance deed and its effect upon coal bed methane ownership and should not be relied upon for such purpose."

Page 16 of 28

Page Number 23.

- 67A. Tazewell Coal & Gas Company LLC (120-acre Tract) Minerals Buchanan Mining Company LLC – Below Drainage Coal Leased Revelation Energy, LLC – Jewell and Jawbone Seams Leased Appalachian Energy, Inc. – Oil and Gas Leased (retained acres) Pocahontas Gas LLC – CBM Leased Unknown Surface Owner 26.81 Acres 0.7461%
- 67B. Tazewell Coal & Gas Company LLC (120-acre Tract) Minerals Buchanan Mining Company LLC – Below Drainage Coal Leased Revelation Energy, LLC – Jewell and Jawbone Seams Leased Appalachian Energy, Inc. – Oil and Gas Leased (retained acres) Pocahontas Gas LLC –CBM Leased Unknown Surface Owner 7.16 Acres 0.1993%
- 67C. Tazewell Coal & Gas Company LLC (120-acre Tract) Minerals Buchanan Mining Company LLC – Below Drainage Coal Leased Revelation Energy, LLC – Jewell and Jawbone Seams Leased Appalachian Energy, Inc. – Oil and Gas Leased (retained acres) Pocahontas Gas LLC –CBM Leased Commonwealth of Virginia SR 690 – Surface 0.20 Acres 0.0056%
- 67D. Tazewell Coal & Gas Company LLC (120-acre Tract) Minerals Buchanan Mining Company LLC – Below Drainage Coal Leased Revelation Energy, LLC – Jewell and Jawbone Seams Leased Appalachian Energy, Inc. – Oil and Gas Leased (retained acres) Pocahontas Gas LLC – CBM Leased Unknown Surface Owner 0.41 Acres 0.0114%
- 67E. Tazewell Coal & Gas Company LLC (120-acre Tract) Minerals Buchanan Mining Company LLC – Below Drainage Coal Leased Revelation Energy, LLC – Jewell and Jawbone Seams Leased Appalachian Energy, Inc. – Oil and Gas Leased (retained acres) Pocahontas Gas LLC – CBM Leased Unknown Surface Owner 0.21 Acres 0.0058%
- 68A. Pocahontas Resources LLC (Tract 79 424.29 acres) Fee Buchanan Mining Company LLC – P3 Seam and 250 Feet above Leased Revelation Energy, Inc. – Red Ash and Above, Jawbone, and Tiller Seams Leased Cabot Oil and Gas – Oil and Gas Leased (retained acres) Pocahontas Gas LLC – CBM Leased 7.38 Acres 0.2054%

"This title block is for general informational purposes only and does not reflect an analysis of the severance deed and its effect upon coal bed methane ownership and should not be relied upon for such purpose."

Page 17 of 28

Page Number 24.

- 68B. Pocahontas Resources LLC (Tract 79 424.29 acres) Fee Buchanan Mining Company LLC – P3 Seam and 250 Feet above Leased Revelation Energy, Inc. – Red Ash and Above, Jawbone, and Tiller Seams Leased Pocahontas Gas LLC – CBM Leased 75.91 Acres 2.1126%
- 68C. Pocahontas Resources LLC (Tract 79 424.29 acres) Minerals Buchanan Mining Company LLC – P3 Seam and 250 Feet above Leased Revelation Energy, Inc. – Red Ash and Above, Jawbone, and Tiller Seams Leased Pocahontas Gas LLC – CBM Leased Ella Thomas, et al – Surface 6.69 Acres 0.1862%
- 69A. Pocahontas Resources LLC (Tract 69 938.57 acres) Fee Buchanan Mining Company LLC – P3 Seam and 250 Feet above Leased Revelation Energy, Inc. – Red Ash and Above, Jawbone, and Tiller Seams Leased Pocahontas Gas LLC – CBM Leased 25.02 Acres 0.6963%
- 69B. Pocahontas Resources LLC (Tract 69 938.57 acres) Fee Buchanan Mining Company LLC – P3 Seam and 250 Feet above Leased Revelation Energy, Inc. – Red Ash and Above, Jawbone, and Tiller Seams Leased Cabot Oil and Gas – Oil and Gas Leased (retained acres) Pocahontas Gas LLC – CBM Leased 8.97 Acres 0.2496%
- William B. Dennis, et al Minerals Buchanan Mining Company LLC – Coal under the Tiller Seam Leased Pocahontas Gas LLC – Oil and Gas Leased (42.2222%) Pocahontas Gas LLC – CBM Leased (97.5000%) Unknown Surface Owner 20.70 Acres 0.5760%
- 71. Celia Compton Heirs Fee Appalachian Energy, Inc. – Oil, Gas, and CBM Leased 51.55 Acres 1.4346%
- 72. Alta Stanford, et al Minerals Appalachian Energy, Inc. – Oil, Gas, and CBM Leased 28.50 Acres 0.7931%
- 73. Caroline Keen, et al (100 acres) Coal Except 1/9 in P3 and 8/9 in Jawbone Seams Buchanan Mining Company LLC – P3 seam of Coal (1/9) Buchanan Mining Company LLC – Coal Below the Tiller Seam Leased Revelation Energy, LLC – Jawbone Seam of Coal (8/9) Island Creek Coal Company – Below Drainage Coal Leased Except Jawbone and P3 Pocahontas Gas LLC – Oil and Gas Leased (43.8272%) Pocahontas Gas LLC – CBM Leased (51.8519%) 39.25 Acres 1.0923%

"This title block is for general informational purposes only and does not reflect an analysis of the severance deed and its effect upon coal bed methane ownership and should not be relied upon for such purpose."

Page 18 of 28

- Buck Jewell Resources LLC Minerals Buchanan Mining Company LLC – Coal Underlying the Tiller Seam Leased Appalachian Energy, Inc. – Oil, Gas, and CBM Leased (deemed leased JV) Unknown Surface Owner 54.76 Acres 1.5239%
- 75A. Caroline Cole Keen, et al (164.56-acre tract) All minerals Except Jawbone and 1/9 in P3 Seam Buchanan Mining Company LLC – 1/9 in P3 Seam Buchanan Mining Company LLC – Coal Below Tiller Seam Leased Revelation Energy, Inc. – Jawbone Seam Revelation Energy, Inc. – Above Drainage Coal Leased Appalachian Energy, Inc. – Oil and Gas Leased (95.4321%) Appalachian Energy, Inc. – CBM Leased (70.8977%) (deemed leased JV) Pocahontas Gas LLC – CBM Leased (14.5432%) Caroline Keen, et al – Surface 82.68 Acres 2.3010%
- 75B. Caroline Cole Keen, et al (164.56-acre tract) All minerals Except Jawbone and 1/9 in P3 Seam Buchanan Mining Company LLC – 1/9 in P3 Seam Buchanan Mining Company LLC – Coal Below Tiller Seam Leased Revelation Energy, Inc. – Jawbone Seam Revelation Energy, Inc. – Above Drainage Coal Leased Appalachian Energy, Inc. – Oil and Gas Leased (95.4321%) Appalachian Energy, Inc. – CBM Leased (70.8977%) (deemed leased JV) Pocahontas Gas LLC – CBM Leased (14.5432%) Commonwealth of Virginia SR 638 – Surface 1.01 Acres 0.0281%
- 75C. Caroline Cole Keen, et al (164.56-acre tract) All minerals Except Jawbone and 1/9 in P3 Seam Buchanan Mining Company LLC – 1/9 in P3 Seam Buchanan Mining Company LLC – Coal Below Tiller Seam Leased Revelation Energy, Inc. – Jawbone Seam Revelation Energy, Inc. – Above Drainage Coal Leased Appalachian Energy, Inc. – Oil and Gas Leased (retained acres) Appalachian Energy, Inc. – CBM Leased (70.8977%) (deemed leased JV) Pocahontas Gas LLC – CBM Leased (14.5432%) Caroline Keen, et al – Surface 71.11 Acres 1.9790%
- 75D. Caroline Cole Keen, et al (164.56-acre tract) All minerals Except Jawbone and 1/9 in P3 Seam Buchanan Mining Company LLC – 1/9 in P3 Seam Buchanan Mining Company LLC – Coal Below Tiller Seam Leased Revelation Energy, Inc. – Jawbone Seam Revelation Energy, Inc. – Above Drainage Coal Leased Appalachian Energy, Inc. – Oil and Gas Leased (retained acres) Appalachian Energy, Inc. – CBM Leased (70.8977%) (deemed leased JV) Pocahontas Gas LLC – CBM Leased (14.5432%) Caroline Keen, et al – Surface 5.08 Acres 0.1414%

"This title block is for general informational purposes only and does not reflect an analysis of the severance deed and its effect upon coal bed methane ownership and should not be relied upon for such purpose."

Page 19 of 28

- 75E. Caroline Cole Keen, et al (164.56-acre tract) All minerals Except Jawbone and 1/9 in P3 Seam Buchanan Mining Company LLC – 1/9 in P3 Seam Buchanan Mining Company LLC – Coal Below Tiller Seam Leased Revelation Energy, Inc. – Jawbone Seam Revelation Energy, Inc. – Above Drainage Coal Leased Appalachian Energy, Inc. – Oil and Gas Leased (retained acres) Appalachian Energy, Inc. – CBM Leased (70.8977%) (deemed leased JV) Pocahontas Gas LLC – CBM Leased (14.5432%) Caroline Keen, et al – Surface 2.20 Acres 0.0612%
- 75F. Caroline Cole Keen, et al (164.56-acre tract) All minerals Except Jawbone and 1/9 in P3 Seam Buchanan Mining Company LLC – 1/9 in P3 Seam Buchanan Mining Company LLC – Coal Below Tiller Seam Leased Revelation Energy, Inc. – Jawbone Seam Revelation Energy, Inc. – Above Drainage Coal Leased Appalachian Energy, Inc. – Oil and Gas Leased (retained acres) Appalachian Energy, Inc. – CBM Leased (70.8977%) Pocahontas Gas LLC – CBM Leased (14.5432%) Commonwealth of Virginia SR 638 – Surface 0.08 Acres 0.0022%
- 76A. Peggy Cole Fee Buchanan Mining Company LLC – Coal Below Tiller Seam Leased Appalachian Energy, Inc. – Oil, Gas, and CBM Leased (deemed leased JV) 1.83 Acres 0.0509%
- 76B. Peggy Cole Fee Buchanan Mining Company LLC – Coal Below Tiller Seam Leased Appalachian Energy, Inc. – Oil and Gas Leased (retained acres) Appalachian Energy, Inc. – CBM Leased (deemed leased JV) 35.78 Acres 0.9958%
- 76C. Peggy Cole Minerals Buchanan Mining Company LLC – Coal Below Tiller Seam Leased Appalachian Energy, Inc. – Oil, Gas, and CBM Leased (deemed leased JV) Commonwealth of Virginia SR 638 – Surface 1.36 Acres 0.0378%
- 76D. Peggy Cole Minerals Buchanan Mining Company LLC – Coal Below Tiller Seam Leased Appalachian Energy, Inc. – Oil, Gas, and CBM Leased (deemed leased JV) Whitewood Volunteer Fire Department Inc. – Surface 4.72 Acres 0.1314%

"This title block is for general informational purposes only and does not reflect an analysis of the severance deed and its effect upon coal bed methane ownership and should not be relied upon for such purpose."

Page 20 of 28

Page Number 27.

Pocahontas Gas LLC UNIT VS16 3593.26 Acre Unit Tract Identifications

- 76E. Peggy Cole Minerals Buchanan Mining Company LLC – Coal Below Tiller Seam Leased Appalachian Energy, Inc. – Oil, Gas, and CBM Leased Norfolk Southern Railway Company – Surface 0.42 Acres 0.0117%
- 77A. Norfolk Southern Railway Company Fee less Coal Below 800 Feet Caroline Cole Keen, et al (164.56-acre tract) – Coal Below 800 Feet Buchanan Mining Company LLC – 1/9 in P3 seam Buchanan Mining Company LLC – Below Drainage Coal Leased Revelation Energy, Inc. – Jawbone Revelation Energy, Inc. – Above Drainage Coal Leased Pocahontas Gas LLC – CBM Leased 3.45 Acres 0.0960%
- 77B. Norfolk Southern Railway Company Fee less Coal Below 800 Feet Caroline Cole Keen, et al (164.56-acre tract) – Coal Below 800 Feet Buchanan Mining Company LLC – 1/9 in P3 seam Buchanan Mining Company LLC – Below Drainage Coal Leased Revelation Energy, Inc. – Jawbone Revelation Energy, Inc. – Above Drainage Coal Leased Appalachian Energy, Inc. – Oil and Gas Leased (retained acres) Pocahontas Gas LLC – CBM Leased 0.46 Acres 0.0128%
- 78A. Buchanan Mining Company LLC Coal Revelation Energy, Inc. – Coal above Tiller Seam Leased Pocahontas Gas LLC – Oil, Gas, and CBM Appalachian Energy, Inc. – Oil and Gas Leased (retained acres) Appalachian Energy, Inc. – CBM Leased (deemed leased JV) Unknown Surface Owner 2.75 Acres 0.0765%
- Buchanan Mining Company LLC Coal Revelation Energy, Inc. – Coal above Tiller Seam Leased Pocahontas Gas LLC – Oil, Gas, and CBM Appalachian Energy, Inc. – Oil and Gas Leased (retained acres) Appalachian Energy, Inc. – CBM Leased (deemed leased JV) Unknown Surface Owner 2.06 Acres 0.0573%
- 78C. Buchanan Mining Company LLC Coal Revelation Energy, Inc. – Coal above Tiller Seam Leased Pocahontas Gas LLC – Oil, Gas, and CBM Appalachian Energy, Inc. – Oil and Gas Leased (retained acres) Appalachian Energy, Inc. – CBM Leased (deemed leased JV) Norfolk Southern Railway Company – Surface 2.25 Acres 0.0626%

"This title block is for general informational purposes only and does not reflect an analysis of the severance deed and its effect upon coal bed methane ownership and should not be relied upon for such purpose."

Page 21 of 28

3/2/21

Page Number 28.

Pocahontas Gas LLC UNIT VS16 3593.26 Acre Unit Tract Identifications

- 78D. Buchanan Mining Company LLC Coal Revelation Energy, Inc. – Coal above Tiller Seam Leased Pocahontas Gas LLC – Oil, Gas, and CBM Appalachian Energy, Inc. – Oil and Gas Leased (retained acres) Appalachian Energy, Inc. – CBM Leased (deemed leased JV) Buchanan Mining Company LLC – Surface 16.41 Acres 0.4567%
- 78E. Buchanan Mining Company LLC Coal Revelation Energy, Inc. – Coal above Tiller Seam Leased Pocahontas Gas LLC – Oil, Gas, and CBM Appalachian Energy, Inc. – Oil and Gas Leased (retained acres) Appalachian Energy, Inc. – CBM Leased (deemed leased JV) Buchanan Mining Company LLC – Surface 12.68 Acres 0.3529%
- 78F. Buchanan Mining Company LLC Coal Revelation Energy, Inc. – Coal above Tiller Seam Leased Pocahontas Gas LLC – Oil, Gas, and CBM Appalachian Energy, Inc. – Oil and Gas Leased Appalachian Energy, Inc. – CBM Leased (deemed leased JV) Buchanan Mining Company LLC – Surface 4.81 Acres 0.1339%
- 78G. Buchanan Mining Company LLC Coal Revelation Energy, Inc. – Coal above Tiller Seam Leased Pocahontas Gas LLC – Oil, Gas, and CBM Appalachian Energy, Inc. – Oil and Gas Leased Appalachian Energy, Inc. – CBM Leased (deemed leased JV) Norfolk Southern Railway Company – Surface 0.02 Acres 0.0006%
- 78H. Buchanan Mining Company LLC Coal Revelation Energy, Inc. – Coal above Tiller Seam Leased Pocahontas Gas LLC – Oil, Gas, and CBM Appalachian Energy, Inc. – Oil and Gas Leased Appalachian Energy, Inc. – CBM Leased (deemed leased JV) Commonwealth of Virginia SR 638 – Surface 0.42 Acres 0.0117%
- 79. Norfolk Southern Railway Company Fee Except coal below 800 feet Buchanan Mining Company LLC – Coal Below 800 Feet Pocahontas Gas LLC – CBM Leased 1.92 acres 0.534%
- Norfolk Southern Railway Company Fee Except coal below 800 feet Buchanan Mining Company LLC – Coal Below 800 Feet Pocahontas Gas LLC – CBM Leased 0.80 Acres 0.0222%

"This title block is for general informational purposes only and does not reflect an analysis of the severance deed and its effect upon coal bed methane ownership and should not be relied upon for such purpose."

Page 22 of 28

Pocahontas Gas LLC UNIT VS16 3593.26 Acre Unit Tract Identifications

- Norfolk Southern Railway Company Fee Except coal below 800 feet Buchanan Mining Company LLC, et al (Tract 32 442.57 acres) – Coal Below 800 Feet Island Creek Coal Company – Coal Below Tiller Seam Leased Buchanan Mining Company LLC- P3 Subleased Appalachian Energy, Inc. – Oil and Gas Leased (retained acres) Pocahontas Gas LLC – CBM Leased 0.15 Acres 0.0041%
- Norfolk Southern Railway Company Fee Except coal below 800 feet Buchanan Mining Company LLC, et al (Tract 32 442.57 acres) – Coal Below 800 Feet Island Creek Coal Company – Coal Below Tiller Seam Leased Buchanan Mining Company LLC- P3 Subleased Pocahontas Gas LLC – CBM Leased 7.41 Acres 0.2062%
- Nancy Cole Fee Less Jawbone Seam of Coal Revelation Energy, Inc. – Jawbone Seam of Coal Appalachian Energy, Inc. – Oil, Gas, and CBM Leased (deemed leased JV) 1.26 Acres 0.0350%
- 84A. Adria Kilbreath, et al Fee Buchanan Mining Company LLC – Coal Below Tiller Seam Leased 0.18 Acres 0.0050%
- 84B. Adria Kilbreath, et al Minerals Buchanan Mining Company LLC – Coal Below Tiller Seam Leased Commonwealth of VIrginia SR 638 – Surface 0.14 Acres 0.0039%
- 84C. Loggy Bottom Pentecostal Holiness Church Fee Buchanan Mining Company LLC – Coal Below Tiller Seam Leased 1.37 Acres 0.0381%
- 85. Buchanan Mining Company LLC Coal Pocahontas Gas LLC – Oil, Gas, and CBM CNX Gas Company LLC – Surface 0.68 Acres 0.0189%
- 86A. Buchanan Mining Company LLC Coal Pocahontas Gas LLC – Oil, Gas, and CBM CNX Gas Company LLC – Surface 0.29 Acres 0.0081%
- 86B. Buchanan Mining Company LLC Coal Pocahontas Gas LLC – Oil, Gas, and CBM Appalachian Energy, Inc. – Oil and Gas Leased (retained acres) CNX Gas Company LLC – Surface 0.32 Acres 0.0089%

"This title block is for general informational purposes only and does not reflect an analysis of the severance deed and its effect upon coal bed methane ownership and should not be relied upon for such purpose."

Page 23 of 28

Page Number 30.

Pocahontas Gas LLC UNIT VS16 3593.26 Acre Unit Tract Identifications

- 87A. Buchanan Mining Company LLC Coal Pocahontas Gas LLC – Oil, Gas, and CBM Buchanan Mining Company LLC – Surface 5.59 Acres 0.1556%
- Buchanan Mining Company LLC Coal Pocahontas Gas LLC – Oil, Gas, and CBM Appalachian Energy, Inc. – Oil and Gas Leased (retained acres) Buchanan Mining Company LLC – Surface 3.13 Acres 0.0874%
- 88A. Buck Jewell Resource, LLC (100-acre tract) All Minerals Except the Jawbone Seam Revelation Energy, Inc. – Jawbone Seam of Coal Buchanan Mining Company LLC – Coal Below Tiller Seam Leased Appalachian Energy, Inc. – Oil and Gas (retained acres) Appalachian Energy, Inc. – CBM Leased (deemed leased JV) Buck Jewell Resources, LLC – Surface 31.75 Acres 0.8836%
- Buck Jewell Resource, LLC (100-acre tract) All Minerals Except the Jawbone Seam Revelation Energy, Inc. – Jawbone Seam of Coal Buchanan Mining Company LLC – Coal Below Tiller Seam Leased Appalachian Energy, Inc. – Oil and Gas (retained acres) Appalachian Energy, Inc. – CBM Leased (deemed leased JV) Commonwealth of Virginia SR 628 – Surface 0.94 Acres 0.0262%
- 88C. Buck Jewell Resource, LLC (100-acre tract) All Minerals Except the Jawbone Seam Revelation Energy, Inc. – Jawbone Seam of Coal Buchanan Mining Company LLC – Coal Below Tiller Seam Leased Appalachian Energy, Inc. – Oil and Gas (retained acres) Appalachian Energy, Inc. – CBM Leased (deemed leased JV) Unknown – Surface 2.78 Acres 0.0774%
- 88D. Buck Jewell Resource, LLC (100-acre tract) All Minerals Except the Jawbone Seam Revelation Energy, Inc. – Jawbone Seam of Coal Buchanan Mining Company LLC – Coal Below Tiller Seam Leased Appalachian Energy, Inc. – Oil, Gas, and CBM Leased (deemed leased JV) Buck Jewell Resources, LLC – Surface 1.16 Acres 0.0323%
- 88E. Buck Jewell Resource, LLC (100-acre tract) All Minerals Except the Jawbone Seam Revelation Energy, Inc. – Jawbone Seam of Coal Buchanan Mining Company LLC – Coal Below Tiller Seam Leased Appalachian Energy, Inc. – Oil, Gas, and CBM Leased (deemed leased JV) Buck Jewell Resources, LLC – Surface 12.27 Acres 0.3415%

"This title block is for general informational purposes only and does not reflect an analysis of the severance deed and its effect upon coal bed methane ownership and should not be relied upon for such purpose."

Page 24 of 28

Page Number 31.

210000968

- 88F. Buck Jewell Resource, LLC (100-acre tract) All Minerals Except the Jawbone Seam Revelation Energy, Inc. – Jawbone Seam of Coal Buchanan Mining Company LLC – Coal Below Tiller Seam Leased Appalachian Energy, Inc. – Oil, Gas, and CBM Leased (deemed leased JV) Commonwealth of Virginia SR 628 – Surface 0.88 Acres 0.0245%
- 89A. Buchanan Mining Company LLC, et al (Big Vein 340.34-acre tract) Coal Island Creek Coal Company – Coal Below Tiller Seam Leased Buchanan Mining Company LLC – P3 Seam Subleased Revelation Energy, Inc. – Tiller and Above Coal Leased Weyerhaeuser NR Company, et al – Oil, Gas, and CBM Pocahontas Gas LLC – CBM Leased James Horn, et al – Surface 29.95 Acres 0.8335%
- 89B. Buchanan Mining Company LLC, et al (Big Vein 340.34-acre tract) Coal Island Creek Coal Company – Coal Below Tiller Seam Leased Buchanan Mining Company LLC – P3 Seam Subleased Revelation Energy, Inc. – Tiller and Above Coal Leased Weyerhaeuser NR Company, et al – Oil, Gas, and CBM Pocahontas Gas LLC – CBM Leased Don Honaker, et al – Surface 4.17 Acres 0.1161%
- 89C. Buchanan Mining Company LLC, et al (Big Vein 340.34-acre tract) Coal Island Creek Coal Company – Coal Below Tiller Seam Leased Buchanan Mining Company LLC – P3 Seam Subleased Revelation Energy, Inc. – Tiller and Above Coal Leased Weyerhaeuser NR Company, et al – Oil, Gas, and CBM Pocahontas Gas LLC – CBM Leased Commonwealth of Virginia SR 628 – Surface 2.13 Acres 0.0593%
- 89D. Buchanan Mining Company LLC, et al (Big Vein 340.34-acre tract) Coal Island Creek Coal Company – Coal Below Tiller Seam Leased Buchanan Mining Company LLC – P3 Seam Subleased Revelation Energy, Inc. – Tiller and Above Coal Leased Weyerhaeuser NR Company, et al – Oil, Gas, and CBM Pocahontas Gas LLC – CBM Leased Lawrence Horn, et ux – Surface 29.24 Acres 0.0122%

"This title block is for general informational purposes only and does not reflect an analysis of the severance deed and its effect upon coal bed methane ownership and should not be relied upon for such purpose."

Page 25 of 28

Page Number 32.

- 89E. Buchanan Mining Company LLC, et al (Big Vein 340.34-acre tract) Coal Island Creek Coal Company – Coal Below Tiller Seam Leased Buchanan Mining Company LLC – P3 Seam Subleased Revelation Energy, Inc. – Tiller and Above Coal Leased Weyerhaeuser NR Company, et al – Oil, Gas, and CBM Pocahontas Gas LLC – CBM Leased Don Honaker – Surface 0.44 Acres 0.0122%
- 89F. Buchanan Mining Company LLC, et al (Big Vein 340.34-acre tract) Coal Island Creek Coal Company – Coal Below Tiller Seam Leased Buchanan Mining Company LLC – P3 Seam Subleased Revelation Energy, Inc. – Tiller and Above Coal Leased Weyerhaeuser NR Company, et al – Oil, Gas, and CBM Pocahontas Gas LLC – CBM Leased Shaw Honaker Heirs, et al – Surface 23.87 Acres 0.6643%
- 89G. Buchanan Mining Company LLC, et al (Big Vein 340.34-acre tract) Coal Island Creek Coal Company – Coal Below Tiller Seam Leased Buchanan Mining Company LLC – P3 Seam Subleased Revelation Energy, Inc. – Tiller and Above Coal Leased Weyerhaeuser NR Company, et al – Oli, Gas, and CBM Pocahontas Gas LLC – CBM Leased Allen Dwayne Keen – Surface 1.39 Acres 0.0387%
- 89H. Buchanan Mining Company LLC, et al (Big Vein 340.34-acre tract) Coal Island Creek Coal Company – Coal Below Tiller Seam Leased Buchanan Mining Company LLC – P3 Seam Subleased Revelation Energy, Inc. – Tiller and Above Coal Leased Weyerhaeuser NR Company, et al – Oil, Gas, and CBM Pocahontas Gas LLC – CBM Leased Shaw Honaker Heirs, et al – Surface 5.01 Acres 0.1394%
- 89I. Buchanan Mining Company LLC, et al (Big Vein 340.34-acre tract) Coal Island Creek Coal Company – Coal Below Tiller Seam Leased Buchanan Mining Company LLC – P3 Seam Subleased Revelation Energy, Inc. – Tiller and Above Coal Leased Weyerhaeuser NR Company, et al – Oil, Gas, and CBM Appalachian Energy, Inc. – Oil and Gas (retained acres) Pocahontas Gas LLC – CBM Leased Shaw Honaker Heirs, et al – Surface 6.52 Acres 0.1815%

"This title block is for general informational purposes only and does not reflect an analysis of the severance deed and its effect upon coal bed methane ownership and should not be relied upon for such purpose."

Page 26 of 28

Page Number 33.

Pocahontas Gas LLC UNIT VS16 3593.26 Acre Unit Tract Identifications

- 89J. Buchanan Mining Company LLC, et al (Big Vein 340.34-acre tract) Coal Island Creek Coal Company – Coal Below Tiller Seam Leased Buchanan Mining Company LLC – P3 Seam Subleased Revelation Energy, Inc. – Tiller and Above Coal Leased Weyerhaeuser NR Company, et al – Oil, Gas, and CBM Appalachian Energy, Inc. – Oil and Gas (retained acres) Pocahontas Gas LLC – CBM Leased Commonwealth of Virginia SR 628 – Surface 0.61 Acres 0.0170%
- 89K. Buchanan Mining Company LLC, et al (Big Vein 340.34-acre tract) Coal Island Creek Coal Company – Coal Below Tiller Seam Leased Buchanan Mining Company LLC – P3 Seam Subleased Revelation Energy, Inc. – Tiller and Above Coal Leased Weyerhaeuser NR Company, et al – Oil, Gas, and CBM Appalachian Energy, Inc. – Oil and Gas (retained acres) Pocahontas Gas LLC – CBM Leased Unknown Surface Owner – Surface 0.49 acres 0.0136%
- 89L. Buchanan Mining Company LLC, et al (Big Vein 340.34-acre tract) Coal Island Creek Coal Company – Coal Below Tiller Seam Leased Buchanan Mining Company LLC – P3 Seam Subleased Revelation Energy, Inc. – Tiller and Above Coal Leased Weyerhaeuser NR Company, et al – Oil, Gas, and CBM Pocahontas Gas LLC – CBM Leased Shaw Honaker Heirs, et al – Surface 2.39 Acres 0.0665%
- 89M. Buchanan Mining Company LLC, et al (Big Vein 340.34-acre tract) Coal Island Creek Coal Company – Coal Below Tiller Seam Leased Buchanan Mining Company LLC – P3 Seam Subleased Revelation Energy, Inc. – Tiller and Above Coal Leased Weyerhaeuser NR Company, et al – Oil, Gas, and CBM Pocahontas Gas LLC – CBM Leased Commonwealth of Virginia SR 628 – Surface 0.82 Acres 0.0228%
- 89N. Buchanan Mining Company LLC, et al (Big Vein 340.34-acre tract) Coal Island Creek Coal Company – Coal Below Tiller Seam Leased Buchanan Mining Company LLC – P3 Seam Subleased Revelation Energy, Inc. – Tiller and Above Coal Leased Weyerhaeuser NR Company, et al – Oil, Gas, and CBM Pocahontas Gas LLC – CBM Leased Vernie Cantrell, et al – Surface 5.84 acres 0.1625%

"This title block is for general informational purposes only and does not reflect an analysis of the severance deed and its effect upon coal bed methane ownership and should not be relied upon for such purpose."

Page 27 of 28

Pocahontas Gas LLC UNIT VS16 3593.26 Acre Unit Tract Identifications

- 890. Buchanan Mining Company LLC, et al (Big Vein 340.34-acre tract) Coal Island Creek Coal Company – Coal Below Tiller Seam Leased Buchanan Mining Company LLC – P3 Seam Subleased Revelation Energy, Inc. – Tiller and Above Coal Leased Weyerhaeuser NR Company, et al – Oil, Gas, and CBM Pocahontas Gas LLC – CBM Leased Hubert Profitt, et ux – Surface 13.23 Acres 0.3682%
- 89P. Buchanan Mining Company LLC, et al (Big Vein 340.34-acre tract) Coal Island Creek Coal Company – Coal Below Tiller Seam Leased Buchanan Mining Company LLC – P3 Seam Subleased Revelation Energy, Inc. – Tiller and Above Coal Leased Weyerhaeuser NR Company, et al – Oil, Gas, and CBM Pocahontas Gas LLC – CBM Leased Kermit Rife, et ux – Surface 4.80 Acres 0.1336%
- 89Q. Buchanan Mining Company LLC, et al (Big Vein 340.34-acre tract) Coal Island Creek Coal Company – Coal Below Tiller Seam Leased Buchanan Mining Company LLC – P3 Seam Subleased Revelation Energy, Inc. – Tiller and Above Coal Leased Weyerhaeuser NR Company, et al – Oil, Gas, and CBM Pocahontas Gas LLC – CBM Leased Glen Boyd, et al – Surface 4.00 Acres 0.1113%
- 89R. Buchanan Mining Company LLC, et al (Big Vein 340.34-acre tract) Coal Island Creek Coal Company – Coal Below Tiller Seam Leased Buchanan Mining Company LLC – P3 Seam Subleased Revelation Energy, Inc. – Tiller and Above Coal Leased Weyerhaeuser NR Company, et al – Oil, Gas, and CBM Appalachian Energy, Inc. – Oil and Gas (retained acres) Pocahontas Gas LLC – CBM Leased Allen Keen – Surface 0.25 Acres 0.0070%
- 90. P. J. Brown Heirs, et al (573.80 Acre Tract) Fee Buchanan Mining Company, LLC – Coal Below Drainage Leased Revelation Energy, LLC – Coal Above Drainage Leased Pocahontas Gas LLC – Oil, Gas and CBM Leased (99.8677%) 60.22 Acres 1.6759%

"This title block is for general informational purposes only and does not reflect an analysis of the severance deed and its effect upon coal bed methane ownership and should not be relied upon for such purpose."

Page 28 of 28

Page Number 35.

Exhibit B3 VS16

210000968

Docket #VGOB 21-0420-4237 List of all unleased Owners/Clalmants {3,593.26 Acre Unit]

	Acres in Unit	Interest in Unit	
OIL & GAS OWNERSHIP			
Tract #24 - D.43 Acres			
Caroline Cole Keen, et al. (Caroline Cole Gregory Heirs, Devisees, Successors or Assigns) 79.10 Acre Trect	0.43 acres	0.0120%	
(1) Caroline Cole Gregory Heirs, Devisees, Successors or Assigns			
 (i) Nannie Gamett Cole Cooper Heirs, Devisees, Successors or Assigns (1/9) 			
(i.9) Thurman Gerald Cooper Heirs, Devisees, Successors or Assign	ns (1/81)		
(i.9.1) Bruce Michael Cooper Heirs, Devisees, Successors or Assi	gna		
(i.9.1.1) Teena Cooper P.O. Box 131 North Tazewell, VA 24630	0.0009 acres 1/486 of 0.43 acres	0.0000%	
(i.9.2) Rita Gail Cooper 970 Hillman Highway NE, Lot 13 Abingdon, VA 24210	0.0009 acres 1/486 of 0.43 acres	0.0000%	
(i.8.3) Theima Cooper Mullins 1019 E Second St. Apt. 1 Richlands, VA 24641	0.0009 acres 1/486 of 0.43 acres	0.0000%	
(i.9.4) Teresa Lynn Rogers PO Box 1717 Richlands, VA 24641	0.0009 acres 1/486 of 0.43 acres	0.0000%	
(i.8.5) Thurman G. Cooper, Jr. 17215 Dismal River Rd Whitewood, VA 24657	0.0009 acres 1/488 of 0.43 acres	0.0000%	
(i.9.6) Terry Allen Cooper 17216 Ian Lane, Lot #10 Abingdon, VA 24210	0.0009 acres 1/486 of 0.43 acres	0.0000%	
Total Tract A Total Tract Percen			
Tract #28 - 0.10 Acres	age 0.000 %		
(1) Cole Cemetery E.J. Compton, et al - Trustees (1895 Deed) current trustees unknown	0.10 acres	0.0028%	
Tract #27 - 2.65 Acres			
(1) Buck Jeweil Resources LLC PO Box 743 Doran, VA 24812	2.85 acres	0.0737%	
Tract #30 - 0.34 Acres			
(1) Roger L. Sanders PÖ Box 82 Pilgrims Knob, VA 24834	0.34 acres	0.0095%	
Tract #31 - 0.34 Acres			
(1) W.B. Day Heira, et al	0.34 acres	0.0095%	
(a) William Belvie Day Heirs, Devisees, Successors, or Assigns (Documentation Pending)	0.1700 acres 1/2 of 0.34 acres	0.0047%	
(s.1) Josephine Crutchfield Day Trusti	Life Estate extinguished at death		
(a.2) Narshel Deannes Day Heirs, Devisees, Successors, or Assigns (Documentation Pending)			
(a.2.1) Doraleen R. Day 12281 S 3600 W Riverton, UT 64065			

3/18/2021

Exhibit B3 V\$16 Docket #VGOB 21-0420-4237 List of all unleased Owners/Cialmants (3.593.26 Arra Unit)

210000968

Interest in Acres in Unit Unit (a.3) Marvin Day 2841 Rimrock Road Moab, UT 84532 (a.4) Melvin Day 581 Mountain View Drive Moab, UT 64532 (a.5) Randy Day 755 N Main Street Moab, UT 84532 (a.6) Franklin Belvie Sims Heirs, Devisees, Successors, or Assigns (a.6.1) Frankin Rance Sims 10715 Helendale Avenue Tujunga, CA 91042 (a.6.2) Edward Glenn Sima 10715 Helendale Avenue Tujunga, CA 91042 (a.6.3) Carri Sims Fields 8627 Le Berthon Street Sunland, CA 91040 (b) Martha Lee Day Sims Heirs, Devisees, Successors, or Assigns 0.1700 acres 0.0047% (Documentation Pending) 1/2 of 0.34 acres (b.1) Franklin Belvie Sims Heirs, Devisees, Successors, or Assigns (b.1.1) Franklin Rance Sims 19715 Helendale Avenue Tujunga, CA 91042 (b.1.2) Edward Glenn Sims 10715 Helendale Avenue Tujunga, CA 91042 (b.1.3) Carri Sims Fields 8627 Le Berthon Street Sunland, CA 91040 Total Tract Acros 0.3400 Total Tract Percentage 0.0095% Tract #32 - 0.34 Acres (1) Roger L. Sanders 0.34 acres 0.0095% PO Box 82 Pilgrims Knob, VA 24634 Tract #33 - 0.14 Acres (1) Roger L. Sanders 0.0039% D.14 acres PO Box 82 Pilgrims Knob, VA 24634 Tract #34 - 0.53 Acres (1) Sandra L. Coleman 0.53 acres 0.0147% 16699 Dismal River Rd Whitewood, VA 24657 Tract #38 - 0.02.Acres (1) George and Corby Wimmer Heirs, Devisees, Successors, 0.02 acres 0.0006% or Assigns (a) Donald R. Wimmer 0.004D acres 0.0001% 170 Chest Lane 1/5 of 0.02 acres Cedar Bluff, VA 24609

Page 2 of 13

Exhibit B3 VS16

210000968

Docket #VGOB 21-0420-4237 List of all unleased Owners/Claimants {3,593.26 Acra Unit}

			Acres in Unit	Interest In Unit	
(b)	Ronald L. Wimmer 16110 Mary Street Abingdon, VA 24210		0.0040 acres 1/5 of 0.02 acres	0.0001%	
(C)	Carol W. Maxwell 9986 Statesville Road North Wilkeeboro, NC 28659		0.0040 acres 1/5 of 0.02 acres	0.0001%	
(<i>d</i>)	Jerry W. Wimmer 21193 Azure Lane Abingdon, VA 24211		0.0040 acres 1/5 of 0.02 acres	0.0001%	
(8)	Peggy W. Cole 16155 Dismal River Road Whitewood, VA 24857		0.0040 acres 1/5 of 0.02 acres	0.0001%	
		Total Tract Acres Total Tract Percentage	0.0200 0.0006%		
Tra	ct #39 - 0.28 Acres				
(1)	Ricky Goodman, et al		0.28 acres	0.0078%	
(a)	Richard Keith Goodman 6 Heritage Drive, Apt 8 Bristol, VA 24201		Life Estate		
(b)	Ricky Kent Goodman PO Bax 2 Whitewaod, VA 24657		0.1400 acres 1/2 of 0.28 acres	0.0039%	
(C)	Betty Jo Smith Heirs, Davisees, Successors, or Assigna				
	(c.1) Donald Jean Smith 1661 Wardell Road Cedar Bluff, VA 24609		0.1400 acres 1/2 of 0.28 acres	0.0039%	
		Total Tract Acres Total Tract Percentage			
Tra	<u>et #40 - 0.21 Acres</u>				
(1)	Ricky Goodman, et al		D.21 acres	0.0058%	
(8)) Richard Kelth Goodman 8 Heritage Drive, Apt 8 Bristol, VA 24201		Life Estate		
(b)	Ricky Kent Goodman PO Box 2 Whitewood, VA 24657		0.1050 acres 1/2 of 0.21 acres	0.0029%	
(c)	Betty Jo Smith Heirs, Devisees, Successors, or Assigns				
	(c.1) Donald Jean Smith 1661 Wardell Road Cedar Bluff, VA 24609		0.1050 acres 1/2 of 0.21 acres	0.0029%	
		Total Tract Acres Total Tract Percentage			
Tra	ct #41 - 0.21 Acres				
(1)	Billy Brlan Channing Wimmer, et al		0.21 acres	0.0058%	
(a)) Billy Brian Channing Wimmer 1089 Whitee Bottom Circle Whitewood, VA 24657		0.105D acres 1/2 of 0.21 acres	0.0028%	
(b)	2achary Suel Wimmer 1089 Whitee Bottom Circle Whitewood, VA 24657		0.1050 acres 1/2 of 0.21 acres	0.0029%	
		Total Tract Acres Total Tract Percentage			

Page 3 of 13

Exhibit 83 VS18 Docket #VGOB 21-0420-4237 List of all unleased Owners/Claimants (3,593.26 Acre Unit)

	Acres in Unit	Interest In Unit	·····
Tract #43 - 0.14 Acres			
(1) James Keene PO Box 298 Pilgrims Knob, VA 24634	D.14 acres	0.0039%	
Tract #45 - 0.02 Acres			
(1) James Keene PO Box 298 Pilgrims Knob, VA 24634	0.02 acres	0.0006%	
Tract #46 - 0.24 Agres			
(1) David Sparks, et al (A/K/A William Lewis Keene Heirs)	0.24 acres	0.0067%	
(a) Macie Stewart Heirs, Devisees, Successors or Assigns			
(a.1) Ervin Stewart Heirs, Devisees, Successors or Assigns			
(a.1.2) James C. Stewart Heirs, Devisees, Successors or Assigns			
(s.1.2.1) Hattie N. Stewart 16182 Robindale Dr. Strongsville, OH 44136-3462	0.0060 acres 1/40 of 0.24 acres	0.0002%	
(b) Alva Woodrow Keene Heirs. Devisees, Successors or Assigns			
(b.1) Myrtle F. Keene Heirs, Devisees, Successors or Assigns			
(b.1.2) Lewey Albert Keene Heirs, Devisees, Successors, or Assigns			
(b.1.2.1) Angela Firebaugh 74 Chesney Piace Blue Ridge, VA 24064	0.0100 acres 1/24 of 0.24 acres	0.0003%	
(b.1.3) Anna Joyce Smith 310 Joyce Drive Winston-Salem, NC 27107	0.0100 acres 1/24 of 0.24 acres	0.0003%	
(c) Lizzie Bell Stewart Heirs, Devisees, Successors or Assigns			
(c.1) Thomes Stewart Heirs, Devisees, Successors or Assigns			
(c.1.3) Betty Carol Summy 89 Carolina Mb Dr Waynesville, NC 28784	0.0100 acres 1/24 of 0.24 acres	0.0003%	
(d) Charles Keen Heirs, Devisees, Successors or Assigns			
(d.1) Mary Stewart Keene Heirs, Devisees, Successors or Assigns			
(d.1.1) Loretta Moore Heirs, Devisees, Successors. or Assigns (Documentation Pending)	0.0100 acres 1/24 of 0.24 acres	0.0003%	
(d.1.2) Shelia Craig 7705 Coach Park Dr Jacksonville, FL 32244-3408	0.0100 acres 1/24 of 0.24 acres	0.0003%	
(d.1.3) Judy Cooper 44145 Flynn Rd Callehan, FL 32011-7392	0.0100 acres 1/24 of 0.24 acres	0.0003%	
(h) JoAnn Mullins Heirs, Devisees, Successors, or Assigns			

(h.1) Lowell Mullins Heirs, Devisees, Successors, or Assigns

-

Page Number 39.

Exhibit B3 VS18 Docket #VGOB 21-0420-4237 List of all unleased Owners/Claimants {3,593.26 Acre Unit}

		Acres	in Unit	Unit	_
(h.1.1) Sunni Krantz 205 Redbud Lane Palatka, FL 32177		0.0300 1/8	acres of 0.24 acres	0.0008%	
	Total Tract Acres Total Tract Percentage	0.0960			
ract #47 - 0.12 Acres					
(1) Christopher Lance Wimmer, et al		0.12	acres	0.0033%	
(a) Christopher Lance Wimmer 1089 Whites Bottom Circle Whitewood, VA 24657		0.0600 1/2	acres of 0.12 acres	0.0017%	
(b) Rita Faye Wimmer PO Box 12 Pounding Mill, VA 24637		0.0600 1/2	acres of 0.12 acres	0.0017%	
	Total Tract Acres Total Tract Percentage	0.1200			
Fract #48 - 0.11 Acres					
 James Keene PO Box 298 Pilgrims Knob, VA 24634 		0.11	acres	0.0031%	
Tract #49 - 0.11 Acres					
(1) Beiva Jean Justus 1074 Whites Bottom Circle Whitewood, VA 24657		0.11	acres	0.0031%	
Tract #50 - 0.11 Acres					
 Archie Q. and Cathy L. White, t/e 1084 Whites Bottom Circle Whitewood, VA 24657 		0.11	acres	0.0031%	
Tract #51 - 0.11 Acres					
(1) Jerry D. and Jacalyn Brewster, Ve 3972 Wardell Road Pounding Mill, VA 24637		0.11	acres	0.0031%	
Tract #52 - 0.05 Acres					
 Jenry D. and Jacalyn Brewster, Ve 3972 Wardell Road Pounding Mill, VA 24837 		0.05	acres	0.0014%	
Tract #53 - 0.15 Acres					
(1) Vicky Lynn Justus, et al		0.15	acres	0.0042%	
 (a) Danny Paul Justua Heirs, Devisees, Succe or Assigns 	. FIDB88				
(a.1) Vicky Lynn Justus 3325 Old Lester's Fork Road Grundy, VA 24614		0.0500 1/3	acres of 0.15 acres	0.0014%	
(a.2) Matthew Wyatt Justus 10 Lillie Lane Elgin, SC 29045		0.1000 2/3	acres of 0.15 acres	0.0028%	
	Total Tract Acres Total Tract Percentage	0.1500 0.0042%			
Tract #54 - 0.11 Acres					
(1) Nancy Lester, et al		0.11	acres	0.0031%	
(a) Nancy Lovetta Lester 1598 Pee Patch Road		0.0367	acres of 0, 11 acres	0.0010%	

Page 5 of 13

Page Number 40.

Exhibit B3 VS16 Docket #VGOB 21-0420-4237 List of all unleased Owners/Claimants {3,593.20 Acre Unit}

		Acres	in Unit	interest in Unit	
(b) Angels Sparks 1098 Whitee Bottom Circle Whitewood, VA 24687		0.0367 1/3	acres of 0.11 acres	0.0010%	
(c) Drema Stanford 1036 Trenton Road Oakwood, VA 24831		0.0367 1/3	acres of 0.11 acres	0.0010%	
	Total Tract Acres Total Tract Percentage	0.1100 0.0031%			
Tract #56 - 0.12 Acres					
(1) Nancy Lester, et al		0.12	80168	0.0033%	
(a) Nancy Lovatta Lester 1598 Pee Patch Road Jewell Ridge, VA 24622		0.0400 1/3	acres of 0.12 acres	0.0011%	
(b) Angela Sparks 1098 Whites Bottom Circle Whitewood, VA 24657		0.0400 1/3	acres of 0.12 acres	0.0011%	
(c) Drema Stanford 1036 Trenton Road Oakwood, VA 24631		0.0400 1/3	acres of 0.12 acres	0.0011%	
	Total Tract Acres Total Tract Percentage	0.1200			
Tract #56 - 0.83 Acres					
 County of Buchanan Virginia PO Box 1056 Grundy, VA 24614 		0.83	3 acres	0.0231%	
Notices and Correspondence: County of Buchanan Virginia Attn: Robert Craig Horn - County Admini PO Box 1056 Grundy, VA 24814	strator				
Tract #57 - 0.15 Acres					
Caroline Cole Keen, et al. (Caroline Cole Gregory Heirs, Devisees, Succe 79.10 Acre T/ect	essore or Assigns)	0.11	5 acres	0.0042%	
(1) Caroline Cole Gregory Heirs, Devisees, Successors or Assigns					
 (i) Nannie Garnett Cole Cooper Heirs, Devis Successors or Assigns (1/9) 	ees,				
(I.9) Thurman Gerald Cooper Hairs, Devi	isees, Successors or Assigns (1/81	1}			
(i.9.1) Bruce Michael Cooper Heirs, De	visees, Successors or Assigns				
(i.8.1.1) Teena Cooper P.O. Box 131 North Tazewell, VA 24630			3 acres 6 of 0.15 acres	0.0000%	
(I.9.2) Rita Gail Cooper 970 Hillman Highway NE, Lot 13 Abingdon, VA 24210			3 acres 6 of 0.15 acres	0.0000%	
(I.9.3) Thelma Cooper Mullins 1019 E Second St, Apt. 1 Richlands, VA 24641			3 acres 6 of 0.15 acres	0.0000%	
(i.9.4) Teresa Lynn Rogers PO Box 1717 Richlands, VA 24641			3 acres 6 of 0.15 acres	0.0000%	

Page 6 of 13

Page Number 41.

Exhibit B3 V\$16 Docket #VGOB 21-0420-4237 List of all unleased Owners/Claimants {3,593.26 Acre Unit}

	Acres in Unit	Interest in Unit
(i.9.6) Terry Allan Cooper 17216 lan Lane, Lot #10 Abingdon, VA 24210	0.0003 acres 1/486 of 0.15 acres	0.0000%
Total Tract Acre Total Tract Percentag		
Tract #58 - 17.07 Acres		
(1) P.J. Brown Heira, et al (889.00 Acre Tract)	17.07 acres	0.4751%
(f) James B. Brown Heirs, Devisees, Successors or Assigns (1/6)	Predeceased Petton J. Brown	
(f.5) Henry P. Brown Heirs, Devisees, Successors or Assigns (1/42 + 1/252 = 1/36) (1/252 remaining)	B. Inherited a 1/252 interest from	James B. Brown (1/7th divided between 6 children) 1 Florence Crabtree = (1/7th divided between siblings or their heirs = 1/42, the heirs of Jemes B. Brown = 1/252)
(1.5.4) Eugene Lee Brown Heirs, Devisees Successors or Assigns (1/504)		152 interest from Florence Crabtree Children (1/756 divided between 5 children)
(f.5.4.2) Virgina Brown Paimer 28088 NC Highway B Denton, NC 27239	0.005 acres 1/3780 of 17.07 acres	0.0001%
(1.5.4.3) Benjamin Patton Brown 72 Beths Lane Cedar Bluff, VA 24609	0.005 acres 1/3780 of 17.07 acres	0.0001%
(1.5.4.4) Charles Henry Brown 14376 Peaceful Valley Road Abingdon, VA 24210	0.005 acres 1/3780 of 17.07 acres	0.0001%
(1.5.4.5) William David Brown 608 Fulton Street Millville, NJ 08332	0.005 acres 1/3780 of 17.07 acres	0.0001%
(f.5.4.6) Eugene L. Brown, Jr. 3875 Gratton Road Tazewell, VA 24651	0.005 acres 1/3780 of 17.07 acres	0.0001%
Total Tract Acr Total Tract Percenta;		
Tract #59 - 0.27. Acres		
(1) Caroline Keen PO Box 233 Whitewood, VA 24657	0.27 acres	0.0075%
Tract #60 - 27.78 Acres		
Caroline Cole Heirs. Devisees, Successors ar Assigns et al 33.04 Acre Tract	27.78 acres	0.7731%
(1) Caroline Cole Heirs, Devisees, Successors or Assigns		
(d) Leonard P. Cole	Conveyed by deed dated 6/14/1	972 to B.W. & Lens McDonald (DB 207 PG 254)
(d.1) B.W. McDonald	Conveyed interest 4/20/1985 to i	Lens McDoneld (DB 321 PG 236)
(d.2) Lena McDonald Heirs, Devisees, Successors or Assigns *		
(d.2.1) Byrd W. McDonald* 10456 NW 2nd Ave Portland, OR 97231	0.617 scres 1/45 of 27.78 acres	0.0172%
(d.2.4) Greta McDonald Meek" 177 Colvin Branch Oil Springs, KY 41238	0.617 acres 1/45 of 27.76 acres	0.0172%
(g) Caroline C. Keen * P.O. Box 233	3.087 acres 1/9 of 27.78 acres	0.0859%

Page 7 of 13

Page Number 42.

Exhibit B3 VS16 Docket #VGOB 21-6420-4237 List of all unleased Owners/Claimants (3,593.26 Acra Unit)

		Acres in Unit	interest in Unit	
(h.7) Thurman Cooper Heirs, Devisees, Succ or Assigns	essors			
(h.7.1) Bruce Michael Cooper Heirs, Devise Successors or Assigns	66,			
(h.7.1.1) Teena Gooper PO Box 131 North Tazewell, VA 24630		0.057 acres 1/486 of 27.78 acres	0.0016%	
(h.7.2) Rita Gail Cooper 970 Hillman Hwy NE, Lot 13 Abingdon, VA 24210		0.057 acres 1/486 of 27.78 acres	0.0016%	
(h.7.3) Thelma Cooper Mullins 1019 E 2nd St, Apt 1 Richlands, VA 24641		0.057 acres 1/486 of 27.78 acres	0.0016%	
(h.7.4) Teresa Lynn Rogers PO Box 1717 Richlands, VA 24841		0.057 acres 1/488 of 27.78 acres	0.0016%	
(h.7.5) Thurman G. Cooper, Jr. 17215 Dismal River Rd Whitewood, VA 24657		0.057 acres 1/488 of 27.78 acres	0.0016%	
(h.7.6) Terry Allen Cooper 17216 fan Ln, Lot #10 Abingdon, VA 24212-2581		0.057 acres 1/486 of 27.78 acres	0.0016%	
	Total Tract Acres	4.6643 0.1298%		
ract's #61A (38.80 acres), 61B (2.23 acres), an	Contraction of the second			
** The acreages of the above tracts with identication of the second seco	al ownership have been combine	ad in an effort to reduce exhibit .	Size	
** The acreages of the above tracts with klentic Caroline Cole Keen, et al. Caroline Cole Gregory Heirs, Devisaes, Successo		ed in an effort lo reduce exhibit . 41.42 acres	1.1527%	
** The acreages of the above tracts with klentic Caroline Cole Keen, et al. 'Caroline Cole Gregory Heirs, Devisees, Successo 79.10 Acre Tract				
 The acreages of the above tracts with Identical Caroline Cole Keen, et al. Caroline Cole Gregory Heirs, Devisees, Successor 79, 10 Acre Tract (1) Caroline Cole Gregory Heirs, Devisees, 	ors or Assignaj			
 The acreages of the above tracts with Identical Caroline Cole Keen, et al. Caroline Cole Gregory Heirs, Devisees, Successon 79,10 Acre Tract Caroline Cole Gregory Heirs, Devisees, Successors or Assigns (i) Nannie Garnett Cole Cooper Heirs, Devisees 	ors or Assignaj ,	41.42 acres		
 ** The acreeges of the above tracts with identical Caroline Cole Keen, et al. Caroline Cole Gregory Heirs, Devisees, Successor 19.10 Acre Tract (1) Caroline Cole Gregory Heirs, Devisees, Successors or Assigns (i) Nannie Gamett Cole Cooper Heirs, Devisees Successors or Assigns (1/9) 	ors or Assigns) a, ba, Successors or Assigns (1/81)	41.42 acres		
 ** The acreeges of the above tracts with identical Caroline Cole Keen, et al. Caroline Cole Gregory Heirs, Devisees, Successor 79.10 Acre Tract (1) Caroline Cole Gregory Heirs, Devisees, Successors or Assigns (i) Nannie Garnett Cole Cooper Heirs, Devisees Successors or Assigns (1/9) (i.9) Thurman Gerald Cooper Heirs, Devisee 	ors or Assigns) a, ba, Successors or Assigns (1/81)	41.42 acres		
 ** The acreeges of the above tracts with identical Caroline Cole Keen, et al. Caroline Cole Gregory Heirs, Devisees, Successor 19.19 Acre Tract (1) Caroline Cole Gregory Heirs, Devisees, Successors or Assigns (i) Nannie Garnett Cole Cooper Heirs, Devisees Successors or Assigns (1/9) (i.9) Thurman Gerald Cooper Heirs, Devisee (i.9.1) Bruce Michael Cooper Heirs, Devisee (i.9.1.1) Teens Cooper P.O. Box 131 	ors or Assigns) a, ba, Successors or Assigns (1/81)	41.42 acres	1.1527%	
 The acraeges of the above tracts with identical Caroline Cole Keen, et al. Caroline Cole Gregory Heirs, Devisees, Successor 79.10 Acre Tract (1) Caroline Cole Gregory Heirs, Devisees, Successors or Assigns (i) Nannie Garnett Cole Cooper Heirs, Devisees Successors or Assigns (i) Nannie Garnett Cole Cooper Heirs, Devisees Successors or Assigns (1/9) (i.9) Thurman Gerald Cooper Heirs, Devisees (i.9.1) Bruce Michael Cooper Heirs, Devisee (i.9.1) Teens Cooper P.O. Box 131 North Tazewell, VA 24630 (i.9.2) Rita Gail Cooper 970 Hilman Highway NE, Lot 13 	ors or Assigns) a, ba, Successors or Assigns (1/81)	41.42 acres 0.0852 acres 1/486 of 41.42 acres 0.0852 acres	0.0024%	
 The acreeges of the above tracts with Identical Caroline Cole Keen, et al. Caroline Cole Gregory Heirs, Devisees, Successors, Successors or Assigns (1) Caroline Cole Gregory Heirs, Devisees, Successors or Assigns (1) Nannie Garnett Cole Cooper Heirs, Devisees, Successors or Assigns (1/9) (1.9) Thurman Gerald Cooper Heirs, Devisees (1.9.1) Bruce Michael Cooper Heirs, Devisee (1.9.1) Teena Cooper Heirs, Devise (1.9.1) Teena Cooper Heirs, Devise (1.9.2) Rita Gail Cooper Heirs, Devise (1.9.3) Therma Cooper Multins (1.9.3) Theima Cooper Multins 1019 E Second St, Apt. 1 	ors or Assigns) a, ba, Successors or Assigns (1/81)	41.42 acres 0.0852 acres 1/486 of 41.42 acres 0.0852 acres 1/486 of 41.42 acres 0.0852 acres 1/486 of 41.42 acres	1.1527% 0.0024% 0.0024%	
 The acreeges of the above tracts with identical Caroline Cole Keen, et al. Caroline Cole Gregory Heirs, Devisees, Successors, Successors or Assigns (1) Caroline Cole Gregory Heirs, Devisees, Successors or Assigns (1) Nannie Garnett Cole Cooper Heirs, Devisees Successors or Assigns (1/9) (18) Thurman Gerald Cooper Heirs, Devisee (1.9.1) Bruce Michael Cooper Heirs, Devisee (1.9.1) Bruce Michael Cooper Heirs, Devisee (1.9.1) Teena Cooper Heirs, Devisee (1.9.1) Bruce Michael Cooper Heirs, Devisee (1.9.1) Bruce Michael Cooper Heirs, Devisee (1.9.1) Rita Gail Cooper Heirs, Devise (1.9.1) Teena Cooper P.O. Box 131 North Tazewell, VA 24630 (1.9.2) Rita Gail Cooper Mulins 1019 E Second St. Apt. 1 Richlands, VA 24641 (1.9.4) Teresa Lynn Rogers PO Box 1717 	ors or Assigns) a, a, Successors or Assigns (1/81)	41.42 acres 0.0852 acres 1/486 of 41.42 acres 0.0852 acres 1/486 of 41.42 acres 0.0852 acres 1/486 of 41.42 acres 0.0852 acres 1/486 of 41.42 acres	1.1527% 0.0024% 0.0024% 0.0024%	
 The acreeges of the above tracts with identical Caroline Cole Keen, et al. Caroline Cole Gregory Heirs, Devisees, Successor Successors or Assigns (i) Nannie Garnett Cole Cooper Heirs, Devisees, Successors or Assigns (1/9) (i.8) Thurman Gerald Cooper Heirs, Devisees (i.8.1) Bruce Michael Cooper Heirs, Devisee (i.8.2) Rita Gail Cooper 970 Hilman Highway NE, Lot 13 Abingdon, VA 2421D (i.9.3) Thefma Cooper Mullins 1019 E Second St, Apt 1 Richlands, VA 24641 (i.9.4) Teresa Lynn Rogers PO Box 1717 Richlands, VA 24641 (i.9.5) Thurman G. Cooper, Jr. 17215 Dismel River Rd 	ors or Assigns) a, a, Successors or Assigns (1/81)	41.42 acres 0.0852 acres 1/486 of 41.42 acres	1.1527% 0.0024% 0.0024% 0.0024% 0.0024%	

Page 8 of 13

Page Number 43.

Exhibit B3 VS16 Docket #VGOB 21-0420-4237 List of all unleased Owners/Claimants {3,593.26 Acre Unit}

	Acres in Unit	Interest in Unit		
Tract's #61C (0.53 acres), 61D (0.40 acres), 61E (20.46 acres), 61F (** The acreages of the above tracts with identical ownership have be			lect retained acres	
Caroline Cole Keen, et al.	40.96 acres***	1.1399%		
(Caraline Cole Gregory Heirs, Devisees, Successors or Assigns) 79.10 Acre Trect				
(1) Caroline Cole Gregory Heirs, Devisees, Successors or Assigns				
 (i) Nannie Gamett Cole Cooper Heirs, Devisees, Successors or Assigns (1/9) 				
(i.9) Thurman Gerald Cooper Heirs, Devisees, Successors or As	signs (1/81)			
(i.9.1) Bruce Michael Cooper Heirs, Devisees, Successors or A	Assigns			
(i.s.1.1) Teena Cooper	0.0843 acres	0.0023%		
P.O. Box 131 North Tazewell, VA 24630	1/486 of 40.96 acres			
(i.9.2) Rita Gail Cooper 970 Hillman Highway NE, Lot 13 Abingdon, VA 24210	0.0843 acres 1/488 of 40.96 acres	0.0023%		
(i.9.3) Thelma Cooper Mullins 1019 E Second St, Apt. 1 Richlands, VA 24641	0.0843 acres 1/486 of 40.96 acres	0.0023%		
(i.9.4) Teresa Lynn Rogers	0.0843 acres	0.0023%		
PO Box 1717 Richlands, VA 24641	1/488 of 40.96 acres			
(i.9.5) Thurman G. Cooper, Jr. 17215 Dismal River Rd Whitewood, VA 24667	0.0843 acres 1/488 of 40.96 acres	0.0023%		
(i.9.6) Terry Allen Cooper 17216 Ian Lane, Lot #10 Abingdon, VA 24210	0.0843 acres 1/486 of 40.96 acres	0.0023%		
*** NOTE: Retained acres under Appalachian Energy lease of Oil &	Gas.			
Total Tract Total Tract Per				
Tract #65A - 75.81 Acres				
(1) LBR Holdings, LLC *	75.81 acres	2,1098%		
(1232.67 acre tract)				
PO Box 18088 Asheville, NC 28814-0058				
* Note: Summit Appelechien Operating LLC has leased the Coalbe	od Mathana astata.			
Tract's #658 (30.36 acres), 65C (0.08 acres), 65D (0.19 acres), 65E	(0.01 scres), 65F (0.21 scres), and 65G	(2.29 acres)		
(1) LBR Holdings, LLC *	33.14 acres***	0.9223%		
	33.14 acres***	0.9223%		
(1) LBR Holdings, LLC * (1232.67 acre tract) PO Box 18088	od Methane ostate.	0.9223%		
(1) LBR Holdings, LLC * (1232.67 acre tract) PO Box 18088 Asheville, NC 28814-0088 * Note: Summit Appelechian Operating LLC has leased the Coalbe	od Methane ostate.	0.9223%		
(1) LBR Holdings, LLC * (1232:67 acres tract) PO Box 18088 Asheville, NC 28814-0088 * Note: Summit Appelechian Operating LLC has fassed the Coalbe *** NOTE: Retained acres under Appelachian Energy lease of Oil &	od Methane ostate.	0.9223% 0.5761%		
(1) LBR Holdings, LLC * (1232.67 acre tract) PO Box 18088 Asheville, NC 28814-0088 * Note: Summit Appelectrian Operating LLC has leased the Coalbo *** NOTE: Retained acres under Appelachian Energy lease of Oil & Tract #70 - 20.70 Acres	od Mathana ostate. Gas.			
 (1) LBR Holdings, LLC * (1232.67 acre tract) PO Box 18088 Asheville, NC 28814-0088 * Note: Summit Appelechian Operating LLC has feased the Coalbe *** NOTE: Reteined acres under Appelachian Energy lease of Oil & Tract #70 - 20.70 Acres William 8. Dennis, et al 	od Mathana ostate. Gas.	0.5761%		
 (1) LBR Holdings, LLC * (1232,67 acres tract) PO Box 18088 Asheville, NC 28814-0088 * Note: Summit Appalechian Operating LLC has leased the Coalba *** NOTE: Retained acres under Appalachian Energy lease of Oil & Tract #70 - 20.70 Acres William B. Dennis, et al (1) B.E. Stiltner Heirs, Devisees, Successors, or Assigns 	od Mathana ostate. Gas. 20.70 acres	0.5761%		
 (1) LBR Holdings, LLC * (1232.67 acree trace) PO Box 18088 Asheville, NC 28814-0088 * Note: Summit Appelection Operating LLC has leased the Coalbo ** NOTE: Retained acres under Appelachian Energy lease of Oil & Tract #70 - 20.70 Acres William B. Dennis, et al (1) B.E. Stiltner Heirs, Devisees, Successora, or Assigns (a) Sallie E. Belcher Stiltner (a.3) Aubrey Lloyd Stillner Heirs, Devisees, Successora, 	od Mathana ostate. Gas. 20.70 acres	0.5761%		

Page 9 of 13

Page Number 44.

3/18/2021

Exhibit B3 V\$16 Docket #VGOB 21-0420-4237 List of all unleased Owners/Claimants {3,593.28 Acre Unit]

	Acres in Unit	Interest in Unit	
(a.4) Adren H.R. Stiltner Heirs. Devisees, Successors, or Assigns			
(a.4.1) Ruby Stiltner Minton Heirs, Devisees, Successors, or Assigns			
(a.4.1.1) Rayburn Minton, Il PO Box 1328 Grundy, VA 24614	0.345D acres 1/60 of 20.70 acres	0.009 <mark>6%</mark>	
(a.4.2) Betty Raines PO Box 949 Grundy. VA 24814	0.3450 acres 1/60 of 20.70 acres	0.0096%	
(a.4.3) Louise Stiltner Sawyers Heirs, Devisees, Successo or Assigns	rs,		
(a.4.3.1) Michael R. Sawyers 1166 Forest Run Road Batavia, OH 45103	0.3450 acres 1/60 of 20.70 acres	0.0096%	
(a.4.4) Aubrey Lloyd Stiltner Heirs. Devisees, Successor of Assigns v	8,		
(a.4.4.1) Virginia Elizabeth Greenway Bradley	Life Estate extinguished at death		
(a.4.4.2) Jeanne S. Provost PO Box 22 Jarrell, TX 76537	0.1150 acres 1/180 of 20.70 acres	0.0032%	
(a.4.4.3) Petsy Retiff 20509 Blue Spruce Rd Bristol, VA 24202	0.1150 acres 1/180 of 20.70 acres	0.0032%	
(a.4.4.4) Neva Jo Lambert Heirs, Devisees, Successo or Assigns (Documentation pending)	rs. 0.1150 acres 1/180 of 20.70 acres	0.0032%	
(2) Cumberiand Bank & Trust Company H.A. Street, Trustee PO Box 1975 Grundy, VA 24814	8.9000 acres 1/3 of 20.70 acres	0.1920%	
	Tract Acres 8,7400		
Total Tract 6	Percentages 0.2432%		
Tract #73 - 39.25 Acres			
Caroline Cole Gragory Heirs, Devisees, Succassors, or Assigns 100 Acre Tract	39.25 acres	1.0923%	
(1) Caroline Cole Heirs, Devisees, Successors ar Assigns			
(e) Sherman & Vergie M. Cole Heirs, Devisees, Successors or Assigne			
(e.3) Carolyn Cole Jones	Conveyed by deed dated 5/20/198	5 (DB 311 PG 821)	
		5 (DB 311 PG 823)	
(e.4) Debbie Cole Rife, et ux	Conveyed by deed dated 6/23/198	- (
(e.4) Debbie Cole Rife, et ux (e.5) Leon Lonnie Cole, et ux	Conveyed by deed dated 6/3/1985		
		(DB 316 PG 278)	
(e.5) Leon Lonnie Cole, et ux	Conveyed by deed dated 6/3/1985	(DB 316 PG 278)	
(e.5) Leon Lonnie Cole, et ux (e.6) Jennings Hobart Cole, et ux (e.a.1) Caroline C. Keen ° P.O. Box 233	Conveyed by deed dated 6/3/1985 Conveyed by deed dated 5/3/1985 2:907 ecres	(DB 316 PG 278) (DB 316 PG 278) 0.0809%	
 (e.5) Leon Lonnie Cole, et ux (e.6) Jennings Hobert Cole, et ux (e.a.1) Caroline C. Keen ° P.O. Box 233 Whitewood, VA 24657 	Conveyed by deed dated 6/3/1985 Conveyed by deed dated 5/9/1985 2.907 acres 2/27 of 39.25 acres	(DB 316 PG 278) (DB 316 PG 278) 0.0809%	
 (e.5) Leon Lonnie Cole, et ux (e.6) Jennings Hobart Cole, et ux (e.s.1) Caroline C. Keen * P.O. Box 233 Whitewood, VA 24657 (f) Graham Cole (f.1) Gallie Cole Heirs, Devisees, 	Conveyed by deed dated 6/3/1985 Conveyed by deed dated 5/9/1985 2.907 acres 2/27 of 39.25 acres	(DB 316 PG 278) (DB 316 PG 278) 0.0809%	

Page Number 45.

Page 10 of 13

Exhibit B3 V\$16 Docket #VGOB 21-0420-4237 List of all unleased Owners/Claimants {3,593.26 Acre Unit}

		Acres in Unit	interest in Unit
(1.2) Donald T. Cole Heirs, Devisees," Successors or Assigns			
(f.2.1) Donald Stephen Cole * 7583 Lakewater Drive Cincinnati, OH 45242-3005		1.454 acres 1/27 of 39.25 acres	0.8405%
(1.2.2) Kenneth Edward Cole * 31957 Redtail Reserve Sorrento, FL 32776		1.454 acres 1/27 of 39.25 acres	0.0405%
(1.3) Charles F. Cole Heirs, Devisees, Successors	or Assigns		
(f.3.1) Norma Cole Dotson Heirs, Devisees Successors, or Assigns			
(1.3.1.1) Sherry Cole	5	Sherry Cole assigned 1/2 of her inte	erest to Anthony Looney 6/25/2019, instrument# 19-0875
(f.3.1.1.1) Sherry Cole 872 Wolf Creek Trail, Apt. 5 Abingdon, VA 24210		1.4537 acres 1/27 of 39.25 acres	0.0405%
(f.3.1.1.2) Anthony Looney 128 Hampshire Drive Mooresville, NC 28115		1.4537 acres 1/27 of 39.25 acres	0.0405%
(g) Caroline C. Keen " P.O. Box 233 Whitewood, VA 2465?		4.361 acres 1/9 of 39.25 acres	0.1214%
(h) Nannie Garnett Cole Cooper Heirs, Devisees, Successors or Assigns			
(h.1) Hassell MacArthur Cooper, et ux	4	Conveyed by deed dated 10/21/19	81 (DB 283 PG 471)
(h.2) Graham Millard Cooper, et ux	(Convayed by deed dated 10/21/19	81 (DB 283 PG 883)
(h.3) Josh Wilson Gooper, et ux	4	Conveyed by dead dated 11/9/198	1 (DB 284 PG 113)
(h.4) Theima Murray, et vir	(Convayed by deed dated 2/6/1985	to Mark Sizemore (DB 309 PG 270)
(h.4.1) Mark Sizemore, et ux	(Conveyed by deed dated 8/14/198	6 (DB 323 PG 722)
(h.5) Lois Nicholson, et vir		Conveyed by deed dated 8/14/198	6 (DB 311 PG 725)
(h.6) Betty Tristan		Conveyed by dead dated 8/14/198	6 (DB 323 PG 728)
(h.a.1) Caroline C. Keen * P.O. Box 233 Whitewood, VA 24657		2.907 acres 2/27 of 38.25 acres	0.0808%
	Total Tract Acres Total Tract Percentage	18.898 0.5259%	
ract's# 75A (82.68 acres) and 75B (1.01 acres)**			
** The acreages of the above tracts with identical ow	nership heve been comb	ined in an effort to reduce exhibit s	size, and separated to reflect retained acres
S aroline Cole Keen, et al. Caroline Cole Gragory Heirs. Devisees, Successors of 184.66 Acre Tract)	Assigns)	83.69 acres	2.3291%
 Caroline Cole Gregory Heirs, Devisees, Successors or Assigns 			
(d) Leonard P. Cole (1/9)	1	marest conveyed to B. W. McDoni	ald and Lena MoDonald by deed dated 6/14/72 (DB 207-254)
(d.1) B. W. McDonald Heirs, Devisees, Successor	s or Assigns		
(d.1.1) B.W. McDonald Testamentary Trust PO Box 999 Prestonsburg, KY 41853		2.790 acres 1/30 of 83.69 acres	0.0776%
	Total Tract Acres	2.790 0.0776%	

3/18/2021

Exhibit B3 VS16 Docket #VGOB 21-0420-4237 List of all unleased Owners/Claimants {3.593.20 Acre Unit}

	Acres In Unit	interest in Unit	
Tract's# 75C (71.11 acres), 75D (5.08 acres), 75E (2.20 acres), and 75F (0.0) ** The acreages of the above tracts with identical ownership have been com		whibit size, and separated to reflect retains	ed ecres
	78.47 acres***	2.1838%	
Caroline Cole Keen, et al. (Caroline Cole Gregory Heirs, Devisees, Successors or Assigns) (164.56 Acre Tract)	(0,4/ acres	2.100076	
(1) Caroline Cole Gregory Heirs, Devisees, Successors or Assigns			
(d) Leonard P. Cole (1/9)	Interest conveyed to 8. W. A	IcDonald and Lena McDonaid by deed da	sted 6/14/72 (D8 207-254)
(d.1) B. W. McDonald Heirs, Devisees, Successors or Assigns			
(d.1.1) B.W. McDonald Testamentary Trust PO Box 999 Prestonsburg, KY 41853	2.616 acres 1/30 of 78.47 ac	0.0729%	
*** NOTE: Relained acres under Appalachian Energy, Inc. lease of OH & Ga	8,		
Total Tract Acres Total Tract Percentage	2.618 0.0728%		
Tract #84A - 0.18 Acres			
	0.49	0.00508	
(1) Adria Kiloreath, et al	0.18 acres	0.0050%	
(a) Adria Jewell Cole Kilbreath 5113 Forest Hill Avenue Richmond, VA 23225	0.090 acres 1/2 of 0.18 acr	0.0025%	
(b) Amanda Lee Shepley 16531 Binley Road Midlothian, VA 23112	0.090 acres 1/2 of 0.19 acr	0.0025%	
Total Tract Acres Total Tract Percentage			
Tract #848 - 0.14 Acres			
(1) Adria Killbreath, et al	0.14 acres	0.0039%	
(a) Adria Jewell Cole Kilbreath 5113 Forest Hill Avenue Richmond, VA 23225	0.070 acres 1/2 of 0.14 acr	0.0019% es	
(b) Amanda Lee Shepley 18531 Binley Road Midlothian, VA 23112	0.070 acres 1/2 of 0.14 acr	0.0019%	
Total Tract Acres Total Tract Percentage	0.140 0.0039%		
Tract #84C - 1.37 Acres			
(1) Loggy Bottom Pentecostal Holiness Church PO Box 153 Pligrims Knob, VA 24834	1.37 acres	0.0381%	
Tract #90 - 60.22 acres			
(1) P.J. Brown Heirs, et al (573.80 Acre Tract)	60.22 acres	1.6759%	
(f) James B. Brown Heirs, Devisees, Successors or Assigns (1/8)	Predecessed Patton J. Brow	wn	
(1.5) Henry P. Brown Heirs, Devisees, Successors or Assigns (1/42 + 1/252 = 1/36) (1/252 remaining)	B. Inherited a 1/252 Interes	from James B. Brown (117th divided bet at from Florence Crabtrae = (1/7th divided be six heirs of James B. Brown = 1/252)	veen 6 children) between sibilings or their heirs = 1/42, the
(1.5.4) Eugene Lee Brown Heirs, Devisees Successors or Assigns (1/504)		he 1/252 interest from Florence Crebtree /3 to Children (1/756 divided between 5 d	alkdren)
(I.S.4.2) Virgina Brown Palmer 28068 NC Highway 8 Denton, NC 27239	0.018 acres 1/3780 of 60.22 a	0.0004%	
(f.5.4.3) Benjamin Patton Brown 72 Bethe Lane Cedar Bluff, VA 24609	0.016 acres 1/3780 of 60.22 a	0.0004% cres	

Page Number 47.

Exhibit B3 VS18 Docket #VGOB 21-0420-4237 List of all unleased Owners/Claimants {3,592,26 Acra Unit}

			Acres in Unit	interest in Unit	
	Charles Henry Brown 14378 Peaceful Valley Road Abingdon, VA 24210		0.016 acres 1/3780 of 60.22 acres	0.0004%	
	William David Brown 609 Fulton Street Millville, NJ 08332		0.018 acres 1/3780 of 60.22 acres	0.0004%	
(1.5.4.6)	Eugene L. Brown, Jr. 3875 Gration Road Tazewell, VA 24851		0.016 acres 1/3780 of 60.22 acres	0.0004%	
		Total Tract Acres Total Tract Percentage	0.0797 0.0022%		
		10	TAL UNLEASED OIL AND GA	S ESTATE	

Total Percentage 4.3687%

INSTRUMENT 210000968 RECORDED IN THE CLERK'S OFFICE OF BUCHANAN COUNTY CIRCUIT COURT ON AUGUST 3, 2021 AT 02:11 PM BEVERLY S. TILLER; CLERK RECORDED BY: CXE

Page 13 of 13

Page Number 48.