

County Hall Cardiff CF10 4UW Tel: (029) 2087 2000

Neuadd y Sir Caerdydd CF10 4UW Ffôn: (029) 2087 2000

AGENDA

Committee PLANNING COMMITTEE

Date and Time WEDNESDAY, 2 MARCH 2022, 1.30 PM of Meeting

Venue REMOTE MEETING VIA MS TEAMS

Membership Councillor K Jones (Chair) Councillors Stubbs, Ahmed, Asghar Ali, Driscoll, Gordon, Hudson, Jacobsen, Jones-Pritchard, Keith Parry, Sattar and Wong

1 Apologies for Absence

2 Declarations of Interest

To be made at the commencement of the agenda item in question, in accordance with the Members Code of Conduct.

3 Minutes

To approve as a correct record the minutes of the meeting held on 2 February 2022.

4 Petitions

Petitions have been received in relation to the following applications in accordance with Committee Meeting Procedural Rule 14.2. The petitioners have been advised of their right to speak and the applicants/agents of their right to reply:

5 Development Control Applications

- a 21/02848/MJR, INTERNATIONAL SPORTS VILLAGE, INTERNATIONAL DRIVE, GRANGETOWN
- 6 Applications decided by Delegated Powers February 2022
- 7 Urgent Items (if any)
- 8 Date of next meeting 16 March 2022

By receiving this Agenda Pack electronically you have saved the Authority approx. £** in printing costs

This document is available in Welsh / Mae'r ddogfen hon ar gael yn Gymraeg

Davina Fiore Director Governance & Legal Services Date: Thursday, 24 February 2022 Contact: Kate Rees, 029 2087 2427, krees@cardiff.gov.uk

WEBCASTING

This meeting will be filmed for live and/or subsequent broadcast on the Council's website. The whole of the meeting will be filmed, except where there are confidential or exempt items, and the footage will be on the website for 6 months. A copy of it will also be retained in accordance with the Council's data retention policy.

If you make a representation to the meeting you will be deemed to have consented to being filmed and/or recorded

If you have any queries regarding webcasting of meetings, please contact Committee Services on 02920 872020 or email <u>Democratic Services</u> This page is intentionally left blank

PLANNING COMMITTEE

2 FEBRUARY 2022

Present: Councillor K Jones(Chairperson) Councillors Ahmed, Asghar Ali, Driscoll, Gordon, Hudson, Jacobsen, Jones-Pritchard, Keith Parry, Sattar and Wong

1 : APOLOGIES FOR ABSENCE

Apologies for absence were received from Councillor Ed Stubbs.

2 : MINUTES

The minutes of the meeting on 19 January were approved as a correct record of he meeting.

3 : DECLARATIONS OF INTEREST

The following declarations of interest were received in accordance with the Members' Code of Conduct:

Councillor	Item	Nature of Interest		
Driscoll	19/02648/MJR – Land north of	Personal & Prejudicial –		
	Ty-Draw Road, Pontprennau	previously expressed a		
		view		
Driscoll	21/02671/MNR – Llandaff	Personal & Prejudicial –		
	Primary Caretakers Cottage	speaking as Ward		
		Councillor in support		
Jones-	19/02648/MJR – Land north of	Personal – Family		
Pritchard	Ty-Draw Road, Pontprennau	Member friendly with		
		named protester		

4 : PETITIONS

Petitions were received in respect of the following applications:

19/02648/MJR – Land north of Ty-Draw Road, Pontprennau (x2):

In respect of the first petition a representative of the petitioner spoke with the agent responding; and in respect of the second petition the petitioner spoke and the applicant responded.

21/01720/MJR – Former Brandon Tool Hire PLC, 151-153 Bute Street: The petitioner spoke and the agent responded.

5 : DEVELOPMENT CONTROL APPLICATIONS

The Committee considered the schedule of development control applications submitted in accordance with the Town and Country Planning Act 1990:

RESOLVED: Pursuant to this Committee's delegated powers the following development control applications be determined in accordance with the recommendation set out in the reports of the Director of Planning, Transport and Environment, subject to any further amendments as detailed below and notification be given of the decisions in accordance with Section 70 of the Town and Country Planning Act 1980 or Section 74 of the Planning (Listed Building & Conservation) Act 1980:

APPLICATIONS GRANTED:

21/02671/MNR – LLANDAFF Llandaff Primary Caretakers House, 28 Hendre Close, Llandaff, Cardiff, CF5 2HT

Variation of conditions 2 and 4 to amend wording and opening hours and removal of condition 8 relating to the pedestrian and cycle access of 21/00497/MNR

21/02702/DCH – CREIGIAU / ST FAGANS 10 Yarrow Close, St Fagans, Cardiff, CF5 4QS

Single storey rear extension and rear dormer roof extension

APPLICATIONS GRANED ON EXECUTION OF A PLANNING OBLIGATION PURSUANT TO SECTION 106, TOWN & COUNTRY PLANNING ACT 1991:

19/02648/MJR – PONTPRENNAU / OLD ST MELLONS Land north of Ty-Draw Road, Pontprennau, Cardiff, CF14 0PF

Development of 45 affordable housing units with associated highways and drainage infrastructure. Development also includes the demolition of 43 Clos Nant Glaswg to allow for the construction of a pedestrian footpath/cycleway.

Subject to amendment of the following conditions:

Condition 8 amended to read:

Notwithstanding the plans approved under condition 1, prior to the commencement of development above damp-proof course, details showing the provision of cycle parking spaces, with appropriate access to them, shall be submitted to and approved in writing by the Local Planning Authority. The approved details shall be implements prior to the development being put into beneficial use. Thereafter the cycle parking spaces shall be maintained and shall not be used for any other purpose.

Condition 9 amended to read:

The car parking spaces hereby approved, including the 5 no. electric vehicle charging points shown on the 'Planning Layout' hereby approved (drawing ref. 1686 100 Revision AK), shall be provided prior to the beneficial occupation of the dwelling to which each parking space and charging point relates. Thereafter the spaces shall be maintained and shall not be used for any purpose other than the parking of vehicles.

Condition 10 amended to read:

Prior to the commencement of development above damp-proof course, a Travel Plan shall be submitted to and approved in writing by the Local Planning Authority. This

shall include details of the modal split targets, the Travel Plan co-ordinator, sustainable transport measures and monitoring. The Travel Plan shall be implemented in accordance with the approved document.

Condition 12 amended to read:

Details of external finishing materials to the walls and roofs for all the dwellings shall be submitted to and approved in writing by the Local Planning Authority prior to their construction on site. The development shall be carried out in accordance with the approved details.

Condition 15 amended to read:

The communal refuse storage facilities serving Plots 1-4, 26-29 and 38 and 39 hereby approved shall be constructed before the dwelling(s) to which each storage facilities relates is brought into beneficial use. The refuse storage facility shall be thereafter retained.

Condition 25 amended to read:

The biodiversity enhancement features hereby approved on the 'External Works layout' (drawing ref: 1686 102 Revision Q) shall be installed prior to the occupation of the relevant dwelling.

It should be noted that no decision may be issued unless written authorisation is received from Welsh Ministers pursuant to its Holding Direction dated 31 March 2021.

21/01720/MJR – BUTETOWN Former Brandon Hire PLC, 151-153 Bute Street, Butetown, Cardiff

Proposed development of 45-appartment older persons' community living scheme, community sports facility and associated works.

Subject to the amendment of Condition 2 in the following terms:

20017-B-A-(00)_001 P10 Location Plan 20017-B-A-(00)_003 P15 Proposed Site Plan 20017-B-A-(00)_010 P14 Proposed Ground Floor Plan 20017-B-A-(00)_011 P13 Proposed First Floor Plan 20017-B-A-(00)_012 P13 Proposed Second Floor Plan 20017-B-A-(00)_013 P13 Proposed Fourth Floor Plan 20017-B-A-(00)_014 P13 Proposed Fourth Floor Plan 20017-B-A-(00)_015 P13 Proposed Fourth Floor Plan 20017-B-A-(00)_016 P13 Proposed Fifth Floor Plan 20017-B-A-(00)_210 P10 Proposed Roof Plan 20017-B-A-(00)_211 P11 Proposed North Elevation 20017-B-A-(00)_212 P10 Proposed West Elevation 20017-B-A-(00)_213 P10 Proposed South Elevation

and subject to the amendment of Condition 20 in the following terms:

In respect of the Community Sports Hall, no activities shall be carried out which create noise audible at the boundary of any residential accommodation outside the hours of 08.30 and 21.30 on any day.

6 : APPLICATIONS DECIDED BY DELEGATED POWERS - JANUARY 2022

Noted

7 : URGENT ITEMS (IF ANY)

No urgent items were received

8 : DATE OF NEXT MEETING - 2 MARCH 2022

The meeting terminated at 4.46 pm

COMMITTEE DATE:	02/3/2022			
APPLICATION No.	21/02848/MJR	APPLICATION	NDATE: ()8/12/2022
ED:	GRANGETOWN			
APP: TYPE:	Full Planning Permission			
APPLICANT: LOCATION: PROPOSAL:	Cardiff Council LAND AT INTERNATIONAL SPORTS VILLAGE, INTERNATIONAL DRIVE, GRANGETOWN/ CONSTRUCTION OF A 333M OUTDOOR VELODROME WITH CLUBHOUSE AND STAND			

RECOMMENDATION 1: That planning permission be **GRANTED** subject to the following conditions:

- The development permitted shall be begun before the expiration of five years from the date of this planning permission. Reason: In accordance with the provisions of Section 91 of the Town and Country Planning Act 1990.
- 2. The development shall be carried out in accordance with the following approved plans and documents

3549-WSP-XX-XX-DR-E-600102 Rev P01- external lighting isolines drawing; 3846-FBA-00-XX-DR-A-01 23 existing and proposed site section DD; 3846-FBA-00-XX-DR-A-01 22 existing and proposed site section C-C 3846-FBA-00-XX-DR-A-01 54 Rev P1- Proposed long elevation; 3549-WSP-ZZ-GF-DR-E-680101P01- Electrical services security & CCTV layout level 00. 3846-FBA-00-XX-DR-A-01_70 - proposed entrance detail; 3846-FBA-00-XX-DR-A-01 80 Rev P01 - wall detail 001; 3846-FBA-00-XX-DR-A-01 30 rev P1 proposed long section; 3846-FBA-00-XX-DR-A-01_31 Rev P1 proposed short section; 3846-FBA-00-XX-DR-A-01 50 Rev P1 proposed building elevation north; 3846-FBA-00-XX-DR-A-01 51 Rev P1 proposed building elevation south ; 3846-FBA-00-XX-DR-A-01_52 Rev P1 proposed building elevation east; 3846-FBA-00-XX-DR-A-01 53 Rev P1 proposed building elevation west; 3846-FBA-00-XX-DR-A-01001 Rev P1 proposed velodrome plan 3846-FBA-00-XX-DR-A-01100 Rev P1 proposed first floor plan 3846-FBA-00-XX-DR-A-01 05 Rev P1 proposed site plan

Documents

Transport Statement (WSP) project no. 70083549 received 18/2/2022 Preliminary Ecological Appraisal (WSP) project no. 70083549 our ref. no. pea v2 date: December 2021; Pre-Application Consultation Report project no. 70083549: December 2021

Reason: For the avoidance of doubt as to the extent of the permission.

- 3. Prior to the commencement of any site clearance, construction works or development a Construction Environmental and Management Plan (CEMP) shall be submitted to and approved in writing by the Local Planning Authority in order to manage the impacts of construction. The CEMP shall include:
 - (a) an implementation programme for the construction of the roads, footpaths and other publicly accessible areas;
 - (b) details of Construction Traffic Management, which shall include identification of the routes that construction vehicles would take and measures to regulate the routing of construction traffic; times within which traffic will enter and leave the site; times of deliveries, site access, loading and unloading of plant and materials; access within the site including measures to ensure safe and convenient pedestrian, cycle and vehicular access through those areas not under construction or where construction is complete; wheel washing facilities; and details of parking for contractors vehicles, site operatives and visitors;
 - (c) details of the storage of plant and materials, construction compounds, any temporary facilities for construction;
 - (d) details of site hoardings (including the erection, maintenance, security and any decorative displays);
 - details of restrictions to be applied during construction including timing, duration and frequency of works and measures to control light spill and monitor and supress the emission of dust, dirt, vibration and noise during construction;
 - (f) details of site waste management for the recycling and/or disposal of all waste resulting from construction works;
 - (g) a Construction Drainage Scheme indicating how surface water and land drainage flows will be controlled to prevent contamination, nuisance, subsidence or flooding to land, buildings, watercourses or adjacent highways during the construction period;
 - (h) details of fuel and chemical storage and containment including buffer zones; details of waste generation and its management; details of water consumption, wastewater and energy use;
 - demonstrate how relevant Guidelines for Pollution Prevention and best practice will be implemented, including details of emergency spill procedures and incident response plan with particular attention paid to silt mitigation measures.
 - (j) invasive species management, species and habitats protection, avoidance and mitigation measures (including a detailed lighting plan showing type and siting of lighting and light spill reduction measures, warning signs and site toolbox talks to ensure all key habitat retention and sensitive areas are protected and remain unaffected by construction works);
 - (k) details of topsoil strip, storage and amelioration for re-use.
 - (I) Landscape and Ecological clerk of works to ensure construction compliance with approved plans and environmental regulations.

- (m) List of on-site contacts and their responsibilities.
- (n) The development shall be carried out in accordance with the approved plan.

Reason: In the interests of highway safety, and protection of the environment and public amenity in accordance with Local Development Plan Policies T5 (Managing Transport Impacts), T6 (Impact on Transport Networks and Services), EN7 (Priority Habitats and Species), EN10 (Water Sensitive Design), and EN13 (Air, Noise, Light Pollution and Land Contamination).

4. Prior to the first beneficial use of the velodrome, secure/covered cycle parking and appropriate access to such spaces, shall have been provided on site in full accordance with details which shall first have been submitted to and approved in writing by the Local Planning Authority. Thereafter the cycle parking spaces shall be retained / maintained and shall not be used for any other purpose.

Reason: To ensure that adequate provision is made for the sheltered and secure parking of cycles in accordance with Local Development Plan Policies KP8 (Sustainable Transport), T1 (Walking and Cycling) and T5 (Managing Transport Impacts).

5. Prior to the commencement of development a Travel Plan shall be submitted to and approved in writing by the Local Planning Authority. This shall include details of modal split targets, the Travel Plan co-ordinator, sustainable transport measures and monitoring. The Travel Plan shall be implemented in accordance with the approved document.

Reason: To ensure that the proposed development maximises the potential for non-car trips in accordance with Local Development Plan Policies KP8 (Sustainable Transport).

6. No development shall take place until details of the finished floor levels of velodrome in relation to the existing ground level and the finished levels of the site have been submitted to and approved in writing by the Local Planning Authority. The development shall be constructed and completed in accordance with the approved details.

Reason: To ensure an orderly form of development in accordance with Local Development Plan Policy KP5 (Good Quality and Sustainable Design).

- 7. No development shall take place until the following have been submitted to and approved in writing by the Local Planning Authority (LPA) in accordance with the current British Standard 5837:
 - (a) An Arboricultural Method Statement (AMS) detailing the methods to be used to prevent loss of or damage to retained trees within and bounding the site, and existing structural planting or areas designated for new structural planting. The AMS shall include details of site monitoring of tree protection and tree condition by a qualified arboriculturist, undertaken throughout the development and after its completion, to monitor tree condition. This shall include the preparation of a chronological programme for site monitoring and

production of site reports, to be submitted to the Local Planning Authority to demonstrate how the approved tree protection measures have been complied with.

(b) A Tree Protection Plan (TPP) in the form of a scale drawing showing the finalised layout and the tree and landscaping protection methods detailed in the AMS that can be shown graphically.

The development shall be carried out in full conformity with the approved AMS and TPP.

Reason: To enable the Local Planning Authority to assess the effects of the proposals on existing trees, the measures for their protection, to monitor compliance and to make good losses, in accordance with Local Development Plan Policy EN8 (Trees, Woodlands, and Hedgerows).

- 8. No development shall take place until full details of soft landscaping have been submitted to and approved in writing by the Local Planning Authority. These details shall include:
 - (a) A soft landscaping implementation programme.
 - (b) Scaled planting plans prepared by a qualified landscape architect.
 - (c) Evidence to demonstrate that existing and proposed services, lighting, CCTV, drainage and visibility splays will not conflict with proposed planting.
 - (d) Schedules of plant species, sizes, numbers and densities prepared by a qualified landscape architect including a strategy for the removal and replacement of retained ash that may succumb to ash die-back disease.
 - (e) Scaled tree pit sectional and plan drawings prepared by a qualified landscape architect that show the Root Available Soil Volume (RASV) for each tree.
 - (f) Topsoil and subsoil specification for all planting types, including full details of soil assessment in accordance with the Cardiff Council Soils and Development Technical Guidance Note, soil protection, soil stripping, soil storage, soil handling, soil amelioration, soil remediation and soil placement to ensure it is fit for purpose. Where imported planting soils are proposed, full specification details shall be provided including the parameters for all imported planting soils, a soil scientists interpretive report demonstrating that the planting soil not only meets British Standards, but is suitable for the specific landscape type(s) proposed. The specification shall be supported by a methodology for storage, handling, amelioration and placement.
 - (g) Planting methodology and post-planting aftercare methodology prepared by a qualified landscape architect, including full details of how the landscape architect will oversee landscaping implementation and report to the LPA to confirm compliance with the approved plans and specifications.

The landscaping shall be carried out in accordance with the approved design and implementation programme.

Reason: To maintain and improve the amenity and environmental value of the area and to monitor compliance in accordance with Local Development Plan Policy KP16 (Green Infrastructure).

9. Any newly planted trees, plants, or hedgerows which within a period of five years from the completion of the development die, are removed, become seriously damaged or diseased, or become (in the opinion of the Local Planning Authority) otherwise defective, shall be replaced during the first available planting season, to the same specification approved in discharge of condition 10.

Reason: To maintain and improve the amenity and environmental value of the area, in accordance with Local Development Plan Policy KP16 (Green Infrastructure).

10. Prior to the commencement of any development works a scheme to investigate and monitor the site for the presence of gases* being generated at the site or land adjoining thereto, including a plan of the area to be monitored, shall be submitted to the Local Planning Authority for its approval.

Following completion of the approved monitoring scheme, the proposed details of appropriate gas protection measures to ensure the safe and inoffensive dispersal or management of gases and to prevent lateral migration of gases into or from land surrounding the application site shall be submitted to and approved in writing to the LPA. If no protection measures are required than no further actions will be required.

All required gas protection measures shall be installed and appropriately verified before occupation of any part of the development which has been permitted and the approved protection measures shall be retained and maintained until such time as the Local Planning Authority agrees in writing that the measures are no longer required.

 'Gases' include landfill gases, vapours from contaminated land sites, and naturally occurring methane and carbon dioxide, but does not include radon gas. Gas Monitoring programmes should be designed in line with current best practice as detailed in CIRIA 665 and BS 8485:2015+A1:2019 Code of practice for the design of protective measures for methane and carbon dioxide ground gases for new buildings.

Reason: To ensure that the safety of future occupiers is not prejudiced.

- 11. Prior to the commencement of the development an assessment of the nature and extent of contamination shall be submitted to and approved in writing by the Local Planning Authority. This assessment must be carried out by or under the direction of a suitably qualified competent person * in accordance with BS10175 (2011) Code of Practice for the Investigation of Potentially Contaminated Sites and shall assess any contamination on the site, whether or not it originates on the site. The report of the findings shall include:
 - (i) a desk top study to identify all previous uses at the site and potential contaminants associated with those uses and the impacts from those contaminants on land and controlled waters. The desk study shall

establish a 'conceptual site model' (CSM) which identifies and assesses all identified potential source, pathway, and receptor linkages;

- (ii) an intrusive investigation to assess the extent, scale and nature of contamination which may be present, if identified as required by the desk top study;
- (iii) an assessment of the potential risks to:
 - human health,
 - groundwaters and surface waters
 - adjoining land,
 - property (existing or proposed) including buildings, crops, livestock, pets,
 - woodland and service lines and pipes,
 - ecological systems,
 - archaeological sites and ancient monuments; and
 - any other receptors identified at (i)
- (iv) an appraisal of remedial options, and justification for the preferred remedial option(s).

All work and submissions carried out for the purposes of this condition must be conducted in accordance with the Environment Agency's 'Land contamination: risk management (LCRM)' (October 2020) and the WLGA / WG / NRW guidance document 'Land Contamination: A guide for Developers' (2017) unless the Local Planning Authority agrees to any variation.

* A 'suitably qualified competent person' would normally be expected to be a chartered member of an appropriate professional body (such as the Institution of Civil Engineers, Geological Society of London, Royal Institution of Chartered Surveyors, Institution of Environmental Management) and also have relevant experience of investigating contaminated sites.

Reason: To ensure that information provided for the assessment of the risks from land contamination to the future users of the land, neighbouring land, controlled waters, property and ecological systems is sufficient to enable a proper assessment.

12. Prior to the commencement of the development a detailed remediation scheme and verification plan to bring the site to a condition suitable for the intended use by removing any unacceptable risks to human health, controlled waters, buildings, other property and the natural and historical environment shall be submitted to and approved in writing by the Local Planning Authority. The scheme shall include all works to be undertaken, proposed remediation objectives and remediation criteria, a timetable of works and site management procedures. The scheme must ensure that the site will not qualify as contaminated land under Part 2A of the Environmental Protection Act 1990 in relation to the intended use of the land after remediation. All work and submissions carried out for the purposes of this condition must be conducted in accordance with the Environment Agency's 'Land contamination: risk management (LCRM)' (October 2020) and the WLGA / WG / NRW guidance document 'Land Contamination: A guide for Developers' (2017) unless the Local Planning Authority agrees to any variation.

Reason: To ensure that any unacceptable risks from land contamination to the future users of the land , neighbouring land, controlled waters, property and ecological systems are minimised, and to ensure that the development can be carried out safely without unacceptable risks to workers, neighbours and other offsite receptors in accordance with policy EN13 of the Cardiff Local Development Plan.

13. The remediation scheme approved by condition x (PC14B above) must be fully undertaken in accordance with its terms prior to the occupation of any part of the development unless otherwise agreed in writing by the Local Planning Authority. The Local Planning Authority must be given two weeks written notification of commencement of the remediation scheme works.

Within 6 months of the completion of the measures identified in the approved remediation scheme, a verification report that demonstrates the effectiveness of the remediation carried out must be submitted to and approved in writing by the Local Planning Authority.

All work and submissions carried out for the purposes of this condition must be conducted in accordance with the Environment Agency's 'Land contamination: risk management (LCRM)' (October 2020) and the WLGA / WG / NRW guidance document ' Land Contamination: A guide for Developers' (2017) unless the Local Planning Authority agrees to any variation.

Reason : To ensure that any unacceptable risks from land contamination to the future users of the land , neighbouring land, controlled waters, property and ecological systems are minimised, and to ensure that the development can be carried out safely without unacceptable risks to workers, neighbours and other offsite receptors in accordance with policy EN13 of the Cardiff Local Development Plan.

14. In the event that contamination is found at any time when carrying out the approved development that was not previously identified it must be reported in writing within 2 days to the Local Planning Authority, all associated works must stop, and no further development shall take place unless otherwise agreed in writing until a scheme to deal with the contamination found has been approved. An investigation and risk assessment must be undertaken and where remediation is necessary a remediation scheme and verification plan must be prepared and submitted to and approved in writing by the Local Planning Authority. Following completion of measures identified in the approved in writing by the Local Planning Authority. The timescale for the above actions shall be agreed with the LPA within 2 weeks of the discovery of any unsuspected contamination.

Reason: To ensure that any unacceptable risks from land contamination to the future users of the land, neighbouring land, controlled waters, property and ecological systems are minimised, and to ensure that the development can be carried out safely without unacceptable risks to workers, neighbours and other offsite receptors in accordance with policy EN13 of the Cardiff Local Development Plan.

15. Any site won or imported material including soils, aggregates, recycled materials shall be assessed for chemical or other potential contaminants in accordance with a sampling scheme which shall be submitted to and approved in writing by the Local Planning Authority in advance of the reuse of site won materials. Only material which meets site specific target values approved by the Local Planning Authority shall be reused.

Reason: To ensure that the safety of future occupiers is not prejudiced in accordance with policy EN13 of the adopted Cardiff Local Development Plan(2006-2026).

16. No development shall take place until a scheme for the drainage of the site and any connection to the existing drainage system has been submitted to and approved in writing by the Local Planning Authority. No part of the development shall be occupied until the scheme is carried out and completed as approved.

Reason: To ensure an orderly form of development in accordance with policy EN10 of the adopted Cardiff Local Development Plan(2006-2026).

17. Prior to their use on site, samples of external finishing materials to the walls, the roofs of the main stand and public realm shall be submitted to and approved in writing by the Local Planning Authority. The development shall be carried out in accordance with the approved details.

Reason: To ensure a satisfactory finished appearance of the development in accordance with Local Development Plan Policy KP5 (Good Quality and Sustainable Design).

18. Prior to the first beneficial use of the Velodrome, details of all security measures (which shall include but not be limited to: location of external CCTV and its recording/retention period, bollards) shall have been submitted to and approved in writing with the Local Planning Authority. The velodrome shall thereafter operate in accordance with such approved details.

Reason: To ensure a safe secure form of development in accordance with policy C3 (Community safety/creating safe spaces) of the adopted Cardiff Local Development Plan(2006-2026).

19. Prior to the first beneficial use of the Velodrome, an Events and Car Parking Strategy Management Plan (ECPSMP) shall be submitted to and approved in writing with the Local Planning Authority. The details shall include but not limited to: the proposed public announcement system (including proposed noise levels), number of major events (and how these will be scheduled with other events within the Sports Village) and their timings, details of nearby car parks and parking area that will be used, and contact details of a named person for complaints, together with appropriate monitoring arrangements and review mechanisms. All measures contained within the ECPSMP shall be implemented on site, and thereafter all events at the site shall be run in accordance with the approved Plan.

Reason: To ensure a neighbourly form of development which has no unacceptable impact also on highway safety, in accordance with policies EN 13 (Air, noise and light pollution), T5 of the adopted Cardiff Local Development Plan(2006-2026).

20. The floodlighting hereby approved shall not be operational during the hours 23:00- 08:00.

Reason: To ensure the amenities of adjoining neighbours in accordance with policies EN 13 (Air, noise and light pollution), T5 of the adopted Cardiff Local Development Plan (2006-2026).

21 Prior to their application a public art strategy shall be submitted to and approved in writing with the Local Planning Authority, which shall include the design of the people/symbols or other design on the proposed windshield to the Velodrome hereby approved.

Reason: To ensure the proposed artwork harmonises with the character of the area in accordance with Policy KP5 of the adopted Cardiff Local Development Plan(2006-2026).

- 22. No development shall take place until details of the proposed highway and pedestrian/ cycleway works have been submitted to and approved in writing by the Local Planning Authority, to include:
 - (a) details of the existing junction to be closed (including impacts/changes for the traffic and pedestrian signals);
 - (b) the new lay-by for drop off and servicing use;
 - (c) parking restrictions/traffic orders;
 - (d) footway and cycleway amendments/ improvements;
 - (e) adopted highway implications;
 - (f) swept path assessment; and
 - (g) footway/public realm improvements between Olympian Drive and the Velodrome entrances.

Following approval of these details the highway authority shall be contacted in relation to the required highway agreement process. The velodrome shall not be brought into beneficial use until such time as the approved details have been implemented on site.

Reason: To ensure that the use of the proposed development does not interfere with the safety of traffic or pedestrian/cycle accessibility in accordance with policies T1 (walking and cycling) & T5 of the adopted Cardiff Local Development Plan (2006-2026).

23. Prior to the first beneficial use of the Velodrome, details of the intended usage/ frequency of use of the site by service/refuse vehicles and the anticipated use/ management of the lay-by for dropping off and picking up by Velodrome users, including information on parking restrictions and management, shall have been submitted to and approved in writing by the Local Planning Authority. The approved plan shall be implemented throughout the operation of the facility.

Reason: To ensure the proposed lay-by operates satisfactorily without undue safety or parking issues arising

RECOMMENDATION 2 : The applicant is reminded that during the works an arboriculturist and ecologist are on site before, during and after the whole works and provide a report to the Local Planning Authority to demonstrate compliance with the approved details.

RECOMMENDATION 3: To protect the amenities of occupiers of other premises in the vicinity attention is drawn to the provisions of Section 60 of the Control of Pollution Act 1974 in relation to the control of noise from demolition and construction activities. Further to this the applicant is advised that no noise audible outside the site boundary adjacent to the curtilage of residential property shall be created by construction activities in respect of the implementation of this consent outside the hours of 0800-1800 hours Mondays to Fridays and 0800 - 1300 hours on Saturdays or at any time on Sunday or public holidays. The applicant is also advised to seek approval for any proposed piling operations.

RECOMMENDATION 4 : The contamination assessments and the effects of unstable land are considered on the basis of the best information available to the Planning Authority and are not necessarily exhaustive. The Authority takes due diligence when assessing these impacts, however you are minded that the responsibility for

- (i) determining the extent and effects of such constraints and;
- (ii) ensuring that any imported materials (including, topsoils, subsoils, aggregates and recycled or manufactured aggregates / soils) are chemically suitable for the proposed end use. Under no circumstances should controlled waste be imported. It is an offence under section 33 of the environmental Protection Act 1990 to deposit controlled waste on a site which does not benefit from an appropriate waste management license. The following must not be imported to a development site:
 - Unprocessed / unsorted demolition wastes.
 - Any materials originating from a site confirmed as being contaminated or potentially contaminated by chemical or radioactive substances.
 - Japanese Knotweed stems, leaves and rhizome infested soils. In addition to section 33 above, it is also an offence under the Wildlife and Countryside Act 1981 to spread this invasive weed; and
- (iii) the safe development and secure occupancy of the site rests with the developer.

Proposals for areas of possible land instability should take due account of the physical and chemical constraints and may include action on land reclamation or other remedial action to enable beneficial use of unstable land.

The Local Planning Authority has determined the application on the basis of the information available to it, but this does not mean that the land can be considered free from contamination.

RECOMMENDATION 5: Since January 7th 2019, all new developments of more than 1 house, or where the construction area is 100 square metres or more, require sustainable drainage to manage on-site surface water. Surface water drainage systems must be designed and built in accordance with mandatory standards for sustainable drainage published by the Welsh Ministers. These systems must be approved by the local authority acting in its SuDS Approving Body (SAB) role before construction work begins. The SAB will have a duty to adopt compliant systems so long as they are built and function in accordance with the approved proposals, including any SAB conditions of approval. It is recommended that the developer engage in consultation with the Cardiff Council SAB team as the determining SuDS Approval Body (SAB) in relation to their proposals for SuDS features. To arrange discussion regarding this please contact <u>SAB@cardiff.gov.uk</u>.

RECOMMENDATION 6: The applicant is advised that section 3.25 of Planning Policy Wales states that the land use planning system should take account of the conditions which are essential to the Welsh language and in so doing contribute to its use and the Thriving Welsh Language well-being goal. In this context and with regard to the Welsh Language (Wales) Measure 2011, it is recommended that: (1) developments adopt a Welsh name that is consistent with the local heritage and history of the area, including street naming, (2) during the construction phase, on site marketing information (i.e. text on construction hoardings / flags / banners – as consented) be provided bilingually and (3) for commercial developments, shopfront / premises signage be provided in Welsh or bilingually. Where bilingual signage is provided, Welsh text must not be treated less favourably in terms of size, colour, font, prominence, position or location (it is recognised that Welsh translation does not extend to company / business names). Cardiff Council's Bilingual Cardiff team (<u>BilingualCardiff@cardiff.gov.uk</u>) can provide advice on unique and locally appropriate Welsh names for developments, bilingual marketing / branding and bilingual signage.

RECOMMENDATION 7: Prior to the commencement of development, the developer shall notify the Local Planning Authority of the commencement of development, and shall display a site notice and plan on, or near the site, in accordance with the requirements of Article 12 of the Town & Country Planning (Development Management Procedure) (Wales) (Amendment) Order 2016.

RECOMMENDATION 8: The developer should contact the Local Highway Authority with regards to proposed works to the public highway as these works will be subject to a Highways Agreement between the developer and Local Highway Authority.

1. <u>DESCRIPTION OF PROPOSED DEVELOPMENT</u>

1.1 Detailed planning permission is sought under Regulation 3 of the Town and

Country Planning General Regulations 1992 (Council application to develop its own land) to erect a 333 metre floodlit outdoor Velodrome with a clubhouse, and relocated temporary car parking spaces.

- 1.2 The proposed Velodrome would be oval shape with an area of 15,515m2 (1.5 ha). The central bowl would have an area of 7100m2 and would be finished in grass with interlinking internal paths.
- 1.3 The club house would be embedded into the easterly facing aspect, have a footprint of 25 metre x 15 metres and a height of 10.56 metres, and would be finished in gabion stone baskets with the upper part being pitch roof finished in black sinusoidal cladding. Accommodation within the stand/club house would comprise changing rooms and WC, offices and on the first floor a multi-use hall with a separate kitchen area that is linked to the viewing platform.
- 1.4 The proposed seating area would be constructed of pre-cast concrete and separated from the track by 1.1 metre high fence. Bike storage for riders would be shipping containers that are screened by the ground floor walls.
- 1.5 The planning statement states that the track would be 7 metres wide with a maximum 28 degree banking. An infilled flat 3 metre wide tarmac zone and 3 metre safety zone will be provided to allow for beginners.

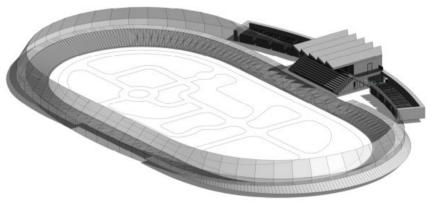


Figure 1: 3D View of the Proposed Velodrome

- 1.6 Once the Velodrome is operational, there will be opportunities for group & club bookings and regional/national events, with the typical attendance anticipated at the Velodrome during group & club bookings potentially between 20 and 45 riders per hour and for events in between 50 to 300 participants per day
- 1.7 The track would be enclosed by a stainless steel frame windshield infilled with plastic balls that are 'scientifically designed to reduced wind' with an approximate height of 9.22 metre. The formation and shading of the balls will allow images of iconic sports people to form part of the shield. The angle of the wind shield has been designed to allow lighting units to be attached to the columns, which will ensure the illumination is contained within the stadium.

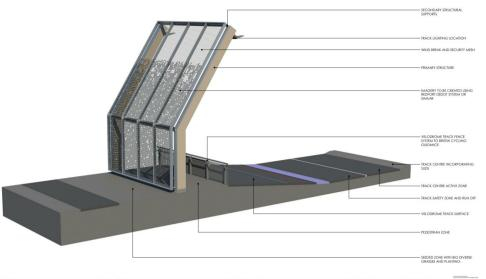


Figure 2: Details of Proposed Windbreak to Proposed Velodrome

- 1.8 The applicant has designed the track to allow for all ages (levels of ability) and all types of bikes, and it has been emphasised in supporting documentation that the design accords with the governing bodies standards for cycle tracks.
- 1.9 The following documents have been submitted in support of the application:
 - Planning Statement
 - Transport statement as updated
 - PAC report
 - Preliminary Ecological appraisal
 - Windbreak
- 1.10 All documentation relating to the application, including plans, can be viewed on the Council's website using the following link: <u>21/02848/MJR</u>.

2. DESCRIPTION OF THE SITE AND AREA

- 2.1 The application site currently comprises a 250 space car park (formerly used in connection with the Toys R Us unit) and adjacent scrub land. Access to the site is via Olympian Drive and the A4055 (Cogan Spur). There is also pedestrian and cycle access to the site via the existing road/ pavements around Grangetown then along Ferry Road and International Drive. From Penarth access can be gained via the cycle / pedestrian bridge (Pont Y Werin)
- 2.2 To the north of the site, at an elevated height, is the A4055 (Cogan Spur), while to the west are the new flats known as Cogan House and Marina View. To the south is the former Toys R Us building with Cardiff International White water rafting centre and the car parking serving the area beyond, and to the west is the International swimming pool and Ice Arena Wales.



Figure 3: Aerial of site including application site boundary

3. PLANNING HISTORY

- 3.1 The site has the following relevant planning history: -
 - 00/1340R, permitted remediation on the ISV site. Granted in September 2001
 - 01/2617R Outline planning permission for international sports village comprising sports, leisure, retail, residential, hotel, conference centre, casino, restaurant/bar development, highway access, transportation infrastructure, promenade/revetment wall/pier structures in Cardiff bay and landscaping. Granted on 21 February 2003
 - 03/2880R, Outline planning permission granted on 23 April 2004, permits the same development as 00/2617R but with a varied condition 28, which controls retail floorspace.
 - 16/01375/MJR- temporary 5 year 712 surface car park approved

4. POLICY FRAMEWORK

National Planning Policy:

4.1 <u>Planning Policy Wales</u> (Edition 11) was revised and restructured in February 2021 to coincide with the publication of, and take into account the policies, themes and approaches set out in, <u>Future Wales - the National Plan 2040</u> (see below) and to deliver the vision for Wales that is set out therein.

- 4.2 The primary objective of PPW is to ensure that the planning system contributes towards the delivery of sustainable development and improves the social, economic, environmental and cultural well-being of Wales, as required by the Planning (Wales) Act 2015 and the Well-being of Future Generations (Wales) Act 2015.
- 4.3 PPW11 takes the seven *Well-being Goals* and the five *Ways of Working* as overarching themes and embodies a placemaking approach throughout, with the aim of delivering *Active and Social Places*, *Productive and Enterprising Places* and *Distinctive and Natural Places*. It also identifies the planning system as one of the main tools to create sustainable places, and that placemaking principles are a tool to achieving this through both plan making and the decision making process.

Technical Advice Notes

- 4.4 PPW is supported by a series of more detailed <u>Technical Advice Notes</u> (TANs), of which the following are of relevance: -
 - TAN 5: Nature Conservation and Planning (September 2009); Noting also the Chief Planning Officer letter dated 23/10/19: securing bio-diversity enhancement;
 - TAN 10: Tree Preservation Orders (October 1997);
 - TAN 11: Noise (October 1997);
 - TAN 12: Design (March 2016);
 - TAN 18: Transport (March 2007);
 - TAN 21: Waste (February 2017);
 - TAN 24: The Historic Environment (May 2017);
- 4.5 On 16th July 2020 the Welsh Government published <u>Building Better Places: The</u> <u>Planning System Delivering Resilient and Brighter Futures</u> which provides planning policy guidance for local planning authorities and the development industry on priorities for the planning system to deliver post Covid-19. The guidance is to be read in conjunction with PPW, which contains the principles and policies needed for Wales to recover from Covid-19 in a positive manner, putting placemaking at the heart of future development.

The Development Plan

- 4.6 Section 38 (6) of the Planning and Compulsory Purchase Act 2004, requires that, if regard is to be had to the development plan for the purpose of any determination to be made under the Planning Acts, the determination must be made in accordance with the plan unless material considerations indicate otherwise.
- 4.7 <u>Future Wales the National Plan 2040</u> now forms part of the Development Plan for all parts of Wales, comprising a strategy for addressing key national priorities through the planning system, including sustaining and developing a vibrant economy, achieving decarbonisation and climate-resilience, developing strong ecosystems and improving the health and well-being of our communities.

All Development Management decisions, strategic and local development plans, planning appeals and all other work directed by the development plan need to accord with Future Wales.

4.8 The Local Development Plan is the <u>Cardiff Local Development Plan 2006-2026</u> which was adopted in January 2016, and within which the following policies are of relevance:

KEY POLICIES

- KP5 (Good Quality and Sustainable Design);
- KP6 (New Infrastructure);
- KP15 (Climate Change);
- KP16 (Green Infrastructure);
- KP17 (Built Heritage).

DETAILED POLICIES

Environment

- EN6 (Ecological Networks and Features of Importance for Biodiversity);
- EN7 (Priority Habitats and Species);
- EN8 (Trees, Woodlands and Hedgerows);
- EN9 (Conservation of the Historic Environment);
- EN10 (Water Sensitive Design);
- EN11 (Protection of Water Resources);
- EN13 (Air, Noise, Light Pollution and Land Contamination).

Transport

- T1 (Walking and Cycling);
- T5 (Managing Transport Impacts);
- T6 (Impact on Transport Networks and Services).

Community

- C3 (Community Safety/Creating Safe Environments);
- C6 (Health).

Supplementary Planning Guidance:

- 4.9 The following <u>Supplementary Planning Guidance</u> (SPG) is of relevance to this application: -
 - Green Infrastructure (including Technical Guidance Notes relating to: Ecology and Biodiversity; Trees and Development; Public Rights of Way and Development; River Corridors; Protection and Provision of Open Space in New Developments; Soils and Development) (November 2017);

- Managing Transportation Impacts (Incorporating Parking Standards) (July 2018).
- Planning for Health and Wellbeing (November 2017).

5. INTERNAL CONSULTEE RESPONSES

5.1 The **Operational Manager (Traffic and Transportation):** has provided detailed comments (below) which raise no objection but require matters to be addressed through conditions

Vehicular Access

- 5.2 It has now been confirmed that the existing Olympian Drive/Toys r Us access will be closed up, and instead there will be a lay-by on the western side of Olympian Drive in the vicinity of the former access, which will be for service/refuse use, and allow drop-off/pick-up for Velodrome users. The exact detail of how this will operate has not yet been agreed/set out, but it is considered that an appropriate solution can be managed, and this is covered by the below condition and reference to contribution to TRO for parking restrictions.
- 5.3 There are various works that are required as a result of the access being closed, including footway/cycleway amendments, parking restrictions and changes to the traffic signals (which would no longer operate as a standard vehicular traffic signalled junction). A condition seeks to deal with these matters of detail.

Car Parking

5.4 No dedicated new car parking will be provided for the velodrome, in accordance with our parking standards. However, the TS indicates there is a considerable amount of existing car parking in the vicinity of the site, and that this is not overutilised on a day to day basis, and thus there is opportunity for Velodrome users to park there. At times of peak Velodrome use/events, a management plan will ensure that this does not coincide with other major events in the Sports village, and a condition for event management/car parking is sought.

Cycle Parking

5.5 Additional text provided on cycle parking clarifies matters, and the higher number of Sheffield stands is considered more appropriate. The location of these has been moved so as not to cause access issues with the cycle storage units. A condition will deal with cycle parking in more detail.

Sustainable Transport

5.6 Whilst it is clear from the information submitted that a relatively significant amount of users will arrive by vehicle because of the need to transport their track bikes (or road bike) and other kit etc., there are various means of accessing the site via sustainable transport. There are cycleways on Olympian Drive, International Drive and other nearby roads, as well as footways and signalled pedestrian crossings; there are also regular buses serving Olympian

Drive. Notwithstanding that sustainable transport modes will not be practical for all users, a Travel Plan will be conditioned, and this can help to reduce the demand for solo vehicle trips e.g. by increasing the amount of vehicle sharing.

5.7 **Public Rights of Way (PROW):** No objections

- 5.8 The **Strategic Planning Trees and Landscaping Officer** notes that the proposal does not provide a landscape strategy that the design has been informed by or make an assessment in line with our SPG.
- 5.9 **Shared Regulatory Services (Noise):** Raise no objection but request a management strategy that considers light on noise pollution and how complaints will be assessed and noise/light levels would be monitored

6. EXTERNAL CONSULTEE RESPONSES

- 6.1 **Natural Resources Wales**: Raise no objections subject to the imposition of conditions
- 6.2 **Welsh Government (Transportation):** The proposal would have no material impact upon the trunk network
- 6.3 **Vale of Glamorgan Council:** Make no observations
- 6.4 **South Wales Police Architectural Officer:** No objections

7. <u>REPRESENTATIONS</u>

- 7.1 The application has been publicised in accordance with procedure, including display of site notices and an advertisement in the press (23/12/2021).
- 7.2 To date, 40 of representations have been received, of which 39 object to this application. These objections are summarised below:
 - The proposal would take away an important facility and open space in Cathays contrary to Policy KP14 (Healthy living);
 - The construction of a new building would go against advice which seeks to reduce carbon and therefore contrary to KP15 (Climate Change);
 - The proposal would remove green space in Cathays contrary to Policy KP16 (Green Infrastructure);
 - This development is not a like-for-like replacement of the current Maindy facility;
 - The removal of the Maindy Velodrome will have an adverse effect upon the diverse and inclusive Cathays community;
 - The siting is not accessible to all compared to the centrally located Maindy site and as a result will discourage children and other to take up cycling;
 - The site is at risk of flooding;
 - The appropriation of the Maindy site should be investigated by the Charity Commission
 - Access to the site can only be undertaken by car, as a result the site is not

supporting sustainable development

- Loss of cycling facility there are no guarantees that this site will be up and running by the time the current Maindy site is closed;
- There is no guarantee that the proposal will be viable in the long run. The council cannot get anyone to run this new centre;
- This proposal will be in direct competition with the Newport Velodrome putting the viability of both at risk;
- The proposal does not have the required Transport Assessment
- 7.2 One Letter of support has been submitted by a Cathays resident who supports the relocation and the redevelopment of the Maindy site for the new Cathays High school;

8 <u>ANALYSIS</u>

8.1 The key material considerations in the determination of this application are: Land use /Principle of development; the impact upon the character of the area; impact upon the adjoining uses, flooding, transportation and ecology/ landscaping.

Land Use / Principle of Development

- 8.2 The application proposes to construct a 333m velodrome together with a clubhouse and stand, and forms part of the next phase of the International Sports Village (ISV).
- 8.3 The application site falls within the settlement boundary as defined by the LDP proposals map, has no specific land use policy designation or allocation and comprises vacant brownfield land. The surrounding area comprises Cardiff International Sports Village, occupied by Cardiff International swimming pool and gym, the Ice Arena Wales and the white-water rafting centre.
- 8.4 LDP Policy KP13 (Responding to Evidenced Social Needs) recognises that one of the key issues for the successful progression of the city will be to improve the quality of life for all and one of the ways to achieve this is identified in criterion (vi) to develop new cultural and sporting facilities to build upon Cardiff's role as a major tourist, cultural and sporting destination for visitors and residents.
- 8.5 While significant progress has been made in the regeneration of Cardiff Bay, the development of the ISV has yet to be completed. This application forms part of the Council's plans to develop the International Sports Village (ISV) including the delivery of a central cycling hub of modern, fit-for-purpose, complementary sports facilities, including the new velodrome (proposed under this application), and an off-road bike track and closed road circuit (not part of current proposal). The consultation (outside of the planning process) on the <u>draft International</u> <u>Sports Village Extended Masterplan</u> (see extract at Figure 4 below) emphasises that these proposals form an integral part of the Council's commitment to delivering a world class facility for sporting excellence and a sustainable, accessible and inclusive leisure destination for everyone to enjoy.

8.6 It is important to note, however, that while an indicative master plan for the wider redevelopment of the area has been submitted, which identifies the velodrome, no weight can be attached to that plan as it does not form part of an approved planning master plan, nor has it been approved by Cabinet.



Figure 4: Extract from draft ISV Masterplan

8.7 Taken on its own, therefore, the proposed velodrome will contribute to the next stage of the ISV, and the regeneration of Cardiff Bay, as well as enhancing Cardiff's leisure and tourism sector, improving quality of life and directly contributing to the aims of Policy KP13. Assessed against this policy framework and taking into account the context of the surrounding area, the velodrome is considered a compatible use in the context of the ISV and the application therefore raises no land use policy concerns.

Existing Velodrome at Cathays

- 8.8 The wider Council consultation on the ISV Masterplan (which recently closed) notes that the proposed new cycling hub and Velodrome is "to replace the existing velodrome at Maindy Leisure Centre and enable the much-needed development of Cathays High School, to bring into compliance with the 21st Century Schools Programme".
- 8.9 It is noted that a significant number of the objections received in connection with the current planning application relate to the loss of the existing Maindy Velodrome, noting also that they feel that the current proposal is a poor replacement to the current Maindy Velodrome.
- 8.10 These submissions are acknowledged, and will no doubt also have been expressed as part of the Council's consultation, and therefore will be considered by Cabinet in due course. It must be emphasised however that a decision on

whether the current Maindy Velodrome is replaced/retained is a matter for the Council <u>outside of the current regulatory planning process</u>. It is not therefore, a material consideration in the determination of this application, which must be determined on its own merits.

- 8.11 Having regard to the above, it is also noted that should any planning application be forthcoming for the replacement Cathays High School, that application would need to consider matters relating to the loss of the velodrome.
- 8.12 Accordingly, matters relating to the loss of the existing velodrome at Maindy must not form part of the assessment of this application on planning grounds.

The impact upon the character of the area

8.13 The proposed Velodrome will be visible along the gateway to the Vale of Glamorgan when travelling to/ from Cardiff. The existing highways vegetation would still be sited to the front of the corner plot with the proposal behind. However, given the large developments around the site i.e. ice rink, global reach and Ty Cynnal the proposal would not look out of character with the area and would add presence to what is currently a dead corner.



Figure 5: Long Elevation of Proposed Velodrome

- 8.14 The proposed materials, colour palette and texture for the new velodrome will accord with those associated with other leisure uses within the area, while the proposed use of the external stainless steel windbreak to incorporate images of iconic sports people (see figure 4 below) will create visual interest and identify.
- 8.15 Once plans for the wider ISV extension are progressed, the velodrome would of course fit within the wider Sports Village Masterplan (subject to Cabinet approval), including potential changes to the road network and creation of car-free public areas between proposed and current sports facilities, creating a leisure destination with placemaking at its heart.
- 8.16 Having regard to the above, it is considered that the proposal responds to the character of the area currently and also appropriately responds to the Council's wider vision of the next phase of the ISV. As a result it is considered that proposal accords with LDP Policy KP5 which, inter alia, requires all new development to respond to the local character and context of the built setting so that the layout, scale, form, massing, height, density, colour, materials, detailing and impact on the built heritage are all addressed within development proposal.

Impact upon Neighbouring Amenity

- 8.17 The proposal is not considered to have a detrimental effect upon the operation of the existing leisure facilities but is considered to compliment these uses.
- 8.18 LDP policy KP5 (x) also requires consideration of neighbouring amenity, which in this case the nearest sensitive receptors are the new flats located approximately 40 metres away at their nearest point. It is considered that the proposal by virtue of its separation and design would not result in an unneighbourly form of development. Moreover, while the proposed track would be illuminated up to 22:00 (10pm) during its use at night, the proposal demonstrates that the light would be largely contained on the site and notably there would no light spill on these properties. Illumination of the arena in the wider context with nearby road network and other leisure and retail uses is also considered to be acceptable.
- 8.19 In terms of noise, consideration has been given that during competition events there is likely to be a degree of noise, however the council's noise section is satisfied that the proposal would not result in excessive noise given its use, their experience of the existing Maindy facility (that is also located within a residential area), and the background road noise. However, to ensure an acceptable form of development a condition has been imposed requiring approval of an events management plan that will need to consider matters relating to operation of any PA system, a complaints procedure and light trial before first use of the facility. Given the location it is not considered reasonable to limit hours of operation, although a condition restricting use of floodlighting to 23:00 will in effect provide such control in the interests of protecting amenity.
- 8.20 As for all such developments, it is recognised that there will be disruption during the construction phase, however a CEMP condition is considered an appropriate method of dealing with this matter.

<u>Flooding</u>

- 8.21 Concern has been raised that the site is at risk of flooding due to climate change. Future Wales Policy (Policy 8), PPW, TAN15 and LDP Policy EN14 (Flood Risk) seek to direct highly vulnerable development (HVD) away from C1/C2 flood zones.
- 8.22 The site is sited within Flood zone 'B' as defined on the TAN15 DAM maps, and accordingly it is considered that the siting of the velodrome would not be at flood risk, and as a result the proposal accords with flood risk policies. Members should also note that no objection has been raised by Natural Resources Wales (NRW), who are a technical advisor to the LPA on flood risk.

Surface Water

8.23 Given the topography of the site TAN15 requires the consideration of surface water flooding. Surface water design is now considered through a technical approval through drainage colleagues acting as the SAB authority. The LPA

understands that discussions are advanced in meeting the technical requirements of SAB and therefore there is no requirement for the planning system to duplicate that framework with planning conditions.

Transportation

- 8.24 The application has been supported by an amended Transport Statement (TS). The statement clearly defines the development, its implications and accessibility of the site by various modes of transport.
- 8.25 The key headlines from the TS are:
 - The existing 250 car park spaces that served the former Toys'R'Us site will be lost, with the existing vehicular access to the site from Olympian Drive proposed to be closed (a separate stopping up order application will be submitted in later stage for closure of the highway access). The stopping up will be in place prior to the operational use of the Velodrome.
 - As part of the wider ISV proposals, it is anticipated that in the long term, vehicular access will potentially be modified to accommodate the future development aspirations. Therefore, the access arrangements for the Velodrome are sufficient to accommodate this use until the wider ISV proposals come forward which will need to consider the Velodrome as part of any future modifications to the highway network.
 - Changes will be required to the existing vehicular access and frontage / public realm directly in front of the velodrome, with the existing vehicular access redesigned as a drop off/pick up point onto Olympian Drive, and the area between the layby and the Velodrome being paved to allow pedestrian and cyclist access.

Although outside of the red line boundary, such land is in the control of the Council as applicant and therefore can be conditioned.

- There will not be any dedicated car parking provision for the Velodrome which is compliant with the Parking Standards however there are circa 550 car parking spaces i.e. c.320 spaces in car park to the South (including 22 disabled spaces) and c.230 spaces (13 disabled) in the car park to the rear of the pool nearby that would be available for Velodrome users.
- The TS therefore indicates that general use of the Velodrome can be absorbed into the existing car parks that are located within the International Sports Village (ISV). However, it is recognised that major events will require proper management of all available parking, which could include such events not conflicting with other major events in the ISV. An Events Management condition has been imposed to ensure that the assumptions made in the TS are delivered on site.

- The TS also states there will be significant levels of secure bike storage available on site, including for potentially resident Clubs (circa 300 bikes) and for hire for clubs/groups/individuals (200). There will also be 30 Sheffield Stands available on site which provide secure parking for 60 bikes.
- The TS provides an assessment of potential trips generated to the site being between 20-45 riders hourly for general use and between 50-300 for regional/national events. It also breaks down anticipated day-to-day activity over 7 days a week, noting likely peak times (weekday evenings and weekend mornings.
- 8.26 It is noted that surrounding the site are shared pedestrian and cycle routes that link into the wider city network via Ferry Road then onto the city centre and Taff Trail (see Figure 5).

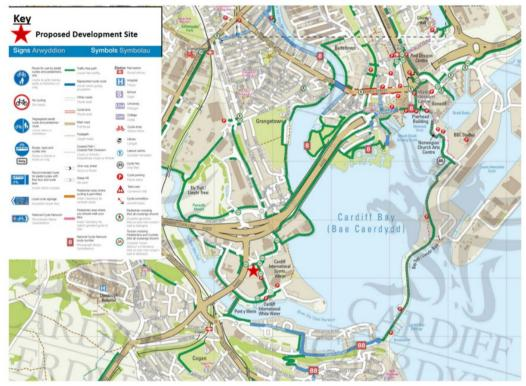


Figure 6: Cycling Infrastructure

- 8.27 The TS also notes that the site is accessible from various bus stops in close proximity to the site that are serviced by various hourly services (Cardiff bus routes 5,7,9/9A, H95, X45 & NAT services 89A/89B 304). The site is also accessible from train stations (within reasonable walking distance), including Cogan Train Station (0.6 miles), which has a high frequency train services (circa every 15 minutes).
- 8.28 Having regard to the above, it is considered that the site is in a sustainable location, which accords with the wider Council aspirations to deliver a sustainable, accessible and inclusive leisure destination.

- 8.29 The Councils' Transportation section has considered the submission and the amended TS and raise no objection to the proposal subject to a number of conditions which seek design details of the car park, cycle storage and the new lay by. In addition, neither WG highways nor Vale of Glamorgan council raise objection to this proposal.
- 8.30 While it is noted that no Electric Vehicle (EV) Spaces will be provided as part of the Velodrome site, provision for these will be addressed as part of the permanent parking provision under the masterplan for the wider CISV.
- 8.31 Accordingly, subject to conditions the proposal is considered to have no unacceptable impact on the highway network or highway safety in general.

Impact on Ecology/ Biodiversity

- 8.32 The application has been supplemented by a stage 1 ecological report dated December 2021 (ecological report remains valid for 2 years). The assessment includes a desktop and habitat survey of the site, which concludes that no protected habitat will be affected by the proposal and the proposal would not affect protected species.
- 8.33 However, the report notes that structure S1 and Building B1 (the Toy'R'Us building), and the seminatural woodland are suitable for bats and recommends that the lighting spill does not exceed 1 lux on these areas.
- 8.34 NRW has considered the plans and raise no objection to the submission subject to conditions that the submitted lighting plan is conditioned along with a lighting plan during the construction phase to ensure the light spill does not exceed 1lux. Conditions have been recommended to address such matters.

Landscaping

8.35 The application has been supplemented by an Arboricultural Technical Note (desktop review) that concludes that the 2 young trees to be lost are category C (trees of low quality) and can be mitigated in the wider development. Whilst the concerns of the Tree Officer are noted it is considered that a landscaping condition which incorporates the wider site and a Tree protection plan to ensure the existing highways trees that front the Cogan spur are retained would overcome the Tree Officers concerns. It is considered that would ensure Future Wales, PPW and LDP Policy EN7 are met.

Other matters not considered above

- 8.36 The loss of green space or amenity at the current Maindy Velodrome to the wider Cathays ward is not a material consideration in the determination of this application.
- 8.37 Similarly, any covenants on the existing Maindy Velodrome is not a material consideration in the determination of this application. This application must be determined on its own merits.

- 8.38 Noting comments in respect of design, it is emphasised that it is not the role of the Local Planning Authority to design the proposal but to consider the planning merits.
- 8.39 An appropriate Transport assessment has been submitted and assessed by technical consultees who raise no objections.

Section 106

- 8.40 The TS advises that the proposed new lay by in front of the Velodrome will require parking restrictions. As the lay-by is located on the adopted highway any restrictions can only be enforced through a Traffic Order. The Traffic Orders are to be paid for by the applicant.
- 8.41 The council's Highways Officer has advised that the cost in issuing the order would be £15,000. The legal tests for when planning obligations can be used are set out in regulation 122 and 123 of the Community Infrastructure Levy Regulations 2010. The tests are:
 - (i) necessary to make the development acceptable in planning terms;
 - (ii) directly related to the development;
 - (iii) fairly and reasonably related in scale and kind to the development.
- 8.42 LDP Policy KP7 (Planning Obligations) confirms that obligations will be sought to mitigate any impacts directly related to the development and will be assessed on a case-by-case basis. Accordingly, the financial contribution has been agreed with the applicant to mitigate the impacts of the proposed development.
- 8.43 Having regard to the legal and policy test outlined above, it is clear that the requested monies are necessary and reasonable to ensure that the proposal accords with planning policy. However a legal agreement under section 106 is not required in this case because this is a Council development, and therefore such matters will be addressed through internal procedures.

9 <u>CONCLUSION</u>

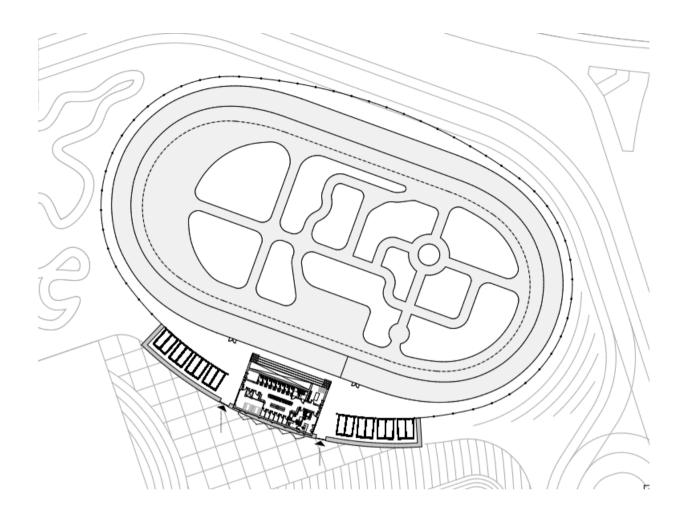
- 9.1 The site is located in an area that has been identified for sporting activity and the proposal accords with land use policy. The proposed scale, massing and design are considered acceptable in its context and the site can be accessed by various modes of transport. Whilst concern has been raised over the loss of the existing Maindy facility these are not matters the LPA can consider under this application.
- 9.2 Taking all material considerations into account it is considered that subject to conditions the proposal is acceptable in planning policy terms.

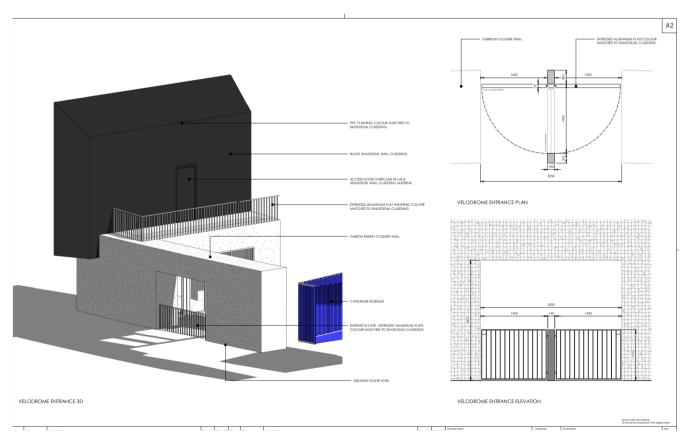
10. Other matters relevant to the consideration of this application

- 10.1 Crime and Disorder Act 1998. Section 17(1) of the Crime and Disorder Act 1998 imposes a duty on the Local Authority to exercise its various functions with due regard to the likely effect of the exercise of those functions on, and the need to do all that it reasonably can to prevent, crime and disorder in its area. This duty has been considered in the evaluation of this application. It is considered that there would be no significant or unacceptable increase in crime and disorder as a result of the proposed decision.
- 10.2 Equality Act 2010. The Act identifies a number of 'protected characteristics', namely age; disability; gender reassignment; pregnancy and maternity; race; religion or belief; sex; sexual orientation; marriage and civil partnership. The Council's duty under the above Act has been given due consideration in the determination of this application. It is considered that the proposed development does not have any significant implications for, or effect on, persons who share a protected characteristic, over and above any other person.
- Well-Being of Future Generations Act 2016. Section 3 of this Act imposes a 10.3 duty on public bodies to carry out sustainable development in accordance with the sustainable development principle to act in a manner which seeks to ensure that the needs of the present are met without compromising the ability of future generations to meet their own needs (Section 5). This duty has been considered in the evaluation of this application. It is considered that there would be no significant or unacceptable impact upon the achievement of wellbeing objectives as a result of the recommended decision. It is also noted that section 2(5) of the Planning (Wales) Act 2015 affords protection to decisions taken under Part 3 of the 1990 Act, in that the Well-being of Future Generations (Wales) Act 2015 does not alter whether regard is to be had to any particular consideration under section 70(2) of the 1990 Act or the weight to be given to any consideration to which regard is had under that subsection. This means the provisions of the development plan, so far as material to the application, and any other relevant other material considerations remain the primary considerations when determining planning applications.
- 10.4 Section 6 of Environment (Wales) Act 2016 subsection (1) imposes a duty that a public authority must seek to maintain and enhance biodiversity in the exercise of its functions, and in so doing promote the resilience of ecosystems, so far as is consistent with the proper exercise of those functions. In complying with subsection (1), a public authority must take account of the resilience of ecosystems, in particular the following aspects:
 - (a) Diversity between and within ecosystems;
 - (b) The connections between and within ecosystems;
 - (c) The scale of ecosystems;
 - (d) The condition of ecosystems (including their structure and functioning);
 - (e) The adaptability of ecosystems.

It is considered that the LPA has considered its duty under this Act and has met its objectives for the reasons outlined above.

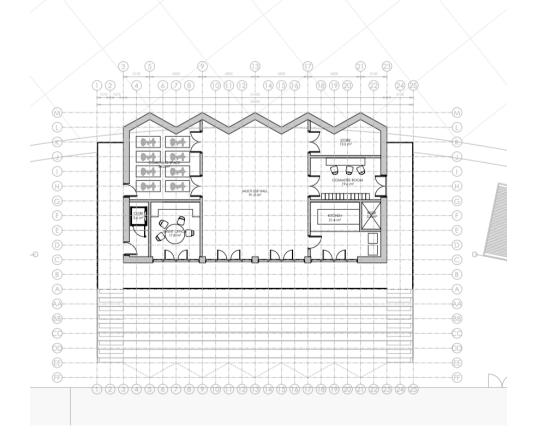
10.5 EIA development - As required by Part 2 (screening) and schedule 2 & 3 of the Town and Country Planning (Environmental Impact Assessment) (Wales) Regulations 2019 it has been concluded that the proposal would not have a significant impact upon the environment to require an environmental statement.





Ground floor

First Floor Plan



		Applications	Decided k	petween 31/01/2022 and 04/02	2/2022			
Application No.	<u>Date</u>	<u>Applicant</u>	<u>Type</u>	<u>Address</u>	<u>Proposal</u>	Decision Date:	Decision:	Statutory Class
BUTETOWN								
21/00623/MNR	12/03/2021	Morgan Jones	LBC	7 MOUNT STUART SQUARE, BUTETOWN, CARDIFF, CF10 5EE		02/02/2022 S	Permission be granted	Listed Buildings
21/00622/MNR	18/03/2021	Morgan Jones	FUL	7 MOUNT STUART SQUARE, BUTETOWN, CARDIFF, CF10 5EE		02/02/2022 S	Permission be granted	Minor - Dwellings (C3)
PRNO/22/00002	/1/2022	Welsh Ministers	DEM	ALFRED COOK BUILDING AND CENTREGREAT HOUSE CANAL PARADE, BUTETOWN CARDIFF, CF10 5RD		03/02/2022	Permission Required	Other Consent Types
21/02740/DCH	25/11/2021	Laksari	HSE	11 ALICE STREET, BUTETOWN, CARDIFF, CF10 5LB	BALCONY OVER EXISTIN FLAT ROOF	G04/02/2022	Planning Permission be refused	Householder
CAERAU								
21/02573/DCH	04/11/2021	Linc Cymru Housing Association	HSE	40 DYFRIG ROAD, CAERAU, CARDIFF, CF5 5AD	FIRST FLOOR SIDE EXTENSION	02/02/2022	Permission be granted	Householder
CANTON								ngerind iterri

တ

Application No.	<u>Date</u>	<u>Applicant</u>	<u>Type</u>	Address	<u>Proposal</u>	Decision Date:	Decision:	Statutory Class
21/02455/DCH	19/10/2021	Finlayson	HSE	5 HALSBURY ROAD, CANTON, CARDIFF, CF5 1FX	REAR DORMER ROOF (EXTENSION	03/02/2022	Planning Permission be refused	Householder
CATHAYS								
21/02574/MNR	04/11/2021	JONES	FUL	76 RICHARDS STREET, CATHAYS, CARDIFF, CF24 4DD	GROUND AND FIRST FLOOR REAR EXTENSION DORMER ROOF EXTENSION AND CHANG OF USE FROM CLASS C3 HOUSE TO C4 HOUSE In MULTIPLE OCCUPATION	E	Planning Permission be refused	Minor - Dwellings (C3)
21/02644/MNR	10/11/2021	Rekom UK	FUL	4-6 MILL LANE, CITY CENTRE, CARDIFF, CF10 1F	SITING OF SEMI LENCLOSED PAVILLION STRUCTURES TO PAVEMENT	03/02/2022	Withdrawn by Applicant	Minor - Retail (A1-A3)
21/02223/DCH	16/09/2021	AHMED	HSE	90 COBURN STREET, CATHAYS, CARDIFF, CF24 4BT	GROUND FLOOR REAR EXTENSION PLUS DORMER LOFT CONVERSION TO EXISTING CLASS C4 HOUSE OF MULTIPLE OCCUPANCY	03/02/2022	Permission be granted	Householder
21/01795/MNR	28/07/2021	proctor	FUL	1 BRUCE STREET, CATHAYS CARDIFF, CF24 4PJ	S,RETENTION OF CHANGE OF USE TO HOUSE IN MULTIPLE OCCUPATION	04/02/2022	Permission be granted	Minor - Other Principal Uses
21/02578/MNR	23/11/2021	HARRIS	FUL	28 FLORENTIA STREET, CATHAYS, CARDIFF, CF24 4PE	GROUND & FIRST FLOOR REAR EXTENSION WITH REAR DORMER ROOF EXTENSION	2 04/02/2022	Permission be granted	Householder
21/02816/MNR	03/12/2021	JCDecaux UK	FUL	PAVEMENT OUTSIDE UNIT, CAPITOL ARCADE, CATHAYS CARDIFF			Withdrawn by Applicant	Other Consent Types

Application No.	<u>Date</u>	<u>Applicant</u>	<u>Туре</u>	<u>Address</u>	Proposal	Decision Date:	Decision:	Statutory Class
A/21/00165/MNR	3 03/12/2021	JCDecaux UK	ADV	PAVEMENT OUTSIDE UNIT, 1 CAPITOL ARCADE, CATHAYS CARDIFF		03/02/2022	Withdrawn by Applicant	Advertisements
21/02904/MNR	13/12/2021	Hill	FUL	PART OF LAND AT 28 CRWYS ROAD, CATHAYS, CARDIFF, CF24 4NL		04/02/2022	Planning Permission be refused	Minor - Dwellings (C3)
21/02728/MNR	14/12/2021	MUNIR	FUL	43 CRANBROOK STREET, CATHAYS, CARDIFF, CF24 4AL	CHANGE OF USE TO CLASS C4 HOUSE IN MUPLTIPLE OCCUPATION WITH DORMER EXTENSION AND ALTERATIONS	04/02/2022	Permission be granted	Minor - Dwellings (C3)
21/02602/MNR	11/11/2021	MORRIS	FUL	109 WYEVERNE ROAD, CATHAYS, CARDIFF, CF24 4BJ	GROUND AND FIRST FLOOR REAR EXTENSION REAR DORMER, ALTERATIONS AND CHANGE OF USE FROM CLASS 4 HOUSE IN MULTIPLE OCCUPATION TO SUI GENERIS LARGE HOUSE IN MULTIPLE OCCUPATION	02/02/2022 J,	Permission be granted	Minor - Dwellings (C3)
21/00273/MNR	04/02/2021	PATEL	FUL	35 COLUM ROAD, CATHAYS PARK, CARDIFF, CF10 3EE	CONVERSION OF HOUSE OF MULTIPLE OCCUPATION INTO 4NO. FLATS WITH REAR GROUND AND UPPER STOREY EXTENSIONS AND REAR DORMER ROOF EXTENSIONS	31/01/2022	Permission be granted	Minor - Dwellings (C3)

Application No.	<u>Date</u>	<u>Applicant</u>	<u>Type</u>	Address	<u>Proposal</u>	Decision Date:	Decision:	Statutory Class
A/21/00174/MNR	13/01/2022	Cardiff University	ADV	SBARC BUILDING INNOVATION CAMPUS, CARDIFF UNIVERSITY, MAINDY ROAD, CATHAYS, CARDIFF, CF24 4HQ	NEW SIGNAGE	31/01/2022	Permission be granted	Advertisements
A/21/00175/MNR	13/01/2022	Cardiff University	ADV	TRANSLATIONAL RESEARCH HUB BUILDING INNOVATION CAMPUS, CARDIFF UNIVERSITY, MAINDY ROAD CATHAYS, CARDIFF, CF24 4HQ		31/01/2022	Permission be granted	Advertisements
CREIGAU/ST FA	GANS							
A/21/00178/MNR	09/12/2021	Pentyrch Community Council	ADV	ADJACENT TO TAI PENYLAN STAR LANE, CREIGIAU, CARDIFF	, PUBLIC NOTICEBOARD PROVIDED BY PENTYRCH COMMUNITY COUNCIL FOR OFFICIAL USE OF PUBLIC NOTICES AND GENERAL INFORMATION RELATING TO PCC AND THE COMMUNITY	31/01/2022 1	Permission be granted	Advertisements
21/02859/DCH	09/12/2021	Griffydd	HSE	14 TREM Y COED, ST FAGANS, CARDIFF, CF5 6FB	CONVERSION OF PART O EXISTING GARAGE INTO WORKSHOP		Permission be granted	Householder
21/02702/DCH	17/11/2021	Bradbury	HSE	10 YARROW CLOSE, ST FAGANS, CARDIFF, CF5 4QS	SINGLE STOREY REAR EXTENSION AND REAR DORMER ROOF EXTENSION	03/02/2022	Permission be granted	Householder
20/01728/DCH	02/09/2020	Dormer	HSE	CAPEL HOUSE, HEOL ST Y NYLL, CAPEL LLANILLTERN, CARDIFF, CF5 6HF		03/02/2022	Withdrawn by Applicant	Householder
CYNCOED								

Application No.	<u>Date</u>	<u>Applicant</u>	Туре	Address	<u>Proposal</u>	Decision Date:	Decision:	Statutory Class
21/02575/DCH	02/11/2021	Klawitter	HSE	7 JELLICOE GARDENS, ROATH PARK, CARDIFF, CF2 5QW	REMOVAL OF EXISTING 23SINGLE STOREY GARAGI CANOPY AND ASSOCIATE SINGLE STOREY STRUCTURES AND CONSTRUCTION OF SINGLE STOREY REAR EXTENSION, REAR AND SIDE TWO STOREY EXTENSION WITH HIP TO GABLE ROOF EXTENSIOI AND REAR DORMER, ANI CONSTRUCTION OF REA GARDEN ROOM	E, EI N D	Permission be granted	Householder
21/02970/DCH	05/01/2022	Khalid	NMH	8 EVERARD WAY, LAKESIDE CARDIFF, CF23 6DP	E, REDUCTION IN NUMBER OF WINDOWS TO THE SIDE WALL OF THE PROPOSED GROUND FLOOR EXTENSION (IN-FILL BENEATH EXISTING FIRST FLOOR SIDE ADDITION). SETTING OUT, SILL HEIGHT AND WINDOW SIZES HAVE ALSO BEEN AMENDED - PREVIOUSLY APPROVED UNDER APPLICATION 21/00692/DCH	3	Permission be granted	Non Material Householder
21/02379/DCH	10/11/2021	Zheng	HSE	211 WOOLASTON AVENUE, LAKESIDE, CARDIFF, CF23 6EX	REAR DOUBLE STOREY EXTENSION	02/02/2022	Planning Permission be refused	Householder
21/02855/DCH	08/12/2021	NURSE	HSE	4 RHYD Y PENAU CLOSE, CYNCOED, CARDIFF, CF14 0NF	DOUBLE STOREY SIDE EXTENSION AND ALTEREATION TO REAR EXISTING EXTENSION	02/02/2022	Planning Permission be refused	Householder
ELY								

Application No.	<u>Date</u>	<u>Applicant</u>	<u>Туре</u>	Address	<u>Proposal</u>	Decision Date:	Decision:	Statutory Class
21/02888/DCH	14/12/2021	Samuel	HSE	444 COWBRIDGE ROAD WEST, ELY, CARDIFF, CF5 5BZ	CROSSOVER WITH PARKING TO FRONT GARDEN AREA. HARDSTAND, RETAINING WALLS AND HANDRAILS	31/01/2022	Permission be granted	Householder
21/02814/DCH	03/12/2021	Rattenbury	HSE	12 NANT Y RHOS, ELY, CARDIFF, CF5 4UD	RETENTION OF TWO STOREY SIDE EXTENSION AS BUILT	04/02/2022 N	Permission be granted	Householder
21/02894/DCH	16/12/2021	Snell	HSE	3 GLYNDWR ROAD, ELY, CARDIFF, CF5 4EE	TWO STOREY SIDE EXTENSION AND SINGLE STOREY EXTENSION TO REAR	04/02/2022	Permission be granted	Householder
GRANGETOWN	l							
22/00116/MNR	20/01/2022	AG Quidnet UK Industrial 2 BV	DOC	UNIT 8, FREEMANS PARC, PENARTH ROAD, LECKWITH CARDIFF, CF11 8EQ	DISCHARGE OF I, CONDITION 6 (VERIFICATION REPORT) OF 20/00985/MNR	31/01/2022	Full Discharge of Condition	Discharge of Conditions
21/01545/MNR	12/07/2021	Penketh	FUL	12 KENT STREET, GRANGETOWN, CARDIFF, CF11 7DL	CHANGE OF USE FROM C3 DWELLING HOUSE TO C4 HOUSE OF MULTIPLE OCCUPATION	02/02/2022	Permission be granted	Minor - Dwellings (C3)
A/21/00155/MNF	8 05/11/2021	CAZOO Ltd.	ADV	232 PENARTH ROAD, LECKWITH, CARDIFF, CF11 8LR	NEW SIGNAGE	01/02/2022	Permission be granted	Advertisements
21/02857/MNR	07/12/2021	Grimwood and Palit	VAR	4 STADIUM CLOSE, LECKWITH, CARDIFF, CF11 8TS	VARIATION OF CONDITION 5 OF 96/00792/R TO ENABLE THE WHOLESALI AND RETAIL SALE OF ALCOHOLIC AND NON-ALCOHOLIC BEVERAGES AND DELICATESSEN PRODUCTS		Permission be granted	Renewals and Variation of Conditions

HEATH

Application No.	<u>Date</u>	<u>Applicant</u>	<u>Type</u>	Address	<u>Proposal</u>	Decision Date:	Decision:	Statutory Class
21/02649/DCH	10/11/2021	Glover/Rook	HSE	KESMERE, 22 GROVE PLAC BIRCHGROVE, CARDIFF, CF14 4QS	ETWO STOREY REAR AND SIDE EXTENSION	01/02/2022	Permission be granted	Householder
21/02593/DCH	20/12/2021	Edwards	HSE	24 ST MALO ROAD, HEATH, CARDIFF, CF14 4HN	SINGLE STOREY REAR EXTENSION AND HIP TO GABLE ROOF EXTENSION WITH DORMER ADDITION		Permission be granted	Householder
21/02016/DCH	16/08/2021	Hughes	HSE	15 GREENFIELD AVENUE, HEATH, CARDIFF, CF14 1TF	REMOVAL OF HIPPED ROOF AND REPLACED BY GABLE END ON NEW SIDI EXTENSION AND REAR DORMER ROOF EXTENSION		Planning Permission be refused	Householder
LISVANE								
21/02988/DCH	21/12/2021	Jones	HSE	6 CRANFORD, BROOKLEA PARK, LISVANE, CARDIFF, CF14 0XE	VARIATION OF CONDITION 2 OF 21/02084/DCH TO ALTER APPROVED PLANS		Permission be granted	Renewals and Variation of Conditions
21/03014/DCH	23/12/2021	Lambert-Smith	HSE	41A PLAS Y DELYN, LISVANE CARDIFF, CF14 0SS	E,CONVERSION OF EXISTING GARAGE INTO KITCHEN SPACE AND FIRST FLOOR EXTENSION	31/01/2022 N	Permission be granted	Householder
LLANDAFF								
21/02434/MNR	12/10/2021	Cardiff Council Housing Development	VAR	HOUSEHOLD WASTE RECYCLING CENTRE, WAUN GRON ROAD, LLANDAFF, CARDIFF, CF5 2JL	VARIATION OF CONDITION N 1 OF 16/01565/MNR TO ALLOW A FURTHER 5 YEARS TO COMMENCE WORKS	N01/02/2022	Withdrawn by Applicant	Renewals and Variation of Conditions
21/02413/DCH	12/10/2021	Sheppard	HSE	80 ELY ROAD, LLANDAFF, CARDIFF, CF5 2JH	FIRST FLOOR REAR EXTENSION	02/02/2022	Permission be granted	Householder

Application No.	<u>Date</u>	<u>Applicant</u>	Туре	Address	<u>Proposal</u>	Decision Date:	Decision:	Statutory Class
21/02902/DCH	09/12/2021	Lepore	HSE	5 HEOL FAIR, LLANDAFF, CARDIFF, CF5 2EE	DEMOLITION OF EXISTING SINGLE STOREY REAR EXTENSION AND CONSTRUCTION OF GROUND FLOOR REAR EXTENSION AND NEW DORMER TO REAR ELEVATION	304/02/2022	Permission be granted	Householder
21/02548/MNR	27/10/2021	Cathedral School	FUL	THE CATHEDRAL SCHOOL, CARDIFF ROAD, LLANDAFF, CARDIFF, CF5 2YH	CREATION OF 4 BAY CRICKET PRACTICE ARE/ COMPRISING ERECTION OF DEMOUNTABLE NETS INSTALLATION OF CONCRETE POLE SOCKETS AND CREATION OF ARTIFICIAL BASE COMPRISING STONE BASE, 'SHOCK PAD' AND CRICKET CARPET	,	Permission be granted	Other Consent Types
21/02671/MNR	15/11/2021	Llandaff City Busy Bees	VAR	LLANDAFF PRIMARY CARETAKERS HOUSE, 28 HENDRE CLOSE, LLANDAFF CARDIFF, CF5 2HT	VARIATION OF CONDITIONS 2 AND 4 TO , AMEND WORDING AND OPENING HOURS AND REMOVAL OF CONDITION 8 RELATING TO THE PEDESTRIAN AND CYCLE ACCESS OF 21/00497/MNR		Permission be granted	Renewals and Variation of Conditions
21/01434/MNR	08/06/2021	iKEK City Developments	FUL	36 CARDIFF ROAD, LLANDAFF, CARDIFF, CF5 2DR	CONVERSION OF OFFICE BUILDING AND REAR OUTBUILDING TO 9NO. RESIDENTIAL DWELLINGS		Permission be granted	Minor - Dwellings (C3)
LLANDAFF NOI	RTH							
A/22/00002/MNR	8 24/01/2022	Jakhu	ADV	91-93 GABALFA AVENUE, LLANDAFF NORTH, CARDIFF CF14 2PA	NEW FASCIA SIGNAGE ,REPLACING EXISTING	31/01/2022	Permission be granted	Advertisements
LLANRUMNEY								

Application No.	<u>Date</u>	<u>Applicant</u>	Туре	Address	<u>Proposal</u>	Decision Date:	Decision:	Statutory Class
21/02957/DCH	16/12/2021	Andrews	HSE	32 HATHERLEIGH ROAD, LLANRUMNEY, CARDIFF, CF 4AS	SINGLE STOREY SIDE GAND REAR EXTENSION	31/01/2022	Permission be granted	Householder
21/01636/DCH	02/07/2021	TAYLOR	HSE	31 BRIDGWATER ROAD, LLANRUMNEY, CARDIFF, CF 5TF	PROPOSED SINGLE 3STOREY SIDE EXTENSIO	02/02/2022 N	Permission be granted	Householder
PENYLAN								
21/02789/DCH	29/11/2021	FALETAU	HSE	150 PEN-Y-LAN ROAD, PENYLAN, CARDIFF, CF23 5RE	PROPOSED SINGLE STOREY REAR EXTENSION WITH REAR BALCONY AREA OVER BASEMENT EXTENSION. PROPOSED DORMER EXTENSION AND CONVERSION OF 2 No FLATS TO ONE HOUSE.	03/02/2022	Permission be granted	Householder
21/02793/DCH	30/11/2021	Kingseller	HSE	3 GREENLAWNS, PENYLAN, CARDIFF, CF23 6AW	FIRST FLOOR EXTENSION OVER GARAGE, CONVERSION OF GARAG TO ACCOMMODATION AN SINGLE STOREY REAR EXTENSION	E	Planning Permission be refused	Householder
PLASNEWYDD								
21/01054/MNR	29/04/2021	AEM Properties (Cardiff)Ltd	DOC	12A MONTGOMERY STREET ROATH, CARDIFF, CF24 3LZ	-	31/01/2022	Partial Discharge of Condition (s)	Discharge of Conditions
21/02263/MNR	08/12/2021	YMCA Cardiff	FUL	2-4 OAKFIELD STREET, ROATH, CARDIFF, CF24 3RD	REPLACEMENT OF EXISTING WINDOWS WIT NEW UPVC WINDOWS	31/01/2022 H	Permission be granted	Other Consent Types

Application No.	<u>Date</u>	<u>Applicant</u>	Туре	Address	<u>Proposal</u>	Decision Date:	Decision:	Statutory Class
PONTPRENNA	U/OLD ST M	IELLONS						
21/02950/DCH	21/12/2021	Latham	HSE	4 MELVILLE AVENUE, OLD S MELLONS, CARDIFF, CF3 5T		31/01/2022	Permission be granted	Householder
21/02351/DCH	02/11/2021	Rai	HSE	TREDRA, NEWPORT ROAD, OLD ST MELLONS, CARDIFF CF3 5TX		02/02/2022	Permission be granted	Householder
RADYR								
21/02909/DCH	10/12/2021	Rees	HSE	19 MIN-Y-COED, RADYR, CARDIFF, CF15 8AQ	CONVERSION OF GARAG INTO HABITABLE ROOM, CONSTRUCTION OF SINGLE STOREY SIDE EXTENSION WITH ASSOCIATED WORKS	E04/02/2022	Permission be granted	Householder
22/00018/DCH	10/01/2022	Townson	NMH	14 WINDSOR ROAD, RADYR CARDIFF, CF15 8BQ	, CHANGE TO FLAT ROOF WITH LANTERN ON REAR EXTENSION INSTEAD OF PITCHED ROOF - PREVIOUSLY APPROVED UNDER 21/00495/DCH		Permission be granted	Non Material Householder
21/02979/DCH	17/12/2021	Davis	HSE	106 GOETRE FAWR, RADYR, CARDIFF, CF15 8EU	PROPOSED SIDE EXTENSION AND ALTERATIONS TO EXISTING GARAGE INTO HABITABLE SPACE AND ASSOCIATED WORKS	02/02/2022	Permission be granted	Householder

Application No.	<u>Date</u>	<u>Applicant</u>	<u>Type</u>	<u>Address</u>	<u>Proposal</u>	Decision Date:	Decision:	Statutory Class
21/02850/DCH	07/12/2021	Sainsbury	HSE	16 HEOL UCHAF, RHIWBINA, CARDIFF, CF14 6SP	CONSTRUCTION OF A GABLE BUILD-UP WITH REAR DORMER ROOF EXTENSION	01/02/2022	Permission be granted	Householder
LBC/21/00042/D	CH8/12/2021	Smith	LBC	7 LON-Y-DAIL, RHIWBINA, CARDIFF, CF14 6DZ	ALTERATIONS TO GROUND FLOOR SPACE OCCUPIED BY W/C AND UTILITY, REMOVAL OF INTERNAL WALL AND ASSOCIATED WORKS	31/01/2022	Permission be granted	Listed Buildings
21/02832/DCH	03/12/2021	Broom	HSE	12 HEOL TY'N-Y-CAE, RHIWBINA, CARDIFF, CF14 6DJ	SINGLE STOREY EXTENSION TO THE SIDE AND THE ADDITION OF TWO DORMERS TO THE FRONT ELEVATION. PROPOSED FRONT PORCH/CANOPY.	04/02/2022	Permission be granted	Householder
21/02576/MNR	02/11/2021	Rhiwbina Recreation Club Tennis Section	VAR	RHIWBINA RECREATION CLUB, LON-Y-DAIL, RHIWBINA, CARDIFF, CF14 6EA	VARIATION OF CONDITION 3 OF 02/02761/N FOR FLOODLIGHTING TIMES TO BE EXTENDED FOR 3 COURTS FROM 9PM TO 9.45PM (MONDAY TO FRIDAY INCLUSIVE)	N04/02/2022	Permission be granted	Renewals and Variation of Conditions
RIVERSIDE								
21/02896/DCH	14/12/2021	Li	HSE	54 CLOS DEWI SANT, RIVERSIDE, CARDIFF, CF11 9EX	CONVERSION OF GARAG INTO HABITABLE ROOM AND ASSOCIATED ALTERATIONS	E04/02/2022	Permission be granted	Householder
21/02477/DCH	27/10/2021	Miah	HSE	166 NINIAN PARK ROAD, RIVERSIDE, CARDIFF, CF11 6JE	FIRST FLOOR EXTENSION	N03/02/2022	Planning Permission be refused	Householder

Application No.	<u>Date</u>	<u>Applicant</u>	Туре	Address	<u>Proposal</u>	Decision Date:	Decision:	Statutory Class
21/02695/MNR	24/11/2021	Parkside Dental Practice	FUL	170 CATHEDRAL ROAD, PONTCANNA, CARDIFF, CF1 9JD	DEMOLITION OF EXISTING 1LEAN-TO EXTENSION TO REAR OF PROPERTY AND FORMATION OF NEW SINGLE STOREY EXTENSION AND CHANGE OF USE OF FIRST FLOOR EXISTING APARTMENT TO DENTAL PRACTICE OFFICE AND STAFF FACILITIES	:	Permission be granted	Minor - Other Principal Uses
RUMNEY								
21/02756/MJR	25/11/2021	Cardiff Council and Wates Residential	DOC	EASTERN HIGH SCHOOL, NEWPORT ROAD, RUMNEY, CARDIFF, CF3 3XG			Full Discharge of Condition	General Regulations
21/02860/MNR	20/12/2021	First Choice House Association	FUL	244 NEW ROAD, RUMNEY, CARDIFF, CF3 3EF	CONSTRUCTION OF A SINGLE STOREY EXTENSION TO EXISTING CARE HOME	31/01/2022	Permission be granted	Other Consent Types
SPLOTT								
21/02429/DCH	13/10/2021	Тај	HSE	8 PENGAM ROAD, TREMORFA, CARDIFF, CF24 2RQ	SINGLE AND DOUBLE STOREY SIDE AND REAR EXTENSIONS, REPLACEMENT OF FRON BOUNDARY INCLUDING WIDENING OF DRIVE ACCESS AND ASSOCIATE ALTERATIONS		Planning Permission be refused	Householder

Application No.	<u>Date</u>	<u>Applicant</u>	<u>Type</u>	Address	<u>Proposal</u>	Decision Date:	Decision:	Statutory Class
PRAP/22/00002/		and H3G (ÙK) Ĺtd)	PAT	LAND ON EAST MOORS ROAD ADJACENT TO THE TIMBER YARD, SPLOTT, CARDIFF	INSTALLATION OF A 20M HIGH MONOPOLE, ELECTRONIC COMMUNICATIONS MAST TO SUPPORT 12 NO. APERTURES AND 2 NO. DISHES WITH WRAP AROUND CABINET AT BASE. ADDITIONALLY, 9NO. RADIO EQUIPMENT CABINETS TO BE INSTALLED IN TWO BLOCKS AT THE BASE OF THE MAST		Withdrawn by Applicant	Other Consent Types
WHITCHURCH/	TONGWYNI	LAIS						
22/00112/MNR	24/01/2022	GBE (Malben) Ltd	NMA	CARDIFF LABORATORIES, FOREST FARM ROAD, WHITCHURCH, CARDIFF, CF14 7YT	OMISSION OF THE METAL MESH OVER CLADDING SYSTEM PROPOSED TO BE FIXED TO BUILDING CD01 - PREVIOUSLY APPROVED UNDER 18/01718/MNR	_02/02/2022	Permission be granted	Non Material Amendment
21/02912/DCH	10/12/2021	Linley	HSE	21 HEOL PANT-Y-RHYN, WHITCHURCH, CARDIFF, CF14 7BZ	SINGLE STOREY REAR EXTENSION	02/02/2022	Permission be granted	Householder
21/02646/DCH	12/11/2021	Roberts	HSE	7 ST MARGARET'S CLOSE, WHITCHURCH, CARDIFF, CF14 7AE	CONVERSION AND EXTENSION OF EXISTING GARAGE, FIRST FLOOR EXTENSION AND ALTERATIONS TO EXISTING WINDOWS AND DOORS INCLUDING EXTENSION OF EXISTING SIDE DORMER		Permission be granted	Householder
21/02388/DCH	13/10/2021	Gibbons	HSE	6 ST MARGARET'S CLOSE, WHITCHURCH, CARDIFF, CF14 7AE	DEMOLITION OF EXISTIN GARAGE AND CREATE SIDE AND FRONT DOUBL STOREY EXTENSION		Permission be granted	Householder

Application No.	<u>Date</u>	<u>Applicant</u>	Туре	<u>Address</u>	<u>Proposal</u>	Decision Date:	Decision:	Statutory Class
21/02517/DCH	25/10/2021	Jones	HSE	25 WINGFIELD ROAD, WHITCHURCH, CARDIFF, CF14 1NJ	TWO STOREY SIDE EXTENSION AND SINGLE STOREY REAR EXTENSION	04/02/2022	Permission be granted	Householder

	<u>Cardiff</u>	Council : Strater	<u>gic Planni</u> r	ng And Environment : Dev	<u>/elopment Control</u>			
		Applications /	Decided bet	tween 07/02/2022 and 11/02/2022				
Application No.	<u>Date</u>	Applicant	<u>Type</u>	Address	<u>Proposal</u>	Decision Date:	Decision:	Statutory Class
ADAMSDOWN								
21/02403/MNR	13/10/2021	AKHTAR	FUL	39 CLIFTON STREET, ADAMSDOWN, CARDIFF, CF24 1LR	GROUND FLOOR EXTENSION TO SHOP, CONVERSION TO TWO FLATS AT FIRST AND SECOND FLOORS PLUS DORMER LOFT CONVERSION AND REDUCTION & CONVERSION OF STORE TO RESIDENTIAL STUDIO AT GROUND FLOOR	08/02/2022	Permission be granted	Minor - Dwellings (C3)
A/21/00153/MNR	08/11/2021	Lee	ADV	ATRIUM, ADAM STREET, ADAMSDOWN, CARDIFF, CF24 2FN	INSTALLATION OF BANNER SIGN	10/02/2022	Planning Permission be refused	Advertisements
BUTETOWN								
22/00096/MJR	19/01/2022	IM Properties PLC	DOC	PLOT J, CAPITAL QUARTER, TYNDALL STREET, ATLANTIC WHARF, CARDIFF	RE-DISCHARGE OF CONDITION 7 (ARCHITECTURAL DETAILING) OF 18/02634/MJR	10/02/2022	Full Discharge of Condition	Discharge of Conditions
CANTON								
21/02951/DCH	20/12/2021	WARING	HSE	30 NORTHUMBERLAND STREET, CANTON, CARDIFF, CF5 1NA	SINGLE STOREY REAR EXTENSION	11/02/2022	Permission be granted	Householder
21/02965/MNR	04/01/2022	Brooks	FUL	428 AND FLAT AT 428 COWBRIDGE ROAD EAST, CANTON, CARDIFF, CF5 1JN	REPLACEMENT OF REAR STORAGE AREA WITH COVERED OUTDOOR SEATING FOR CAFE AT GROUND FLOOR, AND TERRACE FOR RESIDENTIAL FLAT ABOVE	11/02/2022	Permission be granted	Minor - Retail (A1-A3)

CATHAYS

Application No.	<u>Date</u>	Applicant	<u>Type</u>	Address	<u>Proposal</u>	Decision Date:	Decision:	Statutory Class
21/02943/MJR	06/01/2022	Ropemaker Properties Limited	NMA	LANDORE COURT, CHARLES STREET, CITY CENTRE	REMOVAL/VARIATION OF CONDITION 22 (TREE PROTECTION) OF 21/00138/MJR TO ALLOW FOR TREE T1 TO BE DEALT WITH	11/02/2022	Withdrawn by Applicant	Non Material Amendment
22/00142/DCH	03/02/2022	MUNIR	HSE	186 RHYMNEY STREET, CATHAYS, CARDIFF, CF24 4DJ	GROUND FLOOR EXTENSION AND REAR DORMER EXTENSION AND ALTERATIONS TO EXISTING CLASS C4 HOUSE IN MULTIPLE OCCUPATION	11/02/2022	Withdrawn by Applicant	Householder
21/02930/MNR	14/12/2021	NewRiver REIT (UK) Ltd	FUL	UNITS NSU1 AND NSU2, CAPITOL ARCADE, CITY CENTRE, CARDIFF, CF10 2HQ	CHANGE OF USE TO MIXED (SUI GENERIS) USE TO ACCOMMODATE CLASSES A3 (FOOD AND DRINK), A1 (RETAIL) AND D2 (ASSEMBLY AND LEISURE) WITH EXTERNAL ALTERATIONS	11/02/2022	Permission be granted	Minor - Retail (A1-A3)
21/02906/MNR	16/12/2021	Parador 44	DOC	15 QUAY STREET, CITY CENTRE, CARDIFF, CF10 1EA	DISCHARGE OF CONDITIONS 3 (JOINERY DETAILS) AND 4 (SOUND INSULATION) OF 21/00706/MNR	11/02/2022	Full Discharge of Condition	Discharge of Conditions
LBC/21/00038/MN	IR15/11/2021	Ogi	LBC	FIFTH FLOOR, HODGE HOUSE, 114-116 ST MARY STREET, CITY CENTRE, CARDIFF, CF10 1DY	FIT OUT OF THE 5TH FLOOR TO OPEN PLAN OFFICE SPACE, INSTALLATION OF ROLLER BLINDS, INFILL OF EXISTING OPENING, INSTALLATION OF LIGHTING SUPPORT POLES TO TERRACE AND NEW PARTITIONS AND WORKS TO SPACE ADJACENT TO BALL ROOM (AREA D)	10/02/2022	Permission be granted	Listed Buildings

Application No.	<u>Date</u>	<u>Applicant</u>	<u>Type</u>	Address	<u>Proposal</u>	Decision Date:	Decision:	Statutory Class
A/21/00179/MNR	23/12/2021	NewRiver REIT (UK) Ltd	ADV	UNITS NSU1 AND NSU2, CAPITOL ARCADE, CITY CENTRE, CARDIFF, CF10 2HQ	NEW SIGNAGE	10/02/2022	Permission be granted	Advertisements
21/02875/MJR	09/12/2021	Mansford Ltd	DOC	8-10 HIGH STREET, CITY CENTRE, CARDIFF, CF10 1AW	DISCHARGE OF CONDITIONS 3 (EXISTING INTERNAL ELEVATIONS) AND 4 (SUPPORT PROTECTION OF ELEVATIONS) OF 21/01265/MJR	07/02/2022	Full Discharge of Condition	Discharge of Conditions
21/02835/MJR	10/12/2021	Mansford Ltd	DOC	8-10 HIGH STREET, CITY CENTRE, CARDIFF, CF10 1AW	DISCHARGE OF CONDITIONS 3 (EXISTING INTERNAL ELEVATIONS), 4 (SUPPORT PROTECTION OF ELEVATIONS) AND 5 (SPECIFICATION OF WORKS) OF 21/00044/MJR	07/02/2022	Full Discharge of Condition	Discharge of Conditions
CREIGAU/ST FA	GANS							
21/02487/MJR	21/10/2021	Persimmon Homes East Wales	DOC	PHASE 3 OF LAND TO THE NORTH OF M4 JUNCTION 33, CREIGIAU, CARDIFF	DISCHARGE OF CONDITIONS 48 (FOUL WATER DRAINAGE SCHEME) AND 49 (DETAILED SURFACE WATER DRAINAGE SCHEME) OF 14/00852/DCO IN RELATION TO PHASE 3	10/02/2022	Full Discharge of Condition	Discharge of Conditions
CYNCOED								
21/02867/DCH	20/12/2021	Evans	HSE	187 LAKE ROAD WEST, ROATH PARK, CARDIFF, CF23 5PN	DEMOLITION OF EXISTING GARAGE AND CONSTRUCTION OF SINGLE AND DOUBLE STOREY EXTENSIONS TO THE FRONT, REAR AND SIDE ELEVATIONS	10/02/2022	Permission be granted	Householder

Application No.	<u>Date</u>	Applicant	<u>Type</u>	Address	<u>Proposal</u>	Decision Date:	Decision:	Statutory Class
22/00003/DCH	05/01/2022	Feroldi-Cairns	HSE	11 ST EDEYRNS CLOSE, CYNCOED, CARDIFF, CF23 6TH	FIRST FLOOR SIDE EXTENSION ABOVE EXISTING GARAGE AND SINGLE STOREY REAR EXTENSION	11/02/2022	Permission be granted	Householder
FAIRWATER								
21/00910/DCH	13/04/2021	Griffin	HSE	1 CARTWRIGHT LANE, FAIRWATER, CARDIFF, CF5 3DB	PROPOSED EXTERNAL PAVEMENT AND STREAM CROSS-OVER CONSTRUCTION WORKS TO PROVIDE VEHICULAR ACCESS AND ENTRANCE TO ENABLE ON-SITE CAR PARKING FACILITIES; TOGETHER WITH THE CARRYING OUT OF THE ASSOCIATED SUDS BLOCKING PAVING, PLANTING AND SIDE BOUNDARY REPLACEMENT FENCE WORKS.	10/02/2022	Permission be granted	Householder
GABALFA								
21/02127/DCH GRANGETOWN	03/09/2021	Young	HSE	23 HEATHFIELD ROAD, GABALFA, CARDIFF, CF14 3JX	SINGLE STOREY REAR EXTENSION	07/02/2022	Permission be granted	Householder
PRAP/22/00003/N	IN R ₄/01/2022	CK Hutchison Networks (UK) Ltd	PAT	FOOTPATH AT JUNCTION OF BESSEMER CLOSE AND HADFIELD ROAD, LECKWITH	INSTALLATION OF 18M HIGH 'SLIM LINE' PHASE 8 H3G STREET POLE C/W WRAP AROUND CABINET AND 3NO. CABINETS WITH ANCILLARY WORKS	11/02/2022	No Prior Approval required	Other Consent Types
HEATH								

Application No.	<u>Date</u>	Applicant	<u>Type</u>	Address	<u>Proposal</u>	Decision Date:	Decision:	Statutory Class
22/00035/DCH	11/01/2022	Price	HSE	18 KYLE CRESCENT, HEATH, CARDIFF, CF14 1SW	DEMOLITION OF EXISTING GARAGE, CONSTRUCTION OF SINGLE STOREY SIDE AND REAR EXTENSION AND GARDEN ROOM IN REAR GARDEN	11/02/2022	Permission be granted	Householder
21/02955/DCH	21/12/2021	Holmes	HSE	99 KING GEORGE V DRIVE NORTH, HEATH, CARDIFF, CF14 4EH	DEMOLITION OF A SINGLE STOREY GARAGE AND THE ERECTION OF A SINGLE AND TWO STOREY SIDE EXTENSION WITH A DORMER ROOF CONVERSION AND ANCILLARY WORKS	10/02/2022	Permission be granted	Householder
21/02030/DCH	24/08/2021	Crowther	HSE	16 ST AUGUSTINE ROAD, HEATH, CARDIFF, CF14 4BE	REMOVAL OF EXISTING GARAGE AND CONSTRUCTION OF NEW TWO STOREY SIDE EXTENSION, SINGLE STOREY REAR EXTENSION AND LOFT CONVERSION WITH REAR DORMER WINDOW	11/02/2022	Permission be granted	Householder
LISVANE								
21/02770/DCH	26/11/2021	Griffiths	HSE	2 CHURCH CLOSE, LISVANE, CARDIFF, CF14 0SL	SINGLE STOREY EXTENSIONS TO FRONT AND REAR AND FIRST FLOOR SIDE EXTENSION	10/02/2022	Permission be granted	Householder
21/02917/MJR	15/12/2021	Redrow Homes (South Wales) Ltd	NMA	PHASE 1B(II) & PHASE 1C(I), CHURCHLANDS LAND NORTH AND EAST OF LISVANE, MAERDY LANE, LISVANE	AMENDMENT TO THE ACCESS AND PARKING LAYOUT TO PLOTS 147-161 - PREVIOUSLY APPROVED UNDER 19/02053/MJR	10/02/2022	Planning Permission be refused	Non Material Amendment
LLANDAFF								

Application No.	<u>Date</u>	<u>Applicant</u>	Type	Address	<u>Proposal</u>	Decision Date:	Decision:	Statutory Class
20/02060/MJR	14/10/2020	Taylor Wimpey Plc	DOC	BROADCASTING HOUSE, LLANTRISANT ROAD, LLANDAFF, CARDIFF, CF5 2YQ	DISCHARGE OF CONDITIONS 11 (ROADS AND FOOTPATHS), 13 (LOADING, UNLOADING, PARKING AREAS) AND 30 (ARBORICULTURAL METHOD STATEMENT AND TREE PROTECTION PLAN) OF 15/00799/MJR	07/02/2022	Full Discharge of Condition	Discharge of Conditions
21/01764/MJR	15/07/2021	Taylor Wimpey Plc	DOC	BBC WALES, BROADCASTING HOUSE, LLANTRISANT ROAD, LLANDAFF, CARDIFF, CF5 2YQ	DISCHARGE OF CONDITIONS 2 (EXISTING AND PROPOSED LEVELS), 3 (FOUL DRAINAGE SCHEME) AND 9 (LANDSCAPING SCHEME) OF 19/03240/MJR	10/02/2022	Full Discharge of Condition	Discharge of Conditions
LLANISHEN								
21/02956/MNR	22/12/2021	Reform Medical	FUL	UNIT 4, CLEEVE HOUSE, LAMBOURNE CRESCENT, LLANISHEN, CARDIFF, CF14 5GP	CHANGE OF USE OF VACANT GROUND FLOOR FROM CLASS B1 (BUSINESS OFFICES) TO CLASS D1 (CLINIC)	10/02/2022	Permission be granted	Minor - Other Principal Uses
PENTWYN								
22/00087/DCH	20/01/2022	Khalifa	NMH	21 WYNCLIFFE GARDENS, PENTWYN, CARDIFF, CF23 7FA	RETENTION OF PITCHED ROOF IN PLACE OF APPROVED APEX ROOF - PREVIOUSLY APPROVED UNDER 19/02408/DCH	08/02/2022	Permission be granted	Non Material Householder
PENYLAN								
21/01101/DCH	14/05/2021	Smith	HSE	19 TY GWYN GARDENS, TY-GWYN ROAD, PENYLAN, CARDIFF, CF23 5BF	GARAGE CONVERSION FOR ANCILLARY ACCOMMODATION WITH DORMER ROOF EXTENSIONS AND ASSOCIATED WORKS	10/02/2022	Permission be granted	Householder

Application No.	<u>Date</u>	<u>Applicant</u>	Туре	Address	Proposal	Decision Date:	Decision:	Statutory Class
20/02260/DCH	05/11/2020	MacEntee	HSE	14 BIRCHWOOD ROAD, PENYLAN, CARDIFF, CF23 5LJ	TWO STOREY EXTENSION TO FRONT ELEVATION AND FIRST FLOOR EXTENSION OVER EXISTING GROUND FLOOR EXTENSION	10/02/2022	Permission be granted	Householder
21/02892/DCH	29/12/2021	Hawkin	HSE	22 FFORDD CWELLYN, PENYLAN, CARDIFF, CF23 5NB	ALTERATIONS TO PORCH, SINGLE STOREY REAR EXTENSION AND ROOF CONVERSION AND RAISING OF RIDGE HEIGHT	08/02/2022	Planning Permission be refused	Householder
A/22/00003/MNR	07/02/2022	Five Guys JV Ltd	ADV	372A NEWPORT ROAD, PENYLAN, CARDIFF, CF23 9AE	NEW SIGNAGE	10/02/2022	Permission be granted	Advertisements
PLASNEWYDD								
22/00071/MJR	14/01/2022	J G Hale Construction Ltd.	NMA	FORMER BLUE DRAGON HOTEL, 179-185 NEWPORT ROAD, ROATH, CARDIFF, CF24 1AH	VARIATION OF CONDITION 2 (APPROVED PLANS) TO ALTER THE MATERIALS OF THE PROPOSED BALCONIES - PREVIOUSLY APPROVED UNDER 19/03022/MJR	10/02/2022	Permission be granted	Non Material Amendment
RADYR								
21/01784/MNR	27/07/2021	Mr and Mrs Parfitt	OUT	LAND AT LOWER BARN, RADYR FARM ROAD, RADYR, CARDIFF, CF15 8EL	ERECTION OF DETACHED RESIDENTIAL (USE CLASS C3) DWELLINGS, NEW ACCESS AND ASSOCIATED DEVELOPMENT	11/02/2022	Permission be granted	Minor - Dwellings (C3)
RHIWBINA								

Application No.	<u>Date</u>	Applicant	Туре	Address	Proposal	Decision Date:	Decision:	Statutory Class
21/02449/DCH	19/10/2021	Coughlan	HSE	3 AND 5 HEOL UCHAF, RHIWBINA, CARDIFF, CF14 6SP	CONVERSION OF GARAGE TO GARDEN ROOM AT 5 HEOL UCHAF WITH ASSOCIATED ALTERATIONS AND RAISING OF FLAT ROOF TO BOTH GARAGES AT NUMBER 3 AND 5 HEOL UCHAF	10/02/2022	Permission be granted	Householder
RIVERSIDE								
21/02288/MNR	28/09/2021	Compostela Itd	FUL	221 COWBRIDGE ROAD EAST, RIVERSIDE, CARDIFF, CF11 9AL	CREATION OF THREE STOREY BLOCK OF 6NO. FLATS AT REAR OF MAIN BUILDING	09/02/2022	Planning Permission be refused	Minor - Dwellings (C3)
21/01806/MJR	28/07/2021	Cardiff Council Housing Development Team	FUL	CANTON COMMUNITY HALL, LECKWITH ROAD, RIVERSIDE, CARDIFF, CF11 8HG	DEMOLITION OF EXISTING CANTON COMMUNITY CENTRE, CAR PARK AND MUGA; PROPOSED DEVELOPMENT OF COMMUNITY LIVING SCHEME COMPRISING OF 41 FLATS, COMMUNITY HALL, MULTI-USE GAMES AREAS, LANDSCAPING, SUSTAINABLE DRAINAGE, CYCLE AND CAR PARKING, IMPROVED SUSTAINABLE TRAVEL INFRASTRUCTURE AND ASSOCIATED WORKS	07/02/2022	Permission be granted	Major - Dwellings (C3)
RUMINET								
21/02735/DCH	23/11/2021	HOULAHAN & WRIGHT	HSE	10 SOUTH VIEW DRIVE, RUMNEY, CARDIFF, CF3 3LY	PROPOSED REAR PATIO WITH SCREEN	11/02/2022	Permission be granted	Householder
21/02991/MNR	04/01/2022	Evans	FUL	MOSS ROSE COTTAGE, 112 WENTLOOG ROAD, RUMNEY, CARDIFF, CF3 3EB	CHANGE OF USE FROM DWELLING HOUSE TO D1 (NON-RESIDENTIAL) DAY CENTRE	10/02/2022	Permission be granted	Minor - Other Principal Uses

Application No.	Date	<u>Applicant</u>	Туре	Address	<u>Proposal</u>	Decision Date:	Decision:	Statutory Class
22/00110/MNR	19/01/2022	Charles M Willie & Co (Shipping) Ltd	NMA	6 OCEAN WAY, SPLOTT, CARDIFF, CF24 5HF	OMISSION OF ORIGINALLY PROPOSED FULL THIRD FLOOR - PREVIOUSLY APPROVED UNDER 19/01281/MNR	08/02/2022	Permission be granted	Non Material Amendment
TROWBRIDGE								
21/02996/DCH	21/12/2021	CHAPMAN	NMH	9 FENVIOLET CLOSE, ST MELLONS, CARDIFF, CF3 0RB	COMPLETE PITCHED ROOFS TO SINGLE STOREY REAR EXTENSION - PREVIOUSLY APPROVED UNDER 20/02133/DCH	07/02/2022	Permission be granted	Non Material Householder
21/02910/DCH	10/12/2021	Watkins	HSE	2 SPENCER DAVID WAY, ST MELLONS, CARDIFF, CF3 0QB	SINGLE STOREY SIDE EXTENSION	11/02/2022	Permission be granted	Householder
WHITCHURCH/T	ONGWYNLAIS	S						
21/02866/DCH	10/12/2021	WOODROW	HSE	12 COURT ROAD, WHITCHURCH, CARDIFF, CF14 1HN	SINGLE STOREY REAR AND SIDE EXTENSION AND NEW PORCH AND STORE TO FRONT	11/02/2022	Permission be granted	Householder
21/02914/DCH	17/12/2021	Lewis	HSE	24 HEOL BOOKER, WHITCHURCH, CARDIFF, CF14 2DG	SINGLE STOREY REAR EXTENSION AND ASSOCIATED ALTERATIONS	11/02/2022	Permission be granted	Householder
21/02764/MNR	26/11/2021	Rhiwbina Dental	FUL	RHIWBINA DENTAL THE PINES, HEOL-Y-FORLAN, WHITCHURCH, CARDIFF, CF14 1AX	CONSTRUCTION OF A SMALL, TIMBER BUILT, SINGLE STOREY GARDEN ROOM	07/02/2022	Permission be granted	Minor - Other Principal Uses
21/02980/DCH	04/01/2022	Milburn	HSE	3 PLAS TREODA, WHITCHURCH, CARDIFF, CF14 1PT	REAR ELEVATION SINGLE STOREY EXTENSION. LOFT CONVERSION WITH REAR ELEVATION DORMER	11/02/2022	Permission be granted	Householder

Application No.

Date

Applicant

Type

<u>Address</u>

Proposal

Decision Date:

Decision:

Statutory Class

	Cardif	Council : Stra	ategic Pla	anning And Environmer	nt : Development Co	ntrol		
		Applications	s Decided	between 14/02/2022 and 18/0	2/2022			
Application No.	<u>Date</u>	<u>Applicant</u>	Туре	<u>Address</u>	<u>Proposal</u>	Decision Date:	Decision:	Statutory Class
ADAMSDOWN								
22/00023/MNR	07/01/2022	Ministry of Justice	CLD	WORKSHOP 10, H M PRISO KNOX ROAD, ADAMSDOWN CARDIFF, CF24 0UG	-	F	Permission be granted	Other Consent Types
CANTON								
21/03028/DCH	06/01/2022	Bolwell	CLD	54 BROAD STREET, CANTO CARDIFF, CF11 8BZ	NREMOVAL OF EXISTING CONSERVATORY TO BE REPLACED BY REAR SINGLE STOREY EXTENSION AND MINOR ALTERATIONS TO EXISTING SIDE EXTENSION	18/02/2022	Permission be granted	Other Consent Types
21/02444/DCH	01/12/2021	Woolway	HSE	55 ROMILLY ROAD WEST, CANTON, CARDIFF, CF5 1F	REAR DORMER ROOF U EXTENSION	18/02/2022	Permission be granted	Householder
20/00222/MNR	30/01/2020	Mr Gong Cen	FUL	380 COWBRIDGE ROAD EAST, CANTON, CARDIFF, CF5 1JJ	CHANGE OF USE FROM SHOP/SALES AREA/STORAGE TO A 2 BEDROOM FLAT INCLUDING ALTERATIONS TO SHOP FRONT, BICYCLE STORAGE AND BIN STORAGE TO REAR OF PROPERTY	16/02/2022	Permission be granted	Minor - Dwellings (C3)

CATHAYS

Application No.	<u>Date</u>	<u>Applicant</u>	<u>Type</u>	Address	<u>Proposal</u>	Decision Date:	Decision:	Statutory Class
22/00078/MNR	19/01/2022	JD Wetherspoon	NMA	83-84 AND THE PRINCE OF WALES, 82 ST MARY STREE CITY CENTRE, CARDIFF, CF10 1FA		16/02/2022	Permission be granted	Non Material Amendment
21/02949/MNR	21/12/2021	Thompson	FUL	CARDIFF CASTLE AND ROMAN FORT, CASTLE STREET, CITY CENTRE, CARDIFF, CF10 3RB	RELOCATION OF THE PIERHEAD CLOCK (ALSO KNOWN AS THE BUTE DOCKS CLOCK) AND PROTECTIVE GLASS ENCLOSURE FROM ST. MARY'S STREET TO THE CASTLE GROUNDS	15/02/2022	Permission be granted	General Regulations
21/02698/DCH	07/01/2022	Nawaz	HSE	139C CATHAYS TERRACE, CATHAYS, CARDIFF, CF24 4HU	RETENTION OF GROUND FLOOR REAR EXTENSION ALTERATIONS TO REAR FIRST FLOOR BAY WINDOW AND CONSTRUCTION OF REAF DORMER EXTENSION	I,	Permission be granted	Householder
21/02175/MNR	14/09/2021	Old Capital Management	OUT	LAND ADJACENT TO 120 GELLIGAER STREET, CATHAYS, CARDIFF, CF24 4LB	NEW END-OF-TERRACE DWELLING (USE CLASS C3)	18/02/2022	Permission be granted	Minor - Dwellings (C3)
CREIGAU/ST F	AGANS							
22/00051/DCH	20/01/2022	Morgan Ellis	HSE	65 PARC-Y-FELIN, CREIGIAU CARDIFF, CF15 9PA	I, SIDE AND REAR SINGLE STOREY EXTENSION	18/02/2022	Permission be granted	Householder
CYNCOED								
22/00097/DCH	19/01/2022	Austin	HSE	39 RHYD Y PENAU ROAD, CYNCOED, CARDIFF, CF23 6PX		18/02/2022	Permission be granted	Householder
FAIRWATER								

Application No.	<u>Date</u>	<u>Applicant</u>	<u>Type</u>	Address	<u>Proposal</u>	Decision Date:	Decision:	Statutory Class
21/03020/DCH	23/12/2021	Ismail	HSE	39 LLANBEDR ROAD, FAIRWATER, CARDIFF, CF5 3BU	REAR SINGLE STOREY EXTENSION	18/02/2022	Permission be granted	Householder
21/02655/DCH	11/11/2021	CLEMENTS	HSE	33 BWLCH ROAD, FAIRWATER, CARDIFF, CF5 3BX	SINGLE STOREY REAR EXTENSION AND EXTENSION OF RAISED PATIO WITH SCREEN	18/02/2022	Permission be granted	Householder
21/02660/MNR	11/11/2021	FORDHAM	DOC	LAND ADJACENT TO LAURE COURT, FAIRWATER	LDISCHARGE OF CONDITIONS 3 (DETAILS OF PROPOSED CAR PARKING SPACES, MEANS OF ENCLOSURE, ACCESS AND VISION SPLAYS) AND 7 (DETAILS OF SOFT LANDSCAPING) OF 21/00280/MNR	6	Full Discharge of Condition	Discharge of Conditions
21/02598/MNR	03/11/2021	First Choice Housing Association Ltd	FUL	PENTARGAN, 4 WATERHALL ROAD, FAIRWATER, CARDIF CF5 3LL			Permission be granted	Minor - Dwellings (C3)
21/02727/DCH	22/11/2021	Goodman	HSE	3 CAMELLIA COURT, FAIRWATER, CARDIFF, CF5 3LW	DEMOLITION OF EXISTING GARAGE, CONSTRUCTION OF DOUBLE STOREY SIDE EXTENSION, SINGLE STOREY REAR EXTENSION WITH BALCONY TO FIRST FLOOR WITH ALTERATIONS	Ν	Permission be granted	Householder
GABALFA								
21/02435/MNR	22/10/2021	Dimodica	FUL	2 PEN Y BRYN WAY, GABALF CARDIFF, CF14 3LE	ACHANGE OF USE OF DWELLING HOUSE INTO C4 HOUSE OF MULTIPLE OCCUPATION	17/02/2022	Permission be granted	Minor - Dwellings (C3)

GRANGETOWN					<u>Proposal</u>	Decision Date:	Decision:	Statutory Class
	l							
21/02994/DCH	04/01/2022	Bery	CLD		HIP TO GABLE AND REAR DORMER ROOF EXTENSION	18/02/2022	Permission be granted	Other Consent Types
HEATH								
21/01290/DCH	18/06/2021	Robinson	HSE	3 KYLE CRESCENT, WHITCHURCH, CARDIFF, CF14 1ST	SIDE AND REAR DOUBLE STOREY EXTENSION AND PART SINGLE STOREY REAR EXTENSION		Permission be granted	Householder
21/02656/DCH	11/01/2022	Loock	CLD	168 CAERPHILLY ROAD, BIRCHGROVE, CARDIFF, CF14 4QH	SINGLE STOREY REAR EXTENSION, REAR DORMER ROOF EXTENSION AND ASSOCIATED ALTERATIONS	18/02/2022	Permission be granted	Other Consent Types
21/02916/DCH	16/12/2021	Mussell	HSE	12 HEATH PARK CRESCENT, HEATH, CARDIFF, CF14 3RL		17/02/2022	Permission be granted	Householder
22/00036/MNR	11/01/2022	Awad	DOC	71 CAERPHILLY ROAD, BIRCHGROVE, CARDIFF, CF14 4AE	DISCHARGE OF CONDITION 7 (SCHEME OF SOUND INSULATION WORKS) OF 21/02625/MNR	17/02/2022	Full Discharge of Condition	Discharge of Conditions
21/03024/DCH	05/01/2022	Greenway	HSE	38 NORTON AVENUE, BIRCHGROVE, CARDIFF, CF14 4AJ	SINGLE STOREY REAR EXTENSION	17/02/2022	Permission be granted	Householder
LLANDAFF NO	RTH							
21/01883/DCH	30/07/2021	POOLE	HSE	3 HAWTHORN ROAD WEST, LLANDAFF NORTH, CARDIFF CF14 2FL		17/02/2022	Permission be granted	Householder

Application No.	<u>Date</u>	<u>Applicant</u>	<u>Type</u>	Address	<u>Proposal</u>	Decision Date:	Decision:	Statutory Class
21/02295/DCH	23/09/2021	French	HSE	217 GABALFA AVENUE, LLANDAFF NORTH, CARDIFF CF14 2HU	SINGLE STOREY WRAP AROUND EXTENSION	16/02/2022	Permission be granted	Householder
LLANISHEN								
21/02551/DCH	29/10/2021	Russell	HSE	59 THORNHILL ROAD, RHIWBINA, CARDIFF, CF14 6PE	SINGLE STOREY EXTENSION TO REAR & DEMOLISH GARAGE	17/02/2022	Permission be granted	Householder
21/02810/DCH	01/12/2021	Noneley	HSE	28 HEATHBROOK, LLANISHEN, CARDIFF, CF14 5FA		17/02/2022	Permission be granted	Householder
SC/21/00017/MJ	IR16/12/2021	Asbri Planning Limited	SCR	FORMER OFFICE BUILDINGS TY GLAS ROAD, LLANISHEN CARDIFF, CF14 5FQ		18/02/2022	Response Sent	Other Consent Types
21/02990/DCH	30/12/2021	COLLABX LIMITED	HSE	BRYNTEG, 2 THE CLOSE, LLANISHEN, CARDIFF, CF14 5NG	SIDE EXTENSION AND EXTENSION TO ROOF INCLUDING DORMER ROOF AND GABLE END EXTENSIONS	18/02/2022	Planning Permission be refused	Householder
22/00123/DCH	21/01/2022	Jones	HSE	16 BRIARMEADOW DRIVE, THORNHILL, CARDIFF, CF14 9FB	FIRST FLOOR FRONT EXTENSION AND GROUND FLOOR REAR EXTENSION		Permission be granted	Householder
LLANRUMNEY								
21/02183/MJR	14/09/2021	MALIK	FUL	16-20 COUNTISBURY AVENUE, LLANRUMNEY, CARDIFF, CF3 5SJ	CONVERSION OF UPPER FLOORS TO FORM 15NO. FLATS WITH REAR AND SECOND FLOOR EXTENSIONS	16/02/2022	Planning Permission be refused	Major - Dwellings (C3)
PENTYRCH								
21/01390/DCH	11/06/2021	Atkins	HSE	MAES Y GARREG, PARC ST CATWG, PENTYRCH, CARDIFF, CF15 9LJ	SINGLE AND TWO STORE REAR EXTENSION	זא/02/2022	Planning Permission be refused	Householder
PENYLAN								

Application No.	<u>Date</u>	<u>Applicant</u>	<u>Type</u>	Address	<u>Proposal</u>	Decision Date:	Decision:	Statutory Class
21/02809/DCH	02/12/2021	Wilson	HSE	55 EARL'S COURT ROAD, PENYLAN, CARDIFF, CF23 9DE	CONSTRUCTION OF A SINGLE STORY GARDEN ROOM	14/02/2022	Withdrawn by Applicant	Householder
21/03021/DCH	23/12/2021	Henderson	HSE	38 HAMPTON COURT ROAD PENYLAN, CARDIFF, CF23 9DH	, SINGLE STOREY SIDE EXTENSION	18/02/2022	Permission be granted	Householder
PONTPRENNA	U/OLD ST M	ELLONS						
21/03009/MNR	06/01/2022	Parks	NMA	BRODAWEL, DRUIDSTONE ROAD, OLD ST MELLONS, CARDIFF, CF3 6XD	ALTERATIONS TO EXTERNAL FINISHES FROM RENDER TO STON - PREVIOUSLY APPROVED UNDER 19/02075/MNR		Permission be granted	Non Material Amendment
RADYR								
21/02622/DCH	10/11/2021	COLES	HSE	43 PENTWYN, RADYR, CARDIFF, CF15 8RE	PROPOSED GROUND FLOOR EXTENSIONS, PROPOSED OVERALL FIRST FLOOR EXTENSION NEW ROOF WITH DORMER EXTENSIONS AND PROPOSED CROSSOVER	17/02/2022 N	Planning Permission be refused	Householder

Application No.	<u>Date</u>	<u>Applicant</u>	<u>Type</u>	Address	<u>Proposal</u>	Decision Date:	Decision:	Statutory Class
20/00309/MJR	10/02/2020	Redrow Homes (South Wales); St Fagans No1&2 Trust and St Fagans No 3 Trust	DOC	PARCEL 2B AND PART OF PARCEL 2A OF PHASE 1, LAND WEST OF CLOS PARC RADYR AND NORTH OF LLANTRISANT ROAD, CARDIFF	CONDITIONS 50	1	Full Discharge of Condition	Discharge of Conditions
21/00852/MNR	09/04/2021	Taylor	DOC	GELYNIS FARM, TY-NANT ROAD, MORGANSTOWN, CARDIFF, CF15 8LB	DISCHARGE OF CONDITIONS 2 (SURFACE WATER) AND 4 (SOFT LANDSCAPING) OF 20/01138/MNR ;	17/02/2022	Full Discharge of Condition	Discharge of Conditions
19/03279/MJR	19/12/2019	Redrow Homes (South Wales); St Fagans No1&2 Trust and St Fagans No 3 Trust	RES	PARCEL 2B AND PART OF PARCEL 2A OF PHASE 1, LAND WEST OF CLOS PARC RADYR AND NORTH OF LLANTRISANT ROAD, CARDIFF	APPLICATION FOR THE APPROVAL OF RESERVED MATTERS (APPEARANCE, SCALE, LAYOUT, LANDSCAPING AND NON-STRATEGIC ACCESS FOR THE DEVELOPMENT OF 167 DWELLINGS, FORMING PARCEL 2B AND PART OF PARCEL 2B AND PART OF PARCEL 2A OF PHASE 1 PURSUANT TO OUTLINE PLANNING PERMISSION 14/02733/MJR),),	Permission be granted	Major - Dwellings (C3)

Application No.	<u>Date</u>	<u>Applicant</u>	Туре	Address	<u>Proposal</u>	Decision Date:	Decision:	Statutory Class
21/02710/DCH	18/11/2021	Spiteri	HSE	21 CLOS Y GWYDDFID, MORGANSTOWN, CARDIFF, CF15 8EX	SINGLE STOREY SIDE GARAGE EXTENSION, HIF TO GABLE ROOF EXTENSION AND DORMERS TO FRONT ANI REAR		Planning Permission be refused	Householder
RHIWBINA								
21/02349/DCH	26/11/2021	Moseley	HSE	11 Y GROES, RHIWBINA, CARDIFF, CF14 6DX	REPLACEMENT OF WINDOWS AND BACK DOOR IN ORIGINAL STYLI	17/02/2022 E	Permission be granted	Householder
LBC/21/00027/D	C26/11/2021	Moseley	LBC	11 Y GROES, RHIWBINA, CARDIFF, CF14 6DX	REPLACEMENT WINDOW AND BACK DOOR IN ORIGINAL STYLE	S17/02/2022	Permission be granted	Listed Buildings
21/02522/DCH	28/10/2021	Davies	HSE	7A HEOL-Y-FELIN, RHIWBINA CARDIFF, CF14 6NB	A SINGLE STOREY FRONT/SIDE EXISTING, PARTIAL REMOVAL OF EXISTING HIPPED ROOF AND INSERTION OF NEW GABLE ROOF	18/02/2022	Permission be granted	Householder
21/02401/MNR	12/10/2021	Proctor	FUL	2 GERNANT, RHIWBINA, CARDIFF, CF14 6NA	PROPOSED FULL PLANNING APPLICATION FOR DEMOLITION AND REPLACEMENT OF EXISTING DWELLING	17/02/2022	Permission be granted	Minor - Dwellings (C3)
RIVERSIDE								
21/02547/DCH	01/11/2021	Clarke	HSE	36 CONWAY ROAD, PONTCANNA, CARDIFF, CF1 9NU	DEMOLITION OF EXISTING 1SINGLE STOREY REAR EXTENSION AND CONSTRUCTION OF NEW SINGLE STOREY EXTENSION TO SIDE AND REAR OF EXISTING TWO STOREY ANNEXE	,	Permission be granted	Householder

Application No.	<u>Date</u>	<u>Applicant</u>	<u>Type</u>	Address	<u>Proposal</u>	Decision Date:	Decision:	Statutory Class
21/02989/DCH	04/01/2022	Brice	HSE	80 HAMILTON STREET, PONTCANNA, CARDIFF, CF1 9BQ	ALTERATIONS TO REAR 11GROUND FLOOR EXTENSION INCLUDING CREATION OF ROOF PROJECTION/CANOPY, REAR DORMER ROOF EXTENSION, JULIETTE BALCONY TO FIRST FLOOR FRONT ELEVATION, CLADDING TO REAR AND EXTENSION AND ALTERATIONS TO EXISTING GARAGE	17/02/2022 C	Planning Permission be refused	Householder
RUMNEY								
22/00151/DCH	26/01/2022	Barrett	NMH	76 LLANDUDNO ROAD, RUMNEY, CARDIFF, CF3 3P0	THE REAR GROUND GFLOOR EXTENSION IS TO HAVE A LANTERN LIGHT I SET ON THE FLAT ROOF RATHER THAN A PITCHEE ROOF WITH ROOF LIGHTS PREVIOUSLY APPROVED UNDER 21/02034/DCH	Ν	Permission be granted	Non Material Householder
SPLOTT								
21/02672/DCH	16/11/2021	Stewart	HSE	106 RAILWAY STREET, SPLOTT, CARDIFF, CF24 2N	SINGLE STOREY REAR FEXTENSION AND ALTERATIONS TO REAR ROOF OF EXISTING FIRS FLOOR EXTENSION	16/02/2022 T	Planning Permission be refused	Householder
SC/21/00016/MJ	R08/12/2021	Welsh Water	SCR	CARDIFF WASTE WATER TREATMENT WORKS, TIDE FIELDS ROAD, EAST MOORS CARDIFF, CF24 2RX		18/02/2022	Response Sent	Other Consent Types

Application No.	<u>Date</u>	<u>Applicant</u>	<u>Type</u>	Address	<u>Proposal</u>	Decision Date:	Decision:	Statutory Class
PRAP/22/00001/N	/₩2/01/2022	MBNL (EE (UK) Ltd and H3G (UK) Ltd)	PAT	GRASS VERGE ADJACENT T OCEAN WAY AND NETTLEFOLD ROAD, SPLOTT. CARDIFF	CINSTALLATION OF A 20M HIGH MONOPOLE, ELECTRONIC COMMUNICATIONS MAST TO SUPPORT 12 NO. APERTURES AND 2 NO. DISHES WITH WRAP AROUND CABINET AT BASE. ADDITIONALLY, 9NO. RADIO EQUIPMENT CABINETS TO BE INSTALLED IN TWO BLOCKS AT THE BASE OF THE MAST		No Prior Approval required	Other Consent Types

WHITCHURCH/TONGWYNLAIS

22/00059/MNR	14/01/2022	Whitchurch High	FUL	WHITCHURCH HIGH UPPER	TWO STOREY EXTENSION	18/02/2022	Permission be	Minor - Other
		School		SCHOOL, PENLLINE ROAD, WHITCHURCH, CARDIFF, CF14 2XJ	TO THE EXISTING NORTH BLOCK AND CONSTRUCTION OF OPEN SHELTER		granted	Principal Uses
22/00113/MNR	21/01/2022	GBE (Malben) Ltd	DOC	CARDIFF LABORATORIES, FOREST FARM ROAD, WHITCHURCH, CARDIFF, CF14 7YT	DISCHARGE OF CONDITION 4 (CYCLE STANDS) OF 18/01718/MNR	18/02/2022	Full Discharge of Condition	Discharge of Conditions
21/02920/MNR	13/12/2021	Roberts	FUL	53 THE PHILOG, WHITCHURCH, CARDIFF, CF14 1DZ	GROUND AND FIRST FLOOR EXTENSIONS AND ALTERATIONS, CONVERTING UPPER FLOORS TO APARTMENT AND ATTIC CONVERSION WITH REAR DORMER	18/02/2022	Permission be granted	Minor - Dwellings (C3)
21/02751/DCH	23/11/2021	Hammond	HSE	32 QUEEN STREET, TONGWYNLAIS, CARDIFF, CF15 7NN	DEMOLITION OF EXISTING REAR GARAGE AND ERECTION OF A SINGLE STOREY REAR EXTENSION	318/02/2022	Permission be granted	Householder