

CHELSEA, MICHIGAN, THURSDAY, MARCH 3, 1955

EIGHTY-FOURTH YEAR-No. 34

Winner of

General Excellence Award

Mich. Press Association

1951 - 1958

TB Testing of County Cattle To Start Soon Step Undertaken To Certify County As Disease Free

Tuberculin testing of cattle for re-accrediting Washtenaw county as a modified tuberculosis free area, will soon begin under the co-operating program of the Michi-gan and U. S. Departments of Ag-riculture in the drive to eradicate animal tuberculosis.

All of the cattle in the following townships must be tested: Syling townships inder of the state. Sylvan, Lima, Freedom, Sharon, Lyn-don, Manchester, Bridgewater, Dex-ter, Scio and Webster. Records of the last test show 18,598 cattle tested with 87 reactors, for 0.48 per cent infection which is just under he requirements for re-accredita-

The infection must not exceed one-half of one per cent in order for the county to qualify for reaccreditation as a modified tuberis free area. One half of each county is tuberculin tested every

hree years to meet these requirements. Latest estimate gives Washtenaw county a cattle population of 38,000, making it one of Michigan's large dairy counties.

By 100 Women Whenever reactors to the tuberculin test are found, they are appraised on the farm and must be shipped direct to a federal estab-

ment for slaughter. Approved of Michigan, was the speaker at cording to police records. ray Packing Co., Plainwell. A perwomen of the community. nit is required to ship tuberculosis infected cattle interstate and then only to a federal inspected slaughstockyards.

Michigan dairymen and stockmen which many people enthusiastic- reportedly the one making the left thousands of dollars. Under cer- ally celebrate and then forget for turn tain conditions it is transmissable the remainder of the year, he

Tuberculin testing in Washtenaw into the same category. county will be under the direct Emphasizing the fact of brothersupervision of Dr. George L. hood of all mankind under God, he

Saturday **Crash Fatal to**

Jackson Man Jured and another Jackson man and an Ann Arbor man less seriously injured in a crash involving a west-bound truck, a west-bound car and an east-bound car on US-2, one-quarter mile west of M-92, it 11:20 p.m. Saturday, according

to police records. Oliver Parker, 24, was the Jack-son man fatally injured. He died at 5 a.m. in Foote hospital, Jack-

The two injured men, also taken Foote hospital, are William forris of Jackson, who suffered left shoulder injuries, and Marvin Love, of Ann Arbor, who sustained chest and head bruises.

Love, driver of the west-bound car, was later released from the hospital but detained for furtherquestioning \about the mishap. According to sheriff's deputies

day, Feb. 24, and has accepted a position in the office of Dr. reports, Love's car was in the Gerald V. Barrow, an Ann Arcenter lane, passing a truck driven by Cecil Boyd of Peoria, Ill. It bor orthodonist. Miss Baldwin's parents, Mr. and Mrs. Russell was theorized that his car first collided with the rear fender of the -Baldwin, attended the gradua-

Williams of Munith, and ther World Prayer Day it the rear of the truck he had been attempting to pass. Service Attended Norris and Parker were pas

lengers in Love's car. At 12 p.m. the same night, a car driven by Norman Phelps ran off-the-road and struck a-tree on Raja T. Nasr of Lebanon, a Werkner road, one mile north of graduate student at the University M-92. Phelps was not injured, ac-

establishments in Michigan for re- the World Day of Prayer service In another accident, which ceiving tuberculosis infected cattle held in St. Paul's Evangelical and curred shortly after midnight Friare the Detroit Stockyards, Woolin Reformed church Friday afternoon day at Grant and-Middle street, no acking Co., Flint, and the Mur- and attended by approximately 100 one was injured and the two cars involved were driven away under

Majoring in English, he expects their own power. to receive his degree in June and Drivers of the cars which col will return to Lebanon to teach in lided as one was making a left tering plant or federal inspected the school he formerly attended. turn from Middle street, were Paul stockyards. Bovine tuberculosis has cost such as Christmas and Easter John Rudd, Jr. The Rudd car was

to man, It can also be spread to suggested that the World Day of Quotas Listed

Red Cross

RETIREMENT TIME-George Hafner, right foreground, is shown receiving the hearty congratulations of his foreman, Norman Perkins, it a brief ceremony Monday, which was his last rbing day of a 38-year span with Federal Screw Work Booker, executive vice-president, left, presented him with a watch, suitably inscribed for the occasion, Olie Johnson, plant superintendent, center, and Lawton Steger, vice-president, at right, were also. present at the ceremony in Booker's office.

George Hafner Completes 38 Years At Screw Works Of Council-Manager Govt. George Hafner

ondary operation department in

Fellow employees

from the group

George Hafner, who had been Dr. Arthur W. Bromage of the an employee of Federal Screw political science department at the have to be done. Under the present Works for 88 years, was retired. University of Michigan, speaking form of government in Chelsea effective March 1, under the com- at a public meeting held in the this is an impossibility.

pany's pension plan. Chelsea High school gymnasium Dr. Bromage recommended that During the afternoon of his last Monday evening on the subject of the community definitely consider full day of work at the plant, Mon-city form of government, empha-a council-manager city type of At St. Barnabas of Stuart R. Booker, executive that he is not a member of any are laymen, and in most cases do rice-president of Federal Screw group attempting to develop any not have the technical background Following the first Lenten serv- of 38-32 Works, who, on behalf of the com- type of government; and that he to cope with the highly-involved ice held Ash Wednesday at St. Final standings in the Huron-pany, presented him with a watch. was here in an advisory capacity problems of a growing commun- Barnabas Mission, additional serv- League, in which Chelsea shares Engraved on the back of the only.

pany, presented nim with a watch, was more an only. Engraved on the back of the only. watch is the inscription: "In Rec-ognition of 38 Years of Loyal was made possible by the co-operation of the University of which come to bear on these prob-ion and prayer ser

Also in the office for the brief Michigan Extension Service and lems and do a more effective job.", sion at 7:30 this evening with presentation ceremony were Nor- the collective efforts of the service As to the advisability of setting. Rev. Milton Austin of St. Paul's man Perkins, foreman of the sec- clubs of the community who have boundaries for a city, he pointed Episcopal church, of Jackson, ofthe sec-

12 Pages This Weck

SUBSCRIPTION \$2.50 PER YEAR

Play St. Thomas

NEW PHONE NUMBER

for CHELSEA STANDARD

GR 5-3581

Bulldogs Share in Huron League Title With Dundee, Saline

Area Farmers Will Be Guests of Kiwanis Club

Special Lenten

Remaining services are planned

13, 4:30 p.m., confirmation service

Tonight in First **Tournament Game** Chelsea's Bulldogs won Friday's basketball game, walloping U. High, 75-58, on the local floor in John M. Horton of Ann Arbor, introduced at Monday's Kiwanis club meeting by Jack Merkel,

club meeting by Jack Merkel, a game that gave all Chelsea showed slides to illustrate a talk players a chance to leave the bench and participate in the final he gave on the subject of an inquarter. ternational correspondence school Chelsea rolled to a 15-point lead

at Scranton, Pa. by the first half of the second During the business session at the meeting, Anton Nielsen an- quarter and midway of the third nounced that plans are being com- quarter had a lead of 25 points, pleted for the annual Farmers' giving Coach Ray Glasser the Night program when farmers of cue for giving all his players a the community are invited as chance to get into-the game.

This was the last home game for guests of Kiwanis members. The annual event is scheduled for next six Chelsea seniors, Bruce Hoff-Monday evening, March 7. Guests at Monday's meeting in- U. High, Bob White who accounted cluded Harold Coolman, a past Ki- for 18 points in the game, and wants lieutehant-governor, of Anr Arbor Eastern Kiwanis club, Wil- his credit, high point men for liam Storey, and two Chelsea High Chelsea, and Phil Bareis, Bud school seniors, Gary Packard and Ringe and Tom Eisele. Richard Ringe. The team is playing Ann Arbor

It was announced that Pinck- St. Thomas at Ypsilanti High ney's Charter Night program will school at 7 o'clock tonight in the take place March 15; also, that Class C district tournament games. Russell McLaughlin, Dr. P. E. St. Thomas won from U. High in a Sharrard, Don Alber, George Doe game played Tuesday evening. and Paul F. Niehaus were planning . If Chelsea wins tonight the to attend the Pinckney club's championship game at 7:30 Satur-meeting Tuesday evening. day night is next on the schedule.

Opponents-Saturday will be the winners of tonight's game between Roosevelt and Lincoln, the latter having eliminated Dexter in Tues-Services Scheduled day's game

Friday's U. High game here saw <u>Chelsea</u> make a clean sweep when the local reserves won by a score

.833

.500

167

- 10

This is the second consecutive

shared first-place position in the

league, Dundee having won or

shared first place six times while

Chelsea has been in the spot

Township Elections

final date to register for the town-

Next Monday, March 7, is the

three times and Saline twice.

Monday Is Last

Einal standings in the Huron dee, are listed as follows: These include a Holy Commun-

Chelsea

Dundee

Flat Rock

Ypsi. Roosevelt 3

Lincoln Cons.

vear Chalses and

whitehead of Lansing, district ver-erinarian for the Michigan Depart-ment of Agriculture. Testing will the day of prayer and dedication the day of prayer and worldly Solicitation whenever his services are avail- goods to promote this brotherhood and alleviate the suffering and

misery prevalent in many countries Even though tuberculosis infection in cattle has been reduced of the world.

Friday's service was through continued testing in the past, this disease can re-establish by St. Paul's and the Methodist tself under) favorable conditions, and Congregational churches, with unteer workers to the various seewomen of the three churches par-The veterinarians solicit the coperation-of-the-herd-owner in the ticipating-in-the-program. Leaders included Mrs. Lewis testing of their cattle that-tuber-

culosis may more successfully be Bernath, Mrs. Lowell Davisson and

Mist Hampers Fox Hunters

in the audience. Mrs. Carl Mayer was the or- ness and industry, but the Red ganist and ushers included Mrs. proximately 70 hunters were Mrs. Lorenz Went the field Sunday for the fox An offering of \$56 received at paign.

SANDRA S. BALDWIN

Sandra S. Baldwin, above, re-

ceived her diploma as a regis-tered dental nurse at Elkhart

University, Elkhart, Ind., Thurs-

hunt sponsored by Chelsea Rod the service will be used, together and Gun-club, Sportsman's club of with offerings from similar serv-Detroit, Tri-County Sportsman's ices throughout the country, for by Mayor-Carl J. Scheffler of club. of Ann Arbor, and Jackson the home and foreign mission proj- Ypsilanti, with Mrs. Jessie Coller club. of Ann Arbor, and Jackson the home and foreign mission proj-Outdoor club ects of United Church Women, Na- of Ann Arbor, as assistant county To Chelsen Rod and Gun club's tional Council of Churches of chairman.

president, Calvin Summers, went Christ in the United States the honor of shooting the one fox America.

Lindauer.

2 Driver Training

Finish-Carpentry

Total 15 classes

Community Chorus

Sowing

The one "casualty" of the day hall following the service, with elsea man, Conservation Officer Kinde pouring. as he was crossing a creek in the tea included Mrs. William H. Seitz,

ing and was able to rejoin the and Mrs. Alfred Lindauer. party in a short time.

coping the foxes in their dens, Mohrlock, Mrs. John Fischer, Mrs. out the area.

Three sections were hunted he Sharon area and one in the the day's activities were concluded at the home of the latter's mother, Willow Village, \$200; and the at Lyndon Town Hall where mulli- Mrs. M. J. Baxter. at Lyndon Town Hall where mulli- Mrs. M. J. Baxter.

ran stew was prepared and served at 4:30 p.m. by Mr. and Mrs. Or-son Beeman and Mr. and Mrs. 213 Adults Have Enrolled

At the day was greatly was greatly with the fact In Series of Evening Classes that the day was greatly enjoyed men from the sponsoring As of Feb. 26 there were a total groups and the area farmers who f-11-adult classes in operation at incil_them next year and it was decided to classes have been completed to of Education for having the fore-Another hunt is planned for Chelsea High school and four hold the event soon after the first date.

of the year since hunting condi- No. tions would be more favorable then. Classes BREAKS HIP IN FALL

Paul Pierce is a patient at Foote 2 Wood refinishing and spital, Jackson, where he was carpentry taken on Wednesday of last week 2 Typing when he broke his left hip in a 2 Cake Decorating fall while at work at the Fink- 1 Soils beiner Lumber company. China Painting

Mr. and Mrs. Floyd Rowe were Geology Sunday dinner guests of Mr. and Mrs. Milton Barber of Waterloo.

unty lands to be offered for sale on May 8, 1955 for dolln-

NOTICE This issue of The Standard list of Washtenaw

quent taxes.

Mrs. John Fischer, Chelsea chair president. man for the annual Red Cross residential solicitation, assisted by

hour. Mrs. Stephen Slane, is proceeding with arrangements to assign vol-

as soon as possible. Bernath, Mrs. Lowell Davisson and The Chelsea quota for the resi-Mrs. Charles Cameron, with Mrs. dential canvass was announced Mr. and Mrs. Francis Hafner and the problems of a community, it Robert Harris, Mrs. Bert McChain, last-week to-be-\$600.

Mrs. Harry Litteral and Mrs. John __ The Chelsea _Community Chest Kilmer reading from their places contributed \$1,000 to the Red Cross. designated as coming from busi-

Cross, in accepting it, reserved Burghardt, Mrs. Howard the privilege to conduct its annual spring residential canvass here in conjunction with the national cam-

The county drive, which will extend_through_March_is_headed

and out-county-canipaign is Wilthat was bagged during the day. Tea was served in the church liam G. Hayes of Ann Arbor.

among the hunters was also a Mrs. Thomas Toy and Mrs. S. D. goal of \$69,780 for the 1955 cam-Chelsea man Conservation Officer. Kinde nouring. Den Boyer, who fell into the water The committee in charge of the be \$43,380 and Ypsilanti's \$14,000. The quota for Chelsea, given as

area. Luckily, he always carries Mrs. Thomas Bust, Mrs. Harold \$1,600, includes the \$600 to be with him an extra change of cloth- Widmayer, Mrs. Robert Schroen raised in the residential canvass teams to receive a silver rating Arrangements for the service sea Community Chest. Thus the Tuesday afternoon at Parma

Rain which fell throughout the were made by Mrs. Lewis Bernath, drive here is considered threehight was believed responsible for Mrs. Otto Hinderer, Mrs. Walter quarters completed. Quotas for other communities

First Present

17

151

218 adults

High School Principal John Grif- ard."

Classes Classes

16

many dens being sighted through- William Blaess and Mrs. Oscar have been announced as follows: Dexter. \$1.000: Manchester. \$1,100:

Mr. and Mrs. Wayne Wişeman Ann Arbor, \$275; Pittsfield Vilvicinity of Sugar Loaf Lake and of Detroit, spent the week-end here lage, \$375; Whitmore Lake, \$300;

of • Education.

this is a first-year program.

Chairman in charge of townships Parliamentary **Procedure** Team The county chapter has set a

The Chelsea FFA parliamentary and the \$1,000 given by the Chel- at the Regional FFA contest hek

Jonesville and Springport teams are the others who won silver ratings Winner of the contest, with a

gold rating, was the Blissfield team which is now eligible to compete in the state contest. This is the sixth time Chelsea

teams have gone to regional contests.--Only--onco-has a Chelsea

Members of the Chelsea team who participated Tuesday are Ed-

son Whitaker, chairman; Paul Hopkins, secretary; Llewellyn Lehan. Kenneth Haist: Larry Chap man, and Jim and Tom Klobuchar, with Jim Hibbs, David Wolfgang and Alan LaVan as alternates.

would like to commend the Bon The group was accompanied by sight to make the adult program the FFA advisor, Philip Smith, available for people in the com-munity. The adult education pro-Mrs. Dorr Whitaker.

munity. The adult. education program would not be possible without the full support of the Board Rey. Betz To Speak

Principal Griffin continued, "We At Lenten Service are still receiving requests for new

ide any new course in which suflicient interest is shown. Request for new courses that have been re- of the Methodist Home, will dedancing, leather craft and physics, Lenten service, scheduled to be was euchre, were Fred Sager, are again usable.

In offering his report, Chelses page 12 of this issue of The Stand- Methodist, Congregational and St. high score prize and David Mohr- den prolonged warm spells could the value of the township-county Niehaus farm on Fletcher road, Paul's churches.

fin said. "This is the first year Any additional classes that are

Chelsea's form of government. with a boundary change at this which Hainer had been working; time and there is most likely a as follows: Wednesday, March 9, Dr. Bromage said he was im-Olie Johnson, plant superintenpressed with the interest shown in real need for such a change. He 7:30 p.m., litany and evening dent:-and-Lawton Steger.-vice send-off during the noon lunch

mately 100 people present which -Sunday evening, Hafner and his the solicitation may be completed by their sons and daughters in ob-meetings-in-other communities, opportunity for an-hour or more mon-by Rev. Robert A. Murray of servance of his retirement.

ment cannot be expected to solve at length and in detail. son, Ronnie, Mr. and Mrs. Vincent would set up a framework within the meeting and Dr. Glen Hass, Hafner and family, Mr. and Mrs. which public officials could oper- chairman of the boundary deter-Donald Hafner and family, Mr ate to get those things done that mination committee of the service

and Mrs. Charles Hafner, Mr. and Mrs. Al. Grammatico and family, Girl Scouts Plan and Gladys and Edward Hafner. Cards were the evening's en-**Father-Daughter** tertainment and refreshments were

served by the daughters an laughters - in - law. The refresh-Party for March 11 ments included a cake baked and

decorated by Mrs. Francis Hafner. The family presented Mr. Haf-ner with fishing tackle as a gift ginning of Girl Scout Week. This munity. is also the 43rd anniversary of the

Girl Scout organization and in observance of the occasion Chelsea Girl Scouts will hold a Father-the boundary problem. People of

March 11. In-observance of the birthday of

uliette Lowe, founder of the Girl Scouts, each girl will bring a con-

procedure team was one of three

n other countries. Mrs. Glenn Hass'is chairman of e-program_committee for the

Father-Daughter party and Russell McLaughlin and Mrs. of serving refreshments.

Mrs. Lewis Bernath is neighborhood chairman of the Chelsea area under the newly-organized Washtenaw County Airl Scout

Monday-on-Occasion Of 91st Birthday

tually occurs only once in four

years, since he was born Feb. 29,

servance of reaching the age of 91

vears.

courses and would be happy to pro- Next Wednesday

ler and Rev. M. J. Betz, superintendent | dinner guests there.

with an emphasis on industrial ap- held Wednesday, March 9, at 7:30 Fred please send the adult education

Rev. R. E. Bachus, who resides

the problem here as evidenced by cautioned, however, that it is a prayer with H. C. Crandell, lay the number of people who attended serious problem and should receive reader, in charge: Sunday. March the meeting. There were approxi- considerable study, Dr. Bromage spoke to an at-

-studying the problem of out that it is much easier to deal ficiating

with Bishop Archie H. Crowley of he considered a high percentage of | tentive and interested audience for | St. Paul's Cathedral, Detroit, in i wife_were_surprised_with_a_party the_population_as_compared_with_approximately-45-minutes_after charge; Wednesday, March-16, 7:30 tions of the village in order that given at their home on South street the number who attend similar which an open forum provided an p.m., Holy Communion and ser-

St. James church, Dexter; Wed-nesday, March 23, 7:30 p.m., Holy Saying that while city govern- of questions which he answered Communion and sermon by Rev. Maxwell G Sweet presided at W. R. Schutze of St. Andrew's Day To Register for church, Ann Arbor: Wednesday

March 30, 7:30 p.m., Holy Comclub group, commented on a pro- munion and sermon by Dr. Henry Lewis of St. Andrew's church, Ann posed boundary set up for dis-Arbor; Maundy Thursday, April cussion purposes.

In conclusion, it was pointed out at the meeting, it is possible for sermon (speaker to be announced); Sylvan township residents who

service, and 8 p.m., evening prayer, tion status desired, but a progresboth in charge of H. C. Crandell. sive group must have a progres-

sive type of government to handle

Sunday, March 6 marks the be- the complexities of a growing com-The group studying the city

government question here is planning an early meeting to consider

Daughter party in the Municipal the community will be notified of Plans have been completed for milding at 7:30 p.m., Friday, the meeting at which some exper olding a series of revival meet, dom township residents must regis-

ienced person will be asked to ings-at North Sharon Community ter with Will Reno and Lima town-Bible church each evening next ship residents with Raiph Stoffer. week. The series of services will Only four more days left to

tribution amounting to one-cent-for Lima Center School begin Sunday, March 6, and con- register for the April 4 election inue through Friday, March 11 The guest speaker at the serv-

each year of her age. The money Discusses Issues of Friendship fund which is used to promote friendship with Girl Scouts Possible Annexation

Clifford Heydlauff, director of

ima Center school district, presided at a meeting held at the

Mrs. school Monday evening for the pur-Charles Cameron will be in charge pose of discussing annexation.

School Superintendent Wayne Webb of Dexter, Carl Bates and Jack Bradbury, president and sec-

the North Sharon church. | retary_of_the_Dexter_school_board, respectively, and Earl Beeman and

Mr. and Mrs. Charles- Spencer \$3,933, approximately \$1,100 more Dorr Whitaker, members of the Chelsen Agricultural Schools and son, Bruce, spent the week-end than this year's figure for Chelsen

Ed, Chandler Honored school board, were present as rep- as guests of Mrs. Spencer's par-Evert.

to attend.

uled for 8 p.m.

Rural Residents Urged To Prepare for township's total reported by the

Ed. Chandler, whose birthday ac. Bad Road Conditions When Frost Thaws

Howard G. Minier, Washtenaw 1864, was surprised with a party county Road Commission man- not travel over them to make of at the home of his daughter in ob- ager, has announced that weight or other fuel deliveries. Depend-

restrictions are now in force on ing upon weather conditions, the Il county roads. The order went roads could remain in such condi-tion the entire month of March, he Being Drilled on

The party was held at the home into-effect at 6 a.m. Friday, of his daughter and her husband, Because of the danger that pointed out. Mr. and Mrs. Lyle Haselswerdt, roads might become impassable if Minier_cautioned rural residents

Monday evening after Mr. Chand- the weather should suddenly turn his son, Carl, had been unseasonably warm, he urges rural

residents to keep several days' sup-Present for the party, at which ply of fuel and food on hand to ceived this week are: bridge, social liver the sermon at the next Union the time-honored entertainment tide them over until the roads said, there is danger of washouts of them operating on the LaVerne

He said the frost line is three an early, prolonged warm spell the Hoffman, David Mohrlock, plication. If others are interested, p.m., at the Congregational church. Herman Dancer, Alfred Lindauer, to four feet deep, If the frost will all go at once and the buildings. This will be the third in the Adolph Seitz and Lorenz Wenk. | goes out gradually, roads will not roads will be impassable." class preference blank found on present series sponsored by the Fred Hoffman was awarded the suffer too much damage but sud. This spring, he said, will show area is the one on the Henry

lock received the consolation award, cause, the spring break-up to be match-money graveling projects which at present, however, is shut Despite his advanced years, Mr. unusually bad this year.

7, 7:30 p.m., Holy Communion and ship election April 4. ship Clerk Robert Foster. Some people who recently reg **Revival Meetings** istered for the village election may mistakenly believe they are regist Are Scheduled at

ford of the Belleville Baptist Campaign Closed

es is to be Rev. Kinamon Craw.

hurch. He will also speak at the

Sunday morning service, Special music is to be featured

at each of the services and every-

The nightly services are sched-

Rev. Richard Doot is pastor of

to have fugl supplies on hand for

If there is much rain, Minier

possible emergency.

one in the community is welcom

tered for the coming township elec-North Sharon Church In Lyndon township registraions are being accepted by Mrs. Emma Goodwin, clerk; while Free-

March of Dimes

With \$2,339 Total

In closing the books for the 1955

March of Dimes campaign yes-

terday, Mrs. Hugh Sorensen, Chel-

sea campaign chairman, reported

that a total of \$2,339.38 was con-

Last year's total, which included

Final total for Sylvan township

as reported by Mrs. Floyd Fowler,

hairman, is \$150.34. While Lime

chairman, Mrs. Eugene Fisher, is

Combined total of Sylvan and

Lima townships and the village of Chelsea is \$2,801.46,

LaVerne Coy Farm

With the beginning of milder

weather, oil companies are again

sinking test wells in this area, one

well is being drilled near the farm

The only producing well in this

Sylvan-and-Lima-townships, was

tributed in Chelsea this year.

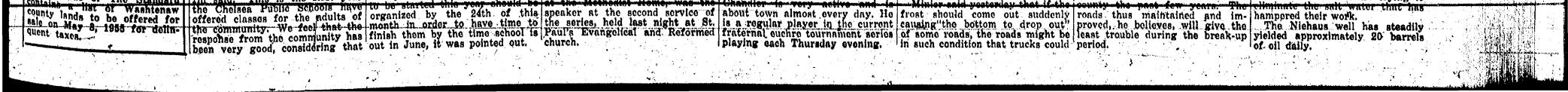
and the two townshins,

Test Oil Well

\$811.54~

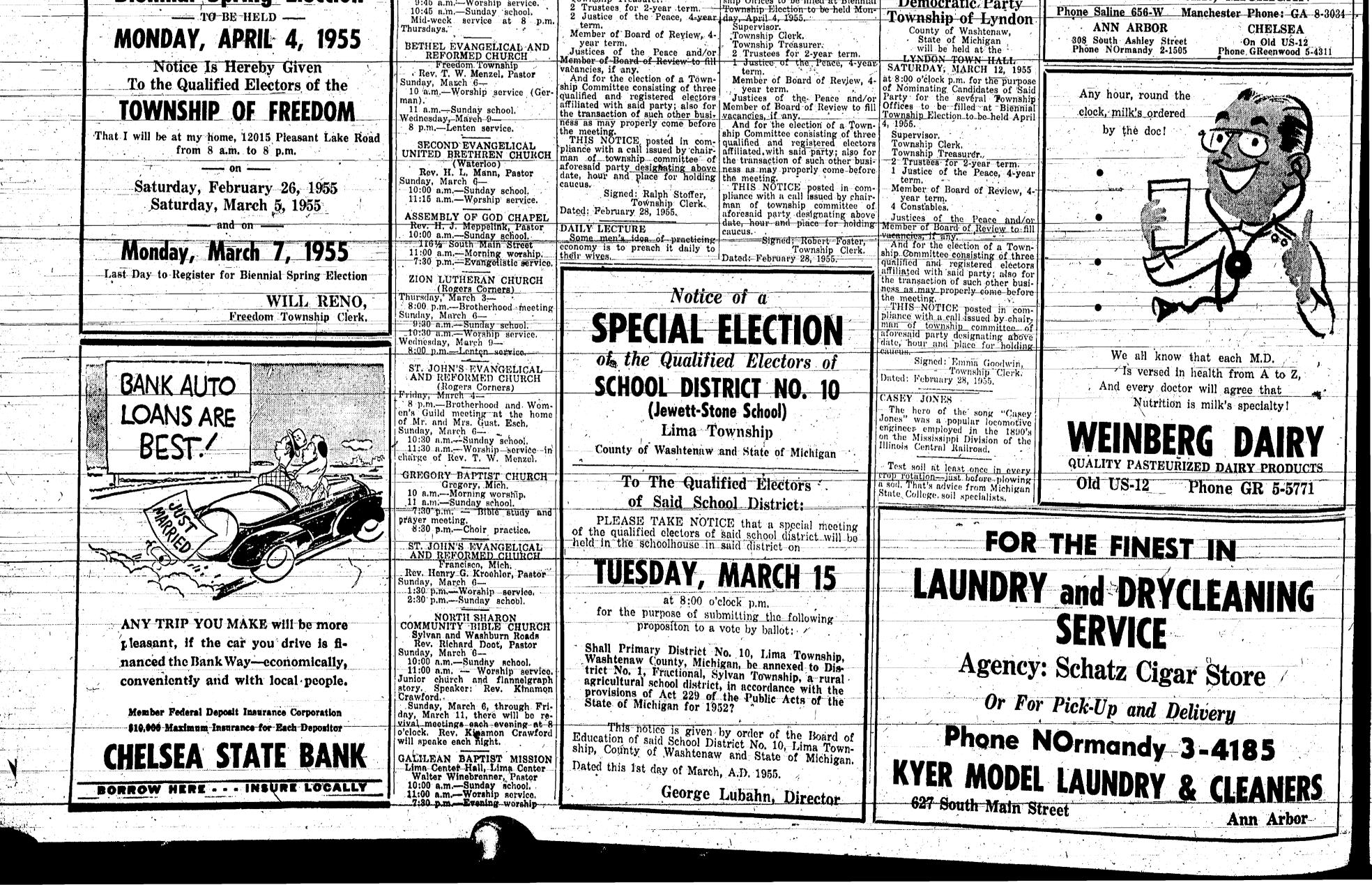
and floods and if there should be Coy farm on Parker road. The

which have been carried on in the down while workers are trying to



			THE CHEISEA STANDA	RD, CHELSEA, MICHIGAN		1	HURSDAY, MARCH 3, 1955
	PAGE TWO			PERSONAL INJURY SUIT	TUBLICIS A IDIE DEL ALCONINI	AND GRADUDY MOLORS	Michigan State College is cele.
	Established The Chelzen Standard GR 5-3581				Son Before Departure	whose voices are preserved by recordings include P. T. Barnum,	year.
ing and an	Walter P. Leonard-Editor and Publisher	Services in (Jur Churches	Chester L. Robertson of Detroit,	Mr and Mrs. Everett Risner and	Florence Nightingale, Queen Vic- toria, James Whitcomb Riley and	Worming ewes now will help
	Published every Thursday morning at 108 East Middle		n verne net te net en internation net net net net net net net net net ne	TITTA OBUISKA, PAIL OROTIOA ** **	Laurance J Risner Saturday, Feb.	Mark Twain.	sheepmen advise, M.S.C.
	Street, Chelsea, Mich., and entered as second class matter at the postoffice at Chelsea, Mich., under the act of	CONGREGATIONAL CHURCH Rev. Thomas Toy, Pastor	ST. MARY'S CHURCH Rev. Fr. Lee Laige, Pastor	Riemenschneider. The suit is an aftermath of an	19, aboard the USS Geiger on which he sailed with other troops		and the second second
		Thursday, March 3	Sunday, March 6- 8:00 a.mFirst Mass.		for Germany. The Risners planned to spend the week-end with him at	FRESH AND FROM	LEN VEGETABLES
	Subscription Rates in Michigan;	Sunday March 6- 10:00 a.mWorship service.	10:00 a.m First Mass. 10:00-a.m Second - Mass. Lenten services Wednesdays' and	near Kalmbach road in Sylvan township.	Camp Kilmer, N. J., and found on arrival there that he was leaving		a series a series de la companya de La companya de la comp
\mathcal{L}	(Payable in Advance) One Year\$2.50 Three Months\$.90	11:15 a.m.—Sunday school. Wednesday, March 9—	Fridays at 8:00 p.m.	TOWNSHIP	for overseas and went to Staten Island, N. Y., to see him off. They		
	Six Months\$1.50 Single Copies\$.07	7:30 p.m.—Union Lenten service at this church, with Rev. M, J.	ST. PAUL'S EVANGELICAL AND REFORMED CHURCH		were permitted to spend a half- hour with him before the ship		
	Subscription Rates Outside Michigan	Betz as speaker. Thursday. March 10—	Rev. P. H. Grabowski, Pastor Sunday, March 6	CAUCUS	sailed. Pvt. Risner entered the service	SCHILLER'S	S MARKET
	6 Months\$1.75 Single Copies\$.10	6:30 p.m Lenten fellowship supper. Planned pot-luck with	9:30 a.m.—Sunday school. 10:45 a.m.—Worship service.	TAKE NOTICE That a Township Caucus for the	last October and had been sta- tioned at Fort Leonard Wood, Mo.,	Complete Line of Fresh and Sm	
		Mayflower Chapter in charge.	Wednesday, March 9- 2:00 p.m. Women's Guild meet-	Ronublican Party	until going to Camp Kilmer for overseas assignment.	118 S. Main St. WE DE	
	NATIONAL ADVERTISING REPRESENTATIVES Weekly Newspaper Representatives, Inc.	FIRST METHODIST CHURCH Rev. S. D. Kinde, Pastor	ing. 7:30 p.m.—Union Lenten serv-	Townsnip of Lima	TAUNCHID		
-		Thursday, March 3- 7:15 p.m Senior choir re-	ice at the Congregational church. Rev. M. J. Betz, speaker.	State of Michigan	TOWNSHIP	TRY NEW	
	CHELSEA VILLAGE	Sunday, March 6	CHELSEA BAPTIST CHURCH	will be held at the LIMA TOWN HALL	CAUCUS		
		10:00 a.m.—Worship service. 10:00 a.m.—Nursery and prim-	M-92, South of Old US-12 Rev. David A. Wood, Pastor	SATURDAY, MARCH 12, 1955 at 2:30 o'clock p.m., for the purpose of Nominating Candidates of Said		TABLETS	
	BOARD OF REVIEW		Saturday, March 5- 2 p.mBible club at the church.	of Nominating Candidates of Said Party for the several Township Offices to be filled at Biennial	That a Township Caucus for the Democratic Party		
		11:00 a.m. — Junior department Sunday school classes.	Sunday, March 6-	Township Election to be held April	Township of Sylvan	en e	
	for taxes in the Village of Chelsea Washtenaw County.	11:00 a.m Fellowship coffee hour in the narthex.	10 a.m.—Sunday school. 11 a.m.—Worship service. 7 p.m.—Young people's service.	4, 1955. Supervisor.	County of Washtenaw, State of Michigan	Do you	SUFFERERS
	lage, as prepared by the undersigned, will be subject to-	11:15 a.m.—Intermediate, high school and adult, Sunday school	8. p.mEvening service.	Township Clerk. Township Treasúrer.	will be held at the SYLVAN TOWN HALL	have have	
	inspection at the Sylvan Town Hall, Village of Chelsea,	classes. 4:30 p.m.—Junior choir rehear-	UNADILLA PRESBYTERIAN CHURCH	2 Trustees for 2-year term. 2 Justice of the Peace, 4-year	TUESDAY, MARCH 15, 1955		G MIGRAINE-TYPE HEADACHES
	TUESDAY, MARCH 8, 1955	sal. 5:15 p.m.—Confirmation class	Unadilla, Mich. Rev. William Yauch, Pastor	Member of Board of Review, 4-	at 8:00-o'clock-p.m. for the purpose of Nominating Candidates of Said	MISERAB	LE NAUSEA CAUSED
	- and on -	7:00 p.m.—Youth Fellowship meeting.	10:30 a.m.—Morning worship 11:30 a.m.—Sunday school.	Justices of the Peace and/or Member of Board of Review to fill	Party for the several Township Offices to be filled at Biennial Township Election to be held April		OPER DRAINAGET LETS \$2.98 250 TABLETS \$5.95
11	TUESDAY and WEDNESDAY	Wednesday, March 9- 7:30 p.mUnion Lenten serv- ice at the Congregational church	- SALEM GROVE	vacancies, if any.	4, 1955.		IOW AVAILABLE AT -
	MARCH 14 and 15 1955	with Rev. M: J. Betz as speaker. Thursday, March 10-	METHODIST CHURCH US-12 at Notten Road	ship Committee consisting of three qualified and registered electors	Supervisor. Township Clerk. Township Treasurer.		IN'S DRUG STORE
	at which time the Board of Review will be in session	2:00 p.m.—Central Circle will meet in the church social center	Rev. Louis Caister, Pastor	affiliated with said party; also for the transaction of such other busi-	2 Trustees for 2-year term. 1 Justice of the Peace, 4-year		
	said days, at which time, upon request of any person	with-Evening-Philathea-members as guests.	10:15 a.m.—Sunday school. 11:15 a.m.—Worship service.	ness as may properly come before the meeting.	term. Member of Board of Review, 4-		
~~	who is assessed on said tax roll, or his or her agent,	METHODIST HOME CHAPEL	8:00 p.mEvening service.	THIS NOTICE posted in com- pliance with a call issued by chair-	vear term. Justices of the Peace and/or		Cash in on
	Review will correct the assessment as to such property	8 a.m Chapel service each	Wednesdays.	man of township committee of aforesaid party designating above date, hour and place for holding	Member of Board of Review to fill	Martin III III	Higher Egg Prices
	valuation thereof relatively just and equal. Such assessed in	Sunday. Friday, Feb. 25—	TOWNSHIP	cancus.	And for the election of a Town- ship Committee consisting of three	Road to	this Summer and Fall
		10 a.m. World Day of Prayer service in the Home Chapel.	CAUCUS	Signed: Ralph Stoffer, <u>Township Clerk.</u> Dated: February 28, 1955.	qualified and registered electors		By Purchasing
	of Chelsea for the year 1955.	ST. BARNABAS		TOTUNICITID	the transaction of such other busi- ness as may properly come before	BIGGER Protitis	First Generation
	LEON SHUTES, Village Assessor	EPISCOPAL MISSION Rev. Robert A. Murray, Vicar	That a Township Calicus for the		THIS NOTICE posted in com- pliance with a call issued by chair-	St Marine /	Chicks
	Dated: February 28, 1955.	H. C. Crandell, Lay Reader Thursday, March 3-	<u>Democratic Party</u>	CAUCUS	man of township committee of aforesaid party designating above		
		7:30 p.m.—Holy Communion and Lenten prayer service with Rev. Milton Austin of St. Paul's church,	County of Washtenaw,	TAKE NOTICE That a Township Caucus for the	date, hour and place for holding	☆ BARRED ROCKS ☆ WHITE LEGHORNS	☆ WHITE ROCKS ☆ NEW HAMPS
ra an Di Malaka	그는 것 같은 것 같	Jackson, officiating. Sunday, March 6-	State of Michigan will be held-at the	Republican Party	Signed: Robert Foster, Township Clerk.	🕁 DE KAL	B CHIX 🏠
		11 a.m.—Morning prayer and sermon.	LIMA TOWN HALL SATURDAY, MARCH 12, 1955-	Township of Sylvan	Dated: February 28, 1955.	TURKINS and E	
	NATICE	11 a.m.—Church school. Wednesday, March 9—	at 1:30 o'clock p.m., for the purpose	County of Washtenaw,	TOWNSHIP	U. S. Approved -	
		prayer.	Party for the several Township Offices to be filled at Biennial			KLAGER H	A TCHEDIEC
	FOR	NORTH LAKE	Township-Election to be held April 4, 1955.	TUESDAY, MARCH 15, 1955 at 8:00 o'clock p.m., for the pur-	CAUCUS		
	Biennial Spring Election s	Rev. Louis Caister, Pastor	Supervisor. Township Clerk	pose of Nominating Candidates of Said Party for the several Town-	TAKE NOTICE That a Township Caucus for the	CHICKS THAT LI	and the second
	- DIGINNAL JULINI PILICULIUI	Sunday, March 6- 9:45 a.mWorship service.		ship Offices to be filled at Biennial	Democratic Party	BRIDGEWATE	v, witchigan

•



THURSDAY, MARCH 3, 1955

PERSONAL NOTES

Barbara Eaton of Ann Arbor, Barbara Eaton of Ann Arbor, and Mr. and Mrs. Robert Eaton and Mr. and Mrs. Robert Eaton and family, of Jackson, spent the weekend at the home of their weekend at the home of their penter of Jackson, returned Wed-nesday from a month's trip during which they spent some time in Florida and visited Mrs. Whit-day in Beutler, with Mr. and Mrs. Alvin Jedele and family, of Mrs. Alvin Jedele and family, of Mrs. Alvin Jedele and family, of Mrs. Saline, was in Jackson Sun-near Saline, was in Jackson Sun-day to visit his son-in-law, Albert

near Saline, was in Jackson Sunt Gras. day to visit his son-in-law, Albert Gras. Fink of Rives Junction, who was A guest from Friday until yes-taken to Mercy hospital, Jackson, terday at the home of Mr. and Mrs. after crushing his heel in a fall Albert Doll was Mrs. Doll's sister, after crushing he was doing Mrs. Elton Dagwell, of Mackinaw at his farm Saturday eve-City. A family dinner at the Doll home Sunday was attended by the

BEST FOR THE LONG PULL! Donald Doll and family. The Long Pull —

or the end result is what estimate. Roofing Shingles - Built-up **Insulated Siding** Asbestos Siding Insulation



Michigan Republicans are looking for a knight in shining armor to revive the party for 1956. Confused and hurt after their fourth straight loss to Democratic Gov. Williams, Republicans from the top to the doorbell-ringers are. preaching revival.

following additional guests: Mr. and Mrs. Lawrence Weber of Jackson, Mr. and Mrs. Otto Weber of "We've got to do more than rest Manchester, and Mr. and Mrs. on our oars and place our faith in Donald Doll and family. "tradition," said former treasurer D. Hale Brake.

Mrs. Winifred Coffron and Mrs. Martin Miller returned home Sun-It was the valedictory of a sinday from a three-week vacation cere party stalwart who was swept in Florida. They visited relatives out of office in the Democratic and friends at Tarpon Springs, landslide after 14 years as guard-Clearwater, Tampa and Bradenton lan-of-the state's purse strings: and spent Michigan Day last week . He has seen-politicians come and at Bradenton with Mr. and Mrs. go and at one time figured to be Irven Weiss of Chelsea. There the Republican rallying point. Othwere approximately. 100 Michigan ers differed and rather than split people at the affair. At Braden- the party, Brake went along. ton, also; Mrs. Miller and Mrs. Now, in the debris of another Coffron visited their sister, Mrs. election in which all Republican E. J. Smith, and at Tampa they candidates for state office met were guests of other relatives, Mr. political disaster, Brake is back and Mrs. Jasper Darling." with ideas to put the party on its Mr. and Mrs. Arthur Wahl, who feet again.

live in Manchester, returned Fri-Brake wants to fight fire with day from a six-week trip to Florfire. He suggests recruiting an They spent four weeks at outside man-"a popular figure"-as state chairman and insists he be well-versed in publicity: a man who will capture the imagination of a new kind of It's the same step Democrats took years ago with Williams, the boyish-looking idol of the young -the bow tie and the square dance-calling. The technique made Williams popular vote-getter, a politician next door and it won him four terms in the executive office. Democrats had the keen Paul W Weber to guide Williams' footsteps and write his speeches. Weber feints the opposition off balance and crosses with a well-turned -It's the pattern that Michigan politics has taken in the past dec-But who is the man or men around which this new and fresh Republican party can be constructed? One choice is Congressman

THE CHELSEA STANDARD, CHELSEA, MICHIGAN

ansing) said he would ask the He has a law on his side, one 1955 legislature to outlaw pari- passed two years ago which said AT ANNUAL ABA MEET mutuel betting at the races, wip-ing out a multi-million dollar oper-ation. that the addition would be turned over to the use of the corrections department. Mental Health Dir-

Michigan gets up to \$7,000,000 a year from the tracks in taxes. Bowerman said: "That's a paltry sum when morals of our citizens are involved."

Prisons and mental hospitals are Joseph P. Coley, picked up here both overcrowded in Michigan and Saturday night on a charge of a battle is brewing over who will drunk driving, appeared before get the 200-bed addition to the Justice of the Peace William Ionia State Hospital for the Crim-Inal Insane. "We want it all," said was assessed a fine of \$50 and until after harvest, point out MSC

Uet

ector Charles F. Wagg said: "We ciation Tuesday, Feb. 22, went to also need more space, and we shall Donald Baldus of Dexter, Reno Feldkamp of Manchester, Theron

FINED IN JUSTICE COURT ON DRUNK DRIVING CHARGE Zahn of this vicinity.

Door prizes awarded at the annual meeting of the Washtenaw-Chelsea Artificial Breeders Asso-Schnierle of Ann-Arbor-and-Mrs.

FRED WORDEN

2½ miles west of Chelsea off Cavanaugh Lake Road -4221 Cedar Lake Phone GR 9-3383

CEDAR BAIT HOUSE

LIVE BAIT AND TACKLE

OF ALL KINDS

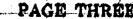


What Is Lovelier than Springtime?

A visit to our store will give you some idea of what our nation's best manufacturers of wearing apparel have done to make your Springtime a real joy.

You Are Invited To See the "Cream of the Spring Crop"









The name of no person but an ACTUAL RESIDENT of the precinct at the time of registration, and entitled under the con-stitution, if remaining such resident; to vote at the next election, shall be entered in the registration book.

Elector Unable To Make Personal Application, Procedure

SEC, 16. Any elector who is unable to make personal application for registration because of physical disability or absence from the Township, City or Village in which his legal residence. is located, may be registered prior to the close of registration before any election or primary election by securing from the Clerk of the Township, City or Village in which is located his legal residence, duplicate registration cards and executing in duplicate the registration affidavit before a notary public or other officer legally authorized to administer oaths and returning such registration cards to the Clerk of the Township, City or Village before the close of office hours on the last day of registration prior to any election or primary election. The notary public or other officer administering the oath shall sign his name on the line for the signature of the registration officer and designate his title.

Unregistered Persons Not-Entitled To Vote

SEC. 1. The inspectors of election at any election or primary election in this State, or in any District, County, Township, City or Village thereof, shall not receive the vote of any person whose name is not registered in the registration book of the precinct in which he offers to vote. (As provided under Act 108, P. A. 1951.)

Transfer of Registration; Application, Time

SEC. 19. Any registered elector may upon change of resi-dence within the Township, City or Village cause his registration to bestransferred to his new address by sending to the Clerk a signed request, stating his present address, the date he moved thereto and the address from which he was last registered, or by applying in person for a transfer. The Clerk shall strike through the last address, ward and precinct number and record the new address, ward and precinct number on the original and duplicate registration cards, and shall place the original registration card in proper precinct file. Such transfers shall not be made within the 30 days next preceding any election or primary election, (unless such 30th day shall fall on a Saturday, Sunday, or legal holiday in which event registration shall be accepted during the next full working day), provided that no such transfer shall permit any person to vote in any Township, City or Village in which he had not resided (30) days next preceding any election or primary election.

Transfer of Registration on Election Day

iver (

P.D.A.F

Phone GR 5-4911

SEC. 20. Any-registered elector who has removed from one election precipit of a Township, City or Village to another election precipit of the same Township, City or Village shall have the right to make application to have his registration transferred on any election or primary election day by executing a request over his or her signature for such trapsfer and presenting the same to the election board in the precinct in which he is registered. Upon receiving such request the inspector of election in charge-of the registration records shall compare the signature thereon with the signature upon the applicant's registration record and if the signatures correspond then the inspector shall certify such fact upon said request and the applicant for transfer shall then be nermitted to vote in such precinct for that election only. The application for transfer shall be filed with the Township, City or Village Clerk who shall transfer such voter's registration in accordance with the application. When the name of any street in a Township, City or Village has been changed, it shall be the duty of the Township, City or Village Clerk to make the change to show the proper name of street in the registration records. and it shall not be necessary for the elector to change his registration with respect thereto in order to be eligible to vote. When the resident house numbers of any section of a Township, City or Village have been changed, such change shall not affect the right of such voter to cast his vote. Corresponding change in the registration records may be made by the Clerk or upon election day upon proper showing.


Ralph Stoffer, Township Clerk

Standard Ads Are a Good Shopping Guide!

FORD DEALERS MARCHOF DEALS

We're out to start the spring selling season a month early this yearbut with high "wintertime" trade-in deals!

GET IN ON THE SAVINGS NOW !



We Ford Dealers are out to heat last year's outstanding sales record. During the entire month of March we're giving top trade-in allowances on every 1955 Ford we sell. And no matter which of Ford's 16 models you choose, you'll get exclusive Thunderbird styling, quicker-than-awink Trigger-Torque power. Ford also offers a wider choice of color and upholstery combinations, plus all the other advances which make Ford America's worth more car, Come in . . . trade today!

Chelsen

Come in and let us show you how Easy it is to own a '55 Ford.

PALMER MOTOR SALES, Inc. Established in 1911

From 8 o'clock a.m. until 8 o'clock p.m. on each said day for the purpose of REVIEWING the REGISTRATION and REGISTER-ING such of the qualified electors in said TOWNSHIP, CITY or VILLAGE as SHALL PROPERLY apply therefor.

The name of no person but an ACTUAL RESIDEN leof the precinct at the time of registration, and entitled under the constitution, if remaining such resident, to vote at the next election, shall be entered in the registration book.

Elector Unable To Make Personal Application, Procedure

SEC. 16. Any elector who is unable to make personal application for registration because of physical disability or absence from the Township, City or Village in which his legal residence is located, may be registered prior to the close of registration before any election or primary election by securing from the Clerk of the Township, City or Village in which is located his, legal residence, duplicate registration cards and executing in duplicate the registration affidavit before a notary public or other officer legally authorized to administer oaths and returning such registration cards to the Clerk of the Township, City or Village before the close of office hours on the last day of registration prior to any election or primary election. The notary public or other -officer administering the oath shall sign his name on the line for the signature of the registration-officer and designate his title.

Unregistered Persons Not Entitled To Vote

SEC. 1. The inspectors of election at any election or primary election in this State, or in any District, County, Township, City or Village thereof, shall not receive the vote of any person whose name is not registered in the registration book of the precinct in which he offers to vote. (As provided under Act 108, P. A. 1951.)


Transfer of Registration; Application, Time

SEC. 19. Any registered elector may upon change of resi-dence within the Township, City or Village cause his registration to be transferred to his new address by sending to the Clerk a signed request, stating his present address, the date he moved thereto and the address from which he was last registered, or by applying in person for a transfer. The Clerk shall strike through the last address, ward and precinct number and record the new address, ward and precinct number on the original and duplicate registration cards, and shall place the original registration card in proper precinct file. Such transfers shall not be made within the 30 days next preceding any election or primary election, (unless such 30th day shall fall on a Saturday, Sunday, or legal holiday in which event registration shall be accepted during the next full working day), provided that no such transfer shall permit any person to vote in any Township, City or Village in which he had not resided (30) days next preceding any election or primary election.

Transfer of Registration on Election Day

SEC. 20. Any registered elector who has removed-from-one clection precinct of a Township, City or Village to another election-precinct of the same Township, City or Village shall have the right to make application to have his registration transferred on any election or primary election day by executing a request over his or her signature for such transfer and presenting the same to the election board in the precinct in which he is registered. Upon receiving such request the inspector of efection in charge of the registration records shall compare the signature thereon with the signature upon the applicant's registration record and if the signatures correspond then the inspector shall certify such fact upon said request and the applicant for transfer shall then he permitted to vote in such precinct for that election only. The application for transfer shall be filed with the Township, City or Village Clerk who shall transfer such voter's registration in accordance with the application. When the name of any street in a Township, City or Village has been changed, it shall be the duty of the Township, City or Village Clerk to make the change to show the proper name of street in the registration records, and it shall not be necessary for the elector to change his registration with respect thereto in order to be eligible to/vote. When the resident house numbers of any section of a Township, City of Village have been changed, such change shall not affect the right of such voter to cast his vote. Corresponding change in the registration records may be made by the Clerk or upon election day upon proper showing.

Robert G. Foster, Township Clerk



Local delivered price as low as only \$162897

for # 1955 Ford Mainline Six.

Optional equipment, accessories and state sales tax, if any editional, prices may vary slightly in adjoining communities.

THURSDAY, MARCH 8, 1955







THURSDAY, MARCH-3, 1955









PAGE EIGHT

4 Years Ago ...

Thursday, Feb. 22, 1951-

proving ground.

urday at Ypullanti

14 Years Ago ...

weaters for overseas relief. Mrs. P. G. Schaible, Mrs. V. W.

EXCITEMENT

munity Fair elected at the annual

Thursday, Feb. 27, 1911-

THE CHELSEA STANDARD, CHELSEA, MICHIGAN

itself

wandering.

THURSDAY, MARCH 3, 1955

Febl7-Mar3

given by publication of a copy hereof for three weeks consecutively previous to said day of hearing, in The Chelses Standard, and that the fiduciary cause a copy of this notice to be served upon each known party in interest at his last known address by at least fourteen (14) days prior to such hearing, or by personal service at least five (5) days prior to such hearing. A true copy: A true copy: Anna Douvitsan, A true copy. A true copy: A true

A true copy. Judge of Anna Douvitas, Register of Probate. DeVine & DeVine, Attorneys Ann Arbor, Michigan.

STATE OF MICHIGAN The Circuit Court for the County of Wash-tenaw, In Chancery.

THOMAS LURKING, Plaintin

 No. 41466
 Itenaw, in Chancery,

 State of Michigan, The Probate Court for the County of Washtenaw,
 THOMAS LURKINS, Plaintiff

 for the County of Washtenaw,
 JOANNE LURKINS, Defendant,

 Probate Office in the City of Ann Arbor,
 In stad County, on the 25th day of February In the above entitled Court

 In stad County, on the 25th day of February Interpreter
 Suit pending in the above entitled Court

 In the Matter of the Estate of AN
 Suit pending in the above entitled Court

 In the Matter of the Estate of AN
 On file, that Joanne Lurking, the Defendant

 Margaret Friederick, having filed her petition, praying that an instrument filed in said Court be admitted to Probate
 State of Michigan and that her last known addreas was 1921 West Michigan Avenue,

 Yeallanti, Michigan, as the last will and testament of said deceased and that sciministration of said deceased of the Proper the Plaintiff, it is ordered that the Court adjudicate and determine the some other suitable person; and that the acid Defendant, Joanne Lurking, cause her appearance to be entered in this cause within three monthe from the date of this order and that in default thereof said Bill of Complaint will be taken as conlessed.

 It is Ordered, That the 25th day of hearing said petition, a copy hereof for three successive weak and circuisted in said Court of three successive weak and circuisted in said court of three successive weak and circuisted in said court of there successive weak and circuisted

STATE OF MICHIGAN The Circuit Court for the County of Wash-tenaw, In Chancery, TRUMAN BARNES, Plaintiff

HELEN BARNES, Defendant. Order for Appearance W-251

W-251 Suit pending in the above entitled Court on the 7th day of February 1955. In this cause it appearing from affiliavit on file, that Helen Barnes, Defendant, is not a resident of this State but that she resides at 17 C - 43rd and Cleveland. Kansas City, Missouri. On motion of Henry D. Arkison, At-torney for the Plaintiff, it is ordered that the said Defendant, Helen Barnes, cause her appearance to be entered in this rause within three months from the date of this order and that in default thereof said Bill of Complaint will be taken, as confessed. Dated: February, 7, 1955. A true copy

estate, It is Ordered, That the 28th day of

A true copy Luella M. Smith. County Clerk. Angeithe Jones, Deputy Clerk. Henry D. Arkison, Attorney for Plaintiff, Business Address: 12 North River, Street, Ynsilanti, Michigan. Febl?, Mar31

ORDER FOR PUBLICATION Account

No. 38059 State of Michigan, The Probate Court for. the County of Washtenaw. At a session of said Court, held at the Probate Office, in the City of Ann Ator In said County, on the 5th day of Fabru-

 Image of Probate:
 ary A. D. 1900.

 na Douvitsas,
 gister of Probate.

 A. Simons, Attorney.
 March3-17

 Milan, Michigaq.
 March3-17

 ORDER APPOINTING TIME
 Th the Matter of the Estate of NAN.

 FOR HEARING CLAIMS.
 W. Swindt Butterfield, having "filel in said Court his 5th annual account as fuardian of said estate, and his pecition

 State of Michigan, The Probate Court for the County of Washtenaw.
 It is Ordered, That the listh day of the Estate of MAR.

 In the Matter of the Estate of MAR.
 March A. D. 1955 at ten o'clock in the forenoon, at said Probate Office, be and is hereby appointed for examining and allowing said account;

 It is Purther Ordered, That Public no-freed, That Public no-freed, thereof be given by publication of a copy of this order, for there successive weeks previous to said acrount;

 Present, their claims in writing and under or the is said Court, and to serve, a copy

 Itors, of said Court, and to serve, a copy

 At said Court, and to serve or of A true copy

 Judge of Probate:

Notice is Hereby Given, That all cred-itors of said deceased are rejured to present their claims in writing and under oath, to said Court, and to serve, a copy thereof upon William J. Rademacher of A true copy. A true copy. Anna Douvitaas, duciary of said estate, and that such Register of Probate. Feb17-Ma claims will be heard by said Court at the Probate Office on May 9, 1955, at ten

Anna Douvitsan, Register of Probate. Hendley & Rademacher, Attorneys Address: Chelses, Michigan. Febl7-Mar3

ORDER FOR PUBLICATION-Probate of Will and Determination of Heira. No. 41466

State of Michigan. The Probate Court for the County of Washtenaw. At a seasion of said Court, held at the Probate Office in the City of Ann Arbor, in said County, on the 25th day of Feb-ruary A. D. 1955.

Anna Douvitsas, Register of Probate. B. A. Simons, Attorney. Milan, Michigan.

March3-17

ORDER FOR PUBLICATION-

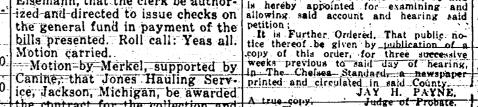
Final Administration Account. No. 41164 State of Michigan, The Probate Court for the County of Washtenaw. At a seasion of said Court, held at. the Probate Office in the City of Ann

Arbor, In, said County, on the 24th day of February A. D. 1955, Present, Hon. Jay H. Payne, Judge of

49.00 BELLE SPENCER, Deceased Ruth A. Spencer, heving filed in said 0.15 Court her final administration account.

and her petition praying for the allow-ance thereof and for the assignment 338.00 and distribution of the residue of said

Motion by Canine, supported by March A. D. 1953, at two o'clock in the attended by March A. D. 1953, at two o'clock in the Eisemann, that the clerk be author-is hereby appointed for examining and is hereby appointed for examining and allowing said account and hearing said



A true copy,

the contract for the collection and Anna Douvitsas, disposition of garbage and rub-bish within the Village of Chelsea B. A. Simons, Attorney. Milan, Michigag.

13.50

1.25

according to specifications at the low bid of \$525.00 per month. Roll call: Yeas, Merkel, Eisemann, Hass, Canine and Spiegelberg. Sient, Riker. Motion carried.

Motion by-Riker, supported by Hass, to/adjourn. Meeting adjourned. Approved: February 21, 1955.

M. G Sweet, President.

137.50 Robert B. Devine, Clerk. 177.63 162.40 Legal Notices

the bottom boards. The centers Hardware brackets fasten of the half-circles shall be 7 the deak to the wall. On a inches from the front corners. plaster wall, the brackets The ends and separator should be placed so as to screw pieces are fastened from the to a stud beneath the plaster. - Backboard

services

MAKE A TELEPHONE WALL DESK

wood filler.

board use screws on the ends,

and 2-inch finishing nails to

hold the pieces forming the pigeon hole. The heads of the nails are sunk and hidden with

A %-inch back board, 7 2 86

inches, projects 1 inch above

the top, providing a rail. The two side rails, 1 x 1 inch, 12

inches long, are fastened with finishing nails. Their front corners may be rounded with a rasp or beveled with a saw.

-Wall Section

END YSEN

Atwell Hicks, engineering

Ray's Gulf Service., sup-

A telephone dest provides a | bottom with 112-inch wood acedor the books and pencils | screws. In fastening the top

TOP-VIEW 1 3400 340/1 . 4 8-4 10- 12-0 Brecket 12

\$120,00

80.00

65.00

175.20

157.80

50.00

- 12-

HERE'S HOW

place for the books and pencils

and pads to well as the phone

Two 12 x 36-inch pieces of 1-inch lumbar form the top and bottom. Or, the top and

bottom may be made of 1 x 4's, edge-glued. The sides and the

drawer slots are made of 1 x 4

lumber, each piece 12 inches

long. A drawer may be made

or the space may be left open as a pigeon hole. Either way

keeps pada and pencils from

First make the out-outs in the bottom boards. The centers

.

Council Proceedings

Council Room, February 7, 1955.

This meeting was called to order nt: Trustees Merkel, Eisemann,

plies Regular Session. Harper Sales & Serv., Jan-The minutes of the regular ses-

uary acct. by Pres. Sweet at 7:30 p.m. Pres- W. J. Grossman, January acct lass, Canine, Spiegelberg and International Salt Co. During the mait week the eighth grade baske ball team has been Riker. chloride The Ferris Co., cold patch 193.50

The Cheisea Fishing club re- The Speech club held a pep meet- getting ready for their approachsion of January 17, 1955, were read and approved. The following accounts were presented to the Council. General Fund Paul Morley, thee trimming On Friday, Feb. 25 the Junior

ing 1.31.55

and Assistant Coach Alan Conk- On Friday, Feb. 25 the Junior lin, the pep rally was brought to class sponsored a supper which to Jan. 22, 1955 Prepare for Florida Vacation a close with the singing of the was served between the girls' and Edward-Wireman, tree trim--ming to Jan. 22, 1955 In Mr. Chandler's Junior English

Waldo Steinaway, garbage and rubbish, January, classes the pupils are studying a unit on poems. 1955 Ben Widmayer, salary end ing 1-31-55

SOPHOMORES George Doe salary ending Home, Ec. I class has finished a The Sonhomores are busily work-1-31-55 and overtime ing on their class work. Mrs. Frank Reed, salary ending Stapleton, who is the world history 1-31-55 and overtime instructor, has been ill. This is Fay Schiller, salary ending

too bad for her but it has postponed one of the class' tests. The Otto Schanz, salary ending English classes are giving im-1-31-55 promptu speeches. Lero Buehler, salary end-In geometry class, the students

The Hi-Light

Edited by Students of the Chelses High School Journalism Club.

CO-EDITORS

OMING UD

March 8-Southland Singers will

been made by a diacharged road return party, 7-11 p.m., all-high STUDENT COUNCIL

Activities ...

after 9 p.m.

BASKETBALL

*Jean Young - Linda Walker Nerissa Klingler

saw "Know Your Land," and the

Art classes saw "Creation of a Portrait" and "Burma - African

Sculpture Speaks." Tuesday-Home Ec. girls saw

Wednesday-"Land of Liberty

Thursday-The eighth grade and

world history classes saw "In-

The Student Council has ap-

proved the Hi-Y's plans for show-

ing movies during the noon hour on Monday, Wednesday and Fri-day from 11:50 to 12:15. They

'Part II" was shown to the eighth

Sewing Fundamentals."

dustrial Revolution."

a talk and demonstration on gas mechanical drawing class is begin-ning to work on machine drawing. R. M. Devine, salary endappliances last Thursday. The second year agriculture boys

china, silver, glassware, and small and large appliances. Mrs. Ruth

Stewart of the Gas company, gave are starting to study circles. The Wiley Patrick, salary end-a talk and demonstration on gas mechanical drawing class is begin-

the southern states before going unit on clothing construction. Home Ec. If girls are studyin different kinds of foods which may be served for dinners.

sived word this week that the log Feb 25 with various members ing game with Stockbridge. state Mah Commission will deliver of the club dramatizing a skit en. by train, four cans of brook trout titled. "Dragnet." After a few Class News ... fry for streams in this vicinity: cheers from the cheerleaders and JUNIORS brief talks from Coach Ray Glasser

Stanley Kosinskis Sell Farm,

-Mr. and Mrs. Jack Turner of school song.

Ann. Arbor, have purchased the farm property of Mr. and Mrs. HOME EC. The 7th grade class is working Stanley Kosiski on Yoakum 'toad on good grooming and doing proj and will take possession March 15. Mr. and Mrs. Kosinski plan to ects connected with this subject.

leave March 11 for a trip through to Florida for a vacation stay, Mr. Kosinski, who retired from

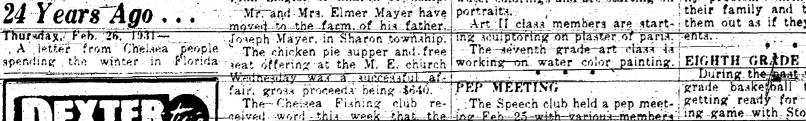
the U.S. Army in 1947, has been employed in the cost accounting hope chests and giving reports on department at Federal Screw

Biack Works the past four years.

TONY CURTIS LANET LEIGH DAVID FARRAR BARBARA RUSH

Shield OF FALWORTH CHNEMASCOPE

Shows Start at 7 and 9:15 p.m. Continuous Sunday from 3 p.m. Adm: Children 20è, Adults 50e Thurs. Fri. Sat. March 3-4-5



It Wasn't So Very Long Ago

Items taken from files of The Standard of years past.

Last Friday, the "mystery, proj- local residents had picked dande-

ect" south of Chelsea was revealed lions in their yards while the same

to be a Chrysler Corp. automotive paper referred to accidenta caused

first division ratings in the dis-. The farm residence of Mc. and trict contest of the Michigan Band Mrs. Roy C. Ives of Sylvin, was

and Orchestra Association last Sat- burned to the ground between

One hundred and four fathers. By a vote of 17 to 12 the Wash-

engineer.

and daughters attended the Girl tenaw county Board of Supervisors. Scouts father and daughter ban. voted to retain the Board of Coun-

New officers of the Chelsea Com- 34 Years Ago ...

meeting Monday night are Dar. Thursday. Feb. 24, 1921-

bach and Nancy Atkinson won statements."

Judy Davisson. Connie Stein- for "explanation of the conflicting"

village president. Jarors appointed for the March 9. High scorers for the game were tion has been writing short plays. Downing and-Mrs. Paul Maroney term of Circuit Court include E. M. Eddie Walker and and Don Harris, The majority of the plays have

Schaible, vice-president; Tom Bust, March 14 village election; M. J. to 23. The Bullpups showed signs

jokingly referred to items in the

Feb. 5 and 12 issues of The Chel-

sea Standard which mentioned that

by jey pavements. They asked

and 3 o clock Tuesday morning.

Downing and Mrs. Faul Maroney term of Circuit Court include E. M. Eddle Walker and and Don Harris, Line imports, were appointed at Tuesday's Child Eisemann of Lima township. Pat with five points each. Study club meeting to be the com- Smith of Sylvan township, Charles mittee in charge of the club's and Buss of Freedom township. Alva ART CLASSES nual spring rummage sale. John Ziegler of Sharon township. water colorings and are starting on ily problem which is common in their family and they are acting

Mr. and Mrs. Elmer Mayer have portraits. <u>moved to the farm of his father</u>. Art II class members are start them out as if they were the par-Joseph Mayer, in Sharon township, ing sculptoring on plaster of paris. ents.

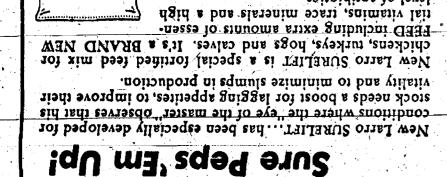
The chicken pie supper and free The seventh grade art class is

meeting Monday night are Dar. Thursday. Feb. 24, 1921-Win Downer, president: Mrs. Paul. Two tickets are listed for the feated by Milan by a score of 41 week on a trial basis.

secretary; Carl Mayer, treasurer. Dunkel heading the Independent of a good game at the end of the Grade News. . . The local Red Cross chapter has ticket and D. H. Wurster the Peo- first quarter but just couldn't keep heen asked to furnish 25 men 3 ple's party ticket as candidates for it up and fell behind. The score SEVENTH GRADE







MOMI NEW LARRO SURELIFT

ALONG THE ROUTE

Mrs. Nelson Peterson, Mrs. Ru-

Junday dinner in Chelsea and spent

Mr. and Mrs. Erle Notten, had

Notten were Sunday dinner guests

and son, Henry, and Miss Mabelle

bired the Plymouth automobile

Henry Notten, with a group of

bns sivetae0 undrA bna namielt

Willoughby Wednesday afternoon,

Roy Miller culled on Mrs. Charles

Mrs. Lowell Scripter and Mrs.

Vancy and Connie called at the

Harold Stroebel, Jr., of Jack-

Mr. and Mrs. Roy Miller called

Mrs. Clarence Lehman spent

bna .1M .91iw sid bna noa 19d ditw

-901ge-01a1k

of Mrs. Eva Dancer.

and. Mrs. Jennie Miller,

'uoo'u

Pamela Seviried of Plymouth,

level of antibiotics.

ASK US FOR DETAILS-.snombanos to be of help to you under a variety of <u>-It is reasonable to expect Larto SURELIFT</u>

аман ио талене Surelift он неир

Blaess Elevator YOU'RE MOREY, AHEAD WHEN THEY'RE LARROFTED

Chelsea, Mich. Four Mile Lake LHONE GE 9-6611 07

LII138AS

0.1.1**e**7

For Any Information

Phone 1089 Howell

W'd. 7 18

We have buyers for all kinds of livestock, Sale Every Monday

noitona

Howell Livestock

Consign to the

FOR YOUR LIVESTOCK

FOR TOP PRICES

SAUNAVA

gel, of Ann Arbor, were callers Thursday at the home of Mrs. Ru-

guests of the Edwin Hornings.

and family were Sunday evening

Mr. and Mrs. Walter Rothfuss

Mr. and Mrs. Elmer Bristle and

honor of Marjorie Wahl's birth-

Mr. and Mrs. Loren Hinderer in

to emon ent is rennib a bebneita

church, Kogers Corners, They also

daughter held at Zion Lutheran

bus liasW saiN saiM vabaus

BOVETAI - WEEKS AL THE DAVIS DOMO.

Several weeks with Mr. and Mra.

Tuesday, where she will

puada

uuez udior

uopiaus

AML

daughter,

Mrs. Carrie Wahl apent Sunday baptism of Mrs. Wahl's grand-

JIION REGISTRATION

Notice Is Hereby Given 5561 7 MONDAY, APRIL **Biennial Spring** Election

TOWNSHIP OF LYNDON To the Qualified Electors of the

ROEPCKE ROAD, RFD 2, GREGORY, MICHIGAN That I Will Be at My Home on

Each Day Until Saturday, March 5, 1955

EMMA GOODWIN. Last Day to Register for Biennial Spring Election **S26**

Lyndon Township Clerk.

to gradion mor bus .rM VIRETSVIAR Smbbsw to help them celebrate Mr. and Mrs. Gottlieb Rothman, stnert Friday with their parents, Mrs. Emily Vsetula of Owosso, and todia and to vitmat bus Mr. and Mrs. Willard Ponto of the Gottlieb Rothmans. of Jackson, was a Saturday caller

Herman Rothman, Fred Rothman

lay evening with Mr. and Mrs.

nonor of Byron's birthday. of Mr. and Mra, Don Leisinger in steaug rannib yabaud siaw , noz Mrs. Adolph Scheele of near Jackson, Artie, of Detroit, Mr. and Detroit, Mrs. Helena Martratt and

of Dr. Walter Moelz were Dr. and

Francisco, and Mr. and Mrs. Duane Mr. and Mrs. Walter Bohne of 'Mouc and Mrs. McConnaghay and ne Tuesday dinner guests were Mr. wife, of the U. of M., Ann Arbor. Jackson, and Prof. Vantine and Mrs. Powell Cottrille and wife, of

defore Duane left for camp on formed gried rota gabaruf? Bohne apent one evening last week with Mr. and Mrs. Welton Bohne

Runciman and family, of Stock-

Mr. and Mrs. Sylvester Parker and family, Mr. and Mrs. Gorald Arthur Wal being the 45th wedding anniver-sary-of their-parents-Mr. and Mrs. of Mr. and Mra. Kenneth Stan. tamily, and Mr, and Mrs. Arthur valz were Sunday dinner guests A. Mr. and Mrs. Lyle Walz and two weeks on turiough



D CO

WEN, & CLOTHING

ŝ)

眶

SNOLLIZINN 8,11 8475 BOLDON STEDA ADNE GROOTER SYNE IL SAVE ESOOND BADA ME BYA IL, B CODEBB.



I ui buunod siepio eut elbned ot

.190004 8uii07919000 erus-ciefos to countes tot esnodest zuoenninnisni to

earth-bound vehiole-and it's thrilling beyond It's an experience you've never had before in an

selling Buicks at a record rate. So you can see why, we're writing up orders and MOLOS

Buick the buy of the year, hands down. you look into the low pricing schedule that makes

Buick Sales Are Soaring

SPECIAL, to the high-Dowered CENTURY, to the extrapostig-woi out most liesbud end in of stad to sail D (2) PHU ! HODEA OF JOAN AND ADA MOU SUD AOF HENOUS MO! feld. And for two good reasons: (1) popular prices except two of the best-known ones in the smaller car Proof? Buick is outselling all other cars in America

Come in and check things for yourself. Once you spacious SUPER, to the custom-built ROADMASTER.

TOTAS ADATO NO *Dynaftow Drive is standard of Roadmaster, obsional as exten cost be happy till you're bossing your very own Buick. do-ond press that gas bedal-we believe you won't

XXIVE THUE BAA SEJIEOMOTUA SETTER HEHW

because oustomer orders are pouring in. - bib vertion of the 1955 cars when they did 1000 thing the Buick Instories stepped up pro-

the hour Vd retton gnittes e'tadt rao ''tod'' edt. - Aoiull It seems that just about everybody wants a 1955

Pest sellers last year. which moved Buick into the "Big Three notion s' and vou can see more of the reason why when Situdod ogud oft guiddot 2'ti tadt ,tad nige dobularity

Know why? Plenty reasons.

-and an even finer, softer, steadier ride. power. And room and comfort and luxury interiors Bold new styling, of course. And brilliant new V8

.wollany C doil Pldains - noisaiva But the big reason is a new magic from the field of

seob religion on any analysis of the model of the second s Twenty propellers inside this wondrous sutomatic-

One way, you get a lot more miles per sallon in -they switch their pitch.

normal driving and orginia.


buis wan a tag nov bna - labag ang ant no nwob gai You switch the pitch to another angle just by press

Abill of the year is Buick

renineva yobreut eronreria work erred. Jour eri set -WILTON BERLE STARS FOR SUICK

208 Railroad Street Chelses, Michigan Phone GR 9-6781.





and Mrs. Austin lene, Mr. and Mrs. Wilbur Booman days this week with their grand- and children, Russell Lee and Dar Grass Lake, are spending a tew Mr. and Mrs. Donald Bcoman

nt-9d-lliw-991109 bun Jao M-, 19a ents, Mr. and Mrs. Oscar Wolfe, in are asked to uttend pot-luck dinchildren spent one day lugt week Town Hall, on Wednesday, March at the home of Mrs, Boyce's par- 9 for dinner at noon. All members The Ladies 'Aid will meet at the Mr. and Mrs. Robert Boyce and OSEISUBT N

Park with her granddaughter and day afternoon with his parents, family, Mr. and Mrs. Maurice Mr. and Mrs. Walter Bohne, in day to make her home in Lincoln - Welton - Bohne spent - Satur was a Friday evening guest. man and Luella, of Sto Mrs. Aime Bouchet left Satur- to dackson on Friday.

man and Luella, of Stockbridge, Sunday here as the guest of Mrs. Mrs. Kenneth Carty took her W. C. Boyce, Mrs. Calista Rose mother and sister, Mrs. Alva Bee-Arbor, spent from Friday until for dinner. Mrs. Ethel Morrison of Ann and Mrs. Harry Hess, on Sunday tertained the latter's parents, Mr.

Mr. and Mrs. William-Hogan and Mr. and Mrs. Welton Bohne enhome of their daughter and family. Mr. and Mrs. Earl Beeman. apent Sunday and Monday, at the eallers of their uncle and his wife, day, Mrs. Homer Stofer and family were Sunday afternoon

Mr. and Mrs. Kenneth Carty Miss Lantis remaining until Mon- at New Baltimore.

of Mr. and Mrs. Willred Hadley, Schlosser and daughter, Thelma, Northland, Ann Arbor, were Sunday guests days with her sister, Mrs. Fred ton spent Friday in Detroit at Mrs. Walter Vicary spent several dolph Rohde and Mrs. Warren Wel-

.egbridge. of Mr. and Mrs. Victor Balmer, week-end with relatives in Stock-Mrs. Jessie Schulz spent the the atternoon with Mr. and Mrs. Sunday evening callers at the home

were Sunday callers of the Howard ner guests of Mr. and Mrs. Lau-Mr. and Mrs. Erwin Kilpatrick necki of Jackson, were Friday din-

Kyonjuey Mr. and Mrs. Wilbur Pluck made plant in Detroit, Friday.

Mr. and Mrs. Leigh Beeman. Wr. and Mrs. Stanley Bell of Sunday afternoon and evening with men from Jackson and Grass Lake,

Mr. and Mrs. Irving Root spent their home here.

Blists Roge. Mrs. Gerald Gauthier of Mr. and Mrs. Gorton Riethmiller Garl Heydlautt spent luesday eve-Mr. and Mrs. Gerald Gauthier of Of Detroit, spent the week-end at ning with Mr, and Mrs. Roy Miller Garden City, were Sunday after-

WATERLOO

and son, Dale, in Saline.

Rrs. Ray Morgan and daughters, of Mr. and Mrs. Robert Robbins Donald Proctor were dinner guests Dillman Wahl home Sunday after-

Donna Noah of Detroit, spent Sunday, Mr. and Mrs. Walter son, spent Sunday-with the week-end at the home of her Mrs. Kenneth Proctor, Sr., and Mrs. Clarence Lehman. Marente, Mr. and Mr. and Mrs. Mancy and Connie cally are the fight of the week and mr. and Mrs. L. Noah. Sunday, Mr. and Mrs. Walter son, spent-Sunday-with-Mr, and Iamily were Sunday dinner guests sauer and tamily and Mrs. Clarence Lehman.

Tuesday guests of Herbert and Kenneth Proctor, Sr.


pencer Boyce home. Frider Bauer were Mr. and Mrs. on Mr. and Mrs. Lawrence Rie-Stevie and Mary Jo Bott were Walter Bauer were Mr. and Mrs. menschneider Sunday afternoon.

Wild of Lake Orion, and Mrs. With her son and hi

DeBruyne and daughters, of Whit-

more Lake, were Sunday dinner Tuesday afternoon with her daugh-

Mr. and Mrs. Leigh Beeman guests of their parents, Mr. and ter, Mrs. William Henry Seitz, called Saturday afternoon at the Mrs. Will Otto.



DACE MEN

y


PACE TEN		THE CHELSEA STANDAR		Tot. taxes	Tot. taxes	HURSDAY, MARCH 3, 1955
ANNUAL TAX SALE	al al baicon to 2 4 - Tueimaria milas eras on a	Tet. taxes Years for Int. and Whish chugs. due Delinquent in said teription y B From To years Parcel 0 5 Inclusive dire. ets. FREEDOM TOWNSHIP	Tot. taxes Years for Int. and Which chrs. due Delinquent in said Pescription the F Prom To years Parcel of A Inclusive directs. NORTHFIELD TOWNSHIP	Years for Int. and Which chgs. due	Years for Int. and Which chrs. due Gai Delinquent in said Description 4 From To years	Vera for Tot, taxes Which Int. and Description H Prom To or Parcel 25 4 Inclusive dira etc. SYLVAN TOWNSHIP
In the Circuit Court for the County of Weshteensw in Chancery. In the Matter of the Petition of John B. Martin, Audhor General of the State of Michigan, for and in behalf of said State. SCHEDULE A TAXES FOR 1952 AND PRIOR YEARS	S 69°, 31′, 30″ E 558,60 ft in cent line of Macey Rd for a pi of beg: th S 1° 08′ Lot:	fown No. 3 South, Range No. 4 East wint in the S line of sec; th E 292.95	Town No. 1, South, Range No. 6 East Com at SW cor of sec; th N 88° 04' E 80; ft in S line of sec; th N 4° 46' W 480;44-ft for a pl of beg; th N 4° 46' W W 60 ft; th S 85° 14' W 117.09 ft; th SE'ly 51.48 ft in E'ly line of the Anni Arbor Railroad; th N 85° 14' E 103.91	Com at the NW cor of sec; th S 89^{d} 25' E 98.72 ft in the N line of sec for a pl of beg; th N 89° 25' E'511.74 ft in N line of sec; th S 20° 48' 80" E 160.05 ft in the W'ly line of the Ann Arbor Raliforad; th S 89° 25' W 836.93 ft; th	"Ardmore Gardens" The Wily 7.0 ft of Lot 21; the Eity boundary of said 7.0 ft being parallel to the Wily line of Lot 21 1952 3.66 "Calking Packard Street Subdivision"	1562.42 ft S of E&W 1/4 line, being a
for the sale of certain lands for taxes assessed thereon. No. V-1075 On reading and filing the petition of the Auditor General of the State of Michigan ANN ARBOR TOWNSHIP	S 1/2 of W 1/2 of SW 1/4 1052 100 20 00	32 LIMA TOWNSHIP Town No. 2 South, Range No. 4 East 24.82 AC of S 49.64 AC of E 99.28 AC f NW frl 4	of SW $\frac{14}{12}$ ig62 77.45 Com in the E line of sec at a pt which is 1715 ft N of E $\frac{14}{12}$ post of sec th W 202.73 ft for a pl of beg; th W 150 ft:	State St: th S 89° 25° E 200 ft th N 6° 50° 50° W 50 ft: th N 80° 25° W 25 ft: th N 94 ft to the pi pf beg, being a part of NW fri 4 0.61 1952 5.85 Com - 1 NF com - 5 th W 96 70 ft	Lot 85 1952 106.82 Lot 165 1952 85.99 Lot 27 "Orchard Creat Subdivision" Lot 27 "Packard Home' Sites" 1052 4.72 Tot 25 106.82	A strip of land 8 rds in width being 1.60 rds wide on each side of the following desc cent line beg in the following at a pt which is 728.75 ft S of the cent sec which pt is 18.55 chs N of the 20 2.70 A strip of land 2 rds in width the cent line of which is desc as beg on N line
proving for a decree in favor of the State of Michigan, against each parcel of land therein described, for the amounts therein appeified, claimed to be due for taxes, in- terest and charges on such such parcel of Lot 76, Garden Homes, Unrecorded Sul	Com at the NW for of S'14 of W 14 of SW 14 th N 97 (t 4 ins in the W line of sec for a pl of beg the E 16 rds and 9 0 ft th N 3 rds and 15 ft th E 12 rds and 4 ft; th N 12 rds and 4 ft; th W 18 11 18 rds and 10 ft; th S 8 rds and 1 ft; th be br W 10 rds and 2 ft; th S 8 rds and 1 ft; th	5 24.82 1952 18.07 a at NE cor of sec; th S 26 chs in E ine of sec; th W 5 chs for a pl of e_{F} ; th W 11.67 chs; th N 6 chs th E 1.67 chs; th S 6 chs to the pl of beg; eing a part of NE fri ϕ 6 7.00 1952 4.11	th def 95° 59' to the left 90 ft : th E 100 ft; th def 95° 59' to the left 90 ft to the pl of beg, being a part of NE frl $\frac{1}{2}$ 6 0.30 1952 92.64 70m at NW cor of sec; th N 39° 49' E 652.80 ft in N line of sec; th defl 95° 52' to the right 1176 ft in W line of	last-mentioned course; th-defi-825.25	Supervisor's Plat Number One" Lot 8 1952 10.96 "Washtenaw Club View Subdivision No. 2" Lots 834 & 835 & 839 to 842 incl. 1952 8.60 SALEM TOWNSHIP	post i th S 55 % W to a pt in the W line of sec which pt is 18.70 chs N of W 14 post 21 2.50 That part of W 14 of NW 14 lying N of
target and charges on such such parcel of hand, and that such lands be sold for the mounts so claimed by the State of Michigan. It is ordered that said petition will be brought on for hearing and decree at the March term of this Court, to be held at 1952 964 Lot 76. Garden Homes, Unrecorded Sul deso as follows, Com at NW work of sec th S 1° 24' 80" W 75 rds in W line of sec; th S 37° 57' E 253 ft for a ul obeg it h S 67' E 553 ft for a ul obeg it h S 67' E 289 ft th N 1° 24' 80" W 82.50 ft; th N 87° 57' W 239 ft th N 1° 24' 80" E 82.50 ft to pl of beg brought on for hearing and decree at the hear a part of W frl 1/2 of NW frl 1952 6.7	Com at E $\frac{1}{24}$ post of sec: th W 2493.20 ft In the E&W $\frac{1}{44}$ line for a pl of bes: th N 00° 15' W 264 ft: th W 82.50 ft: th NE S 00° 16' E 264 ft: th E 82.40 ft in the	$ \begin{array}{c} 4 & \text{of SE} \\ 9 & 80.00 \\ 14 & \text{of NW} \\ 15 & 40.00 \\ 14 & \text{of NE} \\ 14 & \text{exc com at SE cor of} \\ 15 & 40.00 \\ 18 & \text{free for a pi of beg ith W it rds 8.5} \\ 11 & \text{rds free for a pi of beg ith W it rds 8.5} \\ 11 & \text{th N 27 rds} \\ 13 & \text{free for a pi of beg ith W it rds 8.5} \\ 11 & \text{rds} 8.5 \\ 12 & \text{rds} 8.5 \\ 13 & \text{rds} $	hwy for a pl of beg; th continuing S'ly 185.06 ft in W line of hwy; th defi 84° 50' to the right 643.0 ft; th defi 95° 10'- to the right 186.06 ft; th defi 84° 50' to the right 643.0 ft to the pl of beg, being a part of E 1/2 of NE 1/4 Sec. 7 and a part of W 3/2 of NW 3/4 Sec. 8 Owned and occupied as one parcel	30° to the left 50 ft; th deft 82° 25° 80° to the left 200 ft to the pl of beg, being a part of NE fri 4 see 5 and a part of NW fri 4 Owned and occupied as one barcel	That part of E 1/2 of NE frl 1/4 lying S of Seven Mile Rd. 8 88:60 1952-54:90 All that part of the S 60.90 AO of W	1952 6.68
Ann Arbor in the County of Washtenaw Bate of Michigan, on the 7th day of Manch A. D. 1966, at the opening of the Court on that day, and that all persons interested in such lands of any part thereof, desiring to contest the Uan claimed thereon by the being a part of W fris. Java a part bava a part of W fris. Java a part bava a part of W fris. Java a part bava a part of W fris. Java a part bava a part bava a part of W fris. Java a part bava	16 0.50 1952 59.37 fo Com at the E 14 post of sec. th W 1995.50 ft in the E&W 14 line to the SE cor of W 14 of SW 14 of NE 14; th N 003 09' th Beg W 14 of SW 14 of NE 14; th N 003 09' th W 16 14 ft in the E line of W 19' th Sec. th Sec. th	at NW cor of sec: th S 1445.00 ft in the W line of sec: th S 1445.00 ft in the W line of sec: th SE'ly to a point the E line of NW 26 of NW 14 which	748 2.00 1952_274.98 That part of W ¼ of NE ¼ which lies NW of hwy 10 1052 2.95 NW of hwy 10 1.00 1952 2.95 2.95 Com at cent of sec ; th N 0° 21' W 1282.67 10 S 14 line; th E 294.66 in S	4 0.25 1952 89.99 SW ftl 14 of SW ftl 14, exc 4 AC in NW cor-said 4 AC being 674.90 ft E&W and 258.17 ft N&S also exc com at SE cor of sec 12, TSS R5E; th N 1° 80' E 1216.63 ft in sec line for a pl of beg; th S 87° 53' E 200.4 ft; th S 1° 43' 150 ft; th N 87° 52' W 290 ft; th N 1° 80' E 150 ft to pl of beg 7 35.65. 1952 43.85	E 1/2 of E 1/2 of NE fri 1/2	Town No. 1 South, Range No. 5 East W 78.4 AC of NE frl 14 E 77.26 AC of NW frl 14 1 78.40 SW 14 of SW 14 Beg in the W line of sec. at a 1952 45.08
State of Michigan, for such taxes, interest and charges, or any part thereof, shall appear in said Court, and file with the clerk thereof their objections thereto on or before the first day of the term of this before the first day of the term of this before the first day of the term of the before the first day of the term of the before the State of the State of the the term of the before the first day of the term of the before the State of the the term of the before the State of the term of te	5 00° 17 E 212.14 ft in the N&S 14 set line: th E 660.48 ft to the pl of bez. the being a part of W 1/2 of SW14 of NE the 16 3.20 1952 6-24	LODE TOWNSHIP	in S line of hwy; th S 132 ft; th W 66 ft; th N 132 ft to pl of beg, being a part of SW 1/4 of NE 1/4 17 -0.20 1952 16.69 V 1/4 of NW 1/4 of SW 1/4 17 20.00 1952 28.85	Beg in the N&S 1/4 line at a point which is N 00° 49' 80" W 885.26 ft from the S 1/4 post of sec; th N 0° 49' 90" W 1222.82 ft in the N&S 1/4 line; th S 45° 41' E 632.56 ft; th S 0° 1/5 E 762.20 ft; th S 87° 33' W 447.86 ft to the plof, beg, being a part of W 1/4 of SE 1/4	The N 42 ft of Lot 5 The N 42 ft of Lot 5 "Frederick's Addition to the Village Lots 9 and 10 Lots 16 and 21 1952 14.92	882.20 ft N of SW cor of sec; th N to the W 14 post of sec; th E in the Edw 14 line to the NE cor of NW 14 of SW 14 it h S 12.50 rds in the W line of NB 14 of SW 14; th E 224.20 ft; th Nily to a pt in the Edw 14 line which bit is 13
thereof the same will be taken as confessed and a decree will be taken as confessed prayed for in said petition. And it is further ordered that in pursuance of said decree the lands described in said petition for which a decree of saie shall be made. th S 1' 24' 30" W 50 rds in W line of the same said petition. And it is decree the lands described in said petition desc as follows. Com at NW cor of sec.	$\begin{array}{c} t & W & t_2 & of SW & t_4 & of NE + t_4 & th N & of Of \\ & W & 653, 25 & ft in the E line of W & t_2 & of of \\ & SW & t_4 & of NE + for a pl of bez; th N & de \\ & S & 0.4 & 0.5 & W & 12.14 & ft; th W & 661.44 & ft; th \\ & S & 0.4 & 1.7 & E & 212.14 & ft in the N6S & t_4 & S1 \\ \end{array}$	N 8.31 chns in width of the W 14 SW 4. exc 0.20 AC, said 0.20 AC exc as com at W 14 post of sec; th E 6.09 ins in the E&W 14 line; th S 89° E 1.50 ks; th E 8.04 chns; th N 50° 15' 1 chn to the E&W 14 line; th W in - E&W 14 line to the pl of beg also	The SE 1/4 of NE 1/4 exc 1.30 AC in NW cor said 1.30 AC desc as beg in the N line of SE 1/4 of NE 1/4 at a pt which is 277.73 ft E of the NW cor of SE 1/4 of NE 1/4 : th W 277.73 ft : th S 409.25 ft in W line of SE 1/4 of NE 1/4 : th NE'ly to the pl of beg also exc that part of the SE 1/4 of NE 1/4 occupied by Horses	$\begin{array}{cccccccccccccccccccccccccccccccccccc$	SCIO TOWNSHIP Town No 2 South, Range No. 5 East Com at E ¹ / ₄ post of sec; th N 152.8 ft in E line of sec for a pl of beg; th defl 90° to the left 207.5 ft; th defl 90° to the	th E on the E&W 14 line to the centor the sec th S 1085.00 ft in the N&S 14 line th S 52° 42' W 10 ft; th S 29° 36' W 890 ft; th N 85° 04' W 273 ft; th N 77° W 528 ft; th N 64° W 307.50 ft; th S 83° W 1020.50 ft; th N 72° W 09 12.95 AC desc as ber in the W line of
will be sold for the several taxes, interest and charges thereon as determined by such decree, on the first Tuesday in May there- after, beginning at 10 clock a.m. on said day, or on the day or days subsequent decree at the day or days subsequent decree at the day or days at the day of the there- after the day or days at the day of the there- after the day of the day of the there- the day of the day of the day of the there- the day of the day of t	$\begin{array}{c} \begin{array}{c} \text{con at sE cor of NE 1, of SE 1, th N \\ \text{ft in E line of sec for pl of beg, th th \\ \text{ft N 75 ft in E line of sec it W 150 ft } \\ \text{sc th S 75 ft in E line of sec it W 150 ft } \\ \text{sc th S 75 ft in E line of SE 1, of SE 1, } \\ \text{being part of NE 1, of SE 1, } \\ \end{array}$	to 1.03 AC, said 1.03 AC desc as com t the W 14 post of sec; th E 188.50 in the Edw V4 line for a pl of beg; E 213.44 ft in the Edw V4 line; th 239° E 94 lks to the center of the hwy i a SW'ly along the center of the hwy a point which is 222.51 ft S of and	shoe Lake Development Co's Shady Beach Subdivision's Recorded Subdivis- ion 18 14.16 1952; 37.96 13 AC of W 20 AC of NE 14 20 13.00 1952 22.77	Com-at-NE=cor of sec; th S 88° 33' W 1325.69 ft in N line of sec; th S 0° 05' E 903.19 ft for p) of beg; th S 0° 05' E 75-ft+th S 89° 39' W 162.75 ft, th N 0° 21' W 75 ft; th N 80° 39' E 16507 ft to pl of beg, being part of W $\frac{1}{4}$ of NE $\frac{1}{4}$	Fight 1068.3 ft; th defl 97° 38' to the right 209.35 ft in S line of hwy; th S 1035.49 ft in E line of sec to pi of beg, being a part of E $\frac{1}{12}$ of NE $\frac{1}{12}$ 19 5.00 - 1052 112.42 All that part of NE $\frac{1}{12}$ lying N of N'ly line of hwy U. S. 12 exc the W 1 rds	At S of the NW cqi of NE 1/ of SW 1/1 th S of the NW cqi of NE 1/ of SW 1/1 th S 12 f(th W 26 rds; th S 38.50 rds; th S 68° 26' E 27.95 rds; th S 70° 34' 30° E 20 rds; th N 4° 16' W 55.50 rds; th W 15 rds and 9 ft to the pl of beg, being a part of SW 1/4
thereto as may be necessary to complete the min of said lands and of each and every parcel thereof, at the office of the County Treasurer, or at such convenient place as shall be selected by him at the county seat of the County of Wishtenaw the N = 24'-30" W signal for a plot beg; th S = 24'-30" W = 250 ft; th S = 10'-24'- beg; th S = 24'-30" W = 250 ft; th S = 10'-24'- the S = 10'-24'-30" W = 250 ft; the S = 10'-24'- the S = 10'-24'-30" = 10'-24'-30" = 10'-24'-30'' = 10'-24''-30'' = 10'-24''-30'' = 10'-24''-30'' = 10'-30'' = 10'-30'' = 10'-30''' = 10'-30''' = 10'-30''' = 10'-30''' = 10'-30'''' = 10'-30''''''''''''''''''''''''''''''''''	Com at NE cor of sec; th S.62 rds in E 14' i line of sec for a pl of beg; th W 80 rds; tt i h S 24 rds; th E 50 rds; th N 24 rds in E line of sec to pl of beg, being a part of E $\frac{1}{24}$ of NE $\frac{1}{24}$ 1952 $\frac{1}{61.66}$	fr] 1/2 of NW fr] 1/2 31-78.84 1952 66.86 at the E 1/2 post of sec. th W in the	com at the cent of sec; th N 817.26 ft in the N&S ¼ line for a pl of beg; th N 133.87 ft in the N&S ¼ line; th S 89° 18' W 1668.84 ft; th S 00° 22' E 133.00 25 in the W line of E ft 14 of NW ft	Com at NE cor of sec; th S 88° 33' W $^{1325.69}_{-ft}$ in N line of sec; th S 0° 05' E 978.19 ft for pl of beg; th S 0° 05' E 75 ft; th S 89° 29' W 162.43 ft; th N $^{0}-21'$ W 75 ft; th N 89° 38' E 162.75 ft for 'pl of beg; being part of W 14 of	ber; th N 1° 20' 40" E 197.50 ft; th S 79° 39' 20"'E 1143.89 ft; th S 10° 20' 40"W-195.37 ft; th N 79° 39' 20" W 1113 ft to pl of ber, also exc com at E 4 post of see; th N 2° E 37 ft in E	11 86:05 Beg at the intersection of the cent line of N Territorial Rd with E line of W fri 30 of SW frield of sec 18; th S 468 ft in E-line of ∞ -fri - 30 of SW fri 4; th W 100 ft; th N 468 ft; th E 100 ft / to plot beg, being a part of W fri 14.
State of Michigan; and that the sale then and there made will be a public sale, and each parcel described in the decree shall be separately exposed for sale for the total taxes, interest and charges, and the sale shall be made to the person paying the full th S 1° 24' 30" W 55 ft for a pi of ber th S 1° 24' 30" W 50 rd; th S 1° 24' 30" W 50 rd; th S 1° 24' 30" W 55 ft for a pi of ber th S 1° 24' 30" W 55 ft for a pi of ber th S 1° 24' 30" W 55 ft for a pi of ber th S 1° 24' 30" W 52 d' 30" W 52 d' 30" W 52 d' 30" W 55 ft for a pi of ber th S 1° 24' 30" W 55 ft for a pi of ber th S 1° 24' 30" W 55 ft for a pi of ber	the E line of sec; th W 44 rds; th S 73 rds to the S line of sec; th E 44 rds to W the S line of sec to the pl of beg, being a part of E $\frac{1}{24}$ of SE $\frac{1}{4}$ Beg at the NE cor of W $\frac{1}{26}$ of NW $\frac{1}{4}$; th S $\frac{1}{28}$ 20.07 Beg at the NE cor of W $\frac{1}{26}$ of NW $\frac{1}{4}$; th S $\frac{1}{28}$ 20.07 Beg at the NE cor of W $\frac{1}{26}$ of NW $\frac{1}{4}$; th Beg at the NE cor of W $\frac{1}{26}$ of NW $\frac{1}{4}$; th Beg at the NE cor of W $\frac{1}{26}$ of NW $\frac{1}{4}$; th Beg at the NE cor of W $\frac{1}{26}$ of NW $\frac{1}{4}$; th Beg at the NE cor of W $\frac{1}{26}$ of NW $\frac{1}{4}$; th Beg at the NE cor of W $\frac{1}{26}$ of NW $\frac{1}{4}$; th Beg at the NE cor of W $\frac{1}{26}$ of NW $\frac{1}{4}$; th Beg at the NE cor of W $\frac{1}{26}$ of NW $\frac{1}{4}$; th Beg at the NE cor of W $\frac{1}{26}$ of NW $\frac{1}{4}$; th Beg at the NE cor of W $\frac{1}{26}$ of NW $\frac{1}{4}$; th Beg at the NE cor of W $\frac{1}{26}$ of NW $\frac{1}{4}$; th Beg at the NE cor of W $\frac{1}{26}$ of NW $\frac{1}{4}$; th Beg at the NE cor of W $\frac{1}{26}$ of NW $\frac{1}{4}$; th Beg at the NE cor of W $\frac{1}{26}$ of NW $\frac{1}{4}$; th Beg at the NE cor of W $\frac{1}{26}$ of NW $\frac{1}{4}$; th Beg at the NE cor of W $\frac{1}{26}$ of NW $\frac{1}{4}$; th Beg at the NE cor of W $\frac{1}{26}$ of NW $\frac{1}{4}$; th Beg at the NE cor of W $\frac{1}{26}$ of NW $\frac{1}{4}$; th Beg at the NE cor of W $\frac{1}{26}$ of NW $\frac{1}{4}$; th Beg at the NE cor of W $\frac{1}{26}$ of NE $\frac{1}{$	allroad to a point in the E line of the . c; th. N 2034.87 ft in the E line of . c to the pl of beg, being that part of .	81 5.11 1952 '8.32 com at cent of see; th N 679.39 ft in the N&S ¼ line for a pl of beg; th N 137.87 ft in the N&S ¼ line; th S 89° s	$\begin{array}{cccccccccccccccccccccccccccccccccccc$	of hwy to pl of beg also exc com at cent of sec; th N 0° 07' 20" W 88195 ft in N&S 14 line; th S 79° 29' 30" E 772.49	ftl $\frac{1}{12}$ of NW frl $\frac{1}{14}$ of sec 18 and a part of W ftl $\frac{1}{12}$ of NW frl $\frac{1}{14}$ of sec 19 $\frac{18}{10}$ $\frac{107}{1000}$ $\frac{1052}{28.74}$ Com at intersection of cent line of N Territorial Rd with E line of W frl $\frac{1}{12}$ of SW frl $\frac{1}{14}$ of sec 18; th W/ly 925 ft in cent of hwy for a pl of beg; th S 433.6 ft; th W/ly 125 ft in the N
straount charged against such parcel, and eccepting a conveyance of the smallest 24'.30" E 110 ft to pl of heg, being a undivided fee simple interest therein; or, if no percon will pay the taxes and N 1/3 of Lot 97, Garden Homes. Un- charges and take a conveyance of less recorded Sub., desc as follows, Com at than the entire thereof, then the whole WW concord, sec. th S 1° 24' 30" W 100	cent of the ditch to a point which is 374.22 ft W and S 1° 45'. W 95.00 ft Shi from the N 14 post of the sec 1 th N 1° 46' = 95.60 ft th W in the N line of Ber the sec to the pt of ber, being a part of in E 14 of NW 14 250 ft 10 km 14 14 ft 1052 ft 23 14 ft 1052 ft 23 150 ft 1052 ft	e E. ¼ of SE ¼ lying N of the Lake ore & Michigan Southern Railroad 34 67.88 1952 50.00 at the SE cor of sec; th N 542.89 ft the E line of the sec to the S line of e Lake Shore & Michigan Southern allroad; th SW ly in the S line of the F	19' W 1667.98 ft; th S 00° 22' E 137.13 ft in the W'line of E fri ¹ / ₂ of NW fri ¹ / ₄ th N 89° 20' E 1667.12 ft to the pl of beg, being a part of E fri ¹ / ₂ of NW fri ¹ / ₄ 31 5:26 1952 18:54 eg at SW cor of NE ¹ / ₄ of SE ¹ / ₄ ; th N	NE $\frac{1}{4}$ Com at NE cor of sec; th S 88° 33′ W $\frac{1325.69}{12}$ ft in N line of sec; th S 0° 05′ E 1128:19 ft for pl of beg; th S 0° 05′ E 75 ft; th S 80° 30′ W 181.8 ft; th N 0° 21′ W 75 ft; th N 80° 89′ E 162.11 ft to pl of beg, being part of W $\frac{1}{2}$ of	in arc of a circular curve to right of -22,978.33 ft-radius for a pl of beg; th E'ly 80 ft in arc of said curve; th N 10 20' 40" E 204.6 ft; th N 79° 29' 30"	ft; th E'ly 125 ft in cont of hwy to pl of beg, being a part of W ft l 37 of -SW ft l 37 sec 18 and a part of W ft l 37 of -SW ft l 37 sec 19 and a part of W ft l 37 of -SW ft l 37 sec 19 18 and a part of W ft l 37 of -SW ft l 37 sec 19 18 and a part of W ft l 37 of -SW ft l 37 sec 19 18 and a part of W ft l 37 of -SW ft l 37 sec 19 18 and a part of W ft l 37 of -SW ft l 37 sec 19 18 and a part of W ft l 37 of -SW ft l 37 sec 19 18 and a part of W ft l 37 of -SW ft l 37 sec 19 18 and a part of W ft l 37 sec 19 18 and a part o
parced of land cannot be sold for taxes, in- terest and charges, such parcel shall be passed over for the time being, and shall, on the succeeding day, or before the close ft: th S 1° 24' 30" W 56 ft: th N 87" 57' W 239 ft: th N 1° 24' 30" E 55 ft to the pl of beg, being a part of W fr 1962 4.90 1962 4.90 1962 4.90	The N -711.90 ft in the W line of E $\frac{1}{12}$ E of W $\frac{1}{2}$ of SE $\frac{1}{2}$ to the cent of hwy line for a pl of box; th N to the NW cor of of S $\frac{1}{2}$ of E $\frac{1}{2}$ of W $\frac{1}{2}$ of SE $\frac{1}{2}$; th E to the NE cor of the S $\frac{1}{2}$ of E $\frac{1}{2}$ of W $\frac{1}{2}$ of SE $\frac{1}{2}$; th S in the E line of La D = E $\frac{1}{2}$ of W $\frac{1}{2}$ of E $\frac{1}{2}$ of La	allroad to a point in the W line of the '4' of SE '4'; th S 152.69 ft in the W ne of the E '4' of SE '4; to the SW cor the E '4' of SE '4'; th E in the S line tha soc_to the pl of beg, being that tr of E '4' of SE '4' lying S of the ke Shore & Michtigan Southern Rails ad	106.7 ft in W line of NE ¼ of SE ½; th defi 88° 06' 15" to the right 408.30 ft; th defi 91° 53' 45" to the right 106.7 ft; th W 408.30 ft in S line of NE ¼ of SE ¼ to pl-of beg, being, a part of NE ¼ of SE ¼ 33 L00 1952 18.60 "Brockmore Court Subdivision"	NE 14 11 0.28 1952 6.23 Com at NE cor of sec; th S 38° 33' W 1325.69 ft in N line of sec; th S 0° 05' E 1203.19 ft for pl of beg; th S 0° 05' E 75 ft; th S 39° 39' W 161.48 ft; th N 0° 21' W 75 ft; th N 39° 30' E 161.8 ft to pl of beg, being-part of W	Com_at cent of sec; th N 0° 07' 20" W 881.95 ft; th S 79° 39' 20" E 802.04 ft for a pl of beg; th N 10° 20' 40" E 195.87 ft; th S 79° 39' 20" E 160 ft; th S 10° 20' 40" W 195.37 ft; th N 79° 89' 20" W 160 ft to pl of beg, being a part of W $\frac{1}{4}$ of NE $\frac{1}{4}$	E & W 27 10.00 1952 45.08 YORK TOWNSHIP Town No. 4 South, Range No. 6 East 146 of NE frl. 14 Beg at N 14 con of sec. th S (400 1052 90.11) 1952 90.11
second offer, or during such sale, the same cannot be sold for the amount afore- said, the County Treasurer shall bid off the same in the name of the State. Witness the Hon, James B. Breakey, Jr., Circuit Judge, and the seal of said Circuit, being a part of W fril 1/2 of NW fril 1/2	cent of the hwy, which point in 729.10 ft N of the SE cor of E 24 of W 24 of Beg SE 24; th W 19 along the hwy to the pillin of hex, being that part of S 19.00 E 24 of W 34.00 SE 24 lying N of the hwy 36 18.75 1052 32.36 Rea	the W line of sec to the N line of the Shore & Michigan Southern Ball- ad; th NE'ly in the N line of the ilroad to a point in the N&S 14 line; H N 1219.69 ft in the N&S 14 line; C	ot 21 1962 84.92	$\begin{array}{cccccccccccccccccccccccccccccccccccc$	S 10° 20' 40" W 195.37 ft: th N 79° 1 39' 20" W 160 ft to pl of beg, being a	20.00 1000 0100
Court of Washisnaw County this 80th day of December A. D. 1954. Courtersigned. Countersigne	Town No 4 South, Hange No. 4 East <u>Com-nt cent of sec: th E 586.05 ft in the</u> <u>E&W 1/1 line; th N 32 11' E 596.74 ft</u> for a bit of hear th N 322 11' E 596.74 ft	c center of the sec; th W in the E&W L line to the pl of beg, being that part I SW 1/4 lying N of the Lake Shore I -Michigan Southern Railroad 35-98,60 1952 116.18	ot 87 1952 - 7.58	of see to a point which is 2.42 chns S of the W 1/4 post of sec; th E 1148.40 It in a line parallel to the E&W 1/4 line the NE'ly to a point in the E line of W 1/4 of NW fri 1/4 which point is 55 ft N of the SE cor of W 1/4 of NW fri 1/4; th N to the NE cor of W 1/4 of NW fri 1/4; th N to the NE cor of W 1/4 of NW fri 1/4; th N to the NE cor of W 1/4 of NW fri 1/4; th N to the NE cor of W 1/4 of NW fri 1/4; th N to the NE cor of W 1/4 of NW fri 1/4; th N to the NE cor of W 1/4 of NW fri	20 0.72 1952 116.43 N 83 ft of Lot 20 Garden Homes Sub. (<u>unrecorded desc as follows com at NW</u> cor of E 1/2 of NE 1/2 sec; th S 1° 83' 40" W 627 ft on 3/2 line; th S 86° 56' 20" E 528 ft for a ul of beg; th S 86° 56', 20" E 239 ft; th S 1° 83'-40" W 83	V $\frac{1}{12}$ of SE $\frac{1}{12}$ Com at the SE cor of the sec : th N=18. O'' E \$51.82 ft in the E line of the scc: th S $\frac{1}{12}$ W 701.60 ft in the center line of the hwy for a pl of beg : th N $\frac{36^{\circ}}{54}$ W 732.88 ft : th W $\frac{323.60}{12}$ ft in the S $\frac{36^{\circ}}{54'}$ W 732.88 ft : th W
LUELLA M. BMITH, Clerk it: th: N I 24' 80" E' 82,50 ft to the pu of beg, being a part of W fri 36 of NW fri 36 10 1952 6.7(Lot 104, Garden Homes, Unrecorded Sub. desc as follows, Com at NW cor of sec th S 1° 24' 80" W 130 rdis in W line of th S 1° 24' 80" E' 82,50 ft to the pu 1952 6.7(Lot 104, Garden Homes, Unrecorded Sub. th S 1° 24' 80" E' 87' FT W 100 ft ft W line of	$ \begin{array}{c} \mbox{Com at NE cor of SE } 14 \ of SW \ 14: th \\ W \ 543.40 \ ft \ in : N \ line \ of SE \ 14 \ of SW \\ 14: th -8-63^\circ \ 38' \ 30'' \ W \ 204.70 \ ft \ th \ S \\ 60^\circ \ 48' \ 30'' \ W \ 580.10 \ ft \ th \ S \ 67^\circ \ 33' \ line \\ 30'' \ W \ 166.90 \ ft \ for \ a \ pl \ of \ beg \ th \ Show \\ SW'ly \ in \ the \ arc \ of \ a \ circular \ curve \\ \ Show \ \ Show \\ \ Show \ \ Show \\ \ Show \ \ \ Show \ \ \ \ \ \ Show \ \ \ \ \ \ \ \ \ \ \ \ \ \ \ \ \ \ \$	List (19 1) in the R&S 4 line to the L line of the Lake Shore & Michigan L uthern Railroad; th SW'ly in the S I he of the Railroad to a point in the W L he of the rec; th S 542.89 ft in the W L he of sec to the pl of ber, bring that L ht of SW 1/4 lying S of the Lake I hore & Michigan Southern Railroad L	bt 273 -1952 8.02 bt 298 -1952 8.02 bt 299 1952 8.02 bt 300 1952 8.02 bt 304 1952 8.18	a pl of beg; th S 660 ft in E line of W 14 of SE 14 th S 56° 30' W 25 dt at	11: th N 36° 58' 20" W 230 ft; th N 1 38' 40" E 83 ft to pl of beg; being a part of E $\frac{1}{2}$ of NE $\frac{1}{2}$ Com at N $\frac{1}{4}$ cor of sec; th W 461.77 ft in N line of sec for a pl of beg; th defl 89° 31' 45" to the left 462.36 ft; to th defl 89° 51' 45" to the left 462.36 ft; to	of the hwy; th N 48° 12' E 127.31 ft In the center line of the hwy to the pl of beg, being a part of the S $\frac{1}{2}$ of the SE $\frac{1}{2}$ 5.00 1952 $-\frac{94.65}{19}$
IN THE CIRCUIT COURT FOR THE beg ; th S 87° 57' E 292.63 ft ; th S 1° Structure Structure Structure COUNTY OF WASHTENAW 1/2 of NW fri 1/2 ; th N 87° 57' W 292.64 IN CHANCERY Structure In the Matter of the Petition of John B. - fri 1/2	to the left of radius of 2146.60 ft, th' chord subtending said arc being 117 ft in length and having a bearing of S 63° 50' 80" W: th N 24° 38' 80" W 200 rft; th N 63° 50' 30" E 117 ft; th S 24°. 38' 30" E 200 ft to the pl of beg, being Com a part of W 1/2 of SW 1/2	LYNDON TOWNSHIP WMN No. 1 South, Range No. 3 East L at the SE cor of sec; th N 1198-65 in E-line of sec; th N 61° 10' W 125 th N 33° 19' W 60.84 ft; th N 1° L	bt 333 1952 4.54 bt 387 1952 8.02 bt 391 1952 8.02 bt 391 1952 8.02 t 1952 3.02 3.02 bt 410 1952 3.02 bt 497 1952 3.02 bt 498 1952 3.02 bt 541 1952 2.26	beg, being a part of W $\frac{16}{12}$ of SE $\frac{14}{12}$ Com at S $\frac{14}{12}$ post of sec; th N 1044.7 ft in the N&S $\frac{14}{12}$ line; th def $\frac{58^\circ}{15^\circ}$ to the right 175 ft in cent of hwy for a pl of beg; th defl 90° to the pight 210.3	$\begin{array}{r} \text{ft} \text{ fd efl } 90^{\circ} & 02^{\circ} \text{ fo the left } 827.21 \text{ ff fl} \\ \text{th } \text{defl } 90^{\circ} & 17^{\prime} \text{ to the left } 681 \text{ ft ; th } N \\ 827.25 \text{ ft } \text{in } N \& S \\ \frac{1}{3} \text{ line : th } W & 506 \text{ ft ; th } W \\ 65.77 \text{ ft in } N \text{ line } \\ \text{of sec to } \text{pl of beg, being a part of } \\ NE \\ \frac{1}{3} \text{ of } NW \\ \frac{1}{3} \text{ km} \\ 26 \\ 5.08 \\ \end{array}$	931.50 ft in the S line of the scc for a pl of beg; th W 864.18 ft in the S line of the scc; th N 1° 07' E 970.20 ft; th E 506.77 ft; th S 86° 54' E 950.56 ft; th S 47° 53' W 312.82 ft in the center line of the hwy to pl of beg, being a part of the S $\frac{14}{20}$ of SE $\frac{14}{20}$
Martin, Auditor Ceneral of the State of Michigan, for and in behalf of said State, for the sale of certain lands for taxes assessed thereon. To the Circuit Court for the Gounty of Washtenaw, in Chancery: John B. Martin, Auditor Canast of the Y 294.10 ft; th N 12 24' 30" E 55 ft to	DEXTER TOWNSHIP Town No. 1 South, Range No. 4 East Com at the NE cor of sec; th W on the N line of sec 1126 80 ft; th S 13° 07' E 317.21 ft; th N 80° 35' E 159.30 ft for a Com	W 100 ft for a pl of beg; th S 77° L W 201.98 ft; th N 43° 43' W 100 ft; L N 74° 45' W 272.81 ft; th S 1° 42' E 0 ft to the pl of beg, being a part L SE $\frac{1}{4}$ 1 0.60 1952 3.26 L	bt 542 1952 2,26 . bt 568 1952 2,26 .	$ \begin{array}{c} \begin{array}{c} \text{your left 121.1 ft}; \text{th SW'ly 140.85 ft in } \\ \text{cent of hwy to pl of beg, being a part } \\ \text{of W } \frac{14}{14} \text{ of SE } \frac{14}{14} \\ \hline \\ \begin{array}{c} \text{23} \\ \text{Com at W } \frac{14}{14} \\ \text{post of sec}; \text{th N } 28^{\circ} 21^{\circ} \\ \end{array} \end{array} $	"Buena Vista" W ot 85 1052 70.46 E ot 86 1052 70.46 E ot 56 1952 9.80 W	$ \begin{array}{cccccccccccccccccccccccccccccccccccc$
State of Michigan and makes and files this pathion under, by virtue of and Sursuant to the provisions of Act. No. 206 of the Public State of Michigan of Act. No. 206 of the Public State of Michigan of Act. No. 206 of the Public State of Act. No. 206 of the Public State of Act. No. 206 of the Public State of Act. No. 206 of the Public	$ \begin{array}{cccccccccccccccccccccccccccccccccccc$	5 ft; th N 33° 19' W 80.84 ft; th N L 42' W 250 ft for n pl of beg; th S 73° L W 285.16 ft; th N 5° 53' E 45 ft; th 71° 26' E 264.07 ft; th S 21° 14' E 50 to pl of beg, being a part of SE 14 1 0.34 1952 3.26 At the SE cor. of sec; th N 1198.65 ft; t	t 851 . 1952 3.02 ($\begin{array}{cccccccccccccccccccccccccccccccccccc$	ot 57	14-of SW 14 of NW 14 exc 1.51 AC said 1.51 AC lying within the right of way limits of the Ann Arbor. Railroad and heing desc as com at the NW cor- of SW 14 of NW 14; th E S22.8 ft in the N line of SW 14 of NW 14 for a pl of beg; th SE'ly in the W'ly line of the Railroad to a point in the S
Acts of 1893, as amended, and Act No. 126 of the Public Acts of 1933, as amended.; 2. That Schedule A annexed hereto is the tax record required by the act first above mentioned and contains the description tion of all lands in the aforestid county upon which taxes, which were assessed for the W 35 rule; the N 11,89 chus to the Communication of the W 35 rule; the N 11,89 chus to the Communication of the W 35 rule; the N 11,89 chus to the Communication of the W 14 chus the tax to	E 36 ft; th S 20 ft; th W 36 ft to pl of beg, being part of W $\frac{1}{2}$ of SE $\frac{1}{4}$ ft; 7 0.02 1952 2.95 Beg at the SE cor of sec; th N $\frac{1}{9}$ W 14.47 chns in the E line of sec; th W 649.00 ft; th S 243.70 ft; th N 75° 63' W 40 -166.28 ft; th S 20° 21' tW 5.50 chns; th 21° S 20° 26' W 4.73 chns to the S line of	the E line of sec: th N-61° 10' W 126 T ; th N 33° 10' W 66.84 ft; th N 1° L W 250 ft; th N 21° 14' W 100 ft for L p) of beg; th S 69° 19' W 243.28 ft; L N 6° 63' E 53 10 ft; th N 55° 19' W 243.28 ft; L N 6° 63' E 53 10 ft; th N 55° 19' W 243.28 ft; L N 6° 63' E 53 10 ft; th N 55° 19' W 243.28 ft; L N 6° 64' E 53' 10 ft; th N 55° 19' W 243.28 ft; L N 6° 66' E 53' 10 ft; th N 55° 19' W 243.28 ft; L N 6° 66' E 53' 10 ft; th N 55° 19' W 243.28 ft; L N 6° 66' E 53' 10 ft; th N 55° 19' W 243.28 ft; L N 6° 66' E 53' 10 ft; th N 55° 19' W 243.28 ft; L N 6° 66' E 53' 10 ft; th N 55° 19' W 243.28 ft; L N 6° 66' E 53' 10 ft; th N 55° 19' W 243.28 ft; L N 6° 66' E 53' 10 ft; th N 55° 19' W 243.28 ft; L N 6° 66' E 53' 10 ft; th N 55° 19' W 243.28 ft; L N 6° 66' E 53' 10 ft; th N 55° 19' W 243.28 ft; L N 6° 66' E 53' 10 ft; th N 55° 19' W 243.28 ft; L N 6° 66' E 53' 10 ft; th N 55° 19' W 243.28 ft; L N 6° 66' E 53' 10 ft; th N 55° 19' W 243.28 ft; L N 6° 66' E 53' 10 ft; th N 55° 19' W 243.28 ft; L N 6° 66' E 53' 10 ft; th N 55° 19' W 243.28 ft; L N 6° 66' E 53' 10 ft; th N 55° 19' W 243.28 ft; L N 6° 66' E 53' 10 ft; th N 55° 19' W 243.28 ft; L N 6° 66' E 53' 10 ft; th N 55° 19' W 243.28 ft; L N 6° 66' E 53' 10 ft; th N 55° 19' W 243.28 ft; L N 6° 66' E 53' 10 ft; th N 55° 19' W 243.28 ft; L 50' 10 ft; th N 55° 19' 10 ft; th N 55° 10 ft; th N 55° 10' 10 ft; th N 55° 10' 10' 10' 10' 10' 10' 10' 10' 10' 10'	bt 864 1952 8.02 t 880 1052 3.02 t 880 1052 28.85 t 881 1952 28.85 t 882 1952 3.02 t 883 1952 3.02 t 883 1952 3.02 t 883 1952 3.02 t 983 1952 3.02 t 916 1952 3.02 t 023 1952 3.02	beg; th S 0° 10' W 164.14 ft in W ine of kec; th S 88° 58' 30" E 1326.96 ft; th N 0° 06' 15" E 164.14 ft in E line of S W $\frac{1}{40}$ of NW $\frac{1}{4}$; th N $\frac{1}{88^{\circ}}$ 58' 30" W 1326.78 ft to Di of beg, being a part of W $\frac{1}{40}$ of NW $\frac{1}{4}$; th N $\frac{1}{88^{\circ}}$ 58' 30" W $\frac{1}{25}$ 5.00 1952 30.96	SHARON TOWNSHIP Town No. 3 South, Range No. 3 East W ¼ of NW, frl. ¼, also the N 5 AC of W ¼ of SW ¼ 3 45.00 1052 46.52	When of the N $\frac{1}{2}$ of SW $\frac{1}{4}$ of NW $\frac{1}{4}$ W line of sec; th E 101.4 ft E of the W line of sec; th E 101.4 ft; th NW'ly in the E'ly line of the Railroad to the N line of SW $\frac{1}{4}$ of NW $\frac{1}{4}$; th W 101.40 ft to the plot beg 1052 42.59
the years mentioned therein, have remained unpaid for more than one year after they were returned as delinquent, the descrip- tion of all lands in said county heretofore bid off in the name of the State and thus held and upon which taxes which were submed submequent to the tax for which side lands were sold to the State have re- 594.66 ft to the E&W 14 line 180° 53' W 1472.66 ft to W line of soc; if S in W line of sec; Submed submequent to the State have re- 594.66 ft to the E&W 14 line to X sub- submed submequent to the State have re- 594.66 ft to the E&W 14 line if S in W line of sec; Submed submequent to the state have re-	rec; th S 82° E 17.56 chns in the S line of sec to the plot of box, being a part of N Fr SE 44 14 12 17.61 1952 101.04 AC Box, at the NE cor of sec; th S in the E a Hac of sec to a point which is 85 rds. and 3 ft N of the E 1/4 post of sec; th cor	part of the SE $\frac{1}{4}$ 1952 3.26 $rl \frac{1}{4}$ of N frl $\frac{1}{4}$ of NE frl $\frac{1}{4}$ exc 19 T) on the E end, said 19 AC being desc L follows: beg in the N line of sec at E point which is 1678.25 ft W of NE L of sec; th E 1678.25 ft to the NE L of sec; th E 723.60 ft in E line of t	1926 1962 2.26 1927 1052 2.36 1928 1052 3.02 1928 1052 3.02 1928 1052 3.02 1052 3.02 1052 1052 3.02 1052 1052 28.85	beg: th-N 17 rds; th W 16 rds; th S S 17 rds; th E 16 rds to the pl of beg, being a part of SE 1/4 S S The N-165 ft in width of SE 1/4 of SE 1/4 27 5.00 1952 24.07	20 40.00 1952 24.67 50 AC of W 34 of SW 34 1952 24.67 50 AC of E 34 of SW 34 1952 41.22 50 AC of E 34 of SE 34 1952 41.22 28 50.00 1052 43.70 Lot SUPERIOR TOWNSHIP 1052 43.70 Lot	upervisor's Plat No. 6. A Part of SW14, Sec. 28 T1S. R6E, And A Reptat Of Plat Of Mooreville" 100 S 33 ft in width of Lot 13 100 S 33 ft in width of Lot 13 100 A 4.84 13 exc the S 66 ft in width thereof 1952 2.63
 mained inpaid for more than one year after they were returned as delinquent, the pl of beg, being a part of NW 14 line to the pl of beg, being a part of NW 14 county which are delinquent for any in said county which are delinquent for any in trailment of taxes under the provisions of the act last above mentioned; That extended separately in said being part of SW fit be act 14. 	the E side of the Huron River; th. N'ly along said high water mark to a point 1/2 of in the N line of sec; th S. 82° E 17.56 chas in the N line of sec to the pl of 4; beg being g side of NE fel 1/2 exe Com	to the SE cor of N frl 4 of N frl L of NE frl 4; th Wily 650,60 ft in S e of N frl 4; th Wily 650,60 ft in S c of N frl 4; th Wily 650,60 ft in S L th NWily to the pl of ber 6 25,72 1952 15.16 ("Bruin Lake Shores" 1952 2.81	t 967 t 1002 t 1002 t 1003 "Leocadia Park Subdivision" t 136 "Lincoln Realty Co. Horseshoe Lake	In the W line of sec to the N'ly line of C. L.S. & M.S. Rallroad for a pil of heg. th N 859.66 ft in the W line of sec to the center of the county ditch; th defi 88° 41' to the right of 50° ft along the cent of the ditch of the N line of sec to	Town No 2 South, Range No. 7 East om at S $\frac{1}{4}$ post of sec; th N 700 ft in N&S $\frac{1}{4}$ line for a pl of beg; th E 254.5 ft; th S 700 ft; th E 259.4 ft in S line of sec; th N 5° 30'30" E 232.53 ft; th E'19-128.47 ft in the sec of colority	041.50 ft in the W lino of the sec for a pl of beg; th N 88° 20' E 115.50 t; th S 40 ft th S 89° 20' W 115.50
effectule against each description of said lands therein contained are (a) the total come at NE cor of sec; the 5 454.06 ft in description for the non-payment of which the mame may lawfully be sold at the next annual tax sale, (b) interest computed thereon an provided by law to the first cay of May, paxt ensuing (c) a collection	$\begin{array}{cccccccccccccccccccccccccccccccccccc$	Image: State of the s	$\begin{array}{c c c c c c c c c c c c c c c c c c c $	being nil that part of NW 14 of SW 14 lying W of the L.S. & M.S. Railroad and all that part of W 14 of NW 14 lying S of county ditch and W of the L.S. and M.S. Railroad, 20 9.30 1052	57° 80' 30" E 21.24 ft; th N 9° 50' 60" E 653.0 ft; th S 75° 47' E 67.68 ft; th N 20° 32' 30" E 435.86 ft; th N 16° 48' Co 30" E 406.39 ft; th N 27° 05' E 434.7 ft; th N 10° 21' E 143.16 ft; th N 86° 35' E 84.03 ft; th N 6° 07' 30" V 52.70 ft; th N 13° 57' 50"	t: th N 40 ft in W line of the sec o the pl of beg, being a part of W $\frac{4}{2}$ f SW 4 m at W $\frac{1}{2}$ 1952 -37.05 m at W $\frac{1}{2}$ 1952 -37.05 m at W $\frac{1}{2}$ 1953 ft in he W line of sec; th E 215 ft for a pl f beg; th E 100 ft; th N 125.26 ft; h W 100 ft; th S f26.26 ft to the pl
fee of four per cent and (d) 41.60 for interpret and charges are valid, delinquent and unpaid, and have remained delinquent and Lot 5 Lot 8 Lot 5 Lot 8 Lot 5 Lot 8 Lot 5 Lot 6 also the W 34 of the 15 ft strip of	99 ft in raise line; th N 73° 27' W 1072.80 ft; th S 82° 55' 20" E 517.9 ft in cent of Dexter-Pinckney Ed for a prof SW14 beg; th S 57° 04' 40" W 455.17 ft; th S 73° 67' 10" E 105.53 ft; th N 57° 04' W 14 40" E 386.33 ft; th N 32° 55' 20" W 86 of tin cent of hwy to pl of beg, being a Beg a part of NE 14.	wn No. 4 South, Range No. 3 East of NE-14 19 40.00 1952 45.34 18 80.00 1952 101.36 the E 14 post of acc 19; th E D9 19 40.00 acc 19; th E D9	$\begin{array}{c ccccccccccccccccccccccccccccccccccc$	In the W line of sec to the SE'ly line of the L.S. and M.S. Railroad for a pl of beg; th S in the W line of sec to the SW cor of NW 14 of SW 14 th E to the SE cor of NW 14 of SW 14 th N to the NE cor of NW 14 of SW 14 th N	11; th N 25° 24' 30" W 115.44 ft; th N $8^{\circ} 51' 30" E 127.33 ft; th N 80° 52' W Con 1327.2 ft in E&W 1/4 line to cent of sec; 1 th S-0° 49' W 1070 ft in N&S 1/4 line 2 to pi of beg, being a part of SE 1/4 t \frac{1}{9} 53.00 1052 63.70 t$	S 0.80 1052 2.44
the sale of the aforenaid parcels of land against which they were assessed and are extended in said schedule at the next an- nual tax sale for the non-payment thereof. and that the said taxes, interest, collection fee and expenses so extended in said Beg in N line of Lot 26 at a point which	Com at NE cor of sec; th N 4° 13' 40" E E 4 99 ft in range line; th N 73° 27' W 10 t 1072.80 ft; th S 82° 55' 20" E 597.9 ft of S	AGT, 875 ft in the E&W 14 line of sec L AGT, 875 ft in the E&W 14 line of sec L Co in of beg, being a part of the W 14 L SW 14 sec 20 and a part of the E 27,75 L	$ \begin{array}{c ccccccccccccccccccccccccccccccccccc$	14 to the center of the county ditch; the defl 90° 86' to the left 207.38 ft in the center of county ditch to the SE'ly line of L.S. & M.S. Rallroad; the SW'ly along the Rallroad to the pl of ber, being fill that part of W 14 of NW 14 lying E of the ISS & M.S. Hallroad and	$\begin{array}{cccccccccccccccccccccccccccccccccccc$	a with $\frac{3}{4}$ b W $\frac{3}{4}$ of the following desc land, com t W $\frac{1}{4}$ post of sec; th E 570.60 ft in & W $\frac{1}{4}$ line for a pl of beg; th N $\frac{3}{6}$ W $\frac{1}{7}$ for a t; th E 580 ft; th S ¹ y a point in the E & W $\frac{1}{4}$ line which int in the E of the W $\frac{1}{4}$ line which int in the E of the W $\frac{1}{4}$ line which
in described constitute a valid lien upon each of the maid several parcels of land described in maid, achedule as therein and against which extended in favor of the people of the State of Michigan, the pay- ment of which lien this court may enforce as preferred or first claim upon, such Alightsta Townstrum	*Addition to Portage Lake Resort" / 454	the E&W 24-line; th N 30° 81' E Lo ft along the hwy for a pl of ber; in N 80° 81' E 100 ft; th W 297.60 ft the shore of the pond; th S'ly along Lo shore of the pond; the S'ly along Lo	1952 8.02 1952 8.02 754 1952 763 1952 1952 4.54 763 1952 1952 4.54 1952 4.54 1952 4.54 1952 4.54 1952 4.54 1952 4.54 1952 28.85	of NW 1/ of SW 1/2 lying S of the L/S. & M.S. R.R. 29 28.25 1052 36.88 it at SE cor of W 1/2 of SE 1/2; th N 106.40 ft in E kine of W 1/2 of SE 1/4; th N th SW'ly to a point in the S line of sec.	m at W 14 post of sec; th S 221.82 ft of n W line of sec for a pl of beg; th lof 10° to the left 200 ft; th defl 00° to the of the right 26.00 ft; th defl 90° to the line of the right 26.00 ft; th defl 90° to the line of the right 26.00 ft; th defl 90° to the line of the right 26.00 ft; th defl 90° to the line of the right 270.83 ft; th defl 90° to the he right 470.81 ft; th defl 90° to the line of the right 270.91 ft; th defl 90° to the line of the right 270.91 ft; th defl 90° to the line of the right 270.91 ft; th defl 90° to the line of the right 270.91 ft; th defl 90° to the line of the right 270.91 ft; th defl 90° to the line of the right 270.91 ft; th defl 90° to the line of the right 270.91 ft; th defl 90° to the line of the right 270.91 ft; th defl 90° to the line of the right 270.91 ft; th defl 90° to the line of the right 270.91 ft; th defl 90° to the line of the right 270.91 ft; th defl 90° to the line of the right 270.91 ft; th defl 90° to the line of the right 270.91 ft; th defl 90° to the line of the right 270.91 ft; th defl 90° to the line of the right 270.91 ft; th defl 90° to the line of the right 270.91 ft; th defl 90° to the line of the right 270.91 ft; th defl 90° to the line of the right 200° to the right 200°	bes, being a part of NW fri $\frac{1}{24}$ $\frac{3}{100}$ bes, being a part of NW fri $\frac{1}{24}$ $\frac{3}{100}$ bes, both $\frac{1}{100}$ bes, $\frac{1}{100}$
Town No. 4 South, Range No. 7 East Wherefore your petitioner prays: Town No. 4 South, Range No. 7 East Wherefore your petitioner prays: That within the time provided by law ride and 10 ft in the E line of sec. the N store the score that the court may determine and decree that the score that the structure the score that the score and the score t	Lot x 1952 66.21 ft 1 Lot 9 1052 6.48 NW Lot 26 and 27 1952 81.87 The W 40.08 ft of S-120-ft of Lob 67 N 16 1952 6.48 1952 6.48 S-56	to the pl of Beg, being a part of Lo 28 20.00 1052 53.64 Lo 28 20.00 1052 53.64 Lo AG of NB 14 1052 1052 105	$\begin{array}{c ccccccccccccccccccccccccccccccccccc$	A beg, being all that part of W 1/2 of 1 30 1.50 the Rational file and 1.50 the Rational file beg at NW cor of SE 1/4 of SE 1/4 it h E h SW 1/2 to a point in the W ine of SE 1/4 if Beg h SW 1/2 to a point in the W ine of the SE 1/4 if Beg h SW 1/2 to a point in the W ine of the SE 1/4 if Beg h SW 1/2 to a point in the W ine of the SE 1/4 if Beg h SW 1/2 to a point in the W ine of the W ine of the SE 1/4 if Beg h SW 1/2 to a point in the W ine of the SE 1/4 if Beg h SW 1/2 to a point in the W ine of the W ine W ine of the W	17.73 ft; th defl 00° to the left 25 17.73 ft; th defl 00° to the right 25 to the m W line of swet to the pl of box, are clug a part of SW fri $\frac{1}{4}$ at W 14 post of mac; th S 401.82 ft ft w 14 post of mac; th S 401.82 ft ft two find of wee; th defl 90° to the ft	11.85 ft in the E line of W fri $\frac{1}{2}$ 01 W fri $\frac{1}{4}$ th N 88° 18' W 736.40 ft the SE'ly line of the Lake Shore it Michigan Southern Railread; th Ely along said SE'ly line to A int which is N 82° 18' W 73.62 ft om the pi of beg ith S 82° 18' L 53.62 in the rid of beg ith S 82° 18' L 53.62
b. That within the time provided by the State of Michigan againat each as therein extended; b. That within the time provided by the State of Michigan againat each as the state of Michigan againat each be state of said lands for the payment of Com at E 1/2 point of sec; the W 22 rds; the S 100 ft; the E 22 rds to pi of bey bey being part of E 1/2 of SE 1/2 1 3.75 1952 36.21	Lot 138 1952 86.18 N 35 Tot 130 and 140 1052 7.28 0.50 Jot 145 1952 4.30 th S Jot 145 1952 4.30 th S Lot 146 1952 4.39 th S Lot 156 nd 1952 7.28 th S Lot 156 nd 1952 7.28 th S Lot 156 nd 1952 7.28 th S Lot 157 1952 7.28 th S 70 Lot 157 1952 7.28 S 70 Lot 229 1952 7.28 S 70	AC of NW $\frac{1}{12}$ exc 0.50 AC, wild, Lot AC dence an corn at NW cor of sec; Log S 16,60 rds in the W line of sec for Log of bec; th E 50 rds; th S miss; Log W 10 rds; th N 8 rds in the 3V line Log the sec to the pl of beg 84 34.50 195 AC of NW 1/2	220 1952 4,54 15 241 1952 4,54 15 320 1962 4,54 16 324 1962 3,63 18 342 1962 3,02 86 386 1062 4,54 N 408 1962 4,54 N	ving N of the Railroad and S.O. 1052 reg at SIE cor of sec; th W in S line of the to the SW cor of E 14 of SIE 14; th 366.40 ft in W line of E 14 of SIE to SW.	$\begin{array}{c} 268.65 \text{ ft}; \text{ th } W 480.12 \text{ ft in E&W } \\ \text{no to pl of box, being a part of SW} \\ \frac{18}{14} \text{ of SE } \frac{2.67}{1052} \text{ 04.45} \end{array} \\ \begin{array}{c} \text{Com} \\ \text{E} \\ \text{M} \end{array}$	fri 1/2 of SW ful 1/2 6 8.78 1051 17.55 1052 34.77 Total 52.32 At N 1/4 post of sec; th S 88° 05' 996.60 ft in the N line of sec for 5 of beg; th S 68 46' W 1205.77 ft; th 88° 10' 10' 10' 10' 10' 10' 10' 10' 10' 10'
lection fee and expenses, as computed and extended in said schedule against the several parcels of land thereis provide that in de- beg, That said decree provide that in de- fant of the payment so ordered of the averal sums computed and extended the payment so ordered of the compation society of sectors of the sector of the payment so ordered of the compation society of sectors of society of sectors of society of s	Lot 237 1952 2.08 Lot 272 1952 4.89 "Pleasant Beach Addition in t tot 12 900 Lot 12 1952 56.24 "Portage Lake Resort" 1952 56.24 pl o Lot 12 1952 56.24 pl o Lot 1052 56.24 pl o 0	at W 1/2 post of sec : th E 500.40 ft. Lot the E&W 1/2 lines th NW'1/2 nlong the Lot the E&W 1/2 lines th NW'1/2 nlong the Lot y to a point in the W line of sec to the Lot 127,10 ft lin the W line of sec to the Lot of beg, being a part of the NW 1/2 34 6.28	$\begin{array}{c ccccccccccccccccccccccccccccccccccc$	the pl of beg, buing all that part of M of SE M lying S of the Hailroad 30 30.50 1962 30.76 Beg 4 AC of E M of NE M , also beg at 13 10 SE cor of the N 63 AC of E M of 4 at the W 25 ft in S line of sali 40 at the S ft in S line of sali 80	SYLVAN TOWNSHIP WIN No. 2 South, Range No/ 3 East In W. line of sec at a point which is 21 ft S. of W 14 post of sec; th N. 58 ft in W line of sec; th S 77° 18' W 107.58 ft :: th S 26° th S 77° 18' W 107.58 ft :: th S 26° th S 77° 18' W 107.58 ft :: th S 26° th S 77° 18' W 107.58 ft :: th S 26° th S 77° 18' W 107.58 ft :: th S 26° th S 77° 18' W 107.58 ft :: th S 26° th S 77° 18' S 107.58 ft :: th S 26° th S 77° 18' S 107.58 ft :: th S 26° th S 77° 18' S 107.58 ft :: th S 26° th S 77° 18' S 107.58 ft :: th S 26° th S 77° 18' S 10° th S 70° th S 70° 18' S 10° th S 10° th S 10° th S 70° 18' S 10° th S 10° th S 10° th S 70° 18' S 10° th S 1	$\begin{array}{cccccccccccccccccccccccccccccccccccc$
against said lands in said schedule, the mid several parcets of land, or such in- terest therein as may be necessary to matisfy the amount decreed against the same, shall severally be sold as the law provides;	Lot 41 "Wpodland Beach" 1052 61.22 Lot 11 "Sch Town No. 3 Houth, Range No. 4 East SW 1/4 of E 1/2 00 00 100 28 1/4 Tow	12 hwnlbe's Twin Lakes Subdivision" 18 & 14 NORTHFIFLD TOWNSHIP vn No. 1 South, Range No. 5 Kood Lot Lot Lot Lot Lot Lot Lot Lot	628 1062 4.54 off 745 1962 3.02 42 760 1952 2.26 lir 796 1962 2.26 lir 811 1962 4.64 legg 841 1962 4.64 legg	U. S. 112; th NE'ly 28.19 ft to the N line S line of acc; th N 626.40 ft in the E a of the sec to the pl of heg 31 64.86 1052 104.55 th the NE'ly cor of Lot 20.45 th A sec.	part of SW 1/4 nut hat part of Reir Lot 10 Sylvan Ea. Outlo as, which lies in see 5" 1052 4.96 N	t W of Lot 16, unrecorded plat, desc follows, com at S $\frac{1}{4}$ post of sec; the $\frac{1}{4}$ body of sec the $\frac{1}{4}$ body of sec the $\frac{1}{4}$ body of sec the $\frac{1}{4}$ bod
cther and further relief in the premises as to this court may seem just and equitable. And rour petitioner will ever pray, etc. Dated : December 25, 1956;	Sw fri $\frac{4}{2}$, $\frac{6}{2}$ or 10 AC, finit 10 AC defection Comma comman AS $\frac{1}{2}$, $\frac{1}{2}$ cont of acait h N 80° 06' [in the 36" W 1466.10 ft in the B line of sec. the for a plof berg; th B 80° 27' 00" W the 886.47 ft; th N 8° 57' 40" E 643.75 ft; th N.77° 50' 17" E 508.48 ft; th 'S 00° th d 05' 02" W 758.74 ft to the plof berg, 134° of a 5.52 AC, said 8.52 AC does not 10' 4	At NW cor of sec; th Fily 387.00 ft Lot the N line of sec; th defi 90° 04' to Lot right 184.85 ft; th defi 50° 54' to Lot ing SW is 30 ft in the same course; Lot for 5 36' to the left 43 ft; th defi -Lot of 1 5° 36' to the left 43 ft; th defi -Lot	916 1962 2.26 ft 1052 1052 1052 1052 1052 1052 1052 1052	i th E'ly 07.50 ft in the N'ly lines of nit ta 20 & 21 to the pl of bek, being a the ry of Lots 20 & 21 in the E'ly lines of Lot 20 nt e SW	it line bea in the S line of sec at a B in the S line of sec at a B i the S line of sec at a B i the NE'ly to a pt in the N&S $\frac{1}{2}$ of which pt is 270.42 ft N of the S $\frac{1}{4}$ Part it of sec, being a part of E 14 of Part	: th N 27° 29' 16" W 107.84 1; th 62° 21' 45" E 55.87 ft; th S 0° 00' 21 ft to the pl of beg, being a PAU W 14 of SE 14 1052 6.42 of Lot 24, unrecorded plat, dosc 68 Dug, construction of th N
JOHN E. MAETIN, Auditor General of the 945 ft to pl of beg, being a part of E Brate of Michigan, for and in behalf of 11 1/2 of SW fri 1/2 and State.	Deg at S 4 post of sec in N 431.20 ft the	right so fy; th S'ly s ris to the pl lock, being a part of NW fri 1002 10.78 Lot 1	1950 2.35 20 1952 2.26 90° 010 TOTAL 4.61 1962 4.54 1.61 1952 2.26 1.952	th def 90% to right 97.5 ft; th def to right 50 ft; th def 90% to right o rt to the pil of beg, being a part of at 1952 \$8.74	rip of land 21/2 rds wide being 1/4 th 1 wide on the rds wide being 1/4 th 1 to cent line bog in the N&S 1/4 line a pt which is 274.57 ft N of S 1/4 line t of see th METP to the rest in the set	$\begin{array}{cccccccccccccccccccccccccccccccccccc$

Lot Lot Lot Lot Lot Lot

lot lot

Lot 184

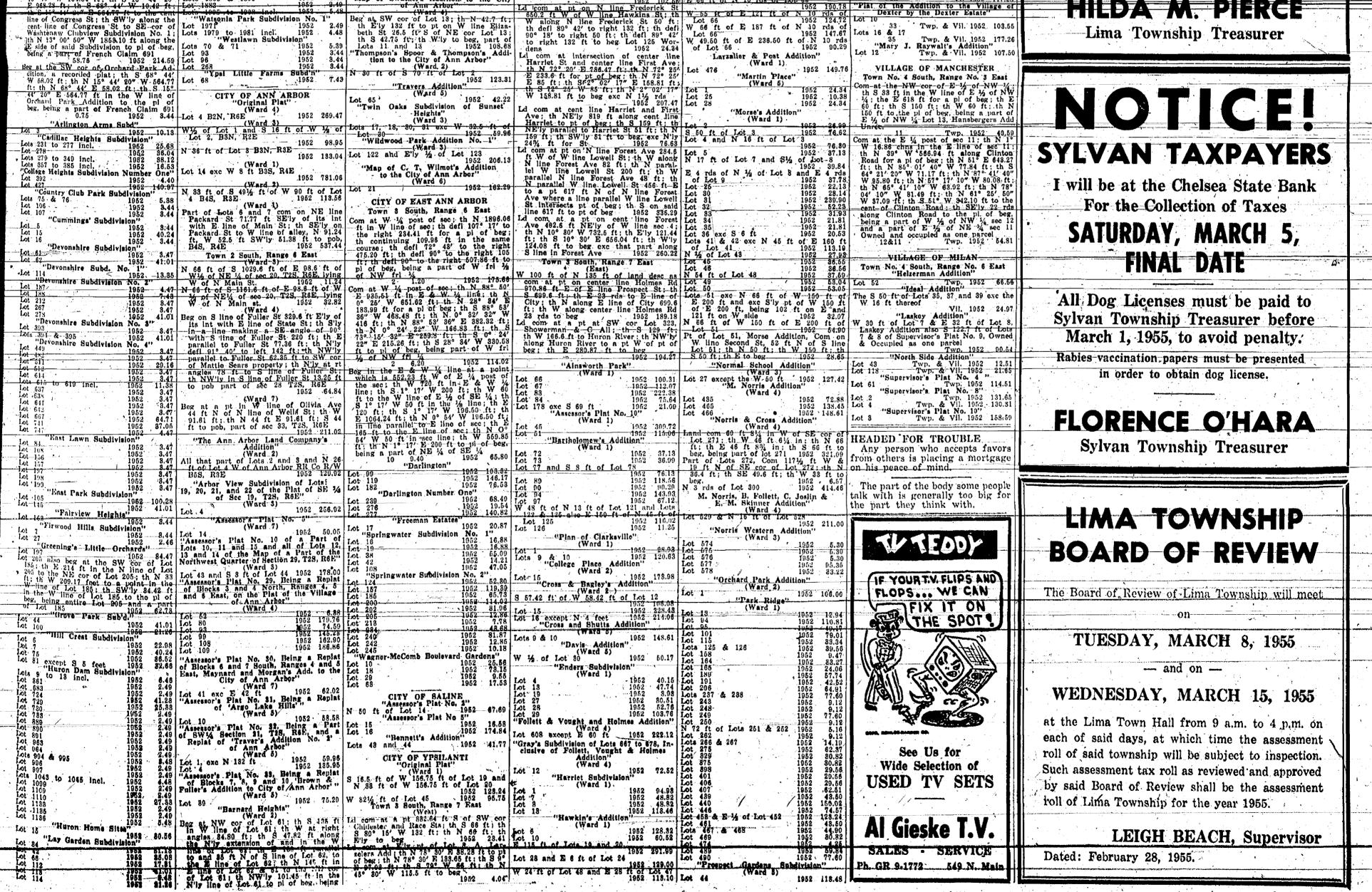
Lot Lot Lot




TUURSDAY, MARCH 8, 1955

ي. ھين دون


	THURSDAY, MARCH 0, 10	00	and the second	THE CHELSEA STANDA	RD, CHELSEA, MICHIGAN	معدور من معدود من معدور من مع معدور معدور مع	DAOD DY DE
	Years for Int. and	Tot. taxe	Tot. taxen Years for Int. and Which engs. due Description to the From To years or Parcel 0 5 d Inclusive dirs. ets.				PAGE ELEVE
	Which cars. due Delinquent in said	Dencalution Ha Bi Delinquent in said	Years for Int. and Which ehgs. due	Tot. taxe Years for Int. an Which chas. du	Tot. taxes Years for Int. and Which chrs. due Description & B Delinquent in said Description & From To years or Parcel 0.5 < Inclusive dirs. cts.	Tot. taxes Years for cbgs. due	
	Description & Inclusive dira dia	or Parcel 0 d A Inclusive dirs. cts	a Description of a From To years or Parcel 0.5 < Inclusive dira ets.	Description & Prom To year	d B. Description & Description To years	Years for chgs. due Which in said Description y to From To Int. and or Parcel 0.5 ≤ Inclusive dirs. cta.	SYLVAN TOWNSHIP
	VPSILANTI TOWNSHIP	YPSILANTI TOWNSHIP Town No. 3 South, Range No. 7 Past	CITY OF ANN ARBOR	CITY OF YPSILANTI	CITY OF VERILANTI	or Parcel 05 4 Inclusive dirs. cta.	
e	W 160 ft Lot 38. unrecorded plat, desc as W 160 ft Lot 38. 4 post of sec; th N	"Lay Garden Subdivision" S S ft of the E 45 ft of Lot 175 and the	"Barnard Heighta" (Ward 2)	Town 3 South, Bange 7 East (Went)	"Hunter's Addition" (Ward 5)	"Prospect Park Subdivision"	BOARD OF REVIEW
1) 	follows, the 689, 30 ft, in the B, 104 800 891 47' E 689, 30 ft, in N 0* 09' W 800	Lot. 228 Lot. 288 Lot. 268	entire Lot 61 and part of Lots 60 & 62 1952 245.79	Ld com at pt on E line First Av	e Lot 17 except the S 5 rds 1952 137.84. Part of Parcel 8, Com at Intersection of	Lot 149 (Ward C) 1952 24.55	Notice is hereby given to all persons liable to assessment
	fi; th N 89 s 89 47 W 100 ft in the	Lot 48 A. Nicholl's Huron River Hills"	7 "Boulevard Heights" (Ward 2)	th S parallel S line Michigan Ave 182 ft th S parallel First Ave 99 ft; th V	E line of Grove St and N line of Lot 102 th E'ly along N line of Lot 102.	Part (Lots 53, 54, 55, 56, 57 & 58) of He W. Largelera's Addition"	Notice is hereby given to all persons liable to assessment for taxes in the Township of Sylvan, Washtenaw
•	S line of W 1/2 of SE 1/4 1952 5.80	Lots 49 to 58 incl. 1952 11.15 Normal Heights Bubdivision"	Lot 12 Lot 27 exc N 6.87 ft of Lot 28	along E line First Ave 99 ft to be	House the defi 11° 22' to right 79.78 (t: th defi 108° 22' 30° to right 80 (t: th defi 108° 22' 30° to right 80 10° 21° 40 40° 71° 87' 80° 1000 K	Lot 14 (Ward 1) 1962-114.96	County, State of Michigan, that the assessment roll of said township, as prepared by the undersigned, will
-	E 15 ft of Lot 56, unrecorded pink 89° E accom at 5 1/2 post of sec ; th N 89°	South Devonabire; Subdivision"	Bowers Addition"	Land com at pt on E line First Av	e Grove St 80.08 ft to beg 1952 64.66	(Ward 5)	be subject to inspection at the Sylvan Town Hall,
·	th N 0° 09 W 2907.82 ft; th N 628-21/	Lot 48	Lot 7 and part of Lots 6 and 6 beg at	E 182 ft th N 182 ft th W 182 ft th S 182 ft to beg 1952 109.8	B 22 ft of N 181.5 ft of Lot 113 & W	Lot 121	Village of Chelsea, on
-	10" 21' 45" E 19.09 ft: th S 15 ft; th N 62° 21' 45" E 19.09 47' W 15 ft; th 98.68 (t) th S 89° 47' W 15 ft; th	Lot 47 Lot 52 1952 8.47	State St 72 ft 8 ins, W 96 ft 5 ins, S 72 ft 8 ins, E 96 ft 5 ins to beg	Id com at pt on E line First Ave 10 ft N of N line Frederick St; th J	S 75 ft of E 165 ft of W 368 ft of Lot 115 1952 234.27	S 68 ft of E 35 ft of Lot 10	TUESDAY, MARCH 8, 1955
	N 0° 09' W 275.88 W 14 of SE 14 beg, being a part of W 14 of SE 14 1952 2,60	"South Devonshire Subdivision No. 1"	"Brown & Bach's Addition to the City	parallel First Ave 132 ft; th W para liel Frederick St 132 ft; th S along I	E 4 rds of W 12 rds of Lot 115 and W 6 rds of S 3 rds of Lot 114	Wisrd's Subdivision of Lots 25 to 45, Inclusive of Hawkins Addition	- and on -
	li point on the S line of said sec	Lots 112 to 126 incl., 1052 29.16 Lot 128 1053 3.47	Lot 18 exc E 70 ft 1952 112.54	line-First Ave 132 It to beg 1952 126.55	"Interpark Addition"	Lot 2 (Ward 1) 1952 49.97	
	12. said from the S 14 car of said See, 94.03 ft from the S 14 car of 83 80 anning th along said S line S 37 80	Lot 135 Lot 134 Lot 134	"Brown & Fullers Addition" (Ward, 5)	650 ft N of N line Frederick St; th W narallel Frederick St; th	(Ward 1) Lot 13 Lot 14 1952 128.00	Lot 8. 1952 84.91 Lot 9 1952 54.77 Lot 23	TUESDAY and WEDNESDAY
	10 17 200.65 ft: 10 10" E 200.65 ft: 299.87 ft: th N 87 S0' 10" E 200.65 ft: 299.87 ft: th N 87 S0 37 ft to the point	Lots :04 to 207 incl. 1952 9.41 Lot :60 1952 3.47	"C. H. Cady's Subdivision on Sec. 33, T2South, R6E"	N parallel Hawkins St 50 ft; th E parallel Frederick St 120 ft; th S	Lot 19 Lot 20 1952 96.05	Lots 28 & 29 except the E 50 ft of both 1952 243.94	MARCH 14 and 15, 1955
	th S 2 20 nor a part of SW 14 of bek, boing a part of 1952 100.28	Lota 287 to 308 incl. 1952 13.35 Lota 287 to 308 incl. 1952 44:96	E 42 ft of Lot 3 and E 42 ft of S 35.87	atong W-line-Hawkins-St-50-ft-to-ber Lot-8-Wordens-1952-92.7	William Jarvis Addition	"The Willion Subdivision"	at which time the Board of Review will be in session from 9 a.m. to 12 noon, and 1 p.m. to 4 p.m., of each of
	Beg at S 14 post of see h th W 2 rds in Beg line of set ; th N 80 rds ; th E 2	South Devonshire Subdivision No. 2 Lots 368 to 878 Incl. 1952 13 an	W 1 ft of F 34 ft of Lot 44 1952 2.47	Lu com at pt on W line of Hawking St 450 ft N of N line Frederick St th W partial to Evolution 196	E 42.5 ft of W 85 ft of S 180 ft of	"The Woods Subdivision"	from 9 a.m. to 12 noon, and 1 p.m. to 4 p.m., of each of
	rds to N & S 1/ line; th S 30 rds in rds to N & S 1/ line to the pl of bog,	Lota 316 to 387 Incl. 1952 25:20 Lota 447 to 458 incl. 1952 25:20	(Ward 4) E 66-ft of N 42 ft of Lot 5 S of Cath-	th N parallel Hawkins St 50 It; th E parallel to Frederick St 120 It; th	W 42.5 ft of \$ 180-ft-of-Lot 19-	Lot 26 except N 45 ft and except W 25 ft 1952 231.71	said days at which time upon request of any person who is assessed on said tax roll or of his or her agent,
	being a part of the soci th N	"Steven's Recreation Park Subdivision" Lot 810	erine St H2N, R13E 1952 118.43	S along W line Hawkins St 50 to be Lot 11 Wordens 1952 97.85	E_70.92 ft of W 88 ft of Lot 25	VILLAGE OF CHELSEA	and upon sufficient cause being shown, said Board of
	Com 41 (10 3000,50 ft in the W line of 0° 17 30" W 3000,50 ft it h N 2° 86' E	Lot 311	Lot 15 (Ward 7) 1952 323.07	Ld com at pt on W line Hawkins St 150 ft N of N line Frederick St; th W naralial Exclariot St 120 ft th N	"Kopp's Addition"	10wn No. 2 South, Range No. 3 East "Original Plat"	Review will correct the assessment as to such property in such manner as will in their judgment make the
	37.00 it in N 2º 22' E 1476.35 it for a nl of box : th N 73° 61' E 218.45 ft :	Lot 318 1952 -42.18 Lot -337 1952 3.44	tion to the City of Ann Arbor"	parallel Hawking St 50 ft; the parallel Frederick St 120 ft; the Salong W line	Lots 5 to 9 incl, exc S 30 ft of E 100 ft of Lot 9 1952 1336.99	Town 2 South, Range 3 East	valuation thereof relatively just and equal. Such assess-
	W 202.36 ft: th S 2° 22' W in cent W 202.36 ft: th S 2° 22' W in cent	Lot 839 1052 3.44 Lot 840 1952 3.44	Lot 9 1952 80.21 Lot 87 1952 42.22	Hawking St 50 ft to beg Lot 17 Wor- dens 1952 -24,58	E 16 of E 14 of E 10 97	Original Plat of the Village of Chel- sea; to N.20° W 2.255 cbs to cent luce	ment tax roll as reviewed and approved by said Board
	being a part of the NW frt 14 being a part of 22 1951 21.50	"Sturtevant Manor Subdivision" Lot 20 1952 22.00	"Grand View" (Ward 3)	Ld com at pt on W line Hawkins St 100 ft N of N line Frederick St; th W	W 1/2 of Lot 31 1952 98,68 W 1/2 of Lot 36 1952	of North St; th. S 70° W 10.12 cha; th. S 20° E 3.25 cha for pl of beg;	of Review shall be the assessment roll of said Township of-Sylvan for the year 1955.
	Ber at NE cor of sec 24; th 8 1° 45' 50" Ber at nE tin E, line of sec 24; th S 88°	Lot 68 1952 61.72 "Sturtevant Manor Subdivision No.]"	"Hamilton, Rose and Sheehan's Addition"	parallel Frederick St 120 It: In N parallel Hawkins St 50 It; th E paral- bal Erederick St 120 It; th E Storp W	W751/2 rds of Lots 42 & 43 1952 82.13 S, 45 ft of E 125 ft of Lot 45	th S 70° W 2.60 chs to E line of Hayes St; th S 20° E 60 ft; th N 70° E 2,60 chs; th N 20° W 200 K 10° E 2,60	ELBA GAGE, Supervisor
	14' 10'' W 102 ft; th N 1' 45' 50'' W 102 ft; th E'ly 192.84 ft in the 144.10 ft; th E'ly 192.84 ft in the	Lot 192 "Textile Subdivision"	N 40 ft of Lot 1, Hamilton, Rose & Shee- han Addition, Block 5 and N 40 ft of	line Hawkins St 50 ft to beer Lot 18 Wordens 1952 53.06	S 47 ft of N 87 ft of E 127 ft of Lot 45	beg, being a part of E 140 fre pl of 14	Datada Eshmanni 29 1055
	are of an circular curve to the in the of 3759.76 ft radius to a point in the	Lot 41 'Townsend's Subdivision''	Lot 33 and N 40 ft of W 3:98 ft of Lot 34, Assessor's Plat No.	Ld com at pt on W line Hawkins St	N 1/2 of Lot 49 1952 80.68 N 1/2 of Lot 51 1952 111.36	Lot 1 7 Congdon's Addition" Twp. 1952 56.73	ment tax roll as reviewed and approved by said Board of Review shall be the assessment roll of said Township of Sylvan for the year 1955. ELBA GAGE, Supervisor Dated: February 28, 1955.
	49.22 ft to pl of beg, being a part of 49.22 ft to pl of her, being a part of NE14 sec 24	Lot 42 "Washtenaw Club View Subdivision" Lots 52 to 58 to 59 to 59 to 59 to 59	"Hiscock's Addition"	parallel Hawkins St 50 ft; th E par- allel Frederick St 120 ft; th E par-	N 36 of Lot 52 1952 42.05 S 132 ft of N 244.1 ft of E 165 ft of	The E 246.50 ft of Lot 7	
	13 & 21 0.67 1952 00.00 Com at EL post of sec 1 th S 132.58 ft in	Lot 128- Lot 158 - 1952 6.34	E 72.5 ft in width of Lots 1 and 3 1952 94.08	W lines Hawkins St 50 ft to beg Lof 19 Wordens 1952 34.73	Part of Lot 66, Land com at point on E line of Hamilton St 220 ft S of Har-	The W 1/2 of Lots 1 & 2nd Addition"	
	E line of set in W 1484.45 ft; th S 182.58 ft; of beg; th W 1484.45 ft; th N 132.58 ft to pl	Lot 244 "Washtenaw Club View Subdivision No. 1"	"Daniel Hiscock's Second Addition to the City of Ann Arbor"	Ld com at pt 252 ft W of W line Hawking St and 186 ft N of N line Friderick St th F parallel Predict	riet St; th E parallel Harriet St 100 ft; th S parallel Hamilton St 55 ft;	<u>3 Twp. & Vil. 1952 85.86</u>	NOTICE
	of beg, being a part of NE 14 of SE 14 20 4,52 1952 8.22	Lots 627 to 629 incl. 1952 7.32 Lots 627 to 629 incl. 1952 9.24 Lots 632 633 1952 9.24	E 1/2 of S 132 ft of Lot 5 1 1952 79.45	St 132 ft; th N parallel Hawkins St 52 ft; th W parallel Frederick St 182	th W parallel Harriet St 100 ft; th N along E line Hamilton St 55 ft to beg	VILLAGE OF DEXTER Town No. 2 South, Range No. 5 East	
	Com at E 14 post of sec ; th S 265.16 ft	Lots 675 to 692 incl. 1952 46.06 Lots 695 to 722 incl. 1952 81.51	"M. A. Ives Subdivision" (Ward 7)	ft; th S parallel Hawkins St 52 ft to beg Lot 25 Wordens 1952 41.04	Part of Lot 66, Ld com at intersection	"Original Plat" Beg at the NE cor of Lot 6; th S 25° E	
	$\frac{1}{100045} \frac{1}{100045} 1$	"Watsonia Park Subdivision" Lots 344 & 345 1952 8-10	"Jackson Heights Subdivision"	Lot 33 Wordens City Gardens Unrecorded 1952 7,86	Hamilton St; th S 019 51' W along E line of Hamilton St 275 ft; th S 88°	65° W 95.82 ft; th N 16° 23' W 111.25	LIMA TAXPAYERS
	$\begin{array}{c} 1809.40 & 11.5 & 11.5 \\ \hline rec to the plot beg, being a part of set to the plot beg, being a part of set to the plot beg, being a part of set to the plot of sec i the S 337.44 ft in the E line of sec for a plot of beg, the W 1809.45 ft; th S 96.36 ft in the E line of sec to the plot beg, being a part of SE 14 and 1952 12.26 ft is the sec to the plot beg, being a part of SE 14 and 1952 12.26 ft is the sec to the plot beg, being a part of SE 14 and 1952 12.26 ft is the sec to the plot beg, being a part of SE 14 and 1952 12.26 ft is the sec to the plot beg, being a part of SE 14 and 1952 12.26 ft is the sec to the plot beg, being a part of sec to the plot beg, being a part of sec to the plot beg, being a part of sec to the plot beg, being a part of sec to the plot beg, being a part of sec to the plot beg, being a part of sec to the plot beg, being a part of sec to the plot beg, being a part of sec to the plot beg, being a part of sec to the plot beg, being a part of sec to the plot beg, being a part of sec to the plot beg, being a part of sec to the plot beg, being a part of sec to the plot beg, being a part of sec to the plot beg, being a part of sec to the plot beg, being a part of sec to the plot beg, being a p$	Lots 866 & 867 1952 3.48 Lots 877 1952	Lot 16 1962 186.65	kins St and 132 ft N of N line Fred- erick St; th E parallel Frederick St	4 Years for Int. and Which chass. due 5 5 Description To years 6 Description To years From To years 6 CITY OF YPSILANTI "Hunter's Addition" (Ward 5) Inchaste dire.cts. CITY OF YPSILANTI "Hunter's Addition" (Ward 5) Inc. 152 137.84. 5 Part of Parcel 8, Com at Intersection of 102 th E'ly along N line of Lot 102. 102 th E'ly along N line of Lot 102. 102 th E'ly along N line of Lot 102. 6 ft: th defl 71° \$7' 80° along E line 6 ft: th defl 71° \$7' 80° along E line 6 ft: th defl 71° \$7' 80° along E line 7 Ft of N 181.5 ft of Lot 114. 8 7 ft of N 181.5 ft of Lot 114. 9 1952 223.427 6 ft of N 181.5 ft of Lot 114. 1052 165 ft of W 12° rds of Lot 114. 1052 165 ft of S 180 ft of Lot 114. 1952 145.12 Lot 13 1952 145.12 Lot 14 1952.48.10 1952 145.12 Lot 15 1952 128.00 Lot 16 1952 145.12 Lot 17 1952 145.12	E 79 it in the N'ly line of Lot 6 to the pl of beg, being a part of Lot 6 to	
	Com at E 1/4 post of sec 1 the S 337,44 ft in the E line of sec for a pl. of	Lots 878 & 879 1952 3.48 Lots 960 to 964 incl. 1952 6.46	Lot 16 "Jewett's Addition to Ann Arbor City" (Ward 2) S 30.15 ft of N 60.30 ft of Lot 48	erick Stith E parallel Frederick St 120 ft; th N parallel Hawkins St 54 ft; th W parallel Frederick St 120 ft; th S parallel Hawkins St 54 ft to beg Lot 70 Wordens 1952 16.72 N'ly 100 ft of S'ly 350 ft of W'ly 120 ft of a parcel of ld lying at NE cor Franklin & Orchard Sts, known as Lots 83 & 84, Worden Gardens, un- recorded Reaseesed 1952 1944 .97	for pt of beg; th S 88° E 100 ft for pt. of beg; th S 88° E 100 ft; th S 01° 51' W 64.80 ft; th S 75° 08' W 104.41 ft; th N 01° 51° E 95.09 ft to beg Reassessed 1951	$ \begin{array}{c} 6 \\ 6 \\ \hline \\ Beg at the NE cor of Lot 1; th $$ $$ $$ $$ $$ $$ $$ $$ $$ $$ $$ $$ $$$	I will be at Chelsea State Bank
	beg; in w 1809.40 It; in S 96.30 It; th E 1809.45 ft; th N 96.36 ft in the E in the	Lots 960 to 964 Incl. 1952 6.46- Lot 988 1952 2.49 Lots 1013 to 1015 Incl. 1952 4.48	"William S. Maynards Third Addition"	70 Wordens 1952 16.72 N'ly 100 ft of S'ly 350 ft of W'ly 120	Renssessed 1951 1948 60.01	W 88 ft; th N 25° W 57 ft; th N 65° \mathbf{E}_{88} ft in the N'ly line of Lot 1; th N 65°	to collect Time Townshin 4
	part of SE 14 29. 4.00- 1952 12.26	Lot 1018 4 1029 1952 2.49 Lots 1028 & 1029 1952 3.48 Lot. 1066 1952 2.49	(Ward 2) S 44 ft of Lot 7, and N 11 ft of Lot 8 B5S, R4W 1952 89:21	ft of a parcel of ld lying at NE cor Franklin & Orchard Sts. known as	Reassessed 1951 1949 58.89 Reassessed 1951	pl of beg, being a part of Lot 1 to the 7 Vil 1952 40.41	to collect Lima Township taxes
	<u>5'4 of W frl 40 of SW frl 14. also the</u> <u>W 14 of SE frl 14 of SW frl 14.</u> 30 39.67 1962 71.40	Lot 1116 1952 2.49	B5S, R4W 1952 89:21 "Map_of_Ormsby and_Page's_Addition"- (Ward 3) S 52 ft of Lot 8 1952 14 05	Lots 83 & 84, Worden Gardens, un- recorded Reassessed 1952	1950 61.04 1951 / 58.96	Beg at the SE cor of Lot 1 th S 65° W 6 rds to the SW cor of Lot 1 ; th N 25°	SATURDAY, MARCH 5,
	30 39.67 1952 71.40 <u>N frl 16 of F, frl 16 of SW frl 14</u> 30 39.01 1952 74.09	Lot 1125 Lot 1125 Lot 1137 Lot 1137 Lots 1156 & 1157 Lots 1158 & 1150 Lots 1157 Lots 1158 & 1150 Lots 1158 & 11	1952 11 OI LOL 8	1952		Beg at the SE cor of Lot 1; th S 654 6 rds to the SW cor of Lot 1; th N 255 W 6 rds in the W'ly line of Lot 1; th N 255 N 655 E 6 rds to the E'ly line of Lot 1; 1; th S 255 E 6 rds in the E'ly line of Lot Lot 1 to the pl of beg, being a part of	
	Com at ½ post between жеся 38 & 34; th 	Lots 1156 & 1157 1952 3.48 Lots 1158 & 1159 1952 3.48 Lot 1205 1952 .2.49	Lot 7 1 1952 14.03 S 37 ft of Lot 9 1952 69.71	Lot 91 Worden Gardens 1952 36.87 Ld com at pt 550 ft N of N line Freder-	Total 301.27 Pt Lot 66 Com pt 165 ft S of S Jine Harriet and 100 ft E of E line Hamil- ton; th E parallel with S line Har- riet St 100 ft; th S parallel with E line Hamilton 55 ft; th W parallel with E line Harriet 100 ft; th N parallel with E line Hamilton 55 ft to beg Par- real 7	Lot 1 to the pl of beg, being a part of Lot 1	FINAL DATE
-	4° 37' W 264 ft in cent of hwy for a pl of beg; th S 4° 37' W 207.9 ft in	Lot 1213 1962 2.49 Lot 1216 1952 2.49	N 28 ft of E .80 ft of Lot 15	ick-St and 592 ft W of W line Haw- kins St; th W parallel Frederick St	riet St 100 ft; th S paralle! with E line. Hamilton 55 ft; th W parallel with S	Com at NW cor of Lot 2; th S 47° E 41	
	E fri 14 of E fri 16 of SW fri 14 30 39.01 1962 74.09 Com at $\frac{1}{2}$ post between Recs 33 & 34; th W 35.84 ft in E & W 44 line; th S 4° 37 W 264 ft in cent of hwy for a pl of beg; th S 4° 37' W 207.9 ft in cent of hwy; th E'ly 420.42 ft 4.4h N 4° 00' E 207.9 ft; th W'ly 419.10 ft to pl of beg, being a part of E $\frac{1}{2}$ of SE $\frac{1}{4}$ sec 33 and a part of W $\frac{1}{2}$ of	Lot 1225 1952 2.49 Lot 1234 1952 2.49	Lot 17 Block 2 Map of Ormsby and Page's Addition and Lot 98 Assessor's	Lot 91, Worden Gardens 1952 36.87 Ld com at pt-550 ft N of N line Freder- ick—St and 592 ft W of W line Haw- kins St; th W parallel Frederick St 100 ft; th S parallel Hawkins St 124 ft; th E parallel Frederick St 100 ft; th N parallel Hawkins St 124 ft to beg Lots 111. & 112 Wordens 1952 95.11	E line Hamilton 55 ft to beg Par-	ft in the N'ly line of Lot 2 for a pl of beg; th N 47° W, 22 ft and 5 ins in the N'ly line of Lot 2 th S 25° 804 W	
4	SE 14 sec 33 and a part of W 1/2 of SW 1/1 sec 34			Lots 111 & 112 Wordens 1952 95.11 Lots and pt 304 ft N of N line Fred-	Pt Lot 66 Com pt 220 ft S of S line Harriet and 100 ft E of E line Ham-	to be real the N ly line of Lot 2 for a pl of ber; th N 47° W 22 ft and 5 ins in the N'ly line of Lot 2; th $S/25^{\circ}$ 80' W 63.35 ft; th S 31° 50' W 76/76 ft; th S 64° E 7.50 ft; th NE'ly to a point which is S 25° 30' W 61 ft from the pl of beg; th N 25° 30' E 51 ft to the pl of beg;	All Dog Licenses must be paid
	N 10 AU OI SW X OI NW X	Lot 1363 1952 2.49	3-01 10 10 1052 56.31 "Patridge Addition" (Ward 5)	erick St and 542 ft W of W line Hawking St:-th N parallel Hawking St	1 St 100 ft; th S parallel with E line	is S 25° 30' W 61 ft from the pl of beg; th N 25° 30' E 61 ft to the pl of beg,	to Lima Township Treasurer
,	"French Claim 691"	Lots 1365, to 1367, incl. 1952 4.48 Lots 1368 & 1369 1952 3.48 Lot 1378 - 1952 3.49	Lots 1 and 8		Hamilton 55 ft: th W. parallel with S	19 Twp. & Vil. 1952 208.01 Beg at SE cor of Lot 8; the 43° E 12 rds	before March 1, 1955, to avoid penalty.
	N 75° 12' 10" E 23.72 chns in the N	Lots 1380 1952 2.49 Lots 1390 & 1391 1952 3.48	Lots 1 and 1 Lots 10 and 11 1952 86.06	It; th S parallel Hawkins St 122 ft; th E parallel Frederick St 50 ft to beg Lot 114 Wordens 1952 68.86 Id som at at 503 ft W dt Mag Haw	cel-6, 1962 Par- Pt Lot 66 Com E line Herniton 275	to the NE car of Lot 8; th N 43° E 12 rds 1 W 3 rds in the N'ly line of Lot 8; th	
	No. 1 for a pl of beg th N 75° 12'	Lot 1392 1952 25.33 Lot 1895 1952 2.49	"South Park"	Ld com at pt 503 ft W of W line Haw- kins St and 254 ft N of Hine Fred- erick St; th W parallel Frederick St	ft B of B line Harriet with B along E	S 41 W 12 rds to the Siy line of Lott	
	10" E 339,94 TC th E 808 ft; th N 45° E 234.5 ft to SW cor of Breakey Sub- division th N 75° 10' 10" E 125 co	Lot 1665	Lot 13	erick St; th W parallel Frederick St 100 ft; th S parallel Hawkins St 122 ft; th E parallel Frederick St 100 ft; th N parallel Hawkins St 122 ft to beg Lots 122 and 123 Wordens	S line Harriet 100 ft; th N parallel	Lot 8 to the pl of beg, being a part of Lot 8	in order to obtain license.
	"French Claim 691" Com at NW cor. of French Claim 691 ; th N 75° 12' 10" E 23.72 chns in the N line of French Claim 691 to the NE cor % of Washtenaw Club View Subdivision No. 1 for a pl of beg; th N 75° 12' 10" E 389.94 ft; th E 808 ft; th N 45° E 234.5 ft to SW cor of Breakey Sub- division; th N 75° 12' 10" E 125.60 ft; th S-16° 43' E -170.65 ft; th S 75° 10' 40" W 154.84 ft; th S 15° 44' 20" E 963.23 ft; th S 65° 44' W 10.46 ft; E 12 44' 40" E 564.55 ft to the Cont	Lot 1713 1952 2.49 Lots 1798 to 1800 Incl. 1952 4.48 Lots 1805 & 1806 1952 3.48	"Map of Swathel's Addition to the City of Ann Arbor"	In N parallel Hawkins St 122 ft to beg Lots 122 and 123 Wordens	line Hamilton 55 ft; th E parallel with S line Harriet 100 ft; th N parallel with E line Hamilton 50 ft; th W parallel with S line Harriet 100 ft to beg Parcel 3 1952 33.71 E 66 ft of N 10 rds of Lot 66 1952 190.78 W-55 ft of E 121 ft of N 10 rds of Lot 66 1952 124.72	Lot 8 23 VII 1952 19.46	
				Ld com at pt on N line Frederick St 650.2 ft W of W line Hawkins St; th	B 66 ft of N 10 rds of Lot 66 W b5 ft of E 121 ft of N 10 rds of U b5 ft of E 121 ft of N 10 rds of Lot 66 1952 124.72 124.72 124.72 124.72	"Plat of the Addition to the Village of Dexter by the Dexter Estate"	HILDA M. PIERCE
	line of Congress St; th SW'ly along the cent-line of Congress St to SE-cor of Washtenaw Clubview Subdivision No. 1;		Beg'at SW cor of Lot 13; th-N-42.7-ft; th E'ly 132 ft to pt on W line Eliza- beth St 26.5 ft ² S of NE cor Lot 13;	W along N line Frederick St 50 ft; th defl 89° 42' to right 132 ft; th defl 90° 18' to right 50 ft; th defl 89° 42'	W 55 ft of E 121 ft of N 10 rds of Lot 66 1952 124.72 W 66 ft of E 187 ft of N 10 rds of Lot 66 1952 147.67	Lot 10 33 Twp. & Vil. 1952. 103.55 Lots 16 & 17	Lima Township Treasurer
۰.	"+ ath N 13º 004 50% W 1959 10 44 -1000 44	"Westlewn Subdivision"	th S 42.75 ftwith Wile to have next of	a to right ou it; in dell 89 42'	W 40.50 # of E 020 50 # of N 10 min	35 Twn & Vil 1089 177.94	LING TOWNSHIP TICASULCI





THURSDAY, MARCH 3, 1955 THE CHELSEA STANDARD, CHELSEA, MICHIGAN PAGE TWELVE They have been with relatives William Birch. Jr.. month illness. She was 80 years here and elsewhere since Birch's Girl Scouts Father and Daugh- March 3, at the home of Mrs. Harry Progressive Card Party at IOOF Accepts Position with discharge last month at Hamilton Hall Saturday, March 5, 8 p.m. ter party Friday, March 11 at Prudden. Noon pot-luck and meet-Refreshments, prizes. Admission, 7:30 p.m. in the Municipal building. ing. Announcements DEATHS Air Force Base, Calif., following a three-year enlistment in the Funeral services were held at 1:30 p.m. Saturday in the Geer Flint Funeral Home William Birch, Jr., has accepted medical division of the Air Force. Knights of Columbus St. Pat-Funeral Home in Ypsilanti and Past Chiefs club will meet at -adv34 position at Brown's Funeral having served in Japan and Korea 7:30 p.m. Monday, March 7, at the rick's Day dinner, Sunday, March burial took place in Udell ceme-"20-30" club will meet Friday evening, March 4, at the home of Henry L. Brown home of Mrs. M. J. Baxter. Co. 13, at St. Mary's school. Public Home in Flint and began his new tery there. In addition to her husband and St. Paul's Mission club will meet Mrs. Dora Kayser of Washing. In addition to her husband and duties there Monday morning. His the son in Chelsea, Mrs. Yoakam wife and son, William, III, are Mr. and Mrs. William Henry Seitz. Thursday, March 10 at 2 p.m., at hostess: Mrs. John Haselswerdt, the home of Mrs. Louis Eppler. -adv.34 Had Operated Truckers' invited. Inn Since March, 1950 the son in Chelsea, Mrs. Yoakam wife and son, William, III, are ton, D. C., formerly of Chelsea, Henry L. Brown, who, with his Raymond of Ypsilanti, Cletus of Mr. and Mrs. William Birch, Sr., here as the guest of han a week St. Mary's Altar Society Com- Mrs. K. Walworth South Sylvan Extension club is survived by three other sons, staying at the nonic of this product of the sons and Raymond of Ypsilanti, Cletus of Mr. and Mrs. William Birch, Sr., here as the guest of her son and Jackson, and Dale of Dearborn; until living quarters are located his family, Mr. and Mrs. Edmund Modern Mothers Child Study will hold an all-day meeting at the munion Sunday, March 6. Regular home of Mrs. Joseph Merkel on club will meet Tuesday, March 8, wife, had operated Truckers' Inn, meeting Wednesday, March 9 at **Returns from Visit** Thursday, March 10. Members at 8 p.m. at the home of Mrs. 8:30 p.m. are to bring articles for the serv- Wilbur Werner. four sisters, in Ohio and Indiana; for the family in Flint. 17 grandchildren; and 18 great-Kayser and children. 20360 US-12, since March, 1950. At Linz, Austria died Monday morning at the Vetice basket. grandchildren. Olive Chapter No. 140 RAM will erans Administration hospital, Ann. Olive Chapter No. 140, RAM, Mrs. Yoakam was the former hold a stated convocation on Thurs-Arbor, where he had been a patient **Adult Education Class Preference** will hold a special convocation. Mrs. Kent Walworth returned to Claribel Stockton and was born Dec. 9, 1874, in Delaware county, PNG club will meet Thursday, day, March 3rd at 7:30 p.m. since Feb. 2. He was 60 years old. Thursday, March 10 at 7:30 p.m. March 10; at 7:30 p.m. at the home her home here Sunday after spend-St. Bernabes Women's Guild will ing the past two and one-half A son of Charles and Anna Ohio. She had lived in the Ypsi-meet Thursday, March 3, at 7:30 years in Linz, Austria, with her Oct. 21, 1894, in Paulding county, Annual inspection in MMM Degree. of Mrs. Russell Bernath. Co-host-Lunch following work ess: Mrs. LeRoy Hoffman. Name Phone Mayflower Chapter of the Con- p.m., at the home of Mrs. Albert on. Thomas and his family.-Fraternal euchre tournament gregational church will meet Fri-BIRTHS While in Austria Mrs. Walworth Oct. 6, 1920, in Toledo, Ohio, he Address Thursday, March 3, at 8 p.m. (to- day, March 11, at 1:30 p.m. for a dessert luncheon meeting at the Girl Scouts are taking orders taught English and some basic was married to Revah Edwards church. Mrs. Harold Spaulding is for cookies Feb. 22 to March 8, studies to the foreign-language and they lived in the Paulding vinight) in Knights of Columbus dessert luncheon meeting at the Mr. and Mrs. Chester Davis of Flushing, have announced the birth of a daughter, Deborah Ann, Wedto be delivered March 21. There men in the, U. S. Army, working cinity until coming here five years Subject in which I am interested to be chairman. Jerusalem Homemakers Extennesday, Feb. 23, at MacLauren hospital in Flint. Mrs. Davis is the former Mildred Notten, daughwill be two kinds of cookies, cream under contract with the Army's sion club will meet Tuesday, March 8, at 8 p.m., at the home of Mrs. Norman Hinderer. Lesson: "De-Donald Monday, March 14 at 7:30 are not contacted by a Girl Scout cation Center at Camp McCauley. Mr. Brown was a veteran of World War I and was a member of the Eagles Lodge in Paulding. ter of Mr. and Mrs. Chester Notserving Desserts." The body was at the Staffan Funeral Home until yesterday and wish to place an order, please Her most recent work was teaching ten. call Mrs. Dudley Holmes. GR 9basic studies to master sergeants in the army who were completing morning when it was taken to the St. Paul's Women's Guild will 2181. Crowell. Funeral Home in Pauld-Mr. and Mrs. John Brooks, Jr. THERE'S MORE FUN michl, the American housing proj-ect at Linz. Her son is with the will be in Live Oak cemetery in headquarters of the USAF and ex-pects to return to the United meet in the church hall. Wednescertain educational goals. day, March 9 at 2 p.m. Limangers will meet Thursday, AT THE MOVIES! SPECIAL OFFER States later, in the spring or early ition to the widow, are four daughbor, to Mr. and Mrs. Walter Bury, ters, Mrs. Maryanna Grob of Chela son, William Eric. WESTINGHOUSE The past year Mrs. Walworth sea, Mrs. Kathern Cheetham of isited in 14 countries, going first Jackson, Mrs. Ramona Adams of Born, Friday, Feb. 25, at Osteoo.Scotland where at Ayr she spent Wolcottville, Ind., and Gloria pathic hospital, Jackson, to Mr. LAUNDRY TWINS some time with cousins and visited Brown, at home; two sons, Robert and Mrs. Keith. Bradbury, a son, **Aon**⁵ the house where her mother was HELSEA MICHIGAN of Ney, Ohio, and Lawrence of Kevin Keith AIR CONDITIONED Fort Wayne, Ind.; three sisters, She went on a number of tours Elsie, of Jackson, Mrs. Ethel BUILDING A daughter, Melissa Lynn, was 1955 at various times during the year Beamer of Paulding, and Mrs. Ola Friday and Saturday, March 4-5 born at St. Joseph's Mercy hos-pital, Ann Arbor, Wednesday, Feb. and these took her to the Land Harsell of Toledo, Ohio; a brother, of the Midnight Sun, going by Norman Brown of Aurora, Ind., train, bus and boat through Nor-way, Finland and Sweden. She spent a week at Stockholm and visited Helsinki, Copenhagen, Den-mark and Amsterdam Holland. PLANS 16, to Mr. and Mrs. George R. **"CANNIBAL ATTACK"** WASHER and DRYER Turner. WIEREST Mrs. Carrie Wahl spent Sunday Action Packed Drama starring Johnny Weissmuller, t Clear Lake at the home of he mark and Amstardam H Judy Walsh and David Bruce. son and family, Mr. and Mrs. Dill man Wahl and daughters. Mother of Local Builder $\mathbf{P100}$ On another tour she traveled US. TOO. through the Rhone Valley to Bar-Dies at Ypsilanti Home STOOGE COMEDY="FLING IN THE RING" celona, Spain; visited Madrid and CARTOON and LATEST NEWS Mrs. Creston_Yoakam, mother saw a bullfight there; and con-William-Birch, Sr, entered St. FOR YOUR OLD WASHER of Chester F. Yoakam of Conlin tinued her travels as far as Paris. Joseph's-Mercy-hospital, Ann Ar-France, before returning to Linz road, died at her home near Ypsi- bor, Sunday and submitted to sur-by way of the Black Forest and lanti early Thursday after a six- gery there Monday morning Shows 7:15-and 9:05 lanti early Thursday after a six- gery there Monday morning. Over 400 House Plans In Trade on Munich, Germany. Sunday and Monday, March 6-7 Mrs. Walworth also enjoyed a to choose from. '55 Westinghouse Laundry Twins grand tour of Italy and shortly Take them home and Your hens will work "Cattle Queen of Montana" before returning to the United \$45995 Regular Price States enjoyed a two-week Medimore productively . . . consider them terranean cruise, stopping briefly at Naples, Italy; Palermo, Sicily; HEN_ Western in Technicolor starring Barbara Stanwyck, more profitably for at your leisure. 10000 for your old washer Barcelona, Spain; Gibraiter; and Ronald Reagan, Lance Fuller. you when you give AT WORK Lisbon, Portugal. FREE ESTIMATES Her-return to the United States was by way of Halifax, Nova Scotia, and then to New York. them feeds specially -DISNEY CARTOON and SPORT prepared to -maintain Sunday Shows 3-5-7-9-\$35995 Special Price Dial GR 5-3391 their vigor and vital-Joseph J. DeCoster of Santa ity and promote maxi-Tues., Wed. and Thurs., March 8-9-10 Clara, Calif., visiting in this vicin-Chelsea Lumber mum egg yields. Our **Chelsea** Appliance ity and planning to return home in two weeks, spent Sunday here as the guest of Mr. and Mrs. Mike **"BLACK SHIELD** well balanced poultry feeds. rich in essential Nestor-Ligos-of





Bei léfi pas of Mr