ITEM 10 – Action November 16, 2016

Approval of the FY 2017-2022 Transportation Improvement Program (TIP)

Staff

Recommendation: Adopt Resolution R5-2017 approving the

FY 2017-2022 TIP

Issues: None

Background: On October 13, the draft FY 2017-2022

TIP was released for public comment.

NATIONAL CAPITAL REGION TRANSPORTATION PLANNING BOARD 777 North Capitol Street, N.E. Washington, D.C. 20002

RESOLUTION APPROVING THE TRANSPORTATION IMPROVEMENT PROGRAM (TIP) FOR FY 2017-2022

WHEREAS, the National Capital Region Transportation Planning Board (TPB), which is the metropolitan planning organization (MPO) for the Washington Region, has the responsibility under the provisions of the Fixing America's Surface Transportation (FAST) Act for developing and carrying out a continuing, cooperative and comprehensive transportation planning process for the Metropolitan Area; and

WHEREAS, the Federal Planning Regulations of the Federal Transit Administration (FTA) and the Federal Highway Administration (FHWA) implementing the FAST Act, which became effective June 27, 2016, specify the development and content of the long range transportation plan and require that it be reviewed and updated at least every four years; and

WHEREAS, the TIP is required by FHWA and FTA as a basis and condition for all federal funding assistance to state, local and regional agencies for transportation improvements within the Washington planning area; and

WHEREAS, on October 15, 2014, the TPB approved the FY 2015-2020 TIP which was developed as specified in the Federal Planning Regulations; and

WHEREAS, on December 16, 2015, the TPB issued a solicitation document for projects and strategies to be included in the 2016 CLRP Amendment and the FY 2017-2022 TIP that will meet federal planning requirements, address the federal planning factors, and goals in the TPB Vision and the Regional Transportation Priorities Plan; and

WHEREAS, the transportation implementing agencies in the region provided project submissions for the 2016 CLRP Amendment and the FY 2017-2022 TIP, and the TPB Technical Committee and the TPB reviewed the project submissions at meetings in February and March 2016; and

WHEREAS, on March 16, 2016 the TPB approved the major projects submitted for inclusion in the Air Quality Conformity Analysis for the 2016 CLRP Amendment and the FY 2017-2022 TIP; and

WHEREAS, on October 13, 2016 the draft 2016 CLRP Amendment and FY 2017-2022 TIP and the Air Quality Conformity Analysis were released for a 30-day public comment period and interagency review at the TPB Citizens Advisory Committee (CAC) meeting; and

WHEREAS, the FY 2017-2022 TIP projects are consistent with the 2016 CLRP Amendment as approved by the TPB on November 16, 2016; and are selected in accordance with the Federal Planning Regulations; and

WHEREAS, the FY 2017-2022 TIP has been developed to meet the financial requirements in the Federal Planning Regulations; and

WHEREAS, on November 16, 2016, the TPB determined that the 2016 CLRP Amendment and FY 2017-2022 TIP conform with the requirements of the Clean Air Act Amendments of 1990; and

WHEREAS, the U.S. Department of Transportation issued regulations in 1991 on providing transit services to persons with disabilities to conform to the Americans With Disabilities Act (ADA) of 1990, and by January 1997, both the Washington Metropolitan Area Transit Authority and Frederick County ADA Paratransit services were operating as planned in conformance with the regulations; and

WHEREAS, during the development of the 2016 CLRP Amendment and the FY 2017-2022 TIP, the TPB Participation Plan was followed, and numerous opportunities were provided for public comment: (1) At the February 11, 2016 TPB Citizens Advisory Committee (CAC) meeting, the project submissions for inclusion in the Air Quality Conformity Analysis and the Air Quality Conformity work scope were released, and an opportunity for public comment on these submissions was provided at the beginning of the February TPB meeting; (2) At the March 16, 2016 meeting, the TPB accepted a set of responses to the public comments on the project submissions for inclusion in the CLRP and TIP documents; (3) On September 15, 2016 following the CAC meeting, a Public Forum was held on the development of the FY 2017-2022 TIP; (4) On October 27, 2016 the 2016 CLRP Amendment was presented to the TPB's Access for All Advisory Committee for their consideration and comment; (5) On October 13, 2016 in conjunction with the CAC meeting, the draft 2016 CLRP Amendment, the draft FY 2017-2022 TIP, and the draft Air Quality Conformity Analysis were released for a 30-day public comment period which closed on November 12, 2016; (6) An opportunity for public comment on these documents was provided on the TPB website and at the beginning of the October and November TPB meetings; and (7) the documentation of the 2016 CLRP Amendment will include summaries of all comments and responses; and

WHEREAS, the TPB Technical Committee has recommended favorable action on the FY 2017-2022 TIP by the Board,

NOW, **THEREFORE**, **BE IT RESOLVED THAT** the National Capital Region Transportation Planning Board approves the Transportation Improvement Program for FY 2017-2022.



MEMORANDUM

TO: Transportation Planning Board

FROM: Andrew Austin, TPB Transportation Planner

SUBJECT: Briefing on the Draft FY 2017-2022 Transportation Improvement Program (TIP)

DATE: October 13, 2016

On Thursday, October 13, 2016 the TPB released the draft 2016 Constrained Long-Range Plan (CLRP) Amendment, the draft FY 2017-2022 Transportation Improvement Program (TIP) and the draft Air Quality Conformity Analysis results for a 30-day public comment period. This memo provides information on the development of the draft FY 2017-2022 TIP. In December 2015, the TPB released the Call for Projects for the 2016 Amendment to the CLRP and the FY 2017-2022 TIP. The baseline used for the development of the new TIP was the FY 2015-2020 TIP, as amended, and carried over to cover fiscal years 2017-2022. Agencies were asked to provide their inputs for the Draft TIP in May 2016.

BACKGROUND ON THE TIP

Before a transportation funding agency can apply for federal funds to use toward any projects, the project must be identified in a TIP and in a CLRP (if applicable). Typically, it is the last step a project must go through before any work can begin. When USDOT approves a project for funding, the submitting agency must know several things at the moment of the transaction, including exactly what type of funding is available and identified for use, how much the project phase costs, and other details. Often referred to as an "obligation" document, the TIP must meet strict federal requirements and serves as one official way that these funding details are provided.

Federal law requires that the TIP cover a minimum of four-years and be updated at least every four years. The TIP is a short term implementation document that is essentially the means for implementing the projects and programs identified in the long term in the CLRP. It includes capital projects, operational programs and some maintenance for all modes of surface transportation: roads and bridges, transit, bicycle and pedestrian, and freight. The TPB's TIP covers a six-year period to be consistent with the budgeting and programming processes of its member agencies. Funding in the first two years of the TIP must be "available and committed," according to federal law, while funding for the third and fourth years must be "reasonably expected to be available," much like funding in the CLRP.

The prioritization and implementation of projects is a continuously evolving process for each agency. The TIP document included in this item can only provide a "snapshot" of the TIP at this point in time. The TIP is amended or modified on a monthly and sometimes even weekly basis, through staff approvals, TPB Steering Committee actions, or large-scale amendments brought to the TPB for adoption.

The funding included in the TIP does not provide a comprehensive picture of all transportation-related spending in the region. There are many operations and maintenance programs that do not use federal funding and that are not required to be included in the TIP. Similarly, many small-scale projects that are

not regionally significant or federally funded are not required to be included either. While the funding of different phases (planning, engineering, right-of-way acquisition, construction) is described in the TIP, it is not intended to provide a schedule for construction the way that a Capital Improvement Program (CIP) might. There is also no guarantee that projects programmed in the TIP will be built. Priorities can change and funding can be withdrawn from one project to be applied to other projects.

INPUTS TO THE FY 2017-2022 TIP

The previously approved FY 2015-2020 TIP, as amended through October 7, 2016, formed the baseline of inputs for each agency to start with when updating the FY 2017-2022 TIP. The three Departments of Transportation in the District, Maryland, and Virginia, and the Washington Metropolitan Area Transit Authority are on different schedules for their budgeting and programming processes. For this reason, some agencies have provided inputs that cover the full six years of the TIP, while inputs from other agencies may only cover the first four years.

Projects in the **District of Columbia** come from the DDOT State Transportation Improvement Program (STIP). DDOT is currently developing its new FY 2017-2023 STIP, and will provide a significant amendment to update the TPB FY 2017-2022 TIP in early 2017. Currently, funding in the District portion of the FY 2017-2022 TIP reflects the FY 2015-2020 TIP, as amended. Projects in **Maryland** come from the Maryland Consolidated Transportation Program (CTP). MDOT has provided inputs to the TIP based on its draft FY 2017-2022 (CTP). Projects in **Virginia** come from the VDOT STIP. VDOT is currently developing the FY 2018-2021 STIP, which is expected to provide the inputs for a significant amendment to the TIP in early 2017. Funding in the Virginia portion of the FY 2017-2022 TIP reflects the FY 2015-2020 TIP, as amended. Projects from **Washington Metropolitan Area Transit Authority** (WMATA) come from their latest Capital Budget. Currently, WMATA funding of the FY 2017-2022 TIP reflects the FY 2015-2020 TIP, as amended. An amendment to reflect funding changes related to the Metro SafeTrack program is expected by the end of 2016. An amendment to reflect WMATA's FY 2018 Capital Budget and FY 2018-2023 CIP is expected in the spring of 2017.

SUMMARY OF FUNDING IN THE FY 2017-2022 TIP

There are over 300 projects and programs included in the FY 2017-2022 TIP with a total of \$11 billion programmed over the document's six year span. There are 114 road and bridge projects that total \$2.45 billion and 55 transit projects that total \$6.63 billion (the Purple Line in Maryland accounting for \$2.4 billion of that funding). There are 34 projects identified as bicycle and pedestrian projects with \$250 million in funding. It should be noted that there are many road projects that include bicycle and/or pedestrian accommodations that are not included in this count or total.

Almost half of the funding in the TIP – \$4.8 billion, or 45% – comes from state or local sources. The remaining \$6.2 billion (55%) comes from formula funding programs from the Federal Highway Administration and the Federal Transit Administration.

MATERIALS FOR PUBLIC COMMENT

Attached to this memo is the draft FY 2017-2022 TIP which was released for a 30-day public comment period on Thursday, October 13, 2016. Comments may be submitted:

- Online at www.mwcog.org/TPBcomment
- Via email at <u>TPBcomment@mwcog.org</u>
- By calling (202) 962-3262, TDD: (202) 962-3213
- Or in writing to The Transportation Planning Board 777 North Capitol Street, NE, Suite 300 Washington, DC 20002-4239

The public comment period ends on Saturday, November 12, 2016. The TPB will be asked to approve the FY 2017-2022 TIP at the meeting on November 16, 2016.

FY 2017-2022 TRANSPORTATION IMPROVEMENT PROGRAM

Draft for Public Comment

October 13, 2016



DISTRICT OF COLUMBIA FY 2017-2022 TIP PROJECT TYPE INDEX

Interstate

11th Street Bridges and Interchange Reconstruction

TIP ID: 5554 Agency ID: HTF02A Title: Garvee Bond Debt Service

Rehabilitation of I-395 HOV Bridge over Potomac River

TIP ID: 6187 Agency ID: MRR27A Title: Rehabilitation of I-395 HOV Bridge over Potomac River

Rehabilitation of I-66 Ramp to Whitehurst Freeway over Potomac Pkwy and Rock Creek (Bridge No.1303)

TIP ID: 6416 Agency ID: Title: Rehabilitation of I-66 Ramp to Whitehurst Freeway over Potomac Pkwy and

Primary

Anacostia Waterfront Initiative

TIP ID: 5957 Agency ID: AW0, EW002C Title: Pennsylvania Ave/Potomac Circle

TIP ID: 5723 Agency ID: AW027A Title: St. Elizabeths Campuses Access Improvements

TIP ID: 5802 Agency ID: CD044A Title: Program Manager AWI

TIP ID: 3290 Agency ID: SR049A Title: Reconstruction of Kenilworth Avenue, NE

South Capitol Street

TIP ID: 6038 Agency ID: Title: Garvee Debt Service

TIP ID: 3423 Agency ID: AW011, AW024 Title: South Capitol Street Corridor

Secondary

Columbia Road NW, Reconstruction 16th to 18th Streets and Resurface 18th Street to Conn Ave

TIP ID: 6189 Agency ID: MRR24A Title: Columbia Road, NW, Reconstruction 16th to 18th Streets and Resurface 18

Florida Avenue Transportation Study

TIP ID: 6195 Agency ID: ZU033A Title: Florida Avenue Transportation Study

Maryland Avenue Pedestrian Safety Project

TIP ID: 6014 Agency ID: SR088A Title: Maryland Avenue NE Road Diet

Mid City East

TIP ID: 6184 Agency ID: OSS14A Title: Mid City East

Reconstruction of 18th Street, NW from Virginia Ave to Connecticut Ave/M Street

TIP ID: 6412 Agency ID: Title: Reconstruction of 18th Street, NW from Virginia Ave to Connecticut Ave/M

Reconstruction of 21st Street, NW from Constitution Ave to G Street and from I Street to New Hampshi

TIP ID: 6413 Agency ID: Title: Reconstruction of 21st Street, NW from Constitution Ave to G Street and Fr

Reconstruction of Columbia Rd NW from Michigan Ave./Park Place to 15th Street

TIP ID: 6415 Agency ID: Title: Reconstruction of Columbia Rd NW from Michigan Ave NW/Park Place to 1

Reconstruction of Harvard Street NW from 16th Street NW to Georgia Ave NW

TIP ID: 6425 Agency ID: Title: Reconstruction of Harvard Street NW from 16th St NW to Georgia Ave NW

Reconstruction of Kenyon Street NW from Park Place to 13th Street

TIP ID: 6414 Agency ID: Title: Reconstruction of Kenyon Street NW from Park Place NW to 13th Street N

Reconstruction of Ward II

TIP ID: 6493 Agency ID: Title: Reconstruction of Ward II

Safety Improvements of 22nd and I NW

TIP ID: 6492 Agency ID: Title: Safety Improvements of 22nd and I NW

Bike/Ped

District-wide Bicycle and Pedestrian Management Program

TIP ID: 3232 Agency ID: CM064A, ZUT0 Title: Bicycle and Pedestrian Management Program

Bike/Ped DDOT D-1

DISTRICT OF COLUMBIA FY 2017-2022 TIP PROJECT TYPE INDEX

East Capitol Street Pedestrian Safety Project

TIP ID: 6315 Agency ID: SR086A Title: East Capitol Street Corridor Mobility & Safety Plan

Metropolitan Branch Trail

TIP ID: 3228 Agency ID: AF073A, ZU024 Title: Metropolitan Branch Trail

National Recreational Trails

TIP ID: 2796 Agency ID: AF066A Title: National Recreational Trails

TIP ID: 6230 Agency ID: ZU010A Title: New York Avenue Trail

Rock Creek Park Trail

TIP ID: 3230 Agency ID: AF005A Title: Rock Creek Park Trail

Safe Routes to School

TIP ID: 2888 Agency ID: CM086A Title: Safe Routes to School

South Capitol Street Trail

TIP ID: 6114 Agency ID: ZUT10C Title: South Capitol Street Trail

Bridge

Anacostia Freeway Bridges over Nicholson Street SE

TIP ID: 6082 Agency ID: MRR15A Title: Anacostia Freeway Bridges over Nicholson Street SE (Bridges #1001, 1002

H Street Bridge over Amtrak

TIP ID: 6039 Agency ID: CD054A Title: H Street Bridge over Railroad

Rehabilitation of 14th Street, SW Bridge over Streetcar Terminal

TIP ID: 6426 Agency ID: Title: Rehabilitation of 14th Street, SW Bridge over Streetcar Terminal

Rehabilitation of K Street NW Bridge, over Whitehurst Freeway Ramp (Bridge No. 1304)

TIP ID: 6417 Agency ID: Title: Rehabilitation of K Street NW Bridge, over Whitehurst Freeway Ramp (Brid

Roadway and Bridge Improvement on Southern Avenue and Winkle Doodle Branch Bridge

TIP ID: 5353 Agency ID: ED028A Title: Roadway and Bridge Improvement on Southern Avenue and Bridge #64 (ov

Enhancement

Transportation Alternatives Program

TIP ID: 3210 Agency ID: AF049A Title: Transportation Alternatives Program

ITS

Traffic Operations Improvements Citywide

TIP ID: 3216 Agency ID: OSS07A, Cl060 Title: Traffic Operations Improvements Citywide

TIP ID: 6283 Agency ID: PM0A4A Title: Managed Lanes

Traffic Signal LED Replacement

TIP ID: 6115 Agency ID: Cl040A Title: Traffic Signal LED Replacement

Other

Asset Condition Assessment

TIP ID: 5323 Agency ID: MNT06A, SR09 Title: Condition Assessment

Cleveland Park Study

TIP ID: 6193 Agency ID: PM0D7A Title: Cleveland Park Study

Planning and Management Systems

TIP ID: 3213 Agency ID: CAL16C, PM30 Title: Planning and Management Systems

TIP ID: 5322 Agency ID: CM085A Title: Preventive Maintenance and Repair of Stormwater Pumping Stations

TIP ID: 3355 Agency ID: PM086A Title: Professional Capacity-Building Strategy

Other DDOT D-2

DISTRICT OF COLUMBIA FY 2017-2022 TIP PROJECT TYPE INDEX

Rehabilitation	n of Anacostia Freeway Bridg	jes ov	er South Capitol Street (Bridge No. 1016 & 1017)	
TIP ID: 6097	Agency ID: MRR14A	Title:	Rehabilitation of Anacostia Freeway Bridges over South Capitol Street (Bri	
Roadside Imp	provements Citywide			
TIP ID: 5792	Agency ID: ED0C2A	Title:	C Street NE Implementation	
Roadway Rec	construction Citywide			
TIP ID: 2965	Agency ID: SR060A MRR1	Title:	Roadway Reconstruction Citywide	
Safety Improv	vements			
TIP ID: 3212	Agency ID: CB0, CI0	Title:	Safety Improvements Citywide	
TIP ID: 6240	Agency ID: MRR01A	Title:	Safety and Geometric Improvements of I-295	
Streetscape				
TIP ID: 2922	Agency ID: ED064A	Title:	Great Streets - Minnesota Ave, NE	
Traffic Conge	estion Mitigation			
TIP ID: 2945	Agency ID: CM074A	Title:	District TDM (goDCgo)	
	Maintenance			
TIP ID: 5347	Agency ID: CI046A , CI047	Title:	Traffic Signal Maintenance NHPP-STP	
Urban Forest	-			
TIP ID: 5313	Agency ID: CG311, CG312,	Title:	Urban Forestry Program	
TERMs	on Emissions Reduction Mea	CIIKOC		
			Our and an October 1971	
TIP ID: 3219	Agency ID: ZU022A	ritte:	Commuter Connections Program	
Maintenance Bloomingdale/LeDroit Park Medium Term Flood Mitigation Project				
		Flood	Mitigation Project	
Bloomingdale	e/LeDroit Park Medium Term			
Bloomingdale		Title:	Mitigation Project Bloomingdale/LeDroit Park Medium Term Flood Mitigation Project	
Bloomingdale	e/LeDroit Park Medium Term Agency ID: FLD01	Title:		
Bloomingdale TIP ID: 6190 Bridge Replace	e/LeDroit Park Medium Term Agency ID: FLD01 cement/Rehabilitation Progra	Title: am Title:	Bloomingdale/LeDroit Park Medium Term Flood Mitigation Project	
Bloomingdale TIP ID: 6190 Bridge Replac TIP ID: 6427	e/LeDroit Park Medium Term Agency ID: FLD01 cement/Rehabilitation Progra Agency ID: Agency ID: AF067A	Title: am Title: Title:	Bloomingdale/LeDroit Park Medium Term Flood Mitigation Project Kenilworth Terrace Bridge over Watts Branch Emergency Transportation Project	
Bloomingdale TIP ID: 6190 Bridge Replac TIP ID: 6427 TIP ID: 5298	e/LeDroit Park Medium Term Agency ID: FLD01 cement/Rehabilitation Progra Agency ID: Agency ID: AF067A Agency ID: CD032C, MNT0	Title: am Title: Title: Title:	Bloomingdale/LeDroit Park Medium Term Flood Mitigation Project Kenilworth Terrace Bridge over Watts Branch Emergency Transportation Project Bridge Design Consultant Services	
Bloomingdale TIP ID: 6190 Bridge Replac TIP ID: 6427 TIP ID: 5298 TIP ID: 3202 TIP ID: 5342	Agency ID: FLD01 Cement/Rehabilitation Progra Agency ID: Agency ID: AF067A Agency ID: CD032C, MNT0 Agency ID: CD046A	Title: am Title: Title: Title: Title:	Bloomingdale/LeDroit Park Medium Term Flood Mitigation Project Kenilworth Terrace Bridge over Watts Branch Emergency Transportation Project Bridge Design Consultant Services Approach Bridges to 14th Street Bridge	
Bloomingdale TIP ID: 6190 Bridge Replace TIP ID: 6427 TIP ID: 5298 TIP ID: 3202 TIP ID: 5342 TIP ID: 5337	Agency ID: FLD01 Cement/Rehabilitation Progra Agency ID: Agency ID: AF067A Agency ID: CD032C, MNT0 Agency ID: CD046A Agency ID: CD051A	Title: am Title: Title: Title: Title: Title:	Bloomingdale/LeDroit Park Medium Term Flood Mitigation Project Kenilworth Terrace Bridge over Watts Branch Emergency Transportation Project Bridge Design Consultant Services Approach Bridges to 14th Street Bridge Replacement of Pedestrian Bridges over Kenilworth Ave	
Bloomingdale TIP ID: 6190 Bridge Replace TIP ID: 6427 TIP ID: 5298 TIP ID: 3202 TIP ID: 5342 TIP ID: 5337 TIP ID: 5334	Agency ID: FLD01 Cement/Rehabilitation Progra Agency ID: Agency ID: AF067A Agency ID: CD032C, MNT0 Agency ID: CD046A Agency ID: CD051A Agency ID: CD052A	Title: am Title: Title: Title: Title: Title: Title: Title:	Bloomingdale/LeDroit Park Medium Term Flood Mitigation Project Kenilworth Terrace Bridge over Watts Branch Emergency Transportation Project Bridge Design Consultant Services Approach Bridges to 14th Street Bridge Replacement of Pedestrian Bridges over Kenilworth Ave Safety Improvements of Benning Road Bridges over Kenilworth Ave	
Bloomingdale TIP ID: 6190 Bridge Replace TIP ID: 6427 TIP ID: 5298 TIP ID: 3202 TIP ID: 5342 TIP ID: 5337 TIP ID: 5334 TIP ID: 5334	Agency ID: FLD01 Cement/Rehabilitation Progra Agency ID: Agency ID: Agency ID: AF067A Agency ID: CD032C, MNT0 Agency ID: CD046A Agency ID: CD051A Agency ID: CD052A Agency ID: CD062A	Title: am Title: Title: Title: Title: Title: Title: Title: Title:	Bloomingdale/LeDroit Park Medium Term Flood Mitigation Project Kenilworth Terrace Bridge over Watts Branch Emergency Transportation Project Bridge Design Consultant Services Approach Bridges to 14th Street Bridge Replacement of Pedestrian Bridges over Kenilworth Ave Safety Improvements of Benning Road Bridges over Kenilworth Ave Citywide Consultant Bridge Inspection	
Bloomingdale TIP ID: 6190 Bridge Replace TIP ID: 6427 TIP ID: 5298 TIP ID: 3202 TIP ID: 5342 TIP ID: 5337 TIP ID: 5334 TIP ID: 5334 TIP ID: 5316	Agency ID: FLD01 Cement/Rehabilitation Progra Agency ID: Agency ID: Agency ID: AF067A Agency ID: CD032C, MNT0 Agency ID: CD046A Agency ID: CD051A Agency ID: CD052A Agency ID: CD062A Agency ID: CD062A	Title: am Title: Title: Title: Title: Title: Title: Title: Title: Title:	Bloomingdale/LeDroit Park Medium Term Flood Mitigation Project Kenilworth Terrace Bridge over Watts Branch Emergency Transportation Project Bridge Design Consultant Services Approach Bridges to 14th Street Bridge Replacement of Pedestrian Bridges over Kenilworth Ave Safety Improvements of Benning Road Bridges over Kenilworth Ave Citywide Consultant Bridge Inspection Impact Attenuators and Guiderails	
Bloomingdale TIP ID: 6190 Bridge Replace TIP ID: 6427 TIP ID: 5298 TIP ID: 3202 TIP ID: 5342 TIP ID: 5334 TIP ID: 5334 TIP ID: 5334 TIP ID: 5316 TIP ID: 5804	Agency ID: FLD01 Cement/Rehabilitation Progra Agency ID: AF067A Agency ID: AF067A Agency ID: CD032C, MNT0 Agency ID: CD046A Agency ID: CD051A Agency ID: CD052A Agency ID: CD062A Agency ID: CD062A Agency ID: CD062A Agency ID: MRR04A	Title: am Title:	Bloomingdale/LeDroit Park Medium Term Flood Mitigation Project Kenilworth Terrace Bridge over Watts Branch Emergency Transportation Project Bridge Design Consultant Services Approach Bridges to 14th Street Bridge Replacement of Pedestrian Bridges over Kenilworth Ave Safety Improvements of Benning Road Bridges over Kenilworth Ave Citywide Consultant Bridge Inspection Impact Attenuators and Guiderails East Capitol St. Bridge over Anacostia River, Br. # 233	
Bloomingdale TIP ID: 6190 Bridge Replace TIP ID: 6427 TIP ID: 5298 TIP ID: 5292 TIP ID: 5342 TIP ID: 5337 TIP ID: 5334 TIP ID: 5334 TIP ID: 5316 TIP ID: 5804 TIP ID: 5433	Agency ID: FLD01 Cement/Rehabilitation Progra Agency ID: Agency ID: Agency ID: AF067A Agency ID: CD032C, MNT0 Agency ID: CD051A Agency ID: CD052A Agency ID: CD062A Agency ID: CD062A Agency ID: CD062A Agency ID: MRR04A Agency ID: PM094A, CD05	Title: am Title:	Bloomingdale/LeDroit Park Medium Term Flood Mitigation Project Kenilworth Terrace Bridge over Watts Branch Emergency Transportation Project Bridge Design Consultant Services Approach Bridges to 14th Street Bridge Replacement of Pedestrian Bridges over Kenilworth Ave Safety Improvements of Benning Road Bridges over Kenilworth Ave Citywide Consultant Bridge Inspection Impact Attenuators and Guiderails East Capitol St. Bridge over Anacostia River, Br. # 233 Bridge management Project/AASHTOWARE	
Bloomingdale TIP ID: 6190 Bridge Replace TIP ID: 6427 TIP ID: 5298 TIP ID: 53202 TIP ID: 5337 TIP ID: 5334 TIP ID: 5334 TIP ID: 5334 TIP ID: 5316 TIP ID: 5804 TIP ID: 5433 Maintenance	Agency ID: FLD01 Cement/Rehabilitation Progra Agency ID: AF067A Agency ID: AF067A Agency ID: CD032C, MNT0 Agency ID: CD051A Agency ID: CD052A Agency ID: CD062A Agency ID: CD062A Agency ID: MRR04A Agency ID: PM094A, CD05 Of Stormwater management	Title: am Title:	Bloomingdale/LeDroit Park Medium Term Flood Mitigation Project Kenilworth Terrace Bridge over Watts Branch Emergency Transportation Project Bridge Design Consultant Services Approach Bridges to 14th Street Bridge Replacement of Pedestrian Bridges over Kenilworth Ave Safety Improvements of Benning Road Bridges over Kenilworth Ave Citywide Consultant Bridge Inspection Impact Attenuators and Guiderails East Capitol St. Bridge over Anacostia River, Br. # 233 Bridge management Project/AASHTOWARE Management Ponds	
Bloomingdale TIP ID: 6190 Bridge Replace TIP ID: 6427 TIP ID: 5298 TIP ID: 3202 TIP ID: 5342 TIP ID: 5337 TIP ID: 5334 TIP ID: 5334 TIP ID: 5316 TIP ID: 5804 TIP ID: 5433 Maintenance TIP ID: 3242	Agency ID: FLD01 Agency ID: FLD01 Agency ID: Agency ID: Agency ID: AF067A Agency ID: CD032C, MNT0 Agency ID: CD051A Agency ID: CD052A Agency ID: CD062A Agency ID: CD062A Agency ID: MRR04A Agency ID: PM094A, CD05 of Stormwater management Agency ID: CA303C, MNT0	Title: am Title:	Bloomingdale/LeDroit Park Medium Term Flood Mitigation Project Kenilworth Terrace Bridge over Watts Branch Emergency Transportation Project Bridge Design Consultant Services Approach Bridges to 14th Street Bridge Replacement of Pedestrian Bridges over Kenilworth Ave Safety Improvements of Benning Road Bridges over Kenilworth Ave Citywide Consultant Bridge Inspection Impact Attenuators and Guiderails East Capitol St. Bridge over Anacostia River, Br. # 233 Bridge management Project/AASHTOWARE	
Bloomingdale TIP ID: 6190 Bridge Replace TIP ID: 6427 TIP ID: 5298 TIP ID: 5292 TIP ID: 5342 TIP ID: 5337 TIP ID: 5334 TIP ID: 5334 TIP ID: 5316 TIP ID: 5433 Maintenance TIP ID: 3242 Normanstone	Agency ID: FLD01 Agency ID: FLD01 Agency ID: AF067A Agency ID: AF067A Agency ID: CD032C, MNT0 Agency ID: CD051A Agency ID: CD052A Agency ID: CD062A Agency ID: CD062A Agency ID: MRR04A Agency ID: PM094A, CD05 of Stormwater management Agency ID: CA303C, MNT0	Title: am Title:	Bloomingdale/LeDroit Park Medium Term Flood Mitigation Project Kenilworth Terrace Bridge over Watts Branch Emergency Transportation Project Bridge Design Consultant Services Approach Bridges to 14th Street Bridge Replacement of Pedestrian Bridges over Kenilworth Ave Safety Improvements of Benning Road Bridges over Kenilworth Ave Citywide Consultant Bridge Inspection Impact Attenuators and Guiderails East Capitol St. Bridge over Anacostia River, Br. # 233 Bridge management Project/AASHTOWARE Management Ponds Maintenance, Rehab and Reconstruction of Stormwater-Hydraulic Structur	
Bloomingdale TIP ID: 6190 Bridge Replace TIP ID: 6427 TIP ID: 5298 TIP ID: 5292 TIP ID: 5342 TIP ID: 5334 TIP ID: 5334 TIP ID: 5316 TIP ID: 5316 TIP ID: 5433 Maintenance TIP ID: 3242 Normanstone TIP ID: 6194	Agency ID: FLD01 Agency ID: FLD01 Agency ID: AF067A Agency ID: AF067A Agency ID: CD032C, MNT0 Agency ID: CD046A Agency ID: CD051A Agency ID: CD052A Agency ID: CD062A Agency ID: CD062A Agency ID: MRR04A Agency ID: PM094A, CD05 of Stormwater management Agency ID: CA303C, MNT0 E/Fulton Street Culvert & LID Agency ID: Temp1315	Title: am Title:	Bloomingdale/LeDroit Park Medium Term Flood Mitigation Project Kenilworth Terrace Bridge over Watts Branch Emergency Transportation Project Bridge Design Consultant Services Approach Bridges to 14th Street Bridge Replacement of Pedestrian Bridges over Kenilworth Ave Safety Improvements of Benning Road Bridges over Kenilworth Ave Citywide Consultant Bridge Inspection Impact Attenuators and Guiderails East Capitol St. Bridge over Anacostia River, Br. # 233 Bridge management Project/AASHTOWARE Management Ponds	
Bloomingdale TIP ID: 6190 Bridge Replace TIP ID: 6427 TIP ID: 5298 TIP ID: 5292 TIP ID: 5342 TIP ID: 5337 TIP ID: 5334 TIP ID: 5334 TIP ID: 5316 TIP ID: 5433 Maintenance TIP ID: 3242 Normanstone TIP ID: 6194 Resurfacing \$	Agency ID: FLD01 Agency ID: FLD01 Agency ID: AGency ID: Agency ID: AF067A Agency ID: CD032C, MNT0 Agency ID: CD051A Agency ID: CD052A Agency ID: CD062A Agency ID: CD062A Agency ID: MRR04A Agency ID: PM094A, CD05 of Stormwater management Agency ID: CA303C, MNT0 Agency ID: CH062A Agency ID: CH062A Agency ID: MRR04A Agency ID: PM094A, CD05 of Stormwater management Agency ID: CA303C, MNT0 Agency ID: Temp1315 Streets and Freeways Citywice	Title: am Title:	Bloomingdale/LeDroit Park Medium Term Flood Mitigation Project Kenilworth Terrace Bridge over Watts Branch Emergency Transportation Project Bridge Design Consultant Services Approach Bridges to 14th Street Bridge Replacement of Pedestrian Bridges over Kenilworth Ave Safety Improvements of Benning Road Bridges over Kenilworth Ave Citywide Consultant Bridge Inspection Impact Attenuators and Guiderails East Capitol St. Bridge over Anacostia River, Br. # 233 Bridge management Project/AASHTOWARE Management Ponds Maintenance, Rehab and Reconstruction of Stormwater-Hydraulic Structur Normanstone/Fulton Street Culvert & LID	
Bloomingdale TIP ID: 6190 Bridge Replace TIP ID: 6427 TIP ID: 5298 TIP ID: 5292 TIP ID: 5342 TIP ID: 5334 TIP ID: 5334 TIP ID: 5316 TIP ID: 5316 TIP ID: 5433 Maintenance TIP ID: 3242 Normanstone TIP ID: 6194	Agency ID: FLD01 Agency ID: FLD01 Agency ID: AF067A Agency ID: AF067A Agency ID: CD032C, MNT0 Agency ID: CD046A Agency ID: CD051A Agency ID: CD052A Agency ID: CD062A Agency ID: CD062A Agency ID: MRR04A Agency ID: PM094A, CD05 of Stormwater management Agency ID: CA303C, MNT0 E/Fulton Street Culvert & LID Agency ID: Temp1315	Title: am Title:	Bloomingdale/LeDroit Park Medium Term Flood Mitigation Project Kenilworth Terrace Bridge over Watts Branch Emergency Transportation Project Bridge Design Consultant Services Approach Bridges to 14th Street Bridge Replacement of Pedestrian Bridges over Kenilworth Ave Safety Improvements of Benning Road Bridges over Kenilworth Ave Citywide Consultant Bridge Inspection Impact Attenuators and Guiderails East Capitol St. Bridge over Anacostia River, Br. # 233 Bridge management Project/AASHTOWARE Management Ponds Maintenance, Rehab and Reconstruction of Stormwater-Hydraulic Structur	

Maintenance DDOT D-3

DISTRICT OF COLUMBIA FY 2017-2022 TIP PROJECT TYPE INDEX

Streetlight Asset Mgmt & Streetlight Construction - Federal

TIP ID: 5439 Agency ID: AD017A Title: Citywide streetlight construction
TIP ID: 5385 Agency ID: AD020A Title: Streetlight Asset Mgmt - Federal

Streetlight Asset Mgmt & Streetlight Construction - Local

TIP ID: 5350 Agency ID: AD304 Title: Streetlight Asset Mgmt & Streetlight Construction - Local

Systems Maintenance

TIP ID: 2699 Agency ID: CD018A, CD01 Title: Asset Preservation of Tunnels in the District of Columbia

TIP ID: 2927 Agency ID: CD036A, CD04 Title: Citywide FA Preventive Maintenance

Transit

5303/5304 FTA Program

TIP ID: 6102 Agency ID: Title: 5303/5304 FTA Program

DC Circulator New Buses for Replacement and Expansion

TIP ID: 6105 Agency ID: Title: DC Circulator New Buses for Replacement and Expansion

DC Circulator Expansion - Phase I

TIP ID: 6103 Agency ID: Title: DC Circulator Expansion - Phase I

Streetcar

TIP ID: 5754 Agency ID: CM080A Title: Benning Road Extension

TIP ID: 5755 Agency ID: STC12A Title: Union Station to Georgetown Premium Transit; K Street Transit

Freight

District Freight Plan

TIP ID: 5922 Agency ID: AF081A Title: District Freight Plan

Off-Hours Freight Delivery Pilot Project

TIP ID: 6408 Agency ID: Title: Off-Hours Freight Delivery Pilot Project

Planning and Systems Enhancement for Weight Stations

TIP ID: 2633 Agency ID: CI029A, CI053 Title: Size and Weight Enforcement Program

Virginia Avenue Tunnel Project

TIP ID: 5959 Agency ID: MRR16A Title: Virginia Avenue Tunnel Project

Freight DDOT D-4

SUBURBAN MARYLAND FY 2017-2022 TIP PROJECT TYPE INDEX

Interstate		
	ins Mill Road Interchange	
TIP ID: 3044	Agency ID: MO3511	Title: I-270 at Watkins Mill Road Interchange Construction
I-270/I-495 W	est Side Corridor	
TIP ID: 6444	Agency ID: MO0691	Title: I-270 Innovative Congestion Management
TIP ID: 6432	Agency ID: MO8382	Title: I-495, Capital Beltway, American Legion Bridge Planning Study
I-270/US 15 C	Corridor	
TIP ID: 6431	Agency ID: FR1881	Title: US 15/US 40 Frederick Freeway Highway Reconstruction
I-70/US 40 at	MD 144FA, Meadow Road,	and Old National Pike Interchange
TIP ID: 6411	Agency ID: FR5801	Title: I-70/US 40 at MD 144FA, Meadow Road, and Old National Pike Interchange C
I-95/I-495 at C	Greenbelt Metro Station Int	erchange
TIP ID: 2894	Agency ID: PG3331	Title: I-95/I-495 at Greenbelt Metro Station Interchange Construction
MD 5 at I-95/I	-495 Interchange	
TIP ID: 3554	Agency ID: PG4941	Title: MD 5 at I-95/I-495 Phase 2 Highway Reconstruction
Primary		
MD 210 Corri	dor	
TIP ID: 4879	Agency ID: PG7001	Title: MD 210 at Kerby Hill Road/Livingston Road
	and Parkway Interchange	
TIP ID: 3547	Agency ID: PG6181	Title: MD 4 at Suitland Parkway Interchange Construction
MD 5 Corrido		
TIP ID: 4882	Agency ID: PG1751	Title: MD 5 at MD 373 and Brandywine Road Interchange Construction
TIP ID: 3469	Agency ID: PG3916	Title: MD 5 Corridor Study
TIP ID: 6395	Agency ID: PG5971	Title: MD 5 at Linda Lane Intersection Improvements
US 1 Corrido	r	
TIP ID: 3108	Agency ID: PG6241	Title: US 1 Highway Reconstruction
US 15 at Mon	nocacy Boulevard Interchai	nge
TIP ID: 4892	Agency ID: FR5711	Title: US 15 at Monocacy Boulevard Interchange Construction
US 29 Corrid		
TIP ID: 6389	Agency ID: MO4253	Title: US 29 at Stewart Lane, Tech Road, Greencastle Road, and Blackburn Road In
	dor (Waldorf Area)	
TIP ID: 4881	Agency ID: CH2031	Title: US 301 Waldorf Area Project
US 50 Corrid		Titles 110 50 Feesileilite Ouele
TIP ID: 6398	Agency ID: PG0641	Title: US 50 Feasibility Study
Secondar Joint Base A	y ndrews BRAC Improvemer	nts
TIP ID: 5759	Agency ID: PG7801	Title: Joint Base Andrews BRAC Improvements
TIP ID: 6392	Agency ID: PG7802	Title: MD 337 at MD 218 and I-95/I-495 NB Off-Ramp BRAC Intersection Improveme
MD 124 Corri	<u> </u>	חמום. איז מני שווי ביוע מות בייטורים מא כפייין מייט מוייט מא בייטורים מא מווים מוייט מויי
TIP ID: 3057	Agency ID: MO6322	Title: MD 124 Phases 2-3 Highway Reconstruction
MD 180/MD 3	-	THE TATE HASES 2-5 HIGHWAY NECONSTRUCTION
TIP ID: 6489	Agency ID: FR6781	Title: MD 180, Jefferson Pike - Urban Reconstruction
111 1D. 0409	Agency ID. FRO/OI	TIME. MID 100, JEHEISCH FIRE - CIDAH NECCHSHUCHOH

SUBURBAN MARYLAND FY 2017-2022 TIP PROJECT TYPE INDEX

MD 20/MD 400	Comiden		
MD 28/MD 198			
TIP ID: 3476	Agency ID: MO8861		MD 28/MD 198 Corridor Study
	ndolph Road/Montrose Park	-	-
TIP ID: 3542	Agency ID: MO3441	l itle:	MD 355 Phase 2 Highway Reconstruction
MD 85 Corrido		T '()	
TIP ID: 6483 MD 97 at Broo	Agency ID: FRNEW3	Title:	MD 85 Buckeystown Pike
		T:41	MD 07 of Decelorable History Construction
TIP ID: 3106	Agency ID: MO7461 dolph Road Interchange	Title:	MD 97 at Brookeville Highway Construction
TIP ID: 3104	_	Title	MD 07 at Dandalah Baad Intershanga Canatrustian
	Agency ID: MO8541 omery Hills Study	riue.	MD 97 at Randolph Road Interchange Construction
TIP ID: 5420	Agency ID: MO2241	Titlo:	MD 97 Montgomery Hills Study
	t Activity Bethesda BRAC In		
TIP ID: 6384	Agency ID: MO5931	-	Naval Support Activity Bethesda BRAC Improvements
TIP ID: 5998	Agency ID: MO5932		MD 355 at Cedar Lane and Jones Bridge Road Phases 1-2 BRAC Intersection
TIP ID: 6072	Agency ID: MO5933		MD 187 at West Cedar Lane/Oakmont Avenue BRAC Intersection Improveme
TIP ID: 6122	Agency ID: MO5934		MD 355 BRAC Highway Improvements
	-		
TIP ID: 6077	Agency ID: MO5936		MD 320 at Sligo Creek Parkway BRAC Improvements Mitigation
TIP ID: 6071	Agency ID: MO5938	litle:	MD 185 at Jones Bridge Road and Kensington Parkway Phase 3 BRAC Inters
Other Bladensburg	War of 1812 Archaeological/	Histor	ical Study
	via or 1012 Archaeological		·
TID ID: 6300	Δαρηςν ID: DC7621	Titla:	Riadonshura War of 1812 Archaeological/Historical Study
TIP ID: 6399 System Prese	Agency ID: PG7621	Title:	Bladensburg War of 1812 Archaeological/Historical Study
System Prese	rvation Projects		
System Prese	Agency ID:	Title:	MD 355 Frederick Road Bridge Relplacement over Little Bennett Creek
System Prese TIP ID: 6532 TIP ID: 3081	Agency ID: AWBR	Title:	MD 355 Frederick Road Bridge Relplacement over Little Bennett Creek Bridge Replacement and Rehabilitation
System Prese TIP ID: 6532 TIP ID: 3081 TIP ID: 5838	Agency ID: AWBR Agency ID: AWCE	Title: Title: Title:	MD 355 Frederick Road Bridge Relplacement over Little Bennett Creek Bridge Replacement and Rehabilitation Congressional Earmarks
System Prese TIP ID: 6532 TIP ID: 3081 TIP ID: 5838 TIP ID: 3085	Agency ID: AWBR Agency ID: AWCE Agency ID: AWCE	Title: Title: Title: Title:	MD 355 Frederick Road Bridge Relplacement over Little Bennett Creek Bridge Replacement and Rehabilitation Congressional Earmarks Congestion Management
System Prese TIP ID: 6532 TIP ID: 3081 TIP ID: 5838 TIP ID: 3085 TIP ID: 3038	Agency ID: AWBR Agency ID: AWCE Agency ID: AWCM Agency ID: AWCM	Title: Title: Title: Title: Title:	MD 355 Frederick Road Bridge Relplacement over Little Bennett Creek Bridge Replacement and Rehabilitation Congressional Earmarks Congestion Management Environmental Projects
System Prese TIP ID: 6532 TIP ID: 3081 TIP ID: 5838 TIP ID: 3085 TIP ID: 3038 TIP ID: 3082	Agency ID: AWBR Agency ID: AWCE Agency ID: AWCM Agency ID: AWCM Agency ID: AWEN Agency ID: AWRR	Title: Title: Title: Title: Title: Title:	MD 355 Frederick Road Bridge Relplacement over Little Bennett Creek Bridge Replacement and Rehabilitation Congressional Earmarks Congestion Management Environmental Projects Resurfacing and Rehabilitation
System Prese TIP ID: 6532 TIP ID: 3081 TIP ID: 5838 TIP ID: 3085 TIP ID: 3038 TIP ID: 3082 TIP ID: 3084	Agency ID: AWBR Agency ID: AWCE Agency ID: AWCM Agency ID: AWCM	Title: Title: Title: Title: Title: Title:	MD 355 Frederick Road Bridge Relplacement over Little Bennett Creek Bridge Replacement and Rehabilitation Congressional Earmarks Congestion Management Environmental Projects
System Prese TIP ID: 6532 TIP ID: 3081 TIP ID: 5838 TIP ID: 3085 TIP ID: 3038 TIP ID: 3082	Agency ID: AWBR Agency ID: AWCE Agency ID: AWCM Agency ID: AWCM Agency ID: AWEN Agency ID: AWRR	Title: Title: Title: Title: Title: Title: Title:	MD 355 Frederick Road Bridge Relplacement over Little Bennett Creek Bridge Replacement and Rehabilitation Congressional Earmarks Congestion Management Environmental Projects Resurfacing and Rehabilitation
System Prese TIP ID: 6532 TIP ID: 3081 TIP ID: 5838 TIP ID: 3085 TIP ID: 3038 TIP ID: 3082 TIP ID: 3084	Agency ID: AWBR Agency ID: AWCE Agency ID: AWCM Agency ID: AWCM Agency ID: AWCM Agency ID: AWRN Agency ID: AWRR Agency ID: AWSS	Title: Title: Title: Title: Title: Title: Title: Title:	MD 355 Frederick Road Bridge Relplacement over Little Bennett Creek Bridge Replacement and Rehabilitation Congressional Earmarks Congestion Management Environmental Projects Resurfacing and Rehabilitation Safety and Spot Improvements
System Prese TIP ID: 6532 TIP ID: 3081 TIP ID: 5838 TIP ID: 3085 TIP ID: 3038 TIP ID: 3082 TIP ID: 3084 TIP ID: 2710	Agency ID: AWBR Agency ID: AWCE Agency ID: AWCM Agency ID: AWCM Agency ID: AWEN Agency ID: AWRR Agency ID: AWRR Agency ID: AWSS Agency ID: AWTE	Title:	MD 355 Frederick Road Bridge Relplacement over Little Bennett Creek Bridge Replacement and Rehabilitation Congressional Earmarks Congestion Management Environmental Projects Resurfacing and Rehabilitation Safety and Spot Improvements Transportation Alternatives
System Prese TIP ID: 6532 TIP ID: 3081 TIP ID: 5838 TIP ID: 3085 TIP ID: 3038 TIP ID: 3082 TIP ID: 3084 TIP ID: 2710 TIP ID: 3083	Agency ID: AWBR Agency ID: AWCE Agency ID: AWCM Agency ID: AWCM Agency ID: AWRN Agency ID: AWRN Agency ID: AWRR Agency ID: AWSS Agency ID: AWTE Agency ID: AWUR	Title:	MD 355 Frederick Road Bridge Relplacement over Little Bennett Creek Bridge Replacement and Rehabilitation Congressional Earmarks Congestion Management Environmental Projects Resurfacing and Rehabilitation Safety and Spot Improvements Transportation Alternatives Urban Reconstruction
System Prese TIP ID: 6532 TIP ID: 3081 TIP ID: 5838 TIP ID: 3085 TIP ID: 3038 TIP ID: 3082 TIP ID: 3084 TIP ID: 2710 TIP ID: 3083 TIP ID: 6517	Agency ID: AWBR Agency ID: AWCE Agency ID: AWCE Agency ID: AWCM Agency ID: AWEN Agency ID: AWRR Agency ID: AWRR Agency ID: AWS Agency ID: AWTE Agency ID: AWUR Agency ID: CH2061	Title:	MD 355 Frederick Road Bridge Relplacement over Little Bennett Creek Bridge Replacement and Rehabilitation Congressional Earmarks Congestion Management Environmental Projects Resurfacing and Rehabilitation Safety and Spot Improvements Transportation Alternatives Urban Reconstruction MD 234 Gilbert Swamp Run Bridge Replacement
System Prese TIP ID: 6532 TIP ID: 3081 TIP ID: 5838 TIP ID: 3085 TIP ID: 3038 TIP ID: 3082 TIP ID: 3084 TIP ID: 2710 TIP ID: 3083 TIP ID: 6517 TIP ID: 6481	Agency ID: AWBR Agency ID: AWCE Agency ID: AWCM Agency ID: AWCM Agency ID: AWRN Agency ID: AWRN Agency ID: AWRR Agency ID: AWSS Agency ID: AWTE Agency ID: AWUR Agency ID: CH2061 Agency ID: FR1301	Title:	MD 355 Frederick Road Bridge Relplacement over Little Bennett Creek Bridge Replacement and Rehabilitation Congressional Earmarks Congestion Management Environmental Projects Resurfacing and Rehabilitation Safety and Spot Improvements Transportation Alternatives Urban Reconstruction MD 234 Gilbert Swamp Run Bridge Replacement US 15 Catoctin Mountain Highway Bridge Replacement
System Preserving ID: 6532 TIP ID: 6532 TIP ID: 3081 TIP ID: 5838 TIP ID: 3085 TIP ID: 3082 TIP ID: 3084 TIP ID: 2710 TIP ID: 3083 TIP ID: 6517 TIP ID: 6481 TIP ID: 6518	Agency ID: AWBR Agency ID: AWCE Agency ID: AWCM Agency ID: AWCM Agency ID: AWCN Agency ID: AWRR Agency ID: AWRR Agency ID: AWTE Agency ID: AWUR Agency ID: CH2061 Agency ID: FR1301 Agency ID: FR1321	Title:	MD 355 Frederick Road Bridge Relplacement over Little Bennett Creek Bridge Replacement and Rehabilitation Congressional Earmarks Congestion Management Environmental Projects Resurfacing and Rehabilitation Safety and Spot Improvements Transportation Alternatives Urban Reconstruction MD 234 Gilbert Swamp Run Bridge Replacement US 15 Catoctin Mountain Highway Bridge Replacement MD 355 Urbana Pike Bridge Replacement
System Preserving ID: 6532 TIP ID: 6532 TIP ID: 3081 TIP ID: 5838 TIP ID: 3085 TIP ID: 3082 TIP ID: 3084 TIP ID: 2710 TIP ID: 3083 TIP ID: 6517 TIP ID: 6481 TIP ID: 6518 TIP ID: 6488	Agency ID: AWBR Agency ID: AWCE Agency ID: AWCE Agency ID: AWCM Agency ID: AWEN Agency ID: AWRR Agency ID: AWRR Agency ID: AWTE Agency ID: AWUR Agency ID: CH2061 Agency ID: FR1301 Agency ID: FR1321 Agency ID: FR3501	Title:	MD 355 Frederick Road Bridge Relplacement over Little Bennett Creek Bridge Replacement and Rehabilitation Congressional Earmarks Congestion Management Environmental Projects Resurfacing and Rehabilitation Safety and Spot Improvements Transportation Alternatives Urban Reconstruction MD 234 Gilbert Swamp Run Bridge Replacement US 15 Catoctin Mountain Highway Bridge Replacement MD 355 Urbana Pike Bridge Replacement US 40 AL Urban Reconstruction
System Preserving ID: 6532 TIP ID: 6532 TIP ID: 3081 TIP ID: 5838 TIP ID: 3085 TIP ID: 3082 TIP ID: 3084 TIP ID: 2710 TIP ID: 3083 TIP ID: 6517 TIP ID: 6481 TIP ID: 6488 TIP ID: 6439	Agency ID: AWBR Agency ID: AWCE Agency ID: AWCE Agency ID: AWCM Agency ID: AWEN Agency ID: AWRR Agency ID: AWRR Agency ID: AWTE Agency ID: AWUR Agency ID: CH2061 Agency ID: FR1301 Agency ID: FR3501 Agency ID: FR3501 Agency ID: FR5361	Title:	MD 355 Frederick Road Bridge Relplacement over Little Bennett Creek Bridge Replacement and Rehabilitation Congressional Earmarks Congestion Management Environmental Projects Resurfacing and Rehabilitation Safety and Spot Improvements Transportation Alternatives Urban Reconstruction MD 234 Gilbert Swamp Run Bridge Replacement US 15 Catoctin Mountain Highway Bridge Replacement MD 355 Urbana Pike Bridge Replacement US 40 AL Urban Reconstruction MD 140 Flat Run Bridge Replacement
System Preserving ID: 6532 TIP ID: 6532 TIP ID: 3081 TIP ID: 5838 TIP ID: 3085 TIP ID: 3082 TIP ID: 3084 TIP ID: 3084 TIP ID: 3083 TIP ID: 6517 TIP ID: 6518 TIP ID: 6488 TIP ID: 6489 TIP ID: 6486	Agency ID: AWBR Agency ID: AWCE Agency ID: AWCE Agency ID: AWCM Agency ID: AWRN Agency ID: AWRN Agency ID: AWRN Agency ID: AWTE Agency ID: AWUR Agency ID: CH2061 Agency ID: FR1301 Agency ID: FR3501 Agency ID: FR5361 Agency ID: FR5591	Title:	MD 355 Frederick Road Bridge Relplacement over Little Bennett Creek Bridge Replacement and Rehabilitation Congressional Earmarks Congestion Management Environmental Projects Resurfacing and Rehabilitation Safety and Spot Improvements Transportation Alternatives Urban Reconstruction MD 234 Gilbert Swamp Run Bridge Replacement US 15 Catoctin Mountain Highway Bridge Replacement MD 355 Urbana Pike Bridge Replacement US 40 AL Urban Reconstruction MD 140 Flat Run Bridge Replacement MD 355 Urbana Pike Bridge Replacement MD 355 Urbana Pike Bridge Replacement MD 355 Urbana Pike Bridge Replacement
System Preserving ID: 6532 TIP ID: 6532 TIP ID: 3081 TIP ID: 5838 TIP ID: 3085 TIP ID: 3082 TIP ID: 3084 TIP ID: 3084 TIP ID: 3083 TIP ID: 6517 TIP ID: 6481 TIP ID: 6488 TIP ID: 6488 TIP ID: 6486 TIP ID: 6482	Agency ID: AWBR Agency ID: AWCE Agency ID: AWCE Agency ID: AWCM Agency ID: AWCM Agency ID: AWRR Agency ID: AWRR Agency ID: AWTE Agency ID: AWUR Agency ID: CH2061 Agency ID: FR1301 Agency ID: FR3501 Agency ID: FR5591 Agency ID: FR6471	Title:	MD 355 Frederick Road Bridge Relplacement over Little Bennett Creek Bridge Replacement and Rehabilitation Congressional Earmarks Congestion Management Environmental Projects Resurfacing and Rehabilitation Safety and Spot Improvements Transportation Alternatives Urban Reconstruction MD 234 Gilbert Swamp Run Bridge Replacement US 15 Catoctin Mountain Highway Bridge Replacement MD 355 Urbana Pike Bridge Replacement US 40 AL Urban Reconstruction MD 140 Flat Run Bridge Replacement MD 355 Urbana Pike Bridge Replacement

DRAFT 10/7/2016	F	SUBURBAN MARYLAND Y 2017-2022 TIP PROJECT TYPE INDEX
TIP ID: 6430	Agency ID: MO1881	Title: I-495 Inner Loop Resurfacing
TIP ID: 6538	Agency ID: MO2401	Title: MD 195, Carroll Avenue at Sligo Creek and Sligo Creek Parkway Bridge Repla
TIP ID: 6033	Agency ID: MO5821	Title: MD 193 I-495 Bridge Rehabilitation
TIP ID: 6487	Agency ID: PG0461	Title: MD 381 Brandywine Road Bridge Replacement
TIP ID: 6529	Agency ID: PG1061	Title: MD 212 A Urban Reconstruction
TIP ID: 6521	Agency ID: PG1272	Title: I-95/I-495 at MD 214 Bridges Replacement
TIP ID: 6522	Agency ID: PG1272	Title: I-95/I-495 at MD 214 Bridges Replacement
TIP ID: 6180	Agency ID: PG1291	Title: I-595/US 50 Resurfacing (Eastbound)
TIP ID: 6182	Agency ID: PG5431	Title: US 1 Drainage Improvements
TIP ID: 6150	Agency ID: PG5461	Title: MD 500 Community Safety and Enhancement Improvements
TIP ID: 6032	Agency ID: PG6641	Title: MD 4 MD 223 Bridges Replacement
TIP ID: 6437	Agency ID: PG6981	Title: I-95/I-495 Suitland Road Bridges Replacement
TIP ID: 6438	Agency ID: PG6982	Title: I-95/I-495 Suitland Parkway Bridges Replacement
TIP ID: 6183	Agency ID: PG7581	Title: MD 4 Community Safety and Enhancement Improvements
TIP ID: 6433	Agency ID: PG8231	Title: I-95 Resurfacing
TIP ID: 6514	Agency ID: PG9792	Title: I-595/US 50 Resurfacing (Westbound)
TIP ID: 6181	Agency ID: PG9795	Title: MD 5 Resurfacing
TERMs		
Transportatio	n Emissions Reduction Me	easures
TIP ID: 3566	Agency ID: AWCC	Title: Commuter Connections Program
TIP ID: 5773	Agency ID: AWGR	Title: Commuter Connections Program - Guaranteed Ride Home Baltimore/Saint M
Transit		
	Rapid Transit Study	
TIP ID: 6000	Agency ID: MO2441	Title: MD 586 Bus Rapid Transit Study
Maintenan Marc Improve		
TIP ID: 6400	Agency ID:	Title: MARC Improvements
Transit	Agency ID.	nue. MARC improvements
Large Urban (Operating	
TIP ID: 6147	Agency ID:	Title: Large Urban Systems - Preventive Maintenance
Large Urban S	Systems- Capital	, , , , , , , , , , , , , , , , , , ,
TIP ID: 2713	Agency ID: 0892/0893	Title: Large Urban Systems - Capital
MARC Rolling	Stock Overhauls and repl	
TIP ID: 6401	Agency ID:	Title: MARC Rolling Stock Overhauls and Replacements
Purple Line		
TIP ID: 2795	Agency ID:	Title: Purple Line

Title: Ridesharing - Statewide Program

Title: Rural Transit - Capital Assistance

Agency ID:

Agency ID: Part of 0218

Rural Transit - Capital Assistance

Ridesharing
TIP ID: 3760

TIP ID: 2602

SUBURBAN MARYLAND FY 2017-2022 TIP PROJECT TYPE INDEX

Rural Transit - Operating Assistance

TIP ID: 2853 Agency ID: Part of 0218 Title: Rural Transit - Operating Assistance

Seniors and Individuals with Disabilities

TIP ID: 6440 Agency ID: Title: Seniors and Individuals with Disabilities

Small Urban Systems - Capital

TIP ID: 3012 Agency ID: Part of 0217 Title: Small Urban Systems - Capital

Small Urban Systems - Operating Assistance

TIP ID: 2594 Agency ID: Part of 0217 Title: Small Urban Transit Systems - Operating Assistance

Secondary

Various Roads - County Capital Improvement Program

TIP ID: 5494 Agency ID: Title: Study, Design, ROW, & Construction

Bike/Ped

Bikeways & Trails Program - County Capital Improvement Program

TIP ID: 5495 Agency ID: F3 Title: Planning, Design & Construction

Bridge

Various Bridges - County Capital Improvement Program

TIP ID: 3173 Agency ID: F3 Title: Study, Design, ROW, Construction, Inspection & Training

Secondary

Burtonsville Access Road

TIP ID: 3498 Agency ID: P500500 Title: Burtonsville Access Road

Clarksburg Transportation Connections

TIP ID: 6020 Agency ID: P501315 Title: Clarksburg Transportation Connections

Goshen Road South

TIP ID: 3049 Agency ID: P501107 Title: Goshen Road South

Montrose Parkway East

TIP ID: 3703 Agency ID: P500717 Title: Montrose Parkway East

Snouffer School Road North

TIP ID: 3062 Agency ID: P501119 Title: Snouffer School Road North

Snouffer School Road: Sweet Autumn Dr. to Centerway Road

TIP ID: 6064 Agency ID: P501109 Title: Snouffer School Road: Sweet Autumn Dr. to Centerway Rd

Bike/Ped

Bethesda CBD Streetscape

TIP ID: 5943 Agency ID: P500102 Title: Bethesda CBD Streetscape

Bicycle Pedestrian Priority Area Improvements

TIP ID: 6365 Agency ID: P501532 Title: Bicycle and Pedestrian Priority Area Improvements

Bikeway Program - Minor Projects

TIP ID: 3066 Agency ID: P507596 Title: Annual Bikeway Program

Capital Crescent Trail

TIP ID: 6015 Agency ID: P501316 Title: Capital Crescent Trail

Falls Road East Side Hiker/Biker Path

TIP ID: 3429 Agency ID: P500905 Title: Falls Road East Side Hiker/Biker Path

Frederick Road Bike Path: Stringtown to Milestone Manor

TIP ID: 6063 Agency ID: P501118 Title: Frederick Road Bike Path: Stringtown to Milestone Manor

Montgomery County V - 4

SUBURBAN MARYLAND FY 2017-2022 TIP PROJECT TYPE INDEX

MacArthur Bo	ulevard Bikeway Improveme	nts- S	Segment 2
TIP ID: 5729	Agency ID: P500718	Title:	MacArthur Boulevard Bikeway Improvements
MD 355 Multin	nodal Crossing		
TIP ID: 5724	Agency ID: P501209	Title:	MD 355 Multimodal Crossing Project
Metropolitan E	Branch Trail		
TIP ID: 5942	Agency ID: P501110	Title:	Metropolitan Branch Trail
Needwood Ro	ad Bikepath		
TIP ID: 6016	Agency ID: P501304	Title:	Needwood Road Bikepath
Pedestrian Sa	fety Program		
TIP ID: 3642	Agency ID: P500333	Title:	Pedestrian Safety Program
Seven Locks I	Bikeway & Safety Improveme	ents	
TIP ID: 6017	Agency ID: P501303	Title:	Seven Locks Bikeway & Safety Improvements
Sidewalk & Inf	frastructure Revitalization		
TIP ID: 5975	Agency ID: P508182	Title:	Sidewalk & Curb Replacement
Sidewalk Prog	ıram - Minor Projects		
TIP ID: 3067	Agency ID: P506747	Title:	Sidewalk Program - Minor Projects
Transportation	n Improvements for Schools		
TIP ID: 6364	Agency ID: P509036	Title:	Transportation Improvements for Schools
Bridge			
Beach Drive B	ridge M-PK-24001		
TIP ID: 5912	Agency ID: P509132	Title:	Beach Drive Bridge M-PK-24001
Bridge Renova	ation		
TIP ID: 5972	Agency ID: P509753	Title:	Bridge Renovation
Brink Road Br	idge M-0064001		
TIP ID: 5913	Agency ID: P509132	Title:	Brink Road Bridge M-0064001
Garrett Park R	oad Bridge M-PK-04001		
TIP ID: 5916	Agency ID: P509132	Title:	Garrett Park Road Bridge M-PK-04001
Piney Meeting	house Road Bridge M-00210	01	
TIP ID: 5919	Agency ID: P501522	Title:	Piney Meetinghouse Road Bridge M-0021001
Enhancem	ent		
Silver Spring (Green Trail		
TIP ID: 3125	Agency ID: P509975	Title:	Silver Spring Green Trail
ITS			
Advanced Tra	nsportation Management Sy		
TIP ID: 3065	Agency ID: P509399	Title:	Advanced Transportation Management System
Traffic Signal	System Modernization		
TIP ID: 3648	Agency ID: P500704	Title:	Traffic Signal System Modernization
Other			
East Gude Dri	ve Roadway Improvements		
TIP ID: 6018	Agency ID: P501309	Title:	East Gude Drive Roadway Improvements
Intersection &	Spot Improvements		
TIP ID: 5980	Agency ID: P507017	Title:	Intersection & Spot Improvements

Montgomery County V - 5

SUBURBAN MARYLAND FY 2017-2022 TIP PROJECT TYPE INDEX

Neighborhood Traffic Calming

TIP ID: 5981 Agency ID: P509523 Title: Neighborhood Traffic Calming

Seminary Road Intersection Improvement

TIP ID: 6019 Agency ID: P501307 Title: Seminary Road Intersection Improvement

Streetlight Enhancements - CBD /Town Center

TIP ID: 5982 Agency ID: P500512 Title: Streetlight Enhancements - CBD / Town Center

Traffic Signals

TIP ID: 6065 Agency ID: P507154 Title: Traffic Signals

White Flint District East - Transportation

TIP ID: 5985 Agency ID: P501204 Title: White Flint District East - Transportation

White Flint District West: Transportation & Workaround

TIP ID: 5986 Agency ID: P501116 & P50 Title: White Flint District West: Transportation & West Workaround

White Flint Traffic Analysis and Mitigation

TIP ID: 5987 Agency ID: P501202 Title: White Flint Traffic Analysis and Mitigation

Maintenance

Bridge Preservation Program

TIP ID: 5971 Agency ID: P500313 Title: Bridge Preservation Program

Resurfacing: Primary/Arterial

TIP ID: 5974 Agency ID: P508527 Title: Resurfacing: Primary / Arterial

Transit Park and Ride Lot Renovations

TIP ID: 5976 Agency ID: P500534 Title: Transit Park and Ride Lot Renovations

Transit

ADA Compliance Transportation Access

TIP ID: 3068 Agency ID: P509325 Title: ADA Compliance Transportation Access

Bethesda Metro South Entrance

TIP ID: 5560 Agency ID: P500929 Title: Bethesda Metro South Entrance

Bus Stop Improvement Program

TIP ID: 3063 Agency ID: P507658 Title: Bus Stop Improvement Program

RideOn Bus Fleet

TIP ID: 3072 Agency ID: P500821 Title: Ride On Bus Fleet

Primary

Contee Road Reconstruction

TIP ID: 5424 Agency ID: Title: Contee Road Reconstruction

TIP ID: 5425 Agency ID: Title: Construct Contee Road from I-95 to Old Gunpowder Road

Secondary

Addison Road

TIP ID: 6367 Agency ID: Title: Addison Road I

Auth Road

TIP ID: 5608 Agency ID: Title: Auth Road II

Cherry Hill Road

TIP ID: 6369 Agency ID: Title: Cherry Hill Road III

Contee Road

TIP ID: 3114 Agency ID: Title: Contee Road

Prince George's County V - 6

SUBURBAN MARYLAND FY 2017-2022 TIP PROJECT TYPE INDEX

Governor Bri	dge Road		
TIP ID: 6509	Agency ID:	Title: 6	Governor's Bridge Road Bridge Reconstruction
	oad and Bridge	TILIO.	Sovernor 3 Bridge Road Bridge Reconstruction
TIP ID: 5806	Agency ID:	Title: F	Bridge Replacement - Livingston Road
Old Gunpowo		11.10.	Strage Replacement Livingston Road
TIP ID: 5258	Agency ID:	Title: C	Old Gunpowder Road II
Suitland Roa		11	on Camponaci Noda ii
TIP ID: 3157	Agency ID:	Title: S	Suitland Road
Surratts Road	•		zamana iteaa
TIP ID: 3159	Agency ID:	Title: S	Surratts Road
Traffic Conge	estion Improvemets		
TIP ID: 6373	Agency ID:	Title: T	Fraffic Congestion Improvements
Wheeler Road	d ,		
TIP ID: 3166	Agency ID:	Title: V	Wheeler Road
Bike/Ped			
Pedestrian Sa	afety Improvements		
TIP ID: 6370	Agency ID:	Title: F	Pedestrian Safety Improvements
School acces	s project		
TIP ID: 6026	Agency ID:	Title: S	School Access Project
Bridge			
Bridge Rehak	oilitation, Federal Aid		
TIP ID: 5401	Agency ID:	Title: E	Bridge Replacement, Federal Aid
Enhancen	nent	Title: E	Bridge Replacement, Federal Aid
Enhancen		Title: E	Bridge Replacement, Federal Aid
Enhancen	nent		Bridge Replacement, Federal Aid Coounty Revitalization & Restoration 2
Enhancen County Revita	nent alization & Restoration 2		
Enhancen County Revit: TIP ID: 6023 Green Street TIP ID: 6003	Agency ID: Agency ID:	Title: C	
Enhancen County Revit: TIP ID: 6023 Green Street TIP ID: 6003	nent alization & Restoration 2 Agency ID: Improvements	Title: C	Coounty Revitalization & Restoration 2
Enhancen County Revita TIP ID: 6023 Green Street TIP ID: 6003 Planning and TIP ID: 6371	Agency ID: Improvements Agency ID: site Acquisition 2 Agency ID:	Title: C	Coounty Revitalization & Restoration 2
Enhancen County Revita TIP ID: 6023 Green Street TIP ID: 6003 Planning and TIP ID: 6371	Agency ID: Agency ID: site Acquisition 2	Title: C	Coounty Revitalization & Restoration 2 Green/Complete Street Improvements
Enhancen County Revita TIP ID: 6023 Green Street TIP ID: 6003 Planning and TIP ID: 6371	Agency ID: Improvements Agency ID: site Acquisition 2 Agency ID:	Title: C	Coounty Revitalization & Restoration 2 Green/Complete Street Improvements
Enhancen County Revit TIP ID: 6023 Green Street TIP ID: 6003 Planning and TIP ID: 6371 Transportatio TIP ID: 6374 Other	Agency ID: Improvements Agency ID: site Acquisition 2 Agency ID: on Enhancements 2 Agency ID:	Title: C	Coounty Revitalization & Restoration 2 Green/Complete Street Improvements Planning and site acquisition 2
Enhancen County Revita TIP ID: 6023 Green Street TIP ID: 6003 Planning and TIP ID: 6371 Transportatio TIP ID: 6374 Other Developer Co	Agency ID: Improvements Agency ID: site Acquisition 2 Agency ID: on Enhancements 2 Agency ID:	Title: C Title: C Title: F	Coounty Revitalization & Restoration 2 Green/Complete Street Improvements Planning and site acquisition 2 Transportation Enhancements 2
Enhancen County Revita TIP ID: 6023 Green Street TIP ID: 6003 Planning and TIP ID: 6371 Transportatio TIP ID: 6374 Other Developer Co	Agency ID: Improvements Agency ID: site Acquisition 2 Agency ID:	Title: C Title: C Title: F	Coounty Revitalization & Restoration 2 Green/Complete Street Improvements Planning and site acquisition 2
Enhancen County Revita TIP ID: 6023 Green Street TIP ID: 6003 Planning and TIP ID: 6371 Transportatio TIP ID: 6374 Other Developer Co TIP ID: 6024 Maintenar	Agency ID: Improvements Agency ID: site Acquisition 2 Agency ID: on Enhancements 2 Agency ID: ontribution Projects Agency ID:	Title: C Title: C Title: F	Coounty Revitalization & Restoration 2 Green/Complete Street Improvements Planning and site acquisition 2 Transportation Enhancements 2
Enhancen County Revita TIP ID: 6023 Green Street TIP ID: 6003 Planning and TIP ID: 6371 Transportatio TIP ID: 6374 Other Developer Co TIP ID: 6024 Maintenar ADA Right of	Agency ID: Improvements Agency ID: site Acquisition 2 Agency ID: on Enhancements 2 Agency ID: ontribution Projects Agency ID: Ontribution Projects Agency ID: Ontribution Projects Agency ID: Ontribution Projects Agency ID:	Title: C Title: C Title: F Title: T	Coounty Revitalization & Restoration 2 Green/Complete Street Improvements Planning and site acquisition 2 Gransportation Enhancements 2 Developer Contribution Projects
Enhancen County Revita TIP ID: 6023 Green Street TIP ID: 6003 Planning and TIP ID: 6371 Transportatio TIP ID: 6374 Other Developer Co TIP ID: 6024 Maintenar ADA Right of TIP ID: 6012	Agency ID: Improvements Agency ID: site Acquisition 2 Agency ID: on Enhancements 2 Agency ID: ontribution Projects Agency ID: Once Way Modifications Agency ID:	Title: C Title: C Title: F Title: T	Coounty Revitalization & Restoration 2 Green/Complete Street Improvements Planning and site acquisition 2 Transportation Enhancements 2
Enhancen County Revita TIP ID: 6023 Green Street TIP ID: 6003 Planning and TIP ID: 6371 Transportatio TIP ID: 6374 Other Developer Co TIP ID: 6024 Maintenar ADA Right of TIP ID: 6012 Curb and Roa	Agency ID: Improvements Agency ID: site Acquisition 2 Agency ID: on Enhancements 2 Agency ID: ontribution Projects Agency ID: once Way Modifications Agency ID: ad Rehabilitation I & II	Title: C Title: C Title: F Title: T Title: T	Coounty Revitalization & Restoration 2 Green/Complete Street Improvements Planning and site acquisition 2 Gransportation Enhancements 2 Developer Contribution Projects Modification of ADA Rights of Way County-Wide
Enhancen County Revita TIP ID: 6023 Green Street TIP ID: 6003 Planning and TIP ID: 6371 Transportatio TIP ID: 6374 Other Developer Co TIP ID: 6024 Maintenar ADA Right of TIP ID: 6012 Curb and Roa TIP ID: 5609	Agency ID: Improvements Agency ID: site Acquisition 2 Agency ID: on Enhancements 2 Agency ID: ontribution Projects Agency ID: Once Way Modifications Agency ID:	Title: C Title: C Title: F Title: T Title: T	Coounty Revitalization & Restoration 2 Green/Complete Street Improvements Planning and site acquisition 2 Gransportation Enhancements 2 Developer Contribution Projects
Enhancen County Revita TIP ID: 6023 Green Street TIP ID: 6003 Planning and TIP ID: 6371 Transportatio TIP ID: 6374 Other Developer Co TIP ID: 6024 Maintenar ADA Right of TIP ID: 6012 Curb and Roa TIP ID: 5609 Transit	Agency ID: Improvements Agency ID: Site Acquisition 2 Agency ID: On Enhancements 2 Agency ID: Ontribution Projects Agency ID: Ontribution Projects Agency ID: Onte	Title: C Title: C Title: F Title: T Title: T	Coounty Revitalization & Restoration 2 Green/Complete Street Improvements Planning and site acquisition 2 Fransportation Enhancements 2 Developer Contribution Projects Modification of ADA Rights of Way County-Wide
Enhancen County Revita TIP ID: 6023 Green Street TIP ID: 6003 Planning and TIP ID: 6371 Transportatio TIP ID: 6374 Other Developer Co TIP ID: 6024 Maintenar ADA Right of TIP ID: 6012 Curb and Roa TIP ID: 5609 Transit	Agency ID: Improvements Agency ID: site Acquisition 2 Agency ID: on Enhancements 2 Agency ID: ontribution Projects Agency ID: once Way Modifications Agency ID: ad Rehabilitation I & II	Title: C Title: T Title: T Title: T Title: C	Coounty Revitalization & Restoration 2 Green/Complete Street Improvements Planning and site acquisition 2 Gransportation Enhancements 2 Developer Contribution Projects Modification of ADA Rights of Way County-Wide

Prince George's County V -7

SUBURBAN MARYLAND FY 2017-2022 TIP PROJECT TYPE INDEX

Safety

Street Lights and Traffic Signals 2

TIP ID: 6372 Agency ID: Title: Street Lights and Traffic Signals 2

Prince George's County V - 8

Rolling Road Widening

Agency ID: 102905

TIP ID: 6248

NORTHERN VIRGINIA FY 2017-2022 TIP PROJECT TYPE INDEX

10/7/2016 FY 2017-2022 TIP PROJECT TYPE INDEX Interstate **Boundary Chanel Drive Modifications** TIP ID: 5965 Agency ID: 104323 **Title: Boundary Chanel Drive Modifications** I-495 HOT Lanes- South of GW Pkwy to South of Old Dominion Drive Title: I-495 Northern Section Shoulder Use Debt Service TIP ID: 6361 Agency ID: 106025 I-66 Corridor Improvements Project Title: Transform 66 Outside of Beltway TIP ID: 6540 Agency ID: 108826 I-66 Multimodal Improvement Project, inside the Beltway TIP ID: 6513 Agency ID: 108336 Title: I-66 Inside the Beltway Tolling Infrastructure TIP ID: 6512 Agency ID: 108337 Title: I-66 Inside the Beltway Tolling Systems Integration I-66 Study / Access Improvements(Outside the Beltway) TIP ID: 6347 Agency ID: 54911, 105239, Title: I 66 Preliminary Engineering for EIS I-95 HOT/HOV Lanes Construction TIP ID: 6265 Agency ID: 103222 [T1161 Title: I-95 HOV/HOT Lanes Debt Service Primary **Route 1 Improvements** TIP ID: 6446 Agency ID: 104303 Title: Route 1 Widening from Featherstone Road to Mary's Way Route 7 (Leesburg Pike) Widening (VA 267 to Reston Ave.) TIP ID: 6519 Agency ID: 99478 Title: RTE 7 CORRIDOR IMPROVEMENTS HB 2 FY17 Rte. 28 Widening TIP ID: 6298 Agency ID: 96721 Title: Route 28 Widening US 1, Widen, Reconstruct Interchange, Study TIP ID: 6296 Agency ID: 104303 Title: WIDEN ROUTE 1 TO SIX LANES - PE & RW ONLY **VA 28 Centreville Road** TIP ID: 6450 Agency ID: 108720 Title: VA Route 28 Widening (Prince William County Line to Route 29) VA 28 PPTA, Upgrade, Construct TIP ID: 6457 Agency ID: 106652 Title: Route 28 Widening (SB from the Dulles Toll Road to Route 50) **VA7** TIP ID: 6301 Agency ID: 99478 Title: Route 7 - Widen to Six Lanes VA 7, Widen, Upgrade TIP ID: 6539 Agency ID: 106917 Title: RTE 7 CORRIDOR IMPROVEMENTS Secondary Jones Branch Dr. Connector TIP ID: 6080 Title: Jones Branch Drive Connector Agency ID: 103907 **Neabsco Mills Road** TIP ID: 6541 Agency ID: 107947 Title: NEABSCO MILLS ROAD - Widen to 4 lanes Reconstruct and widen Rte. 659 - Belmont Ridge Road TIP ID: 6447 Agency ID: -16861 Title: Belmont Ridge Road (Route 659), South of the Dulles Greenway **Roques Road Reconstruction** TIP ID: 6429 Agency ID: 104300 Title: Rogues Road Reconstruction

VDOT V-1

Title: Rolling Road Widening

NORTHERN VIRGINIA FY 2017-2022 TIP PROJECT TYPE INDEX

10///2016	FY	2017-2022 TIP PROJECT TYPE INDEX
Rte 659 - Bel	mont Ridge Road Reconstr	uction to four lanes
TIP ID: 6335	Agency ID: 76244	Title: VA 659 Reconstruct to 4 Lanes
Telegraph Roa	ad	
TIP ID: 6336	Agency ID: 104802	Title: TELEGRAPH RD - RTE 611- WIDEN TO 4 LANES (PE Only)
VA 638 Rolling	g Road Widening	
TIP ID: 6247	Agency ID: 5559	Title: Rolling Road
Urban		
Evergreen Mil	I Road Widening	
TIP ID: 6256	Agency ID: 104380	Title: Evergreen Mill Road Widening
Spring Street		
TIP ID: 6537	Agency ID: 105521	Title: Widen East Spring Street
Sycolin Road		
TIP ID: 6203	Agency ID: 102895	Title: Sycolin Road
Wellington Ro	I. Overpass Phase III	
TIP ID: 6332	Agency ID: 104374	Title: Wellington rd. Overpass Phase II
Bridge		
Construction:	Bridge Rehabilitation/Repla	cement/Reconstruction
TIP ID: 5503	Agency ID: TIPGRP001	Title: Construction: Bridge Rehabilitation/Replacement/Reconstruction
TIP Grouping	for Preventive Maintenance	for Bridges
TIP ID: 5525	Agency ID: TIPGRP006	Title: TIP Grouping for Preventive Maintenance for Bridges
Enhancem		
Colechester R		
TIP ID: 6316	Agency ID: 76256	Title: Colchester Road - RTE 612
	-	ansportation Enhancement Byway Non-Traditional
TIP ID: 5523	Agency ID: TIPGRP004	Title: TIP Grouping project for Construction: Transportation Enhancement Byway
ITS TIP Grouping	project for Maintenance: Tra	office and Safety Operations
TIP ID: 5526	Agency ID: TIPGRP007	Title: TIP Grouping project for Maintenance: Traffic and Safety Operations
Other TIP Grouping	project for Construction: Sa	fety/ITS/Operational Improvements
TIP ID: 5506	Agency ID: TIPGRP003	Title: TIP Grouping project for Construction: Safety/ITS/Operational Improvements
	wide Vehicle Fuel Conversion	
TIP ID: 6041	Agency ID: T11802	Title: Virginia Statewide Vehicle Fuel Conversion Program
Maintenan		
		enance and System Preservation
TIP ID: 5524	Agency ID: TIPGRP005	Title: TIP Grouping project for Preventive Maintenance and System Preservation
Transit		
	ail Corridor Third Track	
TIP ID: 6402	Agency ID: VRE0018	Title: Phase II - Work related potomac shores station
Dulles Corrido	or Metrorail Extension Phase	· II
TIP ID: 6362	Agency ID: 102891 and F	Title: Route 28 Metrorail Station (Innovation Station)
Dulles Corrido	or Metrorail Project	

VDOT V-2

TIP ID: **4272** Agency ID: **DUL0002**

Title: Dulles Corridor Metrorail Project - Phase 2

Agency ID: VRE0012

TIP ID: 5489

NORTHERN VIRGINIA FY 2017-2022 TIP PROJECT TYPE INDEX

10/1/2010	Г	2017	-2022 HE FROJECT HEL INDEX
Franconia-Sp	ringfield Parkway Park-and-F	Ride L	ots
TIP ID: 6281	Agency ID: 106274	Title:	Springfield CBD Commuter Parking Garage
PRTC - Bus A	cquisition / Replacement Pro	ogram	
TIP ID: 4506	Agency ID: PRTC0005	Title:	PRTC - Bus Acquisition / Replacement Program
PRTC - Captia	I Cost of Contracting		
TIP ID: 5601	Agency ID: PRTC0004	Title:	PRTC - Preventive Maintenance
PRTC Security	y Enhancements		
TIP ID: 5707	Agency ID: PRTC0006	Title:	PRTC Security Enhancements
TIP Grouping	for Transit Vehicles		
TIP ID: 6331	Agency ID:	Title:	Transit : Vehicles
TIP Grouping	project for Transit Access		
TIP ID: 6333	Agency ID:	Title:	Transit : Access
TIP Grouping	project for Transit Amenities	s	
TIP ID: 6328	Agency ID:	Title:	Aminities
Transit: Rides	sharing		
TIP ID: 6330	Agency ID:	Title:	Transit Ridesharing
VRE - Adminis	stration / Studies / Training		
TIP ID: 4802	Agency ID: VRE0002	Title:	Fare Collection System/Comm. Improvements
TIP ID: 4277	Agency ID: VRE0003	Title:	Security Enhancements Systemwide
TIP ID: 4489	Agency ID: VRE0008	Title:	Grant and Project Management
VRE - Rolling	Stock Acquisition		
TIP ID: 4818	Agency ID: VRE0001	Title:	Rolling Stock Modifications and Overhauls
TIP ID: 4534	Agency ID: VRE0009	Title:	Rolling Stock Acquisition
VRE - Stations	s and Facilities		
TIP ID: 6404	Agency ID:	Title:	VRE Stations and Facilities
TIP ID: 6320	Agency ID: T10671	Title:	VRE Rippon Platforms
TIP ID: 4310	Agency ID: VRE0011	Title:	VRE Stations and Facilties
VRE - Tracks	and Storage Yards		
TIP ID: 4070	Agency ID: VRE0007	Title:	VRE Storage Yards Improvements
VRE Track Le	ase Improvements		

VDOT V-3

Title: VRE Track Lease Improvements

WASHINGTON METROPOLITAN AREA TRANSIT AUTHORITY FY 2017-2022 TIP PROJECT TYPE INDEX

Transit		
Maintenance	Equipment	
TIP ID: 5861	Agency ID:	Title: Maintenance Equipment
Maintenance	Facilities	
TIP ID: 5867	Agency ID:	Title: Facilities Maintenance Support – Systemwide Support Equipment, Environm
TIP ID: 5866	Agency ID:	Title: Rail Yards - Systemwide Maintenance, Expansion, Rehabilitation and Replac
TIP ID: 5857	Agency ID:	Title: Bus Garages - Systemwide Maintenance, Expansion, Rehabilitation, and Rep
Other Facilitie	es	
TIP ID: 5862	Agency ID:	Title: Other Support Facilities
Passenger Fa	acilities	
TIP ID: 5860	Agency ID:	Title: Passenger Facilities
Project Mana	gement and Support	
TIP ID: 5863	Agency ID:	Title: Credit Facility
Rail System I	nfrastructure Rehabilitation	
TIP ID: 5856	Agency ID:	Title: Rail Line Segment Rehabilitation
Systems and	Technology	
TIP ID: 5858	Agency ID:	Title: Systems and Technology
Track & Struc	ctures	
TIP ID: 5859	Agency ID:	Title: Track and Structures
Vehicles/ Veh	nicle Parts	
TIP ID: 5855	Agency ID:	Title: MetroAccess and Service Vehicles
TIP ID: 5854	Agency ID:	Title: Buses - Replacement, Rehabilitation, Expansion, & Enhancements
TIP ID: 5853	Agency ID:	Title: Rail Cars - Replacement, Rehabilitation, Expansion, & Enhancements

DISTRICT OF COLUMBIA

FY 2017-2022 TIP Tables

Draft for Public Comment October 13, 2016



FY 2017 - 20

					,					
	Source	Fed/St/Loc	Previous	FY	FY	FY	FY	FY	FY	Source
			Funding	2017	2018	2019	2020	2021	2022	Total
TIP ID: 2633 Agency ID: CI029A , CI053	Title: Size and V	Veight Enforcem	ent Progran	n				Total (Cost:	\$11,280
Facility: Citywide	STP	80/20/0	450 a	5,000 c	450 c	450 c	250 с			6,150
From:			440 c							
To:			150 e							
								-	Total Funda	

Total Funds: 6,150

Description: This project provides trained personnel to enforce size and weight regulations, as well as increase the number of portable scales at Weigh in Motion sites on and off the Federalaid System. This project will facilitate reducing weight violations and preventing premature deterioration of pavements and structures in the District, and in turn provide a safe
driving environment.

- a. Weigh in Motion Maintenance
- b. Truck Size and Weight Program

TIP ID: 2699 Agency ID: CD018A, CD01	Title: Asset Pre	servation of Tun	nels in the D	istrict of Colu	ımbia			Total Cost:	641,275
Facility: Citywide Asset Management of Tunnel	NHPP	80/20/0	650 a	1,000 a	175 a	175 a	175 a		31,325
From:			600 c	7,600 c	7,600 c	14,600 c			·
To:	-			,		•		Total Funds:	21 225

Description: This initiative provides technical support and supportive services for this performance based contract that enables sustained preventive maintenance, rehabilitation and preservation of all tunnel assets in DDOT inventory system. This principal objectives relative to public safety are the maintenance of automated or natural ventilation system for the explosion of harmful carbon monoxide gas from all tunnels and the provision of an adequate lighting system within each tunnel.

TIP ID: 2796 Agency ID: AF066A	Title: National I	Title: National Recreational Trails								
Facility: Citywide	NRT	80/20/0	1,125 a	300 a	300 a	300 a	300 a		1,200	
From: To:								Total Funds	: 1,200	

Description: Programs associated with the Recreational Trails Program – a program established to develop and maintain recreational trails and trail-related facilities. Mostly small projects; often grants to local groups.

Through the D.C. Recreational Trails Program Advisory Committee, the Department of Transportation will provide or grant funding to non-profits to provide the following services for District trails: maintain and restore existing trails; develop and rehabilitate trailside and trailhead facilities and trail linkages; purchase and lease trail construction and maintenance equipment; construct new trails; acquire easements or property for trails; assess trail conditions for accessibility and maintenance; develop and disseminate publications and operate educational programs to promote safety and environmental protection related to trails (including supporting non-law enforcement trail safety and trail use monitoring patrol programs, and providing trail-related training).

TIP ID: 2888 Agency ID: CM086A	Title: Safe Rout	tes to School						Total Cost:	\$10,406
Facility: Safe Routes to School	SRTS	100/0/0	4,651 c	1,151 c	1,151 c	1,151 c	1,151 c		4,604
From: To:								Total Fund	ds: 4,604

Description: To enable and encourage children, including those with disabilities, to walk and bicycle to school, to make walking and bicycling to school safe and more appealing, and to facilitate the planning, development and implementation of projects that will improve safety, and reduce traffic, fuel consumption, and air pollution in the vicinity of schools.

Increase walking and bicycling to school and associated safety through planning, engineering, education, and enforcement.

FY 2017 - 2022

	Source	Fed/St/Loc	Previous Funding	FY	FY	FY	FY	FY	FY	Source Total
			rananig	2017	2018	2019	2020	2021	2022	Total
TIP ID: 2922 Agency ID: ED064A	Title: Great Stree	ets - Minnesota	Ave, NE					Total (Cost: \$1	5,000
Facility: Minnesota Ave	STP	80/20/0	700 a	14,000 c						14,000
From: A Street, NE				·						44.000
To: Sheriff Road, NE								,	otal Funds:	14,000

Description: Reconstruction of Minnesota Avenue from A St., SE to Sheriff Rd., NE including LIDs, streetscape. Schedule is impacted by Benning Streetcar study. Project will be phased to mitigate impacts. Phase 1 will construct from A St. to just south of Benning Road; Phase 2 will follow when streetcar study produces direction as to track route.

TIP ID: 2927	Agency ID: CD036A, CD04	Title: Citywide	FA Preventive M	aintenance				Total Cost: \$	44,100
Facility:		NHPP	80/20/0	9,600 с	4,800 c	10,720 c	5,360 c		20,880
From: To:		STP	80/20/0	2,400 c	1.200 c	2.680 c	1.340 c		5,220
10.			00/20/0		.,200 0	_,000 0	.,0.0	Total Funds:	

Description: This project provides a two-year base contract with two option years for the performance of preventive maintenance activities and initiating emergency repairs on highway structures on an as needed basis. The work includes concrete deck repair, replacement of expansion joints, repair or replacement of beams, girders and other structural steel, maintenance painting, application of low slump concrete overlays on bridge decks, concrete repair, underpinning and shoring of deficient bridge elements, jacking beams and restoring bearings, repair or replacement of bridge railings, guiderails and fencing, cleaning bridge scuppers and drain pipes, graffiti removal and other miscellaneous repair work on various highway structures.

TIP ID: 2945 Agency ID: CM074A	Title: District TI	DM (goDCgo)						Total Cost:	\$7,000
Facility: citywide	CMAQ	80/20/0	2,000 a	1,000 a	1,000 a	1,000 a	1,000 a		4,000
From:								Total Funds:	4 000

Description: Identify neighborhoods affected by traffic congestion impacts; determine the causes of traffic congestion; and identify alternative construction projects, traffic management strategies, and other transportation improvement strategies to reduce traffic congestion. Also, environmental studies will assess how the proposed construction projects or traffic management studies will impact air and water quality in the District of Columbia. Outreach to residents, employees and visitors about alternative transportation options to special events and attractions. Provide a multi-modal transportation information resource website (www.goDCgo.com). Create a commuter store that sells fare media and provides trip planning assistance. The project includes an annual District program and annual allocations.

a. District TDM/goDCgo: Encourage sustainable travel by District residents, workers and visitors primarily through goDCgo brand. Includes employer outreach, bikeshare and circulator marketing, special events.

To:

FY 2017 - 2022

		Source	Fed/St/Loc	Previous Funding	FY 2017	FY 2018	FY 2019	FY 2020	FY 2021	FY 2022	Source Total
TIP ID: 2965	Agency ID: SR060A MRR1	Title: Roadway	Reconstruction (Citywide					Total (Cost:	\$53,900
Facility: CITY\	WIDE	HSIP	90/10/0								
From: To:		NHPP	80/20/0			6,000 c					6,000
		STP	80/20/0	1,760 a 8,000 c	19,000 c		18,000 c				37,000
									7	otal Fund	s: 43,000

Description: This project reconstructs streets and highways on the Federal-aid highway system and other streets with poor pavement condition, drainage, or other reconstruction needs. Total roadway reconstruction is required when the highway pavement has reached the end of its useful life and can no longer be resurfaced. Streets must be reconstructed once the base deteriorates or the crown becomes too high, creating an undesirable slope from the center line to each curb. The scope of work includes the removal of deteriorated base and pavement, repairing the sub-base, replacing or reconstructing pavement and base within the roadway area and resetting or reconstructing curbs and sidewalks. Additional work includes the installation of wheelchair ramps, bicycle facilities, safety features and landscaping improvements. Projects Include:

- a. Oregon Ave. NW, Military Rd. to Western Ave.
- b. Rehabilitation of Broad Branch NW
- c. Canal Road NW, Chain Bridge to M St.
- d. New Jersey Ave., Mass Ave. to N St.
- e. Florida Ave NW. 9th to Sherman

TIP ID: 3202	Agency ID: CD032C, MNT0	Title: Bridge De	sign Consultant	Services					Total Cost:	\$4,075
Facility: CITY\	WIDE	NHPP	80/20/0	300 a	1,550 a	300 a	625 a	650 a		3,125
From: To:		STP	80/20/0	200 a	200 a	200 a				400
									Total Funda	2 525

Description: Provide engineering services for bridges and structures design, geotechnical or other investigations, surveying, including constructability review.

FY2013 Citywide Open End Bridge Design Consultant Services under this contract, the consultant will investigate structural deficiencies encountered during bridge inspections and from observation of DDOT staff. They will propose and design solutions for temporary shoring, structural repair and retrofit, perform structural analyses and rating of bridges, prepare plans, details, special provisions, cost estimates and work orders for construction by the DDOT preventive maintenance contractor.

TIP ID: 3210 Agency ID: AF049A	Title: Transpor	Title: Transportation Alternatives Program							
Facility: Citywide From:	STP	80/20/0	2,300 a						
To:	TAP	80/20/0		1,150 a	1,150 a	1,150 a	1,150 a		4,600
	-							Total Funds:	4.600

Description: The Transportation Enhancements program is federally funded through the Transportation Equity Act for the 21st Century (TEA-21). The program funds projects that aim to strengthen the cultural, aesthetic, and environmental aspects of the nation's intermodal transportation system. Categories include pedestrian and bicycle facilities, scenic and historic preservation, archeological research, and environmental mitigation of runoff pollution.

F١	1 1	20	11	7 -	20	12	2

	Source	Fed/St/Loc	Previous Funding	FY 2017	FY 2018	FY 2019	FY 2020	FY 2021	FY 2022	Source Total
TIP ID: 3212 Agency ID: CB0, CI0	Title: Safety Im	provements City	wide					Total (Cost:	
Facility: Citywide From:	HSIP	90/10/0	3,254 a 1,563 c	3,000 a 565 c	3,000 a 565 c	3,000 a 565 c	3,000 a 565 c			14,260
To:	NHPP	80/20/0								
	SPR	80/20/0	220 a							
	STP	80/20/0	1,266 a 1,542 c	560 а 375 с	560 a 375 c	560 a 375 c	560 a 375 c			3,740
	-							_		

Total Funds: 18,000

Description: Safety improvements provide a safe traveling environment for vehicular traffic, pedestrians and bicycle circulation within the District on Federal-aid and local roads. Work includes elimination or relocation of roadside visual obstructions; elimination or relocation of roadside obstacles; skid resistance resurfacing; modifications to traffic channeling; median replacement; traffic signals, signs, and lighting upgrades; installation of pavement markings to eliminate or reduce accidents; and installation of safety fences at overhead structures. Safety improvements are systematically identified through analyses of accident records, inspections, surveys, and citizen requests. The District maintains an inventory of locations with the highest number of reported accidents. Funding identified to be obligated District-wide as projects are identified.

- a. City-Wide Traffic Safety
- b. CW Road Safety Audit Program
- c. Pavement Skid Testing
- d. Traffic Accident Reporting and Analysis System (TARAS)
- f. Traffic Safety Data Center at Howard University
- g. Traffic Safety Design Program HSIP
- h. Traffic Safety Engineering Support Services
- i. Traffic Sign Inventory Upgrade
- i. Traffic Data Collection and Analysis Service
- k. Work Zone Project Management System (CWTMP)
- I. 16th Street NW Circle (Blair Circle) Improvements
- m. Alabama Avenue SE Safety Study
- n. CCTV Cameras
- o. Transportation Asset Management Plan

E)	/ 2	N 1	7	- 2	U.	22
	_	v			u	

		O 7 (1 1 1 1	, <u></u>	ν (φ.,σσι	• ,					
	Source	Fed/St/Loc	Previous Funding	FY 2017	FY 2018	FY 2019	FY 2020	FY 2021	FY 2022	Source Total
TIP ID: 3213 Agency ID: CAL16C, PM30	Title: Planning a	nd Management	t Systems	2017	2010	2010	2020	Total C		\$49,377
Facility: Citywide From:	CMAQ	80/20/0	595 a	149 a	153 a	198 a	157 a			657
To:	HSIP	80/20/0		381 a	392 a	404 a	416 a			1,593
	Sect. 5339	80/20/0								
	SHRP2	100/0/0								
	SPR	80/20/0	5,800 a	6,500 a	7,000 a	6,500 a	7,000 a			27,000
	STP	80/20/0	3,653 a	3,080 a	2,280 a	2,380 a	2,130 a			9,870
	TID	100/0/0								
								_		- 00.400

Total Funds: 39,120

Description: a. ADA Ramps

- b. Asset Inventory and ADA Compliance
- c. Civil Rights/EEO Compliance Monitoring Program
- d. Climate Change and Air Quality
- e. Constructability and Work Zone Safety Review
- f. DBE Support Services
- g. District STIP Development
- h. Environmental Management System
- i. Metropolitan Planning
- j. State Planning and Research Program
- k. Boundary Stones
- I. Research Development and Technology
- m. Audit and Compliance
- n. Non-Destructive Concrete Tester and Surveyor
- o. Utility Location 3D Data Repository
- p. Research and Innovation Implementation and Evaluation
- g. Summer Transportation Institute
- r. Bus Stop ADA Improvements

TIP ID: 3215 Agency ID: SR092A	Title: Federal A	Title: Federal Aid Pavement Restoration							\$65,100
Facility: Citywide	STP	80/20/0	9,300 с	9,300 с	9,300 c	9,300 c	9,300 c		37,200
From:	-							Total Fund	do: 27 200
To:								rotai run	ds: 37,200

Description: Citywide pavement and resurfacing/restoration, upgrading of sidewalk, curb and gutter, and wheelchair ramps.

ΕY	20	17	- 20	122

		Source	Fed/St/Loc	Previous Funding	FY 2017	FY 2018	FY 2019	FY 2020	FY 2021	FY 2022	Source Total
TIP ID: 3216	Agency ID: OSS07A, Cl060	Title: Traffic Op	erations Improve	ements City	wide				Total Co	ost:	
Facility:		DEMO	80/20/0	96 a							
From: To:		NHPP	80/20/0	428 c	477 c	477 c	477 c	477 c			1,908
		NHS	80/20/0	310 a							
		STP	80/20/0	2,700 a	1,000 a	1,000 a	1,000 a	1,000 a			37,950
				17,365 c	7,900 c	8,000 c	8,000 c	8,000 c			
				1,500 e	600 e	550 e	500 e	400 e			
									To	tal Funds:	39,858

Description: This project modifies and improves vehicular and pedestrian traffic control systems, such as traffic signals, channelization, signs, pavement markings, and other traffic control measures on and off the Federal-aid highway system. Includes installation of a variety of traffic engineering devices and construction of nominal geometric alterations. The project will preserve and promote the efficient use of existing city streets through changes in the organization of vehicular and pedestrian traffic flows. Projects include:

a.ITS On Call Technical Support Services

b.MATOC Annual Fee

c.Traffic Management Center Operations

d.Citywide Thermoplastic Pavement Markings

e. Advanced Traffic Management System

f. Infrastructure Information Technology Support Services

g. Moveable Barrier System

h. Implementation of Advanced Traffic Signal Controllers for DC Signal System

i. Maintenance of Existing Transportation Systems

TIP ID: 3219	Agency ID: ZU022A	Title: Commute	Title: Commuter Connections Program								
Facility:		CMAQ	80/20/0	1,400 a	700 a	700 a	700 a	700 a		2,800	
From:									Total Funds	s: 2,800	
To:									i otal Funds	i:	

Description: The purpose of the Commuter Connections Program is to reduce mobile source emission through the reduction in the number of VMT, and support of other Transportation Control Measures. This project provides funding for Commuter Operations Center, Guaranteed Ride, Home, Marketing, Monitoring and Evaluation, Employer Outreach, and DC Kiosk.

FY 2017 - 2022

	Source	Fed/St/Loc	Previous Funding	FY	FY	FY	FY	FY	FY	Source Total
			runung	2017	2018	2019	2020	2021	2022	Total
TIP ID: 3228 Agency ID: AF073A, ZU024	Title: Metropolit	tan Branch Trail						Total (Cost:	\$7,432
Facility: Union Station District Line	CMAQ	80/20/0	400 a	3,300 c						3,300
From: To:	DEMO	80/20/0	732 a	300 a						300
								7	otal Funds	3 600

tal Funds: 3,600

Description: The Metropolitan Branch Trail project will provide a 6.25-mile bicycle/pedestrian trail from Union Station north to the District Line along the railroad right-of-way. This trail will connect at the District line with a route continuing into Silver Spring MD. This project is intended to serve both recreational users and commuters to meet Transportation Control Measures (TCMs) and air quality objectives.

a. L & M St. b. Ft. Totten

TIP ID: 3230 Agency ID: AF005A	Title: Rock Cree	ek Park Trail		Total Cost: \$8,550
Facility: M Street to Beach Drive	CMAQ	80/20/0	5,050 c	5,0
From: Piney Branch Pkwy To: 16th Street	DEMO	80/20/0	500 a	
				Total Funds: 5 (

Description: Rehabilitate the paved trail in Rock Creek Park including selected widening, resurfacing, new connections, and a new bridge south of the Zoo tunnel. Retaining wall repair on Piney Branch.

TIP ID: 3232	Agency ID: CM064A, ZUT0	Title: Bicycle an	itle: Bicycle and Pedestrian Management Program						Total Cost:	
Facility: Citywi	ide	CMAQ	80/20/0	2,935 с	1,165 c	605 c	165 c	165 c		2,100
From: To:									Total Funds:	2,100

Description: The goal of this project is to increase the safety and convenience of bicycle and pedestrian travel. It includes the widening of existing routes, curve realignment, grade reduction, and signage and lighting upgrades. Included in the Bicycle and Pedestrian Management Program is:

- a. Bicycle Parking Racks
- b. Bicycle Lanes and Signs (mark dedicated bicycle lanes, including signage)
- c. BIKE_Capital Bikeshare (CaBi)

TIP ID: 3242	Agency ID: CA303C, MNT0	Title: Maintena	nce, Rehab and R	Reconstruction of	Stormwater-Hydraulic Structures and Flood	Total Cost:	\$3,215
Facility:		STP	80/20/0	250 a	350 a		1,100
From:				750 c	750 c		
To:						Total Funds:	1,100

Description: The purpose of this project is to replace/rehab existing hydraulic structures as culverts, inlets, etc.. On a bi-annual bases and based on stormwater drainage problem occurrences the structures will be inspected. On an annual bases, structures will be rehabilitated or replaced depending on their condition. The project also assesses and manages flooding conditions on transportation infrastructures.

FY 2017 - 2022

		Source	Fed/St/Loc	Previous Funding	FY 2017	FY 2018	FY 2019	FY 2020	FY 2021	FY 2022	Source Total
TIP ID: 3243	Agency ID: CD062A	Title: Citywide C	Title: Citywide Consultant Bridge Inspection						Total Cost: \$1		13,150
Facility:		NHPP	80/20/0	2,650 a	1,850 a	1,850 a	3,750 a				7,450
From:		-			-	•	•		-	Tatal Francis	7.450
To:									,	otal Funds:	7,450

Description: Consultant inspection of the District's bridges. Work under this contract consist of performing detailed condition inspections and evaluations of all highway and pedestrian bridges, and tunnels and underpasses, under the ownership of the District of Columbia in accordance with the prescribed inspections schedule, the DDOT Bridge Inspection Manual of Procedures and the National Bridge Inspection Standards (NBS). Safety inspection of railroad owned bridges crossing District streets shall also be performed. Selected inspections of culverts and overhead sign structures shall be performed as needed. FY2014 obligation includes Phase II of the overhead sign structure effort.

TIP ID: 3290 Agency ID: SR049A	Title: Reconstr	uction of Kenilwo	Total Cost: \$13,05	050	
Facility: Kenilworth Ave, NE	NHPP	80/20/0	13,050 c	1;	3,050
From: East Capitol St Ramp To: Rail Over Pass north of Benning Rd	NHS	80/20/0	750 a		
				Total Funds: 1	13,050

Description: Design of Kenilworth Ave/l295 from East Capitol Street, NE to Penn Rail Road Bridge over pass is a total reconstruction project. The length of the project is about 2,600 both directions. The design project will include upgrade of the existing curb and gutter, replace existing fences, remove the existing temporary Jersey Barriers and replace with permanent Jersey Barriers and address the current hydraulic problem.

TIP ID: 3355 Agency ID: PM086A	Title: Professional Capacity-Building Strategy								\$7,000
Facility: Citywide	STP	80/20/0	2,000 a	1,000 a	1,000 a	1,000 a	1,000 a		4,000
From: To:								Total Funds:	4,000

Description: This project provides training and educational experiences to build the technical capability and functional knowledge of DDOT employees to be a high-performing DDOT organization that will enhance community involvement and improve management's capacity.

FY 2017 - 2022

	Source	Fed/St/Loc	Previous Funding	FY 2017	FY 2018	FY 2019	FY 2020	FY FY 2021 2022	Source Total
TIP ID: 3423 Agency ID: AW011, AW024 T	itle: South Ca	pitol Street Corric	dor					Total Cost:	\$554,172
Facility: From: N St MI K Ave Suitland Plymy Memorial B	DEMO	80/20/0	36,018 c						
From: N St, MLK Ave, Suitland Pkwy, Memorial I To:	GARVEE	80/20/0		48,690 c	84,270 c	76,330 c			209,290
	NHPP	80/20/0			22,320 c	22,320 c	22,320 c		66,960
	State	0/100/0		34,420 c	4,294 c	24,303 c			63,017
								Total Fund	ds: 339,267

Description: Redevelopment of the South Capitol Street corridor is a part of the Anacostia Waterfront Initiative. Concept plans for the replacement of the Frederick Douglas Memorial Bridge are under development as part of the EIS currently being prepared for the corridor.

- a. New Frederick Douglass Memorial Bridge: Full replacement and realignment of the Frederick Douglass Memorial Bridge.
- b. Reconfigure the interchange at Suitland Parkway and I-295: The improvements include the removal of existing cloverleaf ramps at the interchange, replacing them with a diamond interchange. The diamond interchange will include two at-grade signalized intersections, one at the I-295 northbound ramps and the other at I-295 southbound ramps.
- c. Reconfigure the interchange at Martin Luther King Jr. Ave. and Suitland Parkway. The existing MLK Jr. Bridge over Suitland Parkway will be replaced and a center ramp signalized interchange will be created to allow full movements to and from Suitland Parkway to MLK Jr. Ave.
- d. Boulevard streetscape treatments along South Capitol Street from between N Street and the SE/SW Freeway. In this segment, South Capitol Street will be rebuilt as a six-lane boulevard divided by a landscaped median.
- e. New Jersey Avenue Streetscape improvements: The streetscape concept will restore a consistent design to the avenue between the SE-SW Freeway and M Street SE.

TIP ID: 5298 Agency ID: AF067A	Title: Emergen	cy Transportation	Project					Total Cost:	\$175
Facility: C ITYWIDE	STP	80/20/0	25 c	25 c	25 c	25 c	25 c		100
From:								Total Funds:	100

Description: The purpose of this project is to provide a vehicle that allows the Department to respond to emergencies or other unforseen events that are not budgeted or planned. It is always to plan for emergency work such as major pavement failures, such as sinkholes, falling steel and concrete from bridges and other urgent needs. The project will enable the Department to quickly respond to any emergency without delay,

TIP ID: 5313 Agency ID: CG311 , CG31	2, Title: Urban For	estry Program				Total Cost: \$	10,800
Facility: Citywide	NHPP	80/20/0		1,512 c	1,512 c		3,024
From: To:	NHS	80/20/0	1,500 c				
	STP	80/20/0	4,200 c	2,088 c	2,088 c		4,176
						Total Funds:	7.200

Description: Plant new trees, remove dead and diseased trees, treat diseased trees, replace trees, and landscape along local and Federal roads.

				-	-						
	Source	Fed/St/Loc	Previous	FY	FY	FY	FY	FY	FY	Source	
			Funding	2017	2018	2019	2020	2021	2022	Total	
TIP ID: 5316 Agency ID: CD062A	Title: Impact Attenuators and Guiderails							Total Cost:			
Facility: Citywide	HSIP	90/10/0	1,600 c		1,675 c	1,700 c	1,700 c			5,075	
From:								Τ	otal Funds:	5,075	

Description: This project repairs, replaces and upgrades safety appurtenances on and off the Federal-aid Highway System that have been damaged by errant vehicles, and replaces units that do not meet the requirements of NCHRP (National Cooperative Highway Research Program) Report 350. Work also includes construction of guiderails and attenuators at new locations and removal of units in locations where they are no longer needed.

TIP ID: 5322	Agency ID: CM085A	Title: Preventive	Title: Preventive Maintenance and Repair of Stormwater Pumping Stations							
Facility:		CMAQ	80/20/0		600 a	650 a	700 a	750 a		2,700
From: To:		State	0/100/0	303 a	1,000 a	1,000 a				2,000
									Total Funds:	4.700

Description: Maintain DDOT's environmental management system and update, as necessary, the DDOT Environmental Policy and Process manual. This project will also enable the review and processing of environmental documentation.

TIP ID: 5323 Agency ID: MNT06A, SR09	Title: Condition	n Assessment						Total Cost:	
Facility: citywide	State	0/100/0	700 a						
From: citywide To:	STP	80/20/0	1,650 a	1,000 a	650 a	1,000 a	650 a		3,300
								Total Funds:	3,300

Description: This project will be used to retain a vendor to perform data collection and analysis of DDOT's pavement conditions.

TIP ID: 5334 Agency ID: CD052A	Title: Safety Imp	provements of Benn	ning Road Bridges over Kenilworth Ave	Total Cost:	\$23,000
Facility: Benning Road over Kenilworth	NHPP	80/20/0	20,000 c		20,000
From: To:				Total Fund	s: 20,000

Description: Structural design of three bridge alternatives. The project scope includes infrastructure improvements within vicinity of the bridges, including construction of handicap ramps according to ADA guidelines.

TIP ID: 5337 Agency ID: CD051A	Title: Replacer	ment of Pedestria	ın Bridges over K	enilworth Ave	Total Cost:	\$16,500
Facility: Kenilworth	STP	80/20/0	1,000 a	9,000 c		9,000
From:					Total Funds:	9,000
To:					rotai r unus.	. 3,000

Description: This project will fund the replacement of the deck, approach slabs, bearing joints; and repair the substructure and repaint steel.

FY 2017 - 2022

		Source	Fed/St/Loc	Previous Funding	FY 2017	FY 2018	FY 2019	FY 2020	FY 2021	FY 2022	Source Total
TIP ID: 5339	Agency ID: SR037A	Title: FY2012 Pa	Title: FY2012 Pavement Restoration - NHPP Streets Total Cost:								
Facility:		NHPP	80/20/0	6,000 c	150 a	5,200 c					11,350
From:					6,000 c						
To:									7	otal Funds:	11,350

Description: Resurfacing of selected roadway segments on the National Highway System (NHPP), repair-replacement of curbs, gutters and sidewalks, driveways, base pavements, perimeter fencing, furnishing sewer-water manhole frames, catch basin tope and removal of roadway and roadside debris.

TIP ID: 5342	2 Agency ID: CD046A Title	Approach	Bridges to 14th S	Street Bridge)	Total Cost:	
	th Street Bridge northbound over the Poto	NHPP	80/20/0	750 a	23,500 c		23,500
From: To:						Total Funds:	23,500

Description: The approach bridges to be rehabilitated are over Maine Ave. (bridge 171-1), over the Outlet Channel (bridge 171-2) and over Haines Point Park (bridge 171-3).

TIP ID: 5347 Agency ID: CI046A , CI047	Title: Traffic Sig	gnal Maintenanc	e NHPP-STP					Total Cost:	\$59,000
Facility: Citywide	HSIP	90/10/0	1,240 c	500 c	1,000 c	1,000 c	1,000 c		3,500
From: Citywide To: Citywide	NHPP	80/20/0	1,164 c	2,420 c	2,450 c	2,480 c	2,510 c		9,860
	NHS	80/20/0	3,121 c						
	STP	80/20/0	3,950 a 13,619 c	1,250 a 5,650 c	1,750 a 5,650 c	1,750 a 5,150 c	1,750 a 5,150 c		28,100

Total Funds: 41,460

Description: Provide effective and efficient maintenance services for the traffic signal systems throughout the District of Columbia.

Support the Traffic Signal Group of DDOT TOA in providing traffic engineering studies and signal system analysis and management for the city's roadway system. This projects mission is to perform signal warrants. Projects include:

- a. Citywide Traffic Signal Construction Contract
- b. Citywide Traffic Signal Construction Contract (National Highway System Routes)
- c. Traffic Signal Consultant Design
- d. Traffic Signal Optimization
- e. Traffic Signal Uninteruptible Power Supply
- f. Traffic Signal Maintenance NHPP
- g. Traffic Signal Maintenance STP
- h. Asset Inventory, Preliminary Design and RFP Development for Improved Signal System and Communication Network
- I. Traffic Signal Systems Analysis
- J. Implementation of Freeway Traffic Management System

_				_		
	=v	n	11	7	2)22
г	- 1	Zι	, ,	, -	Zl	JZZ

	Source	Fed/St/Loc	Previous Funding	FY 2017	FY 2018	FY 2019	FY 2020	FY 2021	FY 2022	Source Total	
TIP ID: 5350 Agency ID: AD304	Agency ID: AD304 Title: Streetlight Asset Mgmt & Streetlight Construction - Local Total Cost: \$										
Facility: Citywide	State	0/100/0	4,236 a	300 a	300 a	300 a	300 a			34,800	
From:			43,989 c	8,400 c	8,400 c	8,400 c	8,400 c				
To:				<u> </u>	·			_			

Total Funds: 34,800

Description: This project will provide maintenance of streetlights, alley lights, alley tree trimming for blockage of alley lighting, knockdowns, and asset inventory for lighting on non-federally-funded streets.

TIP ID: 5353 Agency ID: ED028A	Title: Roadway a	nd Bridge Impr	ovement on	Southern Avenue and	Bridge #64 (over Winkle Do	Total Cost:	\$19,100
Facility: Southern Avenue	STP	80/20/0	1,100 a	15,100 c			15,100
From: South Capitol Street				•		T-1-1 F	- 45.400
To: 23rd Street						Total Fund	ls: 15,100

Description: The purpose of this project is to identify solutions that improve the livability of the Southern Avenue corridor from South Capitol Street SE to 23rd Street SE.

TIP ID: 5385 Agency ID: AD020A	Title: Streetligh	Title: Streetlight Asset Mgmt - Federal							
Facility: Citywide From:	NHPP	80/20/0	606 c	3,384 с	3,384 c	3,384 с	3,384 с		13,536
To:	NHS	80/20/0	3,000 с						
	STP	80/20/0	964 c	5,383 c	5,383 c	5,383 c	5,383 c		21,532
									

Total Funds: 35,068

Description: This project will provide maintenance for the District's aging lighting system to provide safe operations. Work includes upgrade of lights in tunnels and underpasses, bridges, highways, overhead guide sign lighting, obsolete incandescent and mercury vapor lights as well as navigation lights on bridges and waterways. Projects include:

- a) Street Light Replacement
- b) Streetlight Design Services
- c) Streetlight System Upgrade
- d) Streetlight Conversion
- e) Electrical Upgrade
- f) CW painting of street light and traffic signal poles
- g) CW Street and Bridge Light Maintenance
- h) Multiple Circuit Conversion
- i) Streetlight Asset Management
- j) Highway Lighting
- k) Emergency Response to Knockdowns

TIP ID: 5433	Agency ID: PM094A, CD05	Title: Bridge ma	anagement Proje	ct/AASHTOW	/ARE				Total Cost:	\$2,125
Facility: Citywic	de	NHPP	80/20/0	275 a	300 a	325 a	325 a	325 a		1,275
From: Citywic	de									
To:		STP	80/20/0	300 e	300 e	300 e	310 e	310 e		1,220
		-							Total Funds:	2.495

Description: This project provide funds to support the Bridge Management Program and to pay the annual Points license fee.

FY 2017 - 2022

	Source	Fed/St/Loc	Previous Funding	FY 2017	FY 2018	FY 2019	FY 2020	FY 2021	FY 2022	Source Total
TIP ID: 5439 Agency ID: AD017A	Title: Citywide s	Title: Citywide streetlight construction								
Facility: citywide	STP	80/20/0	450 a	100 a	100 a	100 a	100 a			4,000
From: citywide				900 c	900 с	900 c	900 с			
То:								То	tal Funds:	4,000

Description: This project will provide installation/construction of the District's aging streetlight systems to provide safe operations. Work includes upgrading of lighting in tunnels, freeway air rights, overhead signs structures, and obselete navigational lights on bridges.

TIP ID: 5554	Agency ID: HTF02A	Title: Garvee Bo	ond Debt Servic	е					Total Cost:	\$82,390
Facility:		NHPP	80/20/0	11,763 c	11,774 c	11,772 c	11,771 c	11,771 c		47,088
From:		-							Total Fund	ds: 47,088
To:									i Olai Fuiil	us. 47,000

Description: This project consist of rehabilitation of existing deck, steel beams.

TIP ID: 5723	Agency ID: AW027A	Title: St. Elizabeths	Total Cost:	\$108,980			
Facility:		GSA Earmark	80/20/0	31,420 c	24,800 c		56,220
From:						Total Fu	indo: EC 220
To:						i Otai Fu	ınds: 56,220

Description: Multimodal transportation improvements to accommodate the DHS consolidation at ST. Elizabeths East and West Campuses, and other nearby development. West Campus project will improve access and transportation flow in and around the area. Improvements include I-295 interchange reconfigurations, roadway, safety, ITS and operational improvements to nearby streets. Project details include:

- a. I-295 interchange reconfigurations I-295/Malcolm X Ave., I-295/South Capitol St.; Malcolm X Ave. east and west of I-295- (PE)
- b. Roadway infrastructure in and around the two campuses 13th St., Sycamore St., Dogwood St., Pecan St. Cypress St., and West Campus Access Rd. (PE)
- c. MLK Ave, Malcolm X Ave., Firth Sterling, Alabama Ave. (PE)

TIP ID: 5754 Agency ID: CM080A	Title: Benning Re	oad Extension					Total Cost: \$	82,750
Facility: Streetcar Line From:	CMAQ	80/20/0	3,200 a					
To:	State	0/100/0	2,000 a	23,614 с	27,363 c 19,596 e	21,644 e		92,217
					19,390 6		Total Funds:	92,217

Description: The Benning Road Streetcar Extension is a 1.95-mile surface fixed guide way transit line that includes electrically powered streetcar vehicles operating along tracks located within the existing street and travel lanes. The NEPA study will address potential impacts of the project, as well as, preliminary engineering (conceptual) for the line.

	Source	Fed/St/Loc	Previous	FY	FY	FY	FY	FY	FY	Source
	oource	1 64/04/200	Funding	2017	2018	2019	2020	2021	2022	Total
TIP ID: 5755 Agency ID: STC12A	Title: Union Sta	tion to Georgeto	wn Premiun	n Transit; K S	treet Transit			Total	Cost:	\$76,290
Facility: Premium Transit From:	CMAQ	80/20/0	1,500 d							
To:	NHPP	80/20/0		7,500 a	31,500 c	34,875 c				73,875
	State	0/100/0	4,250 a			24,280 c	45,014 c			69,294
									Tatal Const	- 440 400

Total Funds: 143,169

Description: DDOT received an alternatives analysis grant from the Federal Transit Administration to study premium transit options from the Union Station to Georgetown. Premium transit is high quality transit that offered improved liability and speed. The purpose of the AA study is to provide premium transit between Union Station and Georgetown. The Nepa document will select a preferred alternative to move to design and construction for premium transit. Also included in this project is an extension study to continue the transit Northwest. This project also includes K Street Transit Streetscape construction funding.

TIP ID: 5792 Agency ID: ED0C2A	Title: C Street N	NE Implementation		Total Cost:	
Facility: C Street/N. Carolina Avenue	STP	80/20/0	4,000 c		4,000
From: Oklahoma Avenue	-			Total Formula	4 000
To: 14th Street NE				Total Funds:	4,000

Description: The C Street NE Traffic Calming project will slow traffic on the corridor by reducing at least one vehicular lane of traffic.

TIP ID: 5802 Agency ID: CD044A	Title: Program I	Title: Program Manager AWI						Total Cost:	\$52,500
Facility: Citywide	NHPP	80/20/0	7,500 a	7,000 a	6,500 a	6,000 a	5,500 a		25,000
From: To:								Total Fund	ds: 25,000

Description: Consultant services to supplement the NEPA process and implement design and construction of the AWI corridors. Work includes surveys; geotechnical and environmental investigation and testingpreliminary ;roadway and bridge design and CE services during construction. Funding will be used for construction oversight and consultant services.

TIP ID: 5804 A	gency ID: MRR04A	Title: East Capit	tol St. Bridge over Anacostia River, Br. # 233	Tota	al Cost: \$	16,000
	a Freeway Bridge over Anacosti	a Ri NHPP	80/20/0	16,000 a		16,000
From: To:					Total Funds:	16,000

Description: Rehabilitation of subject bridge to eliminate all deficiencies and ensure the safety of the traveling public. This bridge is structurally deficient and must be rehabilitated in accordance with the requirements of MAP21. Deficiencies include deteriorating overlay, efforescence and map cracking in soffit, expanded bearings, deteriorated superstructure steel under finder dams, peeling paint, rotation of substructure units.

TIP ID: 5922 Agency ID: AF081A	Title: District F	Title: District Freight Plan							
Facility: Citywide	STP	80/20/0	450 a	150 a	150 a		300		
From: To:						Total Funds:	300		

Description: Development of a District freight plan to enhance the safety and efficiency of goods movement

	Source	Fed/St/Loc	Previous	FY	FY	FY	FY	FY	FY	Source
			Funding	2017	2018	2019	2020	2021	2022	Total
TIP ID: 5957 Agency ID: AW0, EW002C	Title: Pennsylva	Title: Pennsylvania Ave/Potomac Circle						Total (Cost:	5,750
Facility: Pennsylvania Ave and Potomac Circle	HSIP	80/20/0		5,750 c						5,750
From:								7	otal Funds:	5,750

Description: Convert the former I-695 freeway into Southeast Boulevard and to reconfigure Barney Circle to provide at grade access and neighborhood connectivity to the waterfront. Improve pedestrian and bicycle access to the Sousa Bridge and along proposed Southeast Boulevard to the 11th Street Bridges.

Pedestrian and Bicycle Safety improvements including reconfiguration of the Pennsylvania Ave/Potomac Avenue intersection, new signals and crosswalks and improvement access to the Potomac Metro station.

TIP ID: 5959 Agency ID: MRR16A	Title: Virginia A	Title: Virginia Avenue Tunnel Project						
Facility: Virginia Ave. SE	PRIV	0/0/0	200,500 с	1,200 c	1,200 c		2,400	
From:						Total Fu	nds: 2,400	

Description: The existing railway tunnel is owned and operated by CSX Transportation, Inc. (CSXT) and has long been identified as one of the most significant freight bottlenecks on the East Coast. CSXT proposes to improve freight transportation reliability and capacity through the District by replacing the existing 106 year old 4,000 foot-long tunnel. The proposal includes the restoration of a second track within the tunnel and increasing the tunnel height to a minimum 20 foot clearance to accommodate intermodal trains transporting double-stacked standard cargo containers.

TIP ID: 6014 Agency ID: SR088A	Title: Maryland	Avenue NE Road Die		Total Cost: \$3,60	00
Facility: Maryland Ave. NE	STP	80/20/0	3,300 c	3	3,300
From: 2nd Street NE			,	Total Founds	
To: 15th Street NE				Total Funds:	3,300

Description: To improve pedestrian safety on Maryland Avenue from 2nd Street to 15th Street NE.

TIP ID: 6038	Agency ID:	Title: Garvee De	Title: Garvee Debt Service						
Facility:		NHPP	80/20/0	12,320 c	18,030 c	18,030 c	18,030 c		66,410
From:								Total Funds:	66,410

Description: DDOT will use future FHWA annual allocations to pay service on the bonds.

TIP ID: 6039 Agency ID: CD054A	Title: H Street B	Total Cost:	\$22,750					
Facility: H Street NE	NHPP	80/20/0	500 a	4,250 c	6,500 c	12,000 c		22,750
From: North Capitol Street To: 3rd Street NE	State	100/0/0						
							Total Funds	22,750

Description: Conduct environmental assessments. Prepare concept designs, design plans and specifications and construct documents for bridge replacement/rehabilitation. Includes work on the H Street NE Bridge from North Capitol St. to 3rd St. NE.

FY 2017 - 2022

				- (+)	- /					
	Source	Fed/St/Loc	Previous	FY	FY	FY	FY	FY	FY	Source
			Funding	2017	2018	2019	2020	2021	2022	Total
TIP ID: 6082 Agency ID: MRR15A	Title: Anacostia	Freeway Bridges	s over Nich	olson Street	SE (Bridges	s #1001, 100	2	Total (Cost:	8,000
Facility: Anacostia Freeway Bridges at Nicholson	NHPP	80/20/0	1,000 a	9,500 с						9,500
From:								7	Total Funda:	0.500
To:								,	otal Funds:	9,500

Description: Rehabilitation of subject bridges to eliminate all deficiencies and to make the facility safe for the traveling public. Two bridges are structually deficient and must be rehabilitated under the requirements of MAP21.

TIP ID: 60 9	97 Agency ID: MRR14A Title	: Rehabilitation	of Anacostia	Freeway Bridg	ges over South Capitol Street (Bridge No. 1016	Total Cost:	21,000
	nacostia Freeway over South Capitol Stree	NHPP	80/20/0	1,000 a	20,000 c		20,000
From:						Total Funds:	20,000

Description: Rehabilitation or replacement of subject bridges to eliminate all structural deficiencies and to make the facilities safe for the traveling public. The bridges are structurally deficient and must be rehabilitated under the requirements of MAP21.

TIP ID: 6102 Agency ID:	Title: 5303/5304 F	TA Program						Total Cost:	52,874
Facility: Citywide	Sect. 5303	80/20/0	760 a	415 a	415 a	415 a	415 a		1,660
From: To:	Sect. 5304	80/20/0	198 a	110 a	110 a	110 a	110 a		440
								Total Funds:	2,100

Description: DDOT receives an annual FTA grant appropriation to support metropolitan planning activities (5303) and Statewide/DC based Planning Activities (5304).

TIP ID: 6103	Agency ID:	Title: DC Circu	Title: DC Circulator Expansion - Phase I									
Facility:		State	0/100/0	1,576 e	750 e	750 e	750 e	750 e		3,000		
From:									Total Funds:	3,000		
To:									rotar ranas.	3,000		

Description: Implement the Phase I DC Circulator routes as identified in the DC Circulator 10-Year Transit Development Plan

TIP ID: 6105	Agency ID:	Title: DC Circula	Total Cost:	\$8,925				
Facility:		State	0/100/0	21,539 e	17,600 e	7,100 e		24,700
From: To:							Total Funds	: 24,700

Description: Additional Circulator buses must be purchased in order to expand service to additional routes.

TIP ID: 6114	Agency ID: ZUT10C	Title: South Car	oitol Street Trail		Total Cost:	
Facility:		CMAQ	80/20/0	700 a	9,700 c	9,700
From:					Total France	0.700
To:					Total Funds:	9,700

Description: Design and construct a paved bicycle and pedestrian trail along South Capitol Street based on the 2010 concept plan.

					· (+ . ,	-,					
		Source	Fed/St/Loc	Previous	FY	FY	FY	FY	FY	FY	Source
				Funding	2017	2018	2019	2020	2021	2022	Total
TIP ID: 6115	Agency ID: CI040A	Title: Traffic Sig	gnal LED Replace	ement					Total (Cost:	\$8,400
Facility:		NHPP	80/20/0	600 c	540 c	540 c	540 c	540 c			2,160
From: To:		STP	80/20/0	600 c	540 c	540 c	540 c	540 c			2,160
									7	otal Funds:	4,320

Description: Replace traffic and pedestrian signal LED modules at all signalized intersections on the surface transportation systems.

TIP ID: 6184 Agency ID: OSS14A Title	e: Mid City East			Total Cost:	\$3,000
Facility: Eckington, Bloomingdale, LeDroit, Hannover	STP	80/20/0	2,500 c		2,500
From: Eckington				T-1-1 Formula	0.500
To: Shaw				Total Funds.	: 2,500

Description: The Mid City East Livability Study seeks to improve physical connectivity among the neighborhoods of Mid City East and their connections to the opportunities and assets of the larger city. Local transportation networks are envisioned as safe and comfortable for travelers of all ages and abilities, contributing to the health of the community and environment and celebrating local identity.

The study covers the neighborhoods of Eckington, Bloomingdale, LeDroit, Hannover-Bates, and parts of Shaw.

TIP ID: 6187	Agency ID: MRR27A	Title: Rehabilitat	ion of I-395 HO	V Bridge over Potomac River	Tot	tal Cost: \$	39,250
Facility: I-395 HC	OV	NHPP	80/20/0	750 a	38,500 c		38,500
From: Over Po	tomac River					Tatal Familia	00.500
To: Over Po	tomac River					Total Funds:	38,500

Description: Repair extensive pier cracking, superstructure and substructure rehabilitation.

TIP ID: 6189 Agency ID: MRR24A	Title: Columbia	Road, NW, Recons	ruction 16th to 18th Streets and Resurface 18th Street to C	Total Cost:	\$1,000
Facility: Columbia Road, NW	STP	80/20/0	1,000 a		1,000
From: 16th Street, NW				Total Funda	4 000
To: Connecticut Ave, NW				Total Funds:	1,000

Description: Pavement reconstruction from 16th to 18th Street to remove old streetcar tracks and Resurface from 18th Street to Connecticut Ave. Improve curb and gutter, sidewalk, streetlight, traffic signals, upgrade ADA ramps, drainage catch basins, add LID's, median planter and replace trees.

TIP ID: 6190 Agency ID: FLD01	Title: Blooming	dale/LeDroit Pa	rk Medium Te	rm Flood Miti	gation Project	Total Cost:	10,000
Facility: Bloomingdale/LeDroit Park From:	State	0/100/0	500 a 1,500 c	500 a 1,500 c	500 a 1,500 c		4,000
То:						Total Funds:	4,000

Description: The exact street locations are not known at this time but the work is confined to the Bloomingdale and LeDroit Park communities, per the Mayor's Task force on Bloomingdale/LeDroit Flood Mitigation Report.

FY 2017 - 2022

	Source	Fed/St/Loc	Previous Funding	FY 2017	FY 2018	FY 2019	FY 2020	FY 2021	FY 2022	Source Total
TIP ID: 6193 Agency ID: PM0D7A	Title: Cleveland	Park Study						Total (Cost:	
Facility: Connecticut Ave. NW	NHPP	80/20/0		2,415 c						2,415
From: Porter Street NW										
To: Macomb Street NW								7	otal Funds:	2,415

Description: Implementation of Cleveland Park study recommendations including Connecticut Avenue access lane and neighborhood parking supply, streetscape improvements and intersection reconfiguration at Porter/Quebec/Connecticut Ave NW.

TIP ID: 6194 Agency ID: Temp1315	Title: Normans	tone/Fulton Stre	et Culvert & L	.ID	Total Cost: \$2,200,000
Facility: Normanstone Drive	FLAP	100/0/0		1,500 c	1,500
From: Fulton Street To: 34th Street	State	0/100/0	2,200 c	600 c	600
					Total Funds: 2,100

Description: This project repair seven culverts under Normanstone Drive, install linear bioretention cells along Fulton Street and Normanstone Drive, and mill and resurface both streets

TIP ID: 6195 Agency ID: ZU033A	Title: Florida Av	Title: Florida Avenue Transportation Study								
Facility: Florida Avenue, NE	STP	80/20/0	1,000 a	1,000						
From: 1St Street, NE				Total Funda: 4 000						
To: H Street, NE				Total Funds: 1,000						

Description: Implementation of Florida Avenue Transportation Study recommendations, which may include reconstruction of Florida Ave from Benning Rd to New York Ave, safety improvements and streetscape upgrades.

TIP ID: 6230	Agency ID: ZU010A	Title: New York	Avenue Trail			Total Cost:	\$3,600
Facility: Paved	I trail/sidewalk	CMAQ	80/20/0	400 a	3,300 с		3,300
From:						Total Funds:	3,300
To:							-,

Description: Design and build a new trail along New York Avenue NE.

FY 2017 - 2022

	Source	Fed/St/Loc	Previous Funding	FY 2017	FY 2018	FY 2019	FY 2020	FY 2021	FY 2022	Source Total
TIP ID: 6240 Agency ID: MRR01A Title: Safety and Geometric Improvements of I-295 Total Cost:										11,500
Facility: I-295/DC-295	NHPP	80/20/0	1,500 a			2,500 c	6,500 c			9,000
From:								7	otal Funds:	9,000

Description: Safety and geometry improvement of I295/DC 295. Work includes upgrade substandard ramps, extend merge area & acceleration lane, review slip ramps, complete missing interchange movements, reduce congestion, provide access for vehicular traffic, pedestrian and cyclists that include, road configuration, sidewalk improvement, pavement markings, median, island, traffic signal, signs, street lighting, and guardrails at interchanges along I-295/DC 295 between Eastern Avenue and Chesapeake St.

- DC 295/ Fastern Ave NF
- DC 295/ Nannie Helen Burroughs Avenue from Sheriff Road NE/ Minnesota Avenue NE to Kenilworth Avenue NE/ Kenilworth Terrace NE
- b. DC 295/ Benning Rd. SE C.
- d. DC 295/ East Capitol St, SE
- DC 295/ Pennsylvania Ave. SE e.
- South Capitol Street to I-295 southbound toward Overlook Avenue, SW
- DC 295/ Chesapeake St, SW
- Kenilworth Avenue NE
- DC 295 Mainline Improvements

	<u> </u>	e: Managed Lan	es			Total Cost: \$2	1,309
	ambeau Bridge, I-395, SW/SE Freeway	NHPP	80/20/0	5,000 a	5,309 a		5,309
From: To:						Total Funds:	5,309

Description: The project is to perform a high level feasibility review to identify any potential flaws or major obstacles to completing the project as a public-private partnership (P3) and lay out the critical path to moving the project forward. Phase I: to include NEPA, design, and construction for Rochambeau Bridge. Phase II: to include NEPA, design, and construction for the SE/SW Freeway. Phase III: to include NEPA, design, and construction of I-295.

TIP ID: 6315 Agency ID: SR086A	Title: East Capi	Title: East Capitol Street Corridor Mobility & Safety Plan								
Facility: Street	STP	80/20/0	3,300 c		3,300					
From:				Total Funds	s: 3,300					

Description: Design and Construct pedestrian safety and traffic operations improvements

TIP ID: 6408	Agency ID:	Title: Off-Hours I	Total Cost:	\$300		
Facility:		HRDP	50/50/0	140 a		140
From: To:					Total Funds:	140

Description: The DDOT Off-Hours Freight Delivery Pilot Project will focus on improving the management of curbside loading zones in the city by incentivizing businesses to shift to off-hour deliveries. The District has a constrained infrastructure with multiple modes competing for use of the same space and DDOT believes that a focus on encouraging off-hour deliveries would contribute significantly to reducing congestion.

FY 2017 - 2022

	Source	Fed/St/Loc	Previous Funding	FY 2017	FY 2018	FY 2019	FY 2020	FY 2021	FY 2022	Source Total
TIP ID: 6412 Agency ID:	Title: Reconstru	ction of 18th Str	eet, NW fro	m Virginia A	ve to Conne	cticut Ave/N	/ Street	Total (Cost:	\$1,000
Facility: 18th Street NW	STP	80/20/0		1,000 a						1,000
From: Virginia Ave NW To: M Street NW				<u> </u>				7	otal Funds:	1,000

Description: Pavement reconstruction including improvement of curb and gutter, sidewalk, streetlight, traffic signals upgrade ADA ramps, drainage catch basins, LID's, and replace trees.

TIP ID: 6413 Agency ID:	Title: Recons	struction of 21st Street, N	W from Constitution Ave to G Street and From I Street to	Total Cost:	\$1,000
Facility: 21st Street NW	STP	80/20/0	1,000 a		1,000
From: Constitution Ave NW / I Street NW	-			Tatal Finale	4 000
To: G Street NW / New Hampshire Ave NW				Total Funds:	1,000

Description: Pavement reconstruction including improvement of curb and gutter, sidewalk, streetlight, traffic signals upgrade ADA ramps, drainage catch basins, LID's, and replace trees on 21st Street NW, from Constitution Ave to G Street and from I Street NW to New Hampshire Ave NW

TIP ID: 6414 Agency ID:	Title: Reconstruc	tion of Kenyon Stre	eet NW from Park Place NW to 13th Street NW	Total Cost:	\$6,500
Facility: Kenyon Street NW	STP	80/20/0	1,000 a 5,500 c		6,500
From: Park Place NW			· · · · · · · · · · · · · · · · · · ·	T- (-1 F	0.500
To: 13th Street NW				Total Funds	s: 6,500

Description: Pavement reconstruction including improvement of curb and gutter, sidewalk, streetlight, traffic signals upgrade ADA ramps, drainage catch basins, LID's, and replace trees on Kenyon Street NW from Park Place NW to 13th Street NW

TIP ID: 6415 Agency ID:	Title: Recons	truction of Columbia R	d NW from Michigan Ave NW/Park Place to 15th Street	Total Cost:	\$1,000
Facility: Columbia Rd NW	STP	80/20/0	1,000 d		1,000
From: Michigan Ave NW/ Park Place NW			· · · · · · · · · · · · · · · · · · ·	Takal Farmula	4.000
To: 15th Street NW				Total Funds:	1,000

Description: Pavement reconstruction including improvement of curb and gutter, sidewalk, streetlight, traffic signals upgrade ADA ramps, drainage catch basins, LID's, and replace trees on Columbia Rd NW from Michigan Ave/Park Place to 15th Street NW

TIP ID: 6416 Agency ID:	Title	: Rehabilitation	of I-66 Ramp to \	Whitehurst Freeway over	Potomac	Pkwy and Rock Creek (Total Cost:	\$6,000
Facility: I-66 Ramp to Whitehu	irst Freeeway over Pot	NHPP	80/20/0		1,000 a	5,000 c		6,000
From: I-66 Ramp							To tal Free da	
To: Whitehurst Freeway of	ver Potomac Pkwy an						Total Funds:	6,000

Description: Rehabilitation of the concrete substructures and superstructure and other related miscellaneous repairs of I-66 Ramp to Whitehurst Freeway over Potomac Pkwy and Rock Creek (Bridge No. 1303).

TIP ID: 6417			of K Street NW Bridge,	over Whitehurst Fre	eway Ramp (Bridge No. 1304)	Total Cost:	\$7,000
	eet Bridge over Whitehurst Freeway Ra	NHPP	80/20/0	1,000 a	6,000 c		7,000
From:						Total Funds:	7.000

To:

Description: Rehabilitation of the concrete substructures and superstructure and other related miscellaneous repairs on K Street NW Bridge, over Whitehurst Freeway Ramp (Bridge No. 1304).

FY 2017 - 2022

		_		- (, , ,	- /					
	Source	Fed/St/Loc	Previous	FY	FY	FY	FY	FY	FY	Source
			Funding	2017	2018	2019	2020	2021	2022	Total
TIP ID: 6425 Agency ID:	Title: Reconstru	ction of Harvard	Street NW	from 16th St	NW to Geor	gia Ave NW		Total (Cost:	\$1,000
Facility: Harvard Street NW	STP	80/20/0		1,000 a						1,000
From: 16th Street, NW									otal Funds:	1 000
To: Georgia Avenue NW								,	otal Fullas.	1,000

Description: Pavement reconstruction from Harvard Street from 16th Street to Georgia Ave, Improve Curb and gutter, sidewalk, streetlight, traffic signals, upgrade ADA ramps, drainage catch basins, add LID's median planter and replace trees.

TIP ID: 64	- 0 7		of 14th Street, SW Bridge	over Streetcar Terminal	Total Cost:	\$6,000
	14 Street SW Bridge over Streetcar Termina	NHPP	80/20/0	5,500 c		5,500
From:					Total Funds	: 5,500

Description: Rehabilitation of the concrete substructures and superstructure and other related miscellaneous repairs.

TIP ID: 6427 Agency ID: Titl	e: Kenilworth Terrace Bridge over Watts Branch		Total Cost:	\$3,125
Facility: Kenilworth Terrace Bridge over Watts Branc	STP 80/20/0	250 a		250
From:			Total Funds:	250

Description: Project scope include applying waterproof seal to the entire timber structure, repair the reinforced concrete roadway curb, rehabilitation of deck structure of both approach abutments.

TIP ID: 6492 Agency ID:	Title: Safety Imp	Title: Safety Improvements of 22nd and I NW				
Facility: Pennsylvania Ave, NW	HSIP	80/20/0	350 c		350	
From: 22nd Street NW	-			Total Founds		
To: I Street NW				Total Funds:	350	

Description: Safety improvements of 22nd and I Street, NW. Improve curb and gutter, sidewalk, streetlights, mtraffic signals, upgrade ADA rampsdrainage catch basins, a LIDs.

TIP ID: 6493 Agency ID: Title	e: Reconstruction of Ward II		Total Cost:	\$10,000
Facility: 21st Street NW, Florida Ave NW, and Mass	STP 80/20/0	9,000 c		9,000
From: To:			Total Fund	s: 9,000

Description: Reconstruction of Ward II including four locations: 21st Street NW, from O St to Mass Ave, Florida Ave, from Decatur St. to Mass Ave. NW, Mass Ave NW from 20th St to 23rd St., and Mass Ave NW from Decatur St to Belmont St. Pavement reconstruction including improvement of curb and gutter, sidewalk, streetlights, traffic signals, upgrade ADA ramps, drainage catch basins, LID's and replace trees.

SUBURBAN MARYLAND

FY 2017-2022 TIP Tables

Draft for Public Comment October 13, 2016



Federal Funding Programs and Non-Federal Match Requirements

Transportation agencies frequently use federal funds provided by the Federal Highway Administration (FHWA) and the Federal Transit Administration (FTA) to cover the cost of implementing projects and programs included in the TIP. The federal funding programs administered by these two agencies usually require that a matching contribution of some level be provided from a non-federal source. Nonfederal or "matching" funds are typically provided by the state and/or local governments.

In most sections of this TIP document, this funding arrangement is shown in a column to the right of the source name as a three-way split between Federal, State, and Local sources. For example, a funding amount of \$1 million shown with an 80/20/0 split would indicate that \$800,000 would be coming from the identified federal source, and \$200,000 in matching funds would be provided by the state government.

The data provided by the Maryland Department of Transportation State Highway Administration for this section of the FY 2017-2022 TIP shows the federal funding and non-federal matching funds as separate line items under each project.

FY 2017 - 202

Source	Previous	FY	FY	FY	FY	FY	FY	Source
	Funding	2017	2018	2019	2020	2021	2022	Total

MDOT/State Highway Administration

ΠΡ ID: 2710	Agency ID: AWTE	Title: Transportation Aternatives			Со	mplete:	Total C	ost:	
Facility:		State	68 a	67 a	69 a	69 a	127 a	400 a	13,322
From:			90 b	89 b	92 b	91 b	170 b	533 b	
То:			968 c	960 c	991 c	983 c	1,827 c	5,728 c	
		STP/E	270 a	268 a	276 a	274 a	510 a	1,598 a	53,280
			360 b	357 b	369 b	366 b	680 b	2,131 b	
			3,870 c	3,839 c	3,963 с	3,932 c	7,307 c	22,910 c	

Total Funds: 66,602

Total Funds:

Description: Transportation Alternatives projects include areawide: Tree planting, native plant establishment, and integrated roadside vegetation management; in Frederick County: Ballenger Creek Trail Phase 1, Ballenger Creek Trail Phase 4, Carroll Creek Park Trail Phase 2, and Saving Maryland's Civil War Battlefields; in Montgomery County. Anglers Breach, Ethan Allen Gateway streetscape, Flower Avenue streetscape, I-270 stormwater management facilities functional upgrades, MTA's share of Capital Crescent Trail construction costs associated with the Purple Line, Olde Towne Gaithersburg rolling stock restoration, and Shady Grove Metro Access Road bikepath; and in Prince George's County. Bladensburg Archaeology, Bowie Heritage Trail Phase 1, College Park Trolley Trail Phase 4, North Gate Park at Paint Branch, and Scorpion 2010 Archaeology.

ΠΡ ID: 2894 Agency ID: PG3331	Title: I-95/I-495 at Gr	eenbelt Metro Station Ir	nterchange	Constructio	n Co	omplete: 20	20 Total Cost:	\$167,107
Facility: I 95 at Greenbelt Metro Station From:	NHPP	4,803 a	1,764 a	22,448 c	31,808 с	34,045 c	28,697 c	118,762
To:	State	1,277 a	498 a	2,000 b	3,232 b	3,225 b	8,095 c	42,240
		24 b	283 b	6,332 c	8,972 c	9,603 с		
		1 c						

Description: Construction of a full I-95/I-495 interchange at Greenbelt Metro Station.

161,002

FY 2017 - 202

		Source	Previous Funding	FY 2017	FY 2018	FY 2019	FY 2020	FY 2021	FY 2022	Source Total
ΓΙΡ ID: 3038	Agency ID: AWEN	Title: Environmental Projects		2011	20.0		Complete:	Total C		
Facility:		HSIP		77 a	62 a	62 a	62 a	64 a	46 a	976
From:				2 b	2 b	2 b	2 b	99 с	1 b	
То:				124 c	99 c	99 c	99 c		74 c	
		NHPP		1,190 a	725 a	274 a	274 a	643 a	629 a	9,828
				31 b	19 b	7 b	7 b	17 b	17 b	
				1,911 c	1,164 c	439 c	439 c	1,032 c	1,010 c	
		NRT		155 a						408
				4 b						
				249 c						
		State		644 a	451 a	212 a	212 a	483 a	473 a	6,532
				17 b	12 b	6 b	6 b	12 b	12 b	
				1,032 c	745 c	341 c	341 c	772 c	761 c	
		STP		1,190 a	1,053 a	547 a	547 a	1,259 a	1,245 a	15,370
				31 b	28 b	14 b	14 b	33 b	33 b	
				1,911 c	1,691 c	878 c	878 c	2,020 c	1,998 c	
								7	otal Funds:	33.114

10tai 1 uii u 33, 114

Description: Environmental projects include environmental preservation, wetland replacement, reforestation, landscaping, environmental compliance, noise abatement and sound barriers, drainage improvements, total maximum daily load (TMDL) compliance, and bicycle facility retrofit improvements.

ΠΡ ID: 3044 Agency ID: MO3511	Title: 1-270 at Watkins	Mill Road Interchange	Construct	tion	Co	omplete: 2020	Total Cost:	\$129,742
Facility: I 270 at Watkins Mill Road From:	Local	4,900 a						
To:	NHPP	4,641 a 7,056 b	68 b	1,096 b	1,096 b	973 b		3,233
	State	1,278 a 3 c		30,422 c	42,317 c	35,892 c		108,631
							Total Fund	ds: 111 861

Description: Construction of a new I-270 interchange at Watkins Mill Road.

FY 2017 - 202

	Source	Previous Funding	FY 2017	FY 2018	FY 2019	FY 2020	FY 2021	FY 2022	Source Total
ПР ID: 3057 Agency ID: MO6322	Title: MD 124 Phases	2-3 Highway Recons	truction			Complete: ;	2020 Total (Cost: \$113	3,500
Facility: MD 124 From: Midcounty Highway	HPP	18 b							
To: Warfield Road	Local				2,500	o 2,500 b	,		5,000
	State	3,011 a 6 b	851 a	869 a	121 :	a			1,841
		6 D					7	Total Funds:	6,841

Description: Reconstruction of MD 124 from Midcounty Highway to south of Airpark Road and north of Fieldcrest Road to Warfield Road.

ΓΙΡ ID: 3081	Agency ID: AWBR	Title: Bridge Replaceme	nt and Rehabilitation		Co	omplete:	Total C	ost:	
Facility: From:		NHPP	3,182 a 530 b	3,324 a 554 b	3,169 a	3,123 a 521 b	3,331 a 555 b	3,324 a 554 b	108,072
То:			13,964 c	14,590 c	528 b 13,907 c	13,708 c	14,618 c	14,590 c	
		State	846 a	884 a	842 a	831 a	886 a	884 a	28,245
			141 b 3,711 c	148 b 3,882 c	140 b 3,697 c	139 b 3,647 c	148 b 3,889 c	148 b 3,382 c	
		STP	201 a	214 a	201 a	201 a	214 a	214 a	6,915
			33 b 882 c	36 b 939 c	33 b 882 c	33 b 882 c	36 b 939 c	36 b 939 c	

Total Funds: 143,232

Description: Bridge replacement and rehabilitation projects include structural replacements, bridge deck rehabilitation, superstructure replacements, bridge parapet reconstruction, and painting.

FY 2017 - 202

	Source	Previous Funding	FY 2017	FY 2018	FY 2019	FY 2020	FY 2021	FY 2022	Source Total
TIP ID: 3082 Agency ID: AWRR	Title: Resurfacing and Rehabi	litation				Complete:	Total C		
Facility: From: To:	HSIP		26 a 4 b 335 c	23 a 3 b 298 c	4 b	4 b	23 a 3 b 298 c	23 a 3 b 298 c	2,067
	NHPP		965 a 138 b 13 c	864 a 123 b 11,360 c	138 b	136 b	854 a 122 b 11,228 c	852 a 122 b 11,195 c	65,268
	State		558 a 80 b 7,332 c	500 a 71 b 6,566 c		79 b	494 a 71 b 6,492 c	493 a	38,525
	STP		1,255 a 179 b 16,494 c	1,124 a 161 b 14,772 c	180 b	177 b	1,111 a 159 b 14,606 c	1,109 a 158 b 14,573 c	101,413
							7	otal Funds:	207 273

Total Funds: 207,273

Description: Resurfacing and rehabilitation projects include pavement milling, pavement overlay, and concrete patching.

		Co	mplete:	Total Co	st:	
216 a	143 a	168 a	147 a	22 a	22 a	5,978
36 b	24 b	28 b	24 b	4 b	4 b	
1,548 c	1,022 c	1,207 c	1,053 c	155 c	155 c	
154 a	100 a	121 a	743 a	15 a	15 a	4,250
26 b	17 b	20 b	104 b	3 b	3 b	
1,107 c	719 c	867 c	18 c	109 c	109 c	
402 a	259 a	315 a	2,188 a	39 a	39 a	11,017
67 b	43 b	53 b	45 c	6 b	6 b	
2,879 c	1,858 c	2,260 c		279 с	279 с	
	36 b 1,548 c 154 a 26 b 1,107 c 402 a 67 b	36 b 24 b 1,548 c 1,022 c 154 a 100 a 26 b 17 b 1,107 c 719 c 402 a 259 a 67 b 43 b	36 b 24 b 28 b 1,548 c 1,022 c 1,207 c 154 a 100 a 121 a 26 b 17 b 20 b 1,107 c 719 c 867 c 402 a 259 a 315 a 67 b 43 b 53 b	36 b 24 b 28 b 24 b 1,548 c 1,022 c 1,207 c 1,053 c 154 a 100 a 121 a 743 a 26 b 17 b 20 b 104 b 1,107 c 719 c 867 c 18 c 402 a 259 a 315 a 2,188 a 67 b 43 b 53 b 45 c	36 b 24 b 28 b 24 b 4 b 1,548 c 1,022 c 1,207 c 1,053 c 155 c 154 a 100 a 121 a 743 a 15 a 26 b 17 b 20 b 104 b 3 b 1,107 c 719 c 867 c 18 c 109 c 402 a 259 a 315 a 2,188 a 39 a 67 b 43 b 53 b 45 c 6 b	36 b 24 b 28 b 24 b 4 b 4 b 1,548 c 1,022 c 1,207 c 1,053 c 155 c 155 c 154 a 100 a 121 a 743 a 15 a 15 a 26 b 17 b 20 b 104 b 3 b 3 b 1,107 c 719 c 867 c 18 c 109 c 109 c 402 a 259 a 315 a 2,188 a 39 a 39 a 67 b 43 b 53 b 45 c 6 b 6 b

Total Funds: 21,245

Description: Urban reconstruction projects include drainage improvements, curb and gutter replacement, pavement milling and resurfacing, streetscaping, sidewalks improvements, signage, marking, and lighting.

FY 2017 - 202

		OAI IIAE OOOI	ο (φ.,σο	•,					
	Source	Previous	FY	FY	FY	FY	FY	FY	Source
		Funding	2017	2018	2019	2020	2021	2022	Total
TIP ID: 3084 Agency ID: AWSS	Title: Safety and Spot I	Improvements			(Complete:	Total C	ost:	
Facility:	CMAQ		122 a	81 a	68 a	54 a	81 a	68 a	1,577
From:			8 b	5 b	5 b	4 b	5 b	5 b	
To:			275 c	184 c	153 c	122 c	184 c	153 c	
	HSIP		2,411 a	909 a	1,036 a	965 a	1,180 a	1,061 a	25,427
			161 b	61 b	294 b	64 b	78 b	70 b	
			5,464 c	2,060 c	2,349 c	2,188 c	2,673 c	2,403 c	
	NHPP		1,220 a	821 a	713 a	680 a	983 a	983 a	18,001
			81 b	55 b	48 b	45 b	66 b	66 b	
			2,766 c	1,860 c	1,616 c	1,542 c	2,228 c	2,228 c	
	State		1,280 a	915 a	831 a	798 a	1,314 a	1,014 a	20,506
			85 b	61 b	56 b	53 b	87 b	67 b	
			2,901 c	2,075 c	1,885 c	1,809 c	2,977 c	2,298 c	
	STP		4,908 a	2,774 a	2,660 a	2,111 a	3,911 a	2,606 a	63,666
			326 b	185 b	178 b	167 b	261 b	173 b	
			11,124 c	5,793 c	6,029 c	5,690 c	8,863 c	5,907 c	
							7	otal Funds	120 177

Total Funds: 129,177

Description: Safety and spot improvements include roundabouts, geometric improvements, intersection capacity improvements, slope repairs, pedestrian crossings, sidewalks, rail crossings, safety improvements, intersection realignment, drainage improvements, pavement marking, joint sealing, truck weigh facilities, rest areas, crash prevention measures, guardrail end treatments, ADA retrofits, traffic management.

FY 2017 - 202

	Source	Previous Funding	FY 2017	FY 2018	FY 2019	FY 2020	FY 2021	FY 2022	Source Total
TIP ID: 3085 Agency ID: AWCM	Title: Congestion Management					Complete:	Total C	ost:	
Facility: From: To:	CMAQ		433 a 12 b	433 a 12 b			383 a 10 b	366 a 10 b	6,841
I O:			725 c	725 c	865 c	670 c	642 c	614 c	
	NHPP		160 a 4 b	173 a 5 b			147 a 4 b	133 a 4 b	2,594
			268 c	290 с			246 c	223 c	
	State		130 a 3 b	140 a 4 b	4 b	3 b	113 a 3 b	107 a 3 b	2,089
			218 c	234 c	274 c	201 c	190 c	179 c	
	STP		360 a 10 b	386 a 10 b			306 a 8 b	293 a 8 b	5,759
			603 c	647 c			513 c	491 c	
					<u> </u>		7	otal Funds:	17,283

Description: Congestion management projects include traffic management, new and reconstructed signals, signage, lighting, signal systemization, design and construction of park-and-ride facilities, CHART, design and construction of ITS projects, and design and construction of intersection capacity improvements.

ΠΡ ID: 3104 Agency ID: MO8541	Title: MD 97 at Rando	olph Road Interchang	ge Constructio	on	Complete: 2017 Total Cost: \$	78,017
Facility: MD 97 at Randolph Road From:	Local	13,573 b 1,573 c				
То:	NHPP	4,275 b 16,806 c	2,697 b 16,868 c			19,565
	State	1,647 a 4,336 b 5,189 c	806 b 4,078 c	700 b		5,584
	STP	5,470 a				
					Total Funds:	25,1

Description: Construction of a new MD 97 interchange at Randolph Road.

FY 2017 - 202

	Source	Previous Funding	FY 2017	FY 2018	FY 2019	FY 2020	FY 2021	FY 2022	Source Total
ПР ID: 3106 Agency ID: MO7461	Title: MD 97 at Brooke	eville Highway Cons	truction		(Complete: ;	2020 Total (Cost: \$4 2	2,771
Facility: MD 97 From: Gold Mine Road To: North of Brookeville	Local	3,525 a 14 b	250 a 1,500 b	1,711 b	6,374 c	1,626 b			11,461
. O. Moraro Brookevine	NHPP	1,594 a							
	State	470 a 30 c	8,907 c	15,396 c	1,374 b				25,677
							7	otal Funds:	37,138

Description: Construction of new two-lane MD 97 from south of Brookeville, near Gold Mine Road, to north of Brookeville.

ΠΡ ID: 3108 Agency ID: PG6241	Title: US 1 Highway	Reconstruction			Co	mplete: 20	22 Total C	ost: \$4	19,804
Facility: US 1 From: College Avenue To: 195	State	379 a 1,063 b	2,000 b	4,829 b	1,421 b 3,589 c	8,709 c	9,826 c	10,107 c	40,481
10. 195	STP	4,887 a	1,200 a	994 a	800 a				2,994
							T	otal Funds:	43,475

Description: Reconstruction of US 1 between College Avenue and MD 193

ПР ID: 3469 Agency ID: PG3916	Title: MD 5 Corridor S	Study		Complete: 2025 Total Cost:	\$715,700
Facility: MD 5 From: US 301 To: I 95	NHPP	1,312 a 6,372 b			
10. 195	State	4,373 a 1,797 b	130 a		130
				Total Fun	nds: 130

Description: A study to upgrade MD 5 to a multilane freeway from US 301 at T.B. to north of I-95/I-495.

ΓΙΡ ID: 3476 Agency ID: MO8861	Title: MD 28/MD 198 0	Corridor Study			Complete: 2025 Total Cost:	\$356,	600
Facility: MD 28/198 From: MD 97 To: 195	State	1,990 a 2 b	1,125 a	710 a			1,835
10. 195	STP	3,207 a					
					Total Fu	ınds:	1,835

Description: A study examining capacity improvements in the MD 28/MD 198 corridor between MD 97 and I-95.

FY 2017 - 202

	Source	Previous Funding	FY 2017	FY 2018	FY 2019	FY 2020	FY 2021	FY 2022	Source Total
TIP ID: 3542 Agency ID: MO3441	Title: MD 355 Phase 2	Highway Reconstru	ction			Complete: 2	2020 Total C	Cost: \$87	7,600
Facility: Montrose Parkway	Local	3,491 a	5,509 a						5,509
From: Randolph Road To: East of Parklawn Drive	State	1,860 a							
							7	Total Funds	5 500

Description: Construction of Montrose Parkway, including a CSX Railroad grade-separated crossing and interchange at Parklawn Drive.

TIP ID: 3547 Agency ID: PG6181	Title: MD 4 at Suitlan	d Parkway Interchang	e Constructi	on	Co	omplete: 202	2 Total Cost:	\$140,314
Facility: MD 4 at Suitland Parkway From:	HPP	5,684 a		10,000 c				10,000
To:	NHPP	1,019 a 4,550 b 1 c	257 a 2,083 b 334 c	1,135 b 2,411 c	2,500 b 17,355 c	29,049 с		55,124
	PL	990 b	5,000 c					5,000
	State	3,480 a 2,773 b 1,378 c	272 a 3,376 b 1,794 c	3,582 b 2,063 c	3,621 b 3,305 c	2,766 b 10,559 c		31,338
	STP	400 a 990 b	649 a					649

Total Funds: 102,111

Description: Construction of a new MD 4 interchange at Suitland Parkway.

ΠΡ ID: 3554 Agency ID: PG4941	Title: MD 5 at I-95/I-4	95 Phase 2 Highway R	econstruction	1	Col	mplete: 2020 Total Cost:	\$48,154
Facility: MD 5 From: I 95 To: Branch Avenue Metro Station	NHPP	3,561 a 1,562 b 22,869 c	626 b 6,861 c	811 b	517 b	250 b	9,065
	State	1,795 a 48 b 6,832 c	291 b 1,740 c	291 b	121 b		2,443

Total Funds:

11,508

Description: Construction of MD 5 Phase 2 improvements, improving access to Branch Avenue Metro Station, including access road improvements; MD 5 pedestrian bridge; and Auth Road, Auth Place, and Auth Way improvements.

FY 2017 - 202

			- • • • • • •	- •					
	Source P	Previous	FY	FY	FY	FY	FY	FY	Source
	F	unding	2017	2018	2019	2020	2021	2022	Total
TIP ID: 3566 Agency ID: AWCC	Title: Commuter Connections Pro	gram				Complete:			
Facility:	State		2,788 e	3,046 e	2,962 e	3,065 e	3.333 e		15,194
From:			,		,	-,	<u>, </u>	otal Funds:	15,194
Та.									10, 134

Description: The Commuter Connections Program works to reduce the number of vehicle miles traveled, vehicle trips, and emissions. This program provides funding to TPB's Commuter Connections program for the following projects: Commuter Operations Center, Guaranteed Ride Home, marketing, monitoring and evaluation, employer outreach, and the telecommute project.

ПР ID: 4879 Agency ID: PG7001	Title: MD 210 at Ker	by Hill Road/Livingsto	n Road		Co	mplete: 2020	Total Cost:	\$115,389
Facility: MD 210 at Kerby Hill Road/Livingston Road	d HPP	4,808 a						
From: To:	NHPP	182 b 13,224 c	1,094 b 15,798 c	1,094 b 17,807 c	1,094 b 23,593 c	1,003 b 1,981 c		63,464
	State	1,203 a 5,386 b 4,005 c	1,174 b 5,603 c	526 b 6,296 c	274 b 8,287 c	251 b 710 c		23,121
							Total Fur	nds: 86,585

Description: Construction of a new MD 210 interchange at Kerby Hill Road/Living ston Road.

TIP ID: 4881 Agency ID: CH2031	Title: US 301 Waldorf	Area Project			Complete: 2040 Tota	al Cost: \$1	175,600
Facility: US 301	NHPP	8,269 a	1,000 a	1,000 a			2,000
From: MD 227 To: MD 5 at T.B.	State	2,646 a			1,721 a		1,721
						Total Funds	3,721

Description: A study examining alternatives, including grade-separated interchanges at MD 5 and MD 228, to upgrade US 301 through Waldorf from MD 227 to north of MD 5 at T.B.

TIP ID: 4882 Agency ID: PG1751	Title: MD 5 at MD 373	3 and Brandywine Roa	d Interchang	je Construct	t ion Co	mplete: 2017	Total Cost: \$	55,532
Facility: MD 5 at MD 373 and Brandywine Road From:	HPP	5,267 a	2,820 c	3,928 c	4,121 c	2,989 c		13,858
To:	NHPP	3 с	2,820 c	3,929 c	4,122 c	2,990 c		13,861
	State	2,752 a	999 b	736 b	4,483 c	3,252 c		16,810
		1,025 b 37 c	3,067 c	4,273 c				
	TCSP	1,633 b	192 b	95 b				287
	<u> </u>		·				Tatal Funda	. 44.040

Total Funds: 44,816

Description: Construction of a new MD 5 interchange at MD 373 and Brandywine Road. This project also includes construction of a park-and-ride lot.

FY 2017 - 202

	Source	Previous Funding	FY 2017	FY 2018	FY 2019	FY 2020	FY 2021	FY 2022	Source Total
TIP ID: 4892 Agency ID: FR5711 Facility: US 15 at Monocacy Boulevard	Title: US 15 at Mono	cacy Boulevard Interes				Complete: 2			0,792
From: To:	NHPP	1,153 a 11,364 b	1,920 b	773 b	108 k)			2,801
	PL	209 a							
	State	855 a 3,519 b 11,172 c	1,040 b 13,410 c	561 b 11,881 c		1			26,919
							7	otal Funds:	29.720

Description: Construction of a grade-separated US 15 interchange at Monocacy Boulevard, including a park-and-ride lot.

TIP ID: 5420 Agency ID: MO2241	Title: MD 97 Montgor	mery Hills Study		Complete: 2030 Total Cost: \$63,000
Facility: MD 97	Local	2,613 a	387 a	38
From: MD 390				Total Funds: 38
To: MD 192				Total Funds: 38

Description: A study evaluate MD 97 safety and accessibility improvements between MD 390 and MD 192

ΓΙΡ ID: 5759 Agency ID: PG7801	Title: Joint Base And	rews BRAC Improvemen	ıts	Complete: 2016 Total Cost: \$7,	400
Facility: From:	PL	2,970 a	3,494 a		3,494
To:	State	26 a			
	STP	907 a			
				Total Funds:	2 404

Description: Overall design of improvements providing improved access to Joint Base Andrews. Parent project of PG7802 (TIP 6392) and PG7803 (TIP 6393).

TIP ID: 5773 Agency ID: AWGR	Title: Commuter Connection	s Program - Guaranteed Ric	de Home Ba	Itimo Cor	nplete:	Total Co	st:	
Facility:	State	150 e	150 e	150 e	150 e	170 e	150 e	920
From:						To	tal Funds:	920

Description: This project expands the Commuter Connections Program's Guaranteed Ride Home program to the Baltimore Metropolitan Area and to Saint Mary's County.

FY 2017 - 202

	97 (1 1 1 1		σ (φ 1,σσ	•,					
	Source	Previous	FY	FY	FY	FY	FY	FY	Source
		Funding	2017	2018	2019	2020	2021	2022	Total
TIP ID: 5838 Agency ID: AWCE	Title: Congressional Earmarks					Complete:	Total C	Cost:	
Facility: From:	Earmark		4,136 c						4,136
То:	HPP		1,600 c						1,600
	Local		400 c						400
							7	otal Funds:	6,136

Description: Congressional earmarks are non-SHA projects that receive federal funding through Congressional action, either a High Priority (HPP) earmark from reauthorization bill MAP-21 or an earmark in the annual appropriations omnibus bill. Since these earmarks are granted via a transportation spening bill, MDOT/SHA administer these funds. Individual projects are shown in the SHA portion of the CTP under the respective jurisdictions. The match amounts, which vary percentage-wise project by project, are provided by project sponsors.

ΠΡ ID:	5998 Agency ID: MO5932 Ti	tle: MD	355 at Cedar L	Lane and Jones Bri	dge Road Pl	hases 1-2 BRA	C Int Complete:	2016 Total Cost:	\$15,9	00
Facility: From:	MD 355 at Cedar Lane and Jones Bridge Roa	d NHPP		6,764 c						
To:		OEA		837 b 3,549 c	126 b 1,256 c	1,000 b	84 b			2,466
		State		116 b 2,055 c	405 c					405
								Total Fur	ıds:	2,871

Description: Construction of MD 355 Phase 1 and 2 intersection improvements at Cedar Lane and Jones Bridge Road to improve access to Naval Support Activity Bethesda.

TIP ID: 6000 Agency ID: MO2441	Title: MD 586 Bus F	Rapid Transit Study		Complete: 2040 Total Cost: \$8	7,600
Facility: MD 586	Local	3,611 a	2,389 a		2,389
From: MD 97				Total France	
To: MD 355				Total Funds:	2,389

Description: A study to evaluate roadway improvements necessary to implement Montgomery County's bus rapid transit system on MD 586 between Wheaton Metro Station and Rockville Metro Station.

TIP ID: 6032 Agency ID: PG6641	Title: MD 4 MD 223 B	ridges Replacement		Complete: 2015 Total Cost: \$22	2,400
Facility: MD 4 at MD 223 From: To:	NHPP	896 a 16,574 c	3,623 c		3,623
10.	State	224 a 1,234 c	31 c		31
				Total Funds:	3.654

Description: Replacement of MD 4 MD 223 bridges 1618101 and 1618102. The existing bridges are structurally deficient and functionally obsolete.

FY 2017 - 202

	Source	Previous Funding	FY 2017	FY 2018	FY 2019	FY 2020	FY 2021	FY 2022	Source Total
TIP ID: 6033 Agency ID: MO5821	Title: MD 193 I-495 Brid	ge Rehabilitation				Complete: 2	2 017 Total (Cost: \$1 1	1,462
Facility: MD 193 at I-495 From:	BR	569 a							
To:	NHPP	9,525 c	302 c						302
	State	194 a 795 c	77 c						77
							7	otal Funds:	379

Description: Rehabilitation of MD 193 I-495 Bridge 15136 substructure and replacement of MD 193 I-495 Bridge 13136 superstructure. The existing structure is structurally deficient and functionally obsolete

ПР ID: 6071 Agency ID: MO5938	Title: MD 185 at J	ones Bridge Road and K	ensington Pa	rkway Phase 3	BBR Co	mplete: 202	Total Cost:	\$18,400
Facility: MD 185 at Jones Bridge Road a	nd Kensington OEA	3,550 b	2,423 b	1,367 b	938 с	2,734 c	1,768 c	9,230
To:							Total Fun	ds: 9,230

Description: Construction of MD 185 Phase 3 intersection improvements at Jones Bridge Road and Kensington Parkway to improve access to Naval Support Activity Bethesda.

ΠΡ ID: 6072	Agency ID: MO5933 Tit	le: MD	187 at West Cedar Lane/Oakmont	Avenue BRAC	Intersection Im	Complete: 2016 Total C	ost: \$4,4	21
Facility: MD	187 at West Cedar Lane/Oakmont Avenue	OEA	631 b	7 b	6 b			13
From:			3,461 c					
To:			·					
		State	160 b	80 b	66 b			146
			10 c					
						T	otal Funds:	159

Description: Construction of MD 187 intersection improvements at West Cedar Lane/Oakmont Avenue to improve access to Naval Support Activity Bethesda.

TIP ID: 6077 Agency ID: MO5936	Title: MD 320 at Sligo	Creek Parkway BRAC	Improvements Mitigation	Complete: 2017 Total Cost:	\$2,103
Facility: MD 320 at Sligo Creek Parkway From:	OEA	81 c	1,419 c		1,419
To:	State	46 a 9 c	19 c		19
	STP	529 c			
				Total From	

Total Funds: 1,438

Description: Construction of bicycle/pedestrian improvements, including a new Anacostia Tributary Trail System Sligo Creek bicycle/pedestrian bridge. This project serves as mitigation for BRAC improvements right-of-way effects to Maryland-National Capital Park and Planning Commission properties.

To: South Wood Road/South Drive

SUBURBAN MARYLAND TRANSPORTATION IMPROVEMENT PROGRAM CAPITAL COSTS (in \$1,000)

FY 2017 - 202

	Source	Previous Funding	FY 2017	FY 2018	FY 2019	FY 2020	FY 2021	FY 2022	Source Total
TIP ID: 6122 Agency ID: MO5934	Title: MD 355 BRAC Highway In	nprovemen	ts			Complete: 2	2020 Total C	Cost: \$	4,299
Facility: MD 355	OEA		444 c	1,409 c	1,571 c	875 c			4,299
From: Woodmont Avenue/Glenbrook Parkway							7	otal Funds:	4,299

Description: Construction of MD 355 intersection improvements between Woodmont Avenue/Glenbrook Parkway and South Wood Road/South Drive to improve access to Naval Support Activity Bethesda.

This project is being designed and construction in conjunctino with Montgomery County's MD 355 Crossing design/build project, which includes a MD 355 pedestrian underpass providing access to Medical Center Metro Station.

ПР ID: 6150 Agency ID: PG5461	Title: MD 500 Comm	nunity Safety and Enhance	ment Improvements	Complete: 2016 Total Cost:	\$10,489
Facility: MD 500 From: MD 208 To: MD 410	State	96 a 252 b 4,010 c	4,198 c		4,198
	STP	1,933 а		Total Fu	nds: 4,198

Description: Construction of MD 500 landscaped median with sidewalk and crosswalk improvements from MD 208 to MD 410.

ΠΡ ID: 6180 Agency ID: PG1291	Title: I-595/US 50 Re	surfacing (Eastbound)		Complete: 2017 Total Cost: \$10,421
Facility: 1595 From: Lottsford Vista Road To: Anne Arundel County Line	NHPP	143 a 7,838 c	840 c	840
10. Affile Afunder County Line	State	35 a 1,418 c	147 c	147
				Total Funds: 987

Description: Resurfacing of eastbound I-595/US 50 from Lottsford Vista Road to the Anne Arundel County line.

TIP ID: 6181 Agency ID: PG9795	Title: MD 5 Resurfacing			Complete: 2016 Total Cost: \$8,	169
Facility: MD 5	NHPP	6,574 c	1 c		1
From: 195 To: MD 223	State	36 a 1,365 c	2 c		2
	STP	191 a			
				Total Funds:	3

Description: Resurfacing of MD 5 from south of I-95/I-495 to MD 223.

FY 2017 - 202

	Source	Previous Funding	FY 2017	FY 2018	FY 2019	FY 2020	FY 2021	FY 2022	Source Total
ΠΡ ID: 6182 Agency ID: PG5431	Title: US 1 Drainage	Improvements	2011			Complete: 2		<u> </u>	2,200
Facility: US 1	NHPP	905 a							
From: MD 212		1,176 b							
To: South of Ammendale Road	State	368 a	2,432 c						2,432
		408 b	_,						_,
		5,116 c							
	STP	441 b							
							7	otal Funds:	2,432

Description: Drainage improvements along US1 from MD 212 to south of Ammendale Road. This project includes the replacement of a culvert under US1 at Ammendale Road.

ΠΡ ID: 6183 Agency ID: PG7581	Title: MD 4 Commun	ity Safety and Enhancement Improvements	Complete: 2017 Total Cost: \$26	,464
Facility: MD 4	NHPP	1,748 a		
From: Forestville Road To: MD 458	State	83 a 15.828 c		15,828
10. 1010 450		309 b		,
		8,496 c		
			Total Funds:	15.828

Description: Construction of raised curb along the outside edge of MD 4, sidewalk along southbound MD 4, a 10-foot shared-use path along northbound MD 4, on-road bicycle accomodations, and other traffic calming measures between Forestville Road and MD 458.

TIP ID: 6384 Agency ID: MO5931	Title: Naval Support	Activity Bethesda BRA	C Improvem	ents	Complete: 2020 Total Cost:	\$23,000
Facility: From:	OEA	1,941 c	1,732 c	1,023 c		2,755
To:	PL	2,753 а				
	State	8,715 a			1,204 c	1,204
	STP	800 a			4,816 a	4,816
					Total F	unds: 9 775

Description: Overall design and construction of improvements providing improved access to Naval Support Activity Bethesda. Parent project of MO5932 (TIP 5998), MO5933 (TIP 6072), MO5934 (TIP 6122), MO5935 (TIP 5988), MO5936 (TIP 6077), MO5937 (TIP 5992), and MO5938 (TIP 6071).

FY 2017 - 202

	Source	Previous Funding	FY 2017	FY 2018	FY 2019	FY 2020	FY 2021	FY 2022	Source Total
TIP ID: 6389 Agency ID: MO4253 Title	US 29 at Stewart Lane, Te	ch Road, (Greencastle	Road, and	Blackbur	Complete: 2	2040 Total (Cost: \$39	0,900
Facility. US 29 at Stewart Lane, Tech Road, Greencast From:	NHPP	2,262 a							
To:	PL				420 a	a			420
	State	4,460 a							
		545 b							
							7	Total Funds:	420

Description: Construction of new US 29 interchanges at Stewart Lane, Tech Road, Greencastle Road, and Blackburn Road.

₫Ð

TIP ID: 6392 Agency ID: PG7802	Title: MD 337 at MD 21	8 and I-95/I-495 NB O	ff-Ramp BRA	C Intersection Im	Complete: 2016 Total Cost:	\$5,850
Facility: MD 337 From: MD 218 To: I 95 NB Off-Ramp	NHPP	80 b	27 b			27
	State	35 b 687 c	26 b 324 c	6 b		356
	STP	16 b 2,900 c	64 b 1,664 c	21 b		1,749

Total Funds: 2,132

Description: Construction of MD 337 intersection improvements at MD 218 to improve access to Joint Base Andrews.

ATO

TIP ID: 6395 Agency ID: PG5971	Title: MD 5 at Linda L	ane Intersection Impre	ovements		Comple	te: 2025 Total Cost:	\$16,30	0
Facility: MD 5 at Linda Lane From:	NHPP	608 a	1,000 a	750 a	742 a		:	2,492
To:						Total Fui	nds:	2,492

Description: Construction of MD 5 intersection improvements at Linda Lane.

94

TIP ID: 6398 Agency ID: PG0641	Title: US 50 Feasibility Study			Complete: 2016 Total Cost: \$500
Facility: I 595 /US 50	State	448 d	52 d	52
From: Maryland/District of Columbia line				Tatal Formula
To: MD 704				Total Funds: 52

Description: A study to examine I-595/US 50 capacity and operational improvements between the Maryland/District of Columbia line and MD 704.

FY 2017 - 202

₫ħ

9.748

Total Funds:

			- (+ . ,	- /					
	Source	Previous	FY	FY	FY	FY	FY	FY	Source
		Funding	2017	2018	2019	2020	2021	2022	Total
TIP ID: 6399 Agency ID: PG7621	Title: Bladensburg War of 181	2 Archaeold	gical/Histo	rical Study		Complete: 2	2017 Total (Cost:	\$66
Facility: US at Bladensburg From:	NPS	70 a	62 a						62
To:							7	otal Funds:	62

Description: An archaeological study of sites related to the Battle of Bladensburg during the War of 1812.

TIP ID: 6411 Agency ID: FR5801	Title: I-70/US 40 at MI) 144FA, Meadow Roa	d, and Old N	ational Pike	Interc Co	omplete: 2022	Total Cost: \$3	32,800
Facility: I 70 at MD 144FA From: To:	Local		300 b	300 b 6,500 c	8,250 c	8,250 c		23,600
16.	PRIV	3,000 a	2,000 a	900 a				2,900
	State	252 a						
							Total Funds:	26 500

Description: Construction of two missing I-70/US 40 ramp movements at MD 144FA, Meadow Road, and Old National Pike, including entry ramp to westbound I-70/US 40 and exit ramp from eastboudn I-70/US 40.

Description: Resurfacing of I-495 inner loop between I-270 and Seminary Road.

ПР ID: 6431 Agency ID: FR1881	Title: US 15/US 40 Fre	ederick Freeway High	way Reconst	ruction	Cor	mplete: 2030	Total Cost:	
Facility: US 15/US 40	State	526 a	1,000 a	1,674 a	1,250 a	550 a		4,474
From: 170							Total Funds:	1 171

Description: Reconstruction of US 15 and US 40 between I-70 and MD 26.

ΠΡ ID: 6	432 Agency ID: MO8382 Ti	tle: I-495, Capital Beltway,	American Legion	Bridge	Planning Study		Complete:	2030	Total Cost:	
Facility: From:	I 495 Northern terminus of I-495 HOT lane facilities	State	1,430 a	1,250 a	1,250 a	1,250	a 820	а		4,570
To:	Northern terminus of 1-495 HOT Tane facilities								Total Funds:	4,570

Description: I-495 reconstruction between the Potomac River and I-270 and I-270 Spur reconstruction between I-495 and I-270.

To: MD 26

FY 2017 - 202

	Source	Previous Funding	FY 2017	FY 2018	FY 2019	FY 2020	FY 2021	FY 2022	Source Total
TIP ID: 6433 Agency ID: PG8231	Title: I-95 Resurfacing					Complete: 2	2017 Total C	cost: \$1 ;	3,004
Facility: 95	NHPP	3,893 с	7,720 c						7,720
From: 495 To: North of Old Gunpowder Road	State	403 a	683 c						683
		305 c					7	otal Funds:	8,403

Description: Resurfacing of I-95 from I-495 to north of Old Gunpowder Road.

ПР ID: 6437 Agency ID: PG6981	Title: I-95/I-495 Suitla	nd Road Bridges Rep	lacement		Coi	mplete: 2020	Total Cost:	\$35,621
Facility: 1 95 /I 495 at Suitland Road From:	NHPP	1,330 a						
To:	State	390 a	10,635 c	12,899 c	10,240 c	102 c		33,876
		25 c					Total Fund	s: 33,876

Description: Replacement of I-95/I-495 Suitland Road Bridges 1616205 and 1616206. The existing bridges are structurally deficient and functionally obsolete.

TIP ID: 6438 Agency ID: PG6982	Title: I-95/I-495 Suitla	nd Parkway Bridges R	eplacement		Complete: 2	119 Total Cost:	\$31,176
Facility: 95 /l 495 at Suitland Parkway From:	State	90 a	1,086 a	15,300 c	14,700 c		31,086
To:						Total Fu	nds: 31,086

Description: Replacement of I-95/I-495 Suitland Parkway Bridges 1616005 and 1616006. The existing bridges are structurally deficient and functionally obsolete.

ΓΙΡ ID: 6439 Agency ID: FR5361	Title: MD 140 Flat R	un Bridge Replacement			Comple	te: 2018 Total Cost:	\$5,784
Facility: MD 140 at Flat Run	State	279 a	80 b	79 b	42 c		845
From: To:		112 b	298 c	346 c			
10.		5 c					
	STP	937 a	1,569 c	1,817 c	220 c		3,606
						Total Funds	4,451

Description: Replacement of MD 140 Flat Run Bridge 10062. The existing bridge is structurally deficient.



949

949

FY 2017 - 202

	Source	Previous Funding	FY 2017	FY 2018	FY 2019	FY 2020	FY 2021	FY 2022	Source Total
ПР ID: 6444 Agency ID: м00691	Title: I-270 Innovative Congesti			2010		Complete: 2			0,000
Facility: 270 From: 495	State	1,500 a	1,500 a 5,949 c	18,462 c	26,513 c	26,546 c	19,530 c		98,500
To: 170							7	Total Funds:	00 500

Description: Pilot implementation of active traffic management (ATM) and innovative congestion mitigation (ICM) tools to reduce congestion on I-270, including the east and west spurs (31.5 miles).

TIP ID: 6481 Agency ID: FR1301	Title: US 15 Catoctin	Mountain Highway B	ridge Replac	ement	Complete: 2017 Total Cost:	\$6,411
Facility: US 15 at MD 26	BR	454 a				
From: To:	State	174 a	4,135 c	1,023 c		5,158
		625 c			Total Fund	s· 5 150

Description: Replacement of US Cactoctin Mountain Highway bridge 1019701 over MD 26. The existing bridge is structurally deficient.

TIP ID: 6482 Agency ID: FR6471	Title: MD 75 Green Va	alley Road Bridge Repla	acement	Complete: 2017 Total Cost: \$2,	848
Facility: MD 75 at Haines Branch From:	BR	391 a			
To:	State	118 a 93 b	114 c		114
		2,132 c			
				Total Funds:	111

Description: Replacement of MD 75 Green Valley Road Bridge 10172 over Haines Branch.

ΓΙΡ ID: 6	483 Agency ID: FRNEW3	Title: MD 85 Buckeystown Pike				C	omplete: 20	21 Total C	ost: \$1 (06,951
	MD 85 Buckeystown Pike	HPP	1,826 a	351 a						351
	Crestwood Boulevard /Shockley Drive Spectrum Drive	Local	1,478 a							
		State	2,318 a 3,569 b	99 a 3,334 b	2,900 b 11,877 c	1,684 b 21,127 c	1,332 b 23,483 c	31,573 c		97,409
								T	otal Funds:	97,760

Description: Widen to a multilane divided highway from Crestwood Boulevard /Shockley Drive to Spectrum Drive, including MD 85 interchange reconstruction at I-270 and I-270 dual bridges replacement.

FY 2017 - 202

	Source	Previous Funding	FY 2017	FY 2018	FY 2019	FY 2020	FY 2021	FY 2022	Source Total
ПР ID: 6486 Agency ID: FR5591	Title: MD 355 Urbana F	Pike Bridge Replace	ement			Complete: 2	2021 Total C	Cost:	\$9,187
Facility: MD 355 over CSXT Railroad From:	BR	1,223 a	536 a						536
To:	State	401 a	192 a	152 b	152	b 152 b	114 b		7,322
		13 b	152 b	2,413 c	2,413	c 843 c			
			739 c						
	·						7	otal Funds:	7.858

Description: Replacement of MD 355 Urbana Pike Bridge 10084 over CSXT railroad. The existing bridge is structurally deficient.

₫Ō

ПР ID: 6487 Agency ID: PG0461	Title: MD 381 Brandy	wine Road Bridge Rep	lacement		Complete: 2018 Total Cost:	\$3,176
Facility: MD 381 at Timothy Branch From:	State	598 a	495 а 500 с	83 a 1,500 c		2,578
То:	_				Total Fund	s: 2,578

Description: Replacement of MD 381 Brandwine Road Bridge 1630500 over Timothy Branch.

₫Ō

TIP ID: 6488 Agency ID: FR3501	Title: US 40 AL Urban	Reconstruction			Complete	: 2019 Total Cost:	\$17,799
Facility: US 40 Main Street AL From: Ivy Hill Road To: Middletown Parkway	NHPP		2,162 c	4,533 c	2,211 c		8,906
	State	1,134 a 89 b 3 c	64 b 807 c	64 b 2,939 c	112 b 1,480 c		5,466
	STP	2,201 a					
						Total Fur	nds: 14,372

Description: Reconstruction of US 40 AL from ly Hill Drive to Middletown Parkway.

₫\b

TIP ID: 6489 Agency ID: FR6781	Title: MD 180, Jeffers	son Pike - Urban Recor	nstruction		Co	mplete: 20	19 Total Cost:	\$28,295
Facility: MD 180 Jefferson Pike	State	350 a	1,120 a	825 a	3,456 c	9,671 c	12,873 c	27,945
From: N. of I-70							Total Fu	nds: 27,945

Description: Urban reconstruction for MD 180, Jefferson Pike from 600 feet north of I-70 to Structure No. 10140

4

To: Structure No. 10140

FY 2017 - 202

		Source	Previous Funding	FY 2017	FY 2018	FY 2019	FY 2020	FY 2021	FY 2022	Source Total
ПР ID: 6507 А	gency ID: MO1741	Title: Complete Streets Near M	etro Station	S. Stonest	reet Ave		Complete:	Total C	Cost:	
Facility: From:		Local	39 с	39 c						39
To:		TCSP	156 с	184 c						184
								7	otal Funds:	223

Description: Implement a road diet on S. Stonestreet Avenue near the Rockville metro station to provide space for a sidewalk and bike lanes.

TIP ID: 6508 Agency ID: MO1751	Title: Complete Streets No	ear Metro Station Twinbrook Station	Complete:	Total Cost:	
Facility:	Local	122 c			122
From: To:	TCSP	488 c			488
				Total Funds:	610

Description: Improve pedestrian crossing locations on public roadways near the Twinbrook metro station

ΠΡ ID: 6514 Agency ID: PG9792	Title: I-595/US 50 Resi	urfacing (Westbound)			Complete	2019 Total Cost:	\$11,554
Facility: 595 From: Lottsford Vista Road	State	17 a 841 c	7,515 c	2,737 c			10,252
To: Anne Arundel County Line	STP	298 a	65 a	65 a	16 a		146
						Total Fun	ds: 10,398

Description: Resurfacing of westbound I-595/US 50 from Lottsford Vista Road to the Anne Arundel County line.

ПР ID: 6517 Agency ID: CH2061	Title: MD 234 Gilbert	Swamp Run Bridge Ro	eplacement		Complete: 2018 Total Cost:	\$5,044
Facility: MD 234 at Gilbert Swamp Run From:	BR	475 a	347 a			347
To:	State	139 a	87 a	3,100 с		4,087
			900 c			
	-				Total Fun	ds. 4.424

Description: Replacement of MD 234 Bridge#08047 over Gilbert Swamp Run. The existing bridge is structurally deficient.

FY 2017 - 202

	Source	Previous Funding	FY 2017	FY 2018	FY 2019	FY 2020	FY 2021	FY 2022	Source Total
ПР ID: 6518 Agency ID: FR1321	Title: MD 355 Urbana Pil	ke Bridge Replace	ment			Complete: 2	2018 Total (Cost:	8,789
Facility: MD 355 at Bennett Creek From:	BR	606 a							
To:	State/Local	183 a	2,080 c	5,920 c	;				8,000
							7	Total Funds:	8,000

Description: Replacement of MD 355 Urbana Pike bridge 1008600 over Bennett Creek. The existing bridge is structurally deficient.

TIP ID: 6521 Agency ID: PG1272	Title: I-95/I-495 at MD	214 Bridges Replacen	nent		Co	omplete: 2020	Total Cost:	\$36,863
Facility: I 95 I-95/I-495 at MD 214 From:	NHPP		274 с	274 c	9,334 с			9,882
To:	State	168 a	694 a 71 c	314 a 71 c	2,334 c	2,333 c		5,817
			71 0	71 0			Total Fund	ds: 15,699

Description: Replacement of I-95/I-495 bridges 1615305 and 1615306 over MD 214. The existing bridges are structurally deficient and functionally obsolete.

ΠΡ ID: 6522 Agency ID: PG1272	Title: I-95/I-495 at MD 2	214 Bridges Replacen	nent	Co	\$36,863			
Facility: 95 -95/ -495 at MD 214 From:	NHPP		274 c	274 c	9,334 с	9,333 с	9,330 c	28,545
To:	State	168 a	694 a	314 a	2,334 с	2,333 c	2,333 c	8,150
			71 c	71 c			Total Fun	ıds: 36,695

Description: Replacement of I-95/I-495 bridges 1615305 and 1615306 over MD 214. The existing bridges are structurally deficient and functionally obsolete.

ΓΙΡ ID: 6529 Agency ID: PG1061	Title: MD 212 A Urba	n Reconstruction			Co	mplete: 202	o Total Cost:	\$13,000
Facility: MD From: Pine Street To: US 1	State	48 a 1,174 b	127 a 601 b 311 c	189 b 546 c	90 b 1,332 c	39 b 709 c	35 b 226 c	4,205
	STP	2,677 a	877 a 1,103 c	1,939 c	4,723 c	2,514 c	802 c	11,958
							Total Fund	s: 16,163

Description: Reconstruction of MD 212A from Pine Street to US 1

FY 2017 - 202

	Source	Previous Funding	FY 2017	FY 2018	FY 2019	FY 2020	FY 2021	FY 2022	Source Total
TIP ID: 6532 Agency ID:	Title: MD 355 Frederic	k Road Bridge Relp				Complete: 2	-	<u> </u>	\$5,215
Facility: MD 355 at Little Bennett Creek	BR	313 a							
From: To:	State	227 a	450 a	225 a	ı				4,675
			1,420 c	2,580 c	:				
	<u>-</u>						7	Total Funds:	4.675

Description: Replacement of MD 355 Bridge 15053 over Little Bennett Creek

			, Carroll Avenue at Sligo Cı	reek and Sligo	Creek Parkwa	ay Bri Co	mplete: 2019	Total Cost:	\$12,254
	D 195 at Sligo Creek and Sligo Creek Parkw	BR	893 a	8 a					8
From: To:		State	243 a	2 a	42 b	42 b	18 b		1,933
			118 b	42 b	768 c	15 c			
			476 c	1,004 c					
		STP	1,882 c	3,831 c	2,870 c				6,701
								Total Fun	ds: 8,642

Description: Replace Bridge 15033 over Sligo Creek and Sligo Creek Parkway.

DRAFT 10/7/2016

SUBURBAN MARYLAND TRANSPORTATION IMPROVEMENT PROGRAM CAPITAL COSTS (in \$1,000)

FY 2017 - 2022

Source	Fed/St/Loc	Previous	FY	FY	FY	FY	FY	FY	Source
		Funding	2017	2018	2019	2020	2021	2022	Total

MDOT/Maryland Transit Administration

TIP ID: 2594	Agency ID: Part of 0217	Title: Small Urban	tle: Small Urban Transit Systems - Operating Assistance					Complete: Total Cost:			
Facility:		Sect. 5307	50/25/25	8,652 e	8,652 e	51,912					
From:								т.	otal Funds:	F4 040	
To:								10	nai runas:	51,912	

Description: Operating assistance to small urban transit systems in Charles and Frederick Counties

TIP ID: 2602	Agency ID: Part of 0218	Title: Rural Trans	it - Capital Ass	sistance	Cor	mplete:	Total Cost:				
Facility:		Sect. 5311	80/10/10	267 e	70 e	70 e	70 e	70 e	70 e	70 e	420
From:									T-4	-1 F1-	400
To:									I Ota	al Funds:	420

Description: Capital assistance for rural transit service in Frederick County

TIP ID: 2713	Agency ID: 0892/0893	Title: Large Urban	Systems - Capital		Co	mplete:	Total C	Cost:		
Facility:		Sect. 5307	80/20/0	2,820 e	2,500 e	15,320				
From:				·		·				45.000
To:								1	otal Funds:	15,320

Description: Capital assistance for large urban transit service in Prince George's and Montgomery Counties.

TIP ID: 2795 Agency ID:	Title: Purple Line					(Complete: 2	022 Total (Cost: \$2,4	10,000
Facility: Purple Line	P3	0/0/0		17,330 c	17,330 c	17,330 c	17,330 c	17,330 c	17,330 c	103,980
From: Bethesda To: New Carrolton	Sect. 5307	80/20/0		13,750 c	12,500 c	12,500 c	6,250 c	6,250 c	6,250 c	57,500
To. New Garrollon	Sect. 5309-NS	80/20/0	3,000 a	395,000 c	145,000 c	145,000 c	145,000 c	145,000 c	145,000 c	1,120,000
	State	0/100/0	8,750 c	73,287 c	26,903 c	26,903 c	26,903 c	26,903 c	26,903 c	207,802
	TIFIA	100/0/0		890,000 c						890,000

Total Funds: 2,379,282

Description: Construction of a 16 mile transitway that would operate between Bethesda and Silver Spring in Montgomery County and extend into Prince Georges County to connect with the Metrorail system at College Park and New Carrolton. The Bethesda to Silver Spring portion would include a parallel hiker/biker trail. The project would provide direct connections to both branches of the Metrorail Red Line, Green Line and Orange Line. The Purple Line would also link to all three MARC lines, AMTRAK and regional/local bus services. The project would include 21 stations. Ridership for 2040 is estimated at approximately 74,000 daily boardings. A TIFIA loan of \$890 million was obligated in 2016 and utilized by the P3 concessionaire from 2016-2022.

FY 2017 - 2022

						•					
		Source	Fed/St/Loc	Previous	FY	FY	FY	FY	FY	FY	Source
				Funding	2017	2018	2019	2020	2021	2022	Total
TIP ID: 2853	Agency ID: Part of 0218	Title: Rural Trans	it - Operating A	ssistance			С	omplete:	Total C	ost:	
Facility:		Sect. 5311	50/25/25		1,374 e	1,374 e	1,374 e	1,374 e	1,374 e	1,374 e	8,244
From:		-			•	•		•	· · · · · · · · · · · · · · · · · · ·	- tal F	0.044
To:									10	otal Funds:	8,244

Description: Operating assistance for rural service in Charles, Frederick, Montgomery, and Prince George's counties

TIP ID: 3012	Agency ID: Part of 0217	Title: Small Urbar	Systems - Ca	Co	omplete:	Total Cost:					
Facility:		Sect. 5307	80/10/10	1,049 e	3,272 e	3,272 e	3,272 e	3,272 e	3,272 e	3,272 e	19,632
From:		_									
To:		Sect. 5339	80/10/10								
									To	otal Funds:	19,632

Description: Capital Assistance for Small Urban Transit services in Charles and Frederick counties.

TIP ID: 3760	Agency ID:	Title: Ridesharing	g - Statewide P	Complete: Total Cost:							
Facility:		CMAQ	100/0/0	495 e	873 e	873 e	873 e	873 e	873 e	873 e	5,238
From: To:									Tot	tal Funds:	5,238

Description: To promote and encourage the establishment of carpools and vanpools. The ridesharing project covers the activities of the ridesharing unit of the Statewide Transportation Program with coordinators in Frederick, Prince George's, Montgomery Counties, and the Tri-County Council of Southern Maryland.

TIP ID: 6147	Agency ID:	Title: Large Urba	Complete: Total Cost:			ost:				
Facility:		Sect. 5307	80/20/0	11,110 e	5,555 e	38,885				
From:								T	otal Funds:	38,885
To:								70	Jiai Fullus.	30,000

Description: Large Urban Operating Preventative Maintenance for Montgomery County.

TIP ID: 6400	Agency ID:	Title: MARC Improvements			C	omplete:	Total C	ost:	
Facility:		Sect. 5307 80/20/0		204 e	603 e	2,966 e	7,653 e	5,000 e	16,426
From: To:		Sect. 5337-SGR 80/20/0	24,093 e	680 e	12,295 e	12,900 e	750 e	8,100 e	58,818
							To	otal Funds:	75,244

Description: This is an ongoing improvement program of the MARC Camden, Brunswick, and Penn Lines to ensure safety and quality of service. This program is implemented through CSX and Amtrak construction agreements. CSX efforts include projects such as interlocking replacements and other track improvements. Amtrak efforts include projects such as passenger upgrades at Washington Union Station, interlocking work, and other track improvements.

FY 2	2017 -	2022
------	--------	------

		Source	Fed/St/Loc	Previous Funding	FY 2017	FY 2018	FY 2019	FY 2020	FY 2021	FY 2022	Source Total
TIP ID: 6401	Agency ID:	Title: MARC Rolling	Stock Overh	auls and R	eplacements		С	omplete:	Total C	ost:	
Facility:		Sect. 5307	80/20/0		0 e	0 e	0 e	4,024 e	188 e	0 e	4,212
To:		Sect. 5337-SGR	80/20/0		28,682 e	23,373 e	2,484 e	3,505 e	0 e	3,900 e	61,944

Total Funds: 66,156

Description: This is an ongoing project for the overhaul and replacement of MARC rolling stock. Overhaul of MARC coaches and locomotives are performed in accordance with "10-year Minor" and "20-year Midlife" schedules, and/or the manufacturer's schedule. Upgrade MARC vehicles with federally-mandated Positive Train Control safety features. The project also includes funding for multi-level coaches that will be used to replace coaches that have reached the end of their useful life and provide additional capacity for the MARC system.

TIP ID: 6440	Agency ID:	Title: Seniors and	Individuals with Dis	Cor	nplete:	Total Cos				
Facility:		Sect. 5310	50/50/0	148 e	0 e	148 e	0 e	148 e	0 e	444
From: To:		Sect. 5310.	80/20/0	501 e	0 e	501 e	0 e	501 e	0 e	1,503
								Tota	al Funds:	1,947

Description: Will enhance mobility for seniors and persons with disabilities by providing funds for programs to serve the special needs of transit-dependent populations beyond traditional public transportation services and ADA complementary paratransit services.

FY 2017 - 2022

Total Funds:

5.099

Source	Fed/St/Loc	Previous	FY	FY	FY	FY	FY	FY	Source
		Funding	2017	2018	2019	2020	2021	2022	Total

Frederick County

TIP ID: 3173 Agency ID: F3	Title: Study, Desi	gn, ROW, Con	struction, Inspection & Training	Complete: 2020 Total Cost:	\$9,090
Facility: Various Bridges	BR	35/0/65		450 c	450
From: To:	BR 1	37/0/63			
	BR 2	94/0/6	2,447 c		2,447
	Local	0/0/100	348 (c 1,854 c	2,202
	NHCBP	80/0/20	2,478 с		

Description: Rehabilitate, construct (replace) & inspect bridges or culverts at the following locations: Blacks Mill Rd; Lewistown Rd; Ball Road; Gas House Pike; Pete Wiles Rd.; Bretheren Church Rd; Hessong Bridge Rd; Reels Mill Rd; Dixon Rd; Hoovers Mill Rd; Hornets Nest Rd; deck replacements on Old Frederick Rd & Thurston Rds.; and covered bridge preservation projects Work may include bridge inspection training.

TIP ID: 5494 Agency ID: Title: Study, Design, ROW, & Construction Complete: 2020 Total Cost: \$26.688 Facility: Various Roads 0/0/100 1.608 c 5.716 c 2.508 c 12.795 c 22.627 Local From: Various Roads Total Funds: 22,627 To:

Description: Upgrade and improvements to Boyers Mill Road; Gas House Pike; Ijamsville Road; Old National Pike; Opossumtown Pike; Reels Mill Road; Reichs Ford Road; Yeagertown Rd; English Muffin Way & Shockley Drive/Spectrum Drive. Portions of Boyers Mill Road, and all of Ijamsville Road, & Old National Pike, will include bicycle accommodations.

TIP ID: 5495 Agency ID: F3	Title: Planning, D	esign & Constructio	on	Complete: 2018 Total Cost:	\$2,854
Facility: Varous Trails From:	Local	0/0/100	189 e		189
To:	State/Local	0/40/60	1,238 e		1,238
				Total Funds	. 1.427

Description: Various Trails including the Ballenger Creek Corridor

FY 2017 - 2022

Source	Fed/St/Loc	Previous	FY	FY	FY	FY	FY	FY	Source
		Funding	2017	2018	2019	2020	2021	2022	Total

Montgomery County

TIP ID: 3049 Agency ID: P501107	Title: Goshen I	Road South				С	omplete:	Total Cost:	\$128,630
Facility: Goshen Road South	Local	0/0/100	3,695 a	127 a	126 a	2,579 a	2,290 a		57,900
From: South of Girard Street				5,016 b	619 b	6,429 b	28,158 c		
To: 1000 feet north of Warfield Road						8,520 e	4,036 e		

Total Funds: 57,900

Description: This project provides for the design of roadway improvements along Goshen Road from south of Girard Street to 1000 feet North of Warfield Road, a distance of approximately 3.5 miles. The improvements will widen Goshen Road from the existing 2-lane open section road to a 4-lane divided, closed section roadway using 12-foot inside lanes, 11-foot outside lanes, 18-foot median, and 5-foot on-road bike lanes. A 5-foot concrete sidewalk and an 8-foot bituminous hiker/biker path along the east and west side of the road, respectively, are also proposed along with storm drain improvements, street lighting and landscaping. The project also entails construction of approximately 6,000 linear feet of retaining wall. The project is needed to reduce existing and future congestion, improve vehicular and pedestrian safety. It will improve roadway network efficiency, provide for alternate modes of transportation, and will significantly improve pedestrian safety by constructing a sidewalk and a hiker/biker path. A pedestrian impact analysis has been completed for this project. Construction completion is scheduled for FY 22, and funded in the CIP in the "Beyond 6 Years" period.

TIP ID: 3062 Agency ID: P501119	Title: Snouffer	School Road Nor	rth		Complete:	Total Cost:	\$13,482
Facility: Snouffer School Road	Local	0/0/100	900 a	300 a			3,300
From: MD Woodfield Road			105 b	3.000 c			-,
To: Centerway Road				-,,,,,,,		Total Funds	: 3.300

Description: This project provides for the design, land acquisition and construction of 1,300 linear feet of roadway widening and resurfacing along Snouffer School Road between Centerway Road and Fessenden Lane and a new traffic signal at Alliston Hollow Way, as well as providing for grading for two northern lanes and resurfacing two southern lanes from Fessenden Lane to Alliston Hollow Way. The closed-section roadway typical section consists of two through lanes southbound and one through lane northbound separated by a raised median, an 8-foot shared use path on the northern side, and a 5-foot sidewalk on the southern side within a 100 foot right-of-way. The sidewalk and shared use path will extend 2,500 linear feet from Centerway Road to Alliston Hollow Way. The project will include a bridge for the northbound traffic lanes and replacement of the existing bridge for the southbound traffic lane over Cabin Branch, street lights, storm drainage, stormwater management, and landscaping and utility relocations. This project is needed to meet the existing and future traffic and pedestrian demands in the area. It will improve traffic flow by providing additional traffic lanes and encourage alternative means of mobility through proposed bicycle and pedestrian facilities. A pedestrian impact analysis has been completed for this project.

TIP ID: 3063 Agency ID: P507658	Title: Bus Stop	Improvement Pr	ogram			Complete:	Total Cost:	\$6,387
Facility: Bus Stop Improvement Program	Local	0/0/100	352 a	151 a	155 a			1,324
From:			345 b	345 b	357 b			
То:			556 c	155 c	161 c			
							Total Funds:	1 32/

Description: This project provides for the installation and improvement of capital amenities at bus stops in Montgomery County to make them safer, more accessible, and attractive to users and to improve pedestrian safety for County transit passengers. These enhancements can include items such as sidewalk connections, improved pedestrian access, pedestrian refuge islands and other crossing safety measures, area lighting, and paved passenger standing areas. In prior years, this project included funding for the installation and replacement of bus shelters and benches along Ride-On and County Metrobus routes; benches and shelters are now in the operating budget.

FY	1 2	Λ4	7		2	n	22	
T	Z	υı	•	-	_	u	~	_

Source	e Fed/St/Loc	Previous Funding	FY 2017	FY 2018	FY 2019	FY 2020	FY 2021	FY 2022	Source Total
TIP ID: 3065 Agency ID: P509399 Title: Adva	nced Transportation M	Managemer	t System		С	omplete:	Total (Cost: \$	59,233
Facility: Advanced Transportation Management Syst Local	0/0/100	354 a	177 a	177 a	177 a	177 a			8,032
From:		3,662 e	1,831 e	1,831 e	1,831 e	1,831 e			
To:									

Total Funds: 8,032

Description: This project provides for Advanced Transportation Management Systems (ATMS) in the County. The ATMS deploys the infrastructure to conduct real-time management and operations of the County's transportation system. Twenty-two National Intelligent Transportation Architecture market packages hav been identified for deployment of the ATMS. Each of these market packages is considered a subsystem of the ATMS program and may include several elements. These subsystems are identified in the ATMS Streategic Deployment Plan, dated February 2001, and revised July 2011. One aspect of this project will focus on improving pedestrian walkability by creating a safer walking environment, utilizing selected technologies and ensuring ADA compliance.

TIP ID: 3066 Agency ID: P507596	Title: Annual Bike	eway Program				Co	mplete:	Total Cost:	\$4,897
Facility: Annual Bikeway Program	Local	0/0/100	140 a	169 a	11 a	11 a	11 a		2,120
From:			10 b	11 b	169 b	169 b	169 b		
То:			350 с	350 c	350 c	350 c	350 c		
	State	0/100/0							
	State/Local	0/50/50	140 a						
			10 b						
			350 c						

Total Funds: 2.120

Description: This program provides funds to plan, design and construct bikeways, trails, and directional route signs throughout Montgomery County. The purpose of the program is to develop the bikeway network specified by master plans, and those requested by the community to provide access to commuter rail, mass transit, major employment centers, recreational and educational facilities, and other major attractions. Bikeway types include shared-use paths, designated lanes, and signed shared routes along existing roads. there is a continuing and increasing need to develop a viable and effective bikeway and trail network throughout the County to increase bicyclist safety and mobility, provide an alternative to the use of automobiles, reduce traffic congestion, reduce air pollution, conserve energy, enhance quality of life, provide recreational opportunities, and encourage healthy life styles.

TIP ID: 3067 Agency ID: P506747	Title: Sidewalk	Program - Mino	r Projects			Co	omplete:	Total Cost:	\$20,238
Facility: Sidewalk Program - Minor Projects	Local	0/0/100	942 a	520 a	520 a	520 a	520 a		9,656
From:			12 b	6 b	6 b	6 b	6 b		
To:			3,698 с	1,874 c	1,874 c	1,874 c	1,874 c		
			28 e	14 e	14 e	14 e	14 e		

Total Funds: 9,656

Description: This pedestrian access improvement program provides sidewalks on County-owned roads and some State-maintained roadways. Some funds from this project will go to support the Renew Montgomery program. The Montgomery County Department of Transportation maintains an official list of all outstanding sidewalk requests. Future projects are evaluated and selected from this list, which is continually updated with new requests. In addition, projects identified by the Citizens' Advisory Boards are placed on this list. One aspect of this project will focus on improving pedestrian walkability by creating a safer walking environment, utilizing selected engineering technologies and ensuring Americans with Disabilities Act (ADA) compliance. In addition to connecting existing sidewalks, these projects increase pedestrian safety and facilitate walking to: Metrorail stations, bus stops, shopping and medical centers, employment, recreational, and school sites. The average rate of requests for sidewalks has been 80 to 100 per year over the last two years. This program also complements and augments the bikeways that are included in road projects.

FY 2017 - 2022

	Source	Fed/St/Loc	Previous	FY	FY	FY	FY	FY	FY	Source
			Funding	2017	2018	2019	2020	2021	2022	Total
TIP ID: 3068 Agency ID: P509325	Title: ADA Com	pliance Transpor	tation Acce	SS		С	omplete:	Total (Cost:	\$12,068
Facility: ADA Compliance Transportation Access	Local	0/0/100	1,242 c	283 a	283 a	283 a	283 a			6,100
From:			28 e	1,214 c	1,214 c	1,214 c	1,214 c			
To:				28 e	28 e	28 e	28 e			

Total Funds: 6,100

Description: This project provides both curb ramps for sidewalks and new transportation accessibility construction in compliance with the Americans with Disabilities Act (ADA). This improvement program provides for planning, design and reconstruction of existing infrastructure Countywide to enable obstruction-free access to public facilities, public transportation, Central Business Districts (CBDs), health facilities, shopping centers, and recreation. Curb ramp installation at intersections along residential roads will be constructed based on population density. Funds are provide for the removal of barriers to wheelchair users such as signs, poles, and fences, and for intersection improvements, such as the reconstruction of median breaks and new curb ramps, crosswalks and, sidewalk connectors to bus stops. Curb ramps are needed to enable mobility for physically-impaired citizens; for the on-call transit program, "Accessible Ride On" and for County-owned and leased facilities. A portion of this project will support the Renew Montgomery Program. One aspect of this project will focus on improving pedestrian walkability by creating a safer walking environment, utilizing selected engineering technologies, and ensuring ADA compliance.

TIP ID: 3072 Agency ID: P500821	Title: Ride On Bu	s Fleet				С	omplete:	Total Cost:	\$190,352
Facility: RIde On Bus Fleet	Local	0/0/100	20,255 e	6,873 e	15,247 e	19,591 e	15,260 e		56,971
From: Countywide To:	Sect. 5307	100/0/0	3,200 e	1,600 e	1,600 e	1,600 e	1,600 e		6,400
	Sect. 5308	100/0/0	3,066 е						
	State	0/100/0	800 e	400 e	400 e	400 e	400 e		1,600
	·								

Total Funds: 64,971

Description: This project provides for the purchase of replacement buses in the Ride On fleet in accordance with the Division of Transit Services' bus replacement plan. The FY 15-20 plan calls for the following:

FY 15: 26 full-size buses & 1 small diesel

FY 16: 25 full-size buses FY 17: 15 full-size buses FY 18: 28 full-size buses

FY 19: 9 full-size buses & 31 small diesel buses

FY 20: 32 full-size buses

	Source	Fed/St/Loc	Previous Funding	FY 2017	FY 2018	FY 2019	FY 2020	FY 2021	FY 2022	Source Total
TIP ID: 3125 Agency ID: P509975	Title: Silver Sprin	g Green Trail					Complete:	Total (Cost:	\$4,279
Facility: Silver Spring Green Trail	Local	0/0/100			1,259 c					1,259
From: Fenton Street To: Sligo Creek Hiker-Biker Trail	State/Local	0/40/60		1,221 c						1,221
								_		

Total Funds: 2.480

Description: This project provides for an urban trail along the selected Purple Line alignment along Wayne Avenue in Silver Spring. A Memorandum of Understanding will be established between the County and the Maryland Transit Administration (MTA) to incorporate the design and construction of the trail as a part of the design and construction of the Purple Line. The pedestrian and bicycle use along this trail supplements the County transportation program. The funding provided for the trail includes the design, property acquisition, and construction of the trail through the Silver Spring CBD, along the northern side of Wayne Avenue from Fenton Street to the Sligo Creek Hiker-Biker Trail. This trail is part of a transportation corridor and is not a recreation area of State or local significance. The trail will include an 8-10 foot wide bituminous shared use path, lighting, and landscaping. The trail will provide access to the Silver Spring Transit Station, via the Metropolitan Branch Trail, and the future Capital Crescent Trail. A pedestrian impact analysis has been completed for this project. Will be design and built at part of Purple Line project. Final cost and cash flows will be determined based on final design and MOU agreement between MTA and County.

TIP ID: 3429 Agency ID: P500905	Title: Falls Roa	d East Side Hiker/Biker Path		С	omplete:	Total Cost:	\$24,830
Facility: Falls Road Bikeway	Local	0/0/100	119 a	489 a	1,165 e		3,395
From: River Road				1,622 b			
To: Dunster Road						Total Funds	: 3,395

Description: This project provides funds to develop final design plans and to acquire right-of-way, and construct approximately 4 miles of an 8-foot bituminous hiker/biker path along the east side of Falls Road from River Road to Dunster Road. The path will provide pedestrian and cyclist access to communities along the project corridor and will provide connection to existing pedestrian facilities to the north (Rockville), and to the south (Potomac).

The path is a missing link between existing bicycle facilities within the City of Rockville and the existing path along Falls Road south of River Road. The path provides much needed access to public transportation along Falls Road. The path will provide pedestrian access to the following destinations: bus stops along Falls Road, Bullis School, Ritchie Park Elementary School, Potomac Community Center, Potomac Library, Potomac Village Shopping Center, Potomac Promenade Shopping Center, Heritage Farm Park, Falls Road Golf Club, Falls Road Park, and a number of religious facilities along Falls Road.

TIP ID: 3498 Agency ID: P500500	Title: Burtonsv	ville Access Road		Co	mplete:	Total Cost:	\$6,890
Facility: Burtonsville Access Road	Local	0/0/100	335 a	145 a	70 a		2,412
From: MD Spencerville Road				1,077 b	785 b		
To: School Access Road in Burtonsville						Total Funds:	2,412

Description: This project provides for a new roadway between Spencerville Road (MD 198) and the School Access Road in Burtonsville. This roadway will consist of two 12' lanes, closed section, for a length of approximately 1,400 linear feet. The project also includes an eight-foot parking lane, curb and gutter, five-foot sidewalks, landscaping and street lighting. The new road will serve as a local access road north of and parallel to MD 198 and the entrance to Burtonsville Shopping Center on the east side of US 29. This new road will provide an important alternative access for existing businesses on the north side of MD 198 and to the Burtonsville Elementary School. The project will create a more unified and pedestrian-friendly downtown Burtonsville and improve circulation in this area.

FY	2017	- 2022
----	------	--------

	Source	Fed/St/Loc	Previous Funding	FY 2017	FY 2018	FY 2019	FY 2020	FY 2021	FY 2022	Source Total
TIP ID: 3642 Agency ID: P500333	Title: Pedestriar	Safety Program		2017	2016		omplete:	Total (\$19,512
Facility: Pedestrian Safety Program From: Countywide	Local	0/0/100	200 a 2,715 c	146 a 1,250 c	146 a 1,380 c	100 a 1,250 c	100 a 1,250 c			6,622
То:			500 e	250 e	250 e	250 e	250 e			

Total Funds: 6,622

Description: This project provides for the review and analysis of existing physical structures and traffic controls in order to make modifications aimed at improving safety and the walking environment for pedestrians. This project provides for the construction of physical structures and/or installation of traffic control devices which include, but are not limited to: new crosswalks; pedestrian refuge islands; sidewalks; bus pull-off areas; fencing to channel pedestrians to safer crossing locations; relocating, adding, or eliminating bus stops; accessible pedestrian signals (countdown) or warning beacons; improving signage,etc. The improvements will be made in compliance with the requirements of the Americans with Disabilities Act (ADA). This project supports the construction of improvements at and around schools identified in the Safe Routes to School program. The project also includes performing pedestrian safety audits at High Incidence Areas, and implementing identified physical improvements, education, and outreach.

TIP ID: 3648 Agency ID: P500704	Title: Traffic S	ignal System Modernization			C	omplete:	Total Cost:	\$40,849
Facility: Traffic Signal System Modernization	Local	0/0/100	100 a	100 a	100 a	100 a		4,952
From:			1,138 e	1,138 e	1,138 e	1,138 e		
To:								
	State	0/100/0						

Total Funds: 4,952

Description: This project provides for the modernization of the county's aged traffic control system. Phase I consists of planning, requirements development, systems engineering, and testing. Phase II consists of acquisition of central system hardware and software, acquisition and implementation of control equipment and communications for intersections, as well as reconfiguration of the communications cable plant. Phase 1 is complete.

TIP ID: 3703 Agency ID: P500	717 Title: Montrose	Parkway East				С	omplete:	Total Cost:	\$119,890
Facility: Montrose Parkway East	Local	0/0/100	320 a	880 b	134 b	2,436 a	4,000 a		42,441
From: Eastern Limit of MD 355/M	ontrose Interchan		5,324 b		866 e	15,695 c	12,256 c		
To: Veirs Mill Road/Parkland R	oad Intersection					6,174 e	·		

Total Funds: 42,441

Description: This project provides for a new four-lane divided parkway as recommended in the North Bethesda / Garrett Park and Aspen Hill Master Plans. The roadway will be a closed section with 11-foot wide lanes, a 10-foot wide bikepath on the north side and a 5-foot wide sidewalk on the south side. The project includes a 350-foot bridge over Rock Creek. The roadway limits are between the eastern limit of the MD 355/Montrose interchange on the west, and the intersection of Veirs Mill Road and Parklawn Drive on the east. The project includes a bridge over CSX, a grade-separated interchange at Parklawn Drive, and a tie-in to Veirs Mill Road. This project will relieve traffic congestion on roadways in the area through increased network capacity. The project also provides improved safety for motorists, pedestrians, and bicyclists, as well as a greenway.

To:

SUBURBAN MARYLAND TRANSPORTATION IMPROVEMENT PROGRAM CAPITAL COSTS (in \$1,000)

FY 2017 - 2022

	Source	Fed/St/Loc	Previous Funding	FY 2017	FY 2018	FY 2019	FY 2020	FY 2021	FY 2022	Source Total
TIP ID: 5560 Agency ID: P500929	Title: Bethesda	Metro South En	trance			(Complete:	Total (Cost: \$5	57,610
Facility: Bethesda Metro South Entrance	Local	0/0/100	7,200 a	12,624 c	12,262 c	10,162 c	6,437 c			41,485
From: Elm Street west of Wisconsin Avenue	-							7	otal Funds:	41.485

Description: This project provides access from Elm Street west of Wisconsin Avenue to the southern end of the Bethesda Metrorail Station. The Metrorail Red Line runs below Wisconsin Avenue through Bethesda more than 120 feet below the surface, considerably deeper than the Purple Line right-of-way. The Bethesda Metrorail Station has one entrance, near East West Highway. The station was built with accommodations for a future southern entrance.

The Bethesda light rail transit (LRT) station would have platforms located just west of Wisconsin Avenue on the Georgetown Branch ROW. This platform allows a direct connection between LRT and Metrorail, making transfers as convenient as possible. Six station elevators would be located in the Elm Street ROW, which would require narrowing the street and extending the sidewalk.

The station would include a new south entrance to the Metrorail Station, including a new mezzanine above the Metrorail platform, similar to the existing mezzanine at the present station's north end. The mezzanine would use the existing knock-out panel in the arch of the station and the passageway that was partially excavated when the station was built, in anticipation of the future construction of a south entrance. Specific dollar amounts and flows will be based on final design estimate and MOU between MTA and County.

TIP ID: 5724	Agency ID: P501209 Tit	le: MC	O 355 Multimodal Crossing	g Project			Complete:	Total Cost: \$	72,980
Facility: MD N	MD 355 Multimodal Crossing	DOD	100/0/0	5,819 a					
From: MD I	Medical Center Metrorail Station/NIH			17,780 c					
To: MD \	Walter Reed National Military Medical C	;		7,184 e					
		OEA	100/0/0		1,352 a	305 a			6,139
					264 c	2,603 c			
					1,410 e	205 e			
		State	e 0/100/0		4,806 c				4,806
								Total Funds:	10,945

Description: This project provides for right-of-way negotiations, utility relocations, and the design and construction of a multimodal grade separated connection between the Walter Reed National Military Medical Center (WRNMMC) and the Medical Center Metro Rail station. The project consists of two major elements: (1) a shallow pedestrian and bicycle underpass below Rockville Pike, MD 355, just south of the South Wood Road/South Drive intersection. Access to the underpass will be provided by elevators, escalators and stairs; and (2) a bank of three high speed elevators, on the eastern side of MD 355 that will provide a direct connection from the WRNMMC to the existing Metro station mezzanine, about 120 feet below the elevation of MD 355. Canopies will cover the stairs and escalators. The project also includes extension of the southbound MD 355 left turn lane in the existing median to provide additional queuing for vehicles turning to the WRNMMC hospital entrance at South Wood Road; expansion of the curb radius at the northwestern corner of MD 355 / South Drive to improve bus access to the Metrorail station; and stormwater management. The scope of the work is included in the National Environmental Policy Act (NEPA) document prepared earlier by the County Department of Transportation (DOT) and approved by the Federal Highway Administration. A pedestrian impact analysis has been completed for this project

FY 2017 - 2022

	Source	Fed/St/Loc	Previous Funding	FY 2017	FY 2018	FY 2019	FY 2020	FY 2021	FY 2022	Source Total
TIP ID: 5729 Agency ID: P500718	Title: MacArthu	r Boulevard Bike	way Improv	-	20.0		Complete:	Total		17,300
Facility: MacArthur Boulevard From: I Capital Beltway	Local	0/0/100	1,672 a			506 a				1,460
To: DC Line			4,723 c 260 e				200 b			
								-	F- 4-1 F1-	4 400

Total Funds: 1.460

Description: Phase I of project provides bikeway improvements along 13,800' of MacArthur Boulevard from I-495 to Oberlin Avenue. Phase II extends the bikeway from Oberlin Ave to the DC Line. Phase to be completed in FY 15. Design for Phase 2 will start in FY19 with construction to start in FY21 and FY 22. To encourage alternative modes of travel and enhance pedestrian safety, the pavement will be widened to provide 2-3 foot shoulders to accommodate the needs of on-road commuters and experienced bicyclists. The existing shared-use path will be upgraded to current standards to promote usage and enhance safety for all users. This project will also provide for spot improvements to MacArthur Boulevard to enhance safety for pedestrians, cyclists and motorists. This project will improve safety and accessibility for pedestrians and bicyclists of all experience levels and enhances connectivity with other bikeways in the vicinity. A pedestrian impact analysis had been completed for this project.

TIP ID: 5912 Agency ID: P509132	Title: Beach D	rive Bridge M-PK-	24001		Complete:	Total Cost:	
Facility: Beach Drive Bridge	BR	80/0/20	500 a	200 a			200
From: Over Silver Creek	-					Total Francis	000
To:						Total Funds:	200

Description: Replace bridge on Beach Drive over Silver Creek, and reconstruct Roadway Approaches

TIP ID: 5913 Agency ID: P509132	Title: Brink Ro	ad Bridge M-0064	001		Complete: 2019 Total Cost:
Facility: Brink Road Bridge M-0064001	BR	80/0/20	400 a	200 a	200
From: Over Great Seneca Creek					Total Funds: 200

Description: This project provides for the rehabilitation of the Brink Road Bridge, over Great Seneca Creek, as well as the reconstruction of the roadway approaches.

TIP ID: 5916 Agency ID: P509132	Title: Garrett F	Park Road Bridge I	M-PK-04001		Comple	te: Total Cost:	
Facility: Garrett Park Road Bridge M-PK-04001	BR	80/0/20	500 a	200 a			200
From: Over Rock Creek						To fall From de	
To:						Total Funds:	200

Description: This project provides for the rehabilitation of Garrett Park Road Bridge M-PK-04001 over Rock Creek, and the reconstruction of roadway approaches

TIP ID: 5919 Agency ID: P501522	Title: Piney N	leetinghouse Road Bridg	ge M-0021001	Complete:	Total Cost:	\$4,025
Facility: Piney Meetinghouse Road Bridg	ge M-002100 BR	70/0/30	258 a			1,996
From: Over Watts Branch			1,595 c			
То:			143 e			
					Total Funds:	1.996

Description: This project provides for the preliminary engineering for the rehabilitation or reconstruction of the bridge on Piney Meetinghouse Road over Watts Branch, and reconstruction roadway approaches.

FY 2017 - 2022

	Source	Fed/St/Loc	Previous Funding	FY 2017	FY 2018	FY 2019	FY 2020	FY 2021	FY 2022	Source Total
TIP ID: 5942 Agency ID: P501110	Title: Metropolit	an Branch Trail					Complete:	Total (Cost:	512,147
Facility: Metropolitan Branch Trail	Local	0/0/100	880 a	100 a	361 a					6,087
From: End of existing trail in Takoma Park			2,000 b	500 c	4,795 c					
To: Silver Spring Transit Center					331 e					
										

Total Funds: 6,087

Description: This project provides for completion of the preliminary engineering and final engineering necessary to obtain CSX and WMATA approvals for the 0.62-mile segment of this trail in Montgomery County between the end of the existing trail in Takoma Park, and the Silver Spring Transit Center. The trail will be designed to be 8 feet to 10 feet in width. This project also includes the land acquisition, site improvements, utility relocations and construction of the project from the Silver Spring Transit Center to the east side of Georgia Avenue, including a new or expanded pedestrian bridge over Georgia Avenue, as well as the segment along Fenton Street, from King Street to the north end of the existing trail. The design will also include a grade-separated crossing of Burlington Avenue, the narrowing of Selim Road, the trail segment on King Street, and the construction of new retaining walls and reconstruction of existing retaining walls. A pedestrian impact analysis has been completed for this project. This trail is to be part of a larger system of trails to enable non-motorized travel around the Washington Region. The trail is to be an off-road facility serving pedestrians, bicyclists, joggers and skaters and will be Americans with Disabilities Act (ADA) accessible.

TIP ID: 59	43 Agency ID: P500102	Title: Bethesda	CBD Streetscape		С	omplete:	Total Cost:	\$8,214
,	Bethesda CBD Streetscape	Local	0/0/100	400 a	497 a	490 a	262 a	7,301
From: E	Bethesda CBD				1,286 c	1,982 c	1,188 c	
To: E	Bethesda CBD						1,196 e	

Total Funds: 7.301

Description: This project provides for the design and construction of pedestrian improvements to complete unfinished streetscapes along approximately 5,425 feet of streets in the Bethesda CBD as identified in the Bethesda CBD Sector Plan. This includes:

Element 7

1,125 feet along Woodmont Avenue between Old Georgetown Road and Cheltenham Drive.

Flement 2

3,550 feet along Wisconsin Avenue between Cheltenham Drive and the northern end of the CBD.

Element 3

750 feet along East-West Highway between Waverly Street and Pearl Street.

This project is intended to fill in the gaps between private development projects that have been constructed or are approved in the CBD. Design elements include the replacement and widening, where possible, of sidewalks, new vehicular and pedestrian lighting, street trees, street furniture, roadway signs. The county will coordinate with the utility company for installation of aesthetic covering over existing utility poles within the project area. This project addresses streetscape improvements and does not assume the undergrounding of utilities.

	Source	Fed/St/Loc	Previous Funding	FY 2017	FY 2018	FY 2019	FY 2020	FY 2021	FY 2022	Source Total
TIP ID: 5971 Agency ID: P500313	Title: Bridge Pre	eservation Progra	am			С	omplete:	Total (Cost:	\$9,807
Facility: Bridge Preservation Program	Local	0/0/100	284 a	152 a	152 a	152 a	152 a			2,056
From: County-wide			4 b	2 b	2 b	2 b	2 b			
To: County-wide			720 c	360 c	360 c	360 c	360 c			

Total Funds: 2,056

Total Funds:

24,400

Description: This project includes actions or strategies that prevent, delay or reduce deterioration of bridges or bridge elements, restore the function of existing bridges, keep bridges in good condition and extend their useful lives. Preservation actions may be preventive or condition driven.

TIP ID: 5972 Agency ID: P509753	Title: Bridge Ren	ovation				Co	mplete:	Total Cost:	\$8,211
Facility: County-wide	Local	0/0/100	180 a	90 a	90 a	90 a	90 a		360
From: To:	State/Local	0/16/84	1,220 c	610 c	610 c	610 c	610 c		2,440
								Total Funds:	2,800

Description: This project provides for the renovation of County roadway and pedestrian bridges that have been identified as needing repair work beyond routine maintenance levels to assure continued safe functioning.

TIP ID: 5974 Agency ID: P508527	Title: Resurfaci	ng: Primary / A	rterial	Co	omplete:	Total Cost:	\$59,518		
Facility: County-wide	Local	0/0/100	2,400 a	915 a	915 a	915 a	915 a		24,400
From:			13,600 c	5.185 c	5,185 c	5.185 c	5,185 c		
To: County-wide				-,	-,	-,	-,		

Description: Montgomery County maintains approximately 966 lane miles of primary and arterial roadways. This project provides for the systematic milling, repair, and bituminous concrete resurfacing of selected primary and arterial roads and revitalization of others. This project provides for a systematic full-service, and coordinated revitalization of the primary and arterial road infrastructure to ensure viability of the primary transportation network, and enhance safety and ease of use for all users. One aspect of this project will focus on improving pedestrian mobility by creating a safer walking environment, utilizing selected engineering technologies, and ensuring compliance with the Americans with Disabilities Act (ADA).

TIP ID: 5975 Agency ID: P508182	Title: Sidewalk	& Curb Replace	ement	С	omplete:	Total Cost:	\$56,059		
Facility: Countywide	Local	0/0/100	2,115 a	1,005 a	1,005 a	1,005 a	1,005 a		26,800
From: To:			11,985 c	5,695 c	5,695 c	5,695 c	5,695 c		
								Total Funds	26,800

Description: This project provides for the removal and replacement of damaged or deteriorated sidewalks, curbs, and gutters in business districts and residential communities. MCDOT currently maintains about 1,034 miles of sidewalks and about 2,098 miles of curbs and gutters. This project includes: overlay of existing sidewalks with asphalt; base failure repair and new construction of curbs; and new sidewalks with handicapped ramps to fill in missing sections. A significant aspect of this project has been and will be to provide safe pedestrian access and ensure compliance with the Americans with Disabilities Act (ADA).

FY 2017 - 20

	Source	Fed/St/Loc	Previous	FY	FY	FY	FY	FY	FY	Source
			Funding	2017	2018	2019	2020	2021	2022	Total
TIP ID: 5976 Agency ID: P500534	Title: Transit Pa	rk and Ride Lot I	Renovations	3			Complete:	Total	Cost:	\$3,039
Facility: Transit Park and Ride Lot Renovations	Local	0/0/100	215 a	125 a	125 a					1,352
From:			765 c	718 c	384 c					
То:	-							7	Total Funds:	1,352

Description: This project provides repairs and renovations to parking lots at transit Park and Ride lots, transit centers, and MARC Rail lots to allow them to continue functioning as transit facilities and comply with the Americans with Disabilities Act (ADA) requirements. In FY 08 and FY 09, an evaluation and assessment of all park and ride facilities, including ADA accessibility and pedestrian safety, was completed to provide scope and detailed cost estimates for the restoration and upgrades. The County operates 10 transit park and ride lots in major transportation corridors. Several County park and ride lots have had major failures, resulting from the age and use of the facilities. Some of the lots were constructed more than 20 years ago. Pavement and the entrances were not constructed to support heavy bus traffic. Additionally, the County is responsible for the maintenance of eight MARC Park and Ride lot facilities. The same ADA and lot failure issues exist with these lots.

TIP ID: 5980 Agency ID: P507017	Title: Intersecti	ion & Spot Impro	vements	Co	omplete:	Total Cost:	\$10,117		
Facility: Intersection & Spot Improvements	Local	0/0/100	500 a	322 a	322 a	336 a	1,344 e		5,224
From: County-wide			20 b	10 b	10 b	10 b			
To: County-wide			1,380 c	700 c	772 c	798 c			
			400 e	200 e	200 e	200 e			

Total Funds: 5,224

Description: This project provides for the planning and reconstruction of various existing intersections in Montgomery County, and for an annual congestion study to identify locations where there is a need for congestion mitigation. The project includes the identification and implementation of corridor modifications and traffic calming treatments to enhance pedestrian safety. At these identified locations either construction begins immediately or detailed design plans are prepared and developed into future projects. A pedestrian impact analysis will be performed during design or is in progress.

TIP ID: 5981 Agency ID: P509523	Title: Neighborl	hood Traffic Calr	ning			Co	mplete:	Total Cost:	\$2,801
Facility: Neighborhood Traffic Calming	Local	0/0/100	148 a	74 a	74 a	74 a	74 a		1,240
From: Residential Neighborhoods County-wid	de		472 e	236 e	236 e	236 e	236 e		,
To:								Total Funds:	1.240

Description: This project provides for the planning, design, and construction of physical traffic control features in residential neighborhoods. Traffic calming features such as traffic circles and islands, curb extensions, speed humps, physical and painted lane narrowing devices, etc., are used to maintain and improve the safety and livability of residential neighborhoods by addressing issues of aggressive driving and excessive speeds and volumes.

	ght Enhancements	s - CBD / Town	n Center		Co	mplete:	Total Cost:	\$3,930
Facility: Streetlight Enhancements - CBD / Town Cen Local	0/0/100	100 a	50 a	50 a	50 a	50 a		1,000
From: CBDs and Town Centers		360 e	200 e	200 e	200 e	200 e		
To: ———							Total Funds:	1,000

Description: This project provides for the evaluation and enhancement of street lighting within and around the Central Business Districts (CBDs) and town centers where current lighting does not meet minimum Illuminating Engineering Society of North America (IESNA) standards. This project will fill in street lighting; standardize streetlight types; and replace sodium vapor lighting. This project is needed to provide visibility and safety improvements in areas where there is a high concentration of pedestrians, bicyclists, and vehicles.

DRAFT 10/7/2016

SUBURBAN MARYLAND TRANSPORTATION IMPROVEMENT PROGRAM CAPITAL COSTS (in \$1.000)

FY 2017 - 2022

	Source	Fed/St/Loc	Previous	FY	FY	FY	FY	FY	FY	Source			
			Funding	2017	2018	2019	2020	2021	2022	Total			
TIP ID: 5985 Agency ID: P501204	Title: White Flin	t District East - T	ransportation	on			Complete:	Total (Cost:	\$29,690			
Facility: White Flint District East	Local	0/0/100	2,050 a	460 a	400 a					7,800			
From:			3,000 с	3,300 c	3,300 c								
То:			100 e	340 e									
								7	otal Funds	: 7,800			

Description: This project provides for completion of preliminary engineering to 35% plans for three new roads and one bridge in the White Flint District East side area as follows:

PROJECT 1

Executive Blvd. Extended East (B-7): MD 355 (Rockville Pike) to New Private Street (Construct 1100' of 4-lane roadway)

PROJECT 2

Executive Blvd. Extended East (B-7): New Private Street to new Nebel Street Extended. (Construct 600' of 4-lane roadway)

PROJECT 3

Nebel Street (B-5): Nicholson Lane South to combined property (Construct 1,200' of 4-lane roadway)

PROJECT 4

Bridge across White Flint Metro Station on future MacGrath Boulevard between MD 355 and future Station Street. (Construct 80' long 3-lane bridge)

The vision for the White Flint District is for a more urban core with a walkable street grid, sidewalks, bikeways, trails, paths, public use space, parks and recreational facilities, mixed-use development, and enhanced streetscape to improve the areas for pedestrian circulation and transit oriented development around the Metro station.

FY 2017 - 2022

				O ,	/. _	σ (φ . ,σσ .	• /					
			Source	Fed/St/Loc	Previous	FY	FY	FY	FY	FY	FY	Source
					Funding	2017	2018	2019	2020	2021	2022	Total
TIP ID: 598	6 Agency ID: P5011	16 & P50 T	itle: White	Flint District West:	Transportat	ion & West W	orkaround	С	complete:	Total (Cost: \$	133,784
Facility: W	hite Flint District West: Tr	ransportation &	Local	0/0/100	3,400 a	2,057 a	2,313 a	2,944 a	2,570 a			59,515
From:					600 b	8,978 c	13,897 c	5,120 c	208 b			
To:						12,529 e	6,699 e	950 e	1,250 c			
										7	otal Funds	: 59.515

Description: This project provides for engineering, utility design, and land acquisition for one new road, one relocated road, improvements to three existing roads, and one new bikeway in the White Flint District area for Stage 1. The project also includes both design and future construction expenditures for the reconstruction of Rockville Pike and Hova Street, Various improvements to the roads will include new traffic lanes, shared-use paths, undergrounding of overhead utility lines where required, other utility relocations and streetscaping. The new White Flint West Workaround project (CIP #501506) continues funding for several western workaround road projects. The following projects are funded through FY14

for final design:

1.Main Street/Market Street (B-10) - Old Georgetown Road (MD 187) to Woodglen Drive - new two-lane 1,200 foot roadway.

2. Main Street/Market Street (LB-1) - Old Georgetown Road (MD 187) to Woodglen Drive - new 1.200 foot bikeway.

3. Executive Boulevard Extended (B-15) - Marinelli Road to Old Georgetown Road (MD 187) - 900 feet of relocated four-lane roadway.

4.Intersection of Hoya Street (formerly Old Old Georgetown Road) (M-4A), Old Georgetown Road, and Executive Boulevard, including the approaches to Old Georgetown Road.

The following projects are proposed for both design and construction in the FY19-20 and Beyond 6-Years periods:

5. Rockville Pike (MD 355) (M-6) - Flanders Avenue to Hubbard Drive - 6.300 feet of reconstructed 6-8 lane roadway.

6. Hova Street (M-4A) - Montrose Parkway to the intersection of Old Georgetown Road - 1.100 feet of reconstructed four-lane roadway.

This project also provides for analysis and studies necessary to implement the district. Design is underway on all road projects in the western workaround, with the exception of the Rockville Pike segment, and will conclude in FY15 (FY15 design is funded through White Flint West Workaround). Design of the Rockville Pike section will begin in FY19 and will conclude in FY21 in order to coordinate with the implementation of the Rapid Transit System (RTS) (CIP #501318). Some property acquisition may occur on this section in FY20. The current expenditure/funding schedule assumes that land needed for road construction will be dedicated by the developers.

TIP ID: 5987	Agency ID: P501202 Ti	tle: White F	lint Traffic Analysis		Cor	nplete:	Total Cost:	\$1,787		
Facility: White	e Flint Traffic Analysis and Mitigation	Local	0/0/100	668 a	81 a	81 a	81 a	81 a		324
From: White	e Flint Sector Plan and Surrounding Ar	e ———							Takal Familia	
To:									Total Funds	s: 324

Description: This project is programmed in direct response to requirements of the Approved White Flint Sector Plan. It is composed of three components with the overall goal of mitigating the traffic impacts on communities and major intersections outside of, and surrounding, the White Flint Sector Plan area that will occur as a result of the redevelopment densities approved under the Approved White Flint Sector Plan. These components include:

- A. Cut-through traffic monitoring and mitigation
- B. Capacity improvements to address congested intersections
- C. A study of strategies and implementation techniques to achieve the Sector Plan's modal split goals. The modal split study will identify specific infrastructure projects to create an improved transit, pedestrian, and biking infrastructure; and programs needed to accomplish the mode share goals; determine funding sources for these strategies; and determine the scope and cost of project components.

Transit, pedestrian, bicycle access, safety studies, and TDM planning and implementation efforts are required to facilitate White Flint's transition from a highly automobile oriented environment to a more transit, pedestrian, and bicycle friendly environment. Once specific improvements are identified and concepts developed, detailed design and construction will be programmed in a stand alone PDF.

FY 2017 - 2022

	Source	Fed/St/Loc	Previous Funding	FY 2017	FY 2018	FY 2019	FY 2020	FY 2021	FY 2022	Source Total
TIP ID: 6015 Agency ID: P501316	Title: Capital Cro	escent Trail	-	2011	2010		Complete:	Total (\$95,856
Facility: Capital Crescent Trail	Local	0/0/100		12,795 c	3.000 a	700 b	700 b	Total	, , , , , , , , , , , , , , , , , , ,	65,916
From: Elm Street Park in Bethesda				,	15,111 c	16,805 c	16,805 c			,-
To: Silver Spring	-							7	otal Funds	: 65,916

Description: This project provides for the funding of the Capital Crescent trail, including the main trail from Elm Street Park in Bethesda to Silver Spring, as a largely 12-foot wide hard-surface hiker-biker path, connector paths at several locations, a new bridge over Connecticut Avenue, a new underpass beneath Jones Mill Road, supplemental landscaping and amenities, and lighting at trail junctions, underpasses and other critical locations.

This trail will connect to the existing Capital Crescent Trail from Bethesda to Georgetown, the Metropolitan Branch Trail from Silver Spring to Union Station, and the Rock Creek Bike Trail from northern Montgomery County to Georgetown. This trail will serve pedestrians, bicyclists, joggers, and skaters, and will be compliant with the Americans with Disabilities Act of 1990 (ADA), the Bethesda CBD Sector Plan, and the Purple Line Functional Master Plan. Schedule: 1) The interim trail along the Georgetown Branch right-of-Oway between Bethesda and Lyttonsvile will be upgraded to a permanent rail between FY 16 and FY 18, concurrent with the Purple Line construction schedule in that segment; 2) the new extension of the trail on the northeast side of the Metropolitan Branch Trail, between Lyttonsville and the Silver Spring Transit Center will be built in FY 19 and FY 20; 3) the Metropolitan Branch segment will be opened concurrently with the planned opening of the Purple Line in 2020. Final funding flows and costs subject to final design cost and completion of MOU between MTA and County.

TIP ID: 6016 Agency ID: P501304	Title: Needwood I	Road Bikepath		Complete:	Total Cost:	\$4,200
Facility: Needwood Road Bikepath From: Deer Lake Road To: Muncaster Mill Road	Local	0/0/100	62 a 280 c 290 e			632
	State/Local	0/25/75				
					Total Funds:	632

Description: This project provides for the design and construction of a new 8-foot wide shared use path along the south side of Needwood Road, a distance of approximately 1.7 miles, between Deer Lake Road and Muncaster Mill Road (MD 115) in order to provide a safe and continuous pedestrian and bike connection to the Shady Grove Metro Station, Colonel Zadok Magruder High School, the Inter-County Connector (ICC) Shared Use Path, Rock Creek Trail, future North Branch Trail, and Rock Creek Regional Park (Lake Needwood). The project will also include the design and construction of the crossing of Muncaster Mill Road at Needwood Road intersection and a new 6-foot sidewalk along the east side of Muncaster Mill Road, a distance of approximately 450 feet, from Needwood Road to Colonel Zadok Magruder High School.

TIP ID: 6017 Agency ID: P501303 Title: Seven Locks Bikeway & Safety Improvements		С	omplete:	Total Cost:	\$27,944
Facility: Seven Locks Bikeway & Safety Improvemen Local 0/0/100	1,723 a	1,334 a	20 a		6,993
From: Montrose Road	,	346 b	3.570 b		.,
To: Bradley Boulevard ————————————————————————————————————			-, • •	Total Funds	: 6.993

Description: This project provides for pedestrian and bicycle improvements for dual bicycle facilities (on-road and off-road), and enhanced, continuous pedestrian facilities along Seven Locks Road from Montrose Road to Bradley Boulevard (3.3 miles), plus a bike path on Montrose Road between Seven Locks Road and the I-270 ramp, plus northbound and eastbound auxiliary through lanes with on-road bike lanes at the intersection of Seven Locks Road and Tuckerman Lane. This project is needed to address bicycle facility disconnects along Seven Locks Road. The roadway lacks adequate north-south, on road/off-road bicycle facilities necessary to provide continuity and connection between existing and future bike facilities. Continuous bicycle and pedestrian facilities are needed to allow safe access to residential, retail and commercial destinations, as well as existing religious and educational facilities. The project is broken down into three phases: Phase I provides dual bikeway and pedestrian facilities for the segment of Seven Locks Road from Euckerman Lane including the bike path on Montrose and the improvements to the Tuckerman Lane intersection. This project currently provides funding for Phase 1 improvements only. Phase 2 provides a dual bikeway and pedestrian facilities for the segment of Seven Locks Road from Tuckerman Lane to Democracy Boulevard. Phase III provides a dual bikeway and pedestrian facilities for the segment of Seven Locks Road from Democracy Boulevard to Bradley Boulevard.

FY 2	2017 -	2022
------	--------	------

		Source	Fed/St/Loc	Previous Funding	FY 2017	FY 2018	FY 2019	FY 2020	FY 2021	FY 2022	Source Total
TIP ID: 6	018 Agency ID: P501309 T	itle: Fast Guo	le Drive Roadway	Improveme	-	2010		Complete:	Total		\$6,027
	East Gude Drive Roadway Improvements		0/0/100	improveine	749 a	367 a	26 a	100 a	10101	0001.	2,586
From:	Crabbs Branch Way		0, 0, 1 0 0			50 b	179 b	1,115 c			_,
To:	Southlawn Lane								7	otal Funds	2,586

Description: This project provides for the design, land acquisition, and construction of roadway improvements along East Gude Drive from Crabbs Branch Way to Southlawn Lane to increase roadway capacity, and to improve vehicular and pedestrian safety. The improvements will: (1) add a westbound lane (800 linear feet) from Calhoun Drive to Crabbs Branch Way; (2) extend the length of the eastbound taper east of Calhoun Drive (500 linear feet) to west of Incinerator Lane: (3) provide an east-to-northbound left turn lane (300 Feet) at Dover Road; (4) construct the missing section of sidewalk on the north side of East Gude Drive from west of Incinerator Lane to east of Calhoun Drive (550 linear feet); and (5) install 6 foot sidewalk connectors from each bus stop on the north side of East Gude Drive to the nearest intersection. A pedestrian impact analysis has been completed for this project. This project is needed to reduce existing and future congestion and improve pedestrian and vehicular safety. Planning and Design begin in FY 17; construction is to be completed by FY 21, and is funded in the "Beyond 6 Years" period", which begins on July 1, 2018.

TIP ID: 6019 Agency ID: P501307	Title: Se	minary Road Intersection Impro	vement		Co	mplete:	Total Cost:	\$7,258
Facility: Seminary Road Intersection Improvement	ent Loca	0/0/100	363 a	289 a	473 a	318 e		6,792
From: Brookeville Road Seminary Place Inter-	sectio		170 b	377 b	2,691 c			
To: Linden Lane/Second Avenue Intersecti	on			1,859 c	252 e			

Total Funds: 6,792

Description: This project provides for the design, land acquisition and construction of an approximate 40 foot segment of Seminary Road between the Brookeville Road/Seminary Place, and Linden Lane / Second Avenue intersections on a new alignment; reconstruction of 650 feet of Seminary Place from Seminary Road to 450 Feet east of Riley Place with a vertical alignment revision at Riley Place: increasing the Linden Lane curb lane widths along the 250 foot section between Brookeville Road and Second Avenue to provide two 15-foot shared use lanes to accommodate bicyclists; and reconstruction of the 350 foot segment Brookeville Road between Linen Lane and Seminary Road. Seminary Road will be a closed-section roadway with two 15-foot shared use lanes and a sidewalk along the northern side. Brookeville Road will be a closed-section roadway with one southbound 16-foot shared use lane, sidewalks, and a parking lane on the western side. The project includes street lights, landscaping and stormwater management. The project will simplify vehicle movements and improve traffic congestion by eliminating the Seminary Road "sweep" between Brookville Road and Second Avenue, and pedestrian and bicyclist safety will be improved. The proposed Seminary Place vertical alignment revision at Riley Place will increase intersection sight distance. A pedestrian impact analysis has been completed for this project.

TIP ID: 6020	Agency ID: P501315	Title: Clarks	burg Transportation Conn	ections	Co	omplete:	Total Cost:	\$10,000	
Facility: Clarks	sburg Transportation Connections	Local	0/0/100	2,000 e	2,000 e	2,000 e	2,000 e		8,000
From: Snowd	den Farm Parkway/Little Seneca Pa	ark ———						Total French	
To: Ridge	Road/							Total Fund	ls: 8,000

Description: This project provides for the County contribution to the developers design, partial land acquisition, and construction of the:

- 1) The 2400' long section of Snowden Farm Parkway from 300' north of Morning Star Drive to Ridge Road (MD 27)
- 2) The 3,400' section of Little Seneca Parkway from Snowden Farm Parkway to Frederick Road (MD 355)
- 3) The Intersection of Brink Road @ MD 355

Both parkways will include four-lane divided roadways, an 8' wide bikeway along the north/west sides, and a 5' sidewalk along the south/east sides within the 120' right-of-way. The Brink Road intersection will include improvements to the intersection as required by the Planning Board's opinion in the approval of the Clarksburg Village and Greenway Village Subdivisions. The project will also include street lighting, stormwater management, landscaping and reforestation. Appropriate auxiliary lanes and traffic signals will also be provided. A pedestrian impact analysis will be performed during design or is in progress. These roads will provide congestion relief to the Clarksburg area by providing direct tie-ins to MD 355 and MD 27, thus providing better access to I-270. These roads will provide congestion relief to the Clarksburg Area by providing direct tie-ins to MD 355 and MD 27 and thus better access to I-270.

FY 2017 - 2022

	Source	Fed/St/Loc	Previous Funding	FY	FY	FY	FY	FY	FY	Source Total
			runding	2017	2018	2019	2020	2021	2022	Total
TIP ID: 6063 Agency ID: P501118	Title: Frederick	Road Bike Path:	Stringtown	to Mileston	e Manor		Complete:	Total (Cost:	\$7,193
Facility: Frederick Road Bike Path	Local	0/0/100	60 a	178 a						2,670
From: Stringtown Road			378 b	1,895 c						
To: Milestone Manor Lane				597 e						
	-							7	otal Eunda	. 2.670

Total Funds: 2.670

Description: This project provides for the design, land acquisition, and construction of a new 10-foot wide hiker-biker path along the west side of Frederick Road (MD 355) between Stringtown Road and the existing hiker-biker path near Milestone Manor Lane, a distance of approximately 2.5 miles. The entire project will replace about 0.9 miles of existing sidewalk segments in order to provide a continuous route serving two schools, two parks, and a church. The project includes streetlights and street trees,

TIP ID: 6064 Agency ID: P501109	Title: Snouffer S	School Road:	Sweet Autumn	Dr. to Center	way Rd	Complete:	Total Cost:	\$23,710
Facility: Snouffer School Road	Local	0/0/100	980 a	944 a	393 a	142 a		16,141
From: Sweet Autumn Drive			1,890 b	6,620 c	2,812 c	3,515 c		
To: Centerway Road				·	·	1,715 e		

Total Funds: 16.141

Description: This project provides for the design, land acquisition, and construction of 5.850 linear feet of roadway widening along Snouffer School Road between Sweet Autumn Drive and Centerway Road. The roadway typical section consists of two through lanes in each direction, a continuous center turn lane and 5.5 foot bike lanes in each direction with an 8foot shared use path on the north side and a 5-foot sidewalk on the south side within a 90' right-of-way. The project will require approximately 1,44 acres of land acqu9siition and will include street lights, storm drainage, stormwater management, and landscap8ing. The Maryland State Highway Administration (MSHA) MD 124 Phase II project will widen the approximate 900 linear foot segment on Snouffer School Road between Sweet Autumn Drive and Woodfield Road.

TIP ID: 6065	Agency ID: P507154	Title: Traffic Sig	gnals				C	omplete:	Total Cost: \$	40,889
Facility:		Local	0/0/100	1,560 a	725 a	725 a	725 a	725 a		19,340
From: To:				8,890 e	4,110 e	4,110 e	4,110 e	4,110 e		
10.									Total Funds:	19,340

Description: This project provides for the design, construction and maintenance of vehicular and pedestrian traffic signals and signal systems including: new and existing signals; reconstruction / replacement of aged and obsolete signals and components: auxiliary signs: accessible pedestrian signals (APS): updates of the County's centrally-controlled computerized traffic signal system; communications and interconnect into the signal system. Increases in congestion levels and the number of accidents necessitate a continued investment in the traffic signal system to: increase intersection safety; accommodate changes in traffic patterns and roadway geometry; reduce intersection delays, energy consumption and air pollution; and provide coordinated movement on arterial routs through effective traffic management and control, utilizing modern traffic signal technologies.

TIP ID: 6364 Agency ID: P509036	Title: Transport	ation Improvements fo	r Schools		Co	mplete:	Total Cost:	\$1,775
Facility: Various	Local	0/0/100	209 e	209 e	209 e	209 e		836
From: To:							Total Funds:	836

Description: This project provides for transportation improvements such as intersection modifications, sidewalks, traffic signals, streetlights etc. for safe pedestrian and vehicular curicluation indentified in the Montgomery County Public Schools Capital Program. Schools include but are not limited too: Page Elementary, Sligo Middle School, Cloverly Elementary School and Glenhaven Elementary School. Specific Safe Routes to School studies and assessments are included separately in the MCDOT operating budget.

DRAFT 10/7/2016

SUBURBAN MARYLAND TRANSPORTATION IMPROVEMENT PROGRAM CAPITAL COSTS (in \$1,000)

FY 2017 - 2022

		Source	Fed/St/Loc	Previous Funding	FY 2017	FY 2018	FY 2019	FY 2020	FY 2021	FY 2022	Source Total
TIP ID: 6365	Agency ID: P501532	Title: Bicycle an	d Pedestrian Pri	ority Area I	mprovements	5	(Complete:	Total (Cost:	\$5,375
Facility:		Local	0/0/100		150 a	150 a	150 a	1,000 e			4,000
From:					850 c	850 c	850 c				
То:									7	otal Funds:	4,000

Description: The project provides for the design and construction of bicycle and pedestrian capital improvements in the 28 Bicycle-Pedestrian Priority Areas (BPPAs) identified in County master plans. Examples of such improvements include, but are not limited to: sidewalk, curb, and curb ramp reconstruction to meet ADA best practices, bulb-outs, cycle tracks, streetlighting, and relocation of utility poles. A study in FY15 will identify sub-projects in the following BPPAs: Glenmont, Grosvenor, Silver Spring Central Business District, Veirs Mill/Randolph Road, and Wheaton Central Business District. Design and construction of sub-projects will begin in FY16.

DRAFT 10/7/2016

SUBURBAN MARYLAND TRANSPORTATION IMPROVEMENT PROGRAM CAPITAL COSTS (in \$1,000)

FY 2017 - 2022

Source	Fed/St/Loc	Previous	FY	FY	FY	FY	FY	FY	Source
		Funding	2017	2018	2019	2020	2021	2022	Total

Prince George's County

TIP ID: 3114 Agency ID:	Title: Contee Ro	ad			Complete: 2017 Total Cost:	\$25,467
Facility: Contee Road	Local	0/0/100	450 a	28 a		1,052
From: US 1			3,650 b	1,024 c		
To: MD 201 Extended/Virgin	nia Manor Road/Cont —————				Total Funds	: 1.052

Description: This project will include the reconstruction of Contee Road from US 1 to the proposed Virginia Manor Road eas (MD 201/Kenilworth Avenue extended). The improvments will include the construction of a 4 lane divided roadway with median, bicycle lanes, sidewalks, street lights, traffic signal, curb and gutter and landscaping. This improvment is necessary to serve planned development in the area and to improve access to the Laurel Regional Hospital.

TIP ID: 3157 Agency ID:	Title: Suitland F	Road			Complete: 2018 Total Cost:	\$8,295
Facility: Suitland Road	Local	0/0/100	50 a	20 a		8,608
From: MD Allentown Road			80 b	43 b		
To: Suitland Parkway			4,208 c	4,207 c		
					Total Funds	s: 8,608

Description: Redevelopment and reconstruction to provide a four-lane facility to support local development and to improve safety and area traffic flow.

TIP ID: 3159 Agency ID:	Title: Surratts Re	oad	Complete: 2017 Tot	tal Cost:	\$6,018		
Facility: Surratts Road	Local	0/0/100	700 b	2,000 c			2,700
From: Beverly Ave.	-					Total Francis	2.700
To: Brandywine Road						Total Funds:	2,700

Description: This project consists of upgrading Surratts Road to a collector-type roadway from the general vicinity of Beverly Abenue westward to Brandywine Road and improvments to Brandywine Road from Thrift Road to approximately 500 feet north of Surratts Road. A portion of Surratts Road will be relocated to improve the alignment of the intersection at Brandywine Road. Phase 2, which is not programmed at this time will provide improvments from Summit Creek Drive to Beverly Avenue. This project will be partially funded with developer contributions. This project will improve existing traffic service and provide sufficient capacity for projected area development. It will tie into dveloper improvments on Surratts Road, and will enable a continuous collector-type roadway to be in place from the vicinity of MD 5 to Brandywine Road

TIP ID: 3166 Agency ID:	Title: Wheeler F	Road				Complete: 2018	Total Cost:	\$4,170
Facility: Wheeler Road	Local	0/0/100	3,102 с	40 a	19 a			868
From: Owens Road				238 b	571 b			
To: St. Barnabas Road							Total Funds:	868

Description: This project consists of providing geometric improvments at the intersection of Wheeler Road at Owens Road and Saint Barnabas Road. The project limits extend from Saint Brnabas Road to west of Owens Road. This modification will eliminate congestion caused by traffic at Owens Road.

FY 2017 - 20

	Source	Source Fed/St/Loc	Previous	FY	FY	FY	FY	FY	FY	Source
			Funding	2017	2018	2019	2020	2021	2022	Total
TIP ID: 5258 Agency ID:	Title: Old Gunpo	owder Road II					Complete:	2018 Total (Cost: \$	17,764
Facility: Old Gunpowder Road	Local	0/0/100		150 a	100 a					11,450
From: Powder Mill Road				1,400 b	5,000 c					
To: Greencastle Road				4,800 c						
								7	otal Funds:	11.450

Description: This project is composed of two phases. Phase I consists of designing the ultimate, four lane divided urban collector section from Greencastle Road to Denim Road. A developer will construct two lanes of the four-lane divided section from 400 feet south of Greencastle Road to Briggs Chaney Road. Phase II consists of constructing the remaing unbuilt portion of the ultimate full collector section from Greencastle Road to Denim Road. Included is the construction of an additinal bridge over I-95. "Developer" funding consists of potental contributions from area develoments that have traffic impacts to the roadway. The improvements are needed to serve planned development in the area.

TIP ID: 5401 Agency ID:	Title: Bridge F	Replacement, Federal Aid	Co	omplete: 2020 7	Total Cost:	\$2,050
Facility: Bridge Replacement Federal Aid	BR	80/0/20	300 a	200 a		2,050
From: various locations			900 c	650 c		•
To: various locations					Total Funds:	2,050

Description: This project will rehabilitate deteriorated bridges exceeding 20 feet in length where the current deteriorated condition of the bridges does not warrant replacement. Federal Aid funding will be utilized for design and construction of the projects at an 80/20 federal/local ratio.

TIP ID: 5424 Agency ID:	Title: Contee R	oad Reconstruction		Complete: 2017 Total Cost:	\$21,367
Facility: Contee Road	Local	0/0/100	28 a		1,052
From: US 1 Baltimore Avenue			1,024 c		
To: MD 201 Kenilworth Avenue / Vi	irginia Manor —————			Total Fu	nds: 1,052

Description: This project will include the reconstructin of Conttee Road from US 1 to the proposed Virginia Manor Road east (MD 201/ Kennilworth Avenue extended). The improvements will include the construction of a 4 lane divided roadway with median, bicycle lanes, sidewalks, street lights, traffic signals, curb and gutter and landscaping. The improvement is needed to serve planned development in the area and to improve access to the Laurel regional Hospital

TIP ID: 5425	Agency ID:	Title: Construct	Contee Road from I-9	Complete: 2017 Total Cost:	\$21,367	
Facility: Contee	e Road	Local	0/0/100	28 a		1,052
From: US 1 B	Baltimore Avenue			1,024 c		•
To: MD 20	1 Extended/Virginia Man	or Road/Cont ————			Total Fun	nds: 1,052

Description: Construction a new segment of Contee Road from west of the proposed I-95 interchange (SHA Project) to Old Gunpowder Road and reconstruct/re;ocate Contee Road from US 1 to Kenilworth Avenue extended west/existing Virginia Manor Road.

TIP ID: 5608 Agency ID:	Title: Auth Road I	I				Complete:	2021 Total Cost:	\$16,100
Facility: Auth Road	Local	0/0/100	300 a	100 a	200 a	200 a		500
From: Allentown Road							Total Fun	

To: Metro Access Road (Woods Way)

Description: Auth Road, Phase II consists of reconstructiong Auth Road from henderson Way to Allentown Road. This project will resolve storm drainage problems and enhance pedestrian access and safety. Traffic signals, sidewalks, street lighting and landscaping will be installed.

FY 2017 - 2022

	Source	Fed/St/Loc	Previous Funding	FY 2017	FY 2018	FY 2019	FY 2020	FY 2021	FY 2022	Source Total
TIP ID: 5609 Agency ID:	Title: Curb and	Road rehabilitati	on II				Complete: 20	020 Total (Cost: \$7	73,000
Facility: various locations	Local	0/0/100		2,000 a	2,000 a	2,000 a	1,000 a			42,000
From:				10,000 c	8,000 c	8,000 c	9,000 c			
То:								7	otal Funds:	42,000

Description: This Project provides funding for rehabilitationg County streets, curbs and sidewalks, various safety improvements, installing new sidewalks, construction of sidewalk ramps in accordance with the Americans with Disabilities Act, landscaping, traffic calming improvements, revitalization improvements and the installation of guardrails. The project also includes funding to urbanize and revitalize older subdivisions. An ongoing resurfacing and safety program provides increased vehicular and pedestrian safety remedies to

address hazardous conditions and upgrade the appearance of neighborhoods.

TIP ID: 5806 Agency ID:	Title: Bridge	Replacement - Livingst	on Road	Complete: 2017	Total Cost:	\$6,758
Facility: Bridge Replacement - Livingston Road From:	BR	80/0/20	1,200 c			1,200
To: Over Piscataway Creek					Total Funds:	1,200

Description: This project will replace the existing Livingston Road Bridge over Piscataway Creek, reconstruct the approach roadways and install sidewalks, street lights, and landscaping. Funding for the bridge replacement is anticipated to be 80% Federal Aid for design and construction. Right of way, wetland, mitigation, and necessary roadway rehabilitation beyond the bridge and approach limits are anticipated to be County funded. the bridge is currently load restricted to 58,000 pounds and was originally constructed in 1932.

TIP ID: 6003 Agency ID:	Title: Green/Co	mplete Street Improvements	,		Complete: 2020 Total Cost:	\$28,355
Facility: Various locations County-wide	Local	0/0/100	350 a	84 a		9,305
From:			250 b	2,321 c		
То:			6,300 c			

Description: This project provides funding for a variety of street improvments along major roadways and at key intersections to improve their appearance, safety and functionality while addressing environmental issues. These improvements include but are not limited to roadway and intersection modifications, tree planting, bio retention facilities or stormwater management related water quality and quantity measures necessary to improve the environment, bicycle lane installation and the construction of sidewalks and paths.

TIP ID: 6012 Agency ID:	Title: Modification of ADA Rights of Way County-Wide Complete: 2018 To							
Facility: ADA Rights of Way Modifications C	county-Wi Local	0/0/100	1,000 c	500 c	500 c		1,000	
From: To: Various Locations						Total Funds:	1,000	

Description: This Prroject will modify existing curb, gutters and sidewalks througout the County to bring the existing infrastructure into compliance with current Americans with Disabilities Act (ADA) design standards.

Total Funds:

9.305

	Source	Fed/St/Loc	Previous Funding	FY 2017	FY 2018	FY 2019	FY 2020	FY 2021	FY 2022	Source Total
TIP ID: 6023 Agency ID:	Title: Coounty R	evitalization & R	estoration	2			Complete: 2	2020 Total	Cost:	\$5,300
Facility: Various locations County-wide	Local	0/0/100		200 a	100 a	100 a	100 a			3,100
From:				800 c	600 c	600 c	600 c			
To: Various locations County-wide								7	otal Funds:	3,100

Description: This project provides for infrastructure improvements and reconstruction in areas targeted for revitalization. Funding is provided for street improvements along major and minor roadways and at key interstections to improve their function, safety and appearance while also improving access and addressing environmental issues. Improvements will include the installation of traffic signals, intersections modifications, drainage structures, street lighting, landscaping, water quality and quantity measures, bicycle lanes, sidewalks, and other amenities necessary to improve or expand roadway infrastructure while enhancing the appearance of the community. This project will accommodate critical improvements associated with the County's revitalization and economic development efforts. In particular, the area inside the beltway between MD 214 and Southern Avenue is a priority.

TIP ID: 6024 Agency ID:	Title: Develope	r Contribution Projec	cts	Complete: 2015 Total Cost:	\$7,168
Facility: Various locations County-wide	PRIV	0/0/0	50 a		3,000
From:			2,950 c		
To:	·			Total Fund	is: 3.000

Description: This project provides funding for a variety of street improvements necessitated by new development. These improvements include, but are not limited to, traffic signals, intersection modifications, roadway widening, new construction, resurfacing, landscaping and contributions to a variety of State highway projects.

TIP ID: 6026 Agency ID:	Title: School A	ccess Project			Co	mplete:	Total Cost:	\$1,900
Facility: Various locations County-wide From:	Local	0/0/100	100 c	100 c	100 c	100 c		400
To:	SRTS	70/0/30						
							Total Funds:	400

Description: This project provides funding for vehicular and pedestrian access improvements, in conjunction with the construction of new schools or renovations and additions to existing school buildings. This project provides sidewalks, crosswalks and other enhancements for students walking within 1 to 1.5 miles of their respective schools in accordance with the current Prince George's County Board of Education policy. In addition, Federal funding through the State of Maryland is for the Safe Routes to School (SRTS) program), to engage and encourage children to safely walk or bike to school including children with disabilities within two miles of school (K-8)

TIP ID: 6367 Agency ID:	Title: Addison I	Road I	omplete: 2021	Total Cost:	\$20,510				
Facility: Addison road	Local	0/0/100	389 a	300 a	64 a	1.000 c	5.000 c		7,364
From: Walker Mill Road				500 b	500 b	,	-,		,
To: MD 214 (Central Avenue)									

Description: The project consists of reconstructing Addision Road from Walker Mill Road to MD 214. Initially four travel lanes with a median will be constructed Improvements will include roadway widening, the construction of crosswalks, sidewalks, landscaping, street lighting and a roadway median to improve the safety, function, capacity and appearance of the roadway. The cost shown does not reflect current prices and is based on over 10 year old project scope. Current preliminary engineering has estimated that the cost could go up to \$32 million.

₫₹.

7,364

Total Funds:

FY 2017 - 2022

	Source	Fed/St/Loc	Previous Funding	FY 2017	FY 2018	FY 2019	FY 2020	FY 2021	FY 2022	Source Total
TIP ID: 6369 Agency ID:	Title: Cherry Hill	Road III					Complete: 2	021 Total	Cost:	\$1,200
Facility: Cherry Hill Road	Local	0/0/100			300 a	400 a	500 a			1,200
From: Selman Road									Fotal Funda:	1 200
To: US 1									Total Funds:	1,200

Description:

TIP ID: 6370 Agency ID:	Title: Pedestria	n Safety Improvements			С	omplete: 2020	Total Cost:	26,250
Facility: Various locations County-wide From:	Local	0/0/100	800 a	800 a	800 a	400 a		23,000
To:			6,200 c	6,200 c	6,200 c	1,600 c	Total Funds:	23,000

Description: This project will involve the creation of multiple projects to provide for roadway improvements that are oriented toward the enhancement of pedestrian safety, particularly along roadways or at intersections which have a history of crashes. Priority will be given to the correction of problems where there is a high incidence of pedestrian related crashes. This is a project intended for sub-projects with no right-of-way cost, and with a construction cost of \$750,000 each or less.

TIP ID: 6371 Agency ID:	Title: Planning	and site acquisition 2			Co	mplete: 2020	Total Cost:	\$4,500
Facility: Various locations County-wide	Local	0/0/100	200 a	200 a	200 a	200 a		2,000
From:			300 b	300 b	300 b	300 b		
То:							Total Funds:	2,000

Description: This project provides funding for acquiring land for road rights-of-way, reforestation mitigation and wetland banking in developing areas of the County. The demolition of structures on acquired land is also included. It also provides funding for future project planning studies in order to verify need, determine scope and develop preliminary cost estimates.

TIP ID: 6372 Agency ID:	Title: Street Lig	hts and Traffic Signals 2			C	omplete: 2020	Total Cost: \$	18,750
Facility: Various locations County-wide	Local	0/0/100	150 a	150 a	150 a	150 a		10,000
From:			2,350 c	2,350 c	2,350 c	2,350 c		
То:	PRIV	0/0/0						
		0/0/0					Total Funds:	10,000

Description: This project consists of installing traffic control signals and new street lights at various locations throughout the county. The program includes installing new signals, upgrading of existing signals, replacement of aging signals, the Energy Abatement program, installation of traffic surveillance cameras and communications equipment, and the upgrade of existing street lighting on County roadways. This project also provides some funding for the TRIP (traffic Response and Information Partnership) Center.

	Source	Fed/St/Loc	Previous Funding	FY 2017	FY 2018	FY 2019	FY 2020	FY 2021	FY 2022	Source Total
TIP ID: 6373 Agency ID:	Title: Traffic Co	ngestion Improv	ements				Complete: 20	020 Total C	Cost: \$1	7,842
Facility: Various locations County-wide	Local	0/0/100		1,000 a	1,000 a	1,000 a	1,000 a			13,000
From:				1,500 c	2,500 c	2,500 c	2,500 c			
То:	PRIV	0/0/0								
								T	otal Funds	13 000

Description: This project provides funding for roadway enhancements including turning lanes, improved approaches, traffic signals, signage at various intersections, bus stop pads, traffic calming devices, landscaping, pedestrian facilities and thermoplastic markings. This project will also provide for roadway improvements that are oriented toward enhancement of pedestrian safety, particularly along roadways or at intersections which have a history of crashes. Included in the work to be performed is the acquisition of right-of-way along the

Leeland Road approach to be the Leeland Road/Moores Plains Boulevard intersection. FY 2015 "other" funding includes \$75k from developer contributions.

₫6

TIP ID: 6374 Agency ID:	Title: Transport	tation Enhancen	nents 2			Co	mplete: 2020	Total Cost:	\$7,366
Facility: Various locations County-wide From:	Local	0/0/100	1,120 c	100 a	100 a	100 a	100 a		3,760
To:				1,120 c	1,120 c	1,120 c		Total Funds	: 3,760

Description: This project provides funding for nonstandard transportation improvements which are time sensitive. Work may entail, but will not be limited to requirements associated with the Americans with Disabilities Act, bus stop pads, traffic calming devices, landscaping, pedestrian facilities, thermoplastic pavement markings to provide maximum safety and nighttime visibility, spot safety road improvements and installation and repair of guardrail.

TIP ID: 6375 Agency ID:	Title: Bus Mass	Transit/ Metro Access 2			Cor	mplete: 2020	Total Cost:	\$250
Facility: Various locations County-wide	Local	0/0/100	50 c	50 c	50 c	50 c		200
From: To:							Total Funds:	200

Description: Funds from this project may be used to purchase buses, construct related capital facilities for both bus and rail activities, roadway improvements and provide pedestrian and vehicular access improvement to metro stations and bus stops.

₫₹

		overnor's Bridge Road Bridge Re	construction		С	omplete: 2020	Total Cost:	\$4,210
Facility: Governor's Bridge Road Bridge Reconstru From: west of Patuxent River To: east of Patuxant river	^{cti} BR	80/0/20	300 a	300 a 50 b 1,500 c	50 a 1,500 c			3,700
	Loca	al 0/0/100		180 e	180 e			360
							Total Funds:	4,060

Description:

NORTHERN VIRGINIA

FY 2017-2022 TIP Tables

Draft for Public Comment October 13, 2016



NORTHERN VIRGINIA TRANSPORTATION IMPROVEMENT PROGRAM **CAPITAL COSTS (in \$1.000)**

FY 2017 - 2022	2	22	20	_	7	1	0	2	Υ	F
----------------	---	----	----	---	---	---	---	---	---	---

	Source	Fed/St/Loc	Previous Funding	FY 2017	FY 2018	FY 2019	FY 2020	FY 2021	FY 2022	Source Total
TIP ID: 4070 Agency ID: VRE0007	Title: VRE Stora	ge Yards Improv	/ements				Complete:	2030 Total (Cost: \$4	14,801
Facility: From: Systemwide	Sect. 5307	62/34/4		5,100 c	4,636 c					9,736
To:	Sect. 5337-SG	R 62/34/4		18,794 c						18,794
								7	Total Funds	28 530

Description: As additional cars are added to accommodate ridership demand, storage yards and maintenance facilities must be obtained and/or upgraded. Improvements to the yards and maintenance facilities will allow additional maintenance to be performed by VRE contractors and additional vehicles to be stored.

TIP ID: 4272 Agency ID: DUL0002	Title: Dulles Co	orridor Metrorai	l Project - Pha		Complete: 2018 Total Cost:	\$2,937,421	
Facility:	Local	0/0/100	560,951 c	24,699 c	13,175 c		37,874
From: Wiehle Avenue To: VA	State	0/100/0	100,000 с				
	TIFIA	0/0/100	1,875,697 c				

Total Funds: 37.874

Description: Continue the extension of the Metrorail system for another 11.5 miles to Route 772 in Loudoun County with additional stations at Reston Parkway, Monroe Street (Herndon), VA 28, Dulles Airport and VA 606. Direct access will be provided to Dulles Airport terminal.

TIP ID: 4277 Agency ID: VRE0003	Title: Security En	hancements Systemwide			Co	mplete: 2040	Total Cost:	\$2,100
Facility:	Sect. 5307	80/16/4	105 c	105 c	105 c	105 c		420
From: Systemwide							T-1-1 F1-	400
To:							Total Funds.	: 420

Description: Grantees must certify that at least 1% of 5307 funding received each fiscal year is being used for transit security projects

TIP ID: 4310 Agency ID: VRE0011	Title: VRE Stations and Facilties			Со	mplete:	Total Cost:	\$4,612
Facility: VRE Stations and Facilties	Sect. 5337-SGR 80/16/4	3,930 c	946 с	946 с	946 c		6,768
From: Districtwide						Total Francis	6.700
To:						Total Funds	: 6,768

Description: Involves the addition of second platforms, canopy and platform extensions, replacement of signage and other related improvements at various VRE stations in order to keep the stations in good repair. This work will be done at various stations including Fredericksburg, Leeland Road, Brooke, Manassas, Manassas Park, Woodbridge, Rippon, Rolling Road, Broad Run, Burke and other stations to be determined.

TIP ID: 4489 Agency ID: VRE0008	Title: Grant and F	Project Manag	ement			Co	mplete:	Total Cost:	\$2,450
Facility: System Wide	Sect. 5307	80/20/0	1,246 a	650 a	650 a	650 a	650 a		2,600
From: Northern Virginia								To tal Formula	0.000
-								Total Funds	: 2,600

Description: The costs of grants and project management, as well as staff participation in federal grants management seminars, will be capitalized to the grants, reserving operating funds for service provision.

NORTHERN VIRGINIA TRANSPORTATION IMPROVEMENT PROGRAM CAPITAL COSTS (in \$1,000)

FY 2017 - 2022

	Source	Fed/St/Loc	Previous Funding	FY 2017	FY 2018	FY 2019	FY 2020	FY 2021	FY 2022	Source Total
TIP ID: 4506 Agency ID: PRTC0005	Title: PRTC - Bu	s Acquisition / R	Replacemen	t Program			Complete:	Total (Cost: \$	10,338
Facility: PRTC - Bus Acquisition From: NOVA Districtwide	Sect. 5309	80/20/0	572 a							
To:	Sect. 5339	80/16/4		10,338 c						10,338
								7	otal Funds:	10.338

Description: Replacement of sixteen commuter buses manufactured in 2002 that have reached the end of their useful life.

TIP ID: 4534 Agency ID: VRE0009	Title: Rolling Stock Acquisition			С	omplete:	Total Cost:	\$58,761
Facility: VRE Rolling Stock From: Systemwide	Sect. 5307 2 80/16/4	2,726 c	2,726 c	2,726 c	2,726 c		10,904
To:	Sect. 5337-SGR 80/16/4	3,878 c	3,878 c	3,878 c	3,878 c		15,512
						Total Funds:	26.416

Description: VRE has purchased from Sumitomo 11 cab cars (base order), 50 cab and trailers (option order) and an additional 10 cars. This project includes funding for a new procurement of up to 42 railcars with of base order of eight cars and option orders of seven, five and nine cars.

TIP ID: 4802	Agency ID: VRE0002	Title: Fare Collect	ion System/Con	mm. Improvements	Complete: 2030	Total Cost:	\$18,728
Facility:		Sect. 5307	80/16/4	1,200 c			1,200
From: Syster	mwide					To tal Formal	4 000
To:						Total Funds	s: 1,200

Description: Ongoing maintenance of the fare collection equipment and the next generation of fare equipment. Fare Collection III

TIP ID: 4818	Agency ID: VRE0001	Title: Rolling Stock	Modification	s and Overhauls	Complete:	Total Cost:	\$35,765
Facility:		Sect. 5337-SGR	80/16/4	4,900 c			4,900
From: System	mwide			•			
To:						Total Fund	ds: 4,900

Description: Technological developments and safety mandates from the Federal Railroad Administration (FRA), may require ongoing improvements to the VRE fleet. Projects that bring VRE into compliance with future federal mandates will be given the highest funding priority. Implementing PTC as required by FRA.

TIP ID: 5489 Agency ID: VRE0012	Title: VRE Trac	k Lease Improvements			Complete:	\$229,971	
Facility: VRE Track	STP	50/34/16	17,024 c	17,490 c	18,190 c		52,704
From: NoVA and District of Columbia			·		•		
To:						Total Fun	nds: 52,704

Description: Provides capitalized access fees in the form of long term and related capital improvements on the railroad systems that VRE operates on, railroad systems owned by Amtrak, CSX, and Norfolk Southern.

DRAFT 10/7/2016

NORTHERN VIRGINIA TRANSPORTATION IMPROVEMENT PROGRAM CAPITAL COSTS (in \$1,000)

FY 2017 - 2022	2	22	20	_	7	1	0	2	Υ	F
----------------	---	----	----	---	---	---	---	---	---	---

				~ (¥ .,cc	-,					
	Source	Fed/St/Loc	Previous	FY	FY	FY	FY	FY	FY	Source
			Funding	2017	2018	2019	2020	2021	2022	Total
TIP ID: 5503 Agency ID: TIPGRP001	Title: Construct	ion: Bridge Reha	bilitation/R	eplacement/l	Reconstructi	on	Complete:	Total (Cost: \$3 :	22,673
Facility: District-wide Bridges	AC 4	85/15/0		9,714 c	29,818 c					39,532
From: To:	BR 1	90/10/0		1,752 c	837 c					2,589
	BR 3	100/0/0			200 a					200

Total Funds: 42,321

Description: TIP Grouping project for Construction: Bridge Rehabilitation/Replacement/Reconstruction. See CLRP for the derivation of STIP Grouping and how they are part of the TIP. Individual projects within STIP Group are shown on Appendix A.

NORTHERN VIRGINIA TRANSPORTATION IMPROVEMENT PROGRAM CAPITAL COSTS (in \$1,000)

FY 2017 - 2022

		<u> </u>	AL COSTS	γ (111 φ 1,000	-					
	Source	Fed/St/Loc	Previous Funding	FY 2017	FY 2018	FY 2019	FY 2020	FY 2021	FY 2022	Source Total
TIP ID: 5506 Agency ID: TIPGRP003	Title: TIP Grouping	project for (Complete:	Total		32,121
Facility: Safety/ITS/Operational Projects	AC	95/5/0	onstruction.	507 a	895 a	iipiove	Complete.	Total	203t. 40	29,034
From: Districtwide	,	00/0/0		711 b	1,142 b					20,00
То:				15,070 c	10,709 c					
	AC 1	86/14/0		649 a	894 a					1,543
	AC 2	83/17/0		1,008 b						1,008
	AC 3	85/15/0		189 a						189
	AC Conversion	80/20/0		700 a	560 a					1,260
	AC Conversion 1	81/19/0		1,209 c	736 c					1,945
	BR	80/20/0		769 b						769
	CMAQ	75/25/0		107 a	107 a					214
	CMAQ 1	81/19/0		11,263 c						11,263
	CMAQ 2	74/26/0		108 a	108 a					216
	EB/MG	80/20/0		387 b						387
	EB/MG 1	81/19/0		840 c	679 c					1,519
	EB/MG 2	84/16/0		109 c						109
	HSIP	98/2/0		9,379 с	2,044 c					11,423
	HSIP 1	52/48/0		96 a						96
	HSIP 2	100/0/0		999 b						999
	IM	94/6/0		3,581 c						3,581
	NHPP	100/0/0		47 c						47
	RSTP	80/20/0		2,601 b	7,005 c					11,754
				2,148 c						
	RSTP 1	79/21/0		1,957 a	760 a					2,717
	State	0/100/0			300 a					300
		-		-					_	

NORTHERN VIRGINIA TRANSPORTATION IMPROVEMENT PROGRAM CAPITAL COSTS (in \$1,000)

FY 2017 - 2022

Source	Fed/St/Loc	Previous Funding	FY 2017	FY 2018	FY 2019	FY 2020	FY 2021	FY 2022	Source Total
State/Local	0/50/50			300 a		1	l	l	1,550
				1,250 b					
STP	100/0/0		40 b						2,667
			2,627 c						
STP 1	83/17/0		31 a	542 a					573
STP 3	80/20/0		22,334 c	16,092 c					38,426
STP 6	84/16/0		967 b	2,700 b					3,667
STP 7	98/2/0		835 c						835
STP/E	80/20/0		41 b						41

Total Funds: 128,132

Description: TIP Grouping project for Construction: Safety/ITS/Operational Improvements. See Appendix A for specific projects and UPC information.

		project for	Construction: Transportation Enhancement By	Complete:	Total Cost:	\$112,321
Facility: Transportation Enhancement Byway Non-Tra	AC	80/20/0	496 c			496
From: NoVA District To:	AC Conversion	80/20/0	79 c			79
	BR	80/20/0	380 c			380
	CMAQ	80/20/0	559 c			559
	RSTP	80/20/0	1,000 a 335 a			6,050
			151 b			
			4,564 c			
	State	0/100/0	100 a 50 b			150
	State/Local	100/0/0	100 a			100
	STP	80/20/0	1 c 1 c			2

Total Funds: 7,816

Description: TIP Grouping project for Construction: Transportation Enhancement Byway Non-Traditional. See CLRP for the derivation of STIP Grouping and how they are part of the TIP. See Appendix A to see individual projects within this STIP Group.

To:

NORTHERN VIRGINIA TRANSPORTATION IMPROVEMENT PROGRAM CAPITAL COSTS (in \$1,000)

FY 2017 - 2022

		Source	Fed/St/Loc	Previous Funding	FY 2017	FY 2018	FY 2019	FY 2020	FY 2021	FY 2022	Source Total
TIP ID: 5524	Agency ID: TIPGRP005	Title: TIP Gro	ouping project for Pr	reventive M	aintenance a	ınd System I	Preservati	Complete:	Total (Cost: \$3	41,997
	ve Maintenance and System Pres	erv STP	100/0/0		17,265 c	19,132 c					36,397
From: NoVA D	ISTRICT								7	otal Funds:	26 207

Description: This listing covers a number of projects/programs througout Northern Virginia District. The nature/scope of these projects are Preventive Maintenance and System Preservation.

These projects have been determined to be exempt from conformity requirements and are eligible for a Categorical Exclusion (CE) under NEPA and hence may be grouped as per April 9, 2008 MOA between FHWA, FTA, VDOT & VDRPT which was subsequently adopted by the NCR-TPB. Individual projects within the STIP Group are found in Appendix A.

TIP ID: 5525 Agency ID: TIPGRP006	Title: TIP Group	ing for Preventive I	Maintenance for Bridges	Complete:	Total Cost:	\$184,481
Facility: Bridges	STP/E	100/0/0	2,905 c 3,047 c			5,952
From: NoVA District	-				Total Fun	ds: 5,952

Description: TIP Grouping for Preventive Maintenance for Bridges. See CLRP for the derivation of STIP Grouping and how they are part of TIP. See Appendix A for listing of individual STIP Grouped projects.

TIP ID: 5526 Agency ID: TIPGRP007	Title: TIP Group	Title: TIP Grouping project for Maintenance: Traffic and Safety Operations Complete:							
Facility: Traffic and Safety Operations	STP 1	100/0/0	4,047 c 4,278 c			8,325			
From: NoVA District					T-1-15	.1- 0.005			
To:					Total Fund	ds: 8,325			

Description: TIP Grouping project for Maintenance: Traffic and Safety Operations. See CLRP for the derivation of STIP Grouping and how they are part of TIP. Individual projects within the STIP Group are found in Appendix A.

TIP ID: 5601	Agency ID: PRTC0004	Title: PRTC - Prever	ntive Mainte	enance		Complete: 2040 Total Cost:					
Facility: From:		Sect. 5307	80/0/20	5,095 c	1,513 c	1,600 c	1,650 c	1,700 c	1,750 c	8,213	
To:		Sect. 5337-SGR	80/0/20	1,917 c	1,157 c	1,300 c	1,450 c	1,600 c	1,650 c	7,157	
		Sect. 5339	80/0/20		161 c	177 c	194 c	213 c	234 c	979	
		STP	80/16/4		938 c					938	
									Total Funds:	17,287	

Description: Maintenance of the Omniride and Omnilink fleet.

TIP ID: 5707 Agency ID: PRTC0006	Title: PRTC Security Enhancements	Title: PRTC Security Enhancements					
Facility: PRTC Transit Center	Sect. 5307 80/16/4	15 c	16 c	17 c	17 c	18 c	83
From: To:						Total Funds:	83

Description: Ongoing

Improves safety and security at the PRTC Transit Center. Grantees must certify that at least 1% of Formula funding received each fiscal year is being used for transit security projects. Projects include cameras, additional lighting, drills, communications systems, facility access, System Safety Security Plan, etc.

FY	201	7 -	2022
----	-----	-----	------

		Source	Fed/St/Loc	Previous Funding	FY 2017	FY 2018	FY 2019	FY 2020	FY 2021	FY 2022	Source Total
TIP ID: 5965	Agency ID: 104323	Title: Boundary	Chanel Drive Mo	difications				Complete:	2020 Total (Cost:	\$9,335
Facility:		AC	0/100/0		5,537 c						5,537
From: To:		Local	0/0/100								
		REVSH	0/50/50		1,458 c						1,458

Total Funds: 6.995

Description: This project involves modifications to the intersection of Boundary Channel Drive and Old Jefferson Davis Highway immediately off of the I-395/Boundary Channel Drive Interchange. The project is part of the County's Long Bridge Park redevelopment initiative which includes the consgtruction of a large regional aquatic Center.

TIP ID: 6041	Agency ID: T11802	Title: Virginia State	wide Vehicle	Fuel Conver	Complete:	Total Cost:			
Facility:		AC	80/20/0						_
From: To:		AC Conversion	80/20/0		1,227 c	600 c			1,827
		CMAQ	80/20/0	1,130 c					
								Total Funds:	1,827

Description: The project is for implementing the Statewide Vehicle Fuel Conversion Program.

TIP ID: 6080 Agency ID: 103	707 Title: Jones Branch	h Drive Conne	Complete:	Total Cost:	\$56,000	
Facility: Scotts Crossing Rd	AC Conversion	80/20/0	7,594 c			7,594
From: Dolly Madison Blvd			,			·
To: Jones Branch Dr					Total Fund	ds: 7,594

Description: The proposed connector is intended to provide a connection between Route 123 and the I-495 Express Lane (HOV/HOT lanes) ramps. By building this connection, the project will connect ROute 123 via the extended Scotts Crossing Rd, ultimately to Jones Branch Dr since the segment between i-495 Express lane (HOV/HOT lanes) ramps and Jones Branch Dr is currently being built as part of the I-495 Express lane (HOV/HOT lanes) project.

TIP ID: 6203 Agency ID: 102895	Title: Sycolin Ro	ad				Complete:	Total Cost:	\$13,500
Facility: Sycolin Road From: Tolbert lane	AC	100/0/0			3,481 c			3,481
To: Leesburg S Corporate Limits	REVSH	0/50/50	1,000 a		3,500 c			3,500
	RSTP	80/20/0		2,019 c				2,019
							Total Funda	s: 9,000

Description: Widen Sycolin Road from two to four lanes between the above cited limits. This segment is part of a larger project included in the regional air quality conformity analysis (VU33: Widen Sycolin Rd. between VA 7/US 15 Bypass and Leesburg SCL).

FY 2017 - 2022

	Source	Fed/St/Loc	Previous Funding	FY 2017	FY 2018	FY 2019	FY 2020	FY 2021	FY 2022	Source Total
TIP ID: 6247 Agency ID: 5559 Tit	le: Rolling Road						Complete: 2	019 Total	Cost: \$	35,199
Facility: VA 638 Rolling Road From: VA 286 Fairfax Co. Pkwy (0.369 mi N. of Pky	AC	100/0/0			1,580 c					1,580
To: VA 644 Old Keene Mill Road	CMAQ	80/20/0								
	NVTA-BOND	0/100/0								
	REVSH	0/100/0			4,204 c					4,204
	RSTP	80/20/0			3,500 c					3,500
								7	Total Funds:	9,284

Description: Widening to 4 lanes - PE Only

 TIP ID: 6248
 Agency ID: 102905
 Title: Rolling Road Widening
 Complete:
 Total Cost:
 \$25,500

 Facility: VA 638 Rolling Road From: VA 5297 Delong Dr. To: VA 4502 Fullerton Rd.
 RSTP
 80/20/0
 3,500
 3,500
 3,500
 3,500
 3,500
 3,500
 3,500
 3,500
 3,500
 3,500
 3,500
 3,500
 3,500
 3,500
 3,500
 3,500
 3,500
 3,500
 3,500
 3,500
 3,500
 3,500
 3,500
 3,500
 3,500
 3,500
 3,500
 3,500
 3,500
 3,500
 3,500
 3,500
 3,500
 3,500
 3,500
 3,500
 3,500
 3,500
 3,500
 3,500
 3,500
 3,500
 3,500
 3,500
 3,500
 3,500
 3,500
 3,500
 3,500
 3,500
 3,500
 3,500
 3,500
 3,500
 3,500
 3,500
 3,500
 3,500
 3,500
 3,500
 3,500
 3,500
 3,500
 3,500
 3,500
 3,500
 3,500
 3,500
 3,500
 3,500
 3,500
 3,500
 3,500

Description: Widen to 4 lanes - total of 1.12 miles

Between Delong Rd. and 0.01 mi N. of Fullerton Rd.

TIP ID: 6256 Agency ID: 104380	Title: Evergreen M	ill Road Widening	Complete:	Total Cost:	\$11,300		
Facility: VA 621 Evergreen Mill Road	State/Local	0/98/2	351 a	649 a			1,000
From: US S. King Street							
To: City Corp. Limits						Total Fun	ds: 1,000

Description: Widening Evergreen Mill Road to 4 Lanes

TIP ID: 6265 Agency ID: 103222 [T1161	Title: I-95 HOV/HOT	Lanes Debt Service			Complete:	Total Cost:	\$112,940
Facility: I 95 Interstate 95	AC	100/0/0					
From: Garrisonville Rd. To: 1 mi. N. of Edsall Rd.	AC Conversion 1	100/0/0	7,808 c	7,458 c			15,266
						Total Fun	ds: 15,266

Description: Debt service

TIP ID: 6281 Agency ID: 106274	Title: Springfield	CBD Commuter Parking Gara	ge	Complete:	Total Cost:	\$58,236
Facility: 644 Old Keene Mill Road From:	CMAQ	80/20/0	37,789 c			37,789
To:	Local	0/0/100	11,838 c			11,838
	-					

Total Funds: 49,626

Description: Springfield CBD Commuter Parking Garage

FY	201	7 -	2022
----	-----	-----	------

	Source	Fed/St/Loc	Previous Funding	FY 2017	FY 2018	FY 2019	FY 2020	FY 2021	FY 2022	Source Total
TIP ID: 6296 Agency ID: 104303	Title: WIDEN RO	OUTE 1 TO SIX L			2016	2019	Complete:	Total		25,900
Facility: US 1 From: Feathersotne Rd.	AC	80/20/0			891 a	ı	•			891
To: Mary's Way	RSTP	80/20/0			5,409 a	ı				5,409
								7	Total Funds	6/200

Description: Reduce congestion and improve safety by increasing capacity and providing multimodal facilities for pedestrians and bicycles.

TIP ID: 6298 Agency ID: 96721	Title: Route 28 Wi	dening			Complete: 2017 Total Cost:	13,778
Facility: VA 28 Nokesville Rd From: Godwin Drive	AC	80/20/0	488 c	488 c		976
To: City Southern Corporate Limits	NVTA-BOND	0/100/0	3,294 c			3,294
	REVSH	50/50/0	2,538 c			2,538
	RSTP	80/20/0	2,908 c			2,908
					Total Funds:	9,716

Description: Widen to six lanes

TIP ID: 6301 Agency ID: 99478	Title: Route 7 - V	Viden to Six Lanes		Complete:	Total Cost:	\$11,000
Facility: RT 7 Leesburg Pike	RSTP	80/20/0	1,200 b			1,200
From: Reston Ave. (mm 51.5)			,			· · · · · · · · · · · · · · · · · · ·
To: Reston Parkway (mm 52)					Total Fund	ds: 1,200

Description: Increase capacity and safety by widening Route 7 to six lanes and correcting existing profile deficiencies. Increase mobility by providing pedestrian and bicycle facilities.

TIP ID: 6316 Agency ID: 76256	Title: Colchest	er Road - RTE 612		Complete:	Total Cost:	\$445,000
Facility: VA 612 Colchster Road	AC	100/0/0	60 a			60
From: VA 641 Chapel Road					T-1-15	
To: VA 641 0.24 Mile N. W. Of VA 641					Total Fun	ids: 60

Description: Reconstruct & Pave Gravel Road

TIP ID: 6320 A	Agency ID: T10671	Title: VRE Rippon F	Platforms			Complete:	Total Cost:	\$10,890
Facility: US 1	al Dáir	AC	100/0/0	3,034 c				3,034
From: Farm Cre To: Rippon B		AC Conversion	80/20/0		1 c			1
		CMAQ	80/20/0	5,755 c				5,755
							Total Fund	s: 8,790

Description: Project includes additional funding for environmental review, PE/final desing and construction to lengthen the exisitng platform at the VRE RIppon station from 400 feet to 650 feet and extend the canopy by 100 feet and desing and construction of a second, 650 platform, canopy and elevator.

FY 2017 - 2022

		Source	Fed/St/Loc	Previous	FY	FY	FY	FY	FY	FY	Source
				Funding	2017	2018	2019	2020	2021	2022	Total
TIP ID: 6328	Agency ID:	Title: Aminities						Complete:	Total Co	st:	9,364
Facility:		AC Conversion	90/10/0		958 c	524 c					1,482
From: To: Description:									Tota	al Funds:	1,482
TIP ID: 6330	Agency ID:	Title: Transit Rides	sharing					Complete:	Total Co	st· \$2	20,431
Facility:	Agency ID.	AC Conversion	85/15/0		4,850 a	4,917 a		Complete.	10101 00	J 4 -	9,767
From: To:									Tota	al Funds:	9,767
Description:											
TIP ID: 6331	Agency ID:	Title: Transit: Veh	icles					Complete:	Total Co	st: \$2	27,559
Facility:		AC Conversion	85/15/0		1,317 c	8,414 c					9,731
From: To: Description:									Tota	al Funds:	9,731

TIP ID: 6332 Agency ID: 104374	Title: Wellingt	on rd. Overpass Phase	II	Complete:	Total Cost:	\$60,000
Facility: Wellington Rd.	AC	100/0/0	1,000 a			1,000
From: Dean Drive					Tatal Francis	- 4.000
To: Dean Park Dr.					Total Funds	s: 1,000
Description: Improve emergency response to	imes, increase capacity	and safety and facilitate pe	destrian and bicycle access.			₫ %

See also CLRP# 1951.

TIP ID: 6333	Agency ID:	Title: Transit : Acce	ess		Complete:	Total Cost:	\$22,500
Facility:		AC	85/15/0				_
From:		AC Conversion	80/20/0	5.249 c			5,249
To:		AC Conversion	00/20/0	5,249 C			
						Total Funds	s: 5,249

Description:

FY 2017 - 2022

	Source	Fed/St/Loc	Previous Funding	FY 2017	FY 2018	FY 2019	FY 2020	FY 2021	FY 2022	Source Total
TIP ID: 6335 Agency ID: 76244	Title: VA 659 Reco	onstruct to 4 L	anes				Complete: 2	2015 Total	Cost: \$6	61,031
Facility: VA 659 Belmont Ridge Rd.	AC	100/0/0	1,600 a							
From: Va Hay Rd To: VA Gloucester Pkwy	Local	0/0/100	2,100 a							
	NVTA-BOND	0/100/0		13,805 c						13,805
	NVTA-BOND	100/0/0		13,805 c						13,805
	STP	80/20/0								
								7	otal Funds:	13,805

Description: Reconstruct VA 659 (Belomnt Ridge Rd) to 4 lanes Urban Collector

TIP ID: 6336 Agency ID: 104802	Title: TELEGRA	PH RD - RTE 611- WII	DEN TO 4 LANES (PE Only)	Complete:	Total Cost:	\$2,921
Facility: Telegaph Rd.	State	0/100/0	928 a 1,992 a			2,920
From: Prince William Parkway			,			
To: Minnieville Rd.					Total Funds:	2,920

Description: WIDEN TELEGRAPH RD TO 4 LANE DIVIDED SECTION WITH BIKE/PED FACILITIES. Associatated with CLRP project numbers 1931 and 1837.

TIP ID: 6347	Agency ID: 54911, 105239,	Title: I 66 Prelimina	ry Engineering for EIS		Complete: 2017 Total Cost:	\$55,656
Facility: I 66		AC	100/0/0	1,000 a		1,000
From: I 495		AC Conversion	100/0/0	500 a		500
To: VA 15		AC Conversion	100/0/0	500 a		
					Total Fi	ınds: 1500

Description: I-66 Study/Preliminary Engineering for EIS

TIP ID: 6361 Agency ID: 106025	Title: I-495 Norther	n Section SI	houlder Use De	ebt Service		С	omplete:	Total Cost:	
Facility: I-495	AC	100/0/0	20,704 c						
From: South of Old Dominion Drive Overpass To: George Washington Memorial Highway	AC Conversion	100/0/0		1,428 c	1,428 c	1,428 c	1,428 c		5,712
	NHPP	100/0/0	714 c						
								Total Funds:	5,712

Description: Debt service line item for I-495 Northern Section Shoulder Use. Associated with construction project UPC 105130.

FΥ	20	17	- 2	202	2
	ZU		- 4	·uz	_

	Source	Fed/St/Loc	Previous Funding	FY 2017	FY 2018	FY 2019	FY 2020	FY 2021	FY 2022	Source Total
TIP ID: 6362 Agency ID: 102891 and F	Title: Route 28 Me	trorail Station	(Innovation	Station)			Complete: 2	2018 Total	Cost:	\$83,000
Facility: 28 Innovation Station From: Silver Line at Route 28	CMAQ	80/20/0		2,085 c	7,166 c	1,773 c	45 c			11,069
To:	NVTA-BOND	0/100/0	48,000 c							
	NVTA-PAYGO	0/100/0	21,000 c							

Total Funds: 11,069

Description: This metrorail station, part of PH II of the Silver Line extension, is vital to support the increase in development that has been approved. It will include pedestrian and bicycle improvements, bus bays and bus stop improvements, and park-and-ride and kiss-and-ride facilities. There is \$69 million in prior years (FY 2014) NVTA funding allocated to this project.

TIP ID: 6402 Agency ID: VRE0018	Title: Phase II - W	ork related poto	mac shores station		Complete:	Total Cost:	
Facility: CSX RF&P Rail Corridor	State/Local	0/50/50	10,000 c	10,800 c	10,000 c		30,800
From: CF 557 Hamilton Interlocking (HA)			•		,	T- 4-1 F 4-	00.000
To: CF 1063 Control Point Slaters Lane (C	CP)					Total Funds:	30,800

Description: Track, Signal and Switch work and second platforms that support capacity expansion, operational flexibility and service expansion for the VRE Potomac Shores Station

TIP ID: 6404	Agency ID:	Title: VRE Station	s and Facilities	Complete:	Total Cost:		
Facility:		AC Conversion	80/15/0	4,923 c			4,923
From:						Total Funda	4.022
To:						Total Funds:	4,923

Description: Additions of 2nd platforms, signage, related improvments at various VRE stations

TIP ID: 6429	Agency ID: 104300	Title: Rogues I	Road Reconstruction		Complete: 2020	Total Cost:	\$9,391
Facility: Rogue	es Road	STP	80/20/0	1,250 b			1,250
From: Fauqu	ier/Prince William County Line	-		,		To tal Formula	
To: RT 60	5					Total Funds:	1,250

Description: Reconstruction without added capacity. Reconstruct and widen travel lanes and shoulders, improve drainage and safety of road and minimize maintenance.

TIP ID: 6446 Agency ID: 104303	Title: Route 1 Wide	ning from Feath	erstone Road to Mary's Way	Complete: 2019	Total Cost:	\$96,391
Facility: US 1 Route 1 From: Featherstone Road	AC Conversion	80/20/0	5,185 b			5,185
To: Mary's Way	NHPP	100/0/0				
	NVTA-PAYGO	0/100/0				
	RSTP	80/20/0				

Total Funds: 5,185

Description: Widen from a 4 lane undivided highway to a 6 lane divided highway

	Source	Fed/St/Loc	Previous Funding	FY 2017	FY 2018	FY 2019	FY 2020	FY 2021	FY 2022	Source Total
TIP ID: 6447 Agency ID: -16861	Title: Belmont Ric	lge Road (Rou	te 659), Sou	th of the Dul	lles Greenwa	ау	Complete: 2	2018 Total	Cost: \$	19,500
Facility: VA 659 Belmont Ridge Road From: VA 625 Truro Parish Road To: VA 645 Croson Road	Local	0/0/100		1,080 a 1,283 b 14,600 c						16,963
	NVTA-BOND	0/100/0		19,500 c						19,500
								7	Total Funds:	36.463

Description: Widen from a substandard 2-lane rural section to a 4-lane arterial standard with the appropriate auxiliary turn lanes and signalization

TIP ID: 6450 Agency ID: 108720	Title: VA Route 28	Widening (Pri	ince William County Line to Route 29)	Complete: 2020	Total Cost:	\$68,829
Facility: VA 28 Centreville Road	AC	100/0/0	2,072 b			2,072
From: PW County Line To: Old Centreville Road	NHPP	100/0/0				
	NVTA-PAYGO	0/100/0				
	REVSH	0/50/50	4,351 b			4,351
					Total Funds:	6,423

Description: Widen from 4 to 6 lanes including intersection improvements and pedestrian/bicycle facilities.

TIP ID: 6457 Agency ID: 106652	Title: Route 28 Wi	dening (SB fro	om the Dulles Toll Road to Route 50)	Complete: 2017 Total Co	st: \$2 (0,000
Facility: VA 28 Sully Road	NVTA-BOND	0/100/0	5,215 c			5,215
From: VA 267 Dulles Toll Road	-		-,			
To UO 50 Lead Indiana Managarati Palana				Tota	al Funds:	5,215

To: US 50 Lee Jackson Memorial Highway Description: Widening from 3 to 4 lanes

 TIP ID: 6512
 Agency ID: 108337
 Title: I-66 Inside the Beltway Tolling Systems Integration
 Complete: 2017
 Total Cost: \$25,000

 Facility: I-66 From: I-495
 AC
 0/100/0
 20,000 c
 20,000 c
 20,000 c

To: Route 29 Near Roslyn, Arlington County

Description: Design, build, operate, & maintain rush hour tolling systems to manage traffic in I-66 Corridor

TIP ID: 6513 Agency ID: 108336	Title: I-66 Insi	de the Beltway Tolling	Infrastructure		Complete: 2017 Total Cost:	\$30,000
Facility: I-66	AC	0/100/0	1.000 b	24,000 c		25,000
From: I-495	-		,	,		•
T D (00M D A (0)					Total Fur	nds: 25,000

To: Route 29 Near Roslyn, Arlington County

Description: Construct tolling gantries, signage, and related on I-66 inside the Beltway

20,000

Total Funds:

FY 2017 - 2022	2	22	20	_	7	1	0	2	Υ	F
----------------	---	----	----	---	---	---	---	---	---	---

					,					
	Source	Fed/St/Loc	Previous	FY	FY	FY	FY	FY	FY	Source
			Funding	2017	2018	2019	2020	2021	2022	Total
TIP ID: 6519 Agency ID: 99478	Title: RTE 7 CO	RRIDOR IMPROV	EMENTS H	IB 2 FY17			Complete:	2022 Total	Cost: \$13	35,872
Facility: RT 7 Leesburg Pike	AC	0/100/0		17,668 b						17,668
From: Reston Ave										
To: Jarrett Valley Drive	RSTP	20/80/0		9,331 b						9,331
								-	F- (-1 F	000

Total Funds: 26,999

Description: Rt 7 Corridor Improvements to add one travel lane both EB and WB; upgrade intersections; and construct pedestrian and bicycle facilities EB and WB.

TIP ID: 6537 Agency ID: 105521	Title: Widen Ea	st Spring Street			Complete: 2019 Total Cost:	\$6,705
Facility: Spring Street From: Herndon Parkway	AC	100/0/0				
To: Fairfax County Parkway	AC 1	100/0/0	2,000 b	4,000 c		6,000
	AC 1	96/4/0	2,000 b	4,000 c		6,000
					Total Fur	nds: 6,000

Description: Widen Spring Street from 4 lanes to 6 lanes, FXCO PKWY ramp improvements, intersection improvements, sidewalk

TIP ID: 6539 Agency ID: 106917	Title: RTE 7 CC	RRIDOR IMPROVEME	NTS	Complete: 2024 Total Cost: \$	98,000
Facility: VA 7 Leesburg Pike	AC	0/100/0	957 a		957
From: Reston Avenue To: 500 ft. E of Colvin Forest Drive	RSTP	80/20/0	43 a		43
				Total Funds:	1,000

Description: Phase 2 for Rt 7 Corridor Improvements to add one travel lane both EB and WB; upgrade intersections; and construct pedestrian and bicycle facilities EB and WB

Reconstruction w/ Added Capacity - FROM: Reston Avenue TO: 500 ft. E of Colvin Forest Drive (3.2500 MI)

TIP AMD - add \$34,658 (RSTP) & \$956,677 (AC-Other GARVEE) FFY17 PE phase. (Ico 9/27/16)

child project of UPC 99478

TIP ID: 6540 Agency ID: 108826	Title: Transfor n	n 66 Outside of Bel	tway	Complete: 2021	Total Cost:	\$600,000
Facility: I 66	AC	0/100/0	300,000 c			300,000
From: US 15 Haymarket			·		T-1-15-	
To: I 495 Beltway					Total Fu	nds: 300,000

Description: The Transform 66 Outside the Beltway Project is a multimodal project which will provide 2 Express Lanes & 3 general purpose lanes in each direction, with a median width designed to accommodate future high quality transit.

- Bicycle/Pedestrian Accommodations Included

DRAFT 10/7/2016

NORTHERN VIRGINIA TRANSPORTATION IMPROVEMENT PROGRAM CAPITAL COSTS (in \$1,000)

FY 2017 - 2022

		Ο /(1.11	AL 00011	ο (φ.,σος	'					
	Source	Fed/St/Loc	Previous	FY	FY	FY	FY	FY	FY	Source
			Funding	2017	2018	2019	2020	2021	2022	Total
TIP ID: 6541 Agency ID: 107947	Title: NEABSCO M	ILLS ROAD - V	Widen to 4 la	anes			Complete: 2	2018 Total (Cost: \$	26,300
Facility: Neabsco Mills Road	AC	80/20/0		453 b						453
From: Smoke Court To: US 1 Jefferson Davis Highway	AC Conversion	80/20/0			453 b					453
	REVSH	50/50/0		2,000 b						2,000
	RSTP	80/20/0		1,700 a						3,548
				1,848 b						
	-							7	otal Funds:	6,454

Description: Widen Neabsco Mills Road to 4 lanes between Smoke Ct (S. of Dale Blvd) and Route 1.

WASHINGTON METROPOLITAN AREA TRANSIT AUTHORITY

FY 2017-2022 TIP Tables

Draft for Public Comment October 13, 2016



FY 2017 - 2022

		Source	Fed/St/Loc	Previous Funding	FY 2017	FY 2018	FY 2019	FY 2020	FY 2021	FY 2022	Source Total
TIP ID: 5853	Agency ID:	Title: Rail Cars - Re	placement, R	ehabilitatio	n, Expansion	, & Enhance	ments				
Facility: From:		Local	0/0/100		5,380 e						5,380
To:		PRIIA	50/0/50		124,349 e	172,539 e	158,438 e	141,875 e			597,200
		Sect. 5307	80/0/20								
		Sect. 5337-SGR	80/0/20		110,000 e	25,663 e	1,426 e	36,439 e			173,529
		WIP	0/0/100								
		·								Tatal Francis	770 400

Total Funds: 776,109

Description: Provides funds for:

- a. Replacement of Rail Cars: replacement of the rail fleet, including the 1000-Series and 4000-Series rail cars.
- b. Rehabilitation of Rail Cars: mid-life rehabilitation of rail fleet.
- c. Rail Fleet Expansion: expansion of the rail fleet to meet ridership growth.
- d. Rail Enhancements: enhancements to the rail fleet that improve safety, reliability, and passenger comfort.

TIP ID: 5854	Agency ID:	Title: Buses - Repla	cement, Reh	abilitation, Expansion, &	k Enhanceme	nts		
Facility: From:		CMAQ	80/0/20	808 e	6,911 e	7,399 e	4,500 e	19,618
To:		Local	0/0/100	900 e	1,728 e	5,211 e	38,483 e	46,321
		Sect. 5307	80/0/20	135,326 e	124,866 e	156,046 e	132,212 e	548,450
		Sect. 5337-SGR	80/0/20		4,283 e	4,283 e	4,283 e	12,849
		Sect. 5339	80/0/20	10,549 e	12,199 e	12,199 e	10,699 e	45,645

Total Funds: 672,883

Description: Provides funds for

- a. Replacement of Buses: replacement of the bus fleet.
- b. Rehabilitation of Buses: mid-life rehabilitation of the bus fleet.
- c. Bus Enhancements: purchase and/or replacement of equipment that upgrades or enhances the capability of the bus fleet.
- d. Bus Fleet Expansion: expansion of the bus fleet to meet ridership growth.

FY 2017 - 2022

		:	Source	Fed/St/Loc	Previous Funding	FY 2017	FY 2018	FY 2019	FY 2020	FY 2021	FY 2022	Source Total
TIP ID: 5855	Agency ID:	Title:	MetroAcces	s and Service \	/ehicles							
Facility: From:		L	ocal	0/0/100				24,319 e				24,319
To:		S	Sect. 5307	80/0/20		10,941 e	22,907 e		25,119 e			58,967
		V	VIP	100/0/0		10,000 e						10,000
		_									Total Funds:	93,286

Description: Provides funds for

a. MetroAccess Vehicles: purchase/ replacement of Metro Access vehicles.

b. Replacement of Service Vehicles: purchase/ replacement of vehicles that will be used Authority-wide for service activities.

TIP ID: 5856	Agency ID:	Title: Rail Line Segn	nent Rehabilitat	ion				
Facility: From:		Local	0/0/100	8,812 e				8,812
To:		PRIIA	50/0/50	50,002 e	40,582 e	45,722 e	64,632 e	200,938
		Sect. 5337-SGR	80/0/20	29,005 e	9,000 e	4,873 e		42,878
		Section 5324	75/0/25	9,500 e	3,752 e			13,252
		WIP	0/0/100					

Total Funds: 265,879

Description: Provides funds for rehabilitation of segments of Metrorail system, particularly the Red, Orange and Blue lines.

TIP ID: 5857 Agency	y ID: Title	: Bus Garages -	Systemwide Maintenan	ce, Expansion	, Rehabilitat	ion, and Rep	lacement	
Facility: From:		Local	0/0/100	1,455 e	18,852 e	11,469 e	8,000 e	39,776
To:		Sect. 5307	80/0/20	27,470 e	19,189 e	13,032 e	8,500 e	68,190
		Sect. 5337-SGR	80/0/20					
		WIP	0/0/100	26,871 e				26,871

Total Funds: 134,837

Description: Provides funds for:

a. Rehabilitation and Replacement of Bus Garages: upgrades, rehabilitation, and/or replacement of bus garages and maintenance facilities, including the rehabilitation of the Bladensburg bus facility and the replacement of the Southern Avenue, Royal Street (Cinder Bed Road), Shepard Parkway bus garages.

b. Maintenance of Bus Garages: maintenance of bus garages/maintenance facilities.

c. Expansion of Bus Garages: expansion of bus garages to meet storage and maintenance needs of growing fleet.

FY 2017 - 2022

		Source	Fed/St/Loc	Previous Funding	FY 2017	FY 2018	FY 2019	FY 2020	FY 2021	FY 2022	Source Total
TIP ID: 5858	Agency ID:	Title: Systems and	Technology		<u>'</u>						
Facility:		Local	0/0/100		50,317 e	69,312 e	58,602 e	61,300 e			239,531
From: To:		PRIIA	50/0/50		2,445 e						2,445
		Sect. 5307	80/0/20				2,846 e	10,691 e			13,537
		Sect. 5333(b)	80/0/20			6,872 e					6,872
		Sect. 5337-SGR	80/0/20		1,521 e		38,035 e	23,784 e			63,340
		WIP	0/0/100		14,750 e						14,750
										Total Funds:	240 474

Total Funds: 340,474

Description: Provides funds for

a. Rail Power Systems: upgrade of rail system's power supply.

b. Operations Support Software: purchase and/or replacement of software that supports the transit system.

c. Business Support Software & Equipment: purchase and/or replacement of software and equipment that supports the agency's mission.

d. Rail Fare Equipment: purchase and/or replacement of fare equipment for the transit system.

TIP ID: 5859	Agency ID:	Title: Track and Stru	uctures					
Facility: From:		Local	0/0/100	7,799 e		64 e		7,863
From: To:		PRIIA	50/0/50	52,194 e	50,628 e	63,402 e	56,798 e	223,022
		Sect. 5307	80/0/20	10,000 e				10,000
		Sect. 5337-SGR	80/0/20	31,870 e	28,491 e	18,138 e	28,513 e	107,011

Total Funds: 347,896

Description: Provides funds for:

a. Track Rehabilitation: maintain and rehabilitate track and track infrastructure including aerial structures.

b. Station/Tunnel Rehabilitation: repair of water leaks in stations, vent shafts, air ducts, tunnels, tunnel liners, and other areas in the system.

FY	201	7 -	20	22
----	-----	-----	----	----

	Source	Fed/St/Loc	Previous Funding	FY 2017	FY 2018	FY 2019	FY 2020		Source Total
ΓΙΡ ID: 5860 Agency ID:	Title: Passenger F	acilities							
Facility:	ARRA/TIGER	100/0/0							
From: To:	Local	0/0/100		25,448 e	5,129 e	2,715 e	2,992 e		36,284
	PRIIA	50/0/50		43,934 e	23,021 e	32,438 e	36,696 e		136,089
	Sect. 5307	80/0/20			6,231 e	2,741 e	4,643 e		13,614
	Sect. 5309-B	80/0/20							
	Sect. 5317	80/0/20							
	Sect. 5337-SGR	80/0/20		11,647 e	91,951 e	91,065 e	64,644 e		259,306
	WIP	0/0/100		6,761 e					6,761
								Total F.	

Total Funds: 452,054

Description: Provides funds for

- a. Elevator/ Escalator Facilities: rehabilitation of elevator and escalators and expansion of elevator capacity.
- b. Maintenance of Rail Station Facilities: upgrade, rehabilitation, and/or replacement of station area components.
- c. Bicycle/ Pedestrian Facilities: rehabilitation, replacement and expansion of bicycle and pedestrian facilities.
- d. Rail Station Capacity/ Enhancements: expand the capacity of rail stations, improve passenger access, and protect exposed assets.
- e. Bus Priority Corridor Improvements: bus stops, runningway enhancements, street operations management and safety strategies to produce more reliable bus.
- f. Rail Station Equipment: purchase of equipment to be used in rail stations, including police emergency management equipment and other related.

TIP ID: 5861	Agency ID:	Title: Maintenance E	Equipment						
Facility: From:		Local	0/0/100	80	2 e 41,428	e 35,820 e	15,805 e		93,855
To:		PRIIA	50/0/50						
		Sect. 5307	80/0/20		3,665	e			3,665
		Sect. 5337-SGR	80/0/20		3,627	e 9,512 e	12,224 e		25,363
								Total Fundar	422 002

Total Funds: 122,883

Description: Provides funds for

- a. Rail Maintenance Equipment: purchase and/or replacement of equipment to maintain the rail system.
- b. Bus Repair Equipment: purchase and/or replacement of repair equipment.
- c. Business Facilities Equipment: purchase and/or replacement of equipment that supports the business process of the agency.

FY 2017 - 2022

		Source	Fed/St/Loc	Previous Funding	FY 2017	FY 2018	FY 2019	FY 2020	FY 2021	FY 2022	Source Total
TIP ID: 5862	Agency ID:	Title: Other Suppor	t Facilities								
Facility:		Local	0/0/100		2,564 e	15,430 e	3,284 e	6,100 e			27,378
From: To:		Sect. 5307	80/0/20			1,733 e	5,000 e				6,733
		Sect. 5337-SGR	80/0/20				2,555 e				2,555
		WIP	0/0/100								
		-								Total Funds:	36,665

Description: Provides funds for:

a. Business Support Facilities: facilities that support business operations functions.

b. Metro Transit Police Department (MTPD) Support Facilities Rehabilitation: upgrade and rehabilitation of MTPD facilities.

c. MTPD Support Facilities Expansion: expansion of MTPD to meet new ridership and facility demands, to include the new District 2, police training facility, and special operations division facility.

TIP ID: 5863	Agency ID:	Title: Credit Facility							
Facility: From:		Local	0/0/100	6,104 e	3,500 e	2,500 e	2,500 e		14,604
To:		Sect. 5307	80/0/20			1,500 e			1,500
		Sect. 5339	80/0/20				1,500 e		1,500
								Total Funds:	17,604

Description: Provides funds to maintain a line of credit to meet cash flow needs.

TIP ID: 5866	Agency ID:	Title: Rail Yards - S	Systemwide Ma	aintenance, Expansion, R	ehabilitation and Re	olacement	
Facility: From:		Local	0/0/100	4,924 e			4,924
To:		PRIIA	50/0/50	24,076 e	13,231 e		37,307
		Sect. 5337-SGR	80/0/20				
						Total Funds:	42,231

Description: Provides funds for

a. Maintenance of Rail Yards: maintenance and/or rehabilitation of rail maintenance yards.

b. Rail Maintenance Facilities: construction and/or replacement of rail maintenance facilities.

DRAFT 10/7/2016

WASHINGTON METROPOLITAN AREA TRANSIT AUTHORITY TRANSPORTATION IMPROVEMENT PROGRAM CAPITAL COSTS (in \$1,000)

FY 2017 - 2022

	Source	Fed/St/Loc	Previous Funding	FY 2017	FY 2018	FY 2019	FY 2020	FY 2021	FY 2022	Source Total
TIP ID: 5867 Agency ID:	Title: Facilities Main	ntenance Sup	port – Syste	emwide Supp	oort Equipme	nt, Environi	mental Com	pl Projects	and Adm Su	upport
Facility:	DHS	100/0/0		871 e						871
From: To:	Local	0/0/100		7,631 e	5,792 e	6,651 e	7,830 e			27,904
	PRIIA	50/0/50								
	Sect. 5307	80/0/20			2,500 e	3,000 e	3,000 e			8,500
	Sect. 5337-SGR	80/0/20								
	WIP	0/0/100								
								-	F- 1-1 F1-	07.075

Total Funds: 37,275

Description: Provides funds for:

a. Environmental Compliance Projects: facility or equipment upgrades and/or replacements required to comply with environmental regulatory requirements or directives.

b. Maintenance Bus & Rail Facilities: upgrades, rehabilitation, and/or replacements of systemwide support equipment, financial planning and project administration, to include a new test track, railcar commissioning facility and New Carrollton Yard capacity improvements.

FY 2017-2022 TIP

Regional Financial Summary

Draft for Public Comment October 13, 2016



DRAFT October 7, 2016

Table 1A
DISTRICT OF COLUMBIA
FY 2017-2022 TRANSPORTATION IMPROVEMENT PROGRAM
Financial Summary (in \$Millions)

	201	7	201	8	2019-2	2020	2021-2	022	2017-2022
Source	Federal	Total	Federal	Total	Federal	Total	Federal	Total	
Title I - FHWA									
Congestion Mitigation and Air Quality Improvement Program	12.21	15.26	2.49	3.11	12.19	15.24			33.61
Demonstration Funding	0.24	0.30							0.30
Federal Lands Access Program	1.50	1.50							1.50
Highway Research and Development Program	0.07	0.14							0.14
National Highway Performance Program	120.36	150.45	123.51	154.39	227.92	284.91			589.75
Safe Routes to School Program	1.15	1.15	1.15	1.15	2.30	2.30			4.60
State Planning & Research Program	5.20	6.50	5.60	7.00	10.80	13.50			27.00
Surface Transportation Program	83.60	104.50	46.23	57.79	94.54	118.17			280.47
Highway Safety Improvement Program (STP)	8.84	10.55	5.93	6.63	11.93	13.35			30.53
Transportation Alternatives Program	0.92	1.15	0.92	1.15	1.84	2.30			4.60
Title I - FHWA Tot	al: 234.10	291.50	185.84	231.23	361.53	449.77			967.90
Title III - FTA									
Section 5303	0.33	0.42	0.33	0.42	0.66	0.83			1.66
Section 5304	0.09	0.11	0.09	0.11	0.18	0.22			0.44
Title III - FTA Tot	fal: 0.42	0.53	0.42	0.53	0.84	1.05			2.10
State/Local									
District Funds		88.68		63.70		141.24			293.63
State/Local Tot	al:	88.68		63.70		141.24			293.63
Other									
Grant Anticipation Revenue Vehicles (Bonds)	38.95	48.69	67.42	84.27	61.06	76.33			209.29
GSA Earmark	25.14	31.42	19.84	24.80					56.22
National Recreational Trails Funding Program	0.24	0.30	0.24	0.30	0.48	0.60			1.20
Private Developer		1.20		1.20					2.40
Other Total	al: 64.33	81.61	87.50	110.57	61.54	76.93	0.00	0.00	269.11
Grand Tot	al: 298.85	462.32	273.75	406.03	423.91	668.99	0.00	0.00	1,537.34

DRAFT October 7, 2016

Table 1B
DISTRICT OF COLUMBIA
FY 2017-2022 TRANSPORTATION IMPROVEMENT PROGRAM
Financial Summary (in \$Millions)

Project Type	20	17	20	18	8 2019-2020		2020 2021-2022		2017-2022	
	Federal	Total	Federal	Total	Federal	Total	Federal	Total	Federal	Total
Interstate	9.42	11.77	10.22	12.77	53.63	67.04			73.27	91.59
Primary	94.58	152.65		160.21	134.82	192.83			229.41	505.70
Secondary	7.32	9.15	1.60	2.00	13.20	16.50			22.12	27.65
Bridge	24.88	31.10	3.40	4.25	19.60	24.50			47.88	59.85
Surface Transportation:	136.20	204.67	15.22	179.24	221.2€	300.88	0.00	0.00	372.68	684.79
Transit:	6.42	49.99	25.62	79.73	28.74	135.46	0.00	0.00	60.78	265.19
Bike/Ped:	11.88	14.57	1.88	2.06	13.45	16.23	0.00	0.00	27.20	32.85
Enhancement	0.92	1.15	0.92	1.15	1.84	2.30			3.68	4.60
Freight	4.19	6.49	0.36	1.65	0.68	0.85				
ITS	13.09	16.37	8.89	11.11	17.61	22.01			39.59	49.49
Maintenance	71.53	100.34	48.34	70.92	68.96	103.18			188.84	274.44
Other	54.04	68.05	47.24	59.48	70.25	86.68			171.53	214.20
Safety										
TERMs	0.56	0.70	0.56	0.70	1.12	1.40			2.24	2.80
Miscellaneous:	144.34	193.09	106.30	145.00	160.47	216.42	0.00	0.00	411.11	554.51
Total Funds:	298.85	462.32	149.02	406.03	423.91	668.99	0.00	0.00	871.77	1,537.34

Table 2A

MARYLAND

FY 2017-2022 TRANSPORTATION IMPROVEMENT PROGRAM

Financial Summary by Funding Source (in \$ Millions)

2017 2018 2019-2020 2021-2022 2017-2022 Source Federal Total Federal Total Federal Federal Total Title I - FHWA Bridge Replacement and Rehabilitation Program 0.89 0.89 0.89 Congestion Mitigation and Air Quality Improvement Program 2.45 2.45 2.31 4.63 4.63 4.27 4.27 13.66 2.31 Earmark 4.14 4.14 4.14 High Priority Project 4.77 4.77 13.93 13.93 7.11 7.11 25.81 National Highway Performance Program 98.64 98.64 95.45 95.45 255.47 255.47 110.39 110.39 559.95 Surface Transportation Program 53.88 53.88 39.68 39.68 77.73 77.73 65.47 65.47 236.76 Enhancements (STP) 4.50 4.50 4.46 4.46 9.18 9.18 35.14 35.14 53.28 Highway Safety Improvement Program (STP) 8.60 8.60 3.52 3.52 7.95 7.95 8.40 8.40 28.47 Transportation and Community and System Preservation 0.86 0.86 0.10 0.10 0.96 Title I - FHWA Total: 178.73 178.73 159.45 159.45 362.08 223.67 223.67 923.91 362.08 Title III - FTA Section 5307 29.09 39.60 23.55 32.68 47.85 66.30 47.05 65.30 203.89 Section 5309 316.00 395.00 116.00 145.00 232.00 290.00 232.00 290.00 1,120.00 0.65 Section 5310 0.47 0.47 0.65 0.47 0.65 1.95 Section 5311 0.74 1 44 0.74 1.44 1.49 2 89 1.49 2.89 8.66 State of Geed Repair Grant Funds 42.22 52.78 19.24 24.05 24.95 31.18 10.20 12.75 120.76 Transportation Infrastructure Finance and Innovation Act 890 890 890.00 Title III - FTA Total: 1,278.53 1,379.47 291.21 2,345.26 159.54 203.18 306.76 391.02 371.59 State/Local Funds State 228.51 227.16 415.31 188.962 1,059.95 Local 10.90 8.51 29.50 State/Local Combined 2.08 5.92 8.00 State/Local Total: 0.00 241.48 0.00 241.59 0.00 444.81 0.00 188.96 1,116.85 Other Funds DOD - Office of Economic Development 7.41 7.41 4.81 4.81 6.20 6.20 1.77 20.18 National Park Service 0.06 0.06 0.06 National Recreational Trails Funding Program 0.41 0.41 0.41 Private Developer 0.90 0.90 Public Lands 8.49 8.49 8.49 Public Private Partnership 17.33 17.33 34.66 34.66 103.98 16.37 33.70 4.81 23.04 6.20 40.86 0.00 36.43 134.03 Other Total: MDOT Total: 1,473.62 1,833.38 323.79 627.26 675.03 1,238.77 514.87 820.64 4,520.05 **County Projects** Bridge Replacement and Rehabilitation Program 5.38 6.54 1.48 1.85 3.04 4.05 12.44 Surface Transportation Program 0.00 Section 5307 1.60 1.60 1.60 1.60 3.20 3.20 6.40 167.99 171.25 2.65 Local 353.89 695.78 State 5.21 0.40 0.80 6.41 1.83 1.22 State and Local 1.85 4.90 DOD - Office of Ecnomic Development 3.03 3.03 3.11 3.11 6.14 Private Developer 3.00 3.00 Maryland County Total: 10.00 189.20 6.19 180.06 # 6.24 363.16 0.00 2.65 735.07 Maryland Total: 1,483.63 2,022.58 329.98 807.32 681.27 1,601.93 514.87 823.29 5,255.12

DRAFT Table 2B October 7, 2016 MARYLAND

FY 2017-2022 TRANSPORTATION IMPROVEMENT PROGRAM

Financial Summary (in \$ Millions)

Project Type	20	17	20	18	2019-	2020	2021-	2022	2017-2	2022
	Federal	Total	Federal	Total	Federal	Total	Federal	Total	Federal	Total
MDOT - SHA/MTA/MdTA										
Interstate	9.32	24.13	24.36	92.49	68.69	245.48	28.70	56.32	131.06	418.42
Primary	36.17	69.08	43.92	78.66	92.87	145.84		19.93	172.95	313.52
Secondary	32.57	61.39	4.83	39.89	11.02	87.47	1.77	46.21	50.18	234.96
Bridge										
Maintenance	19.27	24.09	0.71	0.88	10.32	28.76	23.01	21.50	53.31	75.24
Surface Transportation:	97.33	178.70	73.80	211.92	182.89	507.56	53.48	143.97	407.51	1,042.15
Turneite	4 000 46	4 440 00	450.70	0.47.40	005.46	450.45	075.75	440.00	4 004 0	0.500.44
Transit:	1,260.12	1,449.26	159.70	247.40	285.49	452.47	275.75	440.30	1,981.07	2,589.43
Bike/Ped:	0.00	0.00	0.00	0.00	0.00	0.00	0.00	0.00	0.00	0.00
Other	116.17	204.49	90.28	164.74	194.38	272.84	193.22	232.72	594.05	874.79
TERMs		2.94		3.20		6.33		3.65		16.11
TERMs and Other:	116.17	207.43	90.28	167.94	194.38	279.17	193.22	236.37	594.05	890.90
Total Funds (MDOT):	1,473.62	1,835.38	323.79	627.26	662.76	1,239.19	522.45	820.64	2,982.62	4,522.47
Frederick, Montgomery & Prince George's Counties										
Primary		2.10								2.10
Secondary	1.20	38.11	1.48	31.56	1.24	135.16			3.92	204.82
Bridge	4.18	5.74		1.05	1.80	5.75			5.97	12.55
Urban							ĺ		0.00	0.00
Surface Transportation:	5.38	45.96	1.48	32.60	3.04	140.91	0.00	0.00	9.89	219.47
Transit:	1.60	23.72	1.60	31.76	3.20	58.60	0.00	0.00	6.40	114.08
Bike/Ped:	2.00		0.44						0.44	
bike/Fed.	3.03	44.32	3.11	49.92	0.00	83.38	0.00	2.65	6.14	180.26
Enhancements		10.84		6.08		3.72	one un			20.65
ITS		3.25		3.25		6.49			0.00	12.98
Maintenance		19.96		17.62		33.23			0.00	70.81
Other		38.65		36.33		31.84	9		3.30	106.82
Safety		2.50		2.50		5.00			0.00	10.00
Enhancements, ITS and Other:	0.00	75.20	0.00	65.78	0.00	80.28	0.00	0.00	0.00	221.26
Total Funds (Counties):	10.00	189.20	6.19	180.06	6.24	363.16	0.00	2.65	22.43	735.07
Total Funds (Maryland):	1,483.63	2,024.58	329.98	807.32	669.00	1,602.35	522.45	823.29	3,005.06	5,257.54
· · · · · · · · · · · · · · · · · · ·	1,403.03	2,024.38	329.90	007.32	009.00	1,002.33	322.43	023.29	3,003.00	3,237.34

F-ô

Table 3A VIRGINIA FY 2017-2022 TRANSPORTATION IMPROVEMENT PROGRAM Financial Summary by Funding Source (in \$ Millions)

October 7, 2016

	2017		2018	3	2019-20)20	2021-2022		2017-2022
Source	Federal	Total	Federal	Total	Federal	Total	Federal	Total	Total
Title I - FHWA									
Bridge Replacement and Rehabilitation Program	2.50	2.90	0.95	1.04					3.94
Congestion Mitigation and Air Quality Improvement Program	16.00	19.88	36.12	45.17	1.45	1.82			66.86
Equity Balance/Minimum Guarantee	1.08	1.34	0.55	0.68					2.02
Interstate Maintenance	3.37	3.58							3.58
National Highway Performance Program	0.05	0.05							0.05
Regional Surface Transportation Program	19.56	31.47	16.40	20.51					51.98
Surface Transportation Program	52.77	66.11	48.75	61.49	9.10	18.19			145.78
Enhancements (STP)	2.94	2.95	3.05	3.05					5.99
Highway Safety Improvement Program (STP)	10.24	10.47	2.00	2.04					12.52
Title I - FHWA Total:	108.49	138.74	107.82	133.97	10.55	20.01			292.72
Title III - FTA									
Section 5307 - Urbanized Area Formula Pogram	8.13	11.31	6.95	9.73	8.28	10.35		1.77	33.16
5339 - Alternatives Analysis Funding	8.40	10.50	0.14	0.18	0.33	0.41		0.23	11.32
State of Good Repair Grant Funds	22.74	32.66	4.90	6.12	10.16	12.70		1.65	53.13
Title III - FTA Total:	39.27	54.47	11.99	16.03	18.76	23.45		3.65	97.60
State/Local Funds									
Local Funds		41.66		25.01					66.67
Northern Virginia Transportation Authority		41.81							41.81
State Funds		1.03		2.34					3.37
State/Local Funds		10.45		13.00		10.00			33.45
State/Local Total:		94.96		40.35		10.00			145.31
Other Funds									
Advanced Construction	32.47	380.48	51.36	81.03					461.51
Advanced Construction Conversion	27.94	32.09	31.42	36.02	2.86	2.86			70.97
Revenue Sharing	2.27	6.00		12.06					18.05
Other Total:	62.68	418.57	82.78	129.11	2.86	2.86			550.54
Virginia Total:	210.44	706.73	202.60	319.47	32.17	56.32	0.00	3.65	1,086.17

DRAFT October 7, 2016

Table 3B
VIRGINIA
FY 2017-2022 TRANSPORTATION IMPROVEMENT PROGRAM
Financial Summary (in Millions of Dollars)

Project Type	20	17	20	2018		2020	2021-2022		2017-	-2022
	Federal	Total	Federal	Total	Federal	Total	Federal	Total	Federal	Total
Interstate	9.24	337.23	10.39	34.39	2.86	2.86	8		22.48	374.47
Primary	6.85	43.64	11.65	18.40					18.50	62.04
Secondary	10.28	64.79	8.54	16.48					18.82	81.27
Urban	4.62	5.37	7.32	11.63					11.94	17.00
Federal Lands										
Bridge	12.74	14.37	29.35	33.90			ĺ		42.08	48.27
Surface Transportation	: 43.71	465.41	67.25	114.79	2.86	2.86	0.00	0.00	113.81	583.05
			8							
Transit	67.88	130.05	72.70	133.40	29.31	53.46	2.92	3.65	172.82	320.56
Bike/Ped	: 0.00	0.00	0.00	0.00	0.00	0.00	0.00	0.00	0.00	0.00
CMAQ	0.00	0.00							****	
Enhancement	5.88	7.43	0.33	0.45			8		6.21	7.88
ITS	4.05	4.05	4.28	4.28					8.33	8.33
Maintenance	17.27	17.27	19.13	19.13					36.40	36.40
Other	71.75	82.54	Š	47.42			ļ		71.75	129.96
Enhacements, ITS, Maintenance and Other		111.28	23.74	71.28	0.00	0.00	0.00	0.00	122.69	182.56
Total Funds	210.54	706.7:	163.6!	319.47	32.17	56.32	2.92	3.65	409.3	1,086.1

Washington Metropolitan Area Transit Authority FY 2015-2020 TRANSPORTATION IMPROVEMENT PROGRAM

	201	7	2018	3	2019-2	2020	2021-2	2022	2017-2022
Source	Federal	Total	Federal	Total	Federal	Total	Federal	Total	
Title I - FHWA									
Congestion Mitigation and Air Quality Improvement Program	0.65	0.81	5.53	6.91	9.52	11.90			19.62
Title I - FHWA Total:	0.65	0.81	5.53	6.91	9.52	11.90	0.00	0.00	19.62
Title III - FTA									
5307 - Urbanized Area Formula Program	146.99	183.74	144.87	181.09	294.66	368.33			733.16
5333(b) - Labor Protection Certifications			5.50	6.87					6.87
5339 - Alternatives Analysis Funding	8.44	10.55	9.76	12.20	19.52	24.40			47.14
Passenger Rail Investment and Improvement Act of 2008	148.50	297.00	150.00	300.00	300.00	600.00			1,197.00
State of Good Repair Grant Funds	147.23	184.04	130.41	163.01	271.82	339.77			686.83
Title III - FTA Total:	451.16	675.33	440.54	663.18	886.00	1332.50	0.00	0.00	2,671.00
State/Local		122.14		161.17		293.64			576.95
State/Local Total:		122.14		161.17		293.64		0.00	576.95
Other Funds									
Department of Homeland Security	0.87	0.87							0.87
Resiliency Grant	7.13	9.50	2.81	3.75					13.25
WMATA Insurance Proceeds	10.00	58.38							58.38
Other Funds Total:	18.00	68.75	2.81	3.75	0.00	0.00	0.00	0.00	72.51
Grand Total:	469.80	867.03	448.88	835.01	895.52	1638.04	0.00	0.00	3,340.08

Table 5A METROPOLITAN WASHINGTON REGION FY 2017-2022 TRANSPORTATION IMPROVEMENT PROGRAM

Financial Summary by Funding Source (in \$ Millions)

	201		201		2018-2		2021-20		2017-2022	
Source	Federal	Total	Federal	Total	Federal	Total	Federal	Total		
Title I - FHWA										
Bridge Replacement and Rehabilitation Program	8.76	10.34	2.43	2.89	3.04	4.05			17.	
Congestion Mitigation and Air Quality Improvement Program	31.31	38.40	46.45	57.50	27.79	33.58	4.27	4.27	133	
Demonstration	0.24	0.30							0	
Earmark	4.14	4.14							4	
Equity Balance/Minimum Guarantee	1.08	1.34	0.55	0.68					2	
Federal Lands Access Program	1.50	1.50							1	
High Priority Project	4.77	4.77	13.93	13.93	7.11	7.11			25	
Highway Research and Development Program	0.07	0.14							0	
Interstate Maintenance	3.37	3.58							3	
National Highway Performance Program	219.04	249.13	218.97	249.84	483.40	540.38	110.39	110.39	1,149	
Regional Surface Transportation Planning	19.56	31.47	16.40	20.51					51	
Safe Routes to School Program	1.15	1.15	1.15	1.15	2.30	2.30			4	
State Planning & Research Program	5.20	6.50	5.60	7.00	10.80	13.50			27	
Surface Transportation Program	190.24	224.49	134.66	158.96	181.37	214.10	65.47	65.47		
•									663	
Enhancements (STP)	7.44	7.45	7.51	7.51	9.18	9.18	35.14	35.14	59	
Highway Safety Improvement Program (STP)	27.69	29.62	11.45	12.19	19.89	21.30	8.40	8.40	71	
Transportation Alternatives Program	0.92	1.15	0.92	1.15	1.84	2.30			4	
Transportation and Community and System Preservation	0.86	0.86	0.10	0.10					0	
Title I - FHWA Total:	527.34	616.32	460.12	533.41	746.71	847.80	223.67	223.67	2,221	
Title III - FTA										
5303 - Planning Program	0.332	0.415	0.332	0.415	0.664	0.83			1	
5304 - State & Planning Research Program	0.088	0.11	0.088	0.11	0.176	0.22	_		0	
5307 - Urbanized Area Formula Program	185.80616	236.2497	176.97456	225.1058	353.98992	448.1764	48.4624	67.067	976	
5309 - New Starts	316	395	116	145	232	290	232	290	1,120	
5310 - Elderly and Persons with Disabilities Program	3.3068	3.481	2.832	2.832	6.1388	6.313			12	
5311 - Non-urbanized Area Formula Program	0.743	1.444	0.743	1.444	1.486	2.888	1.486	2.888	8	
5333(b) - Labor Protection Certifications	0.743	1.444	5.49736	6.8717	1.400	2.000	1.400	2.000	6	
5339 - Alternatives Analysis Funding	16 020	21.0475	9.90064	12.3758	10.04260	24.8046	_			
, ,	16.838				19.84368		_		58	
Passenger Rail Investment and Improvement Act of 2008	148.5	297	150	300	300.00005	600.0001			1,197	
Resiliency Grant	7.125	9.5	2.814	3.752					13	
State of Good Repair Grant Funds	212.1982	316	154.55344	193.1918	306.92392	383.6549	11.52	14.4	907	
Transportation Infrastructure Finance and Innovation Act	890	890							890	
WMATA Insurance Proceeds	10	58.3825							58	
Title III - FTA Total:	1,790.94	2,228.63	619.74	891.10	1,221.22	1,756.89	293.47	374.36	5,250	
State/Local	20.05	40.00	07.40	04.07						
Grant Anticipation Revenue Vehicles (Bonds)	38.95	48.69	67.42	84.27					132	
Local		342.69		365.95		677.04		2.65	1,388	
Northern Virginia Transportation Authority; Bond Financing		41.81							41	
State or District Funding		323.43		293.61		557.35		188.96	1,363	
State/Local	0.10	14.36		20.77		11.22			46	
State/Local Total:	39.05	770.98	67.42	764.59		1,245.61		191.61	2,972	
Other						•			•	
Advanced Construction	32.47	380.48	51.36	81.03					461	
Advanced Construction Conversion	27.94	32.09	31.42	36.02	2.86	2.86			70	
Department of Homeland Security	0.87	0.87			0				, ,	
DOD - Office of Economic Development	10.43	10.43	7.92	7.92	6.20	6.20				
GSA Earmark					0.20	0.20			24	
	25.14	31.42	19.84	24.80					56	
National Park Service	0.062	0.062		2.22	0.45	2.22			Q	
National Recreational Trails Funding Program	0.65	0.71	0.24	0.30	0.48	0.60			1	
Private Developer		6.20		2.10					8	
Public Lands	8.49	8.49							8	
Public-Private Partnership		17.33		17.33		34.66		34.66	103	
Revenue Sharing	2.27	6.00		12.06					7	
	108.32	494.09	110.78	181.56	9.54	44.32	0.00	34.66	754	
	-				-					
	2,465.65	4,110.02	1,258.05	2,370.65	1,977.47	3,894.61	517.13	824.29	11,199	

DRAFT Table 5B October 7, 2016 METROPOLITAN WASHINGTON REGION

FY 2015-2020 TRANSPORTATION IMPROVEMENT PROGRAM Financial Summary (in \$Millions)

Project Type	2015		2016		2017	-2018	2019	-2020	2015-2	2020
	Federal	Total	Federal	Total	Federal	Total	Federal	Total	Federal	Total
Interstate	27.97	373.14	44.96	139.64	125.18	315.38	28.70	56.32	226.81	884.48
Primary	137.60	267.48	180.30	257.27	227.69	338.68		19.93	545.59	883.36
Secondary	51.37	173.45	16.45	89.92	25.46	239.13	1.77	46.21	95.04	548.71
Urban	4.62	5.37	7.32	11.63					11.94	17.00
Bridge	41.80	51.21	32.75	39.20	21.40	30.25			95.94	120.67
Federal Lands Highway Program										
Surface Transportation:	263.35	870.65	281.78	537.67	399.73	923.43	30.47	122.47	975.32	2,454.21
Transit:	1,805.83	2,520.05	708.51	1,327.30	1,242.26	2,338.03	278.67	443.95	4,035.28	6,629.32
Bike/Ped:	14.91	58.88	4.99	51.98	13.45	99.61	0.00	2.65	33.34	213.11
CMAQ										
Enhancement	6.80	19.42	1.25	7.68	1.84	6.02			9.89	33.12
Freight	4.19	6.49	0.36	1.65	0.68	0.85			5.23	8.99
ITS	17.14	23.66	13.16	18.63	17.61	28.51			47.91	70.80
Human Service Transportation Coordination	2.83	2.83	2.83	2.83	5.66	5.66			11.33	11.33
Maintenance	108.07	161.66	68.18	108.56	91.97	165.17	17.20		285.43	456.89
Other	241.96	393.72	176.43	307.97	264.63	391.35	193.22	232.72	876.24	1,325.76
Safety		2.50		2.50		5.00				10.00
TERMs	0.56	3.64	0.56	3.90	1.12	7.73		3.65	2.24	18.91
CMAQ, TERMs, Enhacements, ITS, and Other:	381.56	613.92	262.77	453.71	383.52		210.42			1,935.80
Total Funds:	2,465.65	4,063.49	1,258.05	2,370.65	2,038.95	3,971.36	519.56	826.94	6,282.22	11,232.45

FY 2017-2022 TIP Financial Report

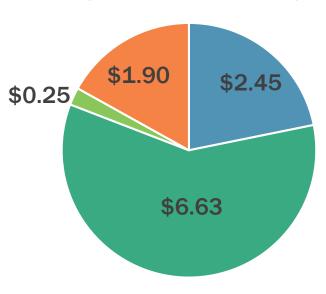
Over 300 Projects, \$11 Billion

- Capital and Operations
 & Maintenance projects
- 114 road & bridge
- 55 transit
- 34 bicycle & pedestrian
- Other: ITS, Safety, Freight,
 Maintenance & Rehabilitation

FY 2017-2022 Programmed Amounts

- 19 projects over \$100 million
- 224 projects \$20 million or less

Funding by Project Type (in Billions of Dollars)

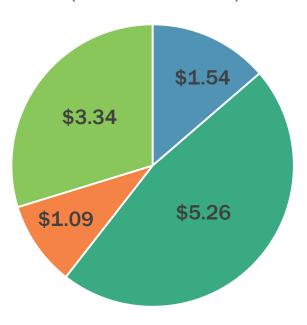


- Roads & Bridges
- Transit
- Bicycle & Pedestrian
- Other

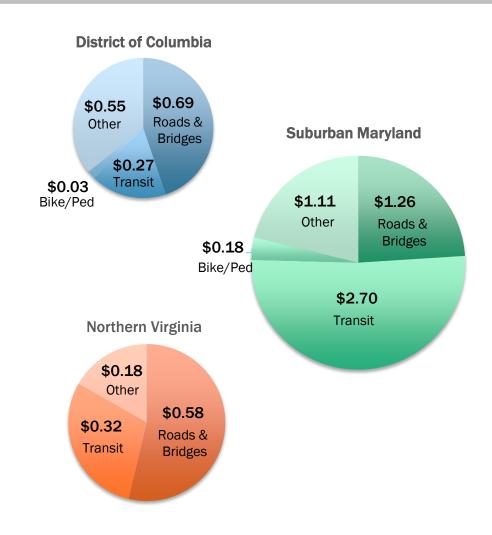


FY 2017-2022 TIP Financial Report

Funding by Jurisdiction or Agency (in Billions of Dollars)



- District of Columbia
- Suburban Maryland
- Northern Virginia
- WMATA





FY 2017-2022 TIP Financial Report

- \$11 billion programmed between FY 2017 and FY 2022
 - \$6.2 billion is federal funding (55%)
 - 90% of funding from nine sources

LARGEST FY 2017-2022 FUNDING SOURCES

