

THE TRIP OF THE SECRETARY TO Florida January 8-11, 2014

TRIP SUMMARY THE TRIP OF THE SECRETARY TO Florida January 8-11, 2014

Attire:

Thursday, January 9th

Kissimee Över-flight Casual
Ranch Visit Casual
Seminole Visit Casual

Friday, January 10th

Miccosukee Visit Casual (airboat ride)

Everglades Coalition Stakeholder Meeting Business Everglades Coalition Speech Business

Weather:

Orlando, FL Showers; High 78 // 63 Low Okeechobee, FL Showers; High 77 // 63 Low Naples, FL Partly Cloudy; High 82 // 70 Low

Time Zone:

Orlando, FL Eastern Standard Time Okeechobee, Fl. Eastern Standard Time Naples, FL Eastern Standard Time

Advance:

 Security (Durando Ranch)
 Sgt. (b) (6). (b) (7)(C)

 Security (Kissimee)
 Sgt. (b) (6). (b) (7)(C)

 Security (Naples, FL)
 Lt. (b) (6). (b) (7)(C)

 Security (Big Cyptess)
 Officer (b) (6). (b) (7)(C)

Advance (Orlando, FL)

Advance (South Florida and Naples, FL)

Jason Fink

Francis Iacobucci

Traveling Staff:

Ride-Along
Chief of Staff
Chief of Staff
Deputy Director of Communications
Senior Advisor to the ASFWP

Cell Phone:





Wednesday, January 8, 2014

Washington, DC → Orlando, FL

5:21pm EST:

Wheels up Washington, DC (Dulles) to Orlando, FL

Flight:

United 419

Flight time:

2 hours 20 minutes

SJ Seat: Ride Along:

Sgt. (b) (6), (b) (7)(C

Staff:

Blake Androff and Laura Davis

7:41pm EST:

Wheels down Orlando International Airport

8:00pm EST:

Depart Orlando International Airport en route Bonefish Grill

Car #1:

Sgt. (b) (6), (b) (7)(c) SJ, Blake Androff,

and Laura Davis

8:15pm EST:

Team Dinner

Location:

Bonefish Grill

5463 Gateway Village Cir,

Orlando, FL

Phone:

(407) 816-6355

Staff:

Sgt. Sgt. (b) (6), (b) (7)(c), SJ, Blake Androff, Don Jodrey,

and Laura Davis

9:30pm EST:

Depart Bonefish Grill en route RON

Car #1:

Sgt. (b) (6), (b) (7)(C), SJ, Blake Androff, Don Jodrey,

and Laura Davis

Drive Time: 5 minutes

9:35pm EST:

RON

Location:

Hampton Inn Orlando Airport

5767 T G Lee Blvd Orlando, FL 32822

Thursday, January 9, 2014

Orlando, FL → Naples, FL

7:15am EST:

Depart RON en route en route S65C Boat Ramp, Lorida, FL

Sgt. Sgt. (b) (6), (b) (7)(c), SJ, Blake Androff, Don Jodrey, and Laura Davis

Drive Time: 2 hours

9:15am EST:

Arrive S65C Boat Ramp, Lorida, FL

Location:

Car #1:

808 Lock Access Road

Lorida, FL (Highway 98 in Highlands County) (Latitude 27.399458, Longitude -81.117883, Open area that is about 200ft long x 200ft wide and northwest of the boat ramp.)

9:30am EST:

Boat Tour and Briefing of Kissimmee River Restoration

Participants: SJ

Laura Davis, COS

Colonel Alan M. Dodd District Commander U.S. Army

Corps of Engineers, Jacksonville District

David Coangelo, Senior Ecologist for the South Florida

Water Management District

David Hobbie. Deputy District Engineer for Programs and Project Management at US Army Corps of Engineers Tiphanie Jinks, Senior Project Manager, Ecosystem Branch, Programs and Project Management Division Jacksonville District, U.S. Army Corps of Engineers Loisa Kerwin, Director Riverwoods Field Lab Florida Atlantic University's Center for Environmental Studies

Jose Cabaleiro, Photographer, South Florida Ecosystem

Restoration Task Force

Don Jodrey, Senior Advisor to the ASFWP

Staff:

Blake Androff

Press:

Open

Setup:

Outside; Pontoon Boats provided by the Riverwoods Field Labortory and the US Army Corps of Engineers. The tour Will conclude at the Riverwoods Field Laboratory located at

(100 Riverwoods Circle Lorida, Florida 33857)

Format:

- The tour will visit the area where the River, which was once channelized
 into a canal, has come back to a natural river floodplain ecosystem on the
 canal was backfilled. SJ will have a firsthand view of the benefits of
 restoring more natural water flow to a degraded ecosystem.
- The tour will consist of a couple of brief stops to point out important details by DOI Staff, US Army Corps of Engineers, South Florida Water Management District, Riverwoods Field Laboratory.

10:15am EST:

Wheels up Lorida, FL (GPS: N27 23.033 W81 06.638) en route Durando Ranch

Tail #:

N351FW

Description: Tan/Blue/Yellow Make/Model: Eurocopter AS-350B2 Pilot: Glenn Cullingford; Cell Phone: (b) (6)

Press: Open Manifest: SI

> Blake Androff Don Jodrey Laura Davis

Kevin Spear, Reporter Orlando Sentinel

10:40am EST: Wheels down Durando Ranch

> Location: 43195 Highway 441 north,

> > Okeechobee, FL 34972 (off the Florida Turnpike)

Notes: SI will be greeted at the landing site by Lefty Durando. SI and

> the traveling DOI staff will depart via Buggy en route to the starting location of the ranch tour. Coffee and water will be

provided at the starting location.

(b) (7)(C), (b) (7

10:40am EST: Durando Ranch Buggy Tour

Participants:

Laura Davis, COS

Mike Oetker, Deputy Southeast Regional Director, FWS Elizabeth Souheaver, Refuge Area Supervisor, FWS

Stacy Armitage, Deputy Refuge Supervisor

Lefty Durando, Durando Ranches Doyle, Durando, Durando Ranches LeeAnn Adams, Adams Ranch Inc. Carlos Vergara, Camp Lonesome Ranch

Peter Umhofer, NWRA David Houghton, NWRA

Paul Ebersbach, Avon Park Airforce Range Shelly Lakly, The Nature Conservancy Lauren Day, The Conservation Fund Eric Draper, Audubon of Florida Julie Morris, Wildlands Conservation Eric Eikenberg, Everglades Foundation

Richard Hilsenbeck, The Nature Conservancy

GarrettWallace, Alico, Inc.

Ken Warren, PAO, Southeast Region, FWS (Photog)


Staff: Blake Androff and Don Jodrey

Advance: Jason Fink Press: Open

Outside driving tour; Five buggies will carry up to 30 Setup:

people, including media. The 80 minute tour includes two stops at approximately 20 minutes and 45 minutes into the tour to walk and view the diverse vegetation on the ranch.

Buggy Tour Manifests:



Format:

 The ranch tour will highlight the cattle operations, and SJ will view palmettos, cabbage hammocks, flatwoods, and the nesting habitat for the endangered Florida grasshopper sparrow.

12:00pm EST: Media Availability

Location: Less than a half mile from the large tent

Participants: S

Lefty Durando, Durando Ranches

Staff: Blake Androff

Press: Open Setup: Outside

12:15pm EST: Stakeholder Lunch and Meet and Greet

Participants: S]

Laura Davis, COS

Mike Oetker, Deputy Southeast Regional Director, FWS Elizabeth Souheaver, Refuge Area Supervisor, FWS Stacy Armitage, Deputy Refuge Supervisor

Lefty Durando, Durando Ranches Doyle, Durando, Durando Ranches LeeAnn Adams, Adams Ranch Inc.

Carlos Vergara, Camp Lonesome Ranch

Peter Umhofer, NWRA David Houghton, NWRA

Paul Ebersbach, Avon Park Airforce Range Shelly Lakly, The Nature Conservancy Lauren Day, The Conservation Fund Eric Draper, Audubon of Florida Julie Morris, Wildlands Conservation Eric Eikenberg, Everglades Foundation

Richard Hilsenbeck, The Nature Conservancy

GarrettWallace, Alico, Inc.

Ken Warren, PAO, Southeast Region, FWS (Photog) Susan Clemons, Florida Cattlemen's Association

Mike Oetke, FWS

CharlesLee Audu bon of Florida

Rebecca Perry, The Nature Conservancy

Dennis David, NWRA Joe Guthrie, NWRA

Christine McGowan, NWRA

Emily, Paciolla, NWRA

Lee Ann Lightsey, Lightsey Cattle Co.

Chris Wynn, FL FWC

Sherry McCorkle of Rep. Rooney's office

Staff:

Blake Androff and Don Jodrey

Advance:

Jason Fink

Press:

Closed

Setup:

Large tent with round tables and chairs. Boxed lunch.

Format:

12:15pm:

Left Durando and SI will walk through the tent and greet the

stakeholders

12:30pm:

SI will eat lunch with the stakeholders (no assigned seating)

12:45pm: 12:50pm: Left Durando will formally introduce SI to the Stakeholders SJ will deliver brief remarks and facilitate an informal

1:20pm:

discusson with the stakeholders

S) will depart the tent and hike to the helicopter landing site

1:50pm:

SJ will arrive at the landing site

2:20pm EST:

Wheels up Durando Ranch en route Seminole Tribe Reservation

Tail #:

N351FW

Description:

Tan/Blue/Yellow Make/Model: Eurocopter AS-350B2

Pilot:

Glenn Cullingford; Cell Phone: (b) (6)

Press: Travel Time:

Open TBD

Manifest:

SJ

Blake Androff Sgt. (b) (6), (b) (7)(c) Don Jodrey Laura Davis

3:00pm EST:

Wheels down Seminole Tribe Reservation

Location:

Big Cypress Airfield

Clewiston, FL

POC:

Jamie DeCortes (b) (6)

3:00pm EST:

Meet and Greet with Tribal Leaders

Location:

Reservation Museum

Participants:

SJ

James Billie, Chairman, Seminole Tribe of Florida

Tony Sanchez, Jr., President, Seminole Tribe of Florida,

Inc.

Manuel Tiger, Big Cypress Representative Andrew Bowers, Jr., Brighton Representative

Chris Osceola, Hollywood Councilman

Patty Power, VP of Federal Relations, Bose Public Affairs

Group

Cherise Maples, Director of Environmental Resources

Management, Lewis, Longman & Walker Steve Walker, Lewis, Longman & Walker Blake Androff, Laura Davis, Don Jodrey

Staff: Advance:

Francis Iacobucci

Press:

Closed

Format:

 The Chairman will welcome SJ and the group to the Reservation, and introduce the Tribal Members to SJ. This will be a relatively informal meet and greet

3:30pm EST:

Tour of Reservation

Participants:

S

James Billie, Chairman, Seminole Tribe of Florida

Manuel Tiger, Big Cypress Representative

Patty Power, VP of Federal Relations, Bose Public Affairs

Group

Cherise Maples, Director of Environmental Resources

Management, Lewis, Longman & Walker Steve Walker, Lewis, Longman & Walker

Staff:

Blake Androff, Laura Davis, Don Jodrey

Advance:

Francis Iacobucci

Press:

Closed

Format:

- The Chairman will take SJ and the team on a swamp buggy tour of the reservation, focusing mainly on the Critical Project.
- The tour will end back at the Big Cypress Airfield

5:00pm EST:

Wheels up Seminole Tribe Reservation en route Naples Municipal

Airport

Tail #:

N351FW

Description:

Tan/Blue/Yellow

Make/Model: Eurocopter AS-350B2

Pilot:

Glenn Cullingford; Cell Phone: (b) (6

Press:

Closed

Travel Time: Manifest:

TBD

SI

Blake Androff Don Jodrey Laura Davis

5:50pm EST:

Wheels down Naples Municipal Airport

Location:

160 Aviation Dr N,

Naples, FL 34104

Phone:

239-643-0733

6:15pm EST:

Depart Airport en route RON

Drive Time:

10 minutes

6:25pm EST:

Arrive RON

Location:

Naples Beach Hotel and Golf Club

851 Gulf Shore Blvd N.

Naples, FL

6:45pm EST:

RON

Friday, January 10, 2014

Naples, FL → Miccosukee Reservation → Naples, FL

7:45am EST:

Depart RON en route Miccosukee Tribal Headquarters

1 hour 15 minutes; 74 miles

9:00am EST:

Arrive Miccosukee Tribal Headquarters

Location:

Mile Marker 70

U.S. Highway 41

Tamiami Trail, Miami, FL 33194

9:15am EST: Airboat Tour of the Miccosukee Reservation

Participants: SJ

Colley Billie, Chairman

Roy Cypress, Jr., Assistant Chairman

Gabrial Osceola, Secretary William Osceola, Lawmaker Jerry Cypress, Treasurer

Dan Kimball, Superintendent, Everglades National Park Pedro Ramos, Supertindent, Big Cypress National Preserve Larry Williams, Field Supervisor, South Florida Ecological

Services Office, USFWS

Staff: Laura Davis, Blake Androff, Don Jodrey

Advance: Francis Iacobucci

Press: Closed

Format:

 The Chairman will welcome SJ to the reservation and take her on a tour of the reservation via airboat

 After the tour, he will escort SJ to the administration building for lunch

11:30am EST: Lunch and Meeting with Miccosukee Tribal Leaders

Participants: SJ

Colley Billie, Chairman

Roy Cypress, Jr., Assistant Chairman

Gabrial Osceola, Secretary William Osceola, Lawmaker Jerry Cypress, Treasurer

Dan Kimball, Superintendent, Everglades National Park Pedro Ramos, Supertindent, Big Cypress National Preserve Larry Williams, Field Supervisor, South Florida Ecological

Services Office, USFWS

Staff: Laura Davis, Blake Androff, Don Jodrey

Advance: Francis Iacobucci

Press: Closed

Format:

· After the group gets lunch, a prayer will open the meeting

 The Chairman will begin the meeting and discuss some of the ongoing issues/topics of interest to DOI

12:30pm EST: Depart Miccosukee Tribe en route Naples Beach Hotel



Drive Time: 1 hour 15 minutes; /4 miles

1:50pm EST: Arrive Naples Beach Hotel and Golf Club

Location:

851 Gulf Shore Blvd N.

Naples, FL

2:00pm EST:

HOLD for Potential Press Time

Location:

TBD

3:00pm EST:

Everglades NGO Stakeholders Meeting

Location:

Goodland Room, Naples Beach Hotel

Participants:

Jo-Ellen Darcy, Assistant Secretary of the Army for Civil

Works

Laura Davis, COS

Don Jodrey, Senior Advisor to the A/S for FWS Shannon Estenoz, Director, Everglades Restoration

Initiatives

Cara Capp, Everglades Coalition National Co-Chair Jennifer Hecker, Everglades Coalition State Co-Chair

Eric Draper, Audubon Florida Jane Graham, Audubon Florida

Eric Eikenberg, Everglades Foundation Dawn Shirreffs, Everglades Foundation Mark Perry, Florida Oceanographic Society

John Adornato, National Parks Conservation Assn

Jason Tutuoi, Everglades Law Center Sara Fain, Everglades Law Center Frank Jackalone, Sierra Club

Press:

Closed

Staff: Advance:

Blake Androff Francis Iacobucci

Setup:

Roundtable in conference room

Format:

- Organizations will go around and introduce themselves
- West Coast Everglades will discussWRDA Projects
- East Coast Everglades will discuss their issues and projects
- Tamiami Trail Bridging will be discussed
- Central Everglades will be discussed
- Conclusion of Meeting

4:00pm EST:

HOLD for SJ Time

Location:

7:30pm EST:

Keynote Remarks at F

Location:

TBD P

ples Beach Hotel

s Coalition Conference Dinner

Participants:

SI

Clar

g, CEO, NPCA

Press:

Open

Staff:

Blake Androff, Shannon Estenoz, Don Jodrey

Advance:

Francis Iacobucci

Setup:

Stage with podium and microphone; approximately 300

people seated for dinner facing stage

Table:

TBD

Format:

- 7:30pm Dinner begins (salads to be served first)
- 8:15pm Clark Bunting will introduce SJ
- 8:16pm SJ will deliver keynote address
- 8:30pm SJ concludes; dinner resumes
- 9:30pm Dinner concludes

9:30pm EST:

RON

Saturday, January 11, 2014

Naples, FL → Ft. Meyers, FL → Baltimore, MD

8:00am EST:

Depart Naples Beach Hotel en route Southwest Florida

International Airport (b) (6), (b) (7)(C), (b) (7

Drive Time:

35 minutes; 29 miles

8:35am EST:

Arrive Southwest Florida International Airport

Location:

11000 Terminal Access Rd

Fort Myers, FL 33913

9:30am EST:

Wheels up Ft. Meyes, FL to Baltimore, MD

Flight:

Southwest 3082

Flight time:

2 hours 15 minutes

SI Seat:

No Seat Assignment

Ride Along:

140 beat Hooiginnein

0 00

Sgt. (b) (6), (b) (7)(0

Staff:

Blake Androff

11:45am EST:

Wheels down Baltimore, MD

12:00pm EST:

Depart Baltimore Washington International Airport en route

Residence

1:00pm EST:

Arrive Residence



THE TRIP OF THE SECRETARY TO

Colorado, Utah, and New Mexico January 20-25, 2014

TRIP SUMMARY THE TRIP OF THE SECRETARY TO Colorado, Utah, and New Mexico January 20-25, 2014

Weather:

Denver, CO
Craig, CO
Sunny; High 32 // 36 Low
Sunny; High 32 // 10 Low
Sunny; High 41 // 25 Low
Sunny; High 62 // 33 Low

Time Zone:

Denver, CO Mountain Standard Time
Craig, CO Mountain Standard Time
Salt Lake City, UT Mountain Standard Time
Las Cruces, NM Mountain Standard Time

Advance:

Security (Denver, CO)
Security (Craig, CO)
Security (Salt Lake City, UT)
Security (Las Cruces, NM)
Security (Albuquerque, NM)
Advance (Craig, CO)
Advance (Salt Lake City, UT)
Advance (Las Cruces, NM)

Sgt. (b) (6), (b) (7)(c)
Sgt. (b) (6), (b) (7)(c)
Sgt. (b) (6), (b) (7)(c)
Lt. (b) (6), (b) (7)(c)
Lauren Bogard
Francis Iacobucci

(b) (6)


Cell Phone:

Traveling Staff:

Ride-Along
Director, Communications (NM)
Dep. Dir. Communications (CO and UT)
Senior Advisor (UT)
Director, USFWS (CO)
Acting Director, BLM

Sgt. (b) (6), (b) (7)(c)
Kate Kelly
Blake Androff
David Jayo
Dan Ashe
Neil Kornze

Zaina Javaid



Monday, January 20, 2014

Washington, DC → Denver, CO

3:20pm EST: Depart Residence en route DCA

4:36pm EST: Wheels up Washington, DC (National Airport to Denver, CO)

> Flight: United 587

Flight time: 4 hours 1 minute

SJ Seat:

Sgt. (b) (6), (b) (7)(0

Ride Along: Staff:

Blake Androff, Neil Kornze, Dan Ashe

6:37pm MST: Wheels down Denver International Airport

7:00pm MST: Depart Denver International Airport en route Governor's Private

Residence

Car #1: Sgt.

Sgt. SJ

Note: Blake Androff, Neil Kornze, and Dan Ashe alternate

transportation to RON

7:30pm MST: Casual Dinner with Governor Hickenlooper

> Location: Governor's Private Residence

RON 9:30pm MST:

Hilton Garden Inn Denver Downtown Location:

> 1400 Welton Street Denver, CO, 80202

Tuesday, January 21, 2014

Denver, CO → Craig, CO → Denver, CO → Salt Lake City, UT

9:45am MST: Depart RON en route en route State Capitol

> Sgt. Greg (10,000) SJ, Neil Komze, Dan Ashe, Car #1: Sgt.

> > Blake Androff

10:00am MST: Stakeholder Meeting on Methane

> Location: State Capitol – Governor's Office – Suite 136

> > 200 E Colfax Ave

Denver, CO

SJ Participants:

Governor Hickenlooper

John Melhoff, Acting State Director, BLM Jim Martin, Attorney, Beatty & Wosniak

Lem Smith, Director, Government and Regulatory Affairs

at EnCana Oil & Gas (USA) Inc

Dan Grossman, Regional Director, Environmental Defense

Fund

Ted Brown, Senior Vice President, Nobel Energy, Inc. Brad Holly, Vice President, Operations (Rockies), Aandarko Larry Wolk, Executive Director, Colorado Department of

Public Health and Environment (CDPHE)

Will Allison, Director, Air Quality Control Division, CDPHE

Roxane White, Chief of Staff, Governor Hickenlooper Alan Salazar, Chief Strategy Officer, Director of Policy and Research, Legislative Affairs and Communications, Governor Hickenlooper

Doug Young, Senior Policy Director, Governor

Hickenlooper

Staff:

Neil Kornze

Press:

Closed

Setup:

Roundtable Discussion

Format:

- Governor Hickenlooper will welcome the group; introduce SJ
- SI will offer opening remarks
- Governor Hickenlooper will moderate a discussion with the group

11:00am MST:

Depart State Capitol Location en route en route Centennial Airport

(FBO: Denver Jet Center)

b) (7)(C), (b) (7)(E

11:25am MST:

Arrive Denver Jet Center // Load into Aircraft

Location:

7800 S Peoria St

Englewood, CO

Phone:

800-343-3143

11:40am MST:

Wheels up Denver, CO en route Craig, CO

Tail #:

N400EG

Description:

White with blue piping

Make/Model: Beechcraft King Air B200

Chief Pilot:

Ryan Pike (b) (6)

Pilot:

Brian Welt (b) (6)

Flight time:

42 minutes

Manifest: SI

Governor Hickenlooper

Neil Kornze Dan Ashe Blake Androff

Mike King (Governor's Staff)

Sgt (b) (6), (b) (7)(C

12:29pm MST:

Wheels down Craig-Moffat Airport (FBO: Mountain Air Spray)

Location:

3005 Colorado 394

Craig, CO 81625

Phone:

(970) 824-6335

12:40pm MST:

(b) (6), (b) (7)(C), (b) (7)(E)

1:10pm MST:

Arrive Bord Gulch Ranch

Location:

In between mile marker 17 and 18 on Cty Rd 7

POC:

Ray Owens, Ranch Manager

(970) 824-7207

1:30pm MST:

Tour of Bord Gulch Ranch

Participants:

SJ

Governor Hickenlooper Ray Owens, Ranch Manager

Neil Kornze, Acting Director, BLM

Dan Ashe, Director, USFWS

Jim Cagney, BLM Northwest Colorado District Manager

Mike King, Governor's Staff

Staff:

Blake Androff

Advance:

Lauren Bogard

Press:

Open (one reporter to come along)

Setup:

Driving tour of ranch - Ray Owens and Jim Gagney will have

dedicated SUV's for extra staff and media

Format:

- SJ will depart from the meeting place on route to a "high knob" overlook in the middle of the ranch where the entire whole landscape, along with projects underway, can be viewed. Ray Owens will bring a sporting scope. A herd of 400-550 elk that occasionally passes through may be available to see.
- Depending on how much time the team would like to stay at "high knob", the second stop to see is the well and solar storage system (there are 11 of these on the ranch)
- Tour will conclude at the same site as folk's met on Cty Rd 17

2:45pm MST:

Brief Media Availability

Location:

3005 Colorado 394

Craig, CO 81625

Staff:

Blake Androff

3:00pm MST:

Depart Bord Gulch Ranch en route Shadow Mountain Clubhouse

(b) (6), (b) (7)(C), (b) (7)(E)

(b) (6), (b) (7)(C), (b) (7)(E)

3:30pm MST:

Stakeholder Meeting

Location:

Shadow Mountain Clubhouse

1055 County Road 7

Craig, CO

Participants:

SJ

Governor Hickenlooper

Jim Cagney, BLM Northwest Colorado District Manager Shawn Bolton, Rio Blanco County – Commissioner Jeff Comstock, Director of Natural Resources, Moffat

Count

Cody Deakins, Rancher

Twright Dickinson, Colorado Cattlemen's Association Jay Fetcher, Regional Director, Sen. Udall's Office

Chuck Grobe, Moffat County
John Kinkaid, Moffat County
Tom Jankovsky, Garfield County
Fred Jarman, Garfield County
Doug Lempke, Tri-State G&T
David Ludlam, West Slope COGA
Wes McStay, Moffat County Rancher
Brian Meinhart, Western Energy Alliance

Gary Moyer, Colorado Association of Conservation Districts

Jim Murphy, Jackson County Ben Clayton, Jackson County

Sasha Nelson, Environment Colorado Dawn Nottingham, Walker Ranch

Pat O'Toole, Rancher Nick Charchalis, Rancher Ken Bekkendahl, Rancher

Sharon O'Toole, Rancher (Pat's Spouse)

Gary Visintainer, Rancher Ray Owens, Bord Gluch Ranch Tom Kourlis, Kourlis Ranch John Raftopoulos, Rancher

Luke Shafter, Conservation Colorado - Western Slope

Advocacy Director

Barbara Vasquez, NW RAC Member

Callie Hendrickson

W.M. Lake

Staff:

Neil Kornze, Dan Ashe

Advance:

Lauren Bogard

Press:

Closed

Setup:

Roundtable Discussion

Format:

- Governor welcomes the attendees and gives an overview of the meeting and remarks; intros the Secretary
- Secretary gives remarks and talks about her visit to Bord Gulch
- Governor runs a discussion with attendees, asking folks to introduce themselves before speaking, and keeping their comments to 2 minutes or less to allow for ample participation
- Secretary offers closing remarks
- Governor adjourns meeting

4:30pm MST:

Depart Shadow Mountain Clubhouse en route Craig-Moffat Airport (b) (6), (b) (7)(C), (b) (7)(E)

4:50pm MST:

Arrive Craig-Moffat Airport (Mountain Air Spray Co.) // Load into Aircraft

Note:

Dan Ashe and Governor Hickenlooper will depart from

traveling delegation

5:00pm MST:

Wheels up Craig, CO en route Salt Lake City, UT

Tail #: N400EG

Description: White with blue piping Make/Model: Beechcraft King Air B200

Chief Pilot: Ryan Pike

Pilot: Brian Welt

Flight time: 1 hour 42 minutes

Manifest: SJ

Neil Kornze Blake Androff Sgt. (b) (6) (b) (7)(c)

6:00pm MST

Wheels down Salt Lake City International Airport (FBO: Tac Air)

Phone: (800) 752-5382

6:15pm MST:

Depart Salt Lake City International Airport en route Salt Lake Marriott

Downtown at City Creek

(b) (6), (b) (7)(C), (b) (7)(E)

6:30pm MST:

Arrive RON // Downtime

Location: Salt Lake Marriot City Creek

75 SW Temple Salt Lake City, UT

8:50pm MST:

Quick Photo for Pioneering Women Award

Location: Salt Lake City Marriott Downtown at City Creek - Salon A-C

Advance:

Francis Iacobucci

9:00pm MST:

Drop-by OIA Advocacy Leadership Awards Dinner

Location:

Salt Lake City Marriott Downtown at City Creek - Salon A-C

Participants:

Jennifer Mull, Chair, OIA Board of Directors

Frank Hugelmeyer, President, OIA Jeff Trandahl, President, NFWF

Staff:

David Jayo

Advance:

Francis Iacobucci

Press:

Closed

Set-up:

Roundtables; podium at front of room

Format:

• Mix and mingle with approximately 100 attendees (full list to come)

10:00pm MST:

RON

Location:

Salt Lake Marriott City Creek

75 SW Temple

Salt Lake City, UT 84101

Wednesday, January 22nd, 2014

Salt Lake City, UT

7:00am MST:

Outdoor Industry Association Industry Breakfast at the Outdoor Retail

Show

Location:

Salt Lake City Marriott Downtown at City Creek - Grand

Ballroom

Participants:

SJ

Jennifer Mull, Chair, OIA Board of Directors

Steve Rendle, President of Outdoor & Actions Sports

Americas at VF Corporation

Staff:

David Jayo, Blake Androff

Advance:

Francis Iacobucci

Press:

Open

Set-up:

Roundtables; podium at front of room on stage; SJ will be seated at front of room and main roundtable (David Jayo will

be seated with her

Format:

• 7:00am – Breakfast begins

• 7:30am – Program begins

Jennifer Mull welcomes and introduces Steve Rendle

Steve make opening comments; introduces FJ

SI gives address (approx 8:00am)

9:00am – Breakfast concludes

9:10am MST:

Outdoor Retailer Show Video Interview

Location:

Marriott City Creek – Board Room (2nd Floor)

Participants: I

Kenji Haroutunian, OR VP Blake Androff, David Jayo

9:15am MST:

Walk from Marriott City Creek to Salt Palace Visitor's Center

9:30am MST:

Media Availability

Location:

Salt Palace Visitor's Center

Participants:

SI

Staff:

David Jayo, Blake Androff

Advance:

Francis Iacobucci

Press:

Open

Set-up:

Podium with microphone

Format:

Sally Jewell will give opening remarks

Q&Λ with the media

10:00am MST:

Tour the Floor at Outdoor Retailer Show

Location:

Salt Palace Convention Center

Participants:

SJ

Frank Hugelmeyer, President, OIA John Sterling (Conservation Alliance)

Kirk Bailey, Executive VP of Government Affairs, OIA Steve Rendle, President of Outdoor & Actions Sports

Americas at VF Corporation

Staff:

David Jayo, Blake Androff

Advance:

Francis Iacobucci

Press:

Open

Set-up:

Booths set up on convention floor - will focus on visiting

booths committing to 21 CSC

Format:

• 10:00am: OIA Booth

10:05am: Woolrich Booth (Nick Brayton, CEO)

• 10:15am: Black Diamond Booth (Peter Metcalf, CEO)

10:30am: Mountain Hardwear Booth (Topher Gaylord, President)

11:40am: Keen Booth (Kirk Richardson, CEO)

10:45am: W. L. Gore Booth (Mike Ratchford, Government Affairs)

 11:15am: The North Face Booth (Todd Spaletto, President of TNF for the Americas)

11:30am: Timberland Booth (Leslie Grundy)

 11:40am: 11:00am: Outdoor Research Booth (Dan Nordstrom, President & CEO; Ken Meidell, President & COO)

11:55am MST:

Walk from Salt Palace Convention Center en route Hotel Monaco

12:00pm MST:

Outdoor Industry Luncheon (hosted by OIA)

Location:

Hotel Monaco - either Paris Ballroom A or Tokyo

Boardroom

Participants:

SJ

Kirk Baily, Executive VP of Government Affairs, OIA Tim Boyle, President & CEO, Columbia Sportswear

Company

Darrell Denny, Senior VP for Business Development,

Emerald Expositions

Chris Fanning, Exec Director, Outdoor Foundation

Frank Hugelmeyer, President & CEO, OIA Bill Kelly, Group VP, Johnson Outdoors Sally McCoy, CEO, Camelbak Products, Inc. Jen Mull, CEO, Backwoods Equipment Sue Rechner, CEO, Confluence Watersports Mark Satkiewicz, President, Smartwool Gordon Seabury, CEO, HornyToad Casey Sheahan, CEO, Patagonia

Staff:

David Jayo

Advance:

Francis Iacobucci

Press:

Closed

1:45pm MST:

Depart Hotel Monaco en route State Capitol

Car #1:

Sgt. (6) (6) (7)(C) Sgt. (6) (6)(G) SJ, Neil Kornze

2:00pm MST:

Meeting with Governor Gary Herbert

Location:

State Capitol - Governor's Office

Participants:

Governor's Chief of Staff

Staff:

Neil Kornze

Press:

Closed

3:00pm MST:

HOLD for walk with Senator Hatch

6:30pm MST:

HOLD: Meeting with Peter Metcalf

Location:

Marriott City Creek (TBD Room)

7:00pm MST:

Conservation Alliance Dinner

Location:

Hotel Monaco - Paris Room

Staff:

David Jayo

Press:

Closed

9:15pm MST:

RON

Location:

Salt Lake Marriott Downtown at City Creek

75 SW Temple

Salt Lake City, UT 84101

Thursday, January 23rd, 2014

Salt Lake City, UT - Las Cruces, NM

9:00am MST:

Stakeholder Meeting on the Master Leasing Plan

Location:

Salt Lake City Marriott Downtown at City Creek - Snowbird

Room (2nd Floor)

SJ

Participants:

Neil Kornze, Acting Director, BLM Juan Palma, Utah State Director, BLM Ashley Korenblat, Public Lands Solutions

Mike Keller, Fidelity

Nada Culver, The Wilderness Society

Lynn Jackson, Councilwoman, Grand County Bruce Adams, Councilman, Grand County

Brian Merrill, Business Sector

Scott Groene, Southern Utah Wilderness Alliance Samantha Julian, State of Utah Energy Office

Denis Davis, State Coordinator, NPS

Heidi Redd, Rancher

Mark Maryboy, Navajo Nation Dave Sakrison, Mayor of Moab City

Jim Kohler, Potash Industry

Marshal Moore, Director, Utah Film Commission

Joan Degiogrio, The Nature Conservancy

Martin Litt, Interpid

Brad Peterson, State of Utah Energy Office Cody Stewart, Advisor, Governor's Office

Bob Keiter, Wallace Stegner Center, University of Utah Law

School

Advance:

Francis Iacobucci

Press:

Closed

Set-up:

Conference Style

Format:

- 9:00AM You will introduce yourself and welcome participants to the meeting, followed by a quick introduction of other participants.
- 9:05AM You will offer a brief outline of the meeting's purpose.
- 9:07AM BLM-UT State Director Juan Palma will give a five-minute overview of MLPs in Utah.
- 9:012AM To facilitate an open dialogue, participants will be asked to briefly offer viewpoints.
- 9:52AM BLM-UT State Director Juan Palma will conclude the meeting with a brief recap of discussion items and an acknowledgement of any after action itemsstemming from the roundtable.
- 9:57AM You will thank participants and adjourn the meeting.

10:10am MST:

HOLD for Interview with Salt Lake Tribune

Location:

Salt Lake City Marriott Downtown at City Creek - Snowbird

Room (2nd Floor)

Staff:

Blake Androff

10:15am MST:

Depart RON en route Salt Lake City International Airport (FBO: Tac

Air)

10:30am MST:

Arrive Tac Air // Load into Aircraft

Location:

303 N 2370 W St

Salt Lake City, UT

Phone:

(801) 359-2085

10:40am MST:

Wheels up Salt Lake City, UT en route Las Cruces, NM

Tail #:

N400EG

Description: White with blue piping Make/Model: Beechcraft King Air B200

Chief Pilot:

Ryan Pike

Brian Welt

Pilot: Flight time:

2 hours 12 minutes

Manifest:

SI

Neil Komze Sgt. (b) (6), (b) (7

12:52pm MST:

Wheels down Las Cruces International Airport (FBO: Southwest

Aviation)

Phone:

(575) 524-8047

1:00pm MST:

Meet and Greet with Senators

Format:

There will be a break for restrooms/freshening up. There will

also be a lunch truck provided by the Senator's team to grab a

quick meal

1:15pm MST:

Flyover of Three Proposed Areas

Tail #:

N400EG

Description:

White with blue piping

Make/Model: Beechcraft King Air B200

Chief Pilot:

Ryan Pike (Brian Welt

Pilot: Flight time:

60-75 minutes

SI

Manifest:

Senator Heinrich Senator Udall

Neil Kornze

Jesse Juen, BLM State Director

Bill Childress, District Manager, BLM

Sgt. (b) (6), (b) (7)(0

2:30pm MST:

Wheels down Las Cruces International Airport (FBO: Southwest

Aviation) // Load into Vehicles

2:40pm MST:

Depart Las Cruces International Airport en toute Santa Teresa, U.S.

Border Patrol

3:30pm MST:

Roundtable Meeting with Senators and Border Patrol

Location:

Border Control Santa Teresa Station

1005 Highway 9 Santa Teresa, NM

Participants:

Neil Kornze, Acting Director, BLM Jesse Juen, NM State Director, BLM

Senator Heinrich Senator Udall

Border Patrol Personnel

Advance:

Zaina lavaid

Press:

Closed

Set-up:

Roundtable discussion

Format:

 3:30pm: Introductions followed by a brief overview on Border Patrol operations and geographic orientation

3:50pm: Load into vehicles for driving tour - mostly along Highway 9 with a stop at a Mobile Surveillance System (MSS) truck and communication tower.

5:40pm MST:

Depart Santa Teresa en route RON

6:30pm MST:

RON

Location:

Hampton Inn and Suites 2350 East Griggs Avenue Las Cruces NM 88001

Friday, January 24th, 2014

Las Cruces, NM → Albuquerque, NM

8:00am MST:

Depart RON en route Valles Canyon

(b) (6), (b) (7)(C), (b) (7)(E)

9:00am MST:

Hike led by BLM with Senator Heinrich and Udall

Location:

Valles Canyon

Participants:

SJ

Neil Kornze, Acting Director, BLM Jesse Juen, NM State Director, BLM Bill Childress, District Manager, BLM

Senator Heinrich Senator Udall

Staff:

Kate Kelly Zaina Javaid

Press:

Advance:

Open

12:00pm MST:

HOLD for Media Time

12:15pm MST:

(b) (6), (b) (7)(C), (b) (7)(E)

1:15pm MST:

Arrive RON // Prep Time // Lunch

2:20pm MST:

Depart RON en route Ramada Las Cruces Hotel and Conference

Center

(b) (6), (b) (7)(C), (b) (7)(E)

2:45pm MST:

Meet and Greet with Delegation and Local Elected

Location:

Ramada - San Juan Room

Participants:

SJ

Sen Heinrich Sen Udali Rep. Pearce 10 other VIPs

Staff:

Neil Kornze

Advance:

Zaina Javaid

Press:

Closed

3:00pm MST:

Public Meeting on Organ Mountain

Location:

Ramada Las Cruces Hotel and Conference Center - Ballroom

Participants:

SJ

Senator Heinrich Senator Udall

Neil Kornze, Acting Director, BLM Jesse Juen, BLM State Director

Staff:

Kate Kelly

Advance: Zaina Javaid

Press: Open

12" staging with podium flanked by two 6' tables; Set-up:

> microphone and sound provided; American and State Flags behind podium; audience seated theatre style (approximately 800 attendees are expected); the audience will have two standing microphones for the public comment period

Format:

- 3:00pm Senator Udall welcomes and gives opening remarks. Will go over agenda and "house rules"
- 3:05pm Senator Heinrich will give opening remarks
- 3:10pm Rep Pearce will give opening remarks
- 3:15pm Senator Udall will introduce SJ
- 3:16pm S] will give opening remarks and welcomes remarks from Stakeholder
- 3:21pm 9-10 stakeholders will give 3 minutes of remarks each
- 3:48pm SJ makes brief remarks, goes over "house rules" for public comment period; welcomes comments from the audience
- 3:51pm Staff facilitate comments from audience (60 seconds each)
- 4:35pm Closing remarks by SI
- 4:38pm Senator Udall thanks participants and adjourns meeting

Depart Ramada Hotel and Conference Center en route Las Cruces 5:00pm MST: International Airport

5:30pm MST: Wheels up Las Cruces, NM en route Albuquerque, NM

Tail #: N400EG

Description: White with blue piping Make/Model: Beechcraft King Air B200

Brian Welt

Chief Pilot: Ryan Pike Pilot

Flight time: 48 minutes

Manifest: SI

Neil Kornze Kate Kelly

6:18pm MST: Wheels down Albuquerque International Sunport (FBO: Cutter

Aviation)

Number: (505) 842-4184

6:45pm MST: Depart International Sunport en route RON

> Car #1: SJ, Neil Kornze, Kate Kelly Sgt. (b) (6), (b) (7)(c) Sgt.

7:00pm MST:

RON

Location:

Hilton Garden Inn Albuquerque Airport

2601 Yale Blvd. SE

Albuquerque, NM 87106

Saturday, January 25th, 2014

Albuquerque, NM → Washington, DC

9:15am MST:

Depart RON en route Albuquerque International Sunport

Car #1:

Sgt. (b) (6), (b) (7)(c) Sgt. Sgt. SJ, Neil Kornze, Kate Kelly

10:40am MST:

Wheels up Albuquerque, NM en route Washington, DC (BWI)

Flight:

Southwest 1995

Flight time:

3 hours 35 minutes

SJ Seat: Ride Along: Assigned at airport Sgt.

Staff:

Neil Kornze, Kate Kelly

4:15pm EST:

Wheels down Baltimore-Washington International Airport



THE TRIP OF THE SECRETARY

TO

Washington, Oregon, and Illinois January 31 – February 6, 2014

TRIP SUMMARY THE TRIP OF THE SECRETARY TO Seattle, WA; Ashford, WA; Portland, OR; Chicago, IL

January 31 - February 6, 2014

Weather:

Seattle, WA Cloudy; High 42 // Low 31

Ashford, WA Mostly Cloudy; High 37 // Low 23

Portland, OR Cloudy; High 44 // Low 31
Chicago, IL Partly Cloudy; High 11 // Low 3

Time Zone:

Seattle, WA Pacific Standard Time
Ashfrod, WA Pacific Standard Time
Portland, OR Pacific Standard Time
Chicago, IL Central Standard Time

Advance:

Advance (Portland) Francis Iacobucci Advance (Chicago) Jason Fink

Security (Seattle) Sgt. (b) (6), (b) (7)(C)
Security (Portland) Sgt. (b) (6), (b) (7)(C)

Security (Chicago) Sgt. (b) (6), (b) (7)(0

Traveling Staff:

Press Secretary Jessica Kershaw
Director, BOEM (OR) Tommy Beaudreau
Security Ride-Along Lt. (6) (6) (7)(C)

Washington Staff:

Scheduling Office Jason Fink/Faye Evans

Ethics Melinda Loftin

Attire:

Washington

Mountain Rainier Visit It's all about the gear! NPS will provide snowshoes

Climate Roundtable Discussion Casual

Oregon

Pacific NW Infrastructure Team Casual

Offshore Wind Roundtable Business Casual

Illinois

Visit to High School Business Casual. It's cold.

Cell Phone:





Friday, January 31st, 2014

Washington, DC → Seattle, WA

6:40pm EST:

Wheels up Washington, DC (DCA) en route Seattle, WA

Flight:

Alaska Airlines 3 6 hours 20 minutes

Flight time:

(b) (6) (b) (7)(C)

SJ seat: R/A:

T + (b) (6), (b) (7

Staff:

Jessica Kershaw

1:00am PST:

Wheels down Seattle, WA

Saturday, February 1st, 2014

Seattle, WA

No official engagements.

Sunday, February 2nd, 2014

Seattle, WA

No official engagements.

Monday, February 3rd, 2014

Scartle, WA → Mount Rainier National Park → Scattle, WA

6:30am PST:

Depart Residence en route Mount Rainier National Park

Car:

SJ, Jessica Kershaw, Sgt (b) (6), (b) (7)(c), Lt.

9:00am PST:

Visit to Mount Rainier National Park

Location:

Tahoma Woods

Participants:

ST

Randy King, Superintendent, Mount Rainier NP Tracy Swartout, Deputy Superintendent, MNNP

Roger Andrascik, Chief of Resource Management, MRNP

Paul Kennard, Fluvial Geomorphologist, NPS

Rebecca Lofgren, Biological Technician, Glacier Monitor,

NPS

Curt Jaquot, Park Interpreter

Lee Snook, Park Interpretation Supervisor (photog)

Carolyn Driedger, Hydrologist, USGS Chris Magirl, Hydrologist, USGS Staff:

Jessica Kershaw

Press:

Open (two reporters and their photogs invited)

Format:

9:00 AM SJ arrives at Mount Rainier National Park- Tahoma Woods Administration Building (located between Elbe and Ashford)

- 9:20 AM SJ, Superintendent King, and others from group depart by car for Longmire
- 9:45 AM SI visist roadside locations illustrative of climate change impacts to Mount Rainier NP
- 11:30 AM S) and group hear presentation and have brown bag lunch (30 minutes) at Longmire Administration Building conference room.
- 12:00 PM SI and group travel by vehicle to Paradise
- 12:30 PM SI and group gear up in snowshoes for walk to Nisqually Vista to view glacier
- 2:30 PM Sland group depart Paradise for Tahoma Woods (60 minute drive)

3:30pm PST:

Depart Mount Rainier National Park en route Residence

Car:

SJ, Jessica Kershaw, Sgt. (6) (6) (7)(6), Lt.

6:30pm PST:

Arrive Residence - RON

Tuesday, February 4th, 2014 Seattle, WA → Portland, OR

8:30am PST:

Depart Residence en route University of Washington

9:00am PST:

Roundtable Discussion to Discuss Climate Change, Renewable Energy and Job Creation

Location:

University of Washington College – School of Aquatic and

Fishery Sciences - Room 203

Participants:

SI

USGS

Dr. Nancy Lee, Assistant Regional Director, USGS Pacific

Northwest Region

Dr. Gustavo Bisbal, Center Director, DOI Northwest

Climate Science Center

Dr. Carol Schuler, Center Director, USGS Forest,

Rangelands Ecosystem Science Center

Dr. Steve Hostetler, Research Hydrologist, USGS Water Mission Area

Dr. Jill Rolland, Center Director, Western Fisheries Research Center

NPS

Randy King, Superintendent, Mount Rainier National Park Superintendent of Olympic National Park Superintendent of North Cascades National Park Ms. Gina Rochefort, North Cascades National Park Science Advisor

Dr. Mark Huff, National Park Service, North Coast and Cascades Network, Inventory and Monitoring Program Manager

Mr. Roger Andrascik, Chief of Natural and Cultural Resources, Mount Rainier National Park

Tribal representative

Mr. Paul Lumley, Executive Director of the Columbia River Intertribal Fisheries Commission

University of Washington

Dr. Lisa Graumlich, Dean, College of the Environment, University of Washington

Dr. Amy Snover, Assistant Dean for Applied Research, College of the Environment, University of Washington, and Director Climate Impacts Group.

Dr. Joshua Lawler, Associate Professor, University of Washington School of Environmental and Forest Sciences **Dr. Jessica Lundquist,** Associate Professor, University of

Washington College of Engineering

Ms. Megan McGinty, Ph.D. Candidate, University of Washington, School of Education

Dr. Eric Salathe, Senior Research Scientist, University of Washington, JISAO Climate Impacts Group

Staff:

Jessica Kershaw

Press:

Open

Set-up:

Roundtable style

Format:

- Dr. Graumlich will welcome the group, give opening remarks, and introduce SJ
- SJ will offer opening remarks
- Local Electeds/Tribal Representatives will offer remarks on the impacts of Climate Change on their communities
- Presentation by representatives from USGS, NPS, and UW will be given
- Open dialogue will continue

• SJ will wrap up the discussion with closing comments and thoughts

11:00am PST:

Media Availability

Location:

School of Aquatic and Fishery Sciences (outdoors)

Participants:

Dr. Lisa Graumlich

Staff:

Jessica Ketshaw, Justin Pressfield

Format:

· SI and Dr. Graumlich will take questions from the media

11:30am PST:

Depart University of Washington en route Seattle-Tacoma

International Airport

(b) (6), (b) (7)(C), (b) (7)(E)

1:00pm PST:

Wheels up Seattle, WA en route Portland, OR

Flight:

Alaska 2043

Flight time:

48 minutes

S] seat:

4B

R/A:

Lt. (b) (6), (b) (7)

Staff:

Jessica Kershaw

1:48pm PST:

Wheels down Portland, OR (PDX)

2:10pm PST:

Depart PDX en route BLM State Office

(b) (6), (b) (7)(C), (b) (7)(E)

2:30pm PST:

Meeting with Pacific Northwest Regional Infrastructure Team

Location:

BLM State Office - Director's Conference Room

1220 SW 3td Avenue

Portland, OR

Participants:

SJ

Jerry Perez, BLM State Director

Representatives USFWS

Representatives from Governor's Office

Staff:

Jessica Kershaw

Advance:

Francis Iacobucci

Press:

Closed

Set-up:

Conference style

Format:

3:30pm PST:

Depart BLM State Office en route RON

b) (6), (b) (7)(C), (b) (7)(E)

4:00pm PST:

Downtime/Personal Time - RON

Location:

Hilton Portland & Exect

921 Southwest 6th Avenue Portland, OR, United States

Wednesday, February 5th, 2014

Portland, OR → Chicago, IL

7:45am PST:

Depart RON en toute Keen Headquarters

(b) (6), (b) (7)(C), (b) (7)(E)

8:00am PST:

Outdoor Industry Breakfast Roundtable

Location:

Keen Headquarters

515 NW 13th Ave

Portland, OR

Participants:

SJ

Kirk Richardson, Strategic Planning, Keen

Tim Boyle, President & CEO, Columbia: will be sending a

representative in his place

Tom Vogl, Chief Marketing Officer, The Clymb

Jeff Parker, Executive Director, Northwest Youth Corps

Mark Reisc, President & CEO, Yakima

Genevieve Bell, INTEL

Jake Nichol, President & CEO, Leatherman

Maria Pope, Sr. VP Finance, Portland General Electric

Matt Compton, President & CEO, ShopIgniter

Matt Donegan, President & CEO, Forest Capital Partners

Stephen Babson, Principal, Endeavour Capital Maria Eitel, President & CEO, Nike Foundation

Staff:

Jessica Kershaw

Advance:

Francis Iacobucci

Press:

Closed

Set-up:

Conference style

Format:

- Kirk Richardson will welcome and ask participants to introduce themselves
- · SI will provide an overview of the Department's Youth Initiative
- Jeff Parker will provide an overview of the Corps Experience
- · SJ will open it up for dialogue

9:30am PST:

Depart Keen Headquarters en route TBD Location
(b) (6) (b) (7)(C) (b) (7)(E)

10:00am PST:

Offshore Renewable Energy Stakeholder Roundtable

Location:

TBD

Participants: SJ

Governor Kitzhaber

Tommy Beaudreau, Director, BOEM

Staff:

Jessica Kershaw Francis Iacobucci

Advance: Press:

Open

Set-up:

Conference style

Format:

- SJ will open up the conversation with brief remarks and introduce Governor Kitzhaber
- · Governor will make brief remarks
- SJ will lead a dialogue with the group

11:00am PST: Press Availability

Location:

TBD (outdoors)

Participants:

Governor Kitzhaber

Tommy Beaudreau, Director, BOEM

Staff:

Jessica Kershaw

Format:

- SJ will open with remarks and announcement and introduce Tommy Beaudreau
- Tommy will give remarks and introduce the Governor
- · Governor will give remarks
- · SJ will take questions from the media

11:30am PST: Depart TBD Location en route Portland International Airport

1:25pm PST:

Wheels up Portland, OR en route Chicago, IL

Flight: Flight time: American Airlines 115

SI Seat:

4 hours 10 minutes (b) (6), (b) (7)(C)

R/A:

Lt. (b) (6), (b) (7)(C)

Staff:

Jessica Kershaw

7:35pm CST:

Wheels down Chicago, IL (ORD)

7:50pm CST:

Depart ORD en route RON

Car:

SJ, Jessica Kershaw, Sgt.

)(C) L,t (b) (8), (b) (7)(C)

8:30pm CST:

RON

Location:

Hilton Chicago

720 South Michigan Avenue

Chicago, IL

Thursday, February 6th, 2014

Chicago, IL → Washington, DC

8:45am CST: Depart RON en route City Hall

(b) (6), (b) (7)(C), (b) (7)(E)

9:00am CST:

Meeting with Mayor Rahm Emmanuel

Location:

City Hall - Mayor's Office

Participants: S

Mayor Emmanuel

Press:

Closed

9:30am CST:

Depart City Hall en route Corliss Highschool

(b) (6), (b) (7)(C), (b) (7)(E)

9:45am CST:

Meeting with Principal Leonard Harris

Location:

Principal's Office

Participants: S

Mayor Emmanuel Principal Harris

Staff:

TBD

Press:

Closed

Format:

Overview of Corliss Model, school highlights/early results

10:00am CST:

Visit to 11th Grade IT Class

10:15am CST:

Visit to 10th Grade IT Class

10:30am CST:

HOLD for Media Availability

11:00am CST:

Depart Corliss High School en route O'Hare International Airport

(b) (6), (b) (7)(C), (b) (7)(E)

1:40pm CST:

Wheels up Chicago, IL en route Washington, DC (DCA)

Flight:

American Airlines 1575

Flight time:

1 hour 45 minutes

SJ Seat:

(b) (6) (b) (7)(C)

R/A: Staff:

Jessica Kershaw

4:25pm EST:

Wheels down National Airport



THE TRIP OF THE SECRETARY TO

Tennessee March 2-4, 2014

TRIP SUMMARY THE TRIP OF THE SECRETARY TO

Tennessee March 2-4, 2014

Attire:

Sunday Hike:

Casual (hiking gear)

Sunday Dinner:

Business (Men required to wear jackets but no ties; women

should dress similar)

Monday Events:

Business Casual

Weather:

Knoxville, TN

Partly Cloudy; High 53 // Low 40 (possibility for showers on

Monday)

Time Zone:

Knoxville, TN

Eastern Standard Time

Advance:

Security

Dep Dir of OCL

Sgt. (b) (6), (b) (7)(C)

Stephenne Harding

Cell Phone:

Traveling Staff:

Ride-Along Press Secretary Sgt. (b) (6), (b) (7)(C)

Jessica Kershaw

Sunday, March 2, 2014

Washington, DC → Knoxville, TN → Gatlinburg, TN → Walland, TN

7:55am EST:

Wheels up Washington, DC (DCA) to Knoxville, TN

Flight:

4627

Flight Time:

1 hour 45 minutes

SI Seat:

R/A:

Car (b) (C) (b) (7

Staff:

lessica Kershaw

9:40am EST:

Wheels down McGhee Tyson Airport

Location:

2055 Alcoa Hwy Alcoa, TN 37701

10:00am EST:

Depart Knoxville Airport en route Sugerlands Headquarters Building

(b) (6), (b) (7)(C), (b) (7)(E)

11:00am EST:

Arrive Sugarlands HQ

Address:

107 Park Headquarters Road

Gatlinburg, TN

11:15am EST:

Meet and Greet // Lunch with Hike Participants

Location:

Sugarlands HQ

Participants:

SI

Pedro Ramos, Acting Superintendent, GSMNP

Tobias Miller, GSMNP

Dana Soehn, Public Affairs, GSMNP

Jim Hart, President, Friends of the Smokies

Staff:

Jessica Kershaw, Stephenne Harding

Press:

Closed

11:45am EST:

Depart Visitor Center en route Chiming Tops Trailhead

(b) (6), (b) (7)(C), (b) (7)(E)

12:15pm EST:

Hike Chimney Tops Trail

Participants:

SI

Pedro Ramos, Acting Superintendent, GSMNP

Tobias Miller, GSMNP

Dana Soehn, Public Affairs, GSMNP

Jim Hart, President, Friends of the Smokies

Staff:

Jessica Kershaw, Stephenne Harding

Press:

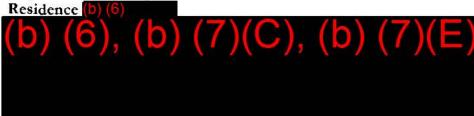
Open - imbedded reporter

Format:

 Pedro and Tobias will guide the group on a 2 miles hike to the top of Chimney Tops Trail (round trip around 3.5 hours)

4:00pm EST:

Depart Chimney Tops Trailhead en route Senator Alexander's



4:30pm EST:

Arrive Senator Alexander's Residence (b) (6) // Freshen Up

6:00pm EST:

Depart Senator Alexander's Residence en route Blackberry Farm

(b) (6), (b) (7)(C), (b) (7)(E)

6:15pm EST:

Arrive Blackberry Farm

Location:

1471 W Millers Cove Rd

Walland, TN 37886

6:30pm EST:

Dinner with Senator Alexander

Location:

Blackberry Farm

8:30pm EST:

Depart Blackberry Farm en route Senator Alexander's Residence

(b) (6), (b) (7)(C), (b) (7)(E)

8:45pm EST:

RON

Location:

Senator Alexander Residence - (6)

Monday, March 3, 2014
Walland, TN → Gatlinburg, TN → Townsend, TN → Walland, TN

7:00am EST:

Depart Senator Alexander Residence (b) (6) en route

Sugarland Headquarters Facility

(b) (6), (b) (7)(C), (b) (7)(E)

7:50am EST:

Arrive Sugarlands Headquarters Facility // Meet with Pedro Ramos

// Walk to Visitor's Center

8:00am EST:

DOI Regional All-Hands

Location:

Sugarland Visitor's Center - Auditorium

Participants:

Senator Alexander

Pedro Ramos, Acting Superintendent, GSMNP

Staff:

Jessica Kershaw, Stephenne Harding

Press:

Closed

Setup:

Podium with microphone and sound

Format:

- Pedro Ramos welcomes the group and introduces the Secretary
- Secretary Jewell gives remarks; introduces Senator Alexander
- Senator Alexander gives remarks
- Secretary Jewell opens the forum to open Q&A with employees

9:00am EST:

Depart Sugarland Visitor Center en route Great Smoky Mountains

Heritage Center

(b) (6), (b) (7)(C), (b) (7)(E)

10:00am EST:

Arrive Great Smoky Mountains Heritage Center

Location:

123 Cromwell Dr

Townsend, TN 37882

10:00am EST:

Meet and Greet with Descendants of Great Smoky Mountains

Location:

Upstairs Classroom

Participants:

SJ

Senator Alexander

Pedro Ramos, Acting Superintendent, GSMNP Bob Patterson, President, Heritage Center

Judy Johns, President, Cades Cove Coalition (descendent)

Lisa Oakley (descendent)
Glen Cardwell (descendent)
Wilma Profitt (descendent)
Inez Adams (descendent)
Valeria Polk (descendent)
Latry Sparks (descendent)

Staff:

Jessica Kershaw, Stephenne Harding

Press:

Closed

Setup:

Roundtable Discussion

10:30am EST:

Stakeholder Meeting

Location:

Heritage Center Auditorium

Participants:

SJ

Senator Alexander

Pedro Ramos, Acting Superintendent, GSMNP Bob Patterson, President, Heritage Center

U.S. Representative John Duncan

Staff:

Jessica Kershaw, Stephenne Harding

Press:

Open

Setup:

Participants will be seated at the head of the table;

approximately 25-35 attendees (see briefing book for list) will

be facing head table theatre style

Format:

- Pedro Ramos will service as MC; he will welcome the group and introduce Bob Patterson as the host
- Bob will say a few words
- Pedro will then introduce SI
- SJ will offer brief remarks; she will introduce Senator Alexander
- Senator Alexander will offer remarks; and then introduce Congressman Duncan
- Congressman Duncan will offer brief remarks
- SI will then ask for comments and any questions from the attendees

11:30am EST:

Media Availability

Location:

GSM Heritage Center – TBD Location

Participants:

5

Senator Alexander

Pedro Ramos, Acting Superintendent, GSMNP Bob Patterson, President, Heritage Center

U.S. Representative John Duncan

Staff:

Jessica Kershaw, Stephenne Harding

Format:

- Pedro Ramos will welcome and introduce Senator Alexander
- Senator Alexander will make remarks
- Secretary Jewell will make announcement

12:30pm EST:

Press Conference Call on Economic Impact Report

Location:

TBD Room, Great Smoky Mountains Heritage Center

Participants:

SI

Jon Jarvis (via phone)

Bruce Peacock (via phone)

Staff:

Jessica Kershaw, Blake Androff (via phone)

Setup:

Conference call on hard line

Format:

- SJ will open with remarks and introduce Jon Jarvis
- Jon Jarvis will give remarks
- Q&A with media moderated by comms team

3:00pm EST:

Depart Great Smoky Mountains Heritage Center en route Senator

Alexander Residence (b) (6) (b) (6), (b) (7)(C), (b) (7)(E)

3:15pm EST:

Arrive Senator Alexander's Residence (b) (6)

4:00pm EST:

Congressional Budget Calls

6:00pm EST:

RON

Location:

Senator Alexander Residence -

(b) (6)

Tuesday, March 4, 2014

Walland, TN → Washington, DC

4:30am EST:

Depart Senator Alexander Residence (b) (6)

en route McGhee

Tyson Airport

(b) (6), (b) (7)(C), (b) (7)(E)

5:00am EST:

Arrive McGhee Tyson Airport

Location:

2055 Alcoa Hwy Alcoa, TN 37701

6:04am EST:

Wheels up Knoxville, TN to Washington, DC (Dulles)

Flight:

United Airlines 4235

Flight time:

1 hour 26 minutes

SJ Seat:

(b) (6), (b) (7)(C)

of ocar.

Sgt. (b) (6), (b) (7)(C)

Ride Along: Staff:

Jessica Ketshaw

7:30am EST:

Wheels down Washington, DC (Dulles)

7:50am EST:

Depart Dulles International Airport en route Residence

8:30am EST:

Arrive Residence



THE TRIP OF THE SECRETARY TO Utah March 5-7, 2014

TRIP SUMMARY THE TRIP OF THE SECRETARY TO Utah March 5-7, 2014

Attire:

Thursday Events:

Friday Event:

Business

Business Casual

Weather:

Salt Lake City, UT

Ogden, UT

Few Showers; High 58 // Low 42

Few Showers; High 53 // Low 38

Time Zone:

Salt Lake City, UT

Mountain Standard Time

Advance:

Security Advance Sgt. (b) (6), (b) (7)(0

Erin Walls

Cell Phone:

Traveling Staff:

Ride-Along

Press Secretary

Sgt. (b) (6), (b) (7)(C)

Jessica Kershaw

Wednesday, March 5th, 2014

Washington, DC → Salt Lake City, UT

4:36pm EST: Wheels up Washington, DC (DCA) en route Salt Lake City, UT

Flight:

Delta 832

Flight time:

4 hours 43 minutes (b) (6), (b) (7)(C)

SJ Seat: Ride Along:

Sgt. (6) (6). (6) (7)(0)

Staff:

Jessica Kershaw

7:19pm MST:

Wheels down Salt Lake City International Airport

7:35pm MST:

Depart Airport en route RON

(b) (6), (b) (7)(C), (b) (7)(E)

7:45pm MST:

RON

Location:

Embassy Suites Salt Lake/West Valley City

3524 S Market St West Valley City, UT

Thursday, March 6th, 2014

Salt Lake City, UT → Ogden, UT → Salt Lake City, UT

7:30am MST:

Call with Senator Wyden re: Budget

Note:

SI to call the Senator's Office at (202) 224-1118. Wayne will

connect the call

8:45am MST:

Depart RON en route Weber State University
(b) (6), (b) (7)(C), (b) (7)(E)

9:30am MST:

Arrive Weber State University - Shepherd Union Building

Address:

3848 Harrison Blvd

Ogden, UT

Note:

Carol will greet SI at vehicle and escort inside

9:30am MST:

One-one-One time with Governor Olene Walker

Location:

Room 312

10:00am MST:

Keynote Remarks at the 5th Annual Intermountain Sustainability

Summit

Location:

Shepherd Union Building - Ballrooms on Second Floor

Participants:

SI

Olene Walker, President, The Olene S. Walker Institute of

Politics & Public Service (former Governor of Utah)

Carol MacNamara, Director, The Olene S. Walker Institute

of Politics & Public Service

Chuck White, President, Weber State University

Staff:

Jessica Kershaw, Erin Walls

Press:

Open

Set-up:

Podium with microphone; American and State flags as

backdrop; audience of approximately 400 academics, industry

reps, and university students seated at round tables

Format:

President White will welcome and introduce Carol MacNamara

· Carol will give brief remarks

· President White will introduce Olene Walker

. Ms. Walker will give remarks and introduce SI

· SJ will give the keynote address

 Chuck White will ask SJ questions that were provided earlier by the audience

11:00am MST:

Media Availability with Interested Reporters

11:15am MST:

Depart Shepherd Union Building en route Dumke Legacy Hall at the

Hurst Center (walking)

11:30am MST:

Luncheon hosted by Olene Walker Institute (unofficial event)

Location:

Dumke Legacy Hall

Participants:

S

Natalie Gochnour, Chief Economist & Senior Advisor, Associate Dean, David Eccles School of Business, University

of Utah

Olene Walker, President, The Olene S. Walker Institute of

Politics & Public Service (former Governor of Utah)

Press:

Closed

Format:

· Fireside chat with Ms. Gochnour for approximately one hour

1:00pm MST:

Depart Weber State University on RON
(b) (6), (b) (7)(C), (b) (7)

2:45pm MST:

RON // Downtime

Location:

Embassy Suites Salt Lake/West Valley City

3524 S Market St West Valley City, UT

3:30pm MST:

Call with Congressman Jim Moran re: Personnel Matter

Note:

SJ to call the Congressman's cell phone listed on electronic

schedule

6:00pm MST:

Dinner with Salt Lake City Mayor Ralph Becker

Location:

866 West South Temple Salt Lake City, UT 84116

Friday, March 7th, 2014

Salt Lake City -> Park City

9:45am MST:

Depart RON en route Salt Lake City Public Library

(b) (6), (b) (7)(C), (b) (7)(E)

10:00am MST:

Affordable Care Act Event with Take Care Utah (TCU)

Location:

Salt Lake City Public Library

Participants:

SJ Ben McAdams, Salt Lake County Mayor

Stan Penfold, Salt Lake City Councilman

Alan Pruh, Executive Director, Association for Utah

Community Health Centers

Staff:

Jessica Kershaw, Erin Walls

Press:

Open

Format:

• 10:00 AM – Arrive at Library

- 10:01-10:04 AM Welcome by Mayor McAdams
- 10:04-10:07 AM Councilman Penfold will introduce you
- 10:07-10:12 AM Remarks by you
- 10:12-10:15 AM Remarks by Alan Pruh
- 10:15-10:30 AM Media Availability and Q&A with you and the other participants

10:30am MST:

Depart SLC Public Library en route Park City

Car:

SJ, Sgt. (6) (6) (7)



THE TRIP OF THE SECRETARY TO California March 10-13, 2014

TRIP SUMMARY THE TRIP OF THE SECRETARY TO California March 10-13, 2014

Weather:

Los Angeles, CA

Byron, CA

Monterey, CA

Point Arena, CA

Sacramento, CA

Partly Cloudy; High 77 // Low 55

Showers (50%); High 70 // Low 49

Mostly Sunny; High 68 // Low 52

Sunny; High 60 // Low 41

Partly Cloudy; High 76 // Low 47

Time Zone:

California Pacific Daylight Time (-3 hours)

Advance:

Security (Los Angles)
Security (Monterey)
Security (Point Arena)
Security (Sacramento)
Advance (Los Angeles)
Advance (Monterey, Sacramento)
John Blair
Zaina Javaid

Traveling Staff:

Ride-Along
Deputy Director of Comms
Acting Commissioner, BOR
Regional Director, Mid-Pacific Region, BOR
Principal DAS for BLM
BLM California State Director

(b) (6), (b) (7)(C)
Blake Androff
Lowell Pimley
David Murillo
Neil Kornze
Jim Kenna

(b) (6), (b) (7)(C)
(b) (6)

Cell Phone:

Attire: Monday

Youth Event: Casual

Meeting with Annenberg Foundation: Business Casual NPF Hosted Dinner: Business Casual

Tuesday

Jones Pumping Plant: Casual NFWF Board Meeting/Dinner: Business

Wednesday

Stornetta Designation Casual

Thursday

Meeting w/ Governor Brown: Business

Monday, Mach 10th, 2014

Salt Lake City, UT → Los Angeles, CA

9:45am MDT:

Wheels up Salt Lake City, UT en route Los Angeles, CA

Flight:

Delta 635

Flight time:

1 hour 59 minutes (Time zone will change from MDT to

PDT during flight)

SJ Seat:

(b) (6), (b) (7)(C)

Ride Along:

Sgt. (b) (6), (b) (7)(C)

10:44am PDT:

Wheels down Los Angeles International Airport

11:05am PDT:

Depart LAX en toute Lunch Location

(b) (6), (b) (7)(C), (b) (7)(E)

12:00pm PDT:

Lunch

Location:

Homegirls Café

130 El Bruno St Los Angeles, CA

Note:

Blake and John will join and brief SJ on day's events

1:30pm PDT:

Depart Lunch Location en route El Pueblo de Los Angeles Historical

Monument (NPS Outreach Office)

(b) (6), (b) (7)(C), (b) (7)(E

1:50pm PDT:

Arrive El Pueblo de Los Angeles Historical Monument (NPS Outreach

Office)

Location:

132 Paseo de la Plaza

Los Angeles, CA

Note:

This is the meeting location for the SJ, Mayor Garcetti, high

school students, NPS staff, and press. After a quick greet, the

students will begin the walking tour

2:00pm PDT:

Walking Tour of Los Angeles River

Participants:

သျှ

Mayor Eric Garcetti

Meghan Kish, Acting Superintendent, Santa Monica

Mountains

Patrick Johnston, NPS RTCA LA, Project Coordinator Sean Woods, Los Angeles Sector Superintendent, California

State Parks

Chris Espinosa, General Manager, El Pueblo de Los

Angeles Historical Monument

Professor Fabian Wagmister, UCLA Interpretive Media

Lab

Clair Brown, City of LA Planning Anne-Marie Jones, CA Endowment Jeff Burke, UCLA Interpretive Media Lab

10 High School Students from Franklin High School in Los Angeles: Yim Tam and Rich McCarthy will be the

Franklin HS faculty

Staff:

Blake Androff, John Blair

Press:

Open

Format:

 During the walk, the high school students and NPS will show SJ and the Mayor their mobile trail website used to explore the area

• The walk to the LA State Historic Park is approximately 1 mile

2:30pm PDT: Press Conference

Location: LA State Historic Park

1245 North Spring Street

Los Angeles, CA

Participants: SJ

Mayor Eric Garcetti

Brian Langston, LACC Corpsmember

brian Langston, LACC Corporations

Attendees: Approxiately 30-50 stakeholders have been invited; including

over 50 members of the Los Angeles Conservation Corps

Staff: Blake Androff, John Blair

Press: Open

Set-up: Podium with microphone; American and DOI flags in

background; City skyline as backdrop; Stakeholders and press

will face speakers as the audience;

Format:

- NPS local rep will quickly welcome and introduce SI
- SJ will open with remarks, discuss her Youth Initiative, and the importance of kids in the outdoors
- Mayor Garcetti will offer remarks
- SI will introduce Brian Langston
- Brian Langston will offer remarks and tell his story

3:00pm PDT: Media Availability for Interested Media

3:15pm PDT: Depart LA State Historic Park en route El Pueblo NPS Outreach

Office for Quick Wardrobe Change

3:30pm PDT: Depart El Pueblo NPS Outreach Office en route Annenberg

Foundation

4:00pm PDT: Meeting with Leonard J. Aube, Executive Director, Annenberg

Foundation

Location: 2000 Avenue of the Stars, Suite 1000S

Los Angeles, CA

5:00pm PDT: Depart Annenberg Foundation en route Mastro's Steakhouse

(b) (6), (b) (7)(C), (b) (7)(E

6:00pm PDT: Dinner with National Park Foundation (S) does not have to arrive

right at 6pm)

Location: Mastro's Steakhouse

246 N Canon Drive

Beverly Hills, CA

POC: Kirsten Johanen (D) (6)

Participants: SI

> Neil Mulholland, NPF Kirsten Johansen, NPF Gary and Karen Winnick John and Linda Seiter

Cindy Horn

Kathleen Brown and Van Gordon Sauter

Paul Baribault

Alfred and Deeann Baldwin Gene Sykes * Drinks Only John Blair, Blake Androff

Staff: Press:

Closed

Format:

6:00pm Cocktail Reception Begins

7:00pm Dinner begins

SI can address the group and discuss the Centennial Campaign and

the Youth Initiative

9:00pm PDT: Depart Mastro's Steakhouse en route RON

RON 9:30pm PDT:

> Location: Crown Plaza Airport

> > Tuesday, March 11th, 2014

Los Angeles, CA → Oakland, CA → Byton, CA → Monterey, CA

7:00am PDT: Internal Call re: CA Water Issues

> Note: Team will use the following dial-in

> > Dial-in Number: (b) (5)

Leader Code: (b) (5) (Faye will use)

Participant Code: (b) (5)

8:00am PDT:

Call with Chairman Calvert re: Budget

Note:

SJ to call the Chairman's office at 202-225-1986

8:30am PDT:

Depart RON en route Los Angeles International Airport

(b) (6), (b) (7)(C), (b) (7)(E)

9:25am PDT:

Wheels up Los Angeles, CA (LAX) en route Oakland, CA

Flight:

Delta 4448

Flight time:

1 hour 24 minutes

SJ Seat: Ride-Along:

Sgt. (6) (6), (6) (7)(C)

Staff:

Blake Androff

10:49am PDT:

Wheels down Oakland International Airport

Note:

Secretary Laird, Lowell Pimley, and David Murillo will meet

SI at airport

11:15am PDT:

Depart Airport en route Jones Pumping Plant

(b) (6), (b) (7)(C), (b) (7)(E)

12:00pm PDT:

Stakeholder Meeting on Drought and California Water Issues (snacks

provided)

Location:

Jones Pumping Plant - Electric Shop/Conference Room

Participants:

SI

Secretary Laird, California Department of Energy

Lowell Pimley, Acting Commissioner, BOR

John Laird, Californta Secretary for Natural Resources

Dave Murillo, Regional Director, Mid-Pacific Region, BOR

Paul Fujitani, Mid Pacific Region, BOR

Eric Reichard, USGS California Water Science Center

Director

Joe Holomuzki, USGS Branch Chief for the National

Research Program

Dan Castleberry, Assistant Regional Director, Fish and Aquatic Conservation, Pacific Southwest Region, USFWS Mike Chotkowski, Project Leader for the Bay Delta Fish and Wildlife Office, Pacific Southwest Region, USFWS

Ren Lohoefener, Regional Director, USFWS

Mark Sogge, Regional Director, USGS

Dan Nelson, Executive Director, San Luis and Delta

Mendota Water Authority

Michael Stearns, Chairman, San Luis and Delta Mendota Water Authority

Frances Mizuno, Deputy Executive Director. San Luis and Delta Mendota Water Authority

James O'Banion, Chairman, Exchange Contractors

Steve Chedester, Executive Director, Exchange Contractors

Don Peracchi, President, Westlands Water District Tom Birmingham, General Manager, Westlands Water District

Brian Schmidt, Board Vice Chairman, Santa Clara Valley

Water District

Joan Maher, Deputy Operating Officer, Santa Clara Valley

Water District

Staff: Press:

Blake Androff, Zaina Javaid

Open - though we don't expect press to attend

Set-up:

Walking tour

Format:

- SJ will open the meeting with remarks, and introduce Lowell Pimley
- Lowell will offer brief introductory remarks
- SJ will ask participants to introduce themselves; and then will open it up for discussion

1:00pm PDT:

Tour of Jones Pumping Plant

Location:

16650 Kelso Road

Byron, CA

Participants:

ST

Secretary Laird, California Department of Energy Lowell Pimley, Acting Commissioner, BOR

Dave Murillo, Regional Director, Mid-Pacific Region, BOR

Paul Fujitani, Mid-Pacific Region, BOR

Margaret Gidding, Public Affairs, BOR (help manage

media)

Dan Nelson, Executive Director - San Luis and Delta

Mendota Water Authority

Michael Stearns, Chairman, SLDMWA Frances Mizuno, Deputy Executive Director

Staff:

Blake Androff, Zaina Javaid

Press:

Open

Set-up:

Walking tour

Format:

- San Luis and Delta Mendota Water Authority and BOR staff will take
 SJ on a tour of Jones Pumping Plant Start at the Control Center,
 take the underground tunnel to plant, and then tour the pumping
 plant
- SJ will hold a brief media availability at the conclusion of the tour

2:00pm PDT:

Depart Jones Pumping Station en route Monterey

b) (6), (b) (7)(C), (b) (7)(E

4:00pm PDT:

Arrive RON // Downtime

Location:

Embassy Suites Monterey Bay

1441 Canyon Del REY

Seaside, CA

6:45pm PDT:

Depart RON en route Monterey Bay Aquarium

7:00pm PDT:

National Fish and Wildlife Foundation Board Dinner

Location:

Monterey Bay Aquarium

Participants:

SJ

Don McGrath, Chairman of the Board

Julie Packard, Executive Director, Monterey Bay Aquarium

Staff:

Blake Androff

Press:

Closed

Format:

7:00 pm Guests arrive, cocktail reception begins (SJ does not have to

arrive right at 7:00pm)

Call to dinner, first course pre-plated

7:30 pm 7:40 pm

Don McGrath provides Welcome Remarks

7:55 pm

Main course served

8:00 pm

Don McGrath Introduces Julie Packard, Executive Director,

Monterey Aquarium

8:05 pm

Julie Packard: History and importance of Monterey Aquarium

8:15 pm

Don McGrath Introduces Secretary Jewell, Department of

the Interior

8:20 pm

Secretary Jewell offers Remarks

8:50 pm

Don McGrath offers Closing comments

8:55 pm

Dessert served

9:15 pm

Conclusion of dinner

9:15pm PDT;

Depart Monterey Bay Aquarium en route RON

9:30pm PDT:

RON

Location:

Embassy Suites Monterey Bay

1441 Canyon Del REY

Seaside, CA

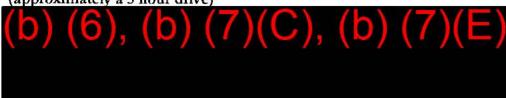
Wednesday, March 12th, 2014

Monterey, CA → Sacramento, CA

7:00am PDT:

Depart RON en route Point Arena-Stornetta Public Lands

(approximately a 5 hour drive)



2:00pm PDT:

Celebration of the Designation of the Point Arena-Stornetta Public Lands as Part of the California Coastal National Monument

Location:

Milk Shed on Lighthouse Road (approximately 1 mile east of

Point Arena Lighthouse and Museum)

Participants:

Mike Boots, Acting CEQ Chair

Neil Kornze, Principal Deputy Director, BLM Jim Kenna, BLM California State Director (MC) Leslie Dahloff, Former Point Arena Mayor Ann Cole, President, Mendocino Land Trust

Ed Norton, Chairman, Conservation Lands Foundation Manchester Band of Pomo Indians Representative TBD

Staff:

Laura Davis, Blake Androff, Zaina Javaid, Jamey Anderson

Press:

Open

Set-up:

Participants will speak from a podium with the lighthouse and DOI & American flags behind them; the audience will be seated theatre style facing the participants (150 chairs will be set up); a tent with food and beverages will be set up to the

side of the speaking program

Format:

- Jim Kenna will serve as the MC and welcome everyone; he will introduce Leslie Dahloff
- Leslie will give opening remarks and introduce a performance by the local high school brass band and drum core
- Jim Kenna will introduce Manchester Band of Pomo Indians Rep to open the speaking program with a prayer
- After the prayer, Neil Kornze will offer remarks; and introduce Secretary Jewell
- SJ will offer remarks; and introduce Mike Boots
- Mike Boots will offer remarks
- Jim Kenna will welcome Heidi Dickerson from Congressman Huffman's office; Heidi will read a letter from the Congressman
- Jim Kenna will introduce students from the Pacific Community Charter school who will perform
- Jim Kenna will introduce Ed Norton; Ed speaks

• Jim Kenna will introduce Ann Cole; Ann speaks

 Jim Kenna welcomes SJ back to the podium; SJ concludes the event and welcomes everyone to enjoy the celebration

4:00pm PDT:

Depart Point Arena-Stornetta Public Lands en route RON

(approximately a 3 hour drive)

(b) (6), (b) (7)(C), (b) (7)(E)

7:00pm:

RON

Location:

Hilton Sacramento Arden West

2200 Harvard St Sacramento, CA

Thursday, March 13th, 2014

Sacramento, CA → Washington, DC

9:10am PDT:

Depart RON en route Federal Building

(b) (6), (b) (7)(C), (b) (7)(E)

9:20am PDT:

Quick Meeting with DOI Regional Leadership

Location:

Federal Building

9:30am PDT:

Regional DOI Employee Meeting

Location:

Federal Building

12:30pm PDT:

Wheels up Sacramento, CA en route Salt Lake City, UT

Flight:

Delta 4799

Flight time:

1 hour 40 minutes (Time zone will change from PDT to

MDT during flight)

SI Seat:

(b) (6), (b) (7)(C)

Ride Along:

Sgt.

Staff:

Blake Androff (dropping off in SLC)

3:10pm MDT:

Wheels down Salt Lake City, UT (1 hour 45 minute layover)

Note:

Marcus Somerville will switch out with Heather Putnam at

this point

4:55pm MDT:

Wheels up Salt Lake City, UT en route Billings, MT

Flight

Delta 4785

Flight time:

1 hour 25 minutes

SI Seat:

(b) (6), (b) (7)(C

Ride Along:

Sgt. (b) (6), (b) (7)(6



THE TRIP OF THE SECRETARY TO Montana and Idaho March 13-17, 2014

TRIP SUMMARY THE TRIP OF THE SECRETARY TO Montana and Idaho March 13-17, 2014

Weather:

Billings, MT Hardin, MT Bozeman, MT Kalispell, MT Fort Peck, MT Boise, ID

Mostly Cloudy // High 45; Low 29 Partly Cloudy // High 46; Low 32 Partly Cloudy // High 58; Low 35 Partly Cloudy // High 62; Low 41

Time Zone:

Mountain Daylight Time

(- 2 hours)

Katie Rupp


Lauren Bogard

Advance:

Advance (Billings/Hardin/Glacier) Advance (Missoula/Ovando) Security (Billings/Hardin/Boise) Security (Bozeman) Security (Missoula/Ovando) Security (Glacier)

Lt. (b) (6), (b) (7)(C)

Sgt. (b) (6), (b) (7)(C)



Traveling Staff:

Security (Ft. Peck)

DAS - Indian Affairs
Director of Communications
Dep Director of OCL
A/S for PMB
Ride Along

Larry Roberts
Kate Kelly
Stephenne Harding
Rhea Suh
Sgt. (b) (6), (b) (7)(C)



Attire:

Saturday – Rolling Stone Ranch
Saturday – Sportsmen and Women
Saturday – North Fork
Saturday – Dinner w/ Gateway
Sunday – Breakfast w/ Park Staff
Sunday – Snowshoeing
Sunday – Fort Peck Visit
Monday – NIFC

Casual (outdoor tour involved)
Casual
Casual
Business Casual
Casual
Dress Appropriately (NPS will provide snowshoes)
Business Casual
Business Casual

Thursday, March 13, 2014

Sacramento CA → Billings, MT

12:30pm PDT: Wheels up Sacramento, CA en route Salt Lake City, UT

Flight: Delta 4799

Flight time: 1 hour 40 minutes SI Sear: 1 hour 40 minutes

Ride Along: Sgt. (b) (6), (b) (7)(C)

3:10pm MDT: Wheels down Salt Lake City, UT (1 hour 45 minute layover)

4:55pm MDT: Wheels up Salt Lake City, UT en toute Billings, MT

Flight: Delta 4785

Flight time: 1 hour 25 minutes SJ Seat: 1 hour 25 minutes (b) (6), (b) (7)(C)

Ride Along: Sgt. (b) (6), (b) (7)(C)

6:20pm MDT: Wheels down Billings Logan International Airport

Note: Stephenne, Harding, Kate Kelly and Larry Roberts will meet

SJ in Billings, MT

6:35pm MDT: Depart Airport en route RON

Car: SJ, Lt. (b) (6), (b) (7)(C)

7:30pm MDT: Team Meeting/Prep

Location: RON - Lobby

8:30pm MDT: RON

Location: Crowne Plaza Billings

27 N 27th St Billings, MT

Friday, March 14, 2014

Billings, MT → Hardin, MT → Bozeman, MT

7:50am MDT: Walk from RON to MT-WY Tribal Leadership Conference Room



8:00am MDT: Meeting with the Montana-Wyoming Tribal Leadership Council

Location: MT-WY Tribal Leadership Council Conference Room

175 N 27th St, Suite 10003

Billings, MT

Participants:

SI

Senator Tester

Darryl LaCounte, BIA Regional Director

Stephen Manydeeds, BIA Divison of Energy and Mineral

Developments

Ivan Posey (Eastern Shoshone), Chairman, TLC Executive

Board

Winfield Russell (Northern Cheyenne), Vice-Chairman,

TLC Executive Board

Alvin J. Not Afraid, Jr. (Crow), Treasurer, TLC Executive

Board

Cheryl Belcourt, Executive Director, MT/WY TCL

Gerald Gray - Little Shell Darrel O'Neal -Arapaho Patty Quisno - Fort Belknap Darwin St. Clair - Shoshone Richard Morsette - Rocky Boys

Grant Stafne - Fort Peck Willie Sharp - Blackfeet

Winfield Russell - Northern Cheyenne

Staff:

Larry Roberts, Stephenne Harding, Kate Kelly, Katie Rupp,

Les Braswell (Tester), Dayna Swanson (Tester)

Press:

Closed

Set-up:

Roundtable Discussion

Format:

- Senator Tester will welcome the group and introduce Secretary Jewell
- · SJ will have an opportunity to make opening remarks
- Senator Tester will introduce Ivan Posey
- Ivan Posey will have an opportunity to give remarks
- Senator Tester will facilitate a discussion, going around the table

9:00am MDT:

Depart TLC Leadership Council en toute Crow Indian Reservation (b) (6), (b) (7)(C), (b) (7)(E)

10:00am MDT:

Arrive Crow Indian Reservation // Rendezvous Point

Location:

Bair's Truck Stop Parking Lot - there will be a large white

bus to greet SI and the Senator

315 13th St W Hardin, MT 10:15am MDT:

Load into Crow Tribe Transit Bus // Transit to YellowTail Hydro

Project

Participants:

Senator Tester

SJ

Darrin Old Coyote, Chairman Dana Wilson, Vice-Chairman Alvin Not Afraid, Jr., Secretary Shawn Backbone, Sr., Vice-Secretary

Darryl LaCounte, BIA Regional Director

Stephen Manydeeds, BIA Divison of Energy and Mineral

Developments

Staff:

Larry Roberts, Stephenne Harding, Kate Kelly, Katie Rupp,

Les Braswell (Tester), Dayna Swanson (Tester)

Press:

Closed

Set-up:

Conversation to occur on bus en route Hydro Power Project

Drive-time: Approximately 60 minutes

11:15am MST:

Tour Yellow Tail Hydro Project with Crow Nation

Participants:

Senator Tester

Darrin Old Coyote, Chairman Dana Wilson, Vice-Chairman Alvin Not Afraid, Jr., Secretary

Shawn Backbone, Sr., Vice-Secretary

Four other members of Crow Tribe TBD

Participants from the Bureau of Reclamation, and

Darryl LaCounte, BIA Regional Director

Stephen Manydeeds, BIA Divison of Energy and Mineral

Developments

Staff:

Larry Roberts, Stephenne Harding, Kate Kelly, Katie Rupp,

Les Braswell (Tester), Dayna Swanson (Tester)

Press:

Open

Set-up:

Walking Tour

Format:

 Crow Nation Tribal leaders will take SJ and Senator Tester on a tour of the Yellowtail Hydro Project

11:45am MDT:

Depart Yellowtail Hydro Project en route Billings Logan International



1:45pm MDT:

Wheels up Billings, MT en route Bozeman, MT

FBO:

Edwards Jet Center (866-353-8245)

Aircraft:

King Air B200

Tail #:

N400EG

Pilot:

Brian Welt (PIC) – (b) (6)

Co-Pilot:

Rahamen Lemberger (SIC) - (b) (6)

Travel Time:

36 minutes

PAX:

SJ, Senator Tester, Larry Roberts, Kate Kelly, Les Braswell,

Dayna Swanson, Sgt. (b) (6), (b) (7)(C) Stephenne Harding

2:21pm MDT:

Wheels down Bozeman, MT

FBO:

Yellowstone Jet Center 456 Gallatin Field Road

Belgrade, MT

2:30pm MDT:

Meeting with Business for Montana's Outdoors (BMO)

Location:

Yellowstone Jet Center Conference Room

Participants:

SJ

Senator Tester

Meg O'Leary, Director of the Montana Department of

Commerce

Marne Hayes, Director, Business for Montana's Outdoors Ben Alexander, Associate Director, Headwaters Economics

KC Walsh, CEO, Simms Fishing Products Jeff Batton, CEO, The Natural Baby Company

Steve Cannon, VP of sales, Schedulicity

Daren Nordhagen, President, Foundant Technologies

Bill Berg, President & Founder, Cool Works

Ryan Krueger, Community Outreach, Mystery Ranch

Kregg Aytes, Dean, MSU College of Business

Andy Wunsch, Sitka Gear

Staff:

Larry Roberts, Stephenne Harding, Kate Kelly, Les Braswell

(Tester), Dayna Swanson (Tester)

Press:

Open

Set-up:

Roundtable Discussion

Format:

Senator Tester will welcome the group and introduce Secretary Jewell

SJ will have an opportunity to make brief remarks

 Marne Hayes will provide a brief overview of BMO for SJ and Senator Tester

Recognition of past support of message/efforts

 Appreciation for opportunity to discuss public lands priorities and economic perspectives

o Provide a list of priorities including FJRA, RMFHA, LWCF

Senator Tester will open the table up for discussion

3:15pm MDT:

Media Availability

3:30pm MDT:

Depart Airport en route RON

(b) (6), (b) (7)(C), (b) (7)(E)

3:40pm MDT:

Arrive RON // Downtime

Location:

Hilton Garden Inn Bozeman

2023 Commerce Way

Bozeman, MT

5:15pm MDT:

Denatt RON en toute Montana State University

(b) (6), (b) (7)(C), (b) (7)(E)

5:30pm MDT:

Montana State University Wheeler Lecture

Location:

The Burton K. Wheeler Center

101 Gains Hall

Participants:

SJ

Senator Tester

Nicol Rea, Dean of College of Letters and Science

Dr. Waded Cruzado, President of MSU

Eric Austin, Executive Director, Wheeler Institute

Attendees:

Approximately 300 members of the local conservation

community

Staff:

Kate Kelly, Larry Roberts, Stephenne Harding, Les Braswell

(Tester), Dayna Swanson (Tester)

Press:

Open

Set-up:

Conversation-style set up on stage; 300 in theater style seating

Format:

- Eric Austin will welcome the audience and participants; and introduce President Cruzado
- President Cruzado will give formal remarks; and introduce Dean Rae
- Dean Rae will moderate a 30 minute conversation between Senator Tester and SJ
- After the 30 minute discussion, Dean Rae will conduct Q&A with the audience (questions from previously filled out notecards)

6:45pm MDT:

Depart MSU en route Emerson Grill

(b) (6), (b) (7)(C), (b) (7)(E)

7:00pm MDT:

Dinner with Local Conservation Leaders (everyone pays for

themselves)

Location:

Emerson Grill - Ecce Room

207 W. Olive Street

Bozeman, MT

Participants:

SJ Senator Tester

Caroline Byrd, Executive Director, Greater Yellowstone

Coalition

Matt Skoglund, Executive Director, Natural Resources

Defense Council

Bart Melton, National Parks Conservation Association Pat Sweeney, Western Organization Resource Council

(WORC)I

Teresa Erickson, Northern Plains Resource Council

Bob Ekey, The Wilderness Society

Dick Dolan, Managing Director, American Prairie Reserve Dan Wenk, Yellowstone Superintendent (not confirmed) Kate Kelly, Stephenne Harding, Larry Roberts, Les Braswell

Staff:

rate Keny, stephenie Harong, Lan

(Tester), Dayna Swanson (Tester)

Press:

Closed

Set-up:

Round dining table

Format:

- · Senator Tester will welcome attendees, and introduce SI
- SI provided opportunity to give brief remarks
- Open dialogue

8:00pm MDT:

Depart Emerson Grill en route RON

(b) (6), (b) (7)(C), (b) (7)(E)

8:15pm MDT:

RON

Location:

Hilton Garden Inn Bozeman

2023 Commerce Way

Bozeman, MT

Saturday, March 15, 2014

Bozeman, MT → Missoula, MT → Kalispell, MT → West Glacier, MT

7:30am MDT:

Wheels up Bozeman, MT en route Missoula, MT

FBO:

Yellowstone Jet Center

Aircraft:

King Air B200

Tail #:

N400EG

Pilot:

Brian Welt (PIC) - (b) (6)

Co-Pilot:

Rahamen Lemberger (SIC) - (b) (6)

Travel Time:

42 minutes

PAX:

SJ, Senator Tester, Larry Roberts, Kate Kelly, Les Braswell,

Dayna Swanson, Sgt. (b) (6), (b) (7)(C) Stephenne Flarding

8:12am MDT:

Wheels down Missoula International Airport

FBO:

Minuteman Aviation

8:30am MDT:

Depart Airport en route Rolling Stone Ranch

(b) (6), (b) (7)(C), (b) (7)(E)

9:30am MDT:

Blackfoot Challenge Conservation Collaborative Meeting

Location:

Rolling Stone Ranch (home of Jim Stone)

43800 Mt Highway 200

Ovando, MT

Participants:

SJ

Senator Tester

Amber Kamps, FS Lincoln District Ranger, Blackfoot

Challenge Executive Committee

David Mannix, Mannix Brothers Ranch/Helmville,

Blackfoot Challenge Executive Committee*

Denny Iverson, Iverson Ranch/Potomac, Blackfoot

Challenge Executive Committee

Dusty Crary, Crary Outfitting/Choteau*

Gary Burnett, Blackfoot Challenge, Executive Director Jim Stone, Rolling Stone Ranch/Ovando, Blackfoot

Challenge Executive Committee

Karl Rappold, The Rappold Ranch/Dupuyer*

Maria Mantas, Swan Ecosystem Center, Executive Director

and Swan Valley Landowner

Mary Hollow, The Nature Conservancy, Working Lands

Council coordinator

Randy Gazda, FWS Partners Program

Richard Jeo, The Nature Conservancy, State Director* Ryen Neudecker, Big Blackfoot Chapter of Trout

Unlimited, Project Manager

Scott Gordon, Big Blackfoot Chapter of Trout Unlimited,

Board Chair

Tim LaMarr, Bureau of Land Management

Tom Parker, Swan Valley landowner*

*Tentative (5)

Staff: Larry Roberts, Stephenne Harding, Kate Kelly, Lauren

Bogard, Les Braswell (Tester), Dayna Swanson (Tester)

Press: Open

Set-up: Roundtable Discussion

Format:

Senator Tester will welcome attendees, and introduce SJ

SJ provided opportunity to give brief remarks

Open dialogue

10:15am MDT: Blackfoot Challenge Conservation Collaborative Tour

Location: Rolling Stone Ranch

43800 Hwy 200 Ovando, MT

Participants: SJ

Senator Tester

Amber Kamps, FS Lincoln District Ranger, Blackfoot

Challenge Executive Committee

David Mannix, Mannix Brothers Ranch/Helmville,

Blackfoot Challenge Executive Committee*

Denny Iverson, Iverson Ranch/Potomac, Blackfoot

Challenge Executive Committee

Dusty Crary, Crary Outfitting/Choteau*

Gary Burnett, Blackfoot Challenge, Executive Director Jim Stone, Rolling Stone Ranch/Ovando, Blackfoot

Challenge Executive Committee

Karl Rappold, The Rappold Ranch/Dupuyer*

Maria Mantas, Swan Ecosystem Center, Executive Director

and Swan Valley Landowner

Mary Hollow, The Nature Conservancy, Working Lands

Council coordinator

Randy Gazda, FWS Partners Program

Richard Jeo, The Nature Conservancy, State Director*
Ryen Neudecker, Big Blackfoot Chapter of Trout

Unlimited, Project Manager

Scott Gordon, Big Blackfoot Chapter of Trout Unlimited,

Board Chair

Tim LaMarr, Bureau of Land Management

Tom Parker, Swan Valley landowner*

*Tentative (5)

Jim Stone, Chair, Blackfoot Challenge

Staff: Larry Roberts, Stephenne Harding, Kate Kelly, Lauren

Bogard, Les Braswell (Tester), Dayna Swanson (Tester)

Press: Open

Format:

 Participants will load onto horse drawn sleighs and be given a tour of Rolling Stone Ranch provided by Jim Stone 11:00am MDT:

(b) (6), (b) (7)(C), (b) (7)(E)

(Tester staff)

12:00pm MDT:

Lunch (casual team lunch)

Location:

Mackenzie River Pizza Co.

137 W Front St Missoula, MT

1:00pm MDT:

Access to Public Lands Conversation with Sportsmen and women

Location:

Rocky Mountain Elk Foundation Headquarters

5705 Grant Creek Road

Missoula, MT

Participants:

SJ S

Senator Tester

Jennifer Doherty, Rocky Mountain Elk Foundation David Allen, Rocky Mountain Elk Foundation

Joel Webster, Theodore Roosevelt Conservation Partnership

Land Tawney, Backcountry Hunters and Anglers

Joe Perry, Private Lands-Public Wildlife

Randy Newberg, Fresh Tracks with Randy Newberg John Gibson, Public Land/Water Access Association

Nick Gevok, Montana Wildlife Federation Jamie Connell, BLM State Director Casey Hackathorn, Trout Unlimited

Tony Schoonen, Jr., Boone and Crockett Club

Staff:

Stephenne Harding, Larry Roberts, Kate Kelly, Lauren

Bogard, Les Braswell (Tester), Dayna Swanson (Tester)

Press:

Open

Set-up:

Roundtable Discussion

Format:

Senator Tester will welcome attendees, and introduce SJ

SJ provided opportunity to give brief remarks

Open dialogue (Structured as a Roundtable)

2:00pm MDT:

Depart Rocky Mountain Elk Foundation Headquarters en route Missoula International Airport



2:30pm MDT: Wheels up Missoula, MT en route Kalispell, MT

FBO: Yellowstone Jet Center

Aircraft: King Air B200
Tail #: N400EG

Pilot: Brian Welt (PIC) -(b) (6)

Co-Pilot: Rahamen Lemberger (SIC) – (b) (6)

Travel Time: 24 minutes

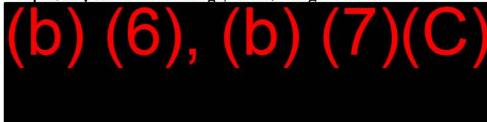
PAX: SJ, Senator Tester, Larry Roberts, Kate Kelly, Les Braswell,

Dayna Swanson, Sgt. (b) (6), (b) (7)(C) Stephenne Harding

2:54pm MDT: Wheels down Glacier Park International Airport

FBO: Glacier Jet Center

3:15pm MDT: Depart Airport en route Hungry Horse Ranger Station



4:15pm MDT: North Fork Stakeholder Meeting

Location: Hungry Horse Ranger Station

Participants: SJ

Senator Tester Senator Walsh

Jeff Mow: Superintendent, Glacier National Park

Chip Weber, Superintendent, Flathead Forest, will represent

the USFS,

Kym Hall: Deputy Superintendent, Glacier National Park. Michael Jamison: National Parks Conservation Assoc,

Sarah Lundstrom, National Parks Conservancy

Cris Coughlin: Glaciet Guides and Montana Raft Co.,

Owner,

Caryn Miske: Flathead Basin Commission, Executive

Director

Chas Cartwright, Chair, (Past Superintendent of Glacier

National Park)

Dave Hadden: Flathead Coalition* John Muhlfeld: Whitefish Mayor*

Greg McCormick, Flathead Lakers, President, *
Erin Sexton, University of Montana Research Scientist
Clayton Matt: Confederated Salish and Kootenai Tribe

representative,*

Mary Hollow, The Nature Conservancy, Land Protection

Specialist and Govt Relations

Paul McKenzie F.H Stoltz Land and Lumber*

Dylan Boyle, Whitefish Convention Visitors Bureau*
Ryan Busse, Montana Conservation Voters, Chair,

Chris Schustrom, Trout Unlimited,

Amy Robinson, Montana Wilderness Association, Wilderness

Campaign Director,

Keith Tatsey, Blackfeet representative,

Melissa Weatherwax, Blackfeet Community College,

Lea Whitford, Montana State Legislator*

Frank Vitale*

Jack Stanford, Flathead Lake Biological Station*

*Invited

Staff: Stephenne Harding, Larry Roberts, Kate Kelly, Katie Rupp,

Dayna Swanson (Tester staff), Les Braswell (Tester staff)

Andrea Helling (Walsh Staff)

Press: Open

Set-up: Roundtable Discussion

Format:

Senator Tester will welcome attendees and provide brief remarks

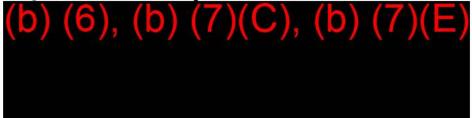
Senator Walsh will introduce SJ and have brief remarks

SI provided opportunity to give brief temarks

Open dialogue

5:15pm MDT:

Depart Glacier Park Headquarters en route Belton Chalet



6:30pm MDT:

Dinner with Gateway Community Business Owners (individuals pay for own meal)

Location: Belton Chalet

Highway 2

Participants: SJ

Senator Tester

Jeff Mow, Glacier Park Superintendent

Kym Hall, Glacier Park Deputy Superintendent

Carol Pike, Executive Director. Col Falls Chamber*

Jim Oliverson, Pres. Col Falls Chamber*

Dee Brown, Col Falls Chamber Pres & business owner,

Legislator*

Don Barnhart, Columbia Falls Mayor* Darwin Stoneman, Glacier Raft*

Doug Averill

Joe Untereinner, Kalispell Chamber

Kevin Gartland, and Debbie Whitefish Chamber

Kalispell Mayor, Mark Johnson and Jennifer

Bill Daikin, Col Falls Realtor Mark Ducharme, Xanterra*

Scott Burch, Glacier Park Boat Co.* Rhonda Fitzgerald, MT Tourism Board Nick Polumbus. Whitefish Mountain Doug Woehler and Teresa, Tamarack

Victoria Lee, Great Northern Resort & Distillery

Terry Sherburne, East Glacier Chamber*

Ron Cadrette, Glacier Park Inc.*

*Invited

Staff:

Stephenne Harding, Larry Roberts, Kate Kelly, Katie Rupp,

Dayna Swanson (Tester staff), Les Braswell (Tester staff)

Press:

Closed

Set-up:

Roundtable Discussion

Format:

- Senator Tester will welcome attendees, and introduce SI
- SJ provided opportunity to give brief remarks
- Open dialogue

8:00pm MDT:

RON

Location:

Belton Chalet

12575 Highway 2E West Glacier, MT

Sunday, March 16, 2014

Kalispell, MT \rightarrow Popular, M1' \rightarrow Boise, ID

7:00am MDT:

Breakfast with Glacier National Park Leadership and Support

Organizations (individuals pay for own meal)

Location:

Belton Chalet

Highway 2

Participants:

SJ

Senator Tester

Jeff Mow, Superintendent Glacier Park

Denise Germann, Glacier Park Public Affairs Kym Hall, Deputy Superintendent Glacier Park Ten Glacier Park staff (names to follow)

Ten Glacier Park staff (names to follow)

Joyce Baltz, Glacier Institute

Tom Nellsen, Glacier National Park Volunteer Association Darrell Worm, Chair, Glacier Park Nature Conservancy

(GPNC)

Bob Nysteun, Vice Chair, GPNC Karen Moe, Vice Chair, GPNC

Karen Chickering, Past Chair, GPNC

Mark Priess, CEO, GPNC

Heather Welch, Student and Glacier youth Corp Crew

Leaders 2014

Staff: Stephenne Harding, Larry Roberts, Kate Kelly, Lauren

Bogard, Katie Rupp, Dayna Swanson (Tester staff), Les

Braswell (Tester staff)

Press: Closed

Format:

Senator Tester will welcome attendees, and introduce SJ

S] provided opportunity to give brief remarks

Open dialogue

8:30am MDT: Snowshoeing in Glacier National Park

Participants: SJ

Denise Germann, GNP

Kate Kelly Larry Roberts

Stephenne Harding

Sgt. Graham Sgt. Somerville

11:30am MDT: Depart Glacier National Park en route Glacier Park International Airport



1:00pm MDT: Wheels up Kalispell, MT en route Poplar, MT

FBO: Glacier Jet Center

Aircraft: King Air B200

Tail #: N400EG

Pilot: Brian Welt (PIC) – (b) (6)

Co-Pilot: Rahamen Lemberger (SIC) — (b) (6)

Travel Time: 1 hour 24 minutes

PAX: SJ, Senator Tester, Larry Roberts, Kate Kelly, Les Braswell,

Dayna Swanson, Sgt. (b) (6) (b) (7)(C) Stephenne Harding

2:24pm MDT: Wheels down Poplar Municipal Airport

FBO: Dallas Aero

2:35pm MDT:

Depart Airport en route Fort Peck Tribal Offices

(b) (6), (b) (7)(C), (b) (7)(E

2:45pm MDT: Meeting with Fort Peck Tribal Leadership and Visit to Water Project

Location: Fort Peck Tribal Office Chambers

501 Medicine Bear Road

Poplar, MT

Participants: SJ

Senator Tester

Todd Yeager, Field Manager of Miles City Field Office,

BLM

AT (Rusty) Stafne, Chairman Annette Lambert, Vice Chair John Weeks, Tribal Member Stacey Summers, Tribal Member Grant Stafne, Tribal Member

Terry Rattling Thunder Sr., Tribal Member

Pearl Hopkins, Tribal Member Roxanne Gourneau, Tribal Member Tommy Christian, Tribal Member Dana Buckles, Tribal Member Garrett Big Leggins, Tribal Member

Marva Chapman-Firemoon, Tribal Member

Richard (Rick) Kirn, Tribal Member

Edward Bauer, Tribal Member

Charles Headdress, Sr., Tribal Member
Larry Roberts, Kate Kelly, Stephenne Harding, Katie Rupp,

Dayna Swanson (Tester staff), Les Braswell (Tester staff)

Press: Closed

Format:

Staff:

Chairman Stafne will welcome Senator Tester and Secretary Jewell

 Senator Tester and Secretary Jewell will be given an opportunity to give brief remarks that will lead into an open discussion

3:30pm MDT: Depart Tribal Offices en route Water Treatment Plant (Intersection of

Hwy 2 and Hwy 13 in Fort Peck, MT)

4:00pm MDT: Tour of Fort Peck Water Project

Location: Water Treatment Plant

Participants: SI

Senator Tester

AT (Rusty) Stafne, Chairman Annette Lambert, Vice Chair Tom Escarcego, Project Manager Louis Beauchamp, Lead Operator Sandra White Eagle, Operator

Chris Martinez, Operator

Staff: Larry Roberts, Kate Kelly, Stephenne Harding, Katie Rupp,

Dayna Swanson (Tester staff), Les Braswell (Tester staff)

Press: Closed

Depart Water Treatment Plant en route Poplar Municipal Airport 4:45pm MDT:

5:30pm MDT: Wheels up Poplar, MT en route Great Falls, MT

> FBO: Glacier Jet Center Aircraft: King Air B200

Tail #: **N400EG**

Pilot: Brian Welt (PIC) - (b) (6) Co-Pilot:

Rahamen Lemberger (SIC) —

Travel Time: 45 minutes

PAX: SJ, Senator Tester, Larry Roberts, Kate Kelly, Les Braswell,

Dayna Swanson, Sgt. (0) (6), (0) (7)(C) Stephenne Harding

6:15pm MDT: Wheels down Great Falls Airport

> Location: Holman Aviation

> > (800) 843-7613

Note: This is where SJ parts ways with Senator Tester and team

Wheels up Great Falls, MT en route Boise, ID 6:45pm MDT:

> FBO: Glacier Jet Center Aircraft: King Air B200

Tail #: N400EG

Pilot: Brian Welt (PIC) - (b) (6) Co-Pilot: Rahamen Lemberger (SIC) – (b)

Travel Time: 1 hour 30 minutes

PAX: SJ, Larry Roberts, Kate Kelly, Sgr. (6) (6) (7)(7) Stephenne

Harding

Wheels down Boise, ID 8:15pm MDT:

> Location: Jackson Jet Center

> > (877) 383-3300

8:30pm MDT: Depart Boise Airport en route RON

> Car: SJ, Larry Roberts, Stephenne Harding, Kate Kelly, Lt

Note: Rhea Suh will meet group at RON

RON 8:15pm MDT:

> Location: Hampton Inn Boise - Airport

> > 3270 S Shoshone St

Boise, ID

Monday, March 17, 2014

Boise, ID → Chicago, IL → Washington, DC

8:40am MDT: Depart RON en route National Interagency Fire Center

Car: SJ, Rhea Suh, Kate Kelly, Stephenne Harding, Lt.

Set (b) (6), (b) (7)(C)

Note: Howard Hedrick and Randy Eardley will greet SJ upon arrival

to NIFC

8:45am MDT: Meeting with Cecil Andrus

Location: N

NIFC

Staff: Rhea Suh

9:30am MDT: Meeting with Idaho Congressional Delegation

Location:

NIFC

Participants: SJ

Senator Mike Crapo

Senator Jim Risch

Representative Raul Labrador Representative Mike Simpson

Staff:

Rhea Suh, Stephenne Harding

Press:

Closed

Set-up:

Roundtable Discussion

10:15am MDT: Predictive Services Group Briefing

Location: NIFC - National Interagency Coordination Center Briefing

Room

Participants: SJ

Senator Mike Crapo Senator Jim Risch Senator Ron Wyden

Representative Mike Simpson Representative Raul Labrador

Howard Hedrick, Deputy Assistant Director, Fire and

Aviation

Ed Delgado, Fire Weather Program Manager, Predictive

Camina

Jeremy Sullens, Wildland Fire Analyst, Predictive Services

Staff: Rhea Suh, Stephenne Harding

Press: Closed

Set-up: Roundtable Discussion

Format:

Howard will welcome and introduce participants

Ed will offer a 5-7 minute briefing

• Jeremy will offer a 5-7 minute briefing

10:30am MDT: Round-table Discussion of Operations and Wildland Fire w/ National

Multi-Agency Coordinating Group, Fire Directors (NMAC)

Location: NIFC – National Interagency Coordination Center Briefing

Room

Participants: SJ

Governor Butch Otter

Senator Merkley Senator Mike Crapo Senator Jim Risch Senator Ron Wyden

Representative Mike Simpson Representative Raul Labrador

Mayor Bieter, Boise, ID

John Segar, NMAC Chair, U.S. Fish and Wildlife Chief, Fire

Lyle Carlile, Fire Director, Bureau of Indian Affairs John Glenn, Fire Operations Chief, Bureau of Land

Management

Mark Koontz, Acting Wildland Fire Chief, National Park

Service

Steve Gage, Fire Operations Director, U.S. Forest Service

Aitor Bidaburu, Fire Director, FEMA, U.S. Fire

Administration

Dan Smith, Fire Director, National Association of State

Foresters

Susan Stingley, National Interagency Coordination Center

Manager

Staff: Rhea Suh, Stephenne Harding

Press: Closed

Set-up: Roundtable Discussion

11:15am MDT: Press Conference

Location: NIFC – Multi-Purpose Room

Participants: SI

Governor Butch Otter Senator Mike Crapo Senator Jim Risch Senator Ron Wyden Senator Merkley

Representative Mike Simpson Representative Raul Labrador

Staff: Kate Kelly Press: Open

Format:

Governor Otter welcomes and gives remarks; introduces SJ

• SJ gives remarks; introduces Howard Hendricks

Howard gives outlook overview; introduces Senator Crapo

Senator Crapo gives remarks; introduces Senator Wyden

- Senator Wyden give remarks; introduces Senator Risch
- Senator Risch give remarks; introduces Senator Merkley
- Senator Merkley gives remarks
- All participants stand for Q&A with media

12:00pm MDT: Depart NIFC en route Boise Airport

Car:

SJ, Rhea Suh, Kate Kelly, Lt. Sgt.

Note:

Roberta d'Amico will drive Stephenne Harding early to the

airport

12:54pm MDT:

Wheels up Boise, ID en route Chicago, IL (ORD)

Flight:

United Airlines 3485

Flight time:

3 hours 27 minutes

SJ Seat:

Ride Along:

Sgt. (b) (6), (b) (7)(0

Staff:

Rhea Suh, Kate Kelly, Stephenne Harding

5:21pm CDT:

Wheels down Chicago, IL (ORD) (44 minutes layover)

6:05pm CDT:

Wheels up Chicago, IL en route Washington, DC (DCA)

Flight:

United Airlines 624

Flight time:

1 hour 52 minutes

SJ Seat:

(b) (6), (b) (7)(C) Sgt, (6) (6) (6) (7)(9

Ride Along: Staff:

Rhea Suh, Kate Kelly, Stephenne Harding

8:57pm EDT:

Wheels down DCA



DEPARTMENT OF THE NAVY

OFFICE OF THE CHIEF OF NAVAL OPERATIONS 2000 NAVY PENTAGON WASHINGTON, DC 20380

February 12th, 2014

ICEX TIMELINE

Saturday (March 22nd and 29th)			
EDT	Alaska Time (ADT)	Event	
7:00 AM	3:00 AM	Party arrive at Joint Base Andrews	
7:30 AM	3:30 AM	Party departs Joint Base Andrews for Deadhorse, AK aboard Nevy aircraft	
3:00 PM	11:00 AM	Arrive Deadhorse & debark Navy aircraft. Short welcome & indoctrination. Change into Arctic clothing (provided at Deadhorse).	
4:00 PM	12 noon	Depart Deadhorse for ice Camp NAUTILUS aboard camp aircraft.	
6:00 PM	2:00 PM	Arrive ice Camp NAUTILUS. Welcome & short tour of camp	
6:45 PM	2:45 PM	Observe submarine surface through the ice.	
7:00 PM	3:00 PM	Embark on submarine & commence overnight embark.	

Sunday (March 23rd and 30th)			
EDT	Alaska Time (ADT)	Event	
11:30 PM	7:30 AM	Observe submarine perform exercise with another submarine from Control Room.	
1:00 PM	9:00 AM	Submarine surfaces through the ice near ice Camp NAUTILUS.	
2:30 PM	10:30 AM	Debark submarine.	
3:00 PM	11:00 AM	Depart Ice Camp NAUTILUS via camp aircraft.	
5:00 PM	1:00 PM	Arrive Deadhorse. Change out of Arctic clothing	
5:30 PM	1:30 PM	Depart Deadhorse for Joint Base Andrews aboard Navy aircraft.	
12:00 midnight	8:00 PM	Arrive Joint Base Andrews.	

THE TRIP OF THE SECRETARY TO Pennsylvania and New York City March 27, 2014

TRIP SUMMARY THE TRIP OF THE SECRETARY TO Pennsylvania and New York

March 27, 2014

Weather:

Philadelphia, PA New York City, NY

Partly Cloudy; High 49 // Low 37 Partly Cloudy High 47 // Low 38

Time Zone:

Pennsylvania New York Eastern Daylight Time Eastern Daylight Time

Advance:

Security (Philadelphia) Security (New York City) Sgt. (b) (6), (b) (7)(C)

(b

Traveling Staff:

Ride-Along Press Secretary Senior Advisor Senior Advisor Sgt. Jessica Kershaw
David Jayo
Sarah Greenberger

Bob Kramer

(b) (6), (b) (7)(C) (b) (6)

Cell Phone:

Attire:

Business entire day

Thursday, March 27th, 2014

Washington, DC → Philadelphia, PA → New York City, NY → Washington, DC

6:00am EDT: Depart Residence en route Washington DC Union Station

Car: SJ

Drive Time: ~ 8 minutes (without traffic)

Note: Jessica Kershaw and Sgt. will meet the group at Union

Station. Sgt. will have tickets in hand upon arrival

Note: David Jayo and Sarah Greenberger are traveling separately to

NYC

6:10am EDT: Arrive Washington, DC Union Station

Note: ~ 5 minute walk from vehicle to train platform

6:30am EDT: Depart Washington, DC en route Philadelphia, PA via Amtrak

Train: 130 Northeast Regional

Travel Time: 1 hour 55 minutes Ride-Along: Sgt. (b) (6) (b) (7) (c) Staff: Jessica Kershaw

8:25am EDT: Arrive Philadelphia 30th Street Station (~10 minutes to unload train and walk

to vehicle)

8:35am EDT: Depart Philadelphia 30th Street Station en route Urban League

Headquarters

Car: SJ, Sgt. Sgt. Sgt. (b) (6) (b) (7)(C) and Jessica Kershaw

Drive Time: ~ 13 minutes with traffic $//\sim 7$ minutes without traffic

8:50am EDT: Arrive Urban League Headquarters (~ 3 minutes to walk from arrival to event

sitei

Location: 121 S Broad St

Philadelphia, PA

Note: SJ will be greeted by Bill England and Regine Metellus from

Get Covered America and the Urban League respectively. There will be an opportunity for photos with participants

ahead of the speaking program

9:00am EDT: Affordable Care Act Enrollment Event

Location: Conference Room

Participants: SJ

Bill England, PA State Director, Get Covered America Regine Metellus, Philadelphia, Vice President, Urban

League

Staff: Jessica Kershaw Advance: Jason Fink Press: Open

Setup: Podium and microphone; audience seated in theater style

Format:

- o 9:00-9:03 AM Welcome by Urban League VP Regine Metellus and Introduction of State Rep. Brian Sims (3)
- o 9:03-9:05 AM Remarks by State Rep. Brian Sims and Introduction of State Sen. Vincent Hughes (2 mins)
- o 9:05-9:07 AM Remarks by State Sen Vincent Hughes and Introduction of Bill England (3 mins)
- o 9:07-9:10 AM Remarks by PA State Director Bill England and Introduction of you (3 mins)
- o 9:10-9:15 AM Remarks by you (5 mins)
- o 9:15-9:20 AM Q/A from podium w/reporters (5 mins)
- o 9:20-9:25 AM Media tour of facility (5 mins)
- o 9:25-9:30 AM Photo Opportunity at #GetCovered wall with VIPs (5 mins)

Note: This is a tight departure to ensure we make the train to NYC. Please allow 3 minutes to exit building and return to vehicle

9:30am EDT:

Depart Urban League Headquarters en route 30th Street Station

Car: SJ, Sgt. Office Sgt. (b) (6) (b) (7)(c) and Jessica Kershaw Drive Time:

 ~ 13 minutes with traffic $//\sim 7$ minutes without traffic

9:45am EDT: Arrive Philadelphia 30th Street Station (~5 minutes to walk from drop-off to

train platform)

Note: Jessica Kershaw will not be traveling to NYC

9:59am EDT: Depart Philadelphia, PA en route New York City, NY via Amtrak

> 56 Vermonter Train:

Travel Time: 1 hour 22 minutes Ride-Along: Sgt. (b) (6), (b) (7)(c)

11:21am EDT: Arrive New York's Penn Station (~10 minute walk from train platform to

vehicle)

11:35am EDT: Depart New York Penn Station en route American Eagle

Outfitters Design Office

Car: SJ, Sgt. Sgt.

~10 minutes with traffic (~3 minutes without traffic) Drive Time:

11:50am EDT: Arrive American Eagle Outfitters Design Office

> Location: 401 Fifth Ave (entrance on corner of 37th)

> > New York, NY 10016

Note: David Jayo will greet you upon arrival and escort you upstairs

12:00pm EDT: Youth Initiative Luncheon

> Participants: Michael Rempell, EVP and Chief Operating Officer,

American Eagle Outfitters

Helga Ying, VP, External Engagement and Social

Responsibility, American Eagle Outfitters

Fred Grover, Board President, AEO Foundation

Marcie Eberhart, Director, AEO Foundation

Dale Penny, President, Student Conservation Association

Jamie Patten, SVP, Marketing & Corporate Relations,

Student Conservation Association

Allison Rockefeller, Board Member, Student Conservation

Association

Tim McClimon, Vice President, CSR, American Express Jessica Beatus, Vice President, Standards & Practices,

Discovery Communications

Mason Granger, Director of Grants, The Hearst Foundation Gayle Jennings-O'Bryne, Vice President, JPMorgan Chase Global Philanthtopy

Ommeed Sathe, Vice President of Social Investment Prudential Financial

Michelle Greene, Senior Vice President & Head of CSR, New York Stock Exchange

Libby O'Connell, Senior Vice President Corporate

Outreach, History/A+E Networks

Shannon Schuyler, Principal, CSR Leader, Pricewaterhouse Mark Giuffre, Vice President of State Government

Affairs, United Parcel Service

Staff;

David Jayo

Setup:

Roundtable discussion (Le Pain Quotidien will be catering)

Format:

- Welcome & Introductions: Michael Rempell, American Eagle 5 minutes
- Statement of Purpose: Helga Ying, American Eagle 10 minutes
- Introduction of Secretary Jewell: Helga Ying
- Vision & Direction of Youth Initiative: YOU 25 minutes
- Testimonial: Allison Rockefeller 10 minutes
- Group Discussion: Q&A 30 minutes
- Close: Thank you and follow up

NOTE:

There is 30 minutes of buffer time scheduled right now (original end time for the luncheon was 1:30pm). Sarah Greenberger will meet SJ after luncheon to ride over w/SJ. David Jayo not continue to City Hall

2:00pm EDT:

Depart American Eagle en route New York City Hall

Car: SJ, Sgt. Sgt. Sgt. Sgt. Sarah Greenberger

Drive Time: ~25 minutes with traffic

2:15pm EDT:

Arrive New York City Hall (~3 minutes from arrival to Mayor's office)

Note: SJ will be greeted by the Mayor's protocol personnel and

security

2:30pm EDT:

Meeting with Mayor Bill de Blasio

Location:

Mayor's Office

Participants: SJ

Mayor Bill de Blasio Alicia Glen, Deputy Mayor

Dom Williams, Chief of Staff to the First Deputy Mayor

Staff:

Sarah Greenberger

Press:

Closed

3:15pm EDT:

Depart New York City Hall en route New York Penn Station

Car:

SJ, Sgt. Sgt. Sgt. Sgt. Sarrah Greenberger

Drive Time:

~30 minutes with traffic

3:45pm EDT:

Arrive New York Penn Station (~10 minute walk from arrival to train platform)

Note

Sgt. will have tickets in hand (Sarah Greenberger will

have her own ticket)

4:42pm EDT:

Depart New York City, NY en route Washington, DC via Amtrak

Train:

129 NE Regional

Travel Time:

3 hours 23 minutes

Ride-Along:

Sgt. (b) (6), (b) (7)(C)

Staff:

Sarah Greenberger

8:05pm EDT:

Arrive Washington, DC Union Station

United States Department of the Interior Official Travel Schedule of the Secretary

New Mexico and Oregon April 16-19, 2014



TRIP SUMMARY THE TRIP OF THE SECRETARY TO New Mexico and Oregon April 16-19, 2014

Weather:

Albuquerque, NM Klamath Falls, OR precipitation)

Chiloquin, OR Crater Lake, OR

Time Zone: New Mexico

Oregon

Advance:

Security (Albuquerque) Security (Oregon) Advance (Oregon)

Traveling Staff:

Ride Along Chief of Staff Senior Advisor to the Chief of Staff Director of Communications Director, Bureau of Indian Education

Attire:

4/17 (Commencement Address) 4/18 (Klamath Signing) 4/18 (Hike w/ Tribe) 4/19 (Nat'l Park Week Kick-off) Mostly Sunny; High 73 // Low 41 (10% chance of precipitation)

Mostly Sunny; High 66// Low 36 (10% chance of

Mostly Sunny; High 63// Low 36 (20% chance of precipitation) Mostly Sunny; High 57// Low 34 (10% chance of precipitation)

Mountain Daylight Time (-2 hours) Pacific Daylight Time (-3 hours)

Sgt. (b) (6), (b) (7)(c) (b) (6), (b) (7)(c) (c) (b) (6)

Terri Johnson (b) (6)

Lt. (b) (6), (b) (7)(C)
Laura Davis
John Bezdek
Kate Kelly
Monty Roessel



Business

Business Casual (Boots should be worn in case of mud)
Casual (outdoor) - There will be an opportunity to change at Tribal HQ
Casual (outdoor) - Equipment for Ski Patrol and Snow Shoe will be
provided by NPS

Wednesday, April 16th, 2014

Washington, DC→ Albuquerque, NM

5:00pm EDT: Wheels up Washington, DC (DCA) en route Atlanta, GA (ATL) (Contract)

Flight: Delta 1407

Flight time: 1 hour 51 minutes

SJ Seat: (b) (6), (b) (7)(C)

Ride Along: Lt. (b) (6), (b) (7)(C)

Traveling Staff: Kate Kelly Wifi: Available

6:51pm EDT: Wheels down Atlanta International Airport (1 hour 4 minute layover)

Note: Optimal time to grab something to eat

7:55pm EDT: Wheels up Atlanta, GA (ATL) en route Albuquerque, NM (ABQ) (Contract)

Flight: Delta 1617

Flight time: 3 hours 30 minutes

SJ Seat: (b) (6), (b) (7)(C)

Ride Along: Lt. (b) (6), (b) (7)(C)

Traveling Staff: Kate Kelly Wifi: Available

9:25pm MDT: Wheels down Albuquerque International Sunport (~15 minutes vehicle)

9:40pm MDT: Depart Airport en route RON

Car: SJ

Drive Time: ~9 minutes without traffic

9:50pm MDT: Arrive RON

Location: Embassy Suites Albuquerque - Hotel & Spa

1000 Woodward Place NE Albuquerque, NM 87102

Room Service: Until 10:00pm Wifi: Available

Gym: Yes

1 65

Thursday, April 17th, 2014

Albuquerque, NM → Medford, OR

MORNING NOTES:

Breakfast is complimentary located on the first level of the hotel

Luggage should be packed and ready to go if traveling on to Medford

Remember to collect lodging receipt

7:30am MDT: Depart RON en route Southwest Indian Polytechnic Institute

(b) (6), (b) (7)(C), (b) (7)(E)

Drive Time: ~ 16 minutes without traffic (allowing a 14 minute buffer)

7:50am MDT: Arrive Southwest Indian Polytechnic Institute

Location: 9169 Coors Blvd NW

Albuquerque, NM 87120

Note:

Dr. Allison, Valerie Montoya, Monte Monteith, and Darva Randolph

greet SJ upon arrival

8:00am MDT:

Tour of SIPI's Science and Technology Building

Participants:

SJ

Dorothy Wester, Department Chair, Advanced Technical Education Dr. Nader Vadice, Instructor/Coordinator, Engineering Program Andrew Stratton, Instructor, Geospatial Information Technology

Massoud Ahghar, Instructor, Engineering Angie Sells, Instructor, Natural Resource Erin Riley, Instructor, Natural Resource

Students

Press:

Closed

Staff:

Kate Kelly, Monty Roessel

Format:

• Dr. Allison and faculty will lead SJ on a brief tour of the building to visit labs and introduce her to students and hear about their ongoing work and projects

8:25am MDT:

Walk from Science and Technology Building en route Hogan Building

8:30am MDT;

Reception with Southwest Indian Polytechnic Institute Faculty, Board of

Regents and other VIPS

Location:

Hogan Building

Participants:

SJ Dr. Sherry Allison, President

Please see separate attachment for full list of RSVP

Press: Closed

ress: Close

Staff:

Kate Kelly, Monty Roessel

Format:

- 8:30am mix and mingle with guests (light breakfast will be served)
- 9:25am guests will be asked to head to gymnasium; participants will line up with graduates

10:00am MDT:

Commencement Address to the 2014 Graduates of SIPI

Location:

Gymnasium

Participants:

SJ

Dr. Sherry Allison, President
Jim Niforatos, Master of Ceremonies

Darva Randolph, Chair, Board and Regents
Valerie Montoya, Vice President of Academics

Attendees:

600-700 students, family members and guests Media will be advised of the commencement

Press: Staff:

Kate Kelly, Monty Roessel (Monty will be on stage with SJ)

Set-up:

Participants are seated on stage; podium center stage with audience

facing

Format:

- 10:00am: Presentation of Faculty, Board of Regents, and SJ
- 10:10am: Graduate Processional and Song & Dance Procession (performed by the Black Eagle Drum Group)
- 10:15am: Presentation of Colors by Walatowa (Jemez Pueblo) Veterans Association
- 10:25am: Star Spangle Banner performed by student Dylan Kayson
- 10:28am: Honor Song performed by Black Eagle Drum Group
- 10:30am: Invocation by student Mitchell Garcia
- 10:35am: Welcome by Darva Randolph, Chair of the Board of Regents

- 10:40am: President's message and welcome by Dr. Allsion
- 10:50am: Student of the Year Waylon Ballew offers remarks and introduces Secretary Jewell
- 11:01am: Commencement Address by Secretary Jewell (15-16 minutes)
- 11:17am: Accreditation Song performed by students Matthew Gachupin and Bryon Yepa
- 11:25am: Certification and presentation of Graduates
- 11:30am: Announcement of Graduates Names
- 11:45am: Benediction by Kansas Begay (Miss Indian World)
- 11:50am: Recessional

12:00pm MDT: Graduate Luncheon

Location: Cafeteria Participants: SJ

Dr. Sherry Allison, President

Students and Families (not all will attend)

Press: Close

Staff: Kate Kelly, Monty Roessel

1:00pm MDT: Tour of SIPI Campus

Participants: SJ

Dr. Sherry Allison, President

Valerie Montoya, Vice President of Academics

Monte Monteith, Education Specialist

Press: Closed

Staff: Kate Kelly, Monty Roessel

Format:

 SJ will be given a tour on the campus, specifically to see the property boundaries, library, residential halls, early childhood learning center, academic buildings, Albuquerque Area Dental Clinic, and the community farm

1:40pm MDT: Depart Southwest Indian Polytechnic Institute en route USFWS Regional Office

(b) (6), (b) (7)(C), (b) (7)(E)

Drive Time: - 17 minutes without traffic

2:00pm MDT: Arrive USFWS Regional Office

Location: 500 Gold Avenue

Albuquerque, NM 87102

Note: Joy Nicholopoulos and Jose Viramontes will greet SJ upon arrival

2:05pm MDT: Meet and Greet with USFWS Regional Employees

Location: Regional Office

Press: Closed

Attendees: ~90 USFWS employees

Format:

- Deputy Regional Director Joy Nicholopoulos will welcome and introduce SJ
- SJ will offer remarks; take Q&A from the audience

2:45pm MDT: Depart Regional Office en route Valle de Oro Urban National

Wildlife Refuge (b) (6), (b) (7)(C), (b) (7)(E)

Drive Time: ~ 10 minutes without traffic

3:00pm MDT: Tour of Valle de Oro Urban National Wildlife Refuge

Participants: S.

Joy Nicholopoulos, Deputy Regional Director, USFWS

Press: Closed Staff: Kate Kelly

Set-up: Walking/Driving Tour

4:00pm MDT: Depart Valle de Oro Urban National Wildlife Refuge en route Airport

(b) (6), (b) (7)(C), (b) (7)(E)

Drive Time: ~ 10 minutes without traffic

4:15pm MDT: Arrive Albuquerque International Support (~10 minutes to unload and walk)

5:13pm MDT: Wheels up Albuquerque, NM (ABQ) en route Denver, CO (DEN)

Flight: United 4907
Flight time: 1 hour 32 minutes
SJ Seat: (b) (6), (b) (7)(C)

Ride Along: Lt. Kate Kelly
Wifi: Not available

6:45pm MDT: Wheels down Denver International Airport (1 hour 6 minute layover)

Note: Optimal time to grab snack

7:51pm MDT: Wheels up Denver, CO (DEN) en route Portland, OR (PDX)

Flight: United 1199
Flight time: 2 hours 48 minutes
SJ Seat: (b) (6), (b) (7)(C)
Ride Along: Lt.

Traveling Staff: Kate Kelly
Wifi: Not available

NOTE: TIME ZONE CHANGE MDT \rightarrow PDT

9:39pm PDT: Wheels down Portland International Airport (51 minute layover)

10:30pm PDT: Wheels up Portland, OR (PDX) en route Klamath Falls, OR (LMT)

Flight: United 5437
Flight time: 1 hour 8 minutes

11:38pm PDT: Wheels down Klamath Falls Airport (~10 minutes to vehicle)

11:50pm PDT: Depart Airport en route RON

(b) (6), (b) (7)(C), (b) (7)(E)

Drive Time: ~ 11 minutes (4 minute buffer)

12:05am PDT: Arrive RON

Location: Holiday Inn Express & Suites

2430 South Sixth Street

Klamath Falls, OR 97601

Room Service: No Wifi: Yes Gym: Yes

Friday, April 18th, 2014

Klamath Falls, OR → Chiloquin, OR → Klamath Falls, OR

MORNING NOTES:

Terri will suggest breakfast options for folks

Luggage can remain at hotel

7:10am PDT: Depart RON en route Collier Logging Museum

(b) (6), (b) (7)(C), (b) (7)(E)

Drive Time:

~37minutes (8 minute buffer)

7:55am PDT:

Arrive Collier Logging Museum

Location:

46000 U.S. 97

Chiloquin, OR 97624

8:00am PDT:

Meet and Greeting with DOI Regional Employees

Location:

Collier Logging Museum

Participants:

SJ

John Bezdek

Matt Baun, USFWS

20-25 DO1 Regional Employees

Press:

Closed

Format:

John Bezdek will welcome everyone and introduce SJ

 SJ will offer remarks and thank the employees for all their hard work on the settlement

SJ will take Q&A with folks

9:00am PDT:

Meet and Greet with Principals

Location:

Collier Logging Museum

Participants:

SJ

Governor Kitzhaber Senator Merkley Senator Wyden

Kathy Sullivan, NOAA Administrator

Press:

Closed

Format: Matt Baun will brief Principals on the ceremony program

9:25am PDT:

Walk to Event site down by the River (5 minutes)

9:30am PDT:

Upper Klamath Basin Comprehensive Agreement Signing Ceremony

Location:

Collier State Park - Outdoors on the River

Participants:

SJ

Governor Kitzhaber Senator Merkley Senator Wyden Kathy Sullivan, NOAA Administrator

John Laird, Secretary, California Department of Natural Resources

Don Gentry, Chairman, Klamath-Modoc-Yahooskin Tribes

Richard Whitman, Natural Resources Advisor to the Governor (will

serve as MC of the program)

Becky Hyde, Rancher

Roger Nicholson, Rancher

Attendees: ~ 150-200 invited local stakeholders and interested parties (Governor's

office is taking lead on invitations)

Press:

Open Staff:

Kate Kelly, Laura Davis, John Bezdek

Advance:

Terri Johnson

Set-up:

Podium facing audience; river flowing and American flag behind

speakers; signing table to speakers right; microphone and

sound system

Format:

Richard Whitman will ask attendees to take seats (participants will sit in the front row in reserved seating); he will welcome everyone and introduce Tribal Elder for prayer

- Tribal elder will open with a prayer
- Tribal song will be played
- Richard will introduce Governor Kitzhaber (Tribe will present Gov with a gift)
- Governor Kitzhaber will offer remarks; introduce SJ (Tribe will present SJ with
- SJ will offer remarks (5 minutes); introduce Senator Wyden (Tribe will present Sen with a gift)
- Senator Wyden will offer remarks; introduce Senator Merkley (Tribe will present Sen with a gift)
- Senator Merkley will offer remarks; introduce Administrator Sullivan (Tribe will present Administrator with a gift)
- Administrator Sullivan will offer remarks; introduce Secretary Laird
- Secretary Laird will offer remarks; and return to his seat
- Richard Whitman will introduce Chairman Gentry
- Chairman Gentry will offer remarks
- Richard Whitman will come back to the podium to introduce Roger Nicholson, Garret Roseberry and Becky Hyde (each individually)
- Roger, Garret Roseberry and Becky will offer remarks (2 minutes each)
- Richard will then ask Principals and group 1 of signatories to the table Gov Kitzhaber, Don Gentry, Roger Nicholson, Becky Hyde, and Garret Roseberry; they will sign document with Principals standing behind (SJ, Senators Wyden & Mekley, Administrator Sullivan & Secretary Laird)
- Richard will then ask group 2 of signatories to the table and group 1 will stand behind with Principals
- Richard will then ask group 3 of signatories to the table and group 2 will join group 1 and the Principals for a full photo op
- SJ & Administrator Sullivan to hand letters of support to signatories
- Richard will thank everyone for coming; reception hosted by Tribe to follow

11:00am PDT:

Media Availability for Principals

Staff:

Kate Kelly

11:15am PDT:

Walk to Collier State Park Bunkhouse (5 minutes)

11:20am PDT:

Arrive Bunkhouse

Notes:

Principals will have an opportunity to change clothes for hike; Administration building next door is available for staff to change

11:30am PDT:

Drive Across the Highway to Celebration Luncheon

Car:

SJ, Sgt. [10] Laura Davis, Kate Kelly

11:35am PDT:

Celebration Luncheon

Location:

Tent set up across the Highway from Logging Museum

Format:

No official program - mix and mingling with event attendees

12:15pm PDT:

Depart Collier State Park en route Mazama Hike through tribal lands



Drive Time:

1 hour (approximate)

1:15pm PDT:

Hike Round Butte with Klamath Tribes

Location:

Mazama Hike on Tribal Lands

Participants:

SJ

Governor Kitzhaber (may need to depart early) Chairman Don Gentry, Klamath Tribes

Jeff Mitchell, Klamath Tribes

Kathy Sullivan, NOAA Administrator

Secretary John Laird, California Dept. of Natural Resources

Staff Listed below

Press:

Closed

Staff:

Kate Kelly, Laura Davis, John Bezdek,

David Harder, Anna Harder (daughter),

NOAA Staff:

Will Stelle, Irma Lagomarisino, Celeste Leroux

Oregon Staff:

Richard Whitman

California Staff: Liane Randolph, Chief Counsel to Secretary Laird

Set-up:

Walking hike

3:00pm PDT:

Depart Round Butte en route RON 7)(C), (b) (7

Drive Time:

1 hour and 30 minutes (approximate)

4:30pm PDT:

Arrive RON

Location:

Holiday Inn Express & Suites

2430 S 6th St

Klamath Falls, OR 97601

Room Service:

Wific

Gym:

Yes Yes

6:30pm PDT:

Team Dinner

Location:

Klamath Basin Brewing Company

1320 Main St

Klamath Falls, OR 97601

Participants:

SJ

Laura Davis John Bezdek Kate Kelly Terri Johnson

Sgt. (6) (6) (6) (7)(6)
Lt. (5) (6) (6) (7)(6)
LEO (Steve)

9:00pm PDT:

RON

Location:

Holiday Inn Express & Suites

2430 S 6th St

Klamath Falls, OR 97601

Room Service:

Wifi:

Gym:

Yes Yes

No

Saturday, April 19th, 2014

Crater Lake, OR → Seattle, WA

8:30am PDT:

Depart RON en route Crater Lake National Park Headquarters

Drive Time:

~52 minutes (8 minutes buffer alotted)

9:30amPDT:

Arrive Crater Lake National Park Headquarters

Note:

Superintendent Ackerman and will greet SJ upon arrival

SJ will have an opportunity to greet Park Staff (5) and the Ski Patrol

team

and gear up

NPS Team:

Mac Brock, Scott Burch, Curt Dimmick, Chip Davis, Marsha McCabe,

Jan Lemons, Greg Funderburk, Lucy Gasaway, Darby Robinson,

Emily Prud'homme, Annie Kilby, Jordan Neumann

Ski Patrol:

Heather Hendrixson, Kris Fischer. Tonya Fischer & Greg Funderbunk

9:50am PDT:

Drive to West Rim

10:00am PDT:

Patrol Loop with the Crater Lake Ski Patrol (Cross Country Skiing)

Location:

West Rim (near Rim Cafe)

Participants:

ŚJ

Heather Hendrixson

Kris Fischer Tonya Fischer

Greg Funderbunk, CLNP Fire Management Officer

Press:

Closed

Staff:

Kate Kelly

11:20am PDT:

Arrive at Rim Cafe via Cross Country Skis, freshen up prior to Partner Meeting

11:30am PDT:

Stakeholder/Partner Meeting

Location:

Rim Village Cafe

Participants:

SJ

Craig Ackerman, Superintendent, Crater Lake National Park

Mac Brock, National Park Service

George Buckingham, Friends of Crater Lake Judy Buckingham, Friends of Crater Lake Scott Burch, National Park Service Jim Chadderton, Discover Klamath Perry Chocktoot Jr, Klamath Tribes

Gary Cunningham, Northwest Area Foundation Tammy Coleman, Southern Oregon University Gary Cunningham, Northwest Area Foundation

Curt Dimmick, National Park Service

Todd Davidson, Oregon Tourism Commission/Travel Oregon

Chip Davis, National Park Service

Kris Fischer, Ski Patrol Tonya Fischer, Ski Patrol Greg Funderbunk, Ski Patrol Don Gentry, Klamath Tribes Mary Gentry, Klamath Tribes Heather Hendrixson, Ski Patrol

Carolyn Hill, Carter Lake Trust/Travel Southern Oregon Jerry Jacobson, Carter Lake Natural History Association

Darlene Koontz, Lassen Volcanic National Park Tim Mahoney, Xanterra Parks and Resorts Marsha McCabe, National Park Service

Vicki Snitzler, Oregon Caves National Monument Kevin Talbert, Crater Lake Natural History Association

Bill Thomdike. Crater Lake Trust

Greg Walter, Crater Lake Natural History Fred Wickham, Prospect Historic Hotel Charles Willis, Xanterra Parks and Resorts

Press: Staff: Closed

Staff: Terri Johnson

Set-up:

Roundtable Discussion; box lunches provided

Format:

Craig Ackerman will welcome the group and introduce SJ

• SJ will have an opportunity to give opening remarks; SJ will ask participants to introduce themselves; SJ will open up the conversation to open dialogue

12:30pm PDT:

Walk to Community House

(5 minute walk), opportunity for restroom break and/or look out over Crater Lake

12:45pm PDT:

National Park Week Kick-off

Location:

Crater Lake Community House

Participants:

SJ

Craig Ackerman, Superintendent, Crater Lake National Park Zane Harwood, Network Charter School Student (15 years old)

Attendees:

20-25 key partners and stakeholders, as well as 20-25 students from

Network Charter School based in Eugene, OR

Press:

Open

Staff: Advance: Kate Kelly Terri Johnson

Set-up:

Podium with microphone; DOI and American flags as backdrops;

audience and press facing speakers

Format:

Craig Ackerman will welcome attendees and introduce SJ

SJ will deliver remarks

Craig will introduce Zane

Zane will talk about his story and why National Parks are important to him

Craig will conclude speaking portion

SJ and Wyden will speak to the media directly following the program

1:30pm PDT:

Snowshoe Rim Village With Network Charter School Students

Location:

Crater Lake National Park, departs right outside Community House

Participants:

Craig Ackerman, Superintendent, Crater Lake National Park

Students

Press:

Open

Staff:

Kate Kelly

Advance:

Terri Johnson

2:30pm PDT:

Depart Crater Lake National Park en route Rogue Valley Int'l-Medford Airport

Drive Time:

~ I hour 40 minutes (providing a 20 minute buffer)

5:15pm PDT:

Wheels up Medford, OR (MFR) en route Portland, OR (PDX) (Personal)

Flight:

Alaska Airlines 2094

Flight time:

SJ Seat:

1 hour

Wifi:

Not Available

6:15pm PDT:

Wheels down Portland International Airport (PDX) (45 minute layover) (Personal)

7:00pm PDT:

Wheels up Portland, OR (PDX) en route Seattle, WA (SEA)

Flight:

Alaska Airlines 2094

Flight time: SJ Seat:

48 minutes

Wifi:

Not Available

7:48pm PDT:

Wheels down Seattle-Tacoma International Airport

United States Department of the Interior Official Travel Schedule of the Secretary

Washington April 24-25, 2014



TRIP SUMMARY THE TRIP OF THE SECRETARY TO Washington April 24-25, 2014

Weather:

Seattle, WA Showers; High 55 // Low 44 (50% chance of precipitation) Suquamish, WA Showers; High 53 // Low 44 (50% chance of precipitation) Sammamish, WA Showers; High 58 // Low 40 (40% chance of precipitation)

Time Zone:

Washington Pacific Daylight Time (-3 hours)

Advance:

Cell Phone: Security Sgt(b)(6),(b)(7)(C)

Traveling Staff:

Deputy A/S, Office of Indian Affairs Larry Roberts Deputy Director of Communications Blake Androff

Attire (expect rain both on Thursday and Friday):

Tribal Summit Business Casual (brief tour on the backend of the meeting) Casual - outdoor activity (potential to be muddy) Salmon Release

Wednesday, April 23rd, 2014

Seattle, WA

11:00am PDT:

Meeting with Howard Shultz, CEO of Starbucks

Location:

Starbucks Headquarters

2401 Utah Avenue South - Suite 800

Seattle, WA 98134

Participants:

SJ

Howard Shultz

Press:

Closed

Staff:

David Jayo

Thursday, April 24th, 2014

Seattle, WA → Suquamish, WA → Seattle, WA

Morning Notes:

Larry will head to the summit early to participate in the panel discussions

· Sgt. Putnam will pick SJ up from her residence

. Blake will meet SJ and Sgt. Putnam at Lola's and ride to Ferry Dock with them

8:30am PDT:

Depart Residence en route Lola's

Car:

SJ, Sgt. (6)(6),(6)(7)(6) Captain Moore

Drive Time:

~ 17 minutes without traffic

9:00am PDT:

Coffee with Tom Campion

Location:

Lola

2000 4th Ave Seattle, WA 98121

9:45am PDT:

Depart Lola's en route Seattle Ferry Terminal

Car:

SJ, Sgt. Captain Moore, Blake Androff

Drive Time:

- 3 minutes without traffic

10:40am PDT:

Ferry Ride from Seattle Ferry Terminal en route Bainbridge Island Terminal

Duration:

~ 35 minutes

Notes:

Sgt. Sgt. Captain Moore, and Blake Androff will be with SJ on

ferry ride.

SJ Vehicle will be on ferry as well.

11:15am PDT:

Arrive Bainbridge Island Ferry Dock

Note:

- 10 minutes to unload ferry

11:25am PDT:

Depart Ferry Dock en route Suquamish Tribal Longhouse

Car:

SJ, Blake Androff, Sgt. Captain Moore

Drive Time:

~ 13 minutes

11:40am PDT:

Arrive Suquamish Tribal Longhouse

Location:

18490 Suquamish Way Suquamish, WA 98392 (needs to be confirmed)

Note:

SJ will be greeted by Larry Roberts, Congressman Kilmer and

Suguamish Chairman Leonard Forsman

12:00pm PDT: Remarks at the 6th District of Washington Tribal Summit

Location: House of Awakened Culture

Participants:

Congressman Kilmer

Chairman Forsman, Suquamish Tribe

Attendees: ~75-100 individuals from the Tribal Councils, District staff, other

tribal staff

Tribes: Hoh

> Lower Elwha Makah Quinault Ouileute

Jamestown S'Klallam Port Gamble S'Klallam

Skokomish Suquamish

Press: Open

Staff: Larry Roberts, Blake Androff

Format:

12:00pm - Chairman Forsman will open with remarks and introduce Congressman Kilmer

12:05pm - Congressman Kilmer will offer remarks and introduce SJ

12:10pm - SJ will offer keynote address (10 minutes); then do 15 minutes of

12:30pm - Chairman Forsman will conclude summit and invite folks to lunch

12:33pm - Photo opportunity with SJ and the Tribal Chairs

12:35pm PDT: Press Availability

> House of Awakened Culture Location:

Participants: SJ

> Congressman Kilmer Chairman Forsmam Larry Roberts

Blake Androff Staff:

Luncheon with Tribal Chairs 12:45pm PDT:

> Suquamish Museum Location:

Participants: SJ

Congressman Kilmer

Chairman Leonard Forsman, Suquamish Tribe

Chairwoman Maria Lopez, Hoh Tribe

Chairwoman Frances G. Charles, Lower Elwha Tribe

Chairman Timothy Green, Sr., Makah Tribe

Chairman Jeromy Sullivan, Port Gamble S'Klallam Tribe

Chairman Tony Foster, Quileute Nation Chairwoman Fawn Sharp, Quinault Nation

Chairman Charles "Guy" Miller, Skokomish Tribe

Chairman Ron Allen, Jamestown S'Klallam Tribe

Closed Press:

Staff: Blake Androff, Larry Roberts Roundtable Discussion Set-up:

2:00pm PDT: Reservation Windshield Tour with Suquamish Tribe

Participants:

Congressman Kilmer

Chairman Forsman

Council Members from Suquamish Tribe

Press: Ope

Staff: Blake Androff, Larry Roberts

Set-up: Walking Tour

2:30pm PDT: Depart Suquamish Reservation on route Bainbridge Island Ferry Dock

Car: SJ, Blake Androff, Sgt. [610] Larry Roberts, Captain Moore

Drive Time: - 13 minutes without traffic

2:45pm PDT: Arrive Bainbridge Island Ferry Dock // Load onto Ferry

3:00pm PDT: Ferry Ride from Bainbridge Island en route Scattle Ferry Terminal

Duration: ~35 minutes

3:35pm PDT: Arrive Seattle Ferry Terminal

Note: ~ 10 minutes to unload

3:45pm PDT: Depart Seattle Ferry Terminal en route Residence

(b) (6), (b) (7)(C), (b) (7)(E)

Friday, April 25th, 2014

Seattle, WA → Sammamish, WA

Morning Notes:B

Sgt. Putnam, Captain Moore and Blake will pick up SJ at her residence

11:15am PDT: Depart Residence en route Ebright Creek

Car: SJ, Blake Androff, Sgt. 616.00706 Captain Moore

Drive Time: ~ 26 minutes without traffic

11:45am PDT: Arrive Ebright Creek

Location: 148 East Lake Sammamish Pkwy SE

Sammamish, WA

Notes: Robyn Thorsen and Dow Constantine will greet SJ upon arrival

12:00pm PDT: Lake Sammamish Urban Wildlife Refuge Partnership Event

Location: Ebright Creek

Participants: SJ

Tom Vance, Mayor, Sammamish, WA Dow Constantine, King County Executive

Richard Hannan, Deputy Regional Director, USFWS

Representative from the Snoqualmie Tribe

Representatives from Washington Department of Fish and Wildlife

and Washington State Parks

Press: Open

Staff: Blake Androff

Set-up: Standing microphone and speaker; Ebright Creek as backdrop

Format:

12:00pm - Mayor Vance will welcome and give an overview of the days

activities

- 12:05pm Snoqualmie Tribe Rep will perform a drum song while the Fry release occurs; Robyn Thorsen and Brad Thompson (USFWS Fishery) will show SJ where to go during this time
- 12:35pm Dow Constantine will offer remarks and introduce SJ
- 12:37pm SJ remarks (5-8 minutes)
- 12:45pm 2-3 minutes of remarks from each of the Working Group Partners
 - TH Fred Butler, Mayor, City of Issaquab
 - TH Fred Stokes, Councilmember, City of Bellevue
 - TH Carolyn Lubenau, Snoqualmie Tribal Council Chair
 - Bob Everitt, Regional Director, WA Department of Fish and Wildlife, North Puget Sound - Region 4
 - Peter Herzog, Assistant Director, WA State Parks
 - Rosendo Guerrero, State President, WA Council of Trout Unlimited
 - Ilene Stahl, Board Member, Friends of Pine Lake
 - David St. John, Lake Sammamish Kokanee Work Group
- 1:15pm Speaking program concludes
- 1:15pm-2:00pm Optional Reception on site (SJ does not have to partake in this, but is welcome to)

1:15pm PD1: Depart Ebright Creek en route Residen	1:15pm PDT:	Depart Ebright Creek en route Residence
---	-------------	---

Car: SJ, Blake Androff, Sgt. (9)(8)(8)(7)(9) Captain Moore

United States Department of the Interior Official Travel Schedule of the Secretary

Minnesota April 27-28, 2014



TRIP SUMMARY THE TRIP OF THE SECRETARY TO Minnesota April 27-28, 2014

Weather: St. Paul, MN Showers; High 50 // Low 42 (70% chance of precipitation)

Time Zone:

Minnesota Central Daylight Time (-1 hours)

Advance:

Security Sgt. (b) (6), (b) (7)(C) Advance Francis Iacobucci

Traveling Staff:

Ride Along Senior Advisor David Jayo **Deputy Director of Communications** Blake Androff Cell Phone:



Casual entire day (plan for rain and wind)

Sunday, April 27th, 2014

Seattle, WA → Minneapolis, MN

1:10pm PDT: Wheels up Seattle, WA (SEA) en route Minneapolis, MN (MSP (Contract)

Flight: Alaska 34

Flight time: 3 hours 10 minutes

SJ Seat:

Wifi: TBD

NOTE: TIME ZONE CHANGE PDT TO CDT

6:20pm CDT: Wheels down Minneapolis-Saint Paul International Airport (~15 minutes to vehicle)

Location: 4300 Glumack Dr

St. Paul, MN 55111

6:35pm CDT: Depart Airport en route RON

Car: SJ, Sgt. St.

Drive Time: ~ 14 minutes without traffic

6:50pm CDT: Arrive RON // Freshen up

Location: DoubleTree Suites by Hilton

411 Minnesota Street Saint Paul, MN 55101

Room Service: Until 11:00pm Wifi: Available

Gym: Yes (24/7 on 3rd floor)

7:15pm CDT: Depart RON en route Kincaid's (walk if it's not raining)

Car: SJ, Paul Labovitz, David Jayo, Sgt. (b) (6), (b) (7)(C) Sgt. (9)(6), (b)

Note: Paul will meet SJ at RON and walk over with her

7:30pm CDT: Dinner

Location: Kincaid's Restaurant

380 St Peter St, St Paul, MN 55102

St. Paul, MN

Attendees: SJ

Paul Labovitz, NPS

David Jayo

Jay Cowles, Chairman of the Mississippi River Fund

Katie Nyberg, Executive Director the the Mississippi River Fund

Monday, April 28th, 2014

St. Paul, MN → Washington, DC

MORNING NOTES:

- Room Service and Starbucks open at 6:00am for breakfast
- Luggage should be packed and ready to go
- Remember to collect lodging receipt

9:40am CDT: Depart RON on route Harriet Island

(b) (6), (b) (7)(C), (b) (7)(E

Drive time: -5 minutes without traffic

9:45am CDT: Arrive Harriet Island - Wigington Pavillion

Location: 200 Dr. Justus Ohage Blvd

Saint Paul, MN 55107

Notes: Paul Labovitz and Anne Hunt will greet SJ upon arrival

10:00am CDT: Signing of the Memorandum of Understanding with The Y and National League of

Cities

Location: Harriet Island - Wigington Pavillion

Participants: S.

Chris Coleman, Mayor, Saint Paul, MN Ralph Becker, Mayor, Salt Lake City, UT

Neil Nicoll, President, The Y

Alison Mohan-Lucas, YMCA Program

Paul Labovitz, National Park Service (will also service as Master of

ceremonies)

Attendees: 100 invited stakeholders and guests

Press: Open

Staff: Blake Androff, David Jayo

Advance: Francis Iacobucci

Set-up: A podium with a microphone connected to speakers will be set up for

the program; American and Minnesotan flags, there will be a signing table next to the podium for the MOU signing; chair will be set up for

attendees; a press area will be designated facing the podium

Format:

10:00am - Paul Labovitz will welcome the attendees, and introduce SJ

10:05am - SJ will offer remarks (5 minutes); introduces Mayor Coleman

10:10am - Mayor Coleman will offer remarks; introduce Mayor Becker

10:15am - Mayor Becker will offer remarks: introduce Neil Nicoll

10:20am - Neil Nicoll will offer remarks; introduce Alison Mohan-Lucas

10:25am - Alison will share her story

• 10:27am - Paul Labovitz will ask signatories to approach the table (photogs should be positioned at this point); Signatories will sign the document

10:29am - Paul Labovitz will conclude the event

10:45am CDT: Press Availability

Location: Site to be designated near event location

Participants: SJ

Mayor Coleman Mayor Becker Neil Nicoll

Staff: Blake Androff

11:00am CDT: Service Project

Location: Harriet Island (outdoors)

Participants: SJ

Neil Nicoll, President, The Y

Mayor Coleman

Paul Labovitz, National Park Service

18-20 Youths from the Y
Open - broll opportunity

Press: Open - broll opportunity
Staff: David Jayo, Blake Androff

Advance: Francis Iacobucci

Format:

SJ will participate in a tree planting near Kelly's Landing and a new playground

just upstream from Wigington Pavilion on Harriet Island. The project will include planting native trees (cottonwoods, hackberries, swamp white oaks and quaking aspen), mulching and watering

12:00pm CDT:

Stakeholder Meeting

Location:

Padelford Boat (load onto the dock and take off into the river)

(Dock is ~2 minute walk from Harriet Island Pavillion)

Participants:

SJ

Chris Coleman, Mayor, Saint Paul, MN

Neil Nicoll, President, The Y

Paul Labovitz, National Park Service

40-50 Invited Stakeholders

Press:

Closed

Staff:

David Jayo, Blake Androff

Advance:

Francis Iacobucci

Set-up:

Roundtable

Notes:

Lunch will be provided

Format:

12:00pm - Katie Nyburg, Executive Director the the Mississippi River Fund and Neil Nicoll will welcome guests; invite guests to eat lunch

12:20pm - Paul Labovitz will introduce SJ

• 12:22pm - SJ will give remarks on her priorities and vision, then open it up to dialogue with the attendees

1:30pm - Boat returns back to dock

1:40pm CDT:

Denart Harriet Island en route Minneanolis-Saint Paul International Airport

~16 minutes without traffic

4:50pm CDT:

Wheels up St. Paul, MN (MSP) en route Washington, DC (DCA) (Contract)

Flight:

US Airways 3312

Flight time:

2 hours 39 minutes

SJ Seat:

Ride Along:

Sgt.

David Jayo, Blake Androff, Francis Iacobucci

Staff:

TBD

Wifi: NOTE:

TIME ZONE CHANGE FROM CDT TO EDT

8:29pm EDT:

Wheels down Washington, DC (DCA)

United States Department of the Interior Official Travel Schedule of the Secretary

California and Arizona May 4 - 7, 2014



TRIP SUMMARY THE TRIP OF THE SECRETARY TO California and Arizona May 4-7, 2014

Weather:

San Francisco, CA
Mostly Sunny; High 64 // Low 50 (0% chance of precipitation)
Stanford, CA
Mostly Sunny; High 69 // Low 50 (0% chance of precipitation)
San Diego, CA
Mostly Sunny; High 63 // Low 57 (0% chance of precipitation)

Palm Springs, CA Mostly Sunny; High 84 // Low 61 (0% chance of precipitation)

Phoenix, AZ Mostly Sunny; High 89 // Low 62 (0% chance of precipitation)
San Carlos, AZ Mostly Sunny; High 78 // Low 53 (0% chance of precipitation)

Time Zone:

California Pacific Daylight Time (-3 hours behind Washington, DC)
Arizona Mountain Standard Time (-3 hours behind Washington, DC)

Advance:

Security (Northern CA)
Security (Southern CA)
Security (Phoenix)
Security (San Carlos)
Advance (Southern CA)
Advance (Southern CA)
Advance (Arizona)
Security (Northern CA)
Security (San Carlos)
Security (Southern CA)
Security (Southern C

(b) (6), (b) (7)(c)

Traveling Staff:

Deputy Secretary
Press Secretary
Senior Advisor
DOI Photographer
Deputy ASIA
Ride Along
DMike Connor
Jessica Kershaw
David Jayo
Tami Heilemann
Larry Roberts
Sgt. (b) (6), (b) (7)(C)

(b) (6)

Attire:

Woods Institute: Business

HCP Visit: Casual (small hike involved - long pants needed)

Youth Roundtable: Business Casual Climate Change Event: Business Casual DRECP: Business Casual San Carlos Apache Visit: Business Casual Tribal Energy: Business Casual

Sunday, May 4, 2014

Washington, DC → San Francisco, CA

2:57pm EDT:

Wheels up Washington, DC (IAD) en route San Francisco, CA (SFO)

Flight:

United 560

Flight time:

5 hours 58 minutes

SJ Seat: Ride-Along:

Staff:

Jessica Kershaw, Tami Heilemann

Wifi:

NOTE:

TIME ZONE CHANGE EDT to PDT

5:55pm PDT:

Wheels down San Francisco International Airport (~15 minutes to vehicle)

6:10pm PDT:

Depart Airport en route RON

Drive Time:

- 20 minutes without traffic (- 40 minutes - 60 minutes

with traffic)

7:00pm PDT:

Arrive RON // Drop bags and Freshen-up

Location:

San Francisco Marriott Union Square

480 Sutter St San Francisco, CA

7:20pm PDT

Depart RON en route Kokkari Estiatorio

Car:

SJ, Sgt. Sgt.

Drive time:

~ 5 minutes

7:30pm PDT:

Dinner with John Leshy, Former DOI Solicitor

Location:

Kokkari Estiatorio 200 Jackson St.

San Francisco, CA 94111

9:00pm PDT:

Depart Kokkari Restaurant en route RON

Car:

SJ, Sgt. Sgt.

Drive time:

- 5 minutes

9:05pm PDT

Arrive RON

Location:

San Francisco Marriott Union Square

480 Sutter St

San Francisco, CA

Room Service:

Until 11:00pm

Wifi:

Available

Gym:

Yes

Monday, May 5th, 2014

San Francisco, CA → Stanford, CA → Pittsburg, CA → San Francisco, CA

MORNING NOTES:

- There will be an opportunity to change attire after the Summit and before the HCP visit remember a change of clothing
- Hotel Restaurant is open for breakfast at 6:30am

7:45am PDT: Depart RON en route Stanford Institute for Economic Policy Research

(b) (6), (b) (7)(C), (b) (7)(E)

Drive time: -45 minutes without traffic

8:45am PDT: Arrive Stanford Institute for Economic Policy Research

Location: John A. and Cynthia Fry Gunn Building

366 Galvez Street Stanford, CA 94305

Notes: David Jayo and Sherrie Taguchi will greet SJ upon arrival

9:30am PDT: Remarks at Stanford Woods Institute for the Environment Sustainability Summit

Location: Koret-Taube Conference Room 130

Participants: SJ

Chuck Katz, Stanford Woods Institute Advisory Council

Jeffrey Koseff, Perry L. McCarty Director of the Stanford Woods

Institute for the Environment

Barton "Buzz" Thompson, Perry L. McCarty Director of the Stanford

Woods Institute for the Environment Debbie Drake Dunne, Executive Director

Attendees: Please see separate document for confirmed attendees

Press: Closed

Staff: Jessica Kershaw, David Jayo, Tami Heilemann

Set-up: Audience will be seated at 15 round tables; stage with podium and

sound positioned at front of room; SJ will be seated at front table and

called up to stage for remarks

Format:

9:30am - Buzz Thompson will welcome the audience and introduce Chuck Katz

9:35am - Chuck Katz will offer remarks and introduce SJ

 9:40am - SJ will offer remarks (20-30 minutes); Q&A with the audience for remaining time

10:30am - O&A concludes

NOTE: David Jayo will stay at Stanford for the CEO Roundtable discussion

immediately following SJ remarks

10:40am PDT: Denart Stanford Institute for Economic Policy Research en route Kreiger Peak

(b) (6), (b) (7)(C), (b) (7)(E)

Drive time: -1 hour 15 minutes without traffic

12:00pm PDT: Arrive Kreigor Peak (arrival will be in Pittsburg, CA, and participants will load

into vehicles for transport to Kreigor Peak)

Note: Contra Costa County is providing box lunches

12:15pm PDT: Hike in the East Contra Costa Habitat Conservatory

Location: Kreigor Peak

Participants: S.

Jennifer Norris, Field Supervisor, USFWS, Sacramento Field Office

Dan Cox, HCP Coordinator, USFWS, Region 9

John Kopehik, Executive Director, Contra Costa County

Abigail Fateman, Manager, Restoration and Stewardship Program,

East Contra Costa County Habitat Conservancy

Robert Doyle, General Manager, East Bay Regional Park District Robert Nisbet, Assistant General Manager, Land Division, East Bay

Regional Park District

Beverly Lane, Board Member, East Bay Regional Park District Paul Miller, Manager, Interpretive Parkland Unit, East Bay Regional Park District

Catherine Kutsuris, Director, Contra Costa County Department of

Conservation & Development

Mary Piepho, Supervisor-District III, Contra Costa County

Salvatore Evola, Mayor, City of Pittsburg

Staff:

Jessica Kershaw, Tami Heilemann

Press: Set-up: Open - likely two reporters coming along Walking Tour - LONG PANTS REQUIRED

Format:

SJ will be driven to Kreigor Peak (part of the HCP) for a brief hike and
opportunity to view restoration projects in the valley to the south, as well as
view the preserves and urban areas (development areas).

 SI and group will continue on foot to an outdoor meeting location for the stakeholder meeting

1:30pm PDT:

East Contra Costa Habitat Conservation Plan Stakeholder Meeting

Location:

Kreigor Peak - Outdoor Location

Participants:

SJ

Congressman Jerry McNerney (CA-9)

John Kopchik, Executive Director, Contra Costa County Mary Piepho, Supervisor-District III, Contra Costa County

Jennifer Norris, Field Supervisor, USFWS, Sacramento Field Office

Staff:

Jessica Kershaw, Tami Heilemann

Press:

Open

Set-up:

This event will be outdoors; chairs and tables will be set-up for a round table discussion; while likely not needed, microphones and sound will

be provided

Format:

Jennifer Norris will welcome group; introduce SJ

SJ will offer remarks; and introduce Congressman McNerney (3-4 minutes)

- Congressman will offer remarks; introduce John Kopchick and Mary Piepho
- John and Mary offer remarks
- · SJ will then open it up for a group discussion

2:45pm PDT:

b) (6), (b) (7)(C), (b) (7)(E)

Drive time:

~45 minutes without traffic

4:00pm PDT:

Roundtable Discussion on DOI's Youth Initiative

Location:

Gap Headquarters - 15th floor Conference Room

2 Folsom Street

San Francisco, CA 94105

Participants:

SJ

Bob and Randi Fisher, The GAP and Pisces Foundation David Beckman, Executive Director, Pisces Foundation

Lauren Bechtel Dachs, Vice Chair, Stephen Bechtel Jr. Foundation Colleen Cassidy, Executive Director, Oracle Education Foundation

Randall Reynoso, EVP, Wells Fargo Ken McNeely, President, AT&T California Ezra Garrett, Executive Director, PG&E Foundation Tae Yoo, SVP, Corporate Affairs, Cisco Systems

Kathy Mulvany, Director of Corporate Affairs, Cisco Systems
Judith Hamilton, Former Board Member, National Park Foundation
Amy Lyons, Executive Director, John & Marcia Goldman Foundation

Odessa Matsubara, Virgin America Airlines

Dr. Stephen Lockhart, Chief Medical Officer, Sutter Health

Jason Morris, EVP, NatureBridge

Greg Moore, President & CEO, Golden Gate National Parks

Conservancy

Staff: Jessica Kershaw, David Jayo

Press: Closed

Set-up: Conference table style

Format:

Steve Lockhart will welcome and ask everyone to introduce themselves

Randi Fisher will welcome the group

Steve Lockhart will introduce SJ

SJ remarks (25 minutes)

SJ will open it up for a group discussion (30 minutes)

· End of event

5:30pm PDT: Depart Gap Headquarters en route RON

(b) (6), (b) (7)(C), (b) (7)(E)

Drive Time: -10 minutes without traffic

5:45pm PDT: Arrive RON // Freshen-up before Dinner

6:20pm PDT: Depart RON en route Absinthe Brasserie & Bar

Car: SJ, Sgt. 10181 (01.7182) Sgt. Sgt. 2018 (11.7182) Sgt. 2018 (

6:30pm PDT: Dinner with (b) (6)

Location: Absinthe

398 Hayes Street at Gough

San Francisco, CA

9:00pm PDT: RON

Location: San Francisco Marriott Union Square

480 Sutter St San Francisco, CA

Room Service: Until 11:00pm Wifi: Available

Gym: Yes

Tuesday, May 6th, 2014

San Francisco, CA → San Diego, CA → Palm Springs, CA → Phoenix, AZ

MORNING NOTES:

Staff traveling to San Diego and Palm Springs should ensure they check-out, collect receipts, and bring

luggage to vehicles Breakfast will not be open when departing en route airport, so plan on buying a snack at airport 5:45am PDT: Depart RON en route San Francisco International Airport Drive time: - 20 minutes without traffic 7:04am PDT: Wheels up San Francisco, CA en route San Diego, CA Flight: United 1477 1 hour 33 minutes Flight time: SJ Seat: Ride Along: Staff: Jessica Kershaw, Tami Heilemann Wifi Access: No 8:37am PDT: Wheels down San Diego Airport (~15 minutes to vehicle) 8:55am PDT: Depart Terminal en route Landmark Aviation Drive Time: -3 minutes Arrive Landmark Aviation// Load into Helicopter 9:00am PDT: Location: 2904 Pacific Hwy San Diego, CA Note: Paul Bannister and Keith Miles will meet SJ upon arrival Note: Booch will pick up Tami and drive her to Engine Firehouse

9:15am PDT: Aerial Tour of Fire Effects on Cityscape

Aircraft:

AS350B3

Tail Number:

N718GH

Pilot:

Nobutada Yamauchi Cell: (b) (6)

PAX:

SJ

Keith Miles, USGS

Paul Bannister, BLM, State Fire Management Officer

Press: Staff:

Reporter TBD

Jessica Kershaw

Format:

9:15am: Take-off from FBO

SJ will take an aerial tour of both low and high fire risk locations, including areas that have lost homes (see separate attachment for full list of locations)

10:45am: Land back at FBO

11:00am PDT: Depart Landmark Aviation en route Monte Vista Engine Firehouse

~ 21 minutes without traffic

11:25am PDT: Arrive Monte Vista Engine Firehouse

> Location: Monte Vista Engine Firehouse

> > 2249 Jamacha Road

El Cajon, California 92019

11:30am PDT:

California Wildfire Safety Week Event

Participants: SJ

John Laird, California Secretary for Natural Resources

Ken Pimlott, Director, CAL FIRE

Greg Griswold, CAL FIRE San Diego Unit (MVU) Chief

Mark Ghllarducci, California Office of Emergency Services Director Shawna Legarza, U.S. Forest Service, Region 5 Director of Fire and

Aviation Management

California National Guard Rep - TBD

Press:

Open

Staff:

Jessica Kershaw, Tami Heilemann

Advance:

Francis Iacobucci, Erin Frautschy Barrow

Set-up:

Podium with sound; American Flag and Fire Engines (both Federal and

State) as backdrop

Format:

11:30-11:35am - Greg Griswold provides welcome and introduces SJ

11:35-11:39am - SJ offers remarks and introduces Secretary Laird

• 11:39-11:43am - Secretary Laird offers remarks and introduces Chief Pimlott

• 11:43-11:46am - Chief Pimlott offers remarks and introduces Mark Ghilarducci

 11:46-11:49am - Mark Ghilarducci offers remarks and introduces TBD CA National Guard

 11:49-11:52am - TBD CA National Guard offers remarks and introduces Shawna Legarza

11:52-11:55am - Shawna Legarza offers remarks

 11:55am-12:10pm - Greg Griswold returns to podium to moderate Q&A with media

12:15pm PDT:

Depart Monte Vista Engine Firehouse en route Hilton Palm Springs



Drive Time:

~ 2 hours and 15 minutes without traffic

Note:

Lunch will be provided for the car ride to Palm Springs

2:00pm PDT:

Deputy Secretary Mike Connor and Deputy Assistant Secretary Roberts will host a meeting to update Tribal leaders on DRECP prior to Secretary Jewell's Arrival

2:35pm PDT:

Arrive Hilton Palm Springs

Location:

400 E Tahquitz Canyon Way

Palm Springs, CA 92262

Note:

The Hilton is located on Agua Caliente Band of Cahuilla Indians

reservation lands

2:45pm PDT

Brief Meet and Greet with Chairman Jeff Grubbe of the Agua Caliente Band of Cahuilla Indians

Location:

Hilton Palm Springs - Boardroom (2nd level)

Staff:

Larry Roberts

3:00pm PDT:

DRECP Roundtable with Tribal Leaders

Location:

Hilton Hotel Palm Springs

Participants:

Mike Connor, Deputy Secretary

Larry Roberts, Deputy Assistant Secretary for Indian Affairs

Jim Kenna, BLM State Director

John Laird, California Secretary for Natural Resources

Representatives from the 40 federally recognized Tribes in Desert

area and DRECP agencies

Press:

Closed

Staff:

Jessica Kershaw, Tami Heilemann

Advance:

Francis Iacobucci, Erin Frautschy Barrow

Set-up:

Conference table style

Format:

Mike Connor will introduce SJ

SJ will give brief opening remarks (2-3 minutes)

SJ will open it up for dialogue with the Tribes

4:30pm PDT:

Depart Hilton Palm Springs en route Palm Springs International Airport



~ 5 minutes without traffic

6:05pm PDT:

Wheels up Palm Springs, CA en route Phoenix, AZ

Flight:

US Airways 2945

Flight time:

1 hour 8 minutes

SJ Seat:

Ride Along:

Sgt. (D)

Staff:

Mike Connor, Jessica Kershaw, Larry Roberts, Tami Heilemann

Wifi Access: NOTE:

TIME ZONE CHANGE FROM PDT TO MST (STILL THREE HOURS BEHIND WASHINGTON, DC)

7:13pm MST:

Wheels down Phoenix Sky Harbor International Airport (~15 minutes to vehicle)

Time Zone remains 3 hours behind DC despite moving to MST

7:30pm MST:

Depart Airport en route RON



7:40pm MST:

RON

Location:

Embassy Suites Phoenix-Airport at 24th Street

2333 E Thomas Road Phoenix, AZ 85016

Room service:

Yes

Gym: Wifi:

Yes Available

Wednesday, May 7th, 2014

Phoenix, AZ → San Carlos, AZ → Phoenix, AZ → Washington, DC

MORNING NOTES:

- Travelers will not be returning to RON; bags should be loaded into vehicle, receipts collected
- Breakfast is complimentary beginning at 6:00am in lobby

6:45am MST:

(b) (6), (b) (7)(C), (b) (7)(E)

Drive Time:

~ 10 minutes without traffic

Note:

Jessica Kershaw won't travel to San Carlos. Elizabeth Ossowski

and JK will meet SJ and group at the Regional Office

7:00am MST:

Arrive Cutter Aviation

Location:

2802 E. Old Tower Road

Phoenix, AZ

7:20am MST:

Helicopter en route San Carlos Apache Airport

Aircraft: Tail Number: BH 206L4 N64AW

Pilots:

Greg Barlow

Flight time:

30 minutes

PAX:

SJ

Mike Connor Larry Roberts Sgt. (0) (6), (b) (7)(6)

Tami Heilemann

7:50am MST:

Wheels down San Carlos Apache Airport (Code: GLB)

Note:

Chairman Rambler and Brenda Astor will welcome the group at the

airport

8:00am MST:

Depart San Carlos Apache Airport en route Apache town of Bylas

(b) (6), (b) (7)(C), (b) (7)(E)

Drive Time:

~36 miles East of airport

8:35am MST:

Tour of Bylas Community and Bylas Older Adult Center

Participants:

S.I

Mike Connor, Deputy Secretary

Larry Roberts, Deputy Assistant Secretary for Indian Affairs

Brenda Astor, Superintendent, BIA

Terry Rambler, Chairman

Press:

Closed

Staff:

Tami Heilemann

9:05am MST:

Depart Bylas en route Building 86

(b) (6), (b) (7)(C), (b) (7)(E)

(7)(C), (b) (7)

Drive Time: ~ 25 minutes

9:30am MST:

Tour of Building 86

Participants:

Mike Connor, Deputy Secretary

Larry Roberts, Deputy Assistant Secretary for Indian Affairs

Brenda Astor, Superintendent, BIA

Terry Rambler, Chairman

Press:

Closed

Staff:

Tami Heilemann

9:50am MST:

Depart Building 86 en route Airport

(C), (b) (7)(E)

Drive Time:

~ 15 minutes

10:10am MST:

Helicopter en route Sky Harbor Airport

Aircraft:

BH 206L4 N64AW

Tail Number: Pilots:

Greg Barlow

Flight time:

30 minutes

PAX:

SJ

Mike Connor Larry Roberts

Sgt. (b) (6) Tami Heilemann

10:40am MST:

Wheels down Sky Harbor Airport (Guardian Helicopters)

10:45am MST:

Depart Guardian Helicopters en route BIA Western Regional Office

Drive Time:

~ 15 minutes without traffic

11:00am MST:

Tribal Energy Roundtable Discussion

Location:

BIA Western Regional Office

2600 North Central Avenue

Phoenix, AZ 85004

Participants:

SJ

Mike Connor, Deputy Secretary

Larry Roberts, Deputy Assistant Secretary for Indian Affairs

Bryan Bowker, Regional Director, BIA

Press:

Closed

Staff:

Jessica Kershaw, Tami Heilemann

Advance:

Elizabeth Ossowski

Set-up:

Conference table style; microphones and sound provided

Format:

- Brian will welcome the group; introduce SJ
- SJ will offer brief remarks; introduce Mike Connor
- Mike will offer brief remarks; introduce Larry Roberts
- Larry will offer brief remarks
- SJ will open the table up for dialogue

12:30pm MST:

Hold for Lunch

Location:

Private Conference Room (EO will provide)

12:45pm MST:

Denart BIA Regional Office en route Heard Museum

Drive Time:

- 5 minutes without traffic

1:00pm MST:

Press Conference to Announce Moapa & Tribal Energy Grants

Location:

Heard Museum

Participants:

SJ

Mike Connor, Deputy Secretary

Larry Roberts, Deputy Assistant Secretary for Indian Affairs

Press:

Open

Staff:

Jessica Kershaw, Tami Heilemann

Advance:

Elizabeth Ossowski

Set-up:

Podium with microphone; American flag behind participants

Format:

- Larry will open with remarks; introduce Mike
- Mike will make brief remarks, introduce SJ
- SJ will make remarks
- SJ will take Q&A with reporters

1:25pm MST:

Photos with Regional BIA Staff

Location: Staff:

Heard Museum Tami Heilemann

1:40pm MST:

Depart Heard Museum en route Phoenix Sky Harbor International Airport

Drive Time:

~ 11 minutes

2:46pm MST:

Wheels up Phoenix, AZ en route Washington, DC (DCA)

Flight:

US Airways 498

Flight time:

4 hours 13 minutes

SJ Seat:

Ride Along:

Staff:

Jessica Kershaw, Larry Roberts, Tami Heilemann

Wift:

NOTE:

TIME ZONE CHANGE MST -> EDT

Mike Connor will continue on to North Dakota

9:59pm EDT:

Wheels down National Airport

United States Department of the Interior Official Travel Schedule of the Secretary

Missouri & Iowa May 13-15, 2014



1

TRIP SUMMARY THE TRIP OF THE SECRETARY TO St. Louis, MO; Des Moines, IA May 13-15, 2014

Weather:

St. Louis, MO Des Moines, IA

Few showers; High 64 // Low 53 (70% chance of precipitation)
Partly Cloudy; High 64 // Low 47 (10% chance of precipitation)

Time Zone:

Missouri/Iowa

Central Daylight Time (-1 hours)

Advance:

Security (Missouri) Advance (Missouri) Security (Iowa) Sgt. (b) (6), (b) (7)(C) Erin Frautschy Barrows Greg Knee (b) (6), (b) (7)(C)

Traveling Staff:

Ride Along
Deputy Director, NPS
Director, Communications
Senior Advisor
Office of Policy Analysis, Director

Sgt. (b) (6), (b) (7)(C)
Peggy O'Dell
Kate Kelly
Sarah Greenberger
Joel Clement



Attire:

Gateway Arch Visit
Task Force Meeting
Neal Smith NWR Visit

Business - expect rain Business Casual Tuesday, May 13, 2014

Washington, DC → St. Louis, MO → Des Moines, IA

11:30am EDT:

Depart DOI en route Joint Base Andrews

Car:

SJ, Sgt. (b) (6), (b) (7)(C), Kate Kelly, Peggy O'Dell

Drive Time:

~21 minutes without traffic

12:15pm EDT:

Arrive Joint Base Andrews

Greeted by VPOTUS Trip Director Sam Myers

1:00pm EDT:

AF-2 Wheels up Joint Base Andrews en route St. Louis Regional Airport

R/A:

Sgt. (b) (6), (b) (7)(C)

Staff:

Kate Kelly, Peggy O'Dell

NOTE:

TIME ZONE CHANGE EDT TO CDT (-1)

2:00pm CDT:

Arrive St. Louis Regional Airport // Load Motorcade

Location:

Notes:

8 Terminal Drive East Alton, IL 62024

SJ's car will be at the airport and will fold into the VPOTUS motorcade

2:10pm CDT:

Depart St. Louis Regional Airport en route Gateway Arch

Location:

100 Washington Avenue St. Louis, MO 63102

Car:

SI, Sgt. (b) (6), (b) (7)(C), Kate Kelly

Drive Time:

35 minutes

2:45pm CDT:

Arrive Gateway Arch

Greet participants:SJ

VPOTUS

Senator Durbin

Mayor Francis Slay, City of St. Louis

Deanna Venker, Area Engineer, Missouri Department of

Transportation

Susan Trautman, Executive Director, Great Rivers Greenway District

Tom Bradley, Superintendent, Jefferson National Expansion

Memorial, National Park Service

Maggie Hales, Executive Director, CityArchRiver 2015 Foundation

Press:

Closed

3:00pm CDT:

Photoline with Local Elected Officials and Leaders // Law Enforcement/Driver

Photos

Participants:

SJ

VPOTUS

Local Elected Officials (#TBD)

3:15pm CDT:

Tour of Gateway Arch Project

Participants:

SJ

VPOTUS

Senator Durbin

Mayor Francis Slay, City of St. Louis

Peggy O'Dell, Deputy Director of the National Park Service

Susan Trautman, Executive Director, Great Rivers Greenway District

Tom Bradley, Superintendent, Jefferson National Expansion

Memorial, National Park Service

Maggie Hales, Executive Director, CityArchRiver 2015 Foundation

Press: Pooled Staff: Kate Kelly

3:45pm CDT: Remarks at Gateway Arch Project

Participants: SJ

VPOTUS

Mayor Francis Slay, City of St. Louis

Press: Open Staff: Kate Kelly

Program:

Mayor Slay gives brief remarks and introduces Secretary Jewell
 Secretary Jewell gives remarks (4 minutes) and introduces VPOTUS

VPOTUS gives remarks

Secretary Jewell and VPOTUS Depart

4:30pm CDT: Depart Gateway Arch en route Lambert-St. Louis International Airport

Location: 10701 Lambert International Boulevard

St. Louis, MO 63145

Car: SJ, Sgt. (b) (6), (b) (7)(C), Kate Kelly, Sgt. (20)

Graham

Drive time: ~ 18 minutes without traffic

NOTE: Peggy O'Dell will be taken separately to airport by NPS

This will be a TARMAC arrival

7:30pm CDT: Wheels up St. Louis, MO (STL) en route Minneapolis, MN (MSP)

Flight: Delta Air Lines 1484
Flight time: 1 hour 29 minutes
SJ Seat; (b) (6), (b) (7)(c)
Ride-along: Sgt. (b) (6), (b) (7)(c)

Staff: Kate Kelly Wifi: Available

8:59pm CDT: Wheels down Minneapolis, MN (33 minute layover)

Location: 7150 Humphrey Drive Minneapolis, MN 55450

9:32pm CDT: Wheels up Minneapolis, MN (MSP) en route Des Moines, IA (DSM)

Flight: Delta Air Lines 3352
Flight time: I hour 7 minutes
SJ Seat: (b) (6) (b) (7)(C)

Ride-along: Sgt. (b) (6), (b) (7)(C)
Staff: Kate Kelly

Wheels down Des Moines, IA (DSM)
Location: 5800 Fleur Drive

Des Moines, IA 50321

11:05pm CDT: Depart DSM en route RON

Car: SJ, Kate Kelly, Sgt. (b) (6), (b) (7)(C), Sgt. (b) (6), (b) (7)(C)

Drive Time: ~ I minute

11:10pm CDT: RON

10:39pm CDT:

Location: Hampton Inn Des Moines-Airport

5001 Fleur Drive Des Moines, IA 50321

Wednesday, May 14, 2014

Des Moines, IA

10:40am CDT:

Depart RON en route World Food Prize Building

(b) (6), (b) (7)(C), (b) (7)(E)

Drive Time:

~ 13 minutes without traffic

10:55am CDT:

Arrive World Food Prize Building

Location:

100 Locust Street Des Moines, IA 50309

NOTE:

Sarah Greenberger will greet upon arrival

11:00am CDT:

Workshop on Natural Resources & Agriculture Recommendations at the State,

Local

and Tribal Leaders Task Force on Climate Preparedness and Resilience

Location:

World Food Prize Building, Ruan Laureates Room

Participants:

SJ

Kathryn Sullivan, Administrator, National Oceanic and Atmospheric

Administration

Jo-Ellen Darcy, Assistant Secretary, Army (Civil Works)

Robert Bonnie, Department of Agriculture

Attendees:

State, Local and Tribal Leaders Task Force (25):

David Agnew, Deputy Assistant to the President and Director of

Intergovernmental Affairs; Task Force Co-Chair

Michael Boots, Acting Chair, White House Council on Environmental

Quality; Task Force Co-Chair Pat Quinn, Governor of Illinois

Ralph Becker, Mayor of Salt Lake City, UT James Brainard, Mayor of Carmel, IN

Paula Brooks, Commissioner, Franklin County, OH Salud Carbajal, Supervisor, Santa Barbara County, CA

Frank Cownie, Mayor, Des Moines, IA Bob Dixon, Mayor of Greensburg, KS

George Heartwell, Mayor of Grand Rapids, MI

Annise Parker, Mayor of Houston, TX Karen Weitkunat, Mayor of Fort Collins, CO Dawn Zimmer, Mayor of Hoboken, New Jersey

Karen Diver, Chairwoman, Fond du Lac Band of Lake Superior

Chippewa, MN

Reggie Joule, Mayor of Northwest Arctic Borough

Sue Minter, State of Vermont Collin O'Mara, State of Delaware Blake Oshiro, State of Hawaii Wade Crowfoot, State of California Sheena Black, Territory of Guam Matt Petersen, City of Los Angeles, CA Sam Ricketts, State of Washington Jennifer Jurado. Broward County, FL

Katherine Gajewski, City of Philadelphia, PA

Erin Gill, City of Knoxville, TN

Press:

Closed

Staff:

Sarah Greenberger; Joel Clement; Kate Kelly

Set-up: T

The room is set up in a hollow square with Administration officials seated on one side. Tent cards will be provided to indicate seating

arrangement, Staff seating around perimeter of square.

Format:

- 11:00am Subgroup Presentation by Karen Diver and Collin O'Mara; Presentation should identify key challenges identified and desired outcomes/goals of recommendations
- 11:15am Remarks from Administration Officials; Remarks should highlight agency efforts to support climate preparedness and resilience and respond to challenges/goals identified by Subgroup presenters. Co-chairs David Agnew and Michael Boots will introduce each speaker.
 - 11:15am SJ will offer remarks (4 minutes)
 - 11:19am Kathryn Sullivan offers remarks (4 minutes)
 - 11:23am Jo-Ellen Darcy offers remarks (4 minutes)
 - 11:27am Robert Bonnie offers remarks (4 minutes)
- 11:31am Discussion, facilitated by co-chairs David Agnew and Michael Boots
- 12:15pm Workshop concludes

12:15pm CDT: **Press Conference**

Location:

Hall of Laureates

Participants:

In Press Conference:

Frank Cownie, Mayor of Des Moines

Michael Boots, Acting Chair, White House Council on Environmental

Quality

David Agnew, Director, White House Intergovernmental Affairs Dr. John Holdren, Director, White House Office of Science and

Technology Policy

Pat Quinn, Governor of Illinois On stage and available for questions:

Kathryn Sullivan, Administrator, National Oceanic and Atmospheric

Administration

Jo-Ellen Darcy, Assistant Secretary, Army (Civil Works)

Robert Bonnie, Department of Agriculture

Press:

Open

Staff: Sarah Greenberger; Joel Clement; Kate Kelly

Set-up:

Podium with flags in the background

Format:

- · Frank Cownie, Mayor of Des Moines, welcomes everyone and introduces the Task Force Co-Chairs
- Michael Boots comes to the podium and gives remarks; introduces David
- David Agnew comes to the podium and gives remarks; introduces SJ
- SI comes to the podium and gives remarks; introduces John Holdren
- Dr. John Holdren comes to the podium and gives remarks; introduces Pat Quinn
- Pat Quinn comes to the podium and gives remarks

1:00pm CDT Leave Press Conference and load cars

Depart World Food Prize Building en route Legends Grille 1:05pm CDT:

Drive Time: ~ 5 minutes

HOLD for Lunch 1:10pm CDT:

> Legend's Grille Location:

216 Court Avenue

Des Moines

1:50pm CDT:

Depart Legend's Grille en route Neal Smith National Wildlife Refuge

Drive Time:

~34 minutes

2:30pm CDT:

Arrive Neal Smith National Wildlife Refuge

Location:

9981 Pacific St Prairie City, IA 50228

NOTE:

Regional Director (Region 3) Tom Melius and Refuge Manager Cheryl

Groom will greet SJ

2:35pm CDT:

Meet and Greet with Refuge USFWS Employees/Partners of the Refuge

Location:

First Floor Conference Room

Participants:

SJ

Tom Melius, Regional Director, Region 3, USFWS Cheryl Groom, Neal Smith NWR, Refuge Manager

Neal Smith, Former Congressman

Suzanne Hickey, The Nature Conservancy Iowa

8-10 Refuge Employees

Friends of the Neal Smith National Wildlife Refuge Representative

Iowa National Heritage Foundation Representative

Staff:

Sarah Greenberger, Kate Kelly

Press:

Closed

3:15pm CDT:

Tour of Neal Smith National Wildlife Refuge (Driving Tour)

Participants:

Tom Melius, Regional Director, Region 3, USFWS Cheryl Groom, Neal Smith NWR, Refuge Manager

Neal Smith, Former Congressman

Suzanne Hickey, The Nature Conservancy Iowa

Friends of the Neal Smith National Wildlife Refuge Representative

Iowa National Heritage Foundation Representative

Staff:

Sarah Greenberger, Kate Kelly Press: TBD - Possible imbedded

4:30pm CDT:

Depart Neal Smith National Wildlife Refuge en route RON

5:30pm CDT:

Arrive RON

Location:

Hampton Inn Des Moines-Airport

50001 Fleur Drive Des Moines, IA 50321

Thursday, May 15, 2014

Des Moines, IA → Washington, DC

6:00am CDT:

Depart RON en route DSM Airport

Car:

SJ, Kate Kelly, Sgt. Sarah Greenberger Sgt.

Drive Time:

~ I minute

7:00am CDT: Wheels up Des Moines, IA (DSM) en route Charlotte, NC (CLT) Contract)

Flight:

US Airways 2886

Flight time:

2 hours 18 minutes

SJ Seat: Ride-along:

Staff:

Kate Kelly, Sarah Greenberger

Wifi:

TBD

10:18am EDT:

Wheels down Charlotte Douglas International Airport (1 hour 17 minutes layover)

Location:

5501 R C Josh Birmingham Pkwy

Charlotte, NC 28208

11:35am EDT:

Wheels up Charlotte, NC (CLT) en route Washington, DC (DCA) (Contract)

Flight:

US Airways 1730

Flight time:

1 hour 22 minutes

SJ Seat:

(b) (6), (b) (7)(C

Ride-along: Staff:

Kate Kelly, Sarah Greenberger

Wifi:

NOTE:

TIME ZONE CHANGE FROM CDT TO EDT

12:57pm EDT:

Wheels down Washington, DC (DCA)

United States Department of the Interior Official Travel Schedule of the Secretary

Colorado, New Mexico, Washington May 22-25, 2014



TRIP SUMMARY THE TRIP OF THE SECRETARY TO Denver, Colorado; Las Cruces, New Mexico; Walla Walla, Washington May 22-25, 2014

Weather:

Denver, CO Las Cruces, NM Walla Walla, WA Partly Cloudy; High 74 // Low 53 (20% chance of precipitation) Partly Cloudy; High 85 // Low 59 (10% chance of precipitation) Partly Cloudy; High 77 // Low 54 (10% chance of precipitation)

Time Zone:

Colorado/New Mexico Washington

Mountain Daylight Time (-2) Pacific Daylight Time (-3)

Advance:

Security (Denver) Security (Las Cruces) Security (Walla Walla) Advance (Denver) Advance (Las Cruces)

Sgt. (b) (6), (b) (7)(C)
Sgt. (b) (6), (b) (7)(C)
Francisco Carrillo
Erin Frautschy Barrows




Traveling Staff (Security - all stops):

Ride Along

Sgt. (b) (6), (b) (7)(C

Traveling Staff (Denver):

Deputy Director of Communications Senior Advisor DOI Photographer Blake Androff David Jayo Tami Heilemann



Traveling Staff (New Mexico):

Deputy Director of Communications DOI Photographer Director, Bureau of Land Management Director, Intergov't & External Affairs Blake Androff Tami Hielemann Neil Kornze John Blair

Traveling Staff (Washington):

Deputy Director of Communications

Blake Androff

PRESS NOTE: Brad Weiners, Executive Editor of Bloomberg Business, will be shadowing the Secretary in Colorado and New Mexico.

Attire:

Denver Las Cruces Walla Walla Casual (outdoor activity)
Casual (hiking in the morning)

Business

Thursday, May 22, 2014

Washington, DC → Denver, CO → Las Cruces, NM

6:50am EDT: Depart Residence en route Dulles International Airport

Car: SJ, Sgt. (b) (6), (b) (7)(C), Blake Androff, David Jayo

8:25am EDT: Wheels up Washington, DC (IAD) en route Denver International Airport (DEN)

Flight: United Airlines 1286
Flight time: 3 hours 55 minutes
SJ Seat: (b) (6). (b) (7)(C)
R/A: Sgt. (0) (6). (b) (7)(C)

Staff: Blake Androff, David Jayo, Tami Heilemann

Wifi: No

NOTE: TIME ZONE CHANGE EDT to MDT (-2)

10:20am MDT: Wheels down Denver International Airport (DEN) (~15 minutes to vehicle)

Location: 8500 Peña Blvd

Denver, CO 80249

10:35am MDT: Depart Denver International Airport en route Rocky Mountain Arsenal National

Wildlife Refuge

Location: 6550 Gateway Road

Commerce City, CO 80022

Car: \$J, Lt. (0) (6). (0) (7)(C) Blake Androff, David Jayo, Tami

Heilemann

Car 2: Sgt. Sgt. 506.000 LEO

Drive Time: ~25 minutes without traffic

11:00am MDT: Arrive Rocky Mountain Arsenal National Wildlife Refuge

Location: Refuge Contact Station

Greeted by: Matt Hogan, Deputy Regional Director, USFWS

David Lucas, Refuge Manager, Fish & Wildlife Services

Arthur "Butch" Blazer, USDA Deputy Under Secretary for Natural

Resources and the Environment

Greg Knadle, Vice President, Government Relations; NFWF Makalah Marie Emanuel, Youth Speaker, Groundwork Denver

Press: Brad Weiners will be joining

Advance: Francisco Carrillo

Note: This is an opportunity for a casual meet and greet with USFWS

leadership and other participants. Francisco will brief participants on the day's program. After the program briefing, participants will be

driven to the event site.

11:20am MDT: Depart Contact Station on route Event Site Location

(b) (6), (b) (7)(C), (b) (7)(E)

Drive time: -7 minutes

11:30am MDT: Press Event to Announce 21CSC Grants

Location: Outdoors on Refuge

Participants: S.

Arthur "Butch" Blazer, USDA Deputy Under Secretary for Natural

Resources and the Environment

David Lucas, Refuge Manager, Fish & Wildlife Services

Greg Knadle, Vice President, Government Relations; NFWF Makalah Marie Emanuel, Youth Speaker, Groundwork Denver

Attendees:

~ 50 invited stakeholders and key local groups

Press:

Open

Staff:

Blake Androff, David Jayo, Tami Heilemann

Advance:

Francisco Carrillo

Set-up:

Podium with microphone on stage facing 50 seated guests; American

flag and refuge in background (Tent with seating nearby in case of

rain)

Format:

11:30am - David Lucas welcomes the participants; introduces SJ

 11:35am - SJ provides a Program Overview, including the Youth Initiative; introduces Butch Blazer

11:45am - Butch Blazer gives remarks; introduces Greg Knadle

• 11:50am - Greg Knadle gives remarks; introduces Makalah Emanuel

11:55am - Makalah Emanuel gives remarks

12:00pm - David Lucas returns to podium to close program

12:00pm MDT:

Service Project - planting cottonwood trees

Location:

Outdoor Location near event site (no more than a 1 minute walk)

Participants:

S.I

Matt Hogan, Deputy Regional Director, USFWS

Arthur "Butch" Blazer, USDA Deputy Under Secretary for Natural

Resources and the Environment

David Lucas, Refuge Manager, Fish & Wildlife Services Greg Knadle, Vice President, Government Relations; NFWF Makalah Marie Emanuel, Youth Speaker, Groundwork Denver

10 youth representatives from Groundwork Denver

Press:

Open (Mostly an opportunity for stills and b-roll) Blake Androff, David Jayo, Tami Heilemann

Staff:

Francisco Carrillo

Advance: Set-up:

USFWS and Groundwork Denver will provide equipment (gloves,

shovels, rakes) to plant Cottonwood trees

12:55pm MDT:

Hold for One on One Interviews with Media

Staff:

Blake Androff

1:20pm MDT:

Depart Event Site en route Contact Station

Drive time:

~ 7 minutes

1:30pm MDT:

Brown Bag Lunch with USFWS Employees

Location:

Refuge Contact Center - Outdoors

Participants:

nts: SJ

Matt Hogan, Deputy Regional Director, USFWS
Commerce City Mayor Sean Ford - providing lunch

USFWS Employees (~20)

Press:

Brad Weiners will be sitting in

Staff:

Blake Androff, David Jayo, Tami Heilemann, Francisco Carrillo

Set-up:

Outdoor picnic tables if weather cooperates; rain location inside

Contact center

Format:

Casual, facilitated conversation by Matt Hogan

2:40pm MDT:

Interview with Bruce Finley - Denver Post

Location:

Refuge Contact Station

Staff:

Blake Androff

3:00pm MDT:

One on One Meeting with Ruth Welch, BLM State Director, Colorado

Location:

Refuge Contact Station

3:30pm MDT: Wildlife

Tour of Rocky Mountain Arsenal National Wildlife Refuge and the National

Property Repository and National Eagle Repository

Participants:

Matt Hogan, Deputy Regional Director, USFWS

Dave Lucas, Refuge Manager

Steve Oberholtzer, USFWS Special Agent

Press:

Brad Weiners will shadow the group

Format:

This will be driving tour, with stops and briefings at the Visitor's Center, the environmental learning facility, the self-guided auto tour route, and

National Bald Eagle Repository and Property Repository

6:00pm MDT:

Depart Rocky Mountain Arsenal National Wildlife Refuge en route Denver

International Airport

Location:

8500 Peña Blvd Denver, CO 80249

Drive Time:

~ 23 minutes without traffic

7:43pm MDT:

Wheels up Denver International Airport (DEN) en route El Paso International

Airport (ELP)

Flight:

United Airlines 6037

Flight time: SJ Seat:

1 hour 51 minutes

R/A:

Sgt. Blake Androff, Tami Heilemann

Staff: Wifi:

9:34pm MDT:

Wheels down El Paso International Airport (ELP) (~15 minutes to vehicle)

Location:

6701 Convair Road

El Paso, TX 79925

9:50pm MDT:

Depart El Paso International Airport en route RON

Car:

SJ, Sgt. , Sgt. (b) (6), (b) (7)(C), Blake Androff, Tami

Heilemann

Drive Time:

~ 1 hour without traffic

10:50pm MDT:

Arrive RON

Location:

Hampton Inn & Suites Las Cruces

2350 East Griggs Avenue Las Cruces, NM 88001

Room Service:

Yes

Wifi:

Yes; Complimentary

Gym:

Yes

NOTE:

John Blair and Erin Frautschy will greet SJ upon arrival

Friday, May 23, 2014

Las Cruces, NM → Seattle, WA

6:00am MDT:

Breakfast begins in Hampton Inn & Suites Lobby

6:45am MDT:

Hike Participants meet at DOI RON

Location:

Hampton Inn & Suites Las Cruces

2350 East Griggs Avenue Las Cruces, NM 88001

7:00am MDT:

Depart RON en route Dripping Springs Natural Area



Drive time:

~ 45 minutes

7:45am MDT:

Arrive Dripping Springs Visitor Center

8:00am MDT:

Hike Dripping Springs Natural Area

Participants:

SJ

Senator Udall

Mike Boots, Acting Chair, Council on Environmental

Quality

Neil Kornze, Director, BLM Jesse Juen, State Director, BLM

Maggie Juen

Carl Rountree, Director, Office of National Landscape Conservation

System and Community Programs

James Sippel, Lead, Office of National Landscape Conservation

System and Community Programs

Tom Phillips, Cultural Resources Specialist, BLM

Brian O'Donnell, Executive Director, Conservation Lands Foundation

McKinney Briske, Park Ranger

Staff:

John Blair, Blake Androff, Tami Heilemann, Jennifer Talhelm (Udall),

Michael Degnan (Boots)

Press:

Open

<u>Format</u>: Tom Phillips will lead the hike. McKinney Briske will provide additional history.

- 8:00am Group hikes to Van Patten Mountain Camp/Boyd Sanitorium
 - 45 minutes, 1.5 miles easy/moderate climb on good trail
- 8:45am Explore Historic Sites
- 9:30am Return hike to Visitor Center
- 10:15am Fillmore Canyon Trailhead
 - Hike up Fillmore to waterfall if adequate time remains
- 11:30am Return to Visitor Center

11:30am MDT:

(b) (6), (b) (7)(C), (b) (7)(E)

Drive time:

~ 45 minutes

12:15pm MDT:

Arrive RON // Downtime

Location:

Hampton Inn & Suites Las Cruces

2350 East Griggs Avenue

Las Cruces, NM 88001

Note:

Lunch will be provided during downtime.

** Check out of hotel before leaving for the event. Please provide

alternate form of payment when you check out. **

1:15pm MDT:

Depart RON en route Oñate High School

(b) (6), (b) (7)(C), (b) (7)(E)

Drive Time:

~10 minutes without traffic

1:25pm MDT:

Arrive Offate High School

Location:

5700 Mesa Grande Drive

Las Cruces, NM 88012

Greet:

Erin Frautschy will greet SJ, briefly run through the program, and

escort to clutch

1:30pm MDT:

Meet and Greet

Location:

Onate High School Cafeteria

Participants:

ants: SJ

Neil Kornze, Director, BLM Jesse Juen, State Director, BLM Bill Childress, District Manager, BLM

Senator Udall Senator Heinrich

Former Senator Bingaman

Mike Boots, Acting Chair, Council on Environmental

Quality

Mayor Ken Miyagashima, City of Las Cruces

Mayor Nora Barraza, City of Mesilla

Brian O'Donnell, Conservation Lands Foundation

Carrie Hamblin, Director, New Mexico Green Chamber of Commerce

Bill Garrett, County Commissioner

Lucas Herndon, Friends of the Organ Mountain Ray Powell, Commissioner, New Mexico State Lands

David Day, Principal, Onate High School

Paul "Pablo" Martinez, President, LULAC Local 120

Patricia Buls, Backcountry Horseman

Tony Cano, Gulf War Veteran, Member of Vet Voice Foundation Jim Bates, President of Wild Turkey Federation, NM Chapter Ryan Bidwell, National Monument Campaign Director, CLF

Heath Nero, Land Conservation Program Manager, Wyss Foundation

Nathan Small, New Mexico Wilderness Alliance

Jeff Steinborn, New Mexico Wilderness Alliance

Father Vince Peterson Rabbi Larry Karol

Governor Edward "Paul" Torres, Isleta Pueblo, 2014 Chairman for

All Puelbo Council of Governors

Laura Sanchez, Former CEO, New Mexico Green Chamber

Johnny Nestes, Rancher

Angie Nestes

Justin McHorse, American Indian Program at New Mexico State

University

Garett Reppenhagen, Veteran, VetVoiceFoundation

Sarah Nolan, CAFe

Paul Ortega, Mescalero Apache Elder

Staff:

John Blair, Tami Heilemann, Blake Androff

Advance:

Erin Frautschy

Press:

Closed

Informal meet and greet with event participants and other key Format:

stakeholders. Photo opportunities will partake

1:50pm MDT:

Program participants briefed and walked from Cafeteria to Soccer Field

Format:

Erin Frautschy and John Blair will line up program participants, release

non-participants, and brief program participants on their role.

2:00pm MDT:

Organ Mountain Celebratory Program

Location:

Oñate High School - Soccer Field (outdoors)

Participants:

Neil Kornze, Director, BLM Jesse Juen, State Director, BLM

Senator Udall Senator Heinrich

Former Senator Bingaman

Mike Boots, Acting Chair, Council on Environmental

Mayor Miyagashima, City of Las Cruces Mayor Nora Barraza, City of Mesilla

Brian O'Donnell, Conservation Lands Foundation Lucas Herndon, Friends of the Organ Mountain

Carrie Hamblin, Director, New Mexico Green Chamber of Commerce

Bill Garrett, County Commissioner

Ray Powell, Commissioner, New Mexico State Lands

Father Vince Peterson Rabbi Larry Karol

Governor Edward "Paul" Torres, Isleta Pueblo, 2014 Chairman for

All Puelbo Council of Governors

Paul "Pablo" Martinez, President, LULAC Local 120

Patricia Buls, Backcountry Horseman

Nathan Small, New Mexico Wilderness Alliance

Attendees:

500-700 Invited Guests; open to the public

Press:

Open - press will be escorted to riser behind audience

Staff:

Blake Androff, Tami Heilemann, John Blair

Advance:

Erin Frautschy

Set-up:

Participants will be seated in the front row of the audience, facing the stage and podium and Organ Mountains. Each participant will go to the

podium after they are introduced by the previous speaker.

Approximately 500 chairs will be set-up for the audience. Water will be

available for attendees and participants during program

Program:

- 2:00pm Jesse Juen asks audience to take their seats; recognizes Onate High School ROTC
- 2:02pm Onate High School ROTC presents colors
- 2:04pm Jess Juen will welcome audience, and introduce Orlando Antonio Jimenez to sing the National Anthem
- 2:06pm Mr. Jimenez sings National Anthem
- 2:09pm Jesse Juen will introduce Governor Edward (Paul) Torres to give an opening blessing in Tewa
- 2:10pm Governor Torres gives an opening blessing
- 2:12pm Jesse Juen will introduce Neil Kornze
- 2:13pm Neil Kornze will offer remarks; introduce Secretary Sally Jewell
- 2:15pm Secretary Jewell will offer remarks; introduce Acting Chair Mike
- 2:17pm Acting Chair Boots will offer remarks; introduce Senator Heinrich
- 2:19pm Senator Heinrich will offer remarks; introduce Senator Udall
- 2:21pm Senator Udall will offer remarks; introduce Senator Bingaman
- 2:23pm Senator Bingaman will offer remarks
- 2:25pm Jesse Juen will welcome students from Onate High School Choir to sing "This Land is Your Land"
- 2:26pm Choir Students will sing "This Land is Your Land"
- 2:29pm Jesse Juen will introduce Mayor Miyagashima
- 2:30pm Mayor Miyagashima will offer remarks; introduce Mayor Barraza
- 2:32pm Mayor Barraza will offer remarks; introduce Ray Powell
- 2:34pm Mr. Powell will offer remarks and introduce Brian O'Donnell
- 2:36pm Mr. O'Donnell will offer remarks; introduce Carrie Hamblin
- 2:38pm Ms. Hamblin will offer remarks; introduce Lucas Herndan
- 2:40pm Mr. Herndan will offer remarks; introduce Paul "Pablo" Martinez
- 2:42pm Mr. Martinez will offer remarks; introduce Billy Garrett, DAC Commission Chair
- 2:44pm Billy Garrett will offer remarks; introduce Nathan Small
- 2:46pm Nathan Small will offer remarks
- 2:48pm Jesse Juen will introduce Pat Bols to read a short poem
- 2:49pm Ms. Bols reads poem
- 2:51pm Jesse Juen will introduce Rabbi Karol and Father Vince Peterson to offer a closing song/blessing
- 2:52pm Rabbi Karol and Father Peterson offer a closing song/blessing
- 2:55pm Jesse Juen will conclude event and invite everyone to partake in a celebratory reception

3:05pm MDT:

Reception

Location:

Offate High School - Soccer Field

Note:

This will be under a tented area. Food and Beverage will be

provided by Conservation Lands Foundation, and the Mariachi Band

will perform.

4:00pm MDT:

Depart Ofiate High School en route El Paso International Airport

Location:

6701 Convair Road

El Paso, TX 79925

Car:

SJ, Sgt. (b) (c) (7)(c), Blake Androff, Tami Heilemann, Neil Kornze

Drive Time:

~ I hour without traffic

6:40pm MDT:

Wheels up El Paso International Airport (ELP) en route Phoenix Sky Harbor

International Airport (PHX)

Flight:

US Airways 2745 1 hour 22 minutes

Flight time: SJ Seat:

R/A:

Sgt. (1) (6

Staff:

Blake Androff

Wifi:

No

7:02pm MST:

Wheels Down Phoenix Sky Harbor International Airport (PHX)

Lavover:

I hour 8 minutes

NOTE:

TIME ZONE CHANGE MDT TO MST

8:10pm MDT

Wheels up Phoenix Sky Harbor International Airport (PHX) en route Seattle-

Tacoma International Airport (SEA)

Flight:

US Airways 603

Flight time:

2 hours 57 minutes

SJ Seat:

R/A:

Sgt. 000

Staff:

Blake Androff

Wifi:

No

11:07pm PDT:

Wheels down Seattle-Tacoma International Airport

Location:

17801 International Boulevard

Seattle, WA 98158

Car:

SJ, Capt

Note:

and Blake Androff will taxi to their RON

Saturday, May 24, 2014

Seattle, WA → Walla Walla, WA

12:00pm PDT:

Depart residence en route Seattle-Tacoma International Airport (SEA)

Car:

SJ, Blake Androff, Captain

Note:

Blake Androff will meet Captain of at SJ's Residence

1:38pm PDT:

Wheels up Seattle-Tacoma International Airport (SEA) en route Tri-Cities Airport

(PSC)

Flight:

Alaska Airlines 2106

Flight time:

51 minutes SJ Seat:

R/A:

Staff:

Sgt. (b) (6), (b) (7) Blake Androff

Wifi:

No

2:29pm PDT:

Wheels down Tri-Cities Airport (PSC) (~15 minutes to vehicle)

Location:

3601 N 20th Avenue

Pasco, WA 99301

2:50pm PDT:

Depart Tri-Cities Airport en route RON

Car:

SJ, Sgt. 61(6)(6)7(C) Blake Androff, Sgt. 6

Drive time:

~ 53 minutes without traffic

3:50pm PDT:

Arrive RON // Downtime

Location:

The Marcus Whitman Hotel & Conference Center

6 West Rose Street Walla Walla, WA 99362

Room Service:

No, but can order at restaurant in hotel and bring up to your room

Wifi:

Yes; Complimentary

Gym:

m: Yes

5:50pm PDT:

Depart RON en route The Sherwood House, Whitman College

Car:

SJ, Sgt. [6] Blake Androff, Sgt. [6] (6) (6) (7)(6)

Drive time:

~ 3 minutes without traffic

5:55pm PDT

Arrive The Sherwood House, Whitman College

Location:

President Bridges' Home 1107 Alvarado Terrace

Walla Walla, WA 99362

POC:

Jennifer Casper, casperja@whitman.edu(b) (6)

6:00pm PTD:

Commencement Dinner

Location:

The Sherwood House

Participants:

President Bridges and his wife, Kari Tupper, will also host a reception and dinner honoring Secretary Jewell in their home the evening before Commencement. Select faculty, administrators, Trustees and other key.

figures in Walla Walla will be in attendance.

Set-up:

If outdoors, it will be round tables seating 8 persons. If indoors, it will

be heavy hors d'Oeuveres

Staff:

Blake Androff

9:00pm PDT;

Arrive RON

Sunday, May 25, 2014

Walla Walla, WA → Seattle, WA

9:40am PDT:

Depart RON en route Whitman College Breakfast

Car:

SJ, Sgt. (b) (6), (b) (7)(C) Blake Androff, Sgt.

Drive time:

~ 3 minutes without traffic

9:45am PDT:

Arrive Whitman College Breakfast

Location:

Memorial Building, Whitman College

Room 331

345 Boyer Avenue

Walla Walla, WA 99362

Parking:

Reserved spot in the Harper Joy parking lot, between theatre and

Science building

Details:

The Platform Party will assemble from 9:30-10:30 am to prepare for

the ceremony that begins at 11:00am.

Participants:

Secretary Jewell will be a part of the "platform party". This group

consist of approximately 24 members: the President, Provost, Registrar, each Budget Officer of the college and any Trustees/Emeriti who are in attendance. The platform party sits together on stage for the entire event and also assembles in room 331 in the Memorial Building to enjoy a light breakfast, to dress in their regalia and have a chance to

meet prior to the event,

POC:

Jennifer Casper, casperja@whitman.edu (b) (6)

11:00am PDT:

Commencement Ceremony Begins

Location: Memorial Building, Whitman College

South Lawn

Participants:

George S. Bridges, Whitman College President Brad McMurchie, Chair of the Board of Trustees

Timothy Kaufman-Osborn, Provost Rosemary Hanson, Class of 2014 Speaker Fernando Medina Corey, Class of 2014 Robert Manning, Honorary Degree Recipient

Walla Walla Valley Band

Attendees: Approximately 4,000 people (comprised of 150 faculty members, 420

graduating seniors and the remaining guests are family, friends, staff

and the broader Walla Walla community.)

Press: Open. Anticipate local paper, the Walla Walla Union Bulletin, and

perhaps regional (Tri-Cities area) media to cover the event.

Staff: Blake Androff

Set-up: Commencement takes place outside*, with a stage set up along the

front steps of the Memorial Building and guests are seated in the lawn

area facing the building. The stage has a lectern, inicrophone,

amplification. *Indoors only if EXTREME weather, SJ and the rest of

the Platform Party/program participants will be seated on stage

Format:

- The Walla Walla Valley Band plays the Processional; the audience is requested to stand
 - The Class of 2014
 - o The Class of 1964
 - o The Faculty
 - Senior Administrators
 - Trustees and Overseers
 - Honored Guests
 - o The President of the College
- George S. Bridges provides an Introduction
- Brad McMurchie gives Welcome Remarks
- George S. Bridges gives Faculty Recognition
- George S. Bridges presents the Distinguished Teaching Award
- George S. Bridges presents the Presidential Leadership Award
- Rosemary Hanson gives the Class of 2014 speech
- Fernando Medina Corey gives the 2014 Senior Fund Presentation
- George S. Bridges presents the Honorary Degrees
 - Robert Manning, Doctor of Science, honoris causa
 - Sally Jewell, Doctor of Science, honoris causa
- SJ provides the Commencement Address
- George S. Bridges confers the Bachelor of Arts degrees
- George S. Bridges gives closing remarks
- The guests sing the Whitman Hymn (turn to the program for music and lyrics, and stand during the hymn and recessional)
- The Walla Walla Valley Band plays the Recessional

1:00pm PDT:

Commencement Ceremony ends; Depart Whitman College en route Walla Regional Airport

Location:

310 A Street

Walla Walla, WA 99362

Cart

SJ, Sgt. (6) (6) (7)(C), Blake Androff, Sgt.

Drive time: ~ 9 minutes without traffic

2:07pm PDT:

Wheels up Walla Walla Regional Airport (ALW) en route Seattle-Tacoma

International Airport (SEA)

Flight:

Alaska Airlines 2079

Flight time:

57 minutes

SJ Seat:

Blake Androff

Staff: Wifi:

No

3:04pm PDT:

Wheels down Seattle-Tacoma International Airport (SEA)

United States Department of the Interior Official Travel Schedule of the Secretary

Washington, New York May 29-30, 2014



TRIP SUMMARY THE TRIP OF THE SECRETARY TO Seattle, Washington; New York, New York May 29-30, 2014

Weather:

Seattle, WA New York, NY Cloudy; High 64 // Low 47 (20% chance of precipitation) Isolated T-Storms; High 71 // Low 55 (10% chance of precipitation)

Time Zone:

Seattle, WA New York, NY Pacific Daylight Time (-3 hour from Washington, DC) Eastern Daylight Time

Advance:

Security (Seattle) Security (New York) Advance (Seattle) Advance (New York) L1. (b) (6), (b) (7)(C)
Sgt. (b) (6), (b) (7)(C)
Erin Frautschy Barrows
Jason Fink

(b) (6), (b) (7)(C)

Traveling Staff (Seattle):

Ride Along

Sgt. (b) (6), (b) (7)(C)

b) (6), (b) (7)(C)

Press Secretary Senior Advisor DOI Photographer

Traveling Staff (New York):

Press Secretary Director, OIEA Senior Advisor DOI Photographer Jessica Kershaw David Jayo Tami Heilemann

Jessica Kershaw John Blair David Jayo Tami Heilemann (b) (6)

Attire:

Seattle New York Business Business

Thursday, May 29, 2014

Seattle, WA → New York, NY

11:15am PDT:

Depart Residence en route McCaw Hall

(b) (6), (b) (7)(C), (b) (7)(E)

Drive time:

~ 18 minutes without traffic

11:45am PDT:

Arrive McCaw Hall

Greet:

Shelley Sink, Patron Services Manager at McCaw Hall at Seattle

Center

Location:

321 Mercer Street Seattle, WA 98109

12:00pm PDT:

Lunch with Panelists and their Representatives ("Bright Spots" from each

company)

Location:

Norcliffe Room

Participants: S

Dr. Jill Biden, Second Lady of the United States

Sarah Bird, CEO, Moz.

Devony Boyle, Human Resources Director, Tom Doulgas Restaurants Michelle Clements, Senior Vice President for Human Resources, REI

Cheryl DiRe, Vice President of Human Resources, McKinstry Kathy O'Driscoll, Chief Human Resources Officer, PATH

Tammy Young, Vice President of Human Resources, Alaska Airlines

Joni Weiss, HR Assistant, Tom Douglas Restaurants

Laurie Davies, Managing Director, Taxation, Alaska Airlines

Mark Aown, 737 First Officer, Alaska Airlines

Kelsie Woodhouse, Talent Acquisition Partners, McKinstry

Jennifer Karr-Lee, Part Time Sales Specialist, REI

Annie Pepper, Global Recruiter, PATH

Jamie Seefurth, Technical Project Manager, Moz

Press:

Closed

Staff:

David Jayo, Tami Heilemann

Advance:

Erin Frautschy Barrows

Set-up:

Roundtable - box lunches provided by McCaw Hall caterers

Format:

Informal lunch

12:30pm PDT:

Business Leaders Panel Discussion with Dr. Jill Biden

Location:

Allen Room

Participants:

SJ

Dr. Jill Biden, Second Lady of the United States

Sarah Bird, CEO, Moz.

Devony Boyle, Human Resources Director, Tom Doulgas Restaurants Michelle Clements, Senior Vice President for Human Resources, REI

Cheryl DiRe, Vice President of Human Resources, McKinstry Kathy O'Driscoll, Chief Human Resources Officer, PATH

Tammy Young, Vice President of Human Resources, Alaska Airlines

Joni Weiss, HR Assistant, Tom Douglas Restaurants

Laurie Davies, Managing Director, Taxation, Alaska Airlines

Mark Aown, 737 First Officer, Alaska Airlines

Kelsie Woodhouse, Talent Acquisition Partners, McKinstry

Jennifer Karr-Lee, Part Time Sales Specialist, REI

Annie Pepper, Global Recruiter, PATH

Jamie Seefurth, Technical Project Manager, Moz

Attendees:

80-100 targeted guests

Purpose:

To facilitate a discussion with leaders from the business community showcasing "best practices" and innovative programs that help all employees grow, progress and thrive in the workplace; be more representative of our communities, promote the most talented employees and increase retention among all employee groups.

Press:

Open

Staff:

Jessica Kershaw, David Jayo, Tami Heilemann

Advance: Set-up: Erin Frautschy Barrows Podium with wired mic

: F

Three tables in corner of room with seating for 5-7; SJ in the middle; Dr. Biden in first row (after remarks at podium); Panelist guests in first

row

3-4 table-top mics to be shared between panelists

Hand-held mic for audience questions

Pipe and drape covering the reflective artwork on the south side of the

Allen Room and behind panelists

Fixed/assembled seating for 80-100people facing panelists

Format:

12:30pm - Secretary Jewell will welcome and introduce Dr. Biden

• 12:33pm - Remarks by Dr. Biden (5-7 minutes)

12:40pm - Secretary Jewell will introduce panelists and moderate discussion

- 1:15pm Q&A and sharing from audience (NOTE: Dr. Biden will likely depart at the beginning of this portion of the program)
- 1:43pm Closing remarks by Secretary Jewell
- 1:45pm Adjourn

1:45pm PDT:

Hold for Media Availability

Location:

Norcliffe Room

Participants:

SJ

Sarah Bird, CEO, Moz

Devony Boyle, Human Resources Director, Tom Doulgas Restaurants Michelle Clements, Senior Vice President for Human Resources, REI Cheryl DiRe, Vice President of Human Resources, McKinstry

Kathy O'Driscoll, Chief Human Resources Officer, PATH

Tammy Young, Vice President of Human Resources, Alaska Airlines

Staff:

Jessica Kershaw

Set-up:

Informal press availability; no podium or amplification. SJ in the center, wall opposite windows, with three panelists on each side. Press facing SJ and panelists in two rows of chairs and standing

behind

2:00pm PDT:

Depart McCaw Hall en route Seattle-Tacoma International Airport

(b) (6), (b) (7)(C), (b) (7)(E)

Drive Time:

~ 20 minutes without traffic

NOTE Erin will need to depart with Tami prior to SJ departure in order to make flight to EWR

3:30pm PDT:

Wheels up Seattle-Tacoma International Airport (SEA) en route Newark Liberty International Airport (EWR)

Flight:

Alaska Airlines 14

Flight Time:

5 hours 20 minutes

SJ Seat:

(b) (6), (b) (7)(C)

R/A:

Sgt. (0) (5)(0) (7)(0)

Staff:

David Jayo, Jessica Kershaw, Tami Heilemann

Wifi:

Yes

NOTE TIME CHANGE PDT TO EDT (+3)

11:50pm EDT:

Wheels down Newark Liberty Airport (~15 minutes to vehicle)

Location:

3 Brewster Road Newark, NJ 07114

12:05am EDT:

Depart Newark Liberty Airport en route RON

Drive Time:

~ 28 minutes without traffic

12:40am EDT:

Arrive RON

Location:

JW Marriott Essex House New York

160 Central Park South New York, NY 10019

Room Service:

Yes, 24 hours

Wifi:

Yes

Gym:

Yes

Friday, May 30, 2014

New York, NY → Washington, DC

10:00am EDT:

Denart RON en route The Stonewall Inn

Drive Time:

~ 12 minutes without traffic

10:30am EDT:

Arrive The Stonewall Inn

Location:

The Stonewall Inn

53 Christopher Street

New York, NY 10014

Greet:

John Blair will greet group upon arrival

10:35am EDT:

The Stonewall Inn Tour

Location:

Tour will take place inside the bar

Participants:

Corey Johnson, New York City Councilman

Tim Gill, Gill Foundation, LGBT Theme Study Funder

Scott Miller, Tim Gill's Husband

Christy Goldfuss, Deputy Director, National Park Service

Joshua Laird, Commissioner, National Parks of New York Harbor

Brad Holyman, New York State Senator, District 27

Stacy Lentz, A Stonewall Inn Investor Bill Morgan, A Stonewall Inn Owner

Press:

B-roll opportunity with one or two cameras Jessica Kershaw, John Blair, Tami Heilemann

Staff: Advance:

Jason Fink

Format:

Stacy Lentz will lead the group in an informal tour

through The Stonewall Inn, giving information about the history of the

bar and the LGBT movement

10:55am EDT:

Participant Briefing

Location:

Stonewall Inn (indoors)

Participants:

Corey Johnson, New York City Councilman

Tim Gill, Gill Foundation, LGBT Theme Study Funder

Note:

Participants will be briefed by advance on run of show prior to walking

to podium

11:00am EDT:

LGBT Theme Study Announcement

Location:

The Stonewall Inn

On Christopher Street, outside of the bar

Participants:

Corey Johnson, New York City Councilman

Tim Gill, Gill Foundation, LGBT Theme Study Funder

Attendees:

40-50 invited guests

Press:

Open

Staff:

Jessica Kershaw, John Blair, Tami Heilemann

Advance:

Jason Fink

Set-up:

Backdrop is brick storefront of The Stonewall Inn, with row of hanging

rainbow flags and neon "The Stonewall Inn" sign in backdrop.

Podium and/or mic stand on sidewalk.

Program participants exit front of bar and stand behind podium/mic

stand.

30 chairs set in front of podium/mic stand in rows Press cameras directly behind seated guests

Format:

11:00am - Cory Johnson gives welcome and introductions; introduces SJ

11:03am - SJ gives remarks; introduces Tim Gill

11:08am - Tim Gill gives remarks;

11:18am - Cory Johnson will conclude event; Participants able to mingle with

guests

11:30am EDT:

Hold for Media Availability

Staff:

Jessica Kershaw

12:00pm EDT:

Depart Stonewall Inn en route New York Penn Station

Drive Time:

~ 8 minutes without traffic

2:02pm EDT:

Depart New York Penn Station en route Washington Union Station

Train:

NE Regional 83

R/A:

Sgt. (b) (6), (b) (7

Staff:

Jessica Kershaw, Tami Heilemann, John Blair

5:20pm EDT:

Arrive Washington Union Station

United States Department of the Interior Official Travel Schedule of the Secretary

Virginia, Washington, Colorado June 4-9, 2014



TRIP SUMMARY THE TRIP OF THE SECRETARY TO Norfolk, Virginia; Olympia, Washington; Colorado Springs, Colorado June 4-9, 2014

Weather:

Jamestown, VA Olympia, WA

Colorado Springs, CO

Time Zone:

Jamestown, VA Olympia, WA

Colorado Springs, CO

Advance:

Security (Virginia) Security (Washington) Security (Colorado) Advance (Virginia) Advance (Colorado)

Traveling Staff (Security - all stops):

Ride Along

Traveling Staff (Virginia): Deputy Director of Communications

DOI Photographer

Traveling Staff (Washington):

Director, BIA Director, USFWS

Deputy Secretary

Deputy Director of Communications

Traveling Staff (Colorado):

ASLM Director, USFWS Director, BLM Counselor, USFWP Senior Advisor, ASLM Senior Advisor

Director of Communications

Attire:

Virginia Washington Colorado

Isolated T-storms; High 85 // Low 64 (30% chance of rain)

Sunny; High 77 // Low 49 (0 % chance of rain)

Isolated T-storms; High 78 // Low 51 (30% chance of rain)

Eastern Daylight Time

Pacific Daylight Time (-3 hour from Washington, DC) Mountain Daylight Time (-2 hours from Washington, DC)

Sgt. Sgt.

Erin Frautschy Katie Rupp

Sgt. (b) (6), (b) (7)(C

Blake Androff Tami Heilemann

Mike Black Dan Ashe Blake Androff

Mike Connor Janice Schneider Dan Ashe Neil Kornze Michael Bean Jim Lyons Sarah Greenberger

Kate Kelly



Casual/Business Casual (appropriate footwear for walking necessary)

Casual

Western Casual (jeans or slacks, no coats or ties required for men)

Wednesday, June 4, 2014

Washington, DC → Norfolk, VA

4:00pm EDT: Depart DOI en route Dulles International Airport

Car: SJ, Sgt. (b) (6) (b) (7)(C), Blake Androff

Drive Time: - 27 minutes without traffic

5:51pm EDT: Wheels up Washington, DC (IAD) en route Norfolk, VA (ORF)

Flight: United 4877
Flight time: 1 hours 12 minutes
SJ Seat: (b) (6), (b) (7)(C)

SJ Seat: (b) (6), (b) (7)(C)

R/A: Sgt. (b) (6), (b) (7)(C)

Staff: Blake Androff

Wifi: Not Available

7:03pm EDT: Wheels down Norfolk International Airport (~15 minutes to vehicle)

Location: 2200 Norview Ave

Norfolk, VA 23518

7:20pm EDT: Depart Airport en route Dinner

(b) (6), (b) (7)(C), (b) (7)(E)

Drive time: -45 minutes without traffic

8:05pm EDT: Arrive Dinner

Location: Seasons Restaurant

110 South Henry Street Williamsburg, VA 23185

757-259-0018

Reservation for 5 at 8:15pm

10:00pm EDT: Arrive RON

Location: Hampton Inn & Suites Williamsburg-Central

718 Bypass Road

Williamsburg, VA 23185

Room Service: No Gym: Yes

Wifi: Available (Complementary)

NOTE: Erin Frautschy will make a reservation for dinner

Thursday, June 5, 2014

Williamsburg, VA → Seattle, WA

NOTE: CHECK OUT OF HOTEL BEFORE LEAVING IN THE MORNING; TRANSFER ROOMS TO PERSONAL CREDIT CARDS. TAMI HEILEMANN WILL JOIN US AT THE GLASSHOUSE.

8:30am EDT: Depart RON en route Historic Jamestowne

(b) (6), (b) (7)(C), (b) (7)(E)

Drive Time: - 17 minutes without traffic

8:50am EDT: Arrive Historic Jamestowne Glass House

Location: Historic Jamestowne - Glasshouse

1353 Colonial Parkway

Jamestown, VA 23081

Greeted by: Dan Smith, Superintendent, Historic Jamestowne, NPS

9:00am EDT: Tour of Historic Jamestowne

Participants: SJ

Dan Smith, Superintendent, Historic Jamestowne, NPS Dorothy Geyer, Natural Resource Specialist, NPS Jonathan Connolly, Cultural Resource Specialist, NPS Nathaniel Plant, Research Oceanographer, USGS

Diann Prosser, Biologist, USGS

Press: Open

Staff: Blake Androff, Tami Heilemann

Advance: Erin Frautschy

Set-up: Combination of driving/walking tour

Purpose: To see the first hand effects of climate change and rising sea levels

Format:

Dorothy Geyer and Jonathan Connolly will be the tour guides for stop one and three.

Melanie Pereira will be the guide for the Research Center only (stop two).

SJ will take a walking tour of the Glasshouse, the site of the first industry attempted from Jamestowne settlers. This site has flooded three times and is in danger of being lost due to rising shoreline.

SJ will be driven to the Research Center, a storage facility for artifacts from the island. She will be greeted by **Elizabeth Kostelny**, Executive Director, Preservation Virginia, and **Sheryl Mays**, Site Manager, Preservation Virginia. Damage to the collection from Hurricane Isabel, as well as measures the staff have taken to preserve the artifacts against future hurricanes, will be seen.

Finally, SJ will be driven to Black Point, the tip of the island and a dramatic illustration of the effects of long-term erosion.

10:45am EDT: Tour ends // return to Visitor Center

Note: There will be time and space to change and freshen up in the staff quarters prior to the Roundtable Discussion.

11:00am EDT: Climate Change Roundtable Discussion

Location: Visitor Center - Education Room

1368 Colonial Parkway Jamestown, VA 23081

Participants: SJ

Dan Smith, Superintendent, Historic Jamestowne, NPS

Dr. Mary Foley, Regional Chief Scientist, NPS

Dr. Daniel Odess, Chief Scientist for Cultural Resources, NPS

Nathaniel Plant, Research Oceanographer, USGS

Diann Prosser, Biologist, USGS

Adam Terando, Research Ecologist and Applied Climate Scientist,

USGS

Mark Bennett, Director, USGS Virginia Water Science Center Adam Markham, Director, Climate Impacts Initiative, Union of

Concerned Scientists

Molly Mitchell, Marine Scientist, Virginia Institute for Marine Science Whitney Katchmark, Principal Water Resources Engineer, Hampton

Roads Planning District Commission

Michelle Covi, Professor, Ocean, Earth, and Atmospheric Sciences,

Old Dominion University

Evan Feinman, Deputy Secretary of Natural Resources,

Commonwealth of Virginia

Michael Mundy, Engineer, Public Works Department, City of Virginia

Beach Open

Press:

Staff: Blake Androff, Tami Heilemann

Advance: Erin Frautschy

Set-up: Conference tables arranged in a U-shaped configuration with

participants seated around the outside, SJ seated in middle of the main table. Press and guests seated/standing across. US, VA, DOI, NPS flags

on sticks behind main table. Historic maps on walls, with three enlarged maps showing erosion hung on the wall behind flags.

Format:

Dan Smith will welcome attendees and introduce the Secretary

· SJ will open with remarks and ask each participant to introduce themselves

· USGS will have an opportunity to give a five minute presentation

NPS will have an opportunity to give a five minute presentation

SJ will open the room for dialogue

12:15pm EDT: Depart Historic Jamestowne en route Fort Monroe National Monument

(b) (6), (b) (7)(C), (b) (7)(E)

Drive time: ~50 minutes

NOTE: BOX LUNCH PROVIDED EN ROUTE

1:15pm EDT: OTR Visit at Fort Monroe National Monument

Location: Building 17 - Park HQ

Participants: Kirsten Talken-Spaulding, Superintendent

Eola Dance, NPS Aaron Firth, NPS

Staff: Blake Androff, Tami Heilemann, Erin Frautschy

3:15pm EDT: Depart Fort Monroe National Monument en route Norfolk International Airport

(b) (6), (b) (7)(C), (b) (7)(E)

Drive time: ~ 23 minutes

4:45pm EDT: Wheels up Norfolk, VA (ORF) en route Detroit, MI (DTW)

Flight: Delta 5012 Flight time: 2 hours 3 minutes

 SJ Seat:
 (b) (6), (b) (7)(C)

 R/A:
 Sgt. (b) (5), (b) (7)(C)

 Staff:
 Blake Androff

 Wifi:
 Not available

6:48pm EDT: Wheels down Detroit Metropolitan Wayne County Airport (DTW)

Layover: I hour 12 minutes

8:00pm EDT Wheels up Detroit, MI (DTW) en route Seattle, WA (SEA)

Flight: Delta 1823

Flight time: 4 hours 54 minutes

SJ Seat: (b) (6), (b) (7)(C)

R/A; Sgt. (b) (6), (b) (7)(C)

Staff: Plake Andreaff

Staff: Blake Androff Wifi: Available

NOTE TIME ZONE CHANGE EDT TO PDT

9:54pm PDT:

Wheels down Seattle-Tacoma International Airport

Location:

17801 International Boulevard

Seattle, WA 98158

10:15pm PDT:

Depart SeaTac en route RON

Car:

SJ, Blake Androff, Sgt

Drive time: ~ 7 minutes without traffic

10:25pm PDT:

Arrive RON

Location:

Homewood Suites by Hilton Seattle-Tacoma Airport/Tukwila

6955 Fort Dent Way Tukwila, WA 98188

Room Service: No Gym: Yes Wifi: Yes

Friday, June 6th, 2014

Seattle, WA → Olympia, WA → Seattle, WA

9:00am PDT:

Depart RON en route Nisqually National Wildlife Refuge

Car:

SJ, Blake Androff, , Mike Black, Sgt

Drive time:

- 53 minutes without traffic

10:35am PDT:

Meet and Greet with Evergreen Elementary School Students

Location:

Norm Dicks Visitor Center (outdoors)

Participants:

SJ

Former Congressman Dicks

Director Ashe

Regional Director Robyn Thorson, USFWS

Glynnis Nakai, Refuge Manager

84 third grade students and 16 teacher and chaperones from

Evergreen Elementary School (located in Shelton, WA)

Press:

Closed

Staff:

Blake Androff, Mike Black

Set-up:

Outdoors

Format:

Secretary Jewell and Director Ashe will take part in the Refuge's environmental education program which teaches children the

importance of the Nisqually River estuary for fish, wildlife, and people.

11:00am PDT:

Dedication Ceremony of the Norm Dicks Visitor Center

Location:

Norm Dicks Visitor Center (outdoors)

Participants:

Senator Maria Cantwell Congressman Kilmer Congressman Heck

Former Congressman Dicks

Cynthia Iyall, Chair, Nisqually Tribe

Director Ashe

Regional Director Robyn Thorson, USFWS

Glynnis Nakai, Refuge Manager

Press:

Open

SJ

Staff: Blake Androff

Set-up:

Podium with microphone and sound facing seated audience and media

The visitor center will act as the backdrop

Attendees: 130 invited guests of the Refuge

Format:

· The Nisqually Canoe Family will perform two songs

· Glynnis Nakai will welcome and introduce Robyn Thorsen

RD Thorsen will serve as the MC of the event; introduce Cynthia Iyall

 Chair Iyall will offer remarks (2 minutes); RD Thorsen will introduce David Trout

 Mr. Trout will offer remarks (2 minutes); RD Thorson will introduce Rep. Kilmer

Rep Kilmer will offer remarks (2 minutes); introduce Rep. Heck

· Rep. Heck will offer remarks (2 minutes); introduce Senator Cantwell

 Senator Cantwell will offer remarks (2 minutes); RD Thorson will introduce Director Ashe

Director Ashe will offer remarks (2 minutes); introduce SJ

SJ will offer remarks (5 minutes); introduce Norm Dicks

Congressman Dicks will offer remarks (5 minutes)

 RD Thorsen will close program and invite guests to a light, buffet lunch hosted by the National Fish and Wildlife Foundation

1:00pm PDT: Depart Nisqually National Wildlife Refuge en route Nisqually Tribal Headquarters

Car: SJ, Blake Androff, Mike Black, Sgt.

Car 2: ~ 14 minutes without traffic

1:30pm PDT: Visit to the Nisqually Indian Tribe

Location: Nisqually Administration Building

4820 She Nah Num Drive

Participants: SJ

Cynthia Iyall, Chair Willie Frank, Vice Chair Jean Sanders, Secretary Stepbanie Scott, Treasurer James Slape, Jr., 5th Member Antonette Sqally, 6th Member Farron McCloud, 7th Member

Press: Closed

Staff: Blake Androff, Mike Black

Format: The visit will consist of a sit down meeting with tribal council and key

staff, followed by a tour of the new Administration Building. The Chair

will also take SJ to tour the Youth/Community Center and Farm

3:30pm PDT: Depart Nisqually Indian Tribal Office en route Residence (this is not a hard

departure time)

Car: SJ, Blake Androff, Mike Black, Sgt

Drive time: -53 minutes without traffic

4:30pm PDT: RON

Saturday, June 7th, 2014

Seattle, WA

DOWN ALL DAY

Sunday, June 8th, 2014

Seattle, WA → Denver, CO → Colorado Springs

1:30pm PDT: Depart Residence en route SeaTac

Car: SJ, Sgt (b) (6), (b) (7)(0) Sgt. (b) (6), (b) (7)(0)

3:02pm PDT: Wheels up Seattle, WA (SEA) en route Denver, CO (DEN)

Flight: United 1247 Flight time: 2 hours 38 minutes

SJ Seat: (b) (6), (b) (7)(C)
R/A: Sgt. (b) (6), (b) (7)(C)

Wifi: Not available

NOTE TIME ZONE CHANGE PDT TO MDT

6:40pm MDT: Wheels down Denver International Airport (1 hour 32 minute layover)

NOTE: Food should be gotten at the airport as traveling delegation does not land

in Colorado Springs until 10:00pm MDT

8:12pm MDT: Wheels up Denver, CO (DEN) en route Colorado Springs, CO (COS)

Flight: United 5641 Flight time: 40 minutes

SJ Seat: (b) (6), (b) (7)(C)
R/A: Sgt. (b) (6), (b) (7)(C)
Wifi: Not available

// ***

8:52pm MDT: Wheels down Colorado Springs Airport

Location: 7770 Milton E Proby Pkwy

Colorado Springs, CO 80916

9:30pm MDT: Depart Colorado Springs Airport en route RON

Car: SJ, Sgt. (6) (6), (6) (7)(6) Sgt. (6) (6), (6) (7)(6)

Drive time: ~23 minutes without traffic

10:00pm MDT: RON

Location: Embassy Suites Colorado Springs

7290 Commerce Center Drive Colorado Springs, CO 80919

Room Service: Everyday 11:30 AM - 11:00 PM

Wifi: Yes

Gym: Open 24 hrs

Monday, June 9th, 2014

Colorado Springs → Denver, CO → Washington, DC

NOTE COMPLIMENTARY BREAKFAST BEGINS AT 6:30AM

7:40am MDT: Depart RON en route Broadmoor Hotel

(b) (6), (b) (7)(C), (b) (7)(E)

Drive time: - 17 minutes without traffic

Ensure to check out of hotel and put luggage in the car prior to departure

8:00am MDT: DOI Team Meeting

Location: Broadmoor Hotel - Hold Room TBD

Participants: SJ

Mike Connor Janice Schneider Dan Ashe Neil Kornze Jim Lyons

Sarah Greenberger

Kate Kelly Francisco Carrillo Katie Rupp

Format: To run through day's agenda and update the Secretary on any last

minute items

8:30am MDT: Meeting with Western States Tourism Policy Council

Location: Broadmoor Hotel - Russell Board Room in the South Building

Participants: SJ

Jo-Ellen Darcy, Assistant Secretary, US Army Corps of Engineers Diane Shober, Chairman, WSTPC – Director, Wyoming Office of

Travel & Tourism

Brian Write, Senior Director, Visit California Al White, Director, Colorado Tourism Office Claudia Vecchio, Nevada Commission on Tourism

Monique Jacobson, Cabinet Secretary, New Mexico Department of

ourism

Todd Davidson, CEO, Travel Oregon

Vicki Vaerla, Director, Utah Office of Tourism and Film

Doug Mitchell, Deputy Director, Montana Department of Commerce

RJ Lyerly, WSTPC Washington Rep David Wetmore, WSTPC Washington Rep

Press: Closed

Staff: Francisco Carrillo, Kate Kelly, Sarah Greenberger

Advance: Katie Rupp

Set-up: Conference style - round-table

Format:

 Chair Shober will introduce SJ to the group, and will make brief remarks expressing gratitude to SJ

 SJ will be given a chance to thank the Council and touch on relevant priorities (2 min)

The rest of the time will be dedicated to a round table discussion

9:00am MDT: Meeting with Governor Sandoval

Location: Broadmoor Hotel - Hold Room

Staff: Mike Connor, Michon Martin (Governor's staff)

Note: After the first 20 minutes, this meeting will be one-on-one with SJ

and the Governor

10:00am MDT: Travel and Tourism MOU Signing and Press Conference

Location: The Broadmoor - West Tower Lawn

Participants: SJ

Governor Hickenlooper (CO)

Governor Mead (WY) Governor Brewer (AZ) Governor Herbert (UT) Governor Bullock (MT) Governor Sandoval (NV)

Jo-Ellen Darcy, Assistant Secretary, US Army Corps of Engineers

Robert Bonnie, Under Secretary, USDA Kathy Sullivan, Administrator, NOAA Jim Hubbard, Deputy Chief, Forest Service

Diane Shober, Chairwoman, WSTPC - Director, Wyoming Office of

Travel & Tourism

Ed Hall, Bureau of Indian Affairs, Representing the interagency travel

and tourism team who works directly with WSTPC

Press: Open

Staff: Kate Kelly, Francisco Carrillo, Neil Kornze, Dan Ashe, Sarah

Greenberger

Advance: Katie Rupp

Set-up: Podium with microphone and sound; signing table to the left of

speakers

Format:

Chairwoman Shober welcomes and introduces Governor Hickenlooper (5 minutes)

Gov Hickenlooper will offer remarks; introduces SJ (5 minutes)

 SJ will offer remarks; SJ will then invite participants to stand around her and Chairwoman Shober as they sign the MOU (5 minutes)

 After signing, SJ and the Governors will head back to podium to take questions from media

10:30am MDT:

Meeting with Idaho Governor Butch Otter

Location:

Broadmoor Hotel - Hold Room

Staff:

Janice Schneider, Cally Younger (Governor's staff)

11:30am MDT:

Meeting with Governors

Location:

The Broadmoor - West Terrace/West Ballroom B

Participants:

SJ

Mike Connor, Deputy Secretary, DOI Janice Schneider, ASLM, DOI Neil Kornze, Director, BLM Dan Ashe, Director, USFWS

Governor John Hickenlooper (CO) WGA Chairman Governor Brian Sandoval (NV) WGA Vice Chairman

Governor Butch Otter (ID)
Governor Steve Bullock (MT)
Governor Dennis Daugaard (SD)
Governor Matt Mead (WY)
Governor Gary Herbert (UT)
Governor Jan Brewer (AZ)
Governor Jack Dalrymple (ND)

NOTE EACH GOVERNOR WILL HAVE ONE STAFF IN THE

ROOM

Press: Closed

Staff: Sarah Greenberger Advance: Katie Rupp

Set-up: Roundtable Discussion

12:00pm MDT:

Lunch and Wildfire Discussion with Governors and White House

Location:

The Broadmoor - West Terrace/West Ballroom B

Participants:

Governor John Hickenlooper (CO) WGA Chairman

Governor Brian Sandoval (NV) WGA Vice Chairman

Governor Butch Otter (ID)
Governor Steve Bullock (MT)
Governor Dennis Daugaard (SD)
Governor Matt Mead (WY)
Governor Gary Herbert (UT)
Governor Jan Brewer (AZ)
Governor Jack Dalrymple (ND)

NOTE EACH GOVERNOR WILL HAVE ONE STAFF IN THE

ROOM

Secretary Tom Vilsack, USDA (via VTC)
Director Fugate, FEMA (via VTC)
Secretary Hagel, DoD (via VTC)
Dr. Kathy Sullivan, NOAA
John Podesta (via VTC)
David Agnew, IGA (via VTC)
Mike Boots, CEQ (via VTC)
Dr. John Holdren, OSTP (via VTC)
Sally Ericsson, OMB (via VTC)

McKalip, DPC (via VTC)

Press: Closed

Staff: Rhea Suh (via VTC), Tommy Beaudreau (via VTC), Mike Connor,

Sarah

Greenberger, Jim Lyons, Janice Schneider

Advance: Katie Rupp

NOTE: The White House will join at approximately 12:30pm MDT

1:45pm MDT:

Remarks at the WGA Opening Ceremony

Location: The Broadmoor - Rocky Mountain Ballroom

Participants: SJ

Governor John Hickenlooper (CO) WGA Chairman Governor Brian Sandoval (NV) WGA Vice Chairman

Governor Butch Otter (ID)
Governor Steve Bullock (MT)
Governor Dennis Daugaard (SD)
Governor Matt Mead (WY)
Governor Gary Herbert (UT)
Governor Jan Brewer (AZ)
Governor Jack Dalrymple (ND)

Press: Open

Staff: Kate Kelly, Sarah Greenberger, Dan Ashe, Neil Kornze, Janice

Schneider, Mike Connor, Jim Lyons, Michael Bean, Francisco Carrillo

Advance: Katie Rupp

Set-up: Stage with podium in middle

Governors flanking podium

Format:

Presentation of colors (Colorado National Guard)

Nathan Anthem (Colorado Springs Children's Chorale)

Opening Remarks by Governor Hickenlooper; he will introduce SJ

 SJ will offer remarks (10 minutes); Governor will have 5 minutes to respond with comments or questions

2:15pm MDT:

Depart Broadmoor Hotel en route Denver International Airport

Drive time: ~1 hour 27 minute without traffic

Wheels up Denver, CO (DEN) en route Washington, DC (IAD)
Flight: United Airlines 1101 5:38pm MDT:

Flight: Flight time: 3 hours 24 minutes

SJ Seat:

R/A:

Sgt. (b) (6), (b) (7)(C) Kate Kelly Staff: Available Wifi:

NOTE TIME ZONE CHANGE MDT TO EDT

11:02pm EDT: Wheels down Dulles International Airport

United States Department of the Interior Official Travel Schedule of the Secretary

North Dakota June 12-14, 2014



TRIP SUMMARY THE TRIP OF THE SECRETARY TO Standing Rock Sioux Reservation, ND; Bismarck, ND June 12-14, 2014

Weather:

Cannon Ball, ND Bismarck, ND

Isolated T-Storms, wind; High 73 // Low 55 (30% chance of rain)

Few showers; High 71 // Low 50 (30% chance of rain)

Time Zone:

North Dakota

Central Daylight Time (-1 hour from DC)

Advance:

Security

Advance

Erin Frautschy Barrows

Cell Phone:

Traveling Staff:

Ride Along

Assistant Secretary, Indian Affairs Deputy Assistant Secretary, Indian Affairs

Press Secretary

Sgt. (b) (6), (b

Kevin Washburn Larry Roberts

Jessica Kershaw

Attire:

Cannon Ball, ND

Bismarck, ND

Business Casual Business Casual

Thursday, June 12, 2014

Washington, DC → Standing Rock Sioux Reservation, ND

3:45pm EDT: Depart DOI en route Reagan National Airport

Car: SJ, Sgt essica Kershaw
Drive Time: ~10 minutes without traffic

5:04pm EDT: Wheels up Washington, DC (DCA) en route Minneapolis, MN (MSP)

Flight: Delta 1160
Flight time: 2 hours 44 minutes
SJ Seat: (b) (6), (b) (7)(C)

R/A: Sgt. (b) (c) (7)(c)
Staff: Jessica Kershaw
Wifi: Available

NOTE: TIME ZONE CHANGE EDT to CDT (-1)

6:48pm CDT: Wheels down Minneapolis-St. Paul International Airport (MSP) (52 minute layover)

Location: 4300 Glumack Drive St. Paul, MN 55111

7:40pm CDT: Wheels up Minneapolis, MN en route Bismarck, North Dakota (BIS)

Flight: Delta 4696 Flight time: I hour 25 minutes

SJ Seat: (b) (6), (b) (7)(C)

R/A: Sgt. (b) (6), (b) (7)(C)

Staff: Jessica Kershaw

Wifi: Not Available

9:05pm CDT: Wheels down Bismarck Municipal Airport (~15 minutes to vehicle)

Location: 2301 University Drive Bismarck, ND 58502

9:20pm CDT: Depart Bismarck Municipal Airport en route RON

b) (6), (b) (7)(C), (b) (7)(E)

Drive time: ~1 hour 7 minutes without traffic

10:30pm CDT: Arrive RON

Location: Prairie Knights Casino & Resort

7932 Hwy. 24 Ft. Yates, ND 58538

Room Service: No (A limited menu is available for order at the bar until 3am)

Wifi: Available Gym: Yes

Friday, June 13, 2014

Standing Rock Sioux Reservation, ND

BREAKFAST BEGINS AT 7:00 AM IN THE BUFFET ON THE IST FLOOR (FEAST OF THE ROCK BUFFET)

8:00am CDT: Depart RON en route Rock Creek Elementary School

Sunshine Carlow, the Chairman's sister, will meet us in the hotel lobby to direct us to the

site and lead the tour.

Location: Bullhead, SD

(b) (6), (b) (7)(C), (b) (7)(E)

Drive Time: -1 hour without traffic

9:00am CDT:

Arrive Rock Creek Elementary School

Greeted by: Rock Creek Elementary Superintendent Clyde Naasz

9:05am CDT:

Rock Creek Elementary School Tour

Participants: SJ

Chairman Dave Archambault

Clyde Naasz, Superintendent, Rock Creek Elementary School

Press: Closed

Staff: Jessica Kershaw, Kevin Washburn, Larry Roberts, Monty Roessel

Advance: Erin Frautschy Barrows

Format:

 Clyde Naasz will lead the Secretary in an informal tour of the Elementary School.

10:00am CDT:

Rock Creek Elementary School Tour Concludes // depart Rock Creek Elementary

en route RON

(b) (6), (b) (7)(C), (b) (7)(E)

Drive Time: -1 hour without traffic

11:00am CDT:

Arrive RON // Lunch // Downtime

Location: Prairie Knights Casino & Resort

7932 Hwy. 24

Ft. Yates, ND 58538

Room Service: No (buffet and menu lunch is available in the Feast of the Rock Buffet)

Wifi: Available Gym: Yes

12:30pm CDT:

Depart RON en route Cannon Ball Elementary School

(b) (6), (b) (7)(C), (b) (7)(E)

Drive Time: - 12 minutes without traffic; expect delays due to USSS security

12:50am CDT:

Arrive Cannon Ball Elementary School // Transfer to Kindergarten Classroom

1:00pm CDT:

Tribal Council Round Table Discussion

Location: Kindergarten Classroom

Participants: S.

Kevin Washburn, Assistant Secretary, Indian Affairs

Larry Roberts, Principal Deputy Assistant Secretary, Indian Affairs Sarah Harris, Chief of Staff to the Assistant Secretary of Indian

Affairs

Robert Shepherd, Chairman, Sisseton Wahpeton Oyate Tribe Leander "Russ" McDonald, Chairman, Spirit Lake Tribe

Tex Hall, Chairman, Three Affiliated Tribes Richard McCloud, Chairman, Turtle Creek Jesse McLaughlin, Vice Chairman, Standing Rock Sioux Tribe

Adele White, Secretary, Standing Rock Sioux Tribe Jesse "Jay" Taken Alive, At-Large Representative Ronald C. Brown Otter, At-Large Representative

Avis Little Eagle, At-Large Representative, Standing Rock Sioux

Paul Archambault, At-Large Representative, Standing Rock Sioux Tribe

Phyllis Young, At-Large Representative, Standing Rock Sioux Tribe Randal J. White, Sr., At-Large Representative, Standing Rock Sioux Tribe

Cody Two Bears, Cannon Ball District

Joe Dunn, Long Soldier District Representative Duane Claymore, Wakapala District Representative Frank A. White Bull, Kenel District Representative

Joe White Mountain, Jr., Bear Soldier District Representative, Milton Brown Otter, Rock Creek District Representative Robert Taken Alive, Running Antelope District Representative Samuel B. Harrison, Porcupine District Representative

Press: Closed

Staff: Jessica Kershaw Advance: Erin Frautschy Barrows

Set-up: Conference tables set up in a square with chairs around the outside.

SJ will sit on the side closest to the entry door, and other participants

will sit around the table.

Two US flags on sticks behind SJ; flag pinned to the whiteboard on the

wall to the RIGHT of SJ.

Format:

Kevin Washburn will provide welcome remarks and introduce SJ

SJ will provide brief remarks and ask the panelists to introduce themselves

Panelists will go around the room

Kevin Washburn will help moderate the discussion

2:00pm CDT: **Tribal Council Round Table Concludes**

Round Table Members go to hold classroom for photo line; SJ, Sarah, Kevin and Larry

go to Principal's office for hold

2:10pm CDT: POTUS and FLOTUS arrival at Cannon Ball Elementary School // Greet

> Location: School Hallway (at entry door)

Participants: SJ

POTUS **FLOTUS**

2:15pm CDT: SJ moves to HOLD

Location: Principal's office

2:30pm CDT: Depart Cannon Ball Elementary School en route Pow Wow

Location: Elementary School field

Drive time: 2 minutes

2:35pm CDT: Arrive Pow Wow

Mix and mingle with other guests until POTUS and FLOTUS arrival.

3:00pm CDT:

Pow Wow

Location: Elementary School Field

Participants: POTUS

FLOTUS

Attendees: SJ

3.000 invited guests

Press: Pooled

Staff: Jessica Kershaw, Kevin Washburn, Larry Roberts

Advance: Erin Frautschy Barrows

Format:

POTUS and FLOTUS will arrive at the Bowery and be seated

 There will be, in this order, a Chief song, Veterans Song, All-Male Exhibition Dance, All-Female Exhibition Dance, Lakota Immersion School Student Choir song, Youth Intertribal Dance (POTUS podium will be brought on to stage during this dance)

 Chairman Dave Archambault will make brief remarks and introduces POTUS and FLOTUS; presents them with gift

- · POTUS will make remarks
- · POTUS and FLOTUS depart
- Closing dance ensues

4:30pm CDT:

Pow Wow Concludes // Transfer to vehicles en route Cannon Ball Elementary

5:00pm CDT:

Depart Cannon Ball Elementary for Cannon Ball Resource Tour



Location:

Cannon Ball community area

Participants:

SJ

Chairman Dave Archambault

Press:

Closed

Staff:

Jessica Kershaw, Kevin Washburn, Larry Roberts

Advance:

Erin Frautschy Barrows

Format:

Chairman Archambault will drive SJ on a resource tour of the Cannon Ball area.
He will show her land, transmission lines, water, natural gas pipelines, flooded land, his horses, and a sacred rock, an Advisory Council Historic Preservation site. There will also be a visit to the Pit Stop convenience store to talk about how the Tribe has created programs to finance businesses on the Reservation

6:00pm CDT:

Cannon Ball Resource Tour concludes // Arrive RON

Location:

Prairie Knights Casino & Resort

7932 Hwy. 24

Ft. Yates, ND 58538

Room Service:

No Available

Wifi: Gym:

Yes

7:00pm CDT:

Team Dinner

Location:

The Hunters Club (Casino restaurant)

Reservation for 8 under (b) (7)(E)

Saturday, June 14, 2014

Standing Rock Sioux Reservation, ND → Bismarck, ND

YOU MAY EITHER CHECK OUT OF THE HOTEL IN THE MORNING OR WHEN YOU RETURN FOR DOWN TIME (LATE CHECK-OUT IS SET UP FOR ALL GUESTS). PLEASE PROVIDE YOUR GOVERNMENT OR PERSONAL CREDIT CARD FOR YOUR ROOM.

ERIN FRAUTSCHY BARROWS WILL MAKE AN INDEPENDENT MOVEMENT TO THE AIRPORT BEFORE DEPARTURE IN THE MORNING.

9:30am CDT: Depart RON en route Fort Yates tour

(b) (6), (b) (7)(C), (b) (7)(E)

Location: Fort Yates area

Participants: S

Chairman Dave Archambault

Press: Closed

Staff: Jessica Kershaw, Kevin Washburn, Larry Roberts

Format:

 Chairman Archambault will drive SJ on a tour of the Fort Yates area. He will show her the Indian Health Service, the Bureau of Indian Affairs, the Tribal Headquarters, the Rock Industry, Sitting Bull College, the prison, and the Language Summit Immersion School.

12:30pm CDT: Fort Yates Tour concludes at RON

12:35pm CDT: Lunch at RON (Prairie Knights Casino & Resort)

1:50pm CDT: Depart RON en route Heitkamp Native American Veterans Summit

(b) (6), (b) (7)(C), (b) (7)(E)

Drive Time: - 58 minutes without traffic

2:55pm CDT: Arrive Heitkamp Native American Veterans Summit (in progress)

Location: United Tribes Technical College

Lewis Goodhouse Wellness Center 3315 University Drive

Bismarck, ND 58504

Participants: SJ

Heidi Heitkamp, U.S. Senator, ND

Press: Open

Staff: Jessica Kershaw, Kevin Washburn, Larry Roberts

Format:

Participants will be in the midst of the "Health Care" portion of the summit.

3:00 pm - Heidi Heitkamp introduces SJ

3:05 pm - SJ sits in front row as an active participant in discussion

3:45pm - SJ gives closing remarks

3:55pm - SJ does media availability

4:10pm CDT: Depart Heitkamp Native American Veterans Summit en route Bismarck

Municipal Airport (BIS)

Location: 2301 University Drive

(b) (6), (b) (7)(C), (b) (7)(E)

Drive time: 4 minutes without traffic

NOTE: Jessica Kershaw and Kevin Washburn will be the only two staff

allowed to go through TSA with SJ. All other traveling staff will need

to plan accordingly

5:00pm CDT: Wheels up Bismarck, ND (BIS) en route Minneapolis, MN (MSP)

Flight: Delta 4517

Flight time: 1 hour 19 minutes

SJ Seat: (b) (6), (b) (7)(C R/A: Sgt. (b) (6), (b) (7)(C

Staff: Jessica Kershaw, Kevin Washburn, Larry Roberts

Wifi: Not Available

6:19pm CDT: Wheels down Minneapolis-St. Paul International Airport (MSP)

(1 hour 6 minute layover)

Location: 4300 Glumack Drive

St. Paul, MN 55111

7:25pm CDT: Wheels up Minneapolis, MN (MSP) en route Washington, DC (DCA)

Flight: Delta 2164

Flight time: 2 hours 24 minutes

SJ Seat: (b) (6), (b) (7) (C) (R/A: Sgt. (b) (6), (b) (7) (C)

Staff: Jessica Kershaw, Kevin Washburn, Larry Roberts

Wifi: Available

NOTE: TIME ZONE CHANGE CDT to EDT (+1)

10:49pm EDT: Wheels down Washington, DC (DCA)

United States Department of the Interior Official Travel Schedule of the Secretary

New York & Massachusetts June 16-17, 2014



TRIP SUMMARY THE TRIP OF THE SECRETARY TO New York, New York; Charlestown, Massachusetts June 16-17, 2014

Weather:

New York, NY Charlestown, MA Partly Cloudy; High 78 // Low 67 (10% chance of rain) Isolated T-storms; High 85 // Low 65 (30% chance of rain)

Time Zone:

New York Massachusetts Eastern Daylight Time Eastern Daylight Time

Advance:

Security (New York) Security (Massachusetts) Advance (New York) Advance (Boston) Sgt. (b) (6), (b) (7)(C) Sgt. (b) (6), (b) (7)(C) Erin Frautschy Barrows

Zaina Javaid

Cell Phone:
(b) (6), (b) (7)(C)
(b) (6)

Traveling Staff (entire trip):

Director of Communications Security Ride Along Kate Kelly Sgt. (b) (6), (b) (7)(C) (b) (6) (b) (6), (b) (7)(C)

Traveling Staff (New York):

Senior Advisor

Sarah Greenberger

(b) (6)

Traveling Staff (Massachusetts):

Acting Director, BOEM DOI Photographer Walter Cruickshank Tami Heilemann (b) (6)

Attire:

New York JFK Trafficking Visit Sandy Service Project

NFWF Dinner

Business Outdoor casual Business

Boston

Business

Monday, June 16th, 2014

Washington, DC → New York, NY

6:40am EDT: Depart Residence en route Dulles International Airport

Car: SJ, USPP TBD

Drive Time: ~40 minutes without traffic

9:40am EDT: Wheels up Washington, DC (IAD) en route New York, NY (JFK)

Flight: United 5711

Flight time:
SJ Seat:
R/A:
Staff:
Sgt (b) (6), (b) (7)(C)
Staff:
Sarah Greenberger

Wifi: Not Available

10:53am EDT: Wheels down John F Kennedy International Airport

Greet: SJ will be greeted by Erin Frautschy, Kate Kelly, and the New York

Port Authority staff and escorted to building 79

11:15am EDT: Depart JFK en route Jamaica Bay Wildlife Refuge

(b) (6), (b) (7)(C), (b) (7)(E)

Drive time: ~ 16 minutes without traffic

11:30am EDT: Press Call to Announce Hurricane Sandy Funding

Location: Jamaica Bay Wildlife Refuge - Conference Room 123

Participants: SJ

Jeff Trandhal/Michael Campbell, NFWF Wendi Weber, Regional Director, NPS

Joshua Laird, Commissioner, National Parks of New York Harbor,

NPS

Press: Press will be on the phone Staff: Kate Kelly, Sarah Greenberger

Advance: Erin Frautschy

Set-up: Round table set-up with conference phone

Format: TBD

12:00pm EDT: Hold for Lunch

Location: Jamaica Bay Wildlife Refuge - Auditorium

Setup: Conference tables in a U-shape with chairs around the outside

Participants: NPS Staff

DOI Staff NFWF Staff

Note: NPS will be providing lunch

If there is extra time, Joshua Laird would like to walk SJ down the West Pond trail (from the Visitor Contact Station) to show her the breach in the West Pond (20 minutes)

12:30pm EDT: Depart Jamaica Bay Wildlife Refuge en route Sunset Cove Restoration Site

(b) (6), (b) (7)(C), (b) (7)(E)

Drive time: ~ 6 minutes without traffic

12:40pm EDT: Arrive Sunset Cove Restoration Site

Greet: TBD Representative from the New York City Parks Department

1:00pm EDT: Wetlands Restoration Service Project

Location: Sunset Cove, Jamaica Bay

Participants: SJ

Jeff Trandhal/Michael Campbell, NFWF Wendi Weber, Regional Director, USFWS

Joshua Laird, Commissioner, National Parks of New York Harbor,

NPS

Dan Mundy, President, Jamaica Bay Ecowatchers Dan Mundy Sr., Jamaica Bay Ecowatchers

Tim Dillingham, President, American Littoral Society, New York

Chapter

John McLaughlin, Director of Ecological Services, New York

Department of Environmental Protection

Jackie Snyder, Executive Director, Jamaica Bay Rockaway Parks

Conservancy

Participants from the American Littoral Society (7th and 8th Grade

Students) Open

Press: Open Staff: Kate Kelly Advance: Erin Frautschy

Set-up: Tables, oysters and measuring equipment, notebooks to record

measurements, oyster cages, plants.

Format: SJ and participants will participate in a wetlands restoration effort.

Students will show SJ how to measure oysters, record measurements, put them
in cages and drop them in the water for wetlands restoration

 SJ and participants will move around the cove to plant grasses that help with wetlands restoration (tide permitting)

2:30pm EDT: Depart Sunset Cove Restoration Site en route RON

(b) (6), (b) (7)(C), (b) (7)(E)

Drive time: ~ 38 minutes without traffic

3:30pm EDT: Arrive RON // Downtime

Location: Millenium Hilton

55 Church St New York, NY

5:25pm EDT: Depart RON en route Docks Oyster Bar

(b) (6), (b) (7)(C), (b) (7)(E)

Drive time: ~ 12 minutes without traffic

6:00pm EDT: Dinner with National Fish and Wildlife Foundation Board

Location: Docks Oyster Bar

633 3rd Avenue

New York, NY 10017

Participants: SJ

20-30 NFWF Board Members (including spouses)

Press: Closed

Staff: Kate Kelly, Sarah Greenberger

Set-up: TBD Format: TBD 8:00pm EDT:

Depart Docks Oyster Bar en route RON

Drive time:

12 minutes without traffic

8:30pm EDT:

RON

Location:

Millenium Hilton

55 Church St

New York, NY

Room Service:

Yes, until 11:45pm

Gym:

Yes, open 24 hours

Wifi:

Yes, for a charge

Tuesday, June 17th, 2014

New York, NY → Boston, MA → Charlestown, MA → Washington, DC

7:00am EDT:

Depart RON en route Newark Liberty International Airport

Drive time:

~ 20 minutes without traffic

8:36am EDT:

Wheels up Newark, NJ (EWR) en route Boston, MA (BOS)

Flight:

JetBlue Airways 2280

Flight time:

1 hour 13 minutes

SJ Seat:

R/A:

Sgt. (b)

Staff:

Kate Kelly

Wifi:

Not available

9:49am EDT:

Wheels down Boston Logan International Airport (~15 minutes to vehicle)

NOTE:

Walter Cruickshank and Tami Heilemann will meet SJ at airport

10:10am EDT:

Drive time:

~ 6 minutes without traffic

10:25am EDT:

Arrive Faneuil Hall

Greet:

Cassius Cash, Superintendent, NPS

10:30am EDT;

All DOI Regional Employee Meeting

Location:

Faneuil Hall - Great Hall

Participants:

Walter Cruickshank, Acting Director, BOEM

Cassius Cash, Superintendent, Boston National Historical Park, NPS

Press:

Closed

Staff:

Kate Kelly, Tami Heilemann

Advance:

Zaina Javaid

Room for several hundred employees set; podium and sound Set-up:

Format:

Cassius Cash will welcome and introduce SJ

SJ will offer remarks; then will take questions from the audience

SJ will conclude her remarks, and remain to shake hands and take photos

11:30am EDT:

Hold for Lunch

Location:

Down room

NOTE:

NPS will provide lunch

11:40am EDT:

Walk to Boston National Historical Park Visitor's Center

11:45am EDT:

Tour of Boston National Historical Park Visitor's Center

Location:

Visitor's Center

Participants:

SJ

Walter Cruickshank, Acting Director, BOEM

Cassius Cash, Superintendent, Boston National Historical Park, NPS

Press:

Closed

Staff:

Kate Kelly, Tami Heilemann

Advance:

Zaina Javaid

Format:

Walking tour to highlight the newly constructed (2 years old) Vistors

12:15pm EDT:

Depart Visitor's Center en route USS Consitution

Drivetime:

7 minutes without traffic

12:20pm EDT;

Arrive USS Constitution // Tour USS Constitution

Participants:

Walter Cruickshank, Acting Director, BOEM

Cassius Cash, Superintendent, Boston National Historical Park, NPS

Press:

Closed

Staff:

Kate Kelly, Tami Heilemann

Advance: Format:

Zaina Javaid Walking tour

Constitution en route Wind Technology Testing Center

Drive time:

2 minutes without traffic

12:55pm EDT:

12:50pm EDT:

Arrive Wind Technology Testing Center

Location:

100 Terminal Street Charlestown, MA

Greet:

Rahul Yarala, Executive Director of the Wind Technology Testing

Center

1:00pm EDT:

Tour of Wind Technology Testing Center

Location:

Inside facility

Participants:

SJ

Governor Patrick

Walter Cruickshank, Acting Director, BOEM

Maeve Vallely Bartlett, Secretary, Massachusetts Energy and

Environmental Affairs

Rahul Yarala, Executive Director of the Wind Technology Testing

Center

Press: Staff:

Open for b-roll opportunity Kate Kelly, Tami Heilemann

Advance:

Zaina Javaid

Format:

SJ and the Governor will be guided through the facility by Rahul

Yarala

1:30pm EDT: Announcement of Offshore Wind Proposed Sale Notice

Location: Wind Testing Facility

Participants: SJ

Governor Patrick

Walter Cruickshank, Acting Director, BOEM

Rahul Yarala, Executive Director of the Wind Technology Testing

Center

Press: Open

Staff: Kate Kelly, Tami Heilemann

Advance: Zaina Javaid

Set-up: Podium with microphone and sound set up indoors; approximately

100 invited stakeholders and elected officials, and the press, will face

podium

Format:

Mr. Yarala will welcome and introduce SJ

· SJ will make announcement; introduce the Governor

· Governor will give remarks

· Q&A with the media

2:00pm EDT: Depart Wind Testing Facility en route Boston Logan International Airport

(b) (6), (b) (7)(C), (b) (7)(E)

Drive time: - 8 minutes without traffic

3:50pm EDT: Wheels up Boston, MA (BOS) en route Washington, DC (DCA)

Flight: JetBlue 889

Flight time: 1 hour 33 minutes

SJ Seat: (b) (6), (b) (7)(C)

R/A: Sgt. (b) (6), (b) (7)(G)

Staff: Kate Kelly, Walter Cruickshank, Tami Heilemann

Wifi: Not Available

5:23pm EDT: Wheels down Washington DC (DCA)

United States Department of the Interior Official Travel Schedule of the Secretary

Georgia June 25-26, 2014



TRIP SUMMARY THE TRIP OF THE SECRETARY TO Savannah, Georgia June 25-26, 2014

Weather:

Savannah, GA Townsend, GA T-storms; High 92 // Low 75 (70% chance of precipitation)
Partly cloudy; High 91 // Low 74 (20% chance of precipitation)

Time Zone:

Georgia

Eastern Daylight Time

Advance:

Security Advance Sgt. (b) (6), (b) (7)(C)

Erin Frautschy Barrows

Cell Phone: (b) (6), (b) (7)(C) (b) (6)

Traveling Staff:

Ride Along Press Secretary DOI Photographer Sgt. (b) (6), (b) (7)(C)
Jessica Kershaw
Tami Heilemann

(b) (b) (7)(c) (b) (6)

Attire:

Savannah

Casual (close-toed shoes appropriate for climbing a ladder)

Wednesday, June 25, 2014

Washington, DC → Savannah, GA

6:00pm EDT: Depart White House en route Reagan National Airport

Car: SJ, Sgt. Jessica Kershaw

Drive Time: ~ 12 minutes without traffic

8:35pm EDT: Wheels up Washington, DC (DCA) en route Savannah, GA (SAV)

Flight: US Airways 3723
Flight time: 1 hour 50 minutes
SJ Seat: (b) (6) (b) (7)(C)

R/A: Sgt. (b) (6), (b) (7)(0 Staff: Jessica Kershaw Wifi: Not Available

10:25pm EDT: Wheels down Savannah/Hilton Head International Airport (~15 minutes to vehicle)

Location: 400 Airways Avenue

Savannah, GA 31408

Note: Tami Heilemann will already be in Savannah and will meet travelers at

the hotel.

10:40pm EDT: Depart Savannah/Hilton Head International Airport en route RON

(b) (6), (b) (7)(C), (b) (7)(E)

Drive Time: ~ 19 minutes without traffic

11:00pm EDT: Arrive RON

Location: Hyatt Regency Savannah

2 West Bay Street Savannah, GA 31401

Room Service: Yes; 6am - 12am
Wifi: Available (for a fee)
Yes, 24 hours

Thursday, June 26, 2014

Savannah, GA → Washington, DC

PLEASE CHECK OUT IN THE MORNING. YOU SHOULD NOT NEED TO VISIT THE FRONT DESK. THE COFFEE SHOP OPENS AT 6:00AM; THE RESTAURANT OPENS FOR BREAKFAST AT 6:30AM.

8:20am EDT: Depart RON en route Harris Neck National Wildlife Refuge

Location: 5000 Wildlife Drive Northwest

Townsend, GA 31331

(b) (6), (b) (7)(C), (b) (7)(E)

Drive Time: - 48 minutes without traffic

9:20am EDT: Arrive Harris Neck National Wildlife Refuge

Greeted by: Jeff Fleming, USFWS Assistant Regional Director for External Affairs

Shaw Davis, USFWS Deputy Project Leader, Savannah Coastal NWR

Complex

Jay Herrington, Field Supervisor, USFWS Ecological Services Field

Office in Jacksonville, Florida

Kimberly Hayes, Harris Neck National Wildlife Refuge Manager Billy Brooks, USFWS lead biologist for the Wood stork recovery program

9:25am EDT:

Tour of Harris Neck National Wildlife Refuge

Participants:

SJ

Kimberly Hayes, Harris Neck National Wildlife Refuge Manager (will

lead tour)

Billy Brooks, USFWS lead biologist for the Wood stork recovery Shaw Davis, USFWS Deputy Project Leader, Savannah Coastal NWR

Complex (will drive van)

Jay Herrington, Field Supervisor, USFWS Ecological Services Field

Office in Jacksonville, Florida USFWS video photographer

Press:

Local AP, Savannah Morning News reporter and photographer,

ABC-TV affiliate (also pools video for AP TV)

Staff:

Jessica Kershaw, Tami Heilemann

Advance:

Erin Frautschy

Format:

Kimberly Hayes will lead a tour of the Refuge, focusing on the wood stork rookery that is the anchor of recovery efforts for the wood stork in Georgia and across its range. Tour participants will travel in a USFWS

2-passenger van.



10:25am EDT:

Tour concludes at Visitors Center

10:30am EDT:

Press Conference

Location:

Adjacent to the Visitors Center

Purpose:

To formally announce the Service's decision to reclassify the U.S. Population of wood storks Endangered Species Act (ESA) status from

endangered to threatened.

Participants:

61

Kimberly Hayes, Harris Neck National Wildlife Refuge Manager Mark Whitney, Assistant Director, Georgia Dept of Nat Resources,

Wildlife Division

Billy Brooks, USFWS Recovery Coordinator for the Wood Stork

Attendees:

60-90 invited guests

Press:

Open

Staff:

Jessica Kershaw, Tami Heilemann

Advance:

Erin Frautschy

Set-up:

Tent set up outside. Podium, wired mic and speakers. Chairs next to

podium for participants. Guests are seated in 100 folding chairs facing the speakers. Backdrop is a grove of cypress trees. Amplified sound.

Mult box.

Format:

Kimberly Hayes will give welcome and introduce SJ

 SJ will speak about the conservation success and partnerships marked by this announcement; introduce Mark Whitney, AD GA Dept of NR, Wildlife Resources

 Mark Whitney will speak briefly about state partnership with USFWS on wood stork road to recovery; introduce Billy Brooks, Recovery Coordinator for Wood Stork

- Billy Brooks will give brief remarks specific wetlands conservation to help the wood stork across Southeast US
- SJ returns to podium; opens to Q/A from podium
- Upon conclusion of Q/A, Kimberly Hayes returns to the podium to notify guests of Meet and Greet and rookery tours

11:30am EDT:

Meet and greet with Service leadership, Congressional and State Invitees

Location:

Press Conference Tent

Participants:

Press Conference Participants Press Conference Attendees

12:00pm EDT:

Meet and Greet Concludes // Return to Refuge

12:05pm EDT:

Briefing with Harris Neck Land Trust

Location:

Kimberly's Office

Format:

Jeff Fleming will brief SJ on the current status of the Harris Neck Land

12:15pm EDT:

Meeting with Harris Neck Land Trust

Location:

Conference Room

Participants:

Jeff Fleming, USFWS Assistant Regional Director for External Affairs

Harris Neck Land Trust Participants: 1. Chester Dunham, Board Chair

2. Dr. Otis Johnson

3. Wilson Moran (tentative)

4. Al Williams (confirmed)

5. Dave Kelly, Executive Director 6. Rev. Robert Thorpe, an elder

7. Mirian Sowinski, Holland & Knight, pro bono partner

Press:

Closed

Staff:

Jessica Kershaw

Set-up:

Oblong conference table with chairs set up around the outside

Format:

Informal meeting

12:40pm EDT:

Meeting concludes // Depart Harris Neck National Wildlife Refuge en route Uptown

Deli

Location:

2591 Highway 17 Ste 102

Richmond Hill, GA 31324

Drive time:

~ 34 minutes without traffic

1:15pm EDT:

Arrive Uptown Deli // Lunch

2:15pm EDT:

Depart Uptown Deli en route Savannah National Wildlife Refuge Visitors Center

Location:

694 Beech Hill Lane Hardeeville, SC 29927

31 minutes without traffic

2:50pm EDT:

Arrive Savannah National Wildlife Refuge Visitors Center

Greeted by:

Shaw Davis, USFWS Deputy Project Leader, Savannah Coastal NWR

Complex

3:00pm EDT:

Meeting with FWS and NPS Employees

Location:

Auditorium

Participants:

SJ

Jeff Fleming Shaw Davis

Attendees:

30-60 local and regional FWS and NPS employees

Press:

Closed

Staff: Advance: Jessica Kershaw, Tami Heilemann

Erin Frautschy

Set-up:

Table at the front of the room; SJ, Jeff and Shaw will sit facing the employees. Employees are seated in chairs set theatre style in front of

the table.

Format:

Jeff Fleming will welcome the group and give a brief introduction; then introduce SJ

SJ will provide brief thoughts (5 minutes) and open up the floor for discussion

Informal Q&A with attendees

4:30pm EDT:

Depart Savannah National Wildlife Refuge Visitors Center en route

Savannah/Hilton Head International Airport

Drive time:

~ 19 minutes without traffic

6:20pm EDT:

Wheels up Savannah, GA (SAV) en route Washington, DC (DCA)

Flight:

US Airways 4018

Flight time:

1 hour 47 minutes

SJ Seat:

R/A:

Staff:

Jessica Kershaw, Tami Heilemann, Erin Frautschy Barrows

Wifi:

Not Available

8:07pm EDT:

Wheels down Washington DC (DCA)