

Base Date: 1st April 2019

LPA Ref. No. C/002/01

Site Name:

Rear of Bronwydd Road South

Housing Zone Carmarthen

Major Settlement Carmarthen

Market Type Private Sector In 5 year supply since: 2011

Owner / Developer DHW Davies Property Partnership

Description of Mixture of houses and apartments.

development:

Planning Status:

Development Plan: Carmarthenshire LDP allocation: GA1/h13

Planning Consent	Application Type	Permission Date	Application No
10 dwellings - phase 2	Full	16/09/2014	W/29578
Low density executive housing	Outline	03/02/1994	D4/24244/55
Renewal of D4/24244	Outline	27/03/1997	W/00640
Residential development (renewal)	Outline	03/04/2002	TM/00851
Phase 1 - 16 new build & conv 7 apartments	Full	21/03/2011	W/22686

The Site:

An application has been submitted for 23 dwellings and 28 apartments (W/37472) which has not yet been determined on the remaining land.



					1 0100dot 00mplotiono						
	Comp prior to last Study	Comp since last Study	Units Rem @ 1/4/19	U/C	2020	2021	2022	2023	2024	Cat. 3	Cat. 4
46	23	0	23	0	10	13	0	0	0	0	0



Grid Reference 242774 221550

Site Size:

Total Area 1.90ha

Brownfield		Greenfield:					
Total area	Total %	Total Area	Total %				
0	0	1.9	100				



Base Date: 1st April 2019

219190

Site Name: Rhiw Babell

LPA Ref. No. C/002/04

Housing Zone Carmarthen

Major Settlement Carmarthen

Market Type Private Sector In 5 year supply since: 2019

Owner / Developer

Description of development:

Planning Status:

Development Plan: Carmarthenshire LDP allocation: GA1/h4

Planning Consent	Application Type Permission Date Application No
	-

The Site:

The landowner has been in touch and will be looking to start development of a few plots shortly.

Site Size:

Total Area 0.71ha

Grid Reference 241403

Categorisation: Forecast Completions

	Comp prior to last Study	Comp since last Study	Units Rem @ 1/4/19	U/C	2020	2021	2022	2023	2024	Cat. 3	Cat. 4
14	0	0	14	0	0	0	2	2	2	8	0

Brownfield	•	Greenfield:					
Total area	Total %	Total Area	Total %				
0	0	0.71	100				



Site Name: Penybont Farm, Llysonnen Road SA31 3SE

LPA Ref. No. C/002/06

Base Date: 1st April 2019

Housing Zone Carmarthen

Major Settlement Carmarthen

Market Type Private Sector In 5 year supply since:

Owner / Developer Leonard Cheshire

Description of 1 carehome, 7 disabled bungalows & 9 private houses.

development:

Planning Status:

Development Plan: Carmarthenshire LDP allocation: GA1/h18

Planning Consent	Application Type	Permission Date	Application No
1 carehome, 7 disabled bungalows & 9 pr houses	Full	26/02/2008	W/15157
Siting of 31 dwellings	Outline	27/07/1989	D4/16876/55
Siting of residential development	Outline	10/11/1992	D4/22583
Siting of residential development (renewal)	Outline	28/08/1997	W/323
Residential development	Outline	09/02/2006	W/10888

The Site:

Categorisation:

Leonard Cheshire Homes have permission for a Care Home and associated development. The carehome and disabled bungalows have been completed. The developer is considering increasing the number of units on the site.

Forecast Completions

	Comp prior to last Study	Comp since	Units Rem @ 1/4/19	U/C	2020	2021	2022	2023	2024	Cat. 3	Cat. 4
	to last olday	last Stady	© 17-7/13								
16	7	0	9	0	0	0	0	0	0	9	0
											,



Grid Reference 239095 219420

Site Size:

Total Area 1.80ha

<u>Brownfield</u>	•	<u>Greenfield:</u>					
Total area	Total %	Total Area	Total %				
0	0	1.80	100				



Base Date: 1st April 2019

Site Name: Ashgrove

LPA Ref. No. C/002/07

Housing Zone Carmarthen

Major Settlement Carmarthen

Market Type Private Sector In 5 year supply since: 2015

Owner / Developer Trinity College

Description of development:

Planning Status:

Development Plan: Carmarthenshire LDP allocation: GA1/h16

Planning Consent	Application Type Permission Date Application No
	-

The Site:

A planning application has been submitted to use the land as a temporary oversipll car park for 5 years (W/37006) - the application has not yet been determined.

Categorisation: Forecast Completions

	Comp prior to last Study	Comp since last Study	Units Rem @ 1/4/19	U/C	2020	2021	2022	2023	2024	Cat. 3	Cat. 4
20	0	0	20	0	0	0	0	0	0	20	0



Grid Reference 239095 219420

Site Size:

Total Area 0.80ha

	Brownfield		<u>Greenfield:</u>					
Total area		Total %	Total Area	Total %				
		70		70				
	0	0	0.8	100				



LPA Ref. No. C/002/18

Base Date: 1st April 2019

Site Name: Parc-y-Delyn

Housing Zone Carmarthen

Major Settlement Carmarthen

Market Type Private Sector In 5 year supply since: 2011

Owner / Developer DJF Holdings Ltd

Description of development:

Planning Status:

Development Plan: Carmarthenshire LDP allocation: GA1/h10

Planning Consent	Application Type	Permission Date	Application No
Siting of 20 dwellings	Outline	30/10/2003	TMT/04084
Residential development	Outline	24/06/2008	W/12397
Residential development	Outline	30/11/2006	W/14334
20 dwellings (Phase 1)	RM	29/03/2012	W/22060
15 dwellings (Phase 2)	RM	11/06/2012	W/24997



A pre-application has been submitted for the site

L.

Categorisation: Forecast Completions

Capacity	Comp prior to last Study	_	Units Rem @ 1/4/19	U/C	2020	2021	2022	2023	2024	Cat. 3	Cat. 4
35	0	0	35	0	0	0	0	0	0	35	0



Grid Reference 241123 220973

Site Size:

Total Area 2.20ha

	Brownfield		Greenfield:				
Total area		Total %	Total Area	Total %			
				70			
	0	0	2.30	100			



Base Date: 1st April 2019

Site Name: Former MAFF Depot

LPA Ref. No. C/002/20

Housing Zone Carmarthen

Major Settlement Carmarthen

Market Type Private Sector In 5 year supply since: 2017

Owner / Developer Mr Vaughan Davies

Description of development:

Planning Status:

Development Plan: Carmarthenshire LDP allocation: GA1/h15

Planning Consent	Application Type	Permission Date	Application No
Renewal of outline consent (W/01311)	Outline	22/01/2001	W/04074
Siting of residential development	Outline	23/01/1998	W/01311
Up to 14 dwellings - not yet determined	Outline		W/38323

The Site:



Grid Reference 243130 22

221096

Site Size:

Total Area 0.70ha

Categorisation:

•	Comp prior to last Study	Comp since last Study	Units Rem @ 1/4/19	U/C	2020	2021	2022	2023	2024	Cat. 3	Cat. 4
18	0	0	18	0	0	8	10	0	0	0	0

Brownfield		Greenfield:				
Total area Total %		Total Area	Total %			
0.7	100	0	0			



Mounthill, Llangunnor (Maes Ddraenen Wen)

LPA Ref. No. C/002/26

Base Date: 1st April 2019

Housing Zone Carmarthen

Major Settlement Carmarthen

Market Type Private Sector In 5 year supply since: 2009

Owner / Developer Redrow Homes & private

Description of Redrow development - 70 dwellings. Remaining land privately owned with permission for 9

development: dwellings.

Planning Status:

Development Plan: Carmarthenshire LDP allocation: GA1/h3

Planning Consent	Application Type	Permission Date	Application No
Residential development (Mr & Mrs Morgan)	Outline	24/05/2010	W/20013
66 plots - residential development (Redrow)	RM		W/23168
4 plots - residenital development	Full	11/11/2010	W/23170
Residenital development (Mr & Mrs Morgan)	Outline	14/03/2011	W/24268
5 dwellings	Outline	14/06/2013	W/28237
4 dwellings	Full	01/04/2014	W/29439

The Site:

Redrow have now completed their part of the site (2013), the remaining land is in private ownership. W/33984 RM for 5 dwellings approved 3/8/16.

Categorisation: Forecast Completions

•	Comp prior to last Study	Comp since last Study	Units Rem @ 1/4/19	U/C	2020	2021	2022	2023	2024	Cat. 3	Cat. 4
79	74	0	5	2	3	0	0	0	0	0	0



Grid Reference 241629 219080

Site Size:

Total Area 2.6 ha

Brownfield	• •	Greenfield:				
Total area	Total %	Total Area	Total %			
0	0	2.6	100			



Base Date: 1st April 2019

Site Name: Penymorfa LPA Ref. No. C/002/30

Housing Zone Carmarthen **Major Settlement** Carmarthen

Market Type Private Sector In 5 year supply since:

Owner / Developer

Description of development:

Planning Status:

Development Plan: Carmarthenshire LDP allocation: GA1/h1

Planning Consent	Application Type Permission Date Application No
	-
The Site:	



Grid Reference 242350

Site Size:

Total Area 7.7 ha

Categorisation:

Capaci	ty Comp prior to last Study	•	Units Rem @ 1/4/19	U/C	2020	2021	2022	2023	2024	Cat. 3	Cat. 4
180	0	0	180	0	0	0	0	0	0	180	0

Brownfield	•	Greenfield:				
Total area	Total %	Total Area	Total %			
0	0	7.7	100			



Base Date: 1st April 2019

Site Name: Former BT Exchange Building, Spilman Street

LPA Ref. No. C/002/33

Housing Zone Carmarthen

Major Settlement Carmarthen

Market Type Private Sector In 5 year supply since: 2017

Owner / Developer

Description of Flats in an existing building.

development:

Planning Status:

Development Plan: Carmarthenshire LDP allocation: GA1/h6

Planning Consent	Application Type	Permission Date	Application No
14 flats	Full	04/05/2006	W/10681
The Site:			

Grid Reference 241394 22

220070

Site Size:

Total Area 0.6 ha

Categorisation:

Capacit	y Comp prior to last Study	-	Units Rem @ 1/4/19	U/C	2020	2021	2022	2023	2024	Cat. 3	Cat. 4
14	0	0	14	14	0	0	0	0	0	0	0

Brownfield		Greenfield:				
Total area	Total %	Total Area	Total %			
			70			
0.0	400					
0.6	100					



Base Date: 1st April 2019

Site Name: 113 Priory Street, Carmarthen

LPA Ref. No. C/002/34

Housing Zone Carmarthen

Major Settlement Carmarthen

Market Type Housing Association - private In 5 year supply since: 2017

Owner / Developer Bro Myrddin

Description of development:

Planning Status:

Development Plan: Carmarthenshire LDP allocation: w/f

Planning Consent	Application Type	Permission Date	Application No
27 apartments & 10 dwellings	Full	28/02/2017	W/34929

Grid Reference 241596 22

220357

Site Size:

Total Area 0.4 ha

Categorisation:

The Site:

		Comp prior to last Study	Comp since last Study	Units Rem @ 1/4/19	U/C	2020	2021	2022	2023	2024	Cat. 3	Cat. 4
	37	0	0	37	37	0	0	0	0	0	0	0

Brownfield		Greenfield:				
Total area	Total %	Total Area	Total %			
0.4	100	0	0			



Former Health Authority Buildings, Penlan Road

LPA Ref. No. C/002/35

Base Date: 1st April 2019

Housing Zone Carmarthen

Major Settlement Carmarthen

Market Type Private Sector In 5 year supply since: 2016

Owner / Developer

Description of Conversion of existing building to 2 dwellings, 4 flats & 2 new houses

development:

Planning Status:

Development Plan: Carmarthenshire LDP allocation: GA1/h8

Planning Consent	Application Type	Permission Date	Application No
Conversion to 2 dwellings, 4 flats & 2 new houses	Full	10/12/2007	W/16843

The Site:

Planning permission is valid in perpetuity. Part of the site is listed as it has elements relating to the Carmarthen workhouse. The building had a significant fire recently, and a S215 notice has been served to tidy the site. The site is currently for sale.

Categorisation: Forecast Completions

	Comp prior to last Study	Comp since last Study	Units Rem @ 1/4/19	U/C	2020	2021	2022	2023	2024	Cat. 3	Cat. 4
8	0	0	8	0	0	0	8	0	0	0	0



Grid Reference 241117 220557

Site Size:

Total Area 0.2 ha

<u>Brownfield</u>	•	Greenfield:				
Total area	Total %	Total Area	Total %			
0.2	100					



LPA Ref. No. C/002/38

Base Date: 1st April 2019

Site Name: West Carmarthen

Housing Zone Carmarthen

Major Settlement Carmarthen

Market Type Private Sector In 5 year supply since: 2015

Owner / Developer Various including Persimmon Homes

Description of A large mixed-use scheme for which a development brief has been prepared

development:

Planning Status:

Development Plan: Carmarthenshire LDP allocation: GA1/MU1

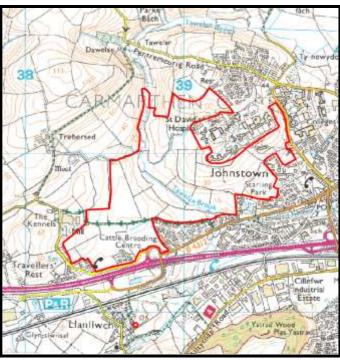
Planning Consent	Application Type P	Permission Date	Application No
Persimmon Homes (118 dwellings)	Full	03/06/2015	W/30286
Subj S106 26/2/15 Connaught Administration	Outline		W/27776
100 dwellings (Persimmon)	Full	18/11/2015	W/32287
Plot amendment - increase in 4 dwellings	on-material amendme	13/11/2015	W/32734
	VoC	29/06/2016	W/34038

The Site:

Persimmon have stated works clearing for the next phase. The link road has been completed and is operational which has opened up the site for other sites to be come forward.

Categorisation: Forecast Completions

С	•	Comp prior to last Study	Comp since last Study	Units Rem @ 1/4/19	U/C	2020	2021	2022	2023	2024	Cat. 3	Cat. 4
	1100	109	5	986	0	40	75	75	75	75	646	0



Grid Reference 240101 220553

Site Size:

Total Area ha

	Brownfield	• •	Greenfield:				
Total area		Total %	Total Area	Total %			
		70		70			
				100			



Base Date: 1st April 2019

Site Name: Springfield Road

LPA Ref. No. C/002/39

Housing Zone Carmarthen

Major Settlement Carmarthen

Market Type Private Sector In 5 year supply since: 2015

Owner / Developer Mrs Thomas & family

Description of development:

Planning Status:

Development Plan: Carmarthenshire LDP allocation: GA1/h11

Planning Consent	Application Type Permission I	Date Application No
Awaiting signing S106	Outline	W/35903

The Site:

The site is currently for sale.

Grid Reference 241483 221029

Site Size:

Total Area 1.5 ha

Categorisation:

	Comp prior to last Study	Comp since last Study	Units Rem @ 1/4/19	U/C	2020	2021	2022	2023	2024	Cat.	Cat. 4
30	0	0	30	0	0	10	10	10	0	0	0

Brownfield		Greenfield:				
Total area	Total %	Total Area	Total %			
0	0	1.5	100			
•	•					



Land south of Pant Glas, Bronwydd Road

LPA Ref. No. C/002/40

Base Date: 1st April 2019

Housing Zone Carmarthen

Major Settlement Carmarthen

Market Type Private Sector In 5 year supply since: 2015

Owner / Developer E Evans & M K Jones

Description of development:

Planning Status:

Development Plan: Carmarthenshire LDP allocation: GA1/h12

Planning Consent	Application Type	Permission Date	Application No
Upheld on appeal	Outline	27/04/2016	W/31902

The Site:

The site is currently for sale.

Grid Reference 242847 221554

Site Size:

Total Area 0.86ha

Categorisation: **Forecast Completions**

	Comp prior to last Study	Comp since last Study	Units Rem @ 1/4/19	U/C	2020	2021	2022	2023	2024	Cat. 3	Cat. 4
13	0	0	13	0	0	3	5	5	0	0	0

Brownfield Total area		Greenfield: Total Area	Total %
0	0	0.86	100



Former Coach Depot, Abergwili

LPA Ref. No. C/002/41

Base Date: 1st April 2019

Housing Zone Carmarthen

Major Settlement Carmarthen

Market Type Private Sector In 5 year supply since:

Owner / Developer Health Trust

Description of development:

Planning Status:

Development Plan: Carmarthenshire LDP allocation: GA1/h14

Planning Consent	Application Type	Permission Date	Application No
Car Park	Full	29/04/2015	W/31716

The Site:

9

The site is now being used as a car park in connection with the adjoining hospital.

Comp since Units Rem

@ 1/4/19

9

last Study

0

Grid Reference 242803 221090

Site Size:

0

Total Area 0.3 ha

Categorisation:

Capacity Comp prior

to last Study

0

Forecast Completions U/C 2023 2024 Cat. 3 Cat. 4 2020 2021 2022 0 0 0 0 0 0 9

rownfield		Greenfield:	
Total area Total %		Total Area	Total %
	70		70
0.3	100		
	otal area	otal area Total %	otal area Total % Total Area



Base Date: 1st April 2019

Site Name: Rhiw Babell Extension, Llangunnor

LPA Ref. No. C/002/42

Housing Zone Carmarthen

Major Settlement Carmarthen

Market Type Private Sector In 5 year supply since:

Owner / Developer GRD Ltd

Description of development:

Planning Status:

Development Plan: Carmarthenshire LDP allocation: GA1/h21

Planning Consent	Application Type	Permission Date	Application No
12 bungalows	Full	06/12/2018	W/37327

The Site:

Site is being cleared / prepared.

Grid Reference 241481 219154

Site Size:

Total Area 0.5 ha

Categorisation: Forecast Completions

	Comp prior to last Study	Comp since last Study	Units Rem @ 1/4/19	U/C	2020	2021	2022	2023	2024	Cat. 3	Cat. 4
12	0	0	12	0	6	6	0	0	0	0	0

Brownfield		Greenfield:			
Total area	Total %	Total Area	Total %		
0	0	0.5	100		



Adjacent Tyle Teg, Llysonnen Road, Llanllwch

LPA Ref. No. C/002/48

Base Date: 1st April 2019

Housing Zone

Carmarthen

Major Settlement

Carmarthen

Market Type

Private Sector

In 5 year supply since:

Owner / Developer Bassett and Macgregor

Description of development:

7 dwellings (5 detached & 2 affordables)

Planning Status:

Development Plan: Carmarthenshire LDP allocation: w/f

Planning Consent	Application Type	Permission Date	Application No
	Full	03/07/2018	W/36311

The Site:

New windfall site 2019

Grid Reference 238226 219284

Site Size:

Total Area

0.28ha

Categorisation:

							. 					
Cap	•	Comp prior to last Study	Comp since last Study	Units Rem @ 1/4/19	U/C	2020	2021	2022	2023	2024	Cat. 3	Cat. 4
	7	0	0	7	2	3	2	0	0	0	0	0

<u>Brownfield</u>		Greenfield:				
Total area	Total %	Total Area	Total %			



LPA Ref. No. C/002/49

Base Date: 1st April 2019

Site Name: Third Floor, 3 Red Street, Carmarthen

Housing Zone Carmarthen

Major Settlement Carmarthen

Market Type Private Sector In 5 year supply since: 2019

Owner / Developer Dapatchi Ltd

Description of Conversion of disused office space into 9 flats

development:

Planning Status:

Development Plan: Carmarthenshire LDP allocation: w/f

Planning Consent	Application Type	Permission Date	Application No
Conversion into 9 flats	Full	29/11/2018	W/37144

The Site:

Windfall site 2019.

Grid Reference 241131 220079

Site Size:

Total Area 0.06ha

Categorisation:

_							. ••p					
(Comp prior to last Study	Comp since last Study	Units Rem @ 1/4/19	U/C	2020	2021	2022	2023	2024	Cat. 3	Cat. 4
	9	0	0	9	0	0	0	9	0	0	0	0

<u> 3rownfield</u>		Greenfield:				
Total area	Total %	Total Area	Total %			



Site Name: Rear of Fox and Hounds (SA33 5ND) Maes y Llewod LPA Ref. No. C/010/02

Base Date: 1st April 2019

218167

Housing Zone Carmarthen

Major Settlement Bancyfelin

Market Type Private Sector In 5 year supply since: 2009

Owner / Developer Enzo Homes

Description of development:

Planning Status:

Development Plan: Carmarthenshire LDP allocation: SC15/h1

Outline Full	24/02/2014 12/09/2016	W/24182
Full	12/00/2016	14/24420
	12/03/2010	W/31130
Full	12/09/2016	W/31890
		_

The Site:

Site now completed.

Grid Reference 232376

Site Size:

Total Area 0.7 ha

Categorisation: **Forecast Completions**

Сар	_	Comp prior to last Study	Comp since last Study	Units Rem @ 1/4/19	U/C	2020	2021	2022	2023	2024	Cat. 3	Cat. 4
	17	0	17	0	0	0	0	0	0	0	0	0

Brownfield Total area		Greenfield: Total Area	Total %
0	0	0.7	100



Base Date: 1st April 2019

Site Name: Adj Maesygroes

LPA Ref. No. C/016/02

Housing Zone Carmarthen

Major Settlement Brechfa

Market Type Private Sector In 5 year supply since:

Owner / Developer

Description of development:

Planning Status:

Development Plan: Carmarthenshire LDP allocation: SC42/h1

Planning Consent	Application Type Permission Date Application No
	-
The Site:	



Grid Reference 252705 230377

Site Size:

Total Area 0.80ha

Categorisation:

	Comp prior to last Study	Comp since last Study	Units Rem @ 1/4/19	U/C	2020	2021	2022	2023	2024	Cat. 3	Cat. 4
20	0	0	20	0	0	0	0	0	0	20	0

Brownfield		<u>Greenfield:</u>	
Total area	Total %	Total Area	Total %
	. 0.0 /0		70
0	0	0.8	100
Ü	Ü	0.0	



Site Name: Land to rear of Swyn Aderyn (Formerly known as Land at Parc yr Ebol)

LPA Ref. No. C/019/04

Base Date: 1st April 2019

Housing Zone Carmarthen

Major Settlement Bronwydd

Market Type Private Sector In 5 year supply since: 2015

Owner / Developer Gwili Developments Itd

Description of development:

Planning Status:

Development Plan: Carmarthenshire LDP allocation: SC18/h1

Planning Consent	Application Type Permission	n Date Application No
	Outline	W/20622

The Site:

An access has been created. Outline permission has been submitted and is due to be determined shortly after issues over ownership.

Categorisation: **Forecast Completions**

			i Oiccas	Compi	,110113						
	Comp prior to last Study	Comp since last Study	Units Rem @ 1/4/19	U/C	2020	2021	2022	2023	2024	Cat. 3	Cat. 4
12	0	0	12	0	0	4	4	4	0	0	0



Grid Reference 241512 223970

Site Size:

Total Area 0.96ha

<u>Brownfield</u>		Greenfield:				
Total area	Total %	Total Area	Total %			
0	0	0.96	100			



Opp. Gorwel, etc Llwynddewi Road

LPA Ref. No. C/023/01

Base Date: 1st April 2019

Housing Zone Carmarthen

Major Settlement Capel Dewi

Market Type Private Sector In 5 year supply since:

Owner / Developer

Description of development:

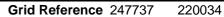
Planning Status:

Development Plan: Carmarthenshire LDP allocation: SC32/h1

Application Type	Permission Date	Application No
Full	14/01/2019	W/38104
		Application Type Permission Date Full 14/01/2019

The Site:

The plots are being sold of individually, a number of applications have come forward which are yet to be determined.



Site Size:

Total Area 0.7 ha

Categorisation: Forecast Completions

Capacity	Comp prior to last Study	<u>-</u>	Units Rem @ 1/4/19	U/C	2020	2021	2022	2023	2024	Cat. 3	Cat. 4
8	0	0	8	1	2	3	2	0	0	0	0

<u>Brownfield</u>	•	Greenfield:				
Total area	Total %	Total Area	Total %			
0	0	0.7	100			



Base Date: 1st April 2019

Site Name: Adjacent Plesant View

LPA Ref. No. C/026/01

Housing Zone Carmarthen

Major Settlement Capel Iwan

Market Type Private Sector In 5 year supply since:

Owner / Developer
Description of

development:

Planning Status:

Development Plan: Carmarthenshire LDP allocation: SC7/h1

Planning Consent	Application Type Permission Date Application No
	-
The Site:	



Grid Reference 229129 236319

Site Size:

Total Area 0.35ha

Categorisation:

	Comp prior to last Study	Comp since last Study	Units Rem @ 1/4/19	U/C	2020	2021	2022	2023	2024	Cat. 3	Cat. 4
5	0	0	5	0	0	0	0	0	0	5	0

Brownfield:		Greenfield:				
Total area	Total %	Total Area	Total %			
0	0	0.35	100			
9		0.00				



Base Date: 1st April 2019

Site Name: Maes y Bryn SA38 9LT

LPA Ref. No. C/026/03

Housing Zone Carmarthen

Major Settlement Capel Iwan

Market Type Private Sector In 5 year supply since: 2015

Owner / Developer Mr D Davies

Description of development:

Planning Status:

Development Plan: Carmarthenshire LDP allocation: SC7/h2

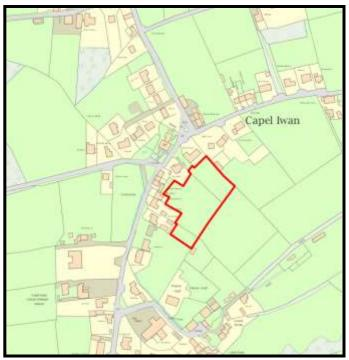
Planning Consent	Application Type Permission Date Application No
	0

The Site:

The applicant has been contacted to ascertain their intentions with the site, they have responded by saying they are currently completing a site in Newcastle Emlyn then they will start on this site.

Categorisation: Forecast Completions

	Comp prior to last Study	Comp since last Study	Units Rem @ 1/4/19	U/C	2020	2021	2022	2023	2024	Cat. 3	Cat. 4
13	0	0	13	0	0	2	4	4	3	0	0



Grid Reference 229013 236196

Site Size:

Total Area 0.7 ha

<u>Brownfield</u>	•	Greenfield:				
Total area	Total %	Total Area	Total %			
		0.7	100			



Base Date: 1st April 2019

Site Name: Carway Farm LPA Ref. No. C/029/02

Housing Zone Carmarthen

Major Settlement Carway

Market Type Private Sector In 5 year supply since:

Owner / Developer Mr JM Jones - Carway Farm

Description of development:

Planning Status:

Development Plan: Carmarthenshire LDP allocation: SC40/h1

Application Type	Permission Date	Application No
Outline	01/12/2008	W/15056
Full	06/04/2004	W/18844
Outline	21/12/2006	W/06200
Full	06/08/2007	W/14763
	Outline Full Outline	Full 06/04/2004 Outline 21/12/2006

The Site:

A recent application on the site (W/38299) has been withdrawn due to some of the landowners not wishing to build on the site.

Categorisation: Forecast Completions

					. 0.00a0	t Gompi	,,,,,,,				
	Comp prior to last Study	-	Units Rem @ 1/4/19	U/C	2020	2021	2022	2023	2024	Cat. 3	Cat. 4
8	2	0	6	0	0	0	0	0	0	6	0



Grid Reference 246565 206646

Site Size:

Total Area 2.02ha

<u>Brownfield</u>		Greenfield:				
Total area	Total %	Total Area	Total %			
0	0	2.02	100			



Base Date: 1st April 2019

Site Name:

Brynseilo

LPA Ref. No. C/029/03

Housing Zone Carmarthen

Major Settlement Carway

Market Type Housing Association - Private In 5 year supply since: 2007

Owner / Developer Carmarthenshire County Council

Description of development:

Planning Status:

Development Plan: Carmarthenshire LDP allocation: SC40/h2

Planning Consent	Application Type	Permission Date	Application No
disabled bungalow	Full	03/07/2013	W/28272
4 3 bed house (Bro Myrddin)	Full	17/07/2003	GW/04252
4 3 bed house (Bro Myrddin)	Full	14/11/2005	W/11219
	Outline	28/04/2016	W/33490

The Site:



Grid Reference 246659

206532

Site Size:

Total Area 0.3 ha

Categorisation:

	Comp prior to last Study	Comp since last Study	Units Rem @ 1/4/19	U/C	2020	2021	2022	2023	2024	Cat. 3	Cat. 4
5	3	0	2	0	0	2	0	0	0	0	0

Brownfield	• •	Greenfield:			
Total area	Total %	Total Area	Total %		
0	0	0	100		
_	_	_			



LPA Ref. No. C/029/04

Base Date: 1st April 2019

Site Name: Ffos Las SA17 4DE

Housing Zone Carmarthen

Major Settlement Carway

Market Type Private Sector In 5 year supply since: 2007

Owner / Developer Persimmon

Description of Residential development of houses and flats

development:

Planning Status:

Development Plan: Carmarthenshire LDP allocation: SC40/h3

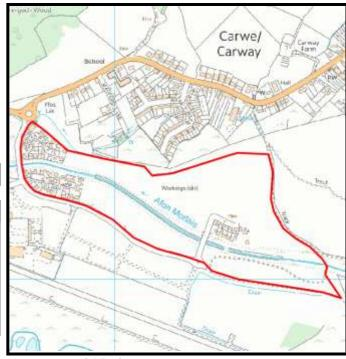
Planning Consent	Application Type	Permission Date	Application No
up to 280 dwellings	Outline	20/06/2012	W/20882
9 apartments	Full	11/02/2011	W/24221
Residential development 243 dwellings (Persimmon)	RM		W/18133
Mixed use development inc housing (Powell Dobson)	RM	21/02/2008	S/17613
Apartment building (9 dwellings*) (Charles Church)	RM	01/04/2010	W/22492
Phase 3 - 157 units	Full	17/07/2013	W/27059

The Site:

Development is well underway on the site, phase 4 I next. An application for the replan of phase 3 has been received W/30298, increase of units 110 to 128. W/30298. Phase 3 full pp granted 24/12/14 128 dwellings. Plot amendment on phase 3 - W/31597 4/3/15. Phase 4 - W/37832 - 139 dwelling RM 25/02/19.

Categorisation: Forecast Completions

	Comp prior to last Study	Comp since last Study	Units Rem @ 1/4/19	U/C	2020	2021	2022	2023	2024	Cat. 3	Cat. 4
480	247	20	213	0	29	46	46	46	46	0	0



Grid Reference 245823 205480

Site Size:

Total Area 10.1ha

Brownfield	• •	Greenfield:				
Total area	Total %	Total Area	Total %			
10.1	100	0	0			



Base Date: 1st April 2019

Site Name: Adj Cefneithin Road

LPA Ref. No. C/037/02

Housing Zone Carmarthen **Major Settlement** Cross Hands

Market Type Private Sector In 5 year supply since:

Owner / Developer

Description of development:

Planning Status:

Development Plan: Carmarthenshire LDP allocation: GA3/h44

Planning Consent	Application Type Permission Date Application No
	-
The Site:	



Grid Reference 256545

Site Size:

Total Area 2.2 ha

Categorisation:

	Comp prior to last Study	Comp since last Study	Units Rem @ 1/4/19	U/C	2020	2021	2022	2023	2024	Cat. 3	Cat. 4
25	0	0	25	0	0	0	0	0	0	25	0

Brownfield		Greenfield:			
Total area	Total %	Total Area	Total %		
4.7	32	10	68		



Land to the rear of Gwernllwyn, Cross Hands Road

LPA Ref. No. C/037/03

Base Date: 1st April 2019

Housing Zone Carmarthen

Cross Hands Major Settlement

Market Type Private Sector In 5 year supply since: 2016

Owner / Developer Mr W. James

Description of development:

Planning Status:

Development Plan: Carmarthenshire LDP allocation: GA3/h60

Planning Consent	Application Type	Permission Date	Application No
Outline - 28 houses & 6 apartments	Outline	30/11/2015	W/29164
1 bungalow (built on part of the above permission)	Full	29/02/2016	W/32823

The Site:

New LDP site.

Grid Reference 256656 213068

Site Size:

Total Area 0.8 ha

Categorisation:

Categorisation:				Forecas	t Comple	etions					
	• •	Comp since		U/C	2020	2021	2022	2023	2024	Cat. 3	Cat. 4
	to last Study	last Study	@ 1/4/19								
30	1	0	29	0	0	9	10	10	0	0	0

<u>Brownfield</u>	•	Greenfield:				
Total area	Total %	Total Area	Total %			



R/O Springfield / Caernant (Cysgod-y-Coed)

LPA Ref. No. C/041/04

Base Date: 1st April 2019

Housing Zone Carmarthen

Major Settlement Cwmann

Market Type Private Sector In 5 year supply since: 2005

Owner / Developer O'Keeffe Building

Description of development:

Planning Status:

Development Plan: Carmarthenshire LDP allocation: SC23/h1

Planning Consent	Application Type	Permission Date	Application No
16 dwellings - mixed types	Outline	31/03/2005	W/07656
6 semi-detatched affordable homes	RM	08/12/2005	W/11230
plots 7&8	RM	17/08/2006	W/13481
Plot 15	Full	26/11/2013	W/28975

The Site:

Development is way underway on the site, the affordable housing element of 6 units being completed in 2007 (which formed a seperated proforma). Other apps inc: W/14099 - RM 30/10/06 (plot 9); W/15787 - RM 20/4/07 (plot 11); W/16194 - Full 5/6/07 (plot 11).

Categorisation: Forecast Completions

	Comp prior to last Study	Comp since last Study	Units Rem @ 1/4/19	U/C	2020	2021	2022	2023	2024	Cat. 3	Cat. 4
11	9	1	1	0	1	0	0	0	0	0	0



Grid Reference 258159 247003

Site Size:

Total Area 1.05ha

Brownfield		Greenfield:			
Total area	Total %	Total Area	Total %		
			70		
0	0	1.05	100		



Base Date: 1st April 2019

Site Name: Rear of Post Office

LPA Ref. No. C/041/05

Housing Zone Carmarthen

Major Settlement Cwmann

Market Type Private Sector In 5 year supply since: 2016

Owner / Developer JH Williams

Description of development:

Planning Status:

Development Plan: Carmarthenshire LDP allocation: SC23/h5

Planning Consent	Application Type Permission	Date Application No
Awaiting signing of S106	Outline	W/32329

The Site:



Grid Reference 258787

246838

Site Size:

Total Area 0.33ha

Categorisation:

Capacit	Comp prior to last Study	_	Units Rem @ 1/4/19	U/C	2020	2021	2022	2023	2024	Cat. 3	Cat. 4
20	0	0	20	0	0	0	5	10	5	0	0

Brownfield	• •	Greenfield:				
Total area	Total %	Total Area	Total %			
0	0	0.33	100			
_	_					



Base Date: 1st April 2019

Site Name: **Heol Hathren** LPA Ref. No. C/041/06

Housing Zone Carmarthen

Major Settlement Cwmann

Market Type Private Sector In 5 year supply since:

Owner / Developer

Description of development:

Planning Status:

Development Plan: Carmarthenshire LDP allocation: SC23/h2

Planning Consent	Application Type Permission Date Application No
	-

The Site:



247265

Site Size:

Total Area 0.73ha

Categorisation:

Capacit	Comp prior to last Study	-	Units Rem @ 1/4/19	U/C	2020	2021	2022	2023	2024	Cat. 3	Cat. 4
12	0	0	12	0	0	0	0	0	0	12	0

<u>Brownfield</u>		Greenfield:				
Total area	Total %	Total Area	Total %			
	70		70			
0	0	1	100			



OS 0569,0656,1058 Ramm Inn, Cae Coedmor

LPA Ref. No. C/041/07

Base Date: 1st April 2019

Housing Zone Carmarthen

Major Settlement Cwmann

Market Type Private Sector In 5 year supply since:

Owner / Developer Legacy Homes

Description of development:

Planning Status:

Development Plan: Carmarthenshire LDP allocation: SC23/h4

Planning Consent	Application Type	Permission Date	Application No
Residential development	Outline	11/04/1995	D4/25329
Renewal of D4/25329	Outline	16/04/1998	W/1508
Renewal of W/01508	Outline	28/06/2004	W/4261
20 detatched 3 & 4 bed houses	Full	23/01/2004	TMT/04563
Amendment to condition 2 TMT/04563 (surface water)	VoC	23/06/2005	W/09302

The Site:

The majority of the site has been completed by Legacy Homes who have since gone into administation. 3 units remain on the site.

Categorisation: Forecast Completions

						t Compi	,110113				
	Comp prior to last Study	-	Units Rem @ 1/4/19	U/C	2020	2021	2022	2023	2024	Cat. 3	Cat. 4
20	17	0	3	0	0	0	0	0	0	3	0



Grid Reference 259069 246676

Site Size:

Total Area 0.90ha

	Brownfield		Greenfield:					
Total area		Total %	Total Area	Total %				
	0	0	0.90	100				



Base Date: 1st April 2019

Site Name: Adj Ffrwdwen

LPA Ref. No. C/047/01

Housing Zone Carmarthen

Market Type Private Sector

Cwmffrwd

In 5 year supply since:

Owner / Developer

Major Settlement

Description of development:

Planning Status:

Development Plan: Carmarthenshire LDP allocation: SC18/h4

Planning Consent	Application Type Permission Date Application No
	-
The Site:	

Grid Reference 242345

216925

Site Size:

Total Area 1.1 ha

Categorisation:

Forecast Completions

	Comp prior to last Study	Comp since last Study	Units Rem @ 1/4/19	U/C	2020	2021	2022	2023	2024	Cat. 3	Cat. 4
23	0	0	23	0	0	0	0	0	0	23	0

Brownfield: Greenfield: Total area Total % Total Area Total %



LPA Ref. No. C/047/05

Base Date: 1st April 2019

Housing Zone Carmarthen

Major Settlement Cwmffrwd

Market Type Private Sector In 5 year supply since: 2015

Land adj to Maes Glasnant

Owner / Developer Mr D Phillips

Description of development:

Planning Status:

Development Plan: Carmarthenshire LDP allocation: SC18/h3

Planning Consent	Application Type	Permission Date	Application No
28 dwellings inc 4 affordable	Outline	01/07/2015	W/31450
Plot 11	RM	24/03/2016	W/33413
	RM	10/08/2015	W/32283
Plot 1	RM	11/07/2016	W/33860
Plot 2	RM	15/07/2016	W/33899
Plot 6	RM	06/01/2017	W/34746

The Site:

W/34943 Plot 5 (1/3/17); W/35689 Plot13 (3/8/17);

W/35849 Plot 4 (8/9/17); W/35616 Plot 8 (28/6/17); W/35662 Plot 21 (21/7/17); W/35370 Plot 3 (27/4/17);

W/35594 Plot 7 (26/6/17); W/36369 Plot 23 (23/11/17);

W/36330 Plot 16 (23/11/17); W/36290 Plot 5 (23/11/17); W/36186 Plot 10 (18/10/17); W/35977 Plot 15 (14/9/17);

Categorisation:

Categorisation:						Forecast Completions						
	Comp prior to last Study	Comp since last Study	Units Rem @ 1/4/19	U/C	2020	2021	2022	2023	2024	Cat. 3	Cat. 4	
28	8	9	11	4	4	3	0	0	0	0	0	



Grid Reference 242408

Site Size:

Total Area 1.7 ha

Brownfield	•	Greenfield:					
Total area Total %		Total Area	Total %				
		1.7	100				



Base Date: 1st April 2019

Cynwyl Elfed

227798

LPA Ref. No. C/055/01

Site Name: Land adj Fron Heulog

Housing Zone Carmarthen

Major Settlement Cynwyl Elfed

Market Type Private Sector In 5 year supply since:

Owner / Developer

Description of development:

Planning Status:

Development Plan: Carmarthenshire LDP allocation: SC9/h1

Planning Consent	Application Type	Permission Date	Application No
Road & plot layout (4 plots)(Ms Anne Lewis)	Full	16/10/2009	W/20990
Residential Development (Mr E Evans etc)	Outline	26/02/2008	W/17114

The Site:

Access road has been completed and the plots are currently for sale

Site Size:

Total Area 0.61ha

Grid Reference 237194

Categorisation: Forecast Completions

	Comp prior to last Study	Comp since last Study	Units Rem @ 1/4/19	U/C	2020	2021	2022	2023	2024	Cat. 3	Cat. 4
8	0	0	8	0	0	0	0	0	0	8	0

Brownfield		Greenfield:					
Total area	Total %	Total Area	Total %				
0	0	0.661	100				



Base Date: 1st April 2019

Site Name: Land adjacent Lleine

LPA Ref. No. C/055/02

Housing Zone Carmarthen

Major Settlement Cynwyl Elfed

Market Type Private Sector In 5 year supply since: 2009

Owner / Developer John Thomas

Description of development:

Planning Status:

Development Plan: Carmarthenshire LDP allocation: SC9/h2

Planning Consent	Application Type	Permission Date	Application No
1 dwelling	Full	30/07/2012	W/20325
13 dwellings	Full	30/07/2012	W/20633

The Site:

The landowner has advised that work is due to start on the site Summer & Autumn 2017. Discharge of conditions: W/35909, development has commenced.



					. 0.00a0	t Gompi	,,,,,,,				
	Comp prior to last Study	Comp since last Study	Units Rem @ 1/4/19	U/C	2020	2021	2022	2023	2024	Cat. 3	Cat. 4
13	1	0	12	0	1	3	3	3	2	0	0



Grid Reference 237231 227816

Site Size:

Total Area 0.95ha

<u>Brownfield</u>	•	Greenfield:			
Total area	Total %	Total Area	Total %		
0	0	1	100		



Base Date: 1st April 2019

Site Name: Land adjacent Dolwerrd

LPA Ref. No. C/055/03

Housing Zone Carmarthen

Major Settlement Cynwyl Elfed

Market Type Private Sector In 5 year supply since:

Owner / Developer

Description of development:

Planning Status:

Development Plan: Carmarthenshire LDP allocation: SC9/h3

Planning Consent	Application Type Permission Date Application No
	-
The Site:	

Grid Reference 237339

227623

Elfed

Site Size:

Total Area 0.3 ha

Categorisation:

Capa		or Comp since dy last Study	Units Rem @ 1/4/19	U/C	2020	2021	2022	2023	2024	Cat. 3	Cat. 4
6	0	0	6	0	0	0	0	0	0	6	0

Brownfield			
Total area	Total %	Total Area	Total %
0	0	0	100



Base Date: 1st April 2019

LPA Ref. No. C/058/05

Site Name:

Opposite Cwmawr Lodge (Bron yr Ynn)

Housing Zone Carmarthen

Major Settlement Drefach

Market Type Private Sector In 5 year supply since: 2015

Owner / Developer Mr J Lewis

Description of development:

Planning Status:

Development Plan: Carmarthenshire LDP allocation: GA3/h51

Planning Consent	Application Type Permission	Date Application No
subj S106 19/6/14 30 dwellings	Outline	W/29766
22 dwellings (not yet determined)	Outline	W/34933

The Site:

Permission has been granted subject to signing S106 which is due to be signed shortly.

Grid Reference 253141 213300

Site Size:

Drefach

Total Area 1.46ha

Categorisation:

Forecast Completions Capacity Comp prior Comp since Units Rem 2023 2024 Cat. 3 Cat. 4 U/C 2020 2021 2022 to last Study last Study @ 1/4/19 30 0 0 30 0 0 10 10 10 0 0 0

<u>Brownfield</u>	•	Greenfield:			
Total area	Total %	Total Area	Total %		
0	0	1.46	100		



Add. extension to Nantydderwen

LPA Ref. No. C/058/06

Base Date: 1st April 2019

Housing Zone Carmarthen

Major Settlement Drefach

Market Type Housing Association - Private In 5 year supply since: 2012

Owner / Developer CCC

Description of development:

Planning Status:

Development Plan: Carmarthenshire LDP allocation: GA3/h53

Planning Consent	Application Type Permission Date	Application No
		-

The Site:

The site is owned by Carmarthenshire County Council and is on a list for the Council to deliver as new Council houses.

Categorisation: **Forecast Completions**

	Comp prior to last Study	-	Units Rem @ 1/4/19	U/C	2020	2021	2022	2023	2024	Cat. 3	Cat. 4
33	0	0	33	0	0	0	10	10	13	0	0



Grid Reference 252613 213309

Site Size:

Total Area 0.49ha

<u>Brownfield</u>		Greenfield:			
Total area	Total %	Total Area	Total %		
0	0	0	100		



•

LPA Ref. No. C/058/08

Base Date: 1st April 2019

Site Name: Uwch Gwendraeth

Housing Zone Carmarthen

Major Settlement Drefach

Market Type Private Sector In 5 year supply since: 2015

Owner / Developer Haywood Homes

Description of development:

Planning Status:

Development Plan: Carmarthenshire LDP allocation: w/f

Planning Consent	Application Type	Permission Date	Application No
10 dwellings	RM	20/06/2005	W/06446
Plot 17 (Mr & Mrs Evans)	Full	24/06/2008	W/18600
14 houses	Outline	18/03/2015	W/29959
7 dwellings	Full	30/06/2016	W/32960
7 dwellings	RM	25/08/2016	W/32959

The Site:

Site completed 2019.

Grid Reference 253195 213090

Site Size:

Drefach

Total Area 0.76ha

Capaci	ty Comp prior to last Study	•	Units Rem @ 1/4/19	U/C	2020	2021	2022	2023	2024	Cat. 3	Cat. 4
26	20	6	0	0	0	0	0	0	0	0	0

Brownfield:			<u>Greenfield:</u>	
	Total area	Total %	Total Area	Total %



Base Date: 1st April 2019

213532

Site Name: Land off Heol Caegwyn

LPA Ref. No. C/058/10

Housing Zone Carmarthen

Major Settlement Drefach

Market Type Private Sector In 5 year supply since: 2016

Owner / Developer HV Roberts

Description of development:

Planning Status:

Development Plan: Carmarthenshire LDP allocation: GA3/h52

Planning Consent	Application Type	Permission Date	Application No
Plot 5	Full	10/04/2018	W/36716

The Site:

New LDP site. A pre-application has been submitted on the site for 8 dwellings.

Site Size:

Total Area 0.6 ha

Grid Reference 252569

Capacity	Comp prior to last Study	-	Units Rem @ 1/4/19	U/C	2020	2021	2022	2023	2024	Cat. 3	Cat. 4
8	0	0	8	1	0	4	3	0	0	0	0

Brownfield:		Greenfield:				
Total area	Total %	Total Area	Total %			
		0.6	100			



Base Date: 1st April 2019

Site Name: R/O Parc Puw

LPA Ref. No. C/060/01

Housing Zone Carmarthen

Major Settlement Drefach Felindre

Market Type Housing Association - Private In 5 year supply since:

Owner / Developer David Jones

Description of development:

Planning Status:

Development Plan: Carmarthenshire LDP allocation: SC1/h1

Planning Consent	Application Type	Permission Date	Application No
			-

The Site:

Gwalia have built on the adjoining land, this parcel of land remains.

Categorisation: Forecast Completions

	Comp prior to last Study	Comp since last Study	Units Rem @ 1/4/19	U/C	2020	2021	2022	2023	2024	Cat. 3	Cat. 4
12	0	0	12	0	0	0	0	0	0	12	0



Grid Reference 235557 238792

Site Size:

Total Area 0.75ha

<u>Brownfield</u>	• •	Greenfield:				
Total area	Total %	Total Area	Total %			
0	0	0.75	100			



Base Date: 1st April 2019

Site Name: Land adj. Aweldeg LPA Ref. No. C/060/03

Housing Zone Carmarthen

Drefach Felindre **Major Settlement**

Market Type **Private Sector** In 5 year supply since:

Owner / Developer

Description of development:

Planning Status:

Development Plan: Carmarthenshire LDP allocation: SC1/h2

Planning Consent	Application Type Permission Date Application No
	0

The Site:

New LDP Site.



Grid Reference 235318

Site Size:

Total Area 2.8 ha

Categorisation:

						. ••p					
	• •	Comp since last Study	Units Rem @ 1/4/19	U/C	2020	2021	2022	2023	2024	Cat. 3	Cat. 4
30	0	0	30	0	0	0	0	0	0	30	0

<u>Brownfield:</u>		Greenfield:			
Total area Total %		Total Area	Total %		
		2.8	100		



LPA Ref. No. C/062/02

Base Date: 1st April 2019

Site Name: Beca Bakery

Housing Zone Carmarthen

Major Settlement Efailwen

Market Type Private Sector In 5 year supply since: 2007

Owner / Developer

Description of development:

Self-build plots

Planning Status:

Development Plan: Carmarthenshire LDP allocation: SC4/h3

Planning Consent	Application Type	Permission Date	Application No
plot 6 - 1 dwelling (mr M Fussell)	Full	07/09/2005	W/10684
1 dwelling (Mrs Jayne Williams)	Full	11/12/2007	W/16532
Outline for remaining plots	Outline	18/06/2010	W/22938
RM to W/22938 (Plot 4)	RM	23/06/2014	W/30062
RM to W/22938 (Plot 2&5)	RM	06/02/2015	W/31112

The Site:

A self-build site.

Grid Reference 213583 225396

Site Size:

Total Area 0.7 ha

(Comp prior to last Study	Comp since last Study	Units Rem @ 1/4/19	U/C	2020	2021	2022	2023	2024	Cat. 3	Cat. 4
	9	6	0	3	0	1	1	1	0	0	0	0

Brownfield		Greenfield:				
Total area	Total %	Total Area	Total %			
0.7	100	0	0			



Base Date: 1st April 2019

Site Name: Robert's Rest / Caradog Court SA17 5RR

LPA Ref. No. C/067/01

Housing Zone Carmarthen

Major Settlement Ferryside

Market Type Private Sector In 5 year supply since: 2013

Owner / Developer

Description of Self-build plots

development:

Planning Status:

Development Plan: Carmarthenshire LDP allocation: T3/2/h2

Planning Consent	Application Type	Permission Date	Application No
16 units	Outline	11/09/2013	W/24934
Plot 15	RM	13/02/2014	W/29371
Plot 16	RM	13/02/2014	W/29372
Plot 14	RM	12/02/2015	W/31360
Plot 12	RM	15/09/2015	W/32186
Plot 13	RM	07/09/2016	W/33910

The Site:

A self-build site.



Site Size:

Total Area 1.04ha

Categorisation:

Capacity Comp prior to last Study Comp since Units Rem last Study 1/4/19	U/C	2020	2021	2022	2023	2024	Cat. 3	Cat. 4
16 4 1 11	0	2	2	3	2	2	0	0

Brownfield		Greenfield:				
Total area	Total %	Total Area	Total %			
0	0	4.04	400			
U	U	1.04	100			



Iscoed Mansion (SA17 5UY) LPA Ref. No. C/067/07

Housing Zone Carmarthen

Major Settlement Ferryside

Market Type Private Sector In 5 year supply since: 2016

Owner / Developer Norman Aubrey

Description of Change of use to 6 seperate dwellings

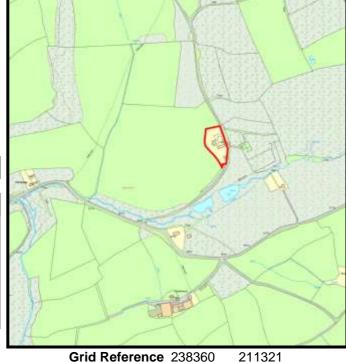
development:

Planning Status:

Development Plan: Carmarthenshire LDP allocation: w/f

Planning Consent	Application Type	Permission Date	Application No
Change of use to 6 dwellings	Full	07/05/2015	W/16234

The Site:



Base Date: 1st April 2019

Grid Reference 238360

Site Size:

Total Area 0.5 ha

Categorisation:

	Comp prior to last Study	Comp since last Study	Units Rem @ 1/4/19	U/C	2020	2021	2022	2023	2024	Cat. 3	Cat. 4
6	0	0	6	0	6	0	0	0	0	0	0

<u>Brownfield</u>	• •	Greenfield:				
Total area	Total %	Total Area	Total %			



Base Date: 1st April 2019

Site Name: Land adjacent to Eva Terrace

LPA Ref. No. C/067/08

Housing Zone Carmarthen

Major Settlement Ferryside

Market Type Private Sector In 5 year supply since: 2016

Owner / Developer Mr Mel Jones

Description of development:

Planning Status:

Development Plan: Carmarthenshire LDP allocation: w/f

Planning Consent	Application Type	Permission Date	Application No
	Outline	15/10/2015	W/32301
	RM	02/03/2016	W/33291

The Site:



Grid Reference 236659 2

210482

Site Size:

Total Area 0.2 ha

Categorisation:

Ca	•	Comp prior to last Study	Comp since last Study	Units Rem @ 1/4/19	U/C	2020	2021	2022	2023	2024	Cat. 3	Cat. 4
	8	4	2	2	0	2	0	0	0	0	0	0

<u>Brownfield</u>	•	Greenfield:			
Total area	Total %	Total Area	Total %		
100	0.2				



Site Name: Land off Cefneithin to Porthrhyd Main Road (Meadows Edge)

LPA Ref. No. C/072/01

Base Date: 1st April 2019

Housing Zone Carmarthen

Major Settlement Foelgastell

Market Type Private Sector In 5 year supply since: 2005

Owner / Developer Miss L R Phillips

Description of development:

Planning Status:

Development Plan: Carmarthenshire LDP allocation: SC34/h4

Planning Consent	Application Type	Permission Date	Application No
Residential development - site road & plot layout	Full	23/11/2000	W/3850
2 dwellings	Outline	21/03/2013	W/26626
plots 2,3&6 - residential development (ERW Devpts)	Full	10/02/2004	W/05816
Plot 5	Outline	03/06/2015	W/31726



A planning application has been submitted for the remaining plot (W/31726)

Grid Reference 0 0

Site Size:

Total Area 0.79ha

	Comp prior to last Study	Comp since last Study	Units Rem @ 1/4/19	U/C	2020	2021	2022	2023	2024	Cat. 3	Cat. 4
7	6	0	1	0	1	0	0	0	0	0	0

<u>Brownfield</u>	•	Greenfield:	
Total area	Total %	Total Area	Total %
0	0	1	100



Major Settlement

Joint Housing Land Availability Study: Site Proforma

Base Date: 1st April 2019

Site Name: Rear of Clos y Gorlan

LPA Ref. No. C/072/04

Housing Zone Carmarthen

Market Type Private Sector

Foelgastell

In 5 year supply since:

Owner / Developer Mr Huw Priday

Description of development:

Planning Status:

Development Plan: Carmarthenshire LDP allocation: SC34/h4

Planning Consent	Application Type Permission Date Application No
	-
The Site:	

Grid Reference 254442

215001

Site Size:

Total Area 0.5 ha

Categorisation:

Forecast Completions

	Comp prior to last Study	Comp since last Study	Units Rem @ 1/4/19	U/C	2020	2021	2022	2023	2024	Cat. 3	Cat. 4
14	0	0	14	0	0	0	0	0	0	14	0

Brownfield: Greenfield: Total area Total % Total Area Total %

0 0 0.5 100



Base Date: 1st April 2019

Site Name: **Cross Roads** LPA Ref. No. C/075/01

Housing Zone Carmarthen

Major Settlement Glandy Cross

Market Type Private Sector In 5 year supply since:

Owner / Developer Self build

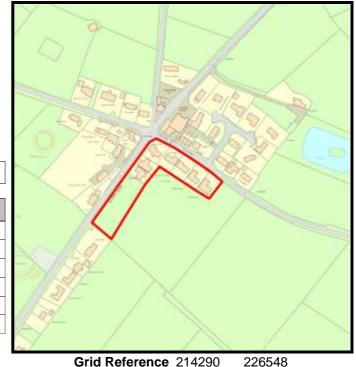
Description of development:

Planning Status:

Development Plan: Carmarthenshire LDP allocation: SC4/h2

Planning Consent	Application Type	Permission Date	Application No
Bungalow & 2 storey houses (DR Evans)	Outline	02/06/2004	W/06414
1 bungalow (Mr JA Davies)	RM	20/09/2007	W/16472
1 plot	Full	11/12/2009	W/21911

The Site:



Grid Reference 214290

Site Size:

Total Area 1 ha

Categorisation:

	Comp prior to last Study	Comp since last Study	Units Rem @ 1/4/19	U/C	2020	2021	2022	2023	2024	Cat. 3	Cat. 4
10	7	0	3	0	0	0	0	0	0	3	0

Brownfield		Greenfield:				
Total area	Total %	Total Area	Total %			
0	0	1	100			



Base Date: 1st April 2019

Site Name: Land to the rear of Maesglas LPA Ref. No. C/075/02

Housing Zone Carmarthen

Major Settlement Glandy Cross

Market Type **Private Sector** In 5 year supply since: 2019

Owner / Developer Court House Estates

Description of development:

Planning Status:

Development Plan: Carmarthenshire LDP allocation: SC4/h1

Comp since Units Rem

@ 1/4/19

10

last Study

0

Planning Consent	Application Type	Permission Date	Application No
8-10 units	Outline	21/03/2014	W/14604
9 dwellings - not yet determined	Outline		W/38320





Grid Reference 217978

Site Size:

Total Area 0.75ha

Categorisation:

10

Capacity Comp prior

to last Study

0

	i Oiecas	t Compie	FLIOIIS				
U/C	2020	2021	2022	2023	2024	Cat. 3	Cat. 4
0	0	3	4	3	0	10	0

<u>Brownfield</u>	•	Greenfield:			
Total area	Total %	Total Area	Total %		
0	0	0.75	100		



Former Wellfield Nurseries (Maes y Ffynnon) SA14 7HP

LPA Ref. No. C/077/11

Base Date: 1st April 2019

Housing Zone Carmarthen

Major Settlement Gorslas

Market Type Private Sector In 5 year supply since: 2014

Owner / Developer Pennant Homes

Description of A mixture of units, including affordable.

development:

Planning Status:

Development Plan: Carmarthenshire LDP allocation: GA3/h44

Planning Consent	Application Type	Permission Date	Application No
phase 1 & 2 (41 units)	Full	20/09/2013	W/27536
phase 3 (12 units)	Full	20/09/2013	W/27833
phase 2 (11 units)	Full	13/02/2015	W/27647

The Site:

Pennant Homes have completed their part of the site.

Grid Reference 256906 213644

Site Size:

Total Area 1.7 ha

Capacit	Comp prior to last Study	<u>-</u>	Units Rem @ 1/4/19	U/C	2020	2021	2022	2023	2024	Cat. 3	Cat. 4
53	47	6	0	0	0	0	0	0	0	0	0

BLOMULIEIQ		<u>Greenfield:</u>	
Total area	Total %	Total Area	Total %
0	0	1.7	100



Site Name: Land at Penygroes Road, Gorslas SA14 7LB

LPA Ref. No. C/077/12

Base Date: 1st April 2019

Housing Zone Carmarthen

Major Settlement Gorslas

Market Type Private Sector In 5 year supply since: 2017

Owner / Developer NBA Developments

Description of development:

Planning Status:

Development Plan: Carmarthenshire LDP allocation: w/f

Planning Consent	Application Type	Permission Date	Application No
	Outline	18/08/2016	W/33230
	RM	15/06/2018	W/36502

The Site:

A RM application has been submitted, it has not yet been determined.

Grid Reference 257383 213864

Site Size:

Gorslas

Total Area 0.26ha

	Comp prior to last Study	Comp since last Study	Units Rem @ 1/4/19	U/C	2020	2021	2022	2023	2024	Cat. 3	Cat. 4
6	0	0	6	6	0	0	0	0	0	0	0

<u>Brownfield</u>		Greenfield:					
Total area	Total %	Total Area	Total %				
		0.26	100				



Site Name: 52 Penygroes Road, Gorslas SA14 7LA LPA Ref. No. C/077/13

Base Date: 1st April 2019

Housing Zone

Carmarthen

Major Settlement

Gorslas

Market Type

Private Sector

In 5 year supply since: 2017

Owner / Developer Gavin Griffiths Property Limited

Description of

Demolition of former Teen Challenge Buildings and Construction of 9no. Dwellinghouses and

development:

Access Road

Planning Status:

Development Plan: Carmarthenshire LDP allocation: w/f

Planning Consent	Application Type	Permission Date	Application No
	Full	25/11/2016	W/33124

The Site:

New site 2017.

Grid Reference 257266 213776

Site Size:

Total Area 0.2 ha

Gorslas

Categorisation:

Capa	•	Comp prior to last Study	Comp since last Study	Units Rem @ 1/4/19	U/C	2020	2021	2022	2023	2024	Cat. 3	Cat. 4
(9	0	0	9	0	3	3	3	0	0	0	0

Brownfield	•	Greenfield:					
Total area	Total %	Total Area	Total %				
0.2	100						



LPA Ref. No. C/086/02

Base Date: 1st April 2019

Site Name: **Pludds Meadow**

Housing Zone Carmarthen

Major Settlement Laugharne

Market Type Private Sector In 5 year supply since: 2015

Owner / Developer Sancler 3

Description of development:

Planning Status:

Development Plan: Carmarthenshire LDP allocation: T3/1/h1

Planning Consent	Application Type	Permission Date	Application No
VoC to commence development within 5 years	Full	24/10/2014	W/27727
Residential development for 24 dwellings	Full	01/06/2006	W/09788
Siting of 50 dwellings	Outline	31/12/1980	D4/6848
Residential development for 24 dwellings	Full	19/02/2008	W/09788
Residential development for 40 dwellings (S106)	Full		W/22214

The Site:

Categorisation:

Applications have been received for discharge of conditions. Site is being cleared.

Forecast Completions

Cap	_	Comp prior to last Study	Comp since last Study	Units Rem @ 1/4/19	U/C	2020	2021	2022	2023	2024	Cat. 3	Cat. 4
4	Ю	0	0	40	0	5	12	12	11	5	0	0



Grid Reference 229800

Site Size:

Total Area 2.10ha

Brownfield	• •	Greenfield:			
Total area	Total %	Total Area	Total %		
			70		
0	0	2.10	100		



OS 7050 / Land adj Laugharne School

LPA Ref. No. C/086/03

Base Date: 1st April 2019

Housing Zone Carmarthen

Major Settlement Laugharne

Market Type Private Sector In 5 year supply since: 2016

Owner / Developer P & B Thomas

Description of development:

Planning Status:

Development Plan: Carmarthenshire LDP allocation: T3/1/h2

Planning Consent	Application Type	Permission Date	Application No
Housing development & extenstion to rec field	Full	03/09/2008	W/09082
42 dwellings	Outline	05/12/2018	W/35450

Grid Reference 229699

210514

Site Size:

Total Area 2.4 ha

Categorisation:

The Site:

Forecast Completions

Capaci	to last Study	•	Units Rem @ 1/4/19	U/C	2020	2021	2022	2023	2024	Cat. 3	Cat. 4
42	0	0	42	0	0	0	14	14	14	0	0

Brownfield: Greenfield:
Total area Total % Total Area Total %

0 0 2.4 100



Laugharne Pottery King Street

LPA Ref. No. C/086/04

Base Date: 1st April 2019

Housing Zone Carmarthen

Major Settlement Laugharne

Market Type Private Sector In 5 year supply since: 2011

Owner / Developer Mr M Howells

Description of development:

Planning Status:

Development Plan: Carmarthenshire LDP allocation: w/f

		Application No
Full	22/12/2010	W/20937
Full	22/12/2010	W/21747
Full	08/10/2015	W/29758
Full		W/38778
	Full	Full 22/12/2010 Full 08/10/2015

The Site:



Grid Reference 230163 210958

Site Size:

Total Area 0.11ha

Categorisation:

	Comp prior to last Study	Comp since last Study	Units Rem @ 1/4/19	U/C	2020	2021	2022	2023	2024	Cat. 3	Cat. 4
14	0	0	14	0	0	14	0	0	0	0	0

<u>Brownfield</u>	• •	Greenfield:					
Total area	Total %	Total Area	Total %				
0.11	100	0	0				



Base Date: 1st April 2019

Site Name: Adjacent Golwg y Twr

LPA Ref. No. C/087/02

Housing Zone Carmarthen

Major Settlement Llanarthne

Market Type Private Sector In 5 year supply since:

Owner / Developer

Description of development:

Planning Status:

Development Plan: Carmarthenshire LDP allocation: SC31/h3

Planning Consent	Application Type Permission Date Application No
	-

The Site:



Grid Reference 253571

220189

Site Size:

Total Area 0.64ha

Categorisation:

	Comp prior to last Study	Comp since last Study	Units Rem @ 1/4/19	U/C	2020	2021	2022	2023	2024	Cat. 3	Cat. 4
10	0	0	10	0	0	0	0	0	0	10	0

<u>Brownfield</u>	• •	Greenfield:				
Total area	Total %	Total Area	Total %			
0	0	1	100			



LPA Ref. No. C/087/04

Base Date: 1st April 2019

Site Name: Former Llanarthne Primary School SA32 8HJ

Housing Zone Carmarthen

Major Settlement Llanarthne

Market Type Private Sector In 5 year supply since: 2011

Owner / Developer Emma Ruth Developments

Description of development:

Planning Status:

Development Plan: Carmarthenshire LDP allocation: SC31/h2

Planning Consent	Application Type	Permission Date	Application No
8 dwellings	Outline	03/03/2011	W/22815
10 dwellings	Reserved Matters	16/06/2015	W/29902

The Site:

Categorisation:

Numerous applications on the site - capacity reduced to 6 with an offsite Affordable Housing contribution.



	Comp prior to last Study	Comp since last Study	Units Rem @ 1/4/19	U/C	2020	2021	2022	2023	2024	Cat. 3	Cat. 4
6	0	2	4	4	0	0	0	0	0	0	0



Grid Reference 253348 220224

Site Size:

Total Area 0.48ha

Greenfield:				
%				
, •				
)				



Land rear of Ysgol Bro Brynach

LPA Ref. No. C/088/02

Base Date: 1st April 2019

Housing Zone

Carmarthen

Major Settlement

Llanboidy

Market Type

Private Sector

In 5 year supply since:

Owner / Developer Mr P Morgan

Description of development:

Planning Status:

Development Plan: Carmarthenshire LDP allocation: SC3/h1

Planning Consent	Application Type Permission Date	Application No
		0

The Site:

New LDP site.

Grid Reference 221398 223288

Site Size:

Total Area

1.4 ha

Llanboidy

Categorisation:

Capa	city Comp prio	Comp since last Study	Units Rem @ 1/4/19	U/C	2020	2021	2022	2023	2024	Cat. 3	Cat. 4
20	0	0	20	0	0	0	0	0	0	20	0

Brownfield		Greenfield:	
Total area	Total %	Total Area	Total %
		1.4	100



Site Name: Pembertons Chocolate Farm, Bronysgawen SA34 0EX

LPA Ref. No. C/088/03

Base Date: 1st April 2019

Housing Zone Carmarthen

Major Settlement Llanboidy

Market Type Private Sector In 5 year supply since: 2015

Owner / Developer Mrs Elizabeth Jones

Description of development:

Planning Status:

Development Plan: Carmarthenshire LDP allocation: w/f

Planning Consent	Application Type	Permission Date	Application No
CoU from chocolate farm to 5 dwellings	Full	17/11/2014	W/30271

The Site:

New site 2015

Grid Reference 221389 225615

Site Size:

Total Area 0.9 ha

Categorisation:

	Comp prior to last Study	Comp since last Study	Units Rem @ 1/4/19	U/C	2020	2021	2022	2023	2024	Cat. 3	Cat. 4
5	0	0	5	0	2	3	0	0	0	0	0

<u>Brownfield</u>		Greenfield:				
Total area	Total %	Total Area	Total %			
0.9	100					



Base Date: 1st April 2019

Site Name: Opposite Village Hall

LPA Ref. No. C/089/01

Housing Zone Carmarthen

Major Settlement Llanddarog

Market Type Private Sector In 5 year supply since: 2013

Owner / Developer Llanddarog Community Council

Description of development:

Planning Status:

Development Plan: Carmarthenshire LDP allocation: SC33/h1

Planning Consent	Application Type	Permission Date	Application No
16 Dwellings	Outline	10/02/2017	W/26987

The Site:

DHW Davies Ltd are currently consulting on a PAC for 16 dwellings.

Grid Reference 250117 216631

Site Size:

Llanddarog

Total Area 0.89ha

	Comp prior to last Study	Comp since last Study	Units Rem @ 1/4/19	U/C	2020	2021	2022	2023	2024	Cat. 3	Cat. 4
16	0	0	16	0	4	6	6	0	0	0	0

Brownfield		Greentieia:				
Total area	Total %	Total Area	Total %			
0	0	1	100			



Base Date: 1st April 2019

216175

Site Name: Ext to Is-y-Llan

LPA Ref. No. C/089/02

Housing Zone Carmarthen

Major Settlement Llanddarog

Market Type Private Sector In 5 year supply since: 2017

Owner / Developer CCC

Description of development:

Planning Status:

Development Plan: Carmarthenshire LDP allocation: SC33/h2

Planning Consent	Application Type Permission Date Application No
	-

The Site:

The site is within the Council's capital receipt programme to dispose for development.

Site Size:

Total Area 0.3 ha

Grid Reference 249530

	Comp prior to last Study	Comp since last Study	Units Rem @ 1/4/19	U/C	2020	2021	2022	2023	2024	Cat. 3	Cat. 4
6	0	0	6	0	0	0	6	0	0	0	0

<u>Brownfield</u>		Greenfield:				
Total area	Total %	Total Area	Total %			
0	0	0.3	100			



Base Date: 1st April 2019

Site Name: Adj yr Hendre

LPA Ref. No. C/098/01

Housing Zone Carmarthen

Major Settlement Llanfihangel-ar-Arth

Market Type Private Sector In 5 year supply since:

Owner / Developer Mr Evans

Description of development:

Planning Status:

Development Plan: Carmarthenshire LDP allocation: SC20/h1

Planning Consent	Application Type Permission Date Application No
	-
The Site:	

Grid Reference 245672 23

Llanfihangel-ar-arth

239818

Site Size:

Total Area 0.47ha

Categorisation:

Capaci	Comp prior to last Study	-	Units Rem @ 1/4/19	U/C	2020	2021	2022	2023	2024	Cat. 3	Cat. 4
8	0	0	8	0	0	0	0	0	0	8	0

<u>Brownfield</u>		Greenfield:				
Total area	Total %	Total Area	Total %			
0	0	0.47	100			



LPA Ref. No. C/101/01

Base Date: 1st April 2019

Housing Zone Carmarthen

Major Settlement Llangain

Market Type **Private Sector** In 5 year supply since: 2015

South of Dol y Dderwen

Owner / Developer Mr Gareth Williams

Description of development:

Planning Status:

Development Plan: Carmarthenshire LDP allocation: SC18/h5

Planning Consent	Application Type Permission I	Date Application No
36 dwellings	Outline	W/38125

The Site:

Categorisation:

New LDP site. The outline application is due to be reported to committee in the next few months.

Forecast Completions

	Comp prior to last Study	Comp since last Study	Units Rem @ 1/4/19	U/C	2020	2021	2022	2023	2024	Cat. 3	Cat. 4				
25	0	0	25	0	0	5	10	10	0	0	0				



Grid Reference 238569 215865

Site Size:

Total Area 2.8 ha

Brownfield	• •	Greenfield:				
Total area	Total %	Total Area	Total %			
0	0	2.8	100			
U	U	2.0	100			



Base Date: 1st April 2019

Site Name:

Brogeler

LPA Ref. No. C/103/01

Housing Zone Carmarthen

Major Settlement Llangeler

Market Type Private Sector In 5 year supply since: 2015

Owner / Developer Mrs Lloyd

Description of development:

Planning Status:

Development Plan: Carmarthenshire LDP allocation: SC2/h1

Planning Consent	Application Type	Permission Date	Application No
6 detached dwellings	Outline	17/02/2015	W/29699
6 dwellings	RM	19/09/2016	W/32826

Cita Ci

239994

Llangeler

Site Size:

Total Area 0.3 ha

Grid Reference 237257

Categorisation:

The Site:

	Comp prior to last Study	Comp since last Study	Units Rem @ 1/4/19	U/C	2020	2021	2022	2023	2024	Cat. 3	Cat. 4
6	3	0	3	0	3	0	0	0	0	0	0

<u>Brownfield</u>		Greenfield:				
Total area	Total %	Total Area	Total %			
0	0	0	100			



Base Date: 1st April 2019

Site Name: Adj Maes y Berllan

LPA Ref. No. C/106/01

Housing Zone Carmarthen

Major Settlement Llangendeirne

Market Type Private Sector In 5 year supply since:

Owner / Developer

Description of development:

Planning Status:

Development Plan: Carmarthenshire LDP allocation: SC39/h1

Planning Consent	Application Type Permission Date Application No
	-

The Site:



Grid Reference 245668

213915

Site Size:

Total Area 0.51ha

Categorisation:

Capacit	Comp prior to last Study	-	Units Rem @ 1/4/19	U/C	2020	2021	2022	2023	2024	Cat. 3	Cat. 4
12	0	0	12	0	0	0	0	0	0	12	0

<u>Brownfield</u>		Greenfield:				
Total area	Total %	Total Area	Total %			
0	0	0.51	100			



OS 8671 Rear of Irfonan / Trem y Cwm

LPA Ref. No. C/107/01

Base Date: 1st April 2019

Housing Zone Carmarthen

Major Settlement Llangynin

Market Type Private Sector In 5 year supply since: 2003

Owner / Developer Jones & Maher

Description of development:

Planning Status:

Development Plan: Carmarthenshire LDP allocation: SC11/h1

Planning Consent	Application Type	Permission Date	Application No
Cl11b	Adopted Plan		CUDP
Residential development	Outline	29/01/2004	TMT/02165
phase 2 - 4 dwellings	Full	24/04/2008	W/16081
Phase 1, 4 dwellings & road to serve devpt	Full	05/07/2005	W/09539
Phase 3 - 4 dwellings	Full	28/07/2014	W/30272
2 Plots	Full	19/07/2017	W/34862

The Site:

Development progressing by local builder.

Grid Reference 224993 219598

Site Size:

Llangynn

Total Area 0.85ha

	Comp prior to last Study	Comp since last Study	Units Rem @ 1/4/19	U/C	2020	2021	2022	2023	2024	Cat. 3	Cat. 4
14	12	1	1	0	1	0	0	0	0	0	0

Brownfield		Greentieia:				
Total area	Total %	Total Area	Total %			
0	0	1	100			



Base Date: 1st April 2019

Site Name: Land at College Bach

LPA Ref. No. C/108/01

Llangynog

Housing Zone Carmarthen

Major Settlement Llangynog

Market Type Private Sector In 5 year supply since: 2015

Owner / Developer

Description of development:

Planning Status:

Development Plan: Carmarthenshire LDP allocation: SC15/h2

Planning Consent	Application Type Permission Date Application No
	-

The Site:

New LDP site.

Grid Reference 234027 2166597

Site Size:

Total Area 0.4 ha

	Comp prior to last Study	Comp since last Study	Units Rem @ 1/4/19	U/C	2020	2021	2022	2023	2024	Cat. 3	Cat. 4
5	0	0	5	0	0	0	0	2	3	0	0

<u>Brownfield</u>		Greenfield:			
Total area	Total %	Total Area	Total %		
0	0	0.4	100		



Coombe Cheshire Home SA33 5HP

LPA Ref. No. C/108/02

Base Date: 1st April 2019

Housing Zone Carmarthen

Major Settlement Llangynog

Market Type Private Sector In 5 year supply since: 2015

Owner / Developer Dower House Developments

Description of development:

Planning Status:

Development Plan: Carmarthenshire LDP allocation: w/f

Planning Consent	Application Type	Permission Date	Application No
3x3 bed & 2x4bed houses	Full	16/05/2014	W/24218

The Site:

Discharge of conditions - W/38326

Grid Reference 233500 214175

Site Size:

Total Area 0.2 ha

	Comp prior to last Study	Comp since last Study	Units Rem @ 1/4/19	U/C	2020	2021	2022	2023	2024	Cat. 3	Cat. 4
5	0	0	5	0	1	2	2	0	0	0	0

<u>Brownfield</u>		Greenfield:			
Total area	Total %	Total Area	Total %		
0.2	100				



Base Date: 1st April 2019

Site Name: Tanybryn

LPA Ref. No. C/109/01

Housing Zone Carmarthen

Major Settlement Llanllwni

Market Type Private Sector In 5 year supply since:

Owner / Developer TB & SE Thomas

Description of development:

Planning Status:

Development Plan: Carmarthenshire LDP allocation: SC22/h3

0

Planning Consent	Application Type	Permission Date	Application No
			-
5 building plots	Outline	19/02/2004	W/05670
5 plots	RM	15/03/2007	W/15265
Substitution of design	VoC	25/03/2011	W/24397

The Site:

10

2

Appears to be preparation work on the remaining plots, but cannot be classified as u/c.

8



0

8

0

0

0

0

0

0

TOPO TE	19544 220420

Grid Reference 248541 239130

Site Size:

Total Area 1.51ha

<u>Brownfield</u>		Greenfield:			
Total area	Total %	Total Area	Total %		
0	0	1.51	100		



LPA Ref. No. C/109/02

Base Date: 1st April 2019

Site Name: Land at Aber-Giar

Housing Zone Carmarthen

Major Settlement Llanllwni

Market Type Private Sector In 5 year supply since: 2015

Owner / Developer Woods Building Supplies

Description of development:

Planning Status:

Development Plan: Carmarthenshire LDP allocation: SC22/h1

Outline 13/02/2013	W/27548
RM 25/02/2014	W/29068
Full 30/06/2010	W/22914
	20,02,2011

The Site:

New LDP Site.

Grid Reference 250334 241040

Site Size:

Total Area 1.2 ha

Categorisation: Forecast Completions

	Comp prior to last Study	Comp since last Study	Units Rem @ 1/4/19	U/C	2020	2021	2022	2023	2024	Cat. 3	Cat. 4
10	2	0	8	0	2	2	2	2	0	0	0

<u>Brownfield</u>	• •	Greenfield:				
Total area	Total %	Total Area	Total %			
		1.2	100			



Base Date: 1st April 2019

Site Name: Land adjacent Ger y Bryn

LPA Ref. No. C/109/03

Housing Zone Carmarthen

Major Settlement Llanllwni

Market Type Private Sector In 5 year supply since:

Owner / Developer

Description of development:

Planning Status:

Development Plan: Carmarthenshire LDP allocation: SC22/h2

Planning Consent	Application Type Permission Date	Application No
		0

The Site:

New LDP Site



Grid Reference 248646

Site Size:

Total Area 0.3 ha

Categorisation:

Capacit	Comp prior to last Study	•	Units Rem @ 1/4/19	U/C	2020	2021	2022	2023	2024	Cat. 3	Cat. 4
8	0	0	8	0	0	0	0	0	0	8	0

<u>Brownfield</u>	•	Greenfield:				
Total area	Total %	Total Area	Total %			
		0.3	100			



•

Base Date: 1st April 2019

Site Name:

Llandre

LPA Ref. No. C/111/01

Housing Zone Carmarthen

Major Settlement Llanpumsaint

Market Type Private Sector In 5 year supply since: 2001

Owner / Developer Self build & Mr Martin Davies

Description of development:

Planning Status:

Development Plan: Carmarthenshire LDP allocation: SC19/h2

Planning Consent	Application Type F	Permission Date	Application No
CL18f	Adopted Plan		CUDP
Road & plot layout for 15 units	Full	06/11/2001	W/3434
plot 11	Full	21/07/2003	TMT/03826
4 plots	Full	19/10/2011	W/23691
4 plots - not yet determined	Full		W/35724



Self-build plots.

Grid Reference 241840 228959

Site Size:

Total Area 1.41ha

Categorisation:

Сар	_	Comp prior to last Study	Comp since last Study	Units Rem @ 1/4/19	U/C	2020	2021	2022	2023	2024	Cat. 3	Cat. 4
1	15	11	0	4	1	1	2	0	0	0	0	0

Brownfield:			Greenfield:				
•	Total area	Total %	Total Area	Total %			
		70					
ŀ		_					
	0	0	1.41	100			



Base Date: 1st April 2019

Site Name: Adjacent Gwyn Villa LPA Ref. No. C/111/03

Housing Zone Carmarthen

Major Settlement Llanpumsaint

Market Type **Private Sector** In 5 year supply since: 2016

Owner / Developer

Description of development:

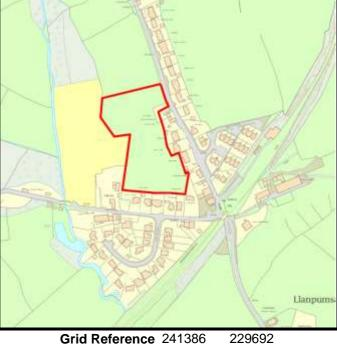
Planning Status:

Development Plan: Carmarthenshire LDP allocation: SC19/h3

Application Type Permission Date Application No
0

The Site:

New LDP Site



Grid Reference 241386

Site Size:

Total Area 1.4 ha

Categorisation:

	Comp prior to last Study	Comp since last Study	Units Rem @ 1/4/19	U/C	2020	2021	2022	2023	2024	Cat. 3	Cat. 4
20	0	0	20	0	0	0	0	5	5	10	0

<u>Brownfield</u>	•	Greenfield:					
Total area	Total %	Total Area	Total %				



Site Name: Land rear of Maesgriffith, High Street, SA33 5JW LPA Ref. No. C/116/01

Base Date: 1st April 2019

Housing Zone

Carmarthen

Major Settlement

Llansteffan

Market Type

Private Sector

In 5 year supply since: 2018

Description of

Owner / Developer Carmarthenshire County Council

development:

16 units

Planning Status:

Development Plan: Carmarthenshire LDP allocation: w/f

Planning Consent	Application Type	Permission Date	Application No
16 Units	Full	06/04/2017	W/31230

The Site:

New site 2018. Work is due to commence summer 2019.

Comp since Units Rem

@ 1/4/19

16

0

last Study

0

Grid Reference 235208 210848

Site Size:

Total Area 0.8 ha

Categorisation:

16

Capacity Comp prior

to last Study

0

Forecast Completions U/C 2023 2024 Cat. 3 Cat. 4 2020 2021 2022 8 8 0 0 0 0 0

<u>Brownfield</u>		Greenfield:				
Total area	Total %	Total Area	Total %			



Base Date: 1st April 2019

Site Name: Adj Parc y Delyn LPA Ref. No. C/118/01

Carmarthen **Housing Zone**

Major Settlement Llanybri

Market Type Private Sector In 5 year supply since: 2016

Owner / Developer Mr D Davies

Description of development:

Planning Status:

Development Plan: Carmarthenshire LDP allocation: SC16/h1

Planning Consent	Application Type Permission Date Application No
	-
The Site:	



Grid Reference 0

Site Size:

Total Area 0.56ha

Categorisation:

Capacit	y Comp prior to last Study	•	Units Rem @ 1/4/19	U/C	2020	2021	2022	2023	2024	Cat. 3	Cat. 4
10	0	0	10	0	0	0	0	0	5	5	0

<u>Brownfield:</u>			Greenfield:				
	Total area	Total %	Total Area	Total %			
		70		70			
	0	0	0.50	400			
	0	0	0.56	100			



Base Date: 1st April 2019

LPA Ref. No. C/119/01

Site Name: Troedybryn

Carmarthen **Housing Zone Major Settlement** Llanybydder

Private Sector

In 5 year supply since:

Owner / Developer Davies & Roche Ltd

Description of development:

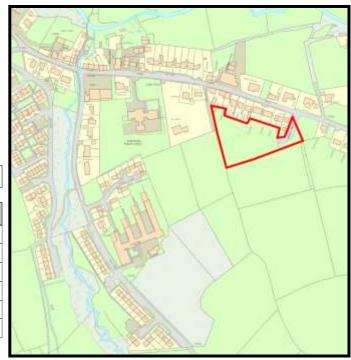
Market Type

Planning Status:

Development Plan: Carmarthenshire LDP allocation: T3/11/h5

Planning Consent	Application Type	Permission Date	Application No
			-
Construction of 2 dwellings	Full	14/04/1993	D4/23327
Siting of residential development (22 dwellings)	Outline	03/12/1991	D4/21209
Access road & plot layout of residential dev	Full	28/06/2007	W/08653

The Site:



Grid Reference 253022

243695

Site Size:

Total Area 0.80ha

Categorisation:

Capacit	Comp prior to last Study	_	Units Rem @ 1/4/19	U/C	2020	2021	2022	2023	2024	Cat. 3	Cat. 4
23	0	0	23	0	0	0	0	0	0	23	0

<u>Brownfield</u>	• •	Greenfield:			
Total area	Total %	Total Area	Total %		
0	0	1	100		



Base Date: 1st April 2019

243937

Site Name: Lakefield

LPA Ref. No. C/119/03

Housing Zone Carmarthen

Major Settlement Llanybydder

Market Type Private Sector In 5 year supply since:

Owner / Developer

Description of development:

Planning Status:

Development Plan: Carmarthenshire LDP allocation: T3/11/h3

Planning Consent	Application Type	Permission Date	Application No
Siting of residential development	Outline	12/04/2005	D4/24349
The Site:			

Grid Reference 252443

Site Size:

LLANYBYTHER /Llanybydder

Total Area 1.95ha

Categorisation:

Capac	ty Comp prior to last Study	•	Units Rem @ 1/4/19	U/C	2020	2021	2022	2023	2024	Cat. 3	Cat. 4
40	1	0	39	0	0	0	0	0	0	39	0

Brownfield	• •	Greenfield:			
Total area	Total %	Total Area	Total %		
0	0	2	100		



OS. 2210, Adjacent Y Neuadd

LPA Ref. No. C/119/05

Base Date: 1st April 2019

LLANYBYTHER

/Llanybydder

Housing Zone Carmarthen

Major Settlement Llanybydder

Market Type Private Sector In 5 year supply since: 2018

Owner / Developer A M Williams

Description of development:

Planning Status:

Development Plan: Carmarthenshire LDP allocation: T3/11/h1

Planning Consent	Application Type	Permission Date	Application No
Siting of residential development	Outline	18/04/1990	D4/19426
Construction of a bungalow & garage	Full	16/03/1987	D4/14363/46
Siting of residential development	Outline	19/02/1987	D4/14353/46

The Site:

The site is currently for sale.

Grid Reference 252095 243623

Site Size:

Total Area 0.81ha

Categorisation: Forecast Completions

Capa	Comp prior to last Study	Comp since last Study	Units Rem @ 1/4/19	U/C	2020	2021	2022	2023	2024	Cat. 3	Cat. 4
8	2	0	6	0	0	0	0	0	0	6	0

Brownfield		Greenfield:			
Total area	Total %	Total Area	Total %		
0	0	0.81	100		



Base Date: 1st April 2019

Site Name: Adjacent Y Bryn

LPA Ref. No. C/119/07

Housing Zone Carmarthen

Major Settlement Llanybydder

Market Type Private Sector In 5 year supply since:

Comp since Units Rem

@ 1/4/19

10

last Study

0

Owner / Developer
Description of

development:

Planning Status:

Development Plan: Carmarthenshire LDP allocation: T3/11/h2

Planning Consent	Application Type Permission Date Application No
	-
The Site:	

Grid Reference 252368 244083

Site Size:

Total Area 0.61ha

Categorisation:

10

Capacity Comp prior

to last Study

0

	I OICCUS	t Compr	,,,,,,,				
U/C	2020	2021	2022	2023	2024	Cat. 3	Cat.
0	0	0	0	0	0	10	0

<u>Brownfield</u>		Greenfield:			
Total area	Total %	Total Area	Total %		
0	0	0.61	100		



Drefach Road (Western)

LPA Ref. No. C/124/02

Base Date: 1st April 2019

Housing Zone

Carmarthen

Major Settlement

Meidrim

Market Type

Private Sector

In 5 year supply since: 2013

Owner / Developer Numerous

Description of development:

Planning Status:

Development Plan: Carmarthenshire LDP allocation: SC11/h2

Planning Consent	Application Type	Permission Date	Application No
Plot 10	Full	19/04/2011	W/24473
Road layout & services	Full	09/06/1992	D4/22107
Single split level bungalow	Full	11/06/2001	W/04314
6 bungalows (2 AH) & 6 houses	Outline	27/09/2007	W/13032
plot & road layout - 12 dwellings	RM	03/06/2008	W/18446
Plot 4	Outline	04/12/2018	W/37263

The Site:

Numerous applications in on the site.

Grid Reference 229709 220985

Site Size:

Total Area 1.31ha

Categorisation: **Forecast Completions**

_	9						i orecast completions					
	•	Comp prior to last Study	Comp since last Study	Units Rem @ 1/4/19	U/C	2020	2021	2022	2023	2024	Cat. 3	Cat. 4
	20	10	0	10	0	0	1	0	0	0	9	0

Brownfield		Greentiela:			
Total area	Total %	Total Area	Total %		
0	0	1.31	100		



Base Date: 1st April 2019

221019

Site Name: Land adjacent and to the rear of Lon Dewi

LPA Ref. No. C/124/03

Housing Zone Carmarthen

Major Settlement Meidrim

Market Type Private Sector In 5 year supply since: 2016

Owner / Developer Carmarthenshire County Council

Description of development:

Planning Status:

Development Plan: Carmarthenshire LDP allocation: SC11/h3

Planning Consent	Application Type Permission Date A	pplication No
		0

The Site:

New LDP Site. The site is owned by the Council which is considering it's options on the site.

Site Size:

Total Area 0.9 ha

Grid Reference 229525

Categorisation: Forecast Completions

	Comp prior to last Study	Comp since last Study	Units Rem @ 1/4/19	U/C	2020	2021	2022	2023	2024	Cat. 3	Cat. 4
10	0	0	10	0	0	0	0	2	2	6	0

<u>Brownfield</u>	•	Greenfield:				
Total area	Total %	Total Area	Total %			



•

Base Date: 1st April 2019

Site Name: Blossom Inn

LPA Ref. No. C/132/01

Housing Zone Carmarthen

Major Settlement New Inn

Market Type Private Sector In 5 year supply since: 2013

Owner / Developer Mr Robert Davies

Description of development:

Planning Status:

Development Plan: Carmarthenshire LDP allocation: SC20/h3

Planning Consent	Application Type	e Permission Date	Application No
			-
residential housing estate	Outline	13/12/2007	W/17703
Residential (indicative outline of 12 units)	Outline	07/09/2010	W/22520
Dormer bungalow	Full	02/02/2001	W/3972
4 dwellings (amendment to TMT/03969)	VoC	13/12/2007	W/17703
4 dwellings - 2 bungalows & 2 houses	Full	15/01/2004	TMT/03969

The Site:

The landowner has been contacted and has spoken to his architect about progressing with the site.



Grid Reference 247135 236767

Site Size:

Total Area 0.79ha

Categorisation:

•	Comp prior to last Study	Comp since last Study	Units Rem @ 1/4/19	U/C	2020	2021	2022	2023	2024	Cat. 3	Cat. 4
12	2	0	10	0	0	0	2	2	2	4	0

Brownfield		<u>Greenfield:</u>	
Total area	Total %	Total Area	Total %
	70		
•	_		400
0	0	1	100



Adjacent Nant-y-Gelli, Gwastod Abbott

LPA Ref. No. C/132/03

Base Date: 1st April 2019

New Inn

Housing Zone

Carmarthen

Major Settlement

New Inn

Market Type

Private Sector

In 5 year supply since: 2013

Owner / Developer Gary Davies

Description of development:

Planning Status:

Development Plan: Carmarthenshire LDP allocation: SC20/h2

Planning Consent	Application Type	e Permission Date	Application No
			-
Siting of a residential development	Outline	06/05/1998	W/1616
Renewal of W/0616	Outline	19/07/2001	W/04343
	Outline	23/04/2013	W/27681
Removal of conditions	Full	24/08/2015	W/31898
3 houses (not yet determined)	RM		W/33649

The Site:

W/33649 reduces the density on the site to 4 plots in total.

Grid Reference 247363 236718

Site Size:

Total Area 0.72ha

Categorisation:

	Comp prior to last Study	-	Units Rem @ 1/4/19	U/C	2020	2021	2022	2023	2024	Cat. 3	Cat. 4
4	1	0	3	0	1	2	0	0	0	0	0

Brownfield		Greenfield:	
Total area	Total %	Total Area	Total %
0	0	1	100



Base Date: 1st April 2019

LPA Ref. No. C/133/01

Site Name: Millbank

Housing Zone Carmarthen

Major Settlement Newcastle Emlyn

Market Type Private Sector In 5 year supply since:

Owner / Developer Mr & Mrs Davies

Description of development:

Planning Status:

Development Plan: Carmarthenshire LDP allocation: T2/4/h5

Planning Consent	Application Type Permission Date Application No
	0

The Site:

New LDP Site



Grid Reference 231962

Site Size:

Total Area 0.5 ha

Categorisation:

Capacit	Comp prior to last Study	-	Units Rem @ 1/4/19	U/C	2020	2021	2022	2023	2024	Cat. 3	Cat. 4
12	0	0	12	0	0	0	0	0	0	12	0

<u>Brownfield</u>		<u>Greenfield:</u>	
Total area	Total %	Total Area	Total %
		0.5	100



Base Date: 1st April 2019

Site Name: Penlon, PT O.S.1100

LPA Ref. No. C/133/04

Housing Zone Carmarthen

Major Settlement Newcastle Emlyn

Market Type Private Sector In 5 year supply since:

Owner / Developer

Description of development:

Planning Status:

Development Plan: Carmarthenshire LDP allocation: T2/4/h3

Planning Consent	Application Type Permission Date Application No
	-
The Site:	



Site Size:

Total Area 0.70ha

Categorisation:

Capacity	Comp prior	Comp since	Units Rem	U/C	2020	2021	2022	2023	2024	Cat. 3	Cat. 4
	to last Study	last Study	@ 1/4/19								
14	0	0	14	0	0	0	0	0	0	14	0

Brownfield: Green	<u>nfield:</u>
Total area Total % Total	Area Total %
10141 70 10141	7.1.04 1.0441.70
0 0 0.	.70 100



Site Name: Land rear of Ty Llwyd (Lon Dewi)

LPA Ref. No. C/133/05

Base Date: 1st April 2019

Housing Zone Carmarthen

Major Settlement Newcastle Emlyn

Market Type Private Sector In 5 year supply since: 2015

Owner / Developer Einon Homes

Description of development:

Planning Status:

Development Plan: Carmarthenshire LDP allocation: T2/4/h2

Application Type	Permission Date	Application No
RM	21/04/2005	TMT/02347
Full	30/08/2007	W/15305
Outline	12/11/1997	W/1176
Outline	04/01/2001	W/3940
Full	12/08/2016	W/31162
	RM Full Outline Outline	Full 30/08/2007 Outline 12/11/1997 Outline 04/01/2001

The Site:

Development is underway on the site by Eynon Homes. A further application is currently being considered to increase the capacity on the site to 20 units (W/37399).

Categorisation: Forecast Completions

	Comp prior to last Study	Comp since last Study	Units Rem @ 1/4/19	U/C	2020	2021	2022	2023	2024	Cat. 3	Cat. 4
15	6	4	5	0	3	2	0	0	0	0	0



Grid Reference 230900 240300

Site Size:

Total Area 0.49ha

	Brownfield		Greenfield:				
Total area		Total %	Total Area	Total %			
	0	0	0	100			



Base Date: 1st April 2019

241047

Site Name: Whitegates

LPA Ref. No. C/133/06

Housing Zone Carmarthen

Major Settlement Newcastle Emlyn

Market Type Private Sector In 5 year supply since: 2015

Owner / Developer Cartrefi Ffosaron

Description of development:

Planning Status:

Development Plan: Carmarthenshire LDP allocation: T2/4/h1

Planning Consent	Application Type Permission	on Date Application No
17 dwellings & access road - Not yet determined	Full	W/18258

The Site:

The applicant has submitted amended plans and the application is progressing.



Total Area 0.9 ha

Grid Reference 229877

Categorisation: Forecast Completions

	Comp prior to last Study	Comp since last Study	Units Rem @ 1/4/19	U/C	2020	2021	2022	2023	2024	Cat. 3	Cat. 4
17	0	0	17	0	0	3	7	7	0	0	0

BLOMULIEIQ		<u>Greenfield:</u>		
Total area	Total %	Total Area	Total %	
0	0	0.9	100	



Base Date: 1st April 2019

Site Name: Land to the rear of Dolcoed

LPA Ref. No. C/133/10

Housing Zone Carmarthen

Major Settlement Newcastle Emlyn

Market Type Private Sector In 5 year supply since: 2015

Owner / Developer Mr CWJ Jones

Description of development:

Planning Status:

Development Plan: Carmarthenshire LDP allocation: T2/4/h4

Planning Consent	Application Type Permission Date	Application No
		0

The Site:

New LDP Site. The landowner has been contacted about their intentions with the site and have replied saying that they have had discussions with interested parties about developing the site.

Categorisation: Forecast Completions

	Comp prior to last Study	Comp since last Study	Units Rem @ 1/4/19	U/C	2020	2021	2022	2023	2024	Cat. 3	Cat. 4
34	0	0	34	0	0	0	10	14	10	0	0



Grid Reference 231780 240531

Site Size:

Total Area 1.4 ha

	<u>Brownfield</u>		Greenfield:				
Total area		Total %	Total Area	Total %			
				70			
	0	0	1.4	100			



Base Date: 1st April 2019

Adj Tremle House Site Name:

LPA Ref. No. C/137/01

Housing Zone Carmarthen

Major Settlement Pencader

Market Type Private Sector In 5 year supply since: 2005

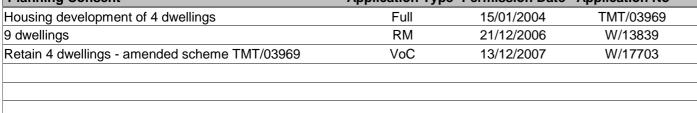
Owner / Developer Inspiration Homes

Description of development:

Planning Status:

Development Plan: Carmarthenshire LDP allocation: SC20/h6

Planning Consent	Application Type	Permission Date	Application No
Housing development of 4 dwellings	Full	15/01/2004	TMT/03969
9 dwellings	RM	21/12/2006	W/13839
Retain 4 dwellings - amended scheme TMT/03969	VoC	13/12/2007	W/17703



Grid Reference 244545 235057

Site Size:

Total Area 0.55ha

Categorisation:

The Site:

Categorisation:					Forecast Completions						
	Comp prior to last Study	Comp since last Study	Units Rem @ 1/4/19	U/C	2020	2021	2022	2023	2024	Cat. 3	Cat. 4
9	8	0	1	1	0	0	0	0	0	0	0

<u>Brownfield</u>	•	Greenfield:				
Total area	Total %	Total Area	Total %			
0	0	1	100			



Site Name: Shadrow Autopoint, (Castle Garage), Bro'r Hen Wr Ph.2

LPA Ref. No. C/137/02

Base Date: 1st April 2019

Housing Zone Carmarthen

Major Settlement Pencader

Market Type Private Sector In 5 year supply since: 2012

Owner / Developer Idris Davies Ltd

Description of development:

Planning Status:

Development Plan: Carmarthenshire LDP allocation: SC20/h4

Planning Consent	Application Type	Permission Date	Application No
	Full	19/07/2004	W/05576
7 dwellings	Outline	06/05/2011	W/20165
Renewal of D4/26134 for siting of residential devp	Outline	11/02/1999	W/02283
Siting of residential development	Outline	07/08/2002	01522 (renewal of W/22
Extend period of submiting RM (not yet determined)	VoC		W/31852

The Site:



Grid Reference 244578

236191

Site Size:

Total Area 0.21ha

Categorisation:

	Comp prior to last Study	•	Units Rem @ 1/4/19	U/C	2020	2021	2022	2023	2024	Cat. 3	Cat. 4
7	0	0	7	0	0	0	0	0	0	7	0

<u>Brownfield</u>	• •	Greenfield:				
Total area	Total %	Total Area	Total %			
0	0	0	100			



Base Date: 1st April 2019

Site Name: North of Maes Cader LPA Ref. No. C/137/07

Housing Zone Carmarthen

Major Settlement Pencader

Market Type Private Sector In 5 year supply since:

Owner / Developer

Description of development:

Planning Status:

Development Plan: Carmarthenshire LDP allocation: SC20/h5

Planning Consent	Application Type Permission Date	Application No
		0

The Site:

New LDP site



Site Size:

Total Area 1.8 ha

Categorisation:

	Comp prior to last Study	Comp since last Study	Units Rem @ 1/4/19	U/C	2020	2021	2022	2023	2024	Cat. 3	Cat. 4
37	0	0	37	0	0	0	0	0	0	37	0

<u>Brownfield</u>		Greenfield:				
Total area	Total %	Total Area	Total %			
		1.8	100			



Former 3As Caravan Centre (SA39 9ES)

LPA Ref. No. C/137/08

Base Date: 1st April 2019

Housing Zone

Carmarthen

Major Settlement

Pencader

Market Type

Private Sector

In 5 year supply since: 2016

Owner / Developer L Evans

Description of

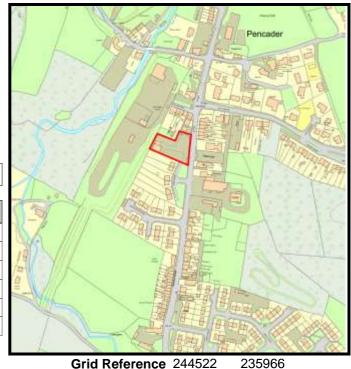
development:

Planning Status:

Development Plan: Carmarthenshire LDP allocation: w/f

Planning Consent	Application Type	Permission Date	Application No
	Full	02/12/2015	W/31159

The Site:



Grid Reference 244522

Site Size:

Total Area 0.2 ha

Categorisation:

Capacit	y Comp prior	Comp since	Units Rem	U/C	2020	2021	2022	2023	2024	Cat. 3	Cat. 4
	to last Study	last Study	@ 1/4/19								
7	0	0	7	0	3	4	0	0	0	0	0

<u>Brownfield</u>		Greenfield:				
Total area Total %		Total Area	Total %			
	70	1000.700.	70			
0.2	100					
	Total area	Total area Total %				



Pendine Hill / Ocean View

LPA Ref. No. C/139/02

Base Date: 1st April 2019

Housing Zone Carmarthen

Major Settlement Pendine

Market Type Private Sector In 5 year supply since: 2003

Owner / Developer Various: self-build

Description of development:

Planning Status:

Development Plan: Carmarthenshire LDP allocation: SC13/h2

Planning Consent	Application Type	Permission Date	Application No
Plot 8	Full	09/11/2012	W/27044
Plots 2 & 4	Outline	15/10/2010	W/23672
Construction of housing development	Full	04/08/1993	D4/22523
Site & plot layout for 11 self build dwellings	Full	02/01/2001	W/04038
Plot 1	Full	12/06/2014	W/30075
Plots 2 & 4	Outline	15/10/2010	W/23672

The Site:

Remaining plots are self build plots, prep. Numerous applications are on the site for self build. W/36988 (Plots 2& 4)



208355

Site Size:

Pendir / Pentywyn

Total Area 0.75ha

Categorisation:

•	Comp prior to last Study	Comp since last Study	Units Rem @ 1/4/19	U/C	2020	2021	2022	2023	2024	Cat. 3	Cat. 4
11	6	0	5	1	1	2	1	0	0	0	0

<u>Brownfield</u>		Greenfield:				
Total area	Total %	Total Area	Total %			
	0	4	400			
U	U	1	100			



Land at Nieuport Farm, Pendine Hill

LPA Ref. No. C/139/03

Base Date: 1st April 2019

Housing Zone

Carmarthen

Major Settlement

Pendine

Market Type

Private Sector

In 5 year supply since:

Owner / Developer Mr Tom Pearce

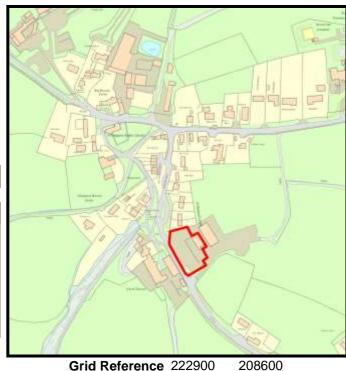
Description of development:

Planning Status:

Development Plan: Carmarthenshire LDP allocation: SC13/h1

Planning Consent	Application Type	Permission Date	Application No
	Outline	12/08/2004	W/07003
	VoC (ext of time)	22/08/2007	W/16626
5 dwellings	RM	11/01/2010	W/21251
	Outline	30/03/2009	W/20590

The Site:



Grid Reference 222900

Site Size:

Total Area 0.3 ha

Categorisation:

	Comp prior to last Study	Comp since last Study	Units Rem @ 1/4/19	U/C	2020	2021	2022	2023	2024	Cat. 3	Cat. 4
5	0	0	5	0	0	0	0	0	0	5	0

<u>Brownfield</u>	• •	Greenfield:					
Total area	Total %	Total Area	Total %				



LPA Ref. No. C/139/05

Base Date: 1st April 2019

Housing Zone Carmarthen

Major Settlement Pendine

Market Type Private Sector In 5 year supply since: 2016

Adj Wood End, Llanmiloe

Owner / Developer Sancler 3 Ltd

Description of development:

Planning Status:

Development Plan: Carmarthenshire LDP allocation: SC13/h3

Planning Consent	Application Type	Permission Date	Application No
PDB41	Adopted Plan		CUDP
residential development - 25% live work & 15% AH	Outline	03/07/2007	W/10969
residential development - 25 live work & 15 AH	Outline	27/07/2012	W/20635
28 dwellings	Outline	05/02/2016	W/32544
4 affordable dwellings plots 15-18	RM	10/10/2016	W/33934
Plot 4	RM	12/09/2018	W/37574

The Site:

Various applications have been submitted on the site including W/38489 (RM for one dwelling) NYD; W/38336 (Variation of condition to extend period of time to submit RM).

Categorisation: **Forecast Completions**

					i Oiccas	Compi	,,,,,,				
•	Comp prior to last Study	Comp since last Study	Units Rem @ 1/4/19	U/C	2020	2021	2022	2023	2024	Cat. 3	Cat. 4
28	0	0	28	0	1	9	9	9	0	0	0



Grid Reference 224633 208578

Site Size:

Total Area 2.1 ha

Brownfield	• •	Greenfield:					
Total area	Total %	Total Area	Total %				
2.1	100	0	0				



Base Date: 1st April 2019

Memorial Chapel

Site Name: Hazeldene, SA33 4NY

LPA Ref. No. C/139/06

Housing Zone Carmarthen

Major Settlement Pendine

Market Type Private Sector In 5 year supply since:

Owner / Developer P & M Evans

Description of Demolition of existing dwelling to be replaced with 9 flats (therefore a gain of units)

development:

Planning Status:

Development Plan: Carmarthenshire LDP allocation: w/f

Planning Consent	Application Type	Permission Date	Application No
	Outline	03/05/2018	W/22336

The Site:

New windfall site 2019 Study.

Grid Reference 223577 208113

Site Size:

Total Area 0.07ha

Categorisation: Forecast Completions

	Comp prior to last Study	Comp since last Study	Units Rem @ 1/4/19	U/C	2020	2021	2022	2023	2024	Cat. 3	Cat. 4
8	0	0	8	0	0	0	0	0	0	0	0

<u>Brownfield</u>	•	Greenfield:					
Total area	Total %	Total Area	Total %				



Base Date: 1st April 2019

Site Name: South of Pentre LPA Ref. No. C/140/03

Housing Zone Carmarthen

Major Settlement Peniel

Market Type Private Sector In 5 year supply since: 2015

Owner / Developer Mr Moses

Description of development:

Planning Status:

Development Plan: Carmarthenshire LDP allocation: SC18/h6

Planning Consent	Application Type Permission Date Application No
	0

The Site:

New LDP Site. The landowner has been contacted about his intentions with the site, he has replied by saying that he is progressing with plans for the site and has spoken to a Development Management Officer about an application for the site.

Categorisation:

Categori	sation:				Forecas	t Comple	etions				
	Comp prior to last Study	Comp since last Study	Units Rem @ 1/4/19	U/C	2020	2021	2022	2023	2024	Cat. 3	Cat. 4
10	0	0	10	0	0	5	5	0	0	0	0



Grid Reference 231780 240531

Site Size:

Total Area 1.15ha

<u>Brownfield</u>	:	Greenfield:					
Total area	Total %	Total Area	Total %				
		1.15	100				



LPA Ref. No. C/143/03

Base Date: 1st April 2019

Housing Zone Carmarthen

Major Settlement Pentrecwrt

Market Type Private Sector In 5 year supply since: 2015

Land adj Brynywawr

Owner / Developer Felinfoel Brewery

Description of development:

Planning Status:

Development Plan: Carmarthenshire LDP allocation: SC2/h2

Application Type Permission Date Application No
0

The Site:

New LDP Site

Grid Reference 238644 238550

Site Size:

Total Area 0.7 ha

Categorisation: **Forecast Completions**

	Comp prior to last Study	Comp since last Study	Units Rem @ 1/4/19	U/C	2020	2021	2022	2023	2024	Cat. 3	Cat. 4
14	0	0	14	0	0	0	2	4	4	4	0

Brownfield	• •	Greenfield:	
Total area	Total %	Total Area	Total %
		0.7	100



Adjacent to Crug yr Wyn

LPA Ref. No. C/153/01

Base Date: 1st April 2019

Housing Zone Carmarthen

Major Settlement Pontwelly

Market Type Private Sector In 5 year supply since:

Owner / Developer Mr Wyn Thomas & Mrs Daphne Jones

Description of development:

Planning Status:

Development Plan: Carmarthenshire LDP allocation: SC21/h2

Planning Consent	Application Type	Permission Date	Application No
	Outline	15/10/2012	W/22053
Siting of Residential development	RM	16/12/1993	D4/24199
Outline for 2 dwellings	Outline	10/01/2002	TE/00313
Bungalow	Full	10/07/2002	TE/01414

The Site:



Grid Reference 241558

Site Size:

Total Area 2.49ha

Categorisation:

		Comp since		U/C	2020	2021	2022	2023	2024	Cat. 3	Cat. 4
	to last Study	last Study	@ 1/4/19								
21	2	0	19	0	0	0	0	0	0	19	0

<u>Brownfield</u>		Greenfield:					
Total area	Total %	Total Area	Total %				
0	0	2.49	100				



Base Date: 1st April 2019

Site Name: Cilgwyn Bach LPA Ref. No. C/153/03

Housing Zone Carmarthen

Major Settlement Pontwelly

Market Type Private Sector In 5 year supply since: 2016

Owner / Developer Sancler 3

Description of development:

Planning Status:

Development Plan: Carmarthenshire LDP allocation: SC21/h1

Planning Consent	Application Type	Permission Date	Application No
14 dwellings	Outline	27/08/2015	W/30682
Plot 4 (Mr & Mrs Dickinson)	RM	15/12/2017	W/35919
Plot 14	RM	29/03/2018	W/36715
Amendment to outline - alteration to scale	Amend	08/02/2019	W/38352

The Site:

14

The applicant has bagun discharging conditions of application W/30682, (W/35831).

@ 1/4/19

14

Comp since Units Rem

last Study

0



Site Size:

0

Total Area 0.7 ha

Categorisation:

Capacity Comp prior

to last Study

0

Forecast Completions U/C 2023 2024 Cat. 3 Cat. 4 2020 2021 2022 0 4 5 4 0 0

<u>Brownfield</u>			
Total area	Total %	Total Area	Total %
0	0	1	100



LPA Ref. No. C/154/01

Base Date: 1st April 2019

Site Name: Land South of Erw'r Delyn

Housing Zone Carmarthen

Major Settlement Pontyates and Meinciau

Market Type Private Sector In 5 year supply since: 2015

Owner / Developer Mr G Walters

Description of development:

Planning Status:

Development Plan: Carmarthenshire LDP allocation: T3/5/h3

Planning Consent	Application Type	Permission Date	Application No
4 bed detached house	Full	15/10/2010	W/23510
4 bed detached house	Full	16/09/2013	W/13789

The Site:

Site capacity has been reduced due to the size of the plots that have been developed.

Categorisation: Forecast Completions

					i Oiccus	t Goillbic	,,,,,,,								
	Comp prior to last Study	Comp since last Study	Units Rem @ 1/4/19	U/C	2020	2021	2022	2023	2024	Cat. 3	Cat. 4				
5	3	0	2	0	0	1	1	0	0	0	0				



Grid Reference 246570 209627

Site Size:

Total Area 1.17ha

Brownfield	• •	Greenfield:				
Total area	Total %	Total Area	Total %			
0	0	1.17	100			



Base Date: 1st April 2019 S Parc Mansant, Pontyates LPA Ref. No. C/154/02

Housing Zone Carmarthen

Major Settlement Pontyates and Meinciau

Market Type **Private Sector** In 5 year supply since:

Owner / Developer Davies & Roche

Description of development:

Planning Status:

Development Plan: Carmarthenshire LDP allocation: T3/5/h2

Planning Consent	Application Type	Permission Date	Application No
Site A 2 new houses	Full	11/12/2003	GW/05129
Site B 3xbungalows	Full	14/11/2003	GW/05128



209974

Site Size:

Pontyates / Pont-lets

> **Total Area** 0.50ha

Categorisation:

The Site:

	•	Comp prior to last Study	Comp since last Study	Units Rem @ 1/4/19	U/C	2020	2021	2022	2023	2024	Cat. 3	Cat. 4
	12	0	0	12	0	0	0	0	0	0	12	0

<u>Brownfield</u>	•	Greenfield:					
Total area	Total %	Total Area	Total %				
0	0	1	100				
_	_						



In 5 year supply since: 2015

Land at Lime Grove SA15 5SN

LPA Ref. No. C/154/03

Base Date: 1st April 2019

Housing Zone

Carmarthen

Pontyates and Meinciau **Major Settlement**

Market Type **Private Sector**

Owner / Developer Mr Stiles

Description of development:

Planning Status:

Development Plan: Carmarthenshire LDP allocation: w/f

Planning Consent	Application Type	Permission Date	Application No
approx 20	Outline	09/12/2014	W/28553
19 dwellings - not yet determined	RM		W/36561

The Site:



Grid Reference 246501

209974

Site Size:

Total Area 0.82ha

Categorisation:

	Comp prior to last Study	Comp since last Study	Units Rem @ 1/4/19	U/C	2020	2021	2022	2023	2024	Cat. 3	Cat. 4
20	0	0	20	0	0	5	5	5	5	0	0

Brownfield	• •	Greenfield:					
Total area Total %		Total Area	Total %				
		0.82	100				



Base Date: 1st April 2019

LPA Ref. No. C/154/05

Site Name: Black Horse Inn, Meinciau

Housing Zone Carmarthen

Major Settlement Pontyates and Meinciau

Market Type Private Sector In 5 year supply since: 2003

Owner / Developer WRW Developments Ltd

Description of development:

Planning Status:

Development Plan: Carmarthenshire LDP allocation: T3/5/h1

Application Type	Permission Date	Application No
Full	29/01/2009	W/17123
Full	10/03/1983	D4/10135
Full	09/05/1989	D4/17641
Full	05/06/2003	GW/03627
	Full Full Full	Full 10/03/1983 Full 09/05/1989

The Site:

Development has commenced on the site. The applicant has recently submitted an application to discharge condition number 4 on the site relating to surface water drainage (W/35400)

Categorisation: Forecast Completions

_												
(Comp since		U/C	2020	2021	2022	2023	2024	Cat. 3	Cat. 4
		to last Study	last Study	@ 1/4/19								
	30	0	0	30	1	6	6	6	6	5	0	0



Grid Reference 246190 210546

Site Size:

Total Area 1.88ha

Brownfield	• •	<u>Greenfield:</u>					
Total area	Total %	Total Area	Total %				
0	0	1.88	100				



Base Date: 1st April 2019

Site Name: Adjacent 1 Heol Glyndwr

LPA Ref. No. C/154/06

Housing Zone Carmarthen

Major Settlement Pontyates and Meinciau

Market Type Private Sector In 5 year supply since: 2015

Owner / Developer Mr Griffiths

Description of development:

Planning Status:

Development Plan: Carmarthenshire LDP allocation: T3/5/h4

Planning Consent	Application Type Permission Date Application No
	0

The Site:

New LDP Site

Grid Reference 246554 209184

Site Size:

Total Area 0.4 ha

Categorisation: Forecast Completions

Ca		Comp prior to last Study	Comp since last Study	Units Rem @ 1/4/19	U/C	2020	2021	2022	2023	2024	Cat. 3	Cat. 4
	8	0	0	8	0	0	0	0	0	0	8	0

<u>Brownfield</u>	• •	Greenfield:					
Total area	Total %	Total Area	Total %				
		0.4	100				



Base Date: 1st April 2019

Site Name: Land at Heol Glan Gwendraeth

LPA Ref. No. C/154/07

Housing Zone Carmarthen

Major Settlement Pontyates and Meinciau

Market Type Private Sector In 5 year supply since: 2015

Owner / Developer Mr ECH Edmunds

Description of development:

Planning Status:

Development Plan: Carmarthenshire LDP allocation: T3/5/h5

Planning Consent	Application Type Permission Date Application No
	0

The Site:

New LDP Site

Grid Reference 246898 208661

Site Size:

Pont-iets

Total Area 0.5 ha

Categorisation:

	Comp prior to last Study	Comp since last Study	Units Rem @ 1/4/19	U/C	2020	2021	2022	2023	2024	Cat. 3	Cat. 4
8	0	0	8	0	0	0	4	4	0	0	0

Brownfield:			<u>Greenfield:</u>			
	Total area	Total %	Total Area	Total %		
			0.5	100		



Base Date: 1st April 2019

Site Name: Land to the rear of 9 Brynderi (SA15 5SU)

LPA Ref. No. C/154/08

Housing Zone Carmarthen

Major Settlement Pontyates and Meinciau

Market Type Private Sector In 5 year supply since: 2016

Owner / Developer Carmarthenshire County Council

Description of development:

Planning Status:

Development Plan: Carmarthenshire LDP allocation: w/f

Planning Consent	Application Type	Permission Date	Application No
7 units	Outline	09/10/2014	W/30638
7 units	RM	14/03/2018	W/36321

The Site:



Grid Reference 246717 20

209236

Site Size:

Total Area 0.3 ha

Categorisation:

C	•	Comp prior to last Study	Comp since last Study	Units Rem @ 1/4/19	U/C	2020	2021	2022	2023	2024	Cat. 3	Cat. 4
	7	0	0	7	0	2	2	3	0	0	0	0

Brownfield:			Greenfield:			
	Total area	Total %	Total Area	Total %		
ł						
			0.3	100		



Base Date: 1st April 2019 LPA Ref. No. C/157/02

Site Name: PT OS 2252, Derwendeg

Housing Zone Carmarthen

Major Settlement Porthyrhyd

Market Type Private Sector In 5 year supply since: 2013

Owner / Developer G Williams

Description of development:

Planning Status:

Development Plan: Carmarthenshire LDP allocation: SC33/h4

Planning Consent	Application Type	Permission Date	Application No
plot 6 - 1 new dwelling	Outline	20/12/2012	W/27370
Siting of Residential development	Outline	02/02/1995	D4/25250
Siting of Residential development(renewal D4/25250	Outline	30/09/1999	W/2823
plot 7 - 1 residential house	Full	11/07/2007	W/15792
plot 6 - 1 new dwelling	Outline	17/11/2009	W/21799
plot 6 - 1 dwelling	Full	10/08/2017	W/35713

The Site:

Self-build site

Grid Reference 252212 216458

Site Size:

Total Area 0.56ha

Categorisation: **Forecast Completions**

	Comp prior to last Study	Comp since last Study	Units Rem @ 1/4/19	U/C	2020	2021	2022	2023	2024	Cat. 3	Cat. 4
9	8	0	1	0	1	0	0	0	0	0	0

Brownfield	•	Greenfield:	
Total area	Total %	Total Area	Total %
0	0	0.56	100



Base Date: 1st April 2019

Site Name: Rear of Ysgoldy Bethlehem

LPA Ref. No. C/157/04

Housing Zone Carmarthen

Major Settlement Porthyrhyd

Market Type Private Sector In 5 year supply since: 2015

Owner / Developer

Description of development:

Planning Status:

Development Plan: Carmarthenshire LDP allocation: SC33/h3

Comp since Units Rem

@ 1/4/19 27

last Study

0

Planning Consent	Application Type Permission Date Application No
	0

The Site:

27

New LDP Site



Grid Reference 251956 215720

Site Size:

Cat. 3 Cat. 4

0

10

Total Area 1.6 ha

Categorisation:

Capacity Comp prior

to last Study

0

 Forecast Completions

 U/C
 2020
 2021
 2022
 2023
 2024

 0
 0
 0
 3
 7
 7

Brownfield	•	Greenfield:			
Total area	Total %	Total Area	Total %		
0	0	1.6	100		



Base Date: 1st April 2019

Site Name: Land adjacent Avola Farm

LPA Ref. No. C/159/02

Housing Zone Carmarthen

Major Settlement Red Roses

Market Type Private Sector

In 5 year supply since:

Owner / Developer

Description of development:

Planning Status:

Development Plan: Carmarthenshire LDP allocation: SC14/h1

Planning Consent	Application Type Permission Date Application No
	-
The Site:	

Grid Reference 220376 2

211763

Site Size:

Total Area 0.6 ha

Categorisation:

		1									
Capad	ity Comp prior to last Study	•	Units Rem @ 1/4/19	U/C	2020	2021	2022	2023	2024	Cat. 3	Cat. 4
10	2	0	8	0	0	0	0	0	0	8	0

Brownfield		<u>Greenfield:</u>				
Total area	Total %	Total Area	Total %			
0	0	0.6	100			



Base Date: 1st April 2019

Site Name: Opposite Bryn Bedw

LPA Ref. No. C/164/01

Housing Zone Carmarthen

Major Settlement Rhydargaeau

Market Type Private Sector In 5 year supply since: 2016

Owner / Developer

Description of development:

Planning Status:

Development Plan: Carmarthenshire LDP allocation: SC19/h4

Planning Consent	Application Type Permi	ission Date	Application No
			-

The Site:

The owner has been contacting to ascertain their intentions with the site, they will be looking to submit a preapplication on the site soon.

Categorisation: Forecast Completions

Capacity	Comp prior to last Study	•	Units Rem @ 1/4/19	U/C	2020	2021	2022	2023	2024	Cat. 3	Cat. 4
13	2	0	11	0	0	0	3	4	4	0	0



Grid Reference 243697 227029

Site Size:

Total Area 0.75ha

	Brownfield	•	Greenfield:				
Total area		Total %	Total Area	Total %			
	0	0	1	100			



Base Date: 1st April 2019

Site Name: Extension to Cefn Farm

LPA Ref. No. C/164/06

Housing Zone Carmarthen

Major Settlement Rhydargaeau

Market Type Private Sector In 5 year supply since: 2015

Owner / Developer Moelfre Developments

Description of development:

Planning Status:

Development Plan: Carmarthenshire LDP allocation: SC19/h5 (reduced area)

Planning Consent	Application Type	Permission Date	Application No
	Outline	15/09/2016	W/19939
On part of the site - 9 plots	RM	13/12/2016	W/34499
7 dwellings	Full	30/07/2018	W/37215

The Site:

Categorisation:

Site has been extended to incorporate the site as allocated in the UDP (which has since been removed from limits) but now has planning permission, ref: W/34499 granted 13/12/16.



	Comp prior to last Study	Comp since last Study	Units Rem @ 1/4/19	U/C	2020	2021	2022	2023	2024	Cat. 3	Cat. 4
24	5	4	15	3	5	7	0	0	0	0	0



Grid Reference 244145 227151

Site Size:

Total Area 2.64ha

Brownfield:		Greenfield:			
Total area	Total %	Total Area	Total %		
0	0	2.64	100		



Ger Tyddyn-y-Celyn, Hafod Hedd

LPA Ref. No. C/167/03

Base Date: 1st April 2019

Housing Zone Carmarthen

Major Settlement Saron

Market Type Private Sector In 5 year supply since: 2003

Owner / Developer Brian Jones & Frank Dacri

Description of development:

Planning Status:

Development Plan: Carmarthenshire LDP allocation: SC2/h3

Planning Consent	Application Type	Permission Date	Application No
CL2c	Adopted Plan		CUDP
3 dwellings	Full	12/09/2002	TMT/01971
House (plot 9)	Full	07/09/2004	W/07594
Dormer bungalow (plot 12)	Full	21/12/2007	W/17654
	Full	24/02/2010	W/22308
6 dwellings	Outline	04/10/2017	W/31110

The Site:

Various applications: D4/14949; D4/18369; D4/330; W/17654; W/07594; TMT/04718, W/34566 (Plot 4); W/34744 (Plot 6); W/37262 (Plot F)

Categorisation: Forecast Completions

	Comp prior to last Study	Comp since last Study	Units Rem @ 1/4/19	U/C	2020	2021	2022	2023	2024	Cat. 3	Cat. 4
12	7	0	5	1	1	2	1	0	0	0	0



Grid Reference 237573 237968

Site Size:

Total Area 0.80ha

Brownfield		Greenfield:	
Total area	Total %	Total Area	Total %
	70		70
0	0	0.80	100



LPA Ref. No. C/167/05

Base Date: 1st April 2019

Housing Zone

Carmarthen

Major Settlement

Saron

Market Type

Private Sector

In 5 year supply since: 2016

Land adjacent Arwynfa

Owner / Developer O. Lewes, A Davies & E Gale

Description of development:

Planning Status:

Development Plan: Carmarthenshire LDP allocation: SC2/h4

Planning Consent	Application Type Permission Date Application No
	0

The Site:

The owner has been contacting to ascertain their intentions with the site, they are currently completing another development then the intention is to start on this site.

Categorisation:

<u> </u>	Catogorication.				Forecast Completions						
	Comp prior to last Study	Comp since last Study	Units Rem @ 1/4/19	U/C	2020	2021	2022	2023	2024	Cat. 3	Cat. 4
35	0	0	35	0	0	0	5	5	5	20	0

Forecast Completions



Grid Reference 237668

Site Size:

Total Area 2.5 ha

<u>Brownfield</u>	•	Greenfield:			
Total area	Total %	Total Area	Total %		
		2.5	100		



Base Date: 1st April 2019

Site Name: Adjacent Britannia Terrace

LPA Ref. No. C/170/07

Housing Zone Carmarthen

St Clears/Pwll Trap **Major Settlement**

Market Type Private Sector In 5 year supply since:

Owner / Developer Mr & Mrs Dyer

Description of development:

Planning Status:

Development Plan: Carmarthenshire LDP allocation: T2/5/h4

Planning Consent	Application Type	Permission Date	Application No
Residential development inc affordable units	Outline	15/11/2010	W/21675
extension of time	VoC	18/12/2014	W/31167





Grid Reference 227461

Site Size:

Total Area 2.64ha

Categorisation:

	Comp prior to last Study	Comp since last Study	Units Rem @ 1/4/19	U/C	2020	2021	2022	2023	2024	Cat. 3	Cat. 4
50	0	0	50	0	0	0	0	0	0	50	0

Brownfield	• •	Greenfield:			
Total area	Total %	Total Area	Total %		
0	0	2.64	100		



Base Date: 1st April 2019

Site Name: Adjacent Brynheulog

LPA Ref. No. C/170/08

Housing Zone Carmarthen

Major Settlement St Clears/Pwll Trap

Market Type Private Sector In 5 year supply since: 2015

Owner / Developer Mrs R Evans / Narbeth Securities Ltd / Landpoint

Description of development:

Planning Status:

Development Plan: Carmarthenshire LDP allocation: T2/5/h5

Planning Consent	Application Type	Permission Date	Application No
Extend period to submit RM by 2 years	VoC		W/38462
5 dwellings	Outline	10/02/2012	W/21657
Extend period to submit RM by 3 years	VoC	18/09/2014	W/30595
, , ,			

The Site:

2 pre-appliction submission have been received for the site, one to construct 77 dwelling on the site.



Grid Reference 227689 21

216002

Site Size:

Total Area 2.71ha

Categorisation:

Capaci	cy Comp prior to last Study	-	Units Rem @ 1/4/19	U/C	2020	2021	2022	2023	2024	Cat. 3	Cat. 4
40	0	0	40	0	0	0	15	15	10	0	0

Brownfield		Greenfield:			
Total area	Total %	Total Area	Total %		
0	0	2.71	100		



Base Date: 1st April 2019

Site Name: Adjacent to Gardde Fields LPA Ref. No. C/170/11

Housing Zone

Carmarthen

Major Settlement

St Clears/Pwll Trap

Market Type

Private Sector

In 5 year supply since:

Owner / Developer

Description of development:

Planning Status:

Development Plan: Carmarthenshire LDP allocation: T2/5/h6

Planning Consent	Application Type	e Permission Date	Application No
			-
1 plot	Full	30/04/2008	W/18562
1 plot	Full	27/09/2007	W/16950

The Site:



Grid Reference 227979

216060

Site Size:

Total Area 1.05ha

Categorisation:

(Comp prior to last Study	Comp since last Study	Units Rem @ 1/4/19	U/C	2020	2021	2022	2023	2024	Cat. 3	Cat. 4
	8	1	0	7	0	0	0	0	0	0	7	0

Brownfield		Greenfield:				
Total area	Total %	Total Area	Total %			
0	0	1.05	100			



Mermaid Buildings, Pentre Road SA33 4AA

Base Date: 1st April 2019

Housing Zone Carmarthen

Major Settlement St Clears/Pwll Trap

Market Type **Private Sector** In 5 year supply since: 2017

Owner / Developer PPN Properties

Description of Conversion of Upper Floos of existing buildings and rear outbuilding to 6 apartments.

development:

Planning Status:

Development Plan: Carmarthenshire LDP allocation: w/f

Planning Consent	Application Type	Permission Date	Application No
Conversion to 6 apartments	Full	24/06/2016	W/33877

The Site:



LPA Ref. No. C/170/16

Grid Reference 228223 216405

Site Size:

Total Area 0.1 ha

Categorisation:

					_ · · · · · · · · · · · · · · · · · · ·						
	Comp prior to last Study	Comp since last Study	Units Rem @ 1/4/19	U/C	2020	2021	2022	2023	2024	Cat. 3	Cat. 4
6	0	0	6	0	6	0	0	0	0	0	0

Brownfield		Greenfield:			
Total area	Total %	Total Area	Total %		
0.1	100	0	0		



Base Date: 1st April 2019

Site Name: Parc Owen, Station Road

LPA Ref. No. C/170/17

Housing Zone Carmarthen

Major Settlement St Clears

Market Type Private Sector In 5 year supply since: 2018

Owner / Developer OJ Williams

Description of Demolition of industirial buildings and residential redevelopment

Comp since Units Rem

@ 1/4/19

45

last Study

0

development:

Planning Status:

Development Plan: Carmarthenshire LDP allocation: T2/5/MU1

Planning Consent	Application Type	Permission Date	Application No
45 dwellings	Outline	06/04/2017	W/34218
The Site:			



Site Size:

Total Area 2.7 ha

Categorisation:

45

Capacity Comp prior

to last Study

0

	Forecast Completions								
U/C	2020	2021	2022	2023	2024	Cat. 3	Cat. 4		
0	0	0	15	15	15	0	0		

Brownfield		Greenfield:			
Total area	Total %	Total Area	Total %		
	100				



Base Date: 1st April 2019

Site Name: Adj Towerhill SA33 6RU

LPA Ref. No. C/176/01

Housing Zone Carmarthen

Major Settlement Trelech

Market Type Private Sector In 5 year supply since: 2005

Owner / Developer Mr P Rees

Description of development:

Planning Status:

Development Plan: Carmarthenshire LDP allocation: SC8/h2

Planning Consent	Application Type	Permission Date	Application No
plot2 (4 bed dwellings)	Full	12/08/2004	W/06744
The Site:			

Grid Reference 228319 230472

Trelech

Site Size:

Total Area 0.6 ha

Categorisation:

•	Comp prior to last Study	Comp since last Study	Units Rem @ 1/4/19	U/C	2020	2021	2022	2023	2024	Cat. 3	Cat. 4
7	4	0	3	0	0	1	1	1	0	0	0

Brownfield		Greenfield:			
Total area	Total %	Total Area	Total %		
0	0	1	100		



Base Date: 1st April 2019

Site Name: Adj Picton House SA33 6QS

LPA Ref. No. C/176/02

Housing Zone Carmarthen

Major Settlement Trelech

Market Type Private Sector In 5 year supply since: 2005

Owner / Developer Trendbrick Ltd

Description of development:

Planning Status:

Development Plan: Carmarthenshire LDP allocation: SC8/h1

Planning Consent	Application Type	Permission Date	Application No
8 dwellings	Full	02/04/2014	W/25947
6 plots for new bungalows	Outline	07/10/2004	W/06540
6 dwellings & access road	Full	04/07/2006	W/12332
Plot 7	Full	12/10/2011	W/25173



Access road has been completed. An update to the sewerage treatment works is due this year.

Grid Reference 228241 230280

Site Size:

Total Area 1.06ha

Categorisation: Forecast Completions

•	Comp prior to last Study	Comp since last Study	Units Rem @ 1/4/19	U/C	2020	2021	2022	2023	2024	Cat. 3	Cat. 4
12	4	0	8	0	2	3	3	0	0	0	0

	Brownfield		Greenfield:			
Total area		Total %	Total Area	Total %		
	0	0	1	100		



Base Date: 1st April 2019

Site Name: Waungilwen Road

LPA Ref. No. C/181/01

Housing Zone Carmarthen

Major Settlement Waungilwen

Market Type Private Sector In 5 year supply since: 2016

Owner / Developer John Francis

Description of development:

Planning Status:

Development Plan: Carmarthenshire LDP allocation: SC1/h3

Planning Consent	Application Type	Permission Date	Application No
Plot 1	Outline	11/11/2016	W/32248
The Site:			

Grid Reference 235109 238796

Site Size:

Total Area 0.40ha

Categorisation:

Capacity Comp prior to last Study Comp since Units Rem U/C 2020	2021 2	2022 2023	2024	Cat. 3	Cat. 4
8 2 0 6 0 1	1	1 1	1	1	0

Brownfield		Greenfield:	-
Total area	Total %	Total Area	Total %
0	0	0	100



Base Date: 1st April 2019

Site Name: Arwel

LPA Ref. No. C/181/02

Housing Zone Carmarthen

Major Settlement Waungilwen

Market Type Private Sector In 5 year supply since: 2015

Owner / Developer

Description of development:

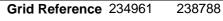
Planning Status:

Development Plan: Carmarthenshire LDP allocation: SC1/h5

Planning Consent	Application Type	Permission Date	Application No
	Outline	20/11/2013	W/18601
	Outline	21/11/2013	W/19978
Not yet determined	RM		W/34664

The Site:

4 plots built prior to 2005 (self-build plots). Outline planning permission exists for the remaining site.



Site Size:

Total Area 1.70ha

Categorisation:

- Catogon	outioii.				rorecas	r combi	2 110115				
	Comp prior to last Study	Comp since last Study	Units Rem @ 1/4/19	U/C	2020	2021	2022	2023	2024	Cat. 3	Cat. 4
14	4	0	10	0	0	0	5	5	0	0	0

Brownfield:			Greenfield:	
	Total area	Total %	Total Area	Total %
	0	0	2	100



LPA Ref. No. C/181/06

Base Date: 1st April 2019

Housing Zone Carmarthen

Major Settlement Waungilwen

Market Type Private Sector In 5 year supply since:

Owner / Developer

Description of development:

Planning Status:

Development Plan: Carmarthenshire LDP allocation: SC1/h4

Planning Consent	Application Type	Permission Date	Application No
	Outline	12/11/2013	W/19978
Detatched dwelling resubmission of W/22387	Full	23/07/2010	W/23069
	Outline	12/11/2013	W/18601
Not yet determined	RM		W/34670

Opposite Springfield

The Site:



Grid Reference 235032

Site Size:

Total Area 0.7 ha

Categorisation:

	Comp prior to last Study	Comp since last Study	Units Rem @ 1/4/19	U/C	2020	2021	2022	2023	2024	Cat. 3	Cat. 4
6	0	0	6	0	0	0	0	3	3	0	0

<u>Brownfield</u>		<u>Greenfield:</u>	
Total area	Total %	Total Area	Total %
0	0	0.7	100



Base Date: 1st April 2019

LPA Ref. No. C/184/02

Site Name: Adj Lon Hywel

Housing Zone Carmarthen

Major Settlement Whitland

Market Type Private Sector In 5 year supply since: 2015

Owner / Developer Mr & Mrs Roberts

Description of development:

Planning Status:

Development Plan: Carmarthenshire LDP allocation: T2/6/h1

		Application No	
		-	
Outline	25/07/2011	W/16385	
VoC	22/08/2014	W/30421	

The Site:

The landowner has been contacted to ascertain their intentions with the site, the site has been actively marketed for sale for several years with some, but not firm interest. The site remains for sale at present.

Categorisation: **Forecast Completions**

					i Oi cous	COMPR	,,,,,,				
Capacit	Comp prior to last Study	-	Units Rem @ 1/4/19	U/C	2020	2021	2022	2023	2024	Cat. 3	Cat. 4
32	0	0	32	0	0	10	11	11	0	0	0



Grid Reference 219623

Site Size:

Total Area 1.40ha

<u>Brownfield</u>	•	<u>Greenfield:</u>	
Total area	Total %	Total Area	Total %
0	0	1	100



Adj North Road Surgery

LPA Ref. No. C/184/03

Base Date: 1st April 2019

Housing Zone Carmarthen

Whitland **Major Settlement**

Market Type Private Sector In 5 year supply since: 2001

Owner / Developer RCH Developments Ltd

Description of development:

Planning Status:

Development Plan: Carmarthenshire LDP allocation: T2/6/h2

Planning Consent	Application Type	Permission Date	Application No
Residential use (no. units not known)	Outline		- TMT/01591
Spine road to serve 17 residential plots	RM	13/05/2004	W/05442
9 houses	Full	13/06/2013	W/14344

The Site:



Grid Reference 219903

216764

Site Size:

Total Area 1.15ha

Categorisation:

	Comp prior to last Study	Comp since last Study	Units Rem @ 1/4/19	U/C	2020	2021	2022	2023	2024	Cat. 3	Cat. 4
26	25	1	0	0	0	0	0	0	0	0	0

Brownfield		Greenfield:				
Total area	Total %	Total Area	Total %			
			70			
0	0	1	100			



LPA Ref. No. C/184/04

Base Date: 1st April 2019

Site Name: Adjacent Spring Gardens

Housing Zone Carmarthen

Major Settlement Whitland

Market Type Private Sector In 5 year supply since: 2013

Owner / Developer Hillman Property Trading & Mr FG Phillips

Description of development:

Planning Status:

Development Plan: Carmarthenshire LDP allocation: T2/6/h4

Planning Consent	Application Type	Permission Date	Application No
Conversion of outbuilding to 4 units	Full	20/05/2013	W/27413
	Outline	26/03/2012	W/17567
VoC	VoC	28/07/2014	W/30269
70 dwellings	RM	15/05/2017	W/35037



Conditions are being discharged.

Grid Reference 220731

216886

Site Size:

Total Area 3.44ha

Categorisation:

	Comp prior to last Study	Comp since last Study	Units Rem @ 1/4/19	U/C	2020	2021	2022	2023	2024	Cat. 3	Cat. 4
70	0	0	70	0	6	16	16	16	16	0	0

Brownfield		Greenfield:				
Total area	Total %	Total Area	Total %			
	70		70			
0	0	3.44	100			
0	J	0.44	100			



Base Date: 1st April 2019

Site Name: Old Ivydene Nursey Spring Gardens

LPA Ref. No. C/184/07

Housing Zone Carmarthen

Major Settlement Whitland

Market Type Private Sector In 5 year supply since:

Owner / Developer Mr & Mrs Davies

Description of development:

Planning Status:

Development Plan: Carmarthenshire LDP allocation: T2/6/h6

Planning Consent	Application Type	Permission Date	Application No
Siting of 7 residential dwellings	Outline	20/11/2003	TMT/04870
Residential development for dwellings plots 1-7	Full	15/04/2005	W/08968

The Site:

Self build plots

Grid Reference 221219 217051

Site Size:

Total Area 0.34ha

Categorisation: Forecast Completions

Capacity	Comp prior to last Study	_	Units Rem @ 1/4/19	U/C	2020	2021	2022	2023	2024	Cat. 3	Cat. 4
7	5	0	2	0	0	1	1	0	0	0	0

Brownfield	•	Greenfield:				
Total area	Total %	Total Area	Total %			
0.34	100	0	0			



Aelybryn Farm, Spring Gardens

LPA Ref. No. C/184/10

Base Date: 1st April 2019

Housing Zone

Carmarthen

Major Settlement

Whitland

Market Type

Private Sector

In 5 year supply since: 2012

Owner / Developer Self Build

Description of development:

Planning Status:

Development Plan: Carmarthenshire LDP allocation: T2/6/h5

Planning Consent	Application Type	Permission Date	Application No
7 residential dwellings	Outline	05/09/2008	W/18347
Removal of condition in relation to affordables	VoC	05/03/2010	W/22384
7 residential dwellings	Outline	08/12/2011	W/25566
Plot 1	RM	10/11/2011	W/25341
Plot 4	Full	16/08/2012	W/26688
Plot 6	Full	10/02/2016	W/33149

The Site:

Plot 2 - W/33571 RM Granted 21/4/16

Grid Reference 221091

216924

Site Size:

Total Area 0.48ha

Categorisation:

	and the second s										
Capaci	to last Study	-	Units Rem @ 1/4/19	U/C	2020	2021	2022	2023	2024	Cat. 3	Cat. 4
7	6	0	1	0	1	0	0	0	0	0	0

	<u>Brownfield</u>		Greenfield:				
Total area		Total %	Total Area	Total %			
	0	0	0.48	100			



LPA Ref. No. C/184/12

Base Date: 1st April 2019

Housing Zone Carmarthen

Major Settlement Whitland

Market Type Private Sector In 5 year supply since: 2015

Land adjacent Maes Abaty

Owner / Developer Mr FG Phillips

Description of development:

Planning Status:

Development Plan: Carmarthenshire LDP allocation: T2/6/h3

Site Name:

Planning Consent	Application Type Permission Date Application No
	0

The Site:

New LDP Site. The landowner has been contacted to ascertain their intentions with the site, they will be seeking to sell the site.

Categorisation: **Forecast Completions**

	3-11					i Orecas	t Compi	LIUIIS				
Сар		Comp prior to last Study	Comp since last Study	Units Rem @ 1/4/19	U/C	2020	2021	2022	2023	2024	Cat. 3	Cat. 4
	18	0	0	18	0	0	0	5	5	5	3	0



Grid Reference 220544 216806

Site Size:

Total Area 0.9 ha

	Brownfield	•	Greenfield:			
Total area		Total %	Total Area	Total %		
			0.9	100		



Whitland Creamery, Market Street, Whitland SA34 0HN

LPA Ref. No. C/184/13

Base Date: 1st April 2019

Housing Zone

Carmarthen

Major Settlement

Whitland

Market Type

Private Sector

In 5 year supply since: 2018


Owner / Developer Whitland Green Park Limited

Description of development:

Planning Status:

Development Plan: Carmarthenshire LDP allocation: w/f

Planning Consent	Application Typ	e Permission Date	Application No
28 Dwellings	Full	11/07/2017	W/33572
The Site:			



216536

Site Size:

Total Area

1 ha

Categorisation:

	Comp prior to last Study	Comp since last Study	Units Rem @ 1/4/19	U/C	2020	2021	2022	2023	2024	Cat. 3	Cat. 4
28	0	0	28	0	0	8	10	10	0	0	0

<u>Brownfield</u>		Greenfield:					
Total area	Total %	Total Area	Total %				



Land opposite Plough & Harrow, Betws Road

LPA Ref. No. D/004/10

Base Date: 1st April 2019

Housing Zone Dinefwr

Major Settlement Ammanford

Market Type Private Sector In 5 year supply since:

Owner / Developer Mr David Baker

Description of development:

Planning Status:

Development Plan: Carmarthenshire LDP allocation: GA3/h14

Planning Consent	Application Type	Permission Date	Application No
9 units indicated	Outline	05/01/2012	E/25047

The Site:

Site was removed in 2007, but returned in 2012

Grid Reference 263062 211507

Site Size:

Total Area 0.5 ha

Categorisation: **Forecast Completions**

	Comp prior to last Study	Comp since last Study	Units Rem @ 1/4/19	U/C	2020	2021	2022	2023	2024	Cat. 3	Cat. 4
9	0	0	9	0	0	0	0	0	0	9	0

Brownfield Total area		Greenfield: Total Area	Total %
0	0	0.5	100



Contribusing Land Availability Clady. One in

Tirychen Farm, Dyffryn Road

LPA Ref. No. D/004/13

Base Date: 1st April 2019

212430

Housing Zone Dinefwr

Major Settlement Ammanford

Market Type Private Sector In 5 year supply since: 2013

Owner / Developer Swallow Property Developments

Description of development:

Planning Status:

Development Plan: Carmarthenshire LDP allocation: GA3/h17

Planning Consent	Application Type	Permission Date	Application No
289 dwellings	Outline	10/10/2014	E/21663
Residential development - revised app 305/95	Full		E/00341
	Outline	05/04/1990	16576/89
	Reserved Matters	02/06/1992	19322/92
Variation of conditions - NYD	VOC		E/38686

The Site:

Outline planning permission for 289 units granted on appeal.

Site Size:

ite Size:

Total Area 7.00ha

Grid Reference 261740

Categorisation: Forecast Completions

•	Comp prior to last Study	Comp since last Study	Units Rem @ 1/4/19	U/C	2020	2021	2022	2023	2024	Cat. 3	Cat. 4
289	0	0	289	0	0	15	30	30	30	184	0

Brownfield		Greentiela:				
Total area	Total %	Total Area	Total %			
0	0	7.0	100			



Base Date: 1st April 2019

Site Name:

Land at Gwynfryn Estate

LPA Ref. No. D/004/14

Housing Zone Dinefwr

Major Settlement Ammanford

Market Type Housing Association - Public In 5 year supply since: 2008

Owner / Developer Carmarthenshire County Council/FHA

Description of

Affordable housing development.

development:

Planning Status:

Development Plan: Carmarthenshire LDP allocation: GA3/h16

Planning Consent	Application Type	Permission Date	Application No
	Outline	25/11/1993	730/93
Residential development (P6/16/730/93)	Outline	09/12/1998	E/1259
28 affordable houses	Full	30/01/2014	E/28920
12 affordable houses	Full	30/01/2014	E/28919

The Site:

The site is being developed by Carmarthenshire County Council and Family HA, 28 units remain which are likely to commence in the current year. Conditions are being discharged for application E/28920.

Categorisation: Forecast Completions

_						· Olcous	COMPR	,,,,,,,				
(•	Comp prior to last Study	Comp since	Units Rem @ 1/4/19	U/C	2020	2021	2022	2023	2024	Cat. 3	Cat. 4
		to last Study	last Study	@ 1/ -1 /13								
	90	62	0	28	0	28	0	0	0	0	0	0



Grid Reference 262159 212927

Site Size:

Total Area 2.62ha

<u>Brownfield</u>	•	Greenfield:				
Total area	Total %	Total Area	Total %			
0	0	2.62	100			



Site Name: Residential Caravan Park, Parc Henry Lane SA18 2EH LPA Ref. No. D/004/15

Base Date: 1st April 2019

Housing Zone

Dinefwr

Major Settlement

Ammanford

Market Type

Private Sector

In 5 year supply since:

Owner / Developer Eatonfield Developments

Description of development:

Planning Status:

Development Plan: Carmarthenshire LDP allocation: GA3/h2

Planning Consent	Application Type	Permission Date	Application No
Residential development - 9 detatched dwellings	Full	28/06/2007	E/15940
9 dwellings (amendments to E/15940)	VoC	09/11/2007	E/17350
Residential development (subs of plots 4,5 &7)	Full	24/10/2007	E/17297

The Site:



Grid Reference 262882

213639

Site Size:

Total Area

1.0 ha

Categorisation:

	Comp prior to last Study	-	Units Rem @ 1/4/19	U/C	2020	2021	2022	2023	2024	Cat. 3	Cat. 4
9	0	0	9	0	0	0	0	0	0	9	0

Brownfield		Greenfield:				
Total area	Total %	Total Area	Total %			
	70		70			
1.0	100	0	0			
1		_	_			



N. of Church Street (enclosures 9277, 0176)

LPA Ref. No. D/004/18

Base Date: 1st April 2019

Housing Zone D

Dinefwr

Ammanford

Major Settlement Am
Market Type Priv

Private Sector

In 5 year supply since:

Owner / Developer Nest Developments

Description of development:

Planning Status:

Development Plan: Carmarthenshire LDP allocation: GA3/h4

Planning Consent	Application Type	Permission Date	Application No
	Full	03/09/1987	12469
	Full	09/10/1986	12153/86

The Site:

Extant permission exists 2675/76

Grid Reference 263013 212760

Site Size:

Total Area 2.04ha

Categorisation:

						. ••p.,					
	Comp prior to last Study	Comp since last Study	Units Rem @ 1/4/19	U/C	2020	2021	2022	2023	2024	Cat. 3	Cat. 4
46	19	0	27	0	0	0	0	0	0	27	0

Brownfield		Greenfield:				
Total area	Total %	Total Area	Total %			
	70		70			
0	0	2	100			



Site Name: Lon Ger y Coed, Wernoleu Road

LPA Ref. No. D/004/23

Base Date: 1st April 2019

Housing Zone Dinefwr

Major Settlement Ammanford

Market Type Private Sector In 5 year supply since: 2017

Owner / Developer T Richard Jones (Betws) Cyf

Description of development:

Planning Status:

Development Plan: Carmarthenshire LDP allocation: GA3/h8

Planning Consent	Application Type	Permission Date	Application No
Dwelling (resub of E/16919)	Full	30/12/2008	E/19753

The Site:

Site increased density in LDP from 12 to 15. The landowner has been contacted to ascertain their intentions with the site, they intend to develop the site within the next 5 years and have spoken to an agent in terms of progressing with the site.

Categorisation: Forecast Completions

Cap		Comp prior to last Study	Comp since last Study	Units Rem @ 1/4/19	U/C	2020	2021	2022	2023	2024	Cat. 3	Cat. 4
	15	1	0	14	0	0	7	7	0	0	0	0



Grid Reference 264700 212535

Site Size:

Total Area 0.73ha

Brownfield		Greenfield:				
Total area	Total %	Total Area	Total %			
			70			
0	0	0.73	100			



Land adj Penygroes Road, Blaenau

LPA Ref. No. D/004/26

Base Date: 1st April 2019

Housing Zone Dinefwr

Major Settlement Ammanford

Market Type Private Sector In 5 year supply since: 2016

Owner / Developer Hugh Barnes

Description of development:

Planning Status:

Development Plan: Carmarthenshire LDP allocation: GA3/h33

Planning Consent	Application Type	Permission Date	Application No
Residential development	Outline	12/12/2002	GW/02616
1 dwelling	Full	17/10/2012	E/27050
Extension of time	VoC	15/05/2013	E/27944
2 dwellings	Outline	13/03/2009	E/20781
Non-material amendment	VoC	06/05/2016	E/33693

The Site:



Grid Reference 260415

213699

Site Size:

Total Area 1.27ha

Categorisation:

	Comp prior to last Study	Comp since last Study	Units Rem @ 1/4/19	U/C	2020	2021	2022	2023	2024	Cat. 3	Cat. 4
17	0	0	17	0	1	0	0	0	0	16	0

<u>Brownfield</u>		Greenfield:				
Total area	Total %	Total Area	Total %			
0	0	1.27	100			



Base Date: 1st April 2019

Site Name: Former Betws Colliery

LPA Ref. No. D/004/27

Housing Zone Dinefwr

Major Settlement Ammanford

Market Type Private Sector In 5 year supply since: 2007

Owner / Developer Charles Church / TRJ / P Evans

Description of development:

Planning Status:

Development Plan: Carmarthenshire LDP allocation: GA3/h9

Planning Consent	Application Type	Permission Date	Application No
18 units (P Evans)	Outline	04/09/2012	E/26501
25 houses	Full	11/12/2003	E/05310
redevelop for mixed use - employment & residential	Outline	15/06/2006	E/09584
Residential development	RM	24/10/2007	E/14701
Residential development	RM	16/06/2009	E/20248
66 units (TRJ)	RM	11/08/2011	E/24742

The Site:

The landowner has been contacted to ascertain their intentions with the site, they intend to develop the site within the next 5 years.

Categorisation: Forecast Completions

	Comp prior to last Study	Comp since last Study	Units Rem @ 1/4/19	U/C	2020	2021	2022	2023	2024	Cat. 3	Cat. 4
241	175	0	66	0	0	15	20	16	15	0	0



Grid Reference 264425 212234

Site Size:

Total Area 1.11ha

Brownfield		Greenfield:				
Total area	Total %	Total Area	Total %			
1.11	100	0	0			



Base Date: 1st April 2019

Site Name: **Former Police Station** LPA Ref. No. D/004/29

Housing Zone Dinefwr

Ammanford **Major Settlement**

Market Type Private Sector In 5 year supply since: 2016

Owner / Developer DL O'Driscoll Property Management

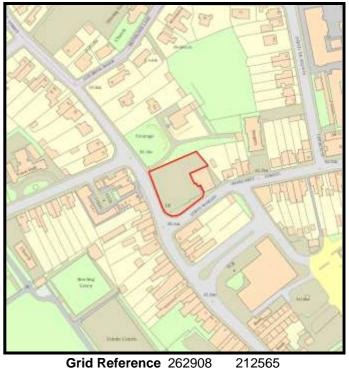
Description of development:

Planning Status:

Development Plan: Carmarthenshire LDP allocation: GA3/h6

Planning Consent	Application Type	Permission Date	Application No
12 flats over 4 offices	Full	22/02/2007	E/10762
Mixed use including 4 residential units	Full	27/07/2017	E/34907

The Site:



Grid Reference 262908

Site Size:

Total Area 0.8 ha

Categorisation:

	Comp prior to last Study	-	Units Rem @ 1/4/19	U/C	2020	2021	2022	2023	2024	Cat. 3	Cat. 4
4	0	4	0	0	0	0	0	0	0	0	0

<u>Brownfield</u>	• •	Greenfield:		
Total area	Total %	Total Area	Total %	
0.8	100	0	0	



Base Date: 1st April 2019

Site Name: Land off Maes yr Haf LPA Ref. No. D/004/30

Housing Zone Dinefwr

Major Settlement Ammanford

Market Type Private Sector In 5 year supply since: 2008

Owner / Developer Synergy Ventures Ltd

Description of development:

Planning Status:

Development Plan: Carmarthenshire LDP allocation: GA3/h18

Planning Consent	Application Type	Permission Date	Application No
8 bungalows, 5 low cost flats, 5 2 bed flats	Full	05/11/2007	E/16056
VoC S106 relating to E/16056	VoC	28/01/2011	E/21225
8 residential dwellings	Full	09/07/2009	E/21226
6 residential dwellings	Full	16/07/2009	E/21119
6 dwellings	Full	12/08/2014	E/30195





Grid Reference 261547

Site Size:

Total Area 0.7 ha

Categorisation:

Capaci	cy Comp prior to last Study	_	Units Rem @ 1/4/19	U/C	2020	2021	2022	2023	2024	Cat. 3	Cat. 4
22	20	0	2	2	0	0	0	0	0	0	0

<u>Brownfield</u>	• •	Greenfield:				
Total area	Total %	Total Area	Total %			
	70					
0	0	0.7	100			
U	U	0.7	100			



Base Date: 1st April 2019

Site Name: Land at Colonel Road LPA Ref. No. D/004/31

Housing Zone Dinefwr

Ammanford Major Settlement

Market Type Private Sector In 5 year supply since: 2008

Owner / Developer Green Meadow Homes

Description of development:

Planning Status:

Development Plan: Carmarthenshire LDP allocation: GA3/h10

Planning Consent	Application Type	Permission Date	Application No
Residential development (6 dwellings)	Outline	31/01/2008	E/17619
Residential development (6 dwellings)	RM	26/05/2011	E/24256
Phased development	VoC	12/09/2012	E/26934
Amendment to house design on plots3-6	Full	13/01/2017	E/34738





Grid Reference 263888 211447

Site Size:

Total Area 0.5 ha

Categorisation:

Capacity	Comp prior to last Study	-	Units Rem @ 1/4/19	U/C	2020	2021	2022	2023	2024	Cat. 3	Cat. 4
6	3	0	3	0	1	1	1	0	0	0	0

Brownfield	• •	Greenfield:				
Total area	Total %	Total Area	Total %			
0	0	0.5	100			



Base Date: 1st April 2019

Site Name: Former Petrol Station, Wind Street

LPA Ref. No. D/004/33

Housing Zone Dinefwr

Major Settlement Ammanford

Market Type Housing Association - private In 5 year supply since: 2017

Owner / Developer Coastal Housing Group

Description of development:

Planning Status:

Development Plan: Carmarthenshire LDP allocation: GA3/h13

Planning Consent	Application Type	Permission Date	Application No
	Full	06/10/2005	E/10477
	VoC	04/02/2008	E/17997
	Full	09/03/2018	E/36672

The Site:



Grid Reference 262736 212

212135

Site Size:

Total Area 0.2 ha

Categorisation:

Capacity	Comp prior to last Study	-	Units Rem @ 1/4/19	U/C	2020	2021	2022	2023	2024	Cat. 3	Cat. 4
6	0	6	0	0	0	0	0	0	0	0	0

<u>Brownfield</u>	• •	Greenfield:				
Total area	Total %	Total Area	Total %			



Joint Housing Land Availability Study. Site Froiding

Viji Garage, High Street SA18 2NB

LPA Ref. No. D/004/36

Base Date: 1st April 2019

Housing Zone Dinefwr

Major Settlement Ammanford

Market Type Private Sector In 5 year supply since:

Owner / Developer Martins Uzukwu

Description of development:

Planning Status:

Development Plan: Carmarthenshire LDP allocation: GA3/h7

Planning Consent	Application Type	Permission Date	Application No
20 flats	Full	10/12/2008	E/13193

The Site:

Categorisation:

Site is currently being used as a car wash (E/31057)

Forecast Completions

					i Olecas	t Compi	5110113				
	Comp prior to last Study	•	Units Rem @ 1/4/19	U/C	2020	2021	2022	2023	2024	Cat. 3	Cat. 4
	to last study	last Study	@ 1/ -1 /13								
20	0	0	20	0	0	0	0	0	0	20	0



Grid Reference 263288 212332

Site Size:

Total Area 0.1 ha

Brownfield		Greenfield:				
Total area	Total %	Total Area	Total %			
0.1	100					
		Total area Total %	Total area Total % Total Area			



Land at rear of 16-20 & 24-30 Betws Road

LPA Ref. No. D/004/37

Base Date: 1st April 2019

Housing Zone Dinefwr

Major Settlement Ammanford

Market Type Private Sector In 5 year supply since: 2014

Owner / Developer Griffiths Bros Builders

Description of development:

Planning Status:

Development Plan: Carmarthenshire LDP allocation: GA3/h12

Planning Consent	Application Type	Permission Date	Application No
	Outline	14/08/2008	E/19261
9 dwellings	Full	04/02/2014	E/25170
Demolition of dwelling & garage to comply with E/25170 - NYD	Full		E/38398
L/23170 141D			



Grid Reference 263269 211716

Site Size:

Total Area 0.5 ha

The Site:

Site rejoined Study 2014 after previous permission has lapsed.

Categorisation:

Capacity	Comp prior to last Study	-	Units Rem @ 1/4/19	U/C	2020	2021	2022	2023	2024	Cat. 3	Cat. 4
9	1	0	8	0	0	4	4	0	0	0	0

Brownfield	•	Greenfield:				
Total area	Total %	Total Area	Total %			
0.5	100					



Former Royal British Legion, Manor Road, Ammanford

LPA Ref. No. D/004/38

Base Date: 1st April 2019

Housing Zone

Dinefwr

Major Settlement

Ammanford

Market Type

Private Sector

In 5 year supply since:

Owner / Developer Mrs L Phillips **Description of**

8 Link Dwellings

development:

Planning Status:

Development Plan: Carmarthenshire LDP allocation: w/f

Planning Consent	Application Type	Permission Date	Application No
8 Link Dwellings	Full	08/09/2017	E/35949

The Site:



212176

Site Size:

Total Area

0.2 ha

Categorisation:

Capacity	Comp prior to last Study	•	Units Rem @ 1/4/19	U/C	2020	2021	2022	2023	2024	Cat. 3	Cat. 4
8	4	4	0	0	0	0	0	0	0	0	0

<u>Brownfield</u>	•	Greenfield:				
Total area	Total %	Total Area	Total %			



Land off Colonel Road, Betws SA18 2HP

LPA Ref. No. D/004/40

Base Date: 1st April 2019

Housing Zone Dinefwr

Major Settlement Ammanford

Market Type Private Sector In 5 year supply since: 2013

Owner / Developer Mr W Davies & Mr K Davies

Description of development:

Planning Status:

Development Plan: Carmarthenshire LDP allocation: GA3/h15

Planning Consent	Application Type	Permission Date	Application No
	Outline	21/06/2012	E/25557
6 dwellings - 1 off site	RM	20/11/2014	E/30908
1 dwellings	Outline	13/08/2009	E/21113
2 dwellings	Full	21/05/2009	E/21112
3 dwellings (awaiting signing UU)	Full		E/37271



RM refused 7/5/14 due to design issues (E/29789)

Grid Reference 263903 211347

Site Size:

Total Area 0.5 ha

Categorisation: Forecast Completions

	Comp prior to last Study	Comp since last Study	Units Rem @ 1/4/19	U/C	2020	2021	2022	2023	2024	Cat. 3	Cat. 4
5	0	0	5	0	1	2	2	0	0	0	0

Brownfield	•	Greenfield:				
Total area	Total %	Total Area	Total %			
0	0	0.5	100			



Land adj 44/46 Treforis Road, Betws SA18 2RA

LPA Ref. No. D/004/41

Base Date: 1st April 2019

Housing Zone

Dinefwr

Major Settlement

Ammanford

Market Type

Private Sector

In 5 year supply since: 2015

Owner / Developer A Davies

Description of

4 houses and 2 flats

development:

Planning Status:

Development Plan: Carmarthenshire LDP allocation: w/f

Planning Consent	Application Type	Permission Date	Application No
4 houses & 2 flats	Full	06/08/2014	E/29342

The Site:

Conditions are being discharged.

Grid Reference 263260 211199

Site Size:

Total Area

ha

Categorisation:

	Comp prior to last Study	Comp since last Study	Units Rem @ 1/4/19	U/C	2020	2021	2022	2023	2024	Cat. 3	Cat. 4
6	0	0	6	0	2	4	0	0	0	0	0

<u>Brownfield:</u>		Greentiela:				
Total area	Total %	Total Area	Total %			



Yr Hen Felin, Pontamman Road, Ammanford

LPA Ref. No. D/004/43

Base Date: 1st April 2019

Housing Zone

Dinefwr

Major Settlement

Ammanford

Market Type

Private Sector

In 5 year supply since: 2017

Owner / Developer Mr Banks, Yr Hen Felin LLP

Description of development:

Construction of 8no. Semi-Detached Dwellinghouses and Access Road

Planning Status:

Development Plan: Carmarthenshire LDP allocation: w/f

Planning Consent	Application Type	Permission Date	Application No
8 Dwellings	Full	31/03/2017	E/33923

The Site:



Grid Reference 264249

212683

Site Size:

Total Area

0.2 ha

Categorisation:

(Comp prior to last Study	Comp since last Study	Units Rem @ 1/4/19	U/C	2020	2021	2022	2023	2024	Cat. 3	Cat. 4
	8	2	0	6	6	0	0	0	0	0	0	0

<u>Brownfield</u>	•	Greenfield:				
Total area	Total %	Total Area	Total %			



Base Date: 1st April 2019

214220

Site Name: Adj Cwm Nant Moel

LPA Ref. No. D/021/01

Housing Zone Dinefwr

Major Settlement Brynamman

Market Type Private Sector In 5 year supply since: 2016

Owner / Developer HN Wright, G Searles, CA Dudlyke

Description of development:

Planning Status:

Development Plan: Carmarthenshire LDP allocation: T3/9/h4

Planning Consent	Application Type	Permission Date	Application No
Access to residential site	E/17076	30/07/2008	E/17076

The Site:

The LDP is a larger site and proposes access from an alternative point.

Site Size:

Total Area 2.33ha

Grid Reference 271577

Categorisation: Forecast Completions

	Comp prior to last Study	Comp since last Study	Units Rem @ 1/4/19	U/C	2020	2021	2022	2023	2024	Cat. 3	Cat. 4
65	0	0	65	0	0	0	0	0	10	55	0

Brownfield	•	Greenfield:				
Total area Total %		Total Area	Total %			
0	0	2.33	100			



Base Date: 1st April 2019

Site Name: Mountain Road, Pt Encl 7868

LPA Ref. No. D/021/03

Housing Zone Dinefwr

Major Settlement Brynamman

Market Type Private Sector In 5 year supply since: 2016

Owner / Developer Mrs S Jones

Description of development:

Planning Status:

Development Plan: Carmarthenshire LDP allocation: T3/9/h3

Planning Consent	Application Type	Permission Date	Application No
	Outline	06/07/1989	15545/89
	Full	08/09/1988	14283/88
	Outline	10/05/1984	10106/84





Grid Reference 271778

Site Size:

Total Area 0.71ha

Categorisation:

Capac	ty Comp prior to last Study		Units Rem @ 1/4/19	U/C	2020	2021	2022	2023	2024	Cat. 3	Cat. 4
7	0	0	7	0	0	0	0	0	0	7	0

<u>Brownfield</u>	•	Greenfield:			
Total area	Total %	Total Area	Total %		
0	0	0.71	100		



Base Date: 1st April 2019

LPA Ref. No. D/021/09

Site Name: Rear of 111-115 Cwmgarw Road

Housing Zone Dinefwr

Major Settlement Brynamman

Market Type Private Sector In 5 year supply since:

Owner / Developer Miss J Davies

Description of development:

Planning Status:

Development Plan: Carmarthenshire LDP allocation: T3/9/h5

Planning Consent	Application Type	Permission Date	Application No
7 dwelling	Outline	08/12/2005	E/10965

The Site:



Grid Reference 271971

Site Size:

Total Area 0.4 ha

Categorisation:

Capac	ity Comp prior to last Study		Units Rem @ 1/4/19	U/C	2020	2021	2022	2023	2024	Cat. 3	Cat. 4
7	0	0	7	0	0	0	0	0	0	7	0

Brown	<u>ıfield</u>	• •	Greenfield:				
Total area Total %		Total Area	Total %				
		70					
			0.4	100			



Ardwyn Road, Upper Brynamman SA18 1AL

LPA Ref. No. D/021/10

Base Date: 1st April 2019

Housing Zone

Dinefwr

Major Settlement

Brynamman

Market Type

Private Sector

In 5 year supply since: 2010

Owner / Developer Mr Michael Hogan

Description of development:

Planning Status:

Development Plan: Carmarthenshire LDP allocation: T3/9/h2

Planning Consent	Application Type	Permission Date	Application No
Residential development	Outline	14/05/2009	E/20564
6 plots	RM	27/11/2012	E/26598
Plot 7 (Mr Huw Morgan)	Full	25/02/2016	E/33208

The Site:



Site Size:

Total Area 0.4 ha

Categorisation:

		Comp since last Study	Units Rem @ 1/4/19	U/C	2020	2021	2022	2023	2024	Cat. 3	Cat. 4
8	2	0	6	0	2	2	2	0	0	0	0

<u>Brownfield</u>	•	Greenfield:				
Total area	Total %	Total Area	Total %			
0	0	0.4	100			



Base Date: 1st April 2019

Site Name: Land adjacent 53 Station Road LPA Ref. No. D/021/11

Housing Zone Dinefwr

Major Settlement Brynamman

Market Type Private Sector In 5 year supply since:

Owner / Developer

Description of development:

Planning Status:

Development Plan: Carmarthenshire LDP allocation: T3/9/h1

Planning Consent	Application Type Permission Date Application No
	-

The Site:

New LDP Site



Grid Reference 271202

213927

Site Size:

Total Area 0.5 ha

Categorisation:

Capaci	y Comp prior to last Study	•	Units Rem @ 1/4/19	U/C	2020	2021	2022	2023	2024	Cat. 3	Cat. 4
22	0	0	22	0	0	0	0	0	0	22	0

Brownfield		Greenfield:					
Total area Total %		Total Area	Total %				
0.5	100						



Base Date: 1st April 2019

Site Name: Land west of Rock Street LPA Ref. No. D/022/01

Housing Zone Dinefwr

Major Settlement Caeo

Market Type Private Sector In 5 year supply since: 2015

Owner / Developer

Description of development:

Planning Status:

Development Plan: Carmarthenshire LDP allocation: SC24/h1

Application Type Permission Date Application No
-

The Site:

New LDP Site



Site Size:

Total Area 0.4 ha

Cat. 4

0

Categorisation:

Categori	sation:			Forecas	t Comple	etions			_	
	Comp prior to last Study	Comp since last Study	Units Rem @ 1/4/19	U/C	2020	2021	2022	2023	2024	Cat. 3
8	0	0	8	0	0	0	2	3	3	0

<u>Brownfield</u>	•	Greenfield:				
Total area	Total %	Total Area	Total %			
		0.4	100			



Site Name: Adj Llys Newydd Elderly Persons Home, Lotwen Road LPA Ref. No. D/024/01

Base Date: 1st April 2019

Housing Zone Dinefwr

Capel Hendre **Major Settlement**

Market Type **Private Sector** In 5 year supply since:

Owner / Developer NHP Securities No 3 Ltd

Description of development:

Planning Status:

Development Plan: Carmarthenshire LDP allocation: GA3/h26

Planning Consent	Application Type	Permission Date	Application No
	Outline	31/01/2002	AM/00304
	Outline	03/04/2008	E/18152

The Site:



Grid Reference 259027

Site Size:

Total Area 0.7 ha

Categorisation:

	Comp prior to last Study	Comp since last Study	Units Rem @ 1/4/19	U/C	2020	2021	2022	2023	2024	Cat. 3	Cat. 4
25	0	0	25	0	0	0	0	0	0	25	0

Brownfield	•	Greenfield:					
Total area Total %		Total Area	Total %				



Base Date: 1st April 2019

211338

Capel Hen

Site Name: Delfryn Estate

LPA Ref. No. D/024/06

Housing Zone Dinefwr

Major Settlement Capel Hendre

Market Type Private Sector In 5 year supply since: 2016

Owner / Developer Mr & Mrs Rees

Description of development:

Planning Status:

Development Plan: Carmarthenshire LDP allocation: GA3/h25

Planning Consent	Application Type Permission	n Date Application No
12 residential units - NYD	Full	E/38276

The Site:

A pre-application enquiry has been received for the development of 14 dwellings on the site.

Site Size:

Total Area 0.6 ha

Grid Reference 258863

Categorisation: Forecast Completions

(Comp prior to last Study	Comp since last Study	Units Rem @ 1/4/19	U/C	2020	2021	2022	2023	2024	Cat. 3	Cat. 4
	15	0	0	15	0	0	7	8	0	0	0	0

Brownfield	•	Greenfield:					
Total area Total %		Total Area	Total %				
		0.6	100				



Base Date: 1st April 2019

Site Name: Adjacent Erwlas and Erwlon

LPA Ref. No. D/028/01

Housing Zone Dinefwr

Major Settlement Carmel

Market Type Private Sector

In 5 year supply since:

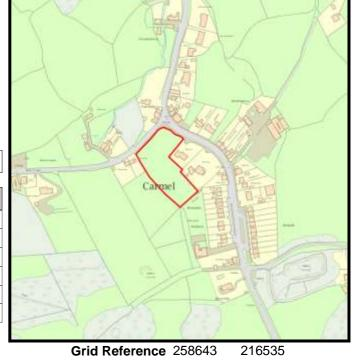
Owner / Developer

Description of development:

Planning Status:

Development Plan: Carmarthenshire LDP allocation: SC34/h1

Planning Consent	Application Type Permission Date Application No
	-
The Site:	



Site Size:

Total Area 0.54ha

Categorisation:

Capaci	cy Comp prior to last Study	•	Units Rem @ 1/4/19	U/C	2020	2021	2022	2023	2024	Cat. 3	Cat. 4
10	0	0	10	0	0	0	0	0	0	10	0

Brownfield		Greenfield:				
Total area Total %		Total Area	Total %			
	70		70			
0	0	0.54	100			



Adj Coed y Cadno, Lotwen Road

LPA Ref. No. D/048/01

Base Date: 1st April 2019

Housing Zone Dinefwr

Major Settlement Cwmgwili

Market Type **Private Sector** In 5 year supply since: 2011

Owner / Developer Morgan Construction (Wales) Ltd

Description of

26 dwellings

development:

Planning Status:

Development Plan: Carmarthenshire LDP allocation: SC34/h3

Planning Consent	Application Type	Permission Date	Application No
Residential development	Outline	01/03/2011	E/19850
26 dwellings	Full	09/12/2014	E/28615

The Site:

The applicant is currently discharging conditions of application E/28615.

Grid Reference 257590

210787

Site Size:

Cwmgwili

Total Area 0.5 ha

Categorisation:

Categorisation:						t Comple	etions				
Capacity	Comp prior	Comp since	Units Rem	U/C	2020	2021	2022	2023	2024	Cat. 3	Cat. 4
	to last Study	last Study	@ 1/4/19								
26	8	0	18	0	10	8	0	0	0	0	0

<u>Brownfield</u>	•	Greenfield:					
Total area	Total %	Total Area	Total %				
0	0	0.5	100				



Phase 2 land at Heathfield Industrial Estate, Thornhill Road SA14 6PT

LPA Ref. No. D/048/03

Base Date: 1st April 2019

Housing Zone Dinefwr

Major Settlement Cwmgwili

Market Type Private Sector In 5 year supply since: 2015

Owner / Developer Sauro Construction Ltd

Description of development:

Planning Status:

Development Plan: Carmarthenshire LDP allocation: w/f

Application Type	Permission Date	Application No
Full	19/09/2014	E/27439
		Application Type Permission Date Full 19/09/2014

The Site:



Grid Reference 257819 211

211318

Site Size:

Total Area 0.5 ha

Categorisation:

		Comp prior to last Study	Comp since last Study	Units Rem @ 1/4/19	U/C	2020	2021	2022	2023	2024	Cat. 3	Cat. 4
	16	0	0	16	0	4	6	6	0	0	0	0

<u>Brownfield</u>	• •	Greenfield:					
Total area Total %		Total Area	Total %				



Land part of Heathfield Industrial Estate (SA14 6PT)

LPA Ref. No. D/048/04

Base Date: 1st April 2019

Housing Zone Dinefwr

Major Settlement Cwmgwili

Market Type Private Sector In 5 year supply since: 2016

Owner / Developer Enzos Homes

Description of development:

Planning Status:

Development Plan: Carmarthenshire LDP allocation: w/f

Planning Consent	Application Type	Permission Date	Application No
	Outline	09/02/2016	E/29744
Extension of time - NYD	VoC		E/38429

The Site:

New site 2016.

Grid Reference 257890 211315

Site Size:

Total Area 2.2 ha

Categorisation: Forecast Completions

С		Comp prior to last Study	Comp since last Study	Units Rem @ 1/4/19	U/C	2020	2021	2022	2023	2024	Cat. 3	Cat. 4
	30	0	0	30	0	0	7	8	8	7	0	0

Brownfield	•	Greenfield:				
Total area	Total %	Total Area	Total %			
2.2	100					



Base Date: 1st April 2019

Site Name: Village Hall Site

LPA Ref. No. D/050/01

Cwm-lfor

Housing Zone Dinefwr

Major Settlement Cwmifor

Market Type Private Sector In 5 year supply since: 2013

Owner / Developer Mr A Thomas

Description of Residential development & community car park

development:

Planning Status:

Development Plan: Carmarthenshire LDP allocation: SC30/h1

Planning Consent	Application Type	Permission Date	Application No
Residential development	Outline	07/01/2013	E/16584
The Site:			

Grid Reference 265704

225246

Site Size:

Total Area 0.7 ha

Categorisation:

Canaci	ty Comp prior	Comp since	Unite Dem	U/C	2020	2024	2022	2023	2024	Cat. 3	Cot 1
Capaci	• •	•		U/C	2020	2021	2022	2023	2024	Cal. 3	Cal. 4
	to last Study	last Study	@ 1/4/19								
25	0	0	25	0	0	0	0	0	0	25	0

<u>Brownfield</u>	• •	Greenfield:				
Total area	Total %	Total Area	Total %			
		0.7	100			



dy: Site Proforma

Base Date: 1st April 2019

Housing Zone Dinefwr

Major Settlement Cwrt Henri

Market Type Private Sector In 5 year supply since: 2016

OS 5227 Pantyffynon

Owner / Developer Bowtree Ltd

Description of development:

Planning Status:

Development Plan: Carmarthenshire LDP allocation: SC31/h1

Planning Consent	Application Type Permissio	on Date Application No
15 dwellings - not yet determined	Full	E/35891

Grid Reference 255492

223241

LPA Ref. No. D/052/01

Site Size:

Total Area 0.9 ha

Categorisation:

The Site:

	Comp prior to last Study	Comp since last Study	Units Rem @ 1/4/19	U/C	2020	2021	2022	2023	2024	Cat. 3	Cat. 4
16	0	0	16	0	0	0	5	6	5	0	0

Brownfield	• •	Greenfield:				
Total area	Total %	Total Area	Total %			
		0.9	100			



Base Date: 1st April 2019

Site Name: Adj Bronhaul

LPA Ref. No. D/053/01

Housing Zone Dinefwr

Major Settlement Cynghordy

Market Type Private Sector In 5 year supply since: 2015

Owner / Developer

Description of development:

Planning Status:

Development Plan: Carmarthenshire LDP allocation: SC28/h1

Planning Consent	Application Type	Permission Date	Application No
18 residential units	Outline	28/10/2004	E/08044
26 dwellings subj S106 - not yet signed	Outline		E/20540

The Site:

Categorisation:

Outline planning permission has been granted for 26 semi-detatched dwellings, subject to signing a S106 agreement which has not yet been signed.



	Comp prior to last Study	Comp since last Study	Units Rem @ 1/4/19	U/C	2020	2021	2022	2023	2024	Cat. 3	Cat. 4
22	0	0	22	0	0	5	6	6	5	0	0



Grid Reference 280268 240106

Site Size:

Total Area 1.2 ha

<u>Brownfield</u>	•	Greenfield:			
Total area	Total %	Total Area	Total %		
		1.2	100		



Base Date: 1st April 2019

LPA Ref. No. D/053/02

Site Name: Land at Bronhaul SA20 0LT

Housing Zone Dinefwr

Major Settlement Cynghordy

Market Type Private Sector In 5 year supply since: 2015

Owner / Developer Carmarthenshire CC

Description of development:

Planning Status:

Development Plan: Carmarthenshire LDP allocation: w/f

Comp since Units Rem

@ 1/4/19

0

0

0

last Study

0

Planning Consent	Application Type	Permission Date	Application No
7 dwellings	Outline	09/10/2014	E/30512
	Outline	21/07/2016	E/31405

The Site:

Windfall site 2015

Grid Reference 280144 240025

Site Size:

Total Area 0.23ha

Categorisation:

Capacity Comp prior

to last Study

0

Forecast Completions
U/C 2020 2021 2022 2023 2024 Cat. 3 Cat. 4

3

2

0

0

2

<u>Brownfield</u>		<u>Greenfield:</u>	
Total area	Total %	Total Area	Total %



Base Date: 1st April 2019

Site Name: Land adjacent Tegeirian

LPA Ref. No. D/069/01

Housing Zone Dinefwr

Major Settlement Ffarmers

Market Type Private Sector In 5 year supply since: 2015

Owner / Developer

Description of development:

Planning Status:

Development Plan: Carmarthenshire LDP allocation: SC24/h2

Planning Consent	Application Type	Permission Date	Application No
1 dwelling	Full	30/06/2016	E/33382

The Site:

New LDP site

Grid Reference 264996 244691

Site Size:

Ffarmers

Total Area 4.5 ha

Categorisation: Forecast Completions

Capac	ty Comp prior to last Study	•	Units Rem @ 1/4/19	U/C	2020	2021	2022	2023	2024	Cat. 3	Cat. 4
3	1	0	2	0	1	1	0	0	0	0	0

<u>Brownfield</u>	• •	Greenfield:		
Total area	Total %	Total Area	Total %	
		4.5	100	



Base Date: 1st April 2019

Site Name: Glyn Dreiniog Market Garden

LPA Ref. No. D/074/02

Housing Zone Dinefwr

Major Settlement Glanaman/Garnant

Market Type Private Sector In 5 year supply since: 2017

Owner / Developer Mr & Mrs Morgan

Description of development:

Planning Status:

Development Plan: Carmarthenshire LDP allocation: T3/8/h5

Planning Consent	Application Type	Permission Date	Application No
plot1 - 1 dwellings (Mr & Mrs Morgan)	RM	15/09/2005	E/07156
Residential development no exceeding 13 units	Outline	28/06/2001	E/02671
Renewal of outline E/02671	Outline	07/10/2004	E/07397
plot3 - 1 dwelling (Mr & Mrs Phillips)	Full	27/07/2006	E/12350

The Site:

The landowner has been contacted to ascertain their intentions with the site, they have responded by saying that they have contacted the Development Management Officer and met with highways in order to progress with development of the site.

Categorisation: Forecast Completions

Capacit	y Comp prior to last Study	-	Units Rem @ 1/4/19	U/C	2020	2021	2022	2023	2024	Cat. 3	Cat. 4
13	2	0	11	0	0	0	3	4	4	0	0



Grid Reference 267923 213889

Site Size:

Total Area 0.47ha

Brownfield		Greenfield:				
Total area	Total %	Total Area	Total %			
	70		70			
0	400	0	0			
U	100	U	U			



Base Date: 1st April 2019

Site Name: Land adjacent Parc Bryn Rhos

LPA Ref. No. D/074/03

Housing Zone Dinefwr

Major Settlement Glanaman/Garnant

Market Type Private Sector In 5 year supply since:

Owner / Developer Eatonfield

Description of development:

Planning Status:

Development Plan: Carmarthenshire LDP allocation: T3/8/h3

Planning Consent	Application Type	Permission Date	Application No
Siting & design of 70 dwellings	RM	05/11/2010	E/22574
Residential development inc access	Outline	07/06/2007	E/15326

Grid Reference 267243 313426

The Site:

Site Size:

Total Area 2.07ha

Categorisation:

Capa		Comp prior to last Study	Comp since last Study	Units Rem @ 1/4/19	U/C	2020	2021	2022	2023	2024	Cat. 3	Cat. 4
70)	0	0	70	0	0	0	0	0	0	70	0

Brownfield		Greenfield:				
Total area	Total %	Total Area	Total %			
0	0	2.07	100			



Base Date: 1st April 2019

Site Name: Glan yr Afon Farm

LPA Ref. No. D/074/05

Housing Zone Dinefwr

Major Settlement Glanaman/Garnant

Market Type Private Sector In 5 year supply since:

Owner / Developer

Description of development:

Planning Status:

Development Plan: Carmarthenshire LDP allocation: T3/8/h4 (part) Part white land

Planning Consent	Application Type	Permission Date	Application No
Residential development	Outline	03/12/2004	AM/02770
Residential development (8 units) (Mr G Lloyd)	Full	29/08/1996	E112
8 units (Connemara Developments)	Full	21/11/2001	E/03019
Residential development (Andrew Lloyd)	Reserved Matters	27/10/2005	E/06261
VoC to extend time	VoC	08/02/2008	E/17908
VoC to extend time	VoC	17/05/2012	E/22372

The Site:

The site area shown in the map has a valid outline planning permission, but the allocation is a smaller area which is located outside the C2 flood risk area.

Categorisation: Forecast Completions

	Comp prior to last Study	Comp since last Study	Units Rem @ 1/4/19	U/C	2020	2021	2022	2023	2024	Cat. 3	Cat. 4
56	21	0	35	0	0	0	0	0	0	35	0



Grid Reference 268000 213600

Site Size:

Total Area 8.20ha

Brownfield	• •	Greenfield:				
Total area	Total %	Total Area	Total %			
0	0	8.20	100			



Land adjacent Clos Felen (SA18 2AB)

LPA Ref. No. D/074/07

Base Date: 1st April 2019

Housing Zone

Dinefwr

Major Settlement

Glanaman/Garnant

Market Type

Private Sector

In 5 year supply since: 2016

Owner / Developer Mr Trevor Evans

Description of development:

Planning Status:

Development Plan: Carmarthenshire LDP allocation: w/f

Planning Consent	Application Type	Permission Date	Application No
7 plots	Outline	27/11/2015	E/31003
Plots 7&8	Full	09/12/2014	E/29827
Residential devlopment	Outline	27/11/2015	E/28902
Not yet determined	RM		E/37578
-			

The Site:

The site was removed in 2015 as it had no status, it has returned in the 2016 study as it now has planning permission.

Categorisation: **Forecast Completions**

	Comp prior to last Study		Units Rem @ 1/4/19	U/C	2020	2021	2022	2023	2024	Cat. 3	Cat. 4
7	0	0	7	0	0	3	4	0	0	0	0



Grid Reference 268481

213842

Site Size:

Total Area 1.12ha

Brownfield	• •	Greenfield:				
Total area	Total %	Total Area	Total %			
		1.12	100			



Garnant CP School, New School Road

LPA Ref. No. D/074/08

Base Date: 1st April 2019

Housing Zone Dinefwr

Major Settlement Glanaman/Garnant

Market Type Private Sector In 5 year supply since: 2007

Owner / Developer Mr E Thomas / Carmarthenshire County Council

Description of development:

Planning Status:

Development Plan: Carmarthenshire LDP allocation: T3/8/h6

Planning Consent	Application Type	Permission Date	Application No
5 plots	Outline	03/10/2006	E/11439
5 plots	Outline	03/10/2006	
9 plots	Outline	11/11/2010	E/23529
Plot 1	RM	22/06/2007	E/16174
VoC to extend consent	VoC	27/11/2015	E/32799
Plots 1-3	Full	29/08/2017	E/35804

The Site:

Categorisation:

4 plots sold. Marketing the other plots for disposal and development. E/35558 (Plot 5) RM 11/2/19. E/38033 (Plot 4) RM.

Forecast Completions

					i Olecas	t Compi	LIUIIS				
Capacity	Comp prior to last Study	-	Units Rem @ 1/4/19	U/C	2020	2021	2022	2023	2024	Cat. 3	Cat. 4
9	0	0	9	1	2	3	3	0	0	0	0



Grid Reference 268293 213216

Site Size:

Total Area 0.72ha

Brownfield	• •	Greenfield:				
Total area	Total %	Total Area	Total %			
0.72	100	0	0			



Land off Llwyncelyn Road

LPA Ref. No. D/074/11

Base Date: 1st April 2019

Housing Zone

Dinefwr

Major Settlement

Glanaman/Garnant

Market Type

Private Sector

In 5 year supply since: 2015

Owner / Developer Mrs Cresci

Description of development:

Planning Status:

Development Plan: Carmarthenshire LDP allocation: T3/8/h1

Planning Consent	Application Type	Permission Date	Application No
Granted on appeal	Outline	18/05/2011	E/21000

The Site:



Site Size:

Total Area

1.72ha

Categorisation:

Ca		Comp prior to last Study	Comp since last Study	Units Rem @ 1/4/19	U/C	2020	2021	2022	2023	2024	Cat. 3	Cat. 4
	28	0	0	28	0	0	0	5	5	5	13	0

<u>Brownfield</u>		Greenfield:	
Total area	Total %	Total Area	Total %
0	0	1.72	100
			Total area Total % Total Area



Base Date: 1st April 2019

Site Name: Land off Bishop Road

LPA Ref. No. D/074/12

Housing Zone Dinefwr

Major Settlement Glanaman/Garnant

Market Type Private Sector In 5 year supply since: 2016

Owner / Developer Jason Richards

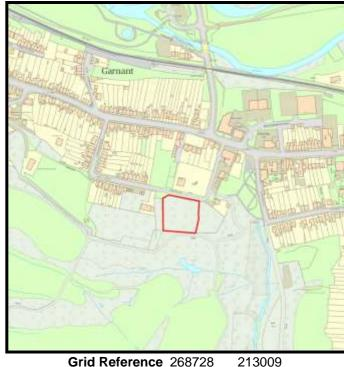
Description of development:

Planning Status:

Development Plan: Carmarthenshire LDP allocation: T3/8/h9

Application Type	Permission Date	Application No
Full	28/06/2007	E/15553
Full	16/02/2010	E/19812
Outline	15/12/2016	E/34859
	Full Full	Full 16/02/2010

The Site:



Grid Reference 268728

Site Size:

Total Area 0.27ha

Categorisation:

	Comp prior to last Study	Comp since last Study	Units Rem @ 1/4/19	U/C	2020	2021	2022	2023	2024	Cat. 3	Cat. 4
22	0	0	22	0	0	0	4	4	4	10	0

Brownfield:			Greenfield:			
	Total area	Total %	Total Area	Total %		
	0	0	0.27	100		



Base Date: 1st April 2019

LPA Ref. No. D/074/13

Site Name: Land Adjacent 13 Bishop Road, Garnant

Housing Zone Dinefwr

Major Settlement Glanaman/Garnant

Market Type Private Sector In 5 year supply since: 2016

Owner / Developer Amanda Morris Developments

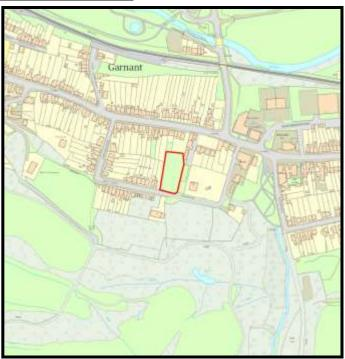
Description of development:

Planning Status:

Development Plan: Carmarthenshire LDP allocation: T3/8/h8

Planning Consent	Application Type	Permission Date	Application No
	Full	29/11/2007	E/16443
Boundary treatments	VoC	25/09/2018	E/37596

The Site:



Grid Reference 268738 21

213090

Site Size:

Total Area 0.2 ha

Categorisation:

Capacit	y Comp prior to last Study	•	Units Rem @ 1/4/19	U/C	2020	2021	2022	2023	2024	Cat. 3	Cat. 4
8	0	0	8	0	0	4	4	0	0	0	0

<u>Brownfield</u>	:	Greenfield:				
Total area	Total %	Total Area	Total %			
		0.2	100			



Base Date: 1st April 2019

Site Name: Cowell Road

LPA Ref. No. D/074/14

Housing Zone Dinefwr

Major Settlement Glanaman/Garnant

Market Type Private Sector In 5 year supply since:

Owner / Developer Mr H Cousins

Description of development:

Planning Status:

Development Plan: Carmarthenshire LDP allocation: T3/8/h12

Planning Consent	Application Type	Permission Date	Application No
4 bungalows	Full	28/06/2007	E/15821
5 bungalows & 1 detatched house	Full	26/04/2006	E/10439

The Site:



Grid Reference 269176 212772

Site Size:

Total Area 0.5 ha

Categorisation:

•	Comp prior to last Study	Comp since last Study	Units Rem @ 1/4/19	U/C	2020	2021	2022	2023	2024	Cat. 3	Cat. 4
10	5	0	5	0	0	0	0	0	0	5	0

	<u>Brownfield</u>	• •	Greenfield:			
Total area		Total %	Total Area	Total %		
	0	0	0.5	100		



Raven Garage, Cwmamman Road

LPA Ref. No. D/074/15

Base Date: 1st April 2019

Housing Zone Dinefwr

Major Settlement Glanaman/Garnant

Market Type Private Sector In 5 year supply since:

Owner / Developer

Description of development:

Planning Status:

Development Plan: Carmarthenshire LDP allocation: T3/8/h10

Planning Consent	Application Type	Permission Date	Application No
	Outline	28/09/2007	E/16670
The Site:			

Grid Reference 268881 21

213064

Site Size:

Garnant

Total Area 0.1 ha

Categorisation:

		Comp prior to last Study	Comp since last Study	Units Rem @ 1/4/19	U/C	2020	2021	2022	2023	2024	Cat. 3	Cat. 4
	5	0	0	5	0	0	0	0	0	0	5	0

<u>Brownfield</u>	•	<u>Greenfield:</u>			
Total area	Total %	Total Area	Total %		
0.1	100				



Glanamman CP School, Cwmamman Road SA18 1DZ

LPA Ref. No. D/074/17

Base Date: 1st April 2019

Housing Zone Dinefwr

Major Settlement Glanaman/Garnant

Market Type Private Sector In 5 year supply since: 2014

Owner / Developer Mr E Thomas

Description of development:

Planning Status:

Development Plan: Carmarthenshire LDP allocation: T3/8/h14

Planning Consent	Application Type	Permission Date	Application No
7 dwellings & 12 flats	Full	20/08/2012	E/24404

The Site:

Categorisation:

New site 2014. The applicant has submitted a number of applications to discharge the conditions of application E/24404.

Forecast Completions

Capacity	Comp prior to last Study	_	Units Rem @ 1/4/19	U/C	2020	2021	2022	2023	2024	Cat. 3	Cat. 4	
19	12	0	7	0	3	4	0	0	0	0	0	



Grid Reference 267401 213589

Site Size:

Total Area 0.3 ha

	Brownfield		Greenfield:				
Total area		Total %	Total Area	Total %			
	0.3	100	0	0			



Base Date: 1st April 2019

Site Name: Land rear of Day Centre, corner of Cwmamman Road & Folland Road LPA Ref. No. D/074/18

Housing Zone Dinefwr

Glanaman/Garnant **Major Settlement**

Market Type Private Sector In 5 year supply since:

Owner / Developer CCC

Description of development:

Planning Status:

Development Plan: Carmarthenshire LDP allocation: T3/8/h11

Planning Consent	Application Type Permission Date	Application No
		0
The Site:		



Grid Reference 268840

213196

Site Size:

Total Area 0.1 ha

Categorisation:

Canaaitu	Camp maias	Comm olmos	Unite Dem	LUC	0000	0004	0000	0000	0004	C-4 2	C-4 4
		Comp since		U/C	2020	2021	2022	2023	2024	Cat. 3	Cat. 4
	to last Study	last Study	@ 1/4/19								
5	0	0	5	0	0	0	0	0	0	5	0

<u>Brownfield</u>	:	Greenfield:	
Total area	Total %	Total Area	Total %
		0.1	100



R/O Maesycrug, Llandeilo Road

LPA Ref. No. D/077/01

Base Date: 1st April 2019

Housing Zone Dinefwr

Major Settlement Gorslas

Market Type Private Sector In 5 year supply since:

Owner / Developer Mrs E Humphreys

Description of development:

Planning Status:

Development Plan: Carmarthenshire LDP allocation: GA3/h42

Planning Consent	Application Type	Permission Date	Application No
7 dwellings	Outline	04/05/2006	E/11921
Renewal of E/11921	Outline	02/07/2009	E/21021

The Site:

Site has been accidentally omitted from previous years studies.

last Study

0

Comp since Units Rem

@ 1/4/19



Site Size:

Total Area 0.39ha

Categorisation:

Capacity Comp prior

to last Study

0

Forecast Completions U/C 2023 2024 Cat. 3 Cat. 4 2020 2021 2022 0 0 0 0 0 0 0

Brownfield:			Greenfield:			
	Total area	Total %	Total Area	Total %		



Base Date: 1st April 2019

Site Name: Adj A476 Castell y Rhingyll

LPA Ref. No. D/077/02

Housing Zone Dinefwr

Major Settlement Gorslas

Market Type Private Sector In 5 year supply since: 2016

Owner / Developer Mr S Williams

Description of development:

Planning Status:

Development Plan: Carmarthenshire LDP allocation: GA3/h40

Planning Consent	Application Type	Permission Date	Application No
Residential development	Outline	27/03/2008	E/18246
9 dwellings	RM	29/10/2008	E/19496
9 dwellings	RM	02/07/2009	E/21056

The Site:



Grid Reference 257802

214776

Site Size:

Total Area 0.3 ha

Categorisation:

•	Comp prior to last Study	Comp since last Study	Units Rem @ 1/4/19	U/C	2020	2021	2022	2023	2024	Cat. 3	Cat. 4
9	4	0	5	2	3	0	0	0	0	0	0

<u>Brownfield</u>		Greenfield:	-
Total area	Total %	Total Area	Total %
0	0	0.3	100



Site Name: Llandeilo Northern Quarter (formerly Glynceirch)

LPA Ref. No. D/091/01

Base Date: 1st April 2019

Housing Zone Dinefwr

Major Settlement Llandeilo

Market Type Private Sector In 5 year supply since: 2016

Owner / Developer Thomas Trefin / Carmarthenshire County Council

Description of development:

Planning Status:

Development Plan: Carmarthenshire LDP allocation: T2/2/h1

Planning Consent	Application Type	Permission Date	Application No
	Outline	08/08/1990	14708/88
	Outline	06/07/1990	14711/88

The Site:

This site combines 3 seperate proformas included in previous years - Glynceirch (ref: D/091/01), Glynceirch (additional CUDP allocation) (ref: D/091/02) & Land off Carmarthen Road, Pencrug (ref: D/091/03). A Planning & Development Brief has been adopted for the site & marketing of part of the site is due to commence shortly.

Categorisation: Forecast Completions

Cap		Comp prior to last Study	Comp since last Study	Units Rem @ 1/4/19	U/C	2020	2021	2022	2023	2024	Cat. 3	Cat. 4
2	215	0	0	215	0	0	0	0	15	30	170	0



Grid Reference 262980 223010

Site Size:

Total Area 10.4ha

<u>Brownfield</u>	• •	<u>Greenfield:</u>		
Total area	Total %	Total Area	Total %	
0	0	10.4	100	



Base Date: 1st April 2019

Site Name: Caeglas, Ffairfach

LPA Ref. No. D/091/07

Housing Zone Dinefwr

Major Settlement Llandeilo

Market Type Private Sector In 5 year supply since: 2016

Owner / Developer

Description of development:

Planning Status:

Development Plan: Carmarthenshire LDP allocation: T2/2/h5

Planning Consent	Application Type Permission Date Application No
	-
The Site:	

Grid Reference 263023

220813

Site Size:

Total Area 1.98ha

Categorisation:

						. 					
	Comp prior to last Study	Comp since last Study	Units Rem @ 1/4/19	U/C	2020	2021	2022	2023	2024	Cat. 3	Cat. 4
25	0	0	25	0	0	0	0	5	5	15	0

<u>Brownfield</u>		Greenfield:					
Total area	Total %	Total Area	Total %				
0	0	1.98	100				



Base Date: 1st April 2019

Site Name: Land at Thomas Terrace

LPA Ref. No. D/091/08

Housing Zone Dinefwr

Major Settlement Llandeilo

Market Type Private Sector In 5 year supply since: 2016

Owner / Developer Moelfre Developments

Description of

5 dwellings

development:

Planning Status:

Development Plan: Carmarthenshire LDP allocation: T2/2/h4

Planning Consent	Application Type	Permission Date	Application No
	Outline	08/02/2006	E/11917
5 dwellings - not yet determined	Full		E/33383

The Site:



Grid Reference 263257 222857

Site Size:

Total Area 0.07ha

Categorisation:

Capaci	to last Study	•	Units Rem @ 1/4/19	U/C	2020	2021	2022	2023	2024	Cat. 3	Cat. 4
5	0	0	5	0	2	3	0	0	0	0	0

<u>Brownfield</u>	• •	Greenfield:					
Total area	Total %	Total Area	Total %				



Cwrt y Felin, The Old Tannery, Rhosmaen

Base Date: 1st April 2019

224009

Housing Zone Dinefwr

Major Settlement Llandeilo

Market Type Private Sector In 5 year supply since: 2011

Owner / Developer Ms Dorothy Gordon

Description of development:

Planning Status:

Development Plan: Carmarthenshire LDP allocation: T2/2/h6

21/02/2011	E/23332
00/44/0000	
06/11/2008	E/20008
10/04/2014	E/29639
	E/35357

The Site:

Site was granted on appeal. A pre-application submission has been made on a revised scheme.

Grid Reference 264012

Site Size:

Total Area 0.37ha

Categorisation: Forecast Completions

_						i Oi Cous	COMPR	5610113				
		Comp prior to last Study	Comp since last Study	Units Rem @ 1/4/19	U/C	2020	2021	2022	2023	2024	Cat. 3	Cat. 4
	6	0	0	6	0	0	3	3	0	0	0	0

Brownfield	•	Greenfield:				
Total area	Total %	Total Area	Total %			
0.37	100	0	0			

LPA Ref. No. D/091/09





The Old Creamery, Ffairfach

LPA Ref. No. D/091/11

Base Date: 1st April 2019

Housing Zone Dinefwr

Major Settlement Llandeilo

Market Type Private Sector In 5 year supply since: 2013

Owner / Developer VH & RL Moseley

Description of development:

Planning Status:

Development Plan: Carmarthenshire LDP allocation: w/f

		i eminosion date	Application No
	Outline	03/10/2012	E/14983
Extend period	VoC	12/10/2016	E/32816
Conversion of buildings to 4 units	Full	28/11/2018	E/36658

The Site:

New site 2013 Study.

Grid Reference 262870 221124

Site Size:

Ffairfach

Total Area 0.2 ha

Categorisation: Forecast Completions

Capac	ty Comp prior to last Study	•	Units Rem @ 1/4/19	U/C	2020	2021	2022	2023	2024	Cat. 3	Cat. 4
7	0	0	7	0	4	3	0	0	0	0	0

<u>Brownfield</u>	•	Greenfield:				
Total area	Total %	Total Area	Total %			
0.2	100	0	0			



Base Date: 1st April 2019

Site Name: Land opposite Pantglas

LPA Ref. No. D/091/12

Housing Zone Dinefwr

Major Settlement Llandeilo

Market Type Private Sector In 5 year supply since: 2015

Owner / Developer

Description of development:

Planning Status:

Development Plan: Carmarthenshire LDP allocation: T2/2/h2

Planning Consent	Application Type Permission Date Application No
	0

The Site:

New LDP site



Grid Reference 263289

Site Size:

Total Area 0.5 ha

Categorisation: **Forecast Completions**

	Comp prior to last Study	Comp since last Study	Units Rem @ 1/4/19	U/C	2020	2021	2022	2023	2024	Cat. 3	Cat. 4
6	0	0	6	0	0	0	0	3	3	0	0

<u>Brownfield</u>	:	Greenfield:					
Total area	Total %	Total Area	Total %				
		0.5	100				



Base Date: 1st April 2019

Site Name: Land north of Pantglas

LPA Ref. No. D/091/13

Housing Zone Dinefwr

Major Settlement Llandeilo

Market Type Private Sector In 5 year supply since: 2015

Owner / Developer

Description of development:

Planning Status:

Development Plan: Carmarthenshire LDP allocation: T2/2/h3

Comp since Units Rem

@ 1/4/19

6

last Study

0

Planning Consent	Application Type Permission	Date Application No
4 dwellings - not yet determined	Full	E/37499

The Site:

6

New LDP site

Grid Reference 263334 223632

Site Size:

Total Area 0.3 ha

Categorisation:

Capacity Comp prior

to last Study

0

Forecast Completions U/C 2023 2024 Cat. 3 Cat. 4 2020 2021 2022 0 0 0 0 3 3 0 0

<u>Brownfield</u>	•	<u>Greenfield:</u>	
Total area	Total %	Total Area	Total %
		0.3	100



Base Date: 1st April 2019

LPA Ref. No. D/092/05

Housing Zone Dinefwr

Llandovery Major Settlement

Market Type Private Sector In 5 year supply since: 2013

Danycrug

Owner / Developer LR & HM Lewis & IT Lewis

Description of development:

Planning Status:

Development Plan: Carmarthenshire LDP allocation: T2/3/h1

Planning Consent	Application Type	Permission Date	Application No
VoC - ext of time	VoC	06/10/2010	E/16328
Residential - renewal of P6/1/548/95	Outline	01/07/1998	E/746 & E/770
Residential - renewal of E/02832	Outline	18/08/2004	E/06897
residential - renewal of E/00770	Outline	27/09/2001	E/02832
61 dwellings	Full	17/09/2014	E/26681
residential	Full	27/06/2013	E/26681

The Site:

First outline consent granted on 24/09/1991 (Ref:16150/89). Conditions are being discharged on application E/26681 (E/34916 - conditions 7,8 & 13, approved 17/1/17). An application has been received to discharge conditions of E/26681. E/37525 - Certificate of lawful use granted for commencement of works 15/8/18.

Categorisation:

Categorisation:						Forecast Completions					
Capacity	Comp prior	Comp since	Units Rem	U/C	2020	2021	2022	2023	2024	Cat. 3	Cat. 4
	to last Study	last Study	@ 1/4/19								
61	0	0	61	0	6	10	10	10	10	15	0



Grid Reference 277200 34400

Site Size:

Total Area 4.80ha

Brownfield	• •	Greenfield:					
Total area	Total %	Total Area	Total %				
0	0	5	100				



Base Date: 1st April 2019

Site Name: New Road

LPA Ref. No. D/092/07

Housing Zone Dinefwr

Major Settlement Llandovery

Market Type Private Sector In 5 year supply since: 2015

Owner / Developer S Burrows

Description of development:

Planning Status:

Development Plan: Carmarthenshire LDP allocation: T2/3/h2

Planning Consent	Application Type Permiss	sion Date Application No
Construct 6 dwellings - awaiting signing S106	Outline	E/25765

The Site:

New Site 2015

Grid Reference 276656 23

234674

LLANYN

Site Size:

Total Area 0.16ha

Categorisation:

Cap		Comp prior to last Study	Comp since last Study	Units Rem @ 1/4/19	U/C	2020	2021	2022	2023	2024	Cat. 3	Cat. 4
	6	0	0	6	0	0	0	3	3	0	0	0

Brownfield	• •	Greenfield:	-
Total area	Total %	Total Area	Total %
0.40	400		
0.16	100		



Base Date: 1st April 2019

Site Name: Ysgol Pantycelyn LPA Ref. No. D/092/08

Housing Zone Dinefwr

Major Settlement Llandovery

Market Type Private Sector In 5 year supply since: 2016

Owner / Developer CCC

Description of development:

Planning Status:

Development Plan: Carmarthenshire LDP allocation: T2/3/MU1

Planning Consent	Application Type Permission Date Application No
	0

The Site:

A commitment has been made to use the site for the relocation of a primary school, for this reason the capacity is at 0 as housing will no longer be delivered on the site. A planning application is currently being assessed for this proposal (E/38310). A pre-application has been received for 4 dwellings on part of the site.

Categorisation:

<u> </u>	outogo.ioution.						Forecast Completions				
	Comp prior to last Study	Comp since last Study	Units Rem @ 1/4/19	U/C	2020	2021	2022	2023	2024	Cat. 3	Cat. 4
0	0	0	0	0	0	0	0	0	0	0	0

Forecast Completions



Grid Reference 276554

Site Size:

Total Area 2.7 ha

<u>Brownfield</u>	• •	Greenfield:					
Total area	Total %	Total Area	Total %				



Site Name: Encs 5936 and 4924 Adj Primary School SA18 3AZ LPA Ref. No. D/093/04

Base Date: 1st April 2019

Housing Zone Dinefwr

Major Settlement Llandybie

Market Type **Private Sector** In 5 year supply since: 2003

Owner / Developer HRW

Description of development:

Planning Status:

Development Plan: Carmarthenshire LDP allocation: GA3/h31

Planning Consent	Application Type	Permission Date	Application No
33 houses & bungalows (HRW Contracting)	Full	06/07/2006	E/09308
	Outline	23/11/1995	638/95
Housing development	Outline	13/05/2004	AM/04508
1 dwelling (Gwenlais Devpts)	Full	20/04/2010	E/22540
Plot 19	Full	26/06/2013	E/28158
4 dwellings	Full	24/05/2012	E/26446

The Site:

Further applications: E/37078 - 2 dwellings granted 29/5/18.

Grid Reference 261589 215357

Llandybie

Site Size:

Total Area 1.80ha

Categorisation: **Forecast Completions**

(•	Comp prior to last Study	Comp since last Study	Units Rem @ 1/4/19	U/C	2020	2021	2022	2023	2024	Cat. 3	Cat. 4
	33	30	0	3	2	1	0	0	0	0	0	0

<u>Brownfield:</u>		Greenfield:					
Total area	Total %	Total Area	Total %				
0	0	1.8	100				



Land off Llys y Nant, Llandybie

LPA Ref. No. D/093/06

Base Date: 1st April 2019

Housing Zone Dinefwr

Major Settlement Llandybie

Market Type Private Sector In 5 year supply since: 2009

Owner / Developer Mrs MM James **Description of** Self build plots.

development:

Planning Status:

Development Plan: Carmarthenshire LDP allocation: GA3/h29

Planning Consent	Application Type	Permission Date	Application No
Residential development (Mrs MM James)	Outline	19/03/2009	E/18984
	RM	27/01/2011	E/24093
Plot 6	RM	06/08/2013	E/28139
Plot 6	Full	19/02/2016	E/33234
Plot 15	Full	18/04/2016	E/33272
Plot 8	Full	07/10/2016	E/34034

The Site:

Further applications: E/34035 (Plot 9) approved 12/10/16; E/35529 (plot 4); E/35528 (Plot 12, 13 &14) approved 6/10/17; E/35529 (Plot 4) approved 17/7/17; E/37462 (Plot 2) approved 28/9/18.

Categorisation: **Forecast Completions**

_	*											
		Comp since last Study	Units Rem @ 1/4/19	U/C	2020	2021	2022	2023	2024	Cat. 3	Cat. 4	
9	0	1	8	1	2	3	2	0	0	0	0	



Grid Reference 261990

Site Size:

Total Area 0.7 ha

Brownfield	• •	Greenfield:				
Total area	Total %	Total Area	Total %			
0	0	0.7	100			



Land off Kings Acre, Kings Road

Base Date: 1st April 2019

Housing Zone Dinefwr

Major Settlement Llandybie

Market Type **Private Sector** In 5 year supply since: 2012

Owner / Developer Fisher Estates **Description of** 22 dwellings

development:

Planning Status:

Development Plan: Carmarthenshire LDP allocation: GA3/h30

Planning Consent	Application Type	Permission Date	Application No
22 dwellings	Full	29/07/2011	E/15577

The Site:

An extension to Kings Road site which was completed in 2007. Planning permission E/15577 has commenced, and the application is valid in perpetuity.

Categorisation: **Forecast Completions**

Ca	•	Comp prior to last Study	Comp since last Study	Units Rem @ 1/4/19	U/C	2020	2021	2022	2023	2024	Cat. 3	Cat. 4
	22	0	0	22	0	0	0	0	0	0	22	0



LPA Ref. No. D/093/07

Grid Reference 262000 215400

Site Size:

Total Area 0.8 ha

Brownfield		Greenfield:					
Total area	Total %	Total Area	Total %				
0	0	0.8	100				



Base Date: 1st April 2019

Site Name: 10 Gelli Road SA18 3YL LPA Ref. No. D/093/09

Housing Zone Dinefwr

Major Settlement Llandybie

Market Type Private Sector In 5 year supply since: 2012

Owner / Developer RIT & DCJ Watts

Description of

5 dwellings

development:

Planning Status:

Development Plan: Carmarthenshire LDP allocation: w/f

Planning Consent	Application Type	Permission Date	Application No
Residential development	Outline	29/03/2012	E/25678
5 dwellings	Full	24/05/2016	E/32225

The Site:



Grid Reference 262028 214795

Site Size: **Total Area**

0.3 ha

Categorisation:

Categorisation:					Forecast Completions						
	Comp prior to last Study	Comp since last Study	Units Rem @ 1/4/19	U/C	2020	2021	2022	2023	2024	Cat. 3	Cat. 4
5	3	0	2	2	0	0	0	0	0	0	0

Brownfield	• •	Greenfield:					
Total area	Total %	Total Area	Total %				
0	0	0.3	100				



Major Settlement

Joint Housing Land Availability Study: Site Proforma

In 5 year supply since: 2015

LPA Ref. No. D/093/10

Llandybie

Base Date: 1st April 2019

Housing Zone

Llandybie

Site Name:

Land adjacent to Maesypiode

Dinefwr

Market Type Private Sector

Owner / Developer Mr L McDonald

Description of development:

Planning Status:

Development Plan: Carmarthenshire LDP allocation: GA3/h32

Planning Consent	Application Type Permission Date Application No
	-

The Site:

New LDP site

Grid Reference 261496 215235

Site Size:

Total Area 2 ha

Categorisation:

	Comp prior to last Study	Comp since last Study	Units Rem @ 1/4/19	U/C	2020	2021	2022	2023	2024	Cat. 3	Cat. 4
42	0	0	42	0	0	0	0	10	10	22	0

<u>Brownfield</u>	•	Greenfield:					
Total area	Total %	Total Area	Total %				
		2	100				



Land at Maespiode SA18 3YS

Housing Zone Dinefwr

Major Settlement Llandybie

Market Type **Public Sector** In 5 year supply since: 2017

Owner / Developer CCC

Description of 8 no semi-detached houses

development:

Planning Status:

Development Plan: Carmarthenshire LDP allocation: w/f

Planning Consent	Application Type	Permission Date	Application No
8 dwellings	Full	21/03/2017	E/34720

The Site:



Base Date: 1st April 2019

LPA Ref. No. D/093/11

Grid Reference 261467

Site Size:

Total Area 0.2 ha

Categorisation:

Capacit	y Comp prior to last Study	•	Units Rem @ 1/4/19	U/C	2020	2021	2022	2023	2024	Cat. 3	Cat. 4
8	0	0	8	0	8	0	0	0	0	0	0

<u>Brownfield</u>	•	Greenfield:						
Total area	Total %	Total Area	Total %					



Adj Valley View (SA32 7TG)

LPA Ref. No. D/099/01

Base Date: 1st April 2019

Housing Zone

Dinefwr

Major Settlement

Llanfynydd

Market Type

Private Sector

In 5 year supply since: 2016

Owner / Developer Mr TJ, Mrs EE, Mr CP & Mrs EM Davies **Description of**

development:

Planning Status:

Development Plan: Carmarthenshire LDP allocation: SC41/h1

Planning Consent	Application Type	Permission Date	Application No
to extend period to submit RM	VoC	22/08/2012	E/26807
12 detatched	Outline	03/04/2008	E/18174
RM - Access Road	RM	22/04/2009	E/20700
RM - 12 detatched & 1 pair of semi-detatched	RM	18/11/2015	E/32536

The Site:

The applicant has begun discharging conditions.

Grid Reference 255800 227300

Site Size:

Llanfynydd

Total Area 1.1 ha

Categorisation:

	Comp prior to last Study	Comp since last Study	Units Rem @ 1/4/19	U/C	2020	2021	2022	2023	2024	Cat. 3	Cat. 4
13	0	0	13	0	2	2	2	2	2	3	0

<u>Brownfield</u>		Greenfield:	
Total area	Total %	Total Area	Total %
0	0	1.1	100



Base Date: 1st April 2019

Site Name: Adj Rhyd y Fro

LPA Ref. No. D/100/03

Housing Zone Dinefwr

Major Settlement Llangadog

Market Type Private Sector In 5 year supply since: 2016

Owner / Developer

Description of development:

Planning Status:

Development Plan: Carmarthenshire LDP allocation: T3/10/h1

Planning Consent	Application Type Permission Date	Application No
		-

The Site:

A new car park for the school has been built on part of the site, therfore the total numbers on the site has been reduced to 20.

Categorisation: Forecast Completions

_				i orecast completions								
•		Comp prior to last Study	Comp since last Study	Units Rem @ 1/4/19	U/C	2020	2021	2022	2023	2024	Cat. 3	Cat. 4
	20	0	0	20	0	0	0	0	5	7	15	0



Grid Reference 270939 228441

Site Size:

Total Area 1.5 ha

	Brownfield		Greenfield:					
Total area		Total %	Total Area	Total %				
		70		70				
	0	0	0.8	100				



Base Date: 1st April 2019

Site Name: Land adjacent Dolau Llan

LPA Ref. No. D/115/01

Housing Zone Dinefwr

Major Settlement Llansawel

Market Type Private Sector In 5 year supply since: 2015

Owner / Developer

Description of development:

Planning Status:

Development Plan: Carmarthenshire LDP allocation: SC25/h1

Planning Consent	Application Type Permission Date Application No
	0

The Site:

New LDP site

Grid Reference 262275 236444

Site Size:

Total Area 0.5 ha

Llansawel

Categorisation:

					. O. OOGO	COMPR	,,,,,,,							
	Comp prior to last Study	Comp since last Study	Units Rem @ 1/4/19	U/C	2020	2021	2022	2023	2024	Cat. 3	Cat. 4			
5	0	0	5	0	0	0	0	2	3	0	0			

<u>Brownfield</u>	•	Greenfield:					
Total area	Total area Total %	Total Area	Total %				
		0.5	100				



Base Date: 1st April 2019

Site Name: Land adjacent Maesybryn

LPA Ref. No. D/122/01

Housing Zone Dinefwr

Major Settlement

Maesybont

Market Type Private Sector In 5 year supply since: 2016

Owner / Developer

Description of development:

Planning Status:

Development Plan: Carmarthenshire LDP allocation: SC34/h6

Planning Consent	Application Type Permission Date Application No
	-
The Site:	

Grid Reference 255557

216799

Site Size:

Total Area

0.7 ha

Categorisation:

Canad	ity Comp prior	Comp since	Units Rem	U/C	2020	2021	2022	2023	2024	Cat. 3	Cat 4
Capac	to last Study	•	@ 1/4/19	0.0	2320	2021		2020	2024		
6	0	0	6	0	0	0	0	0	0	6	0

<u>Brownfield</u>	•	Greenfield:					
Total area	Total %	Total Area	Total %				
0	0	5	100				



Base Date: 1st April 2019

Site Name: Land adjacent Nant Yr Allt

LPA Ref. No. D/125/01

Housing Zone Dinefwr

Major Settlement Milo

Market Type Private Sector In 5 year supply since: 2008

Owner / Developer

Description of development:

Planning Status:

Development Plan: Carmarthenshire LDP allocation: SC34/h7

Application Type	Permission Date	Application No
Full	08/06/2011	E/24646
Full	26/03/2008	E/18298
Outline	08/04/2009	E/20606
Full	15/10/2010	E/23610
Full	21/09/2015	E/32452
	Full Full Outline Full	Full 26/03/2008 Outline 08/04/2009 Full 15/10/2010



A self-build site that is nearing completion.



Grid Reference 259774

Site Size:

Total Area 0.5 ha

Categorisation: **Forecast Completions**

	Comp prior to last Study	Comp since last Study	Units Rem @ 1/4/19	U/C	2020	2021	2022	2023	2024	Cat. 3	Cat. 4
5	4	0	1	1	0	0	0	0	0	0	0

Brownfield	• •	Greenfield:					
Total area	Total %	Total Area	Total %				
0	0	0.5	100				



Former Nantygroes School

LPA Ref. No. D/125/02

Base Date: 1st April 2019

Housing Zone

Dinefwr

Major Settlement Milo

Market Type Private Sector In 5 year supply since:

Owner / Developer CCC

Description of DEMOLITION OF EXISTING SCHOOL TO BE REPLACED WITH A RESIDENTIAL

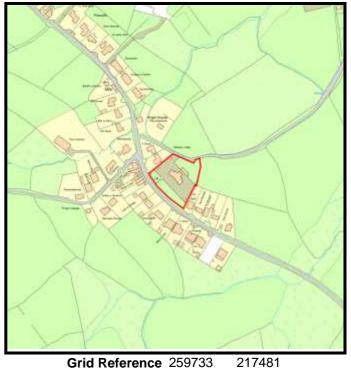
development: DEVELOPMENT OF 7 NO. 2 STOREY DWELLINGS

Planning Status:

Development Plan: Carmarthenshire LDP allocation: w/f

Planning Consent	Application Type	Permission Date	Application No
	Outline	19/04/2017	E/34580

The Site:



Grid Reference 259733

Site Size:

Total Area 0.4 ha

Categorisation:

Capaci	ty Comp prior to last Study	•	Units Rem @ 1/4/19	U/C	2020	2021	2022	2023	2024	Cat. 3	Cat. 4
7	0	0	7	0	0	3	4	0	0	0	0

Brownfield	•	Greenfield:						
Total area	Total %	Total Area	Total %					



Base Date: 1st April 2019

Site Name: Rear of former Joinery, Station Road

LPA Ref. No. D/128/04

Housing Zone Dinefwr

Major Settlement Nantgaredig

Market Type Private Sector In 5 year supply since:

Owner / Developer

Description of development:

Planning Status:

Development Plan: Carmarthenshire LDP allocation: SC32/h2

Planning Consent	Application Type	Permission Date	Application No
			0

The Site:

Categorisation:

A pre-application has been submitted on the site for 30 dwellings by an agent on behalf of a local developer.

Forecast Completions

		Torecast completions									
	Comp prior to last Study	Comp since last Study	Units Rem @ 1/4/19	U/C	2020	2021	2022	2023	2024	Cat. 3	Cat. 4
30	0	0	30	0	0	0	0	15	15	0	0



Grid Reference 249486 221027

Site Size:

Total Area 1.5 ha

<u>Brownfield</u>	:	Greenfield:					
Total area	Total %	Total Area	Total %				
		1.5	100				



Base Date: 1st April 2019

Site Name: Caebach Villa, Penybanc

LPA Ref. No. D/144/01

Housing Zone Dinefwr

Major Settlement Penybanc

Market Type Private Sector In 5 year supply since: 2007

Owner / Developer

Description of development:

Planning Status:

Development Plan: Carmarthenshire LDP allocation: SC30/h2

Planning Consent	Application Type	Permission Date	Application No
5 detatched dwellings (Harrison Stubbs Partnership	Outline	23/02/2007	E/12706
5 detatched dwellings (Celtic Projects)	RM	31/01/2008	E/17785
ONE RESIDENTIAL DWELLING	Outline	24/01/2017	E/34841

The Site:

Development is underway on the site.

Grid Reference 261573 224047

Site Size:

Total Area 0.23ha

Categorisation: Forecast Completions

Capa	Comp prior to last Study	Comp since last Study	Units Rem @ 1/4/19	U/C	2020	2021	2022	2023	2024	Cat. 3	Cat. 4
5	3	0	2	1	1	0	0	0	0	0	0

Brownfield Total area		Greenfield: Total Area	Total %
0	0	0.23	100



Adj Clos y Cwm, Waterloo Road

LPA Ref. No. D/146/01

Base Date: 1st April 2019

Housing Zone

Dinefwr

Owner / Developer Mrs C Broughton

Major Settlement

Penygroes/Gorsddu

Market Type

Private Sector

In 5 year supply since: 2007

Description of

development:

Planning Status:

Development Plan: Carmarthenshire LDP allocation: GA3/36

Planning Consent	Application Type	Permission Date	Application No
1 plot	Full	24/06/2010	E/22764
Residential development - 33 bungalows (Grove Deve	Full	10/10/2002	GW/01682
Housing (Goldfinch Properties)	Outline	08/08/2000	E/02111

The Site:



Site Size:

Total Area

1.63ha

Categorisation:

Capac	ity Comp prior to last Study	•	Units Rem @ 1/4/19	U/C	2020	2021	2022	2023	2024	Cat. 3	Cat. 4
36	32	0	4	0	0	2	2	0	0	0	0

Brownfield		Greenfield:		
Total area	Total %	Total Area	Total %	
	70		70	
0	0	1.63	100	



Land adjacent Pant y Blodau

on nousing Land Availability Study. Site Proforma

LPA Ref. No. D/146/03

Base Date: 1st April 2019

Housing Zone Dinefwr

Major Settlement Penygroes/Gorsddu

Market Type Private Sector In 5 year supply since: 2013

Owner / Developer Compton Group / Ballard Homes

Description of 79 dwellings, incl 8 affordables

development:

Planning Status:

Development Plan: Carmarthenshire LDP allocation: GA3/h35

Planning Consent	Application Type	Permission Date	Application No
79 dwellings	Full	14/04/2015	E/29910

The Site:

The site is allocated in the LDP for 90, but planning permission has been granted for 79. Conditions are being discharged

Categorisation: Forecast Completions

				1 010000 00111p10110110							
•	Comp prior to last Study	Comp since last Study	Units Rem @ 1/4/19	U/C	2020	2021	2022	2023	2024	Cat. 3	Cat. 4
79	0	0	79	0	10	20	20	20	9	0	0



Grid Reference 258507 212977

Site Size:

Total Area 2.71ha

Brownfield	• •	Greenfield:		
Total area	Total %	Total Area	Total %	
			70	
0	0	2.71	100	



Site Name: Land at Waterloo Road (Remaining Land)

LPA Ref. No. D/146/06

Base Date: 1st April 2019

Housing Zone Dinefwr

Penygroes/Gorsddu **Major Settlement**

Market Type Private Sector In 5 year supply since: 2017

Owner / Developer Delane Developments

Description of development:

Planning Status:

Development Plan: Carmarthenshire LDP allocation: GA3/h38

Full	31/07/2012	E/25854
Full	18/05/2015	E/31873
Full	01/10/2015	E/32483

The Site:

Remaining area of permission E/25854 which has partly been completed.

Grid Reference 258948

212234

Site Size:

Total Area 0.4 ha

Categorisation:

Categori		Forecast Completions									
Capacity	Comp prior	Comp since	Units Rem	U/C	2020	2021	2022	2023	2024	Cat. 3	Cat. 4
	to last Study	last Study	@ 1/4/19								
15	2	3	10	8	2	0	0	0	0	0	0

<u>Brownfield</u>		Greenfield:	
Total area	Total %	Total Area	Total %
0	0	0.4	100



LPA Ref. No. D/146/07

Site Name: OS 4556, 5359 & 5756 Norton Road / Grovehill Park

Housing Zone Dinefwr

Penygroes/Gorsddu **Major Settlement**

Market Type **Private Sector** In 5 year supply since: 2001

Owner / Developer Julian Jenkins

Description of development:

Planning Status:

Development Plan: Carmarthenshire LDP allocation: GA3/h41 (part), part outside

Planning Consent	Application Type	Permission Date	Application No
Amended site layout (28 dwellings)	Reserved Matters	12/03/1981	D4/7983
Residential development - amendment to P6/17/6543	Full	21/12/2006	E/14264
Plots 12 & 14	Full	21/02/2012	E/25971
Plots 10, 11 & 13	Full	17/05/2012	E/26335
Plot 15	Full	17/05/2012	E/26334
Plots 10, 11 & 13	Full	17/05/2012	E/26335

The Site:



Base Date: 1st April 2019

Grid Reference 257515 213570

Site Size:

Total Area 2.00ha

Categorisation:

(Comp prior to last Study	Comp since last Study	Units Rem @ 1/4/19	U/C	2020	2021	2022	2023	2024	Cat. 3	Cat. 4
	21	20	0	1	0	1	0	0	0	0	0	0

<u>Brownfield</u>	Greenfield:						
Total area	Total %	Total Area	Total %				
0	0	2	100				



Clos y Cwm, Adj Penybont Farm

LPA Ref. No. D/146/08

Base Date: 1st April 2019

Housing Zone Dinefwr

Major Settlement Penygroes/Gorsddu

Market Type Private Sector In 5 year supply since:

Owner / Developer PW Richards, Nutech Ltd

Description of development:

Planning Status:

Development Plan: Carmarthenshire LDP allocation: GA3/h37

Planning Consent	Application Type	Permission Date	Application No
17 dwellings (amend to E/14263)	Full	08/02/2008	E/18054
	Full	11/01/1990	16287/89
	Full	27/02/1990	16583
16 dwellings (Mr A Azad)	Full	12/05/2005	E/09578
17 starter homes (amend to E/11394)	Full	19/10/2006	E/14263

The Site:

Mixed starter homes and bungalow site no change since 97. Increased site capacity by 5 units in application E/09578 for 23 units.

Categorisation: Forecast Completions

	Comp prior to last Study	Comp since last Study	Units Rem @ 1/4/19	U/C	2020	2021	2022	2023	2024	Cat. 3	Cat. 4
38	33	0	5	0	0	0	0	0	0	5	0



Grid Reference 258710 212408

Site Size:

Total Area 1.50ha

<u>Brownfield</u>	•	Greenfield:	
Total area	Total %	Total Area	Total %
0	0	1.2	100



Base Date: 1st April 2019

Site Name: Emlyn Brickworks Site

LPA Ref. No. D/146/09

Housing Zone Dinefwr

Major Settlement Penygroes/Gorsddu

Market Type Private Sector In 5 year supply since: 2014

Owner / Developer Parc Emlyn Developments

Description of development:

Planning Status:

Development Plan: Carmarthenshire LDP allocation: GA3/MU2

Planning Consent	Application Type	Permission Date	Application No
VoC - ext time (Parc Emlyn Developments Ltd)	VoC	20/10/2010	E/23534
Mixed use development inc residential (Protex Corp	Outline	22/08/2007	E/16744
Mixed use development inc residential (Protex Corp	VoC	22/08/2007	E/16745
VoC - ext time (Eastman Management)	VoC	30/06/2009	E/21059
9 3bed bungalows (Parc Emlyn Devpts)	Full	01/03/2013	E/26842
Phase 2 - 70 dwellings - granted subj S106	Full		E/32720

The Site:

Phase 1 of mixed development. Discussions have been undertaken with a developer (Low Carbon Solutions) who are interested in developing the whole site, starting with phase 2.

Categorisation: Forecast Completions

•	Comp prior to last Study	Comp since last Study	Units Rem @ 1/4/19	U/C	2020	2021	2022	2023	2024	Cat. 3	Cat. 4
250	9	0	241	0	0	15	25	25	25	151	0



Grid Reference 258000 213500

Site Size:

Total Area 2 ha

	Brownfield		Greenfield:				
Total area		Total %	Total Area	Total %			
	2	100	0	0			



Base Date: 1st April 2019

Apostolic Church, Bryn Road SA14 7PW Site Name:

LPA Ref. No. D/146/13

Housing Zone Dinefwr

Penygroes/Gorsddu **Major Settlement**

Market Type **Private Sector** In 5 year supply since: 2015

Owner / Developer Trustees of the Apostolic Church

Description of development:

Planning Status:

Development Plan: Carmarthenshire LDP allocation: w/f

Planning Consent	Application Type	Permission Date	Application No
5 houses & 2 bungalows	Full	06/11/2014	E/29632

The Site:

New site 2015.



Grid Reference 258899

213234

Site Size:

Total Area 0.27ha

Categorisation:

Capaci	to last Study	-	Units Rem @ 1/4/19	U/C	2020	2021	2022	2023	2024	Cat. 3	Cat. 4
7	0	0	7	0	2	3	2	0	0	0	0

<u>Brownfield</u>	• •	Greenfield:				
Total area	Total %	Total Area	Total %			



Land at rear of 10-12 Norton Road SA14 7RS

LPA Ref. No. D/146/14

Base Date: 1st April 2019

Housing Zone Dinefwr

Major Settlement Penygroes/Gorsddu

Market Type Private Sector In 5 year supply since: 2015

Owner / Developer Mr H Jones

Description of development:

Planning Status:

Development Plan: Carmarthenshire LDP allocation: w/f

Planning Consent	Application Type	Permission Date	Application No
6 dwellings	Outline	06/11/2014	E/30557
6 linked dwellings	RM	08/04/2016	E/32947

The Site:



Grid Reference 0

Site Size:

Total Area 1.6 ha

Categorisation:

Capacit	cy Comp prior to last Study	•		U/C	2020	2021	2022	2023	2024	Cat. 3	Cat. 4
6	0	0	6	0	2	2	2	0	0	0	0

<u>Brownfield</u>	• •	Greenfield:				
Total area	Total %	Total Area	Total %			



Site Name: Land between 123 & 137 Waterloo Road (SA14 7PU)

LPA Ref. No. D/146/15

Base Date: 1st April 2019

Housing Zone Dinefwr

Major Settlement Penygroes/Gorsddu

Market Type Private Sector In 5 year supply since: 2016

Owner / Developer Mr Ian Sutton

Description of development:

Planning Status:

Development Plan: Carmarthenshire LDP allocation: w/f

Planning Consent	Application Type	Permission Date	Application No
3 dwellings	Outline	26/01/2016	E/31762
8 dwellings	Outline	12/04/2016	E/31761
6 dwellings (on part)	Full	08/09/2017	E/35836

The Site:

New site 2016.

Grid Reference 258768 212880

Site Size:

Total Area 0.35ha

Categorisation: Forecast Completions

	Comp prior to last Study	Comp since last Study	Units Rem @ 1/4/19	U/C	2020	2021	2022	2023	2024	Cat. 3	Cat. 4
11	4	6	1	1	0	0	0	0	0	0	0

<u>Brownfield</u>	• •	Greenfield:				
Total area	Total %	Total Area	Total %			
		0.35	100			



Land off Gate Road LPA Ref. No. D/146/16

Housing Zone Dinefwr

Major Settlement Penygroes/Gorsddu

Market Type Private Sector In 5 year supply since:

Owner / Developer Bro Myrddin

Description of development:

Planning Status:

Development Plan: Carmarthenshire LDP allocation: w/f

Comp since Units Rem

@ 1/4/19

last Study

8

Planning Consent	Application Type	Permission Date	Application No
9 new dwellings	Full	07/03/2018	E/36198

U/C

0

Grid Reference 258144 214117

Base Date: 1st April 2019

Site Size:

Total Area 0.3 ha

Categorisation:

9

Capacity Comp prior

to last Study

0

The Site:

Forecast Completions
2020 2021 2022 2023 2024

0

0

0

0

	Cat. 3	Cat. 4
	0	0

Brownfield		Greenfield:				
Total area	Total %	Total Area	Total %			



Land adjacent Cresselly Arms

LPA Ref. No. D/150/01

Base Date: 1st April 2019

Housing Zone

Dinefwr

Major Settlement

Pontargothi

Market Type

Private Sector

In 5 year supply since: 2015

Owner / Developer GTJ Developments

Description of development:

Planning Status:

Development Plan: Carmarthenshire LDP allocation: SC32/h3

Planning Consent	Application Type	Permission Date	Application No
Residential development (Mr S James)	Outline	15/03/2007	E/07744
Siting of 3 residential dwellings (Aristocrcy Devp	RM	19/03/2009	E/20202
Amendment to condition 2 E/20202 - 3 dwellings	Full	03/03/2010	E/22355
15 dwellings	Outline	11/04/2014	E/22039
New access & estate road	RM	26/08/2015	E/31008
			E/38060

The Site:



Grid Reference 250650

Site Size:

Total Area

0.6 ha

Categorisation:

	Comp prior to last Study	Comp since last Study	Units Rem @ 1/4/19	U/C	2020	2021	2022	2023	2024	Cat. 3	Cat. 4
18	3	0	15	0	0	5	5	5	0	0	0

Brownfield	• •	Greenfield:				
Total area	Total %	Total Area	Total %			
0	0	1.0	100			



Base Date: 1st April 2019

Site Name: Land at Dolau Isaf

LPA Ref. No. D/165/01

Rhydcymerau

Housing Zone Dinefwr

Major Settlement Rhydcymerau

Market Type Private Sector In 5 year supply since: 2016

Owner / Developer Mr Peter Batson

Description of development:

Planning Status:

Development Plan: Carmarthenshire LDP allocation: SC25/h2

Planning Consent	Application Type	Permission Date	Application No
6 dwellings (inc 2 affordables)	Outline	20/11/2017	W/33314

The Site:

New LDP site.

Grid Reference 257631 239020

Site Size:

Total Area 0.6 ha

Categorisation:

Capacity	Comp prior to last Study	-	Units Rem @ 1/4/19	U/C	2020	2021	2022	2023	2024	Cat. 3	Cat. 4
6	0	0	6	0	0	2	2	2	0	0	0

Brownfield:			Greenfield:					
Total area Total %		Total Area	Total %					
				100				
				100				



Base Date: 1st April 2019

Site Name: Land at Golwg y Gan

LPA Ref. No. D/166/01

Housing Zone Dinefwr

Major Settlement Salem

Market Type Private Sector In 5 year supply since: 2013

Owner / Developer B Carroll

Description of development:

Planning Status:

Development Plan: Carmarthenshire LDP allocation: SC30/h3

Planning Consent	Application Type	Permission Date	Application No
Plot 1	RM	23/10/2014	E/30423
2 dwellings	Outline	06/07/2012	E/26585
Plot 2	RM	19/08/2015	E/32218

The Site:



Grid Reference 262428 22

226521

Site Size:

Total Area 2.00ha

Categorisation:

	Comp prior to last Study	Comp since last Study	Units Rem @ 1/4/19	U/C	2020	2021	2022	2023	2024	Cat. 3	Cat. 4
5	0	1	4	0	0	1	0	0	0	3	0

<u>Brownfield</u>	•	Greenfield:	
Total area	Total %	Total Area	Total %
0	0	2.0	100



Base Date: 1st April 2019

Site Name: Adj Nant y Ci Road LPA Ref. No. D/168/03

Housing Zone Dinefwr

Major Settlement Saron

Market Type Private Sector In 5 year supply since: 2005

Owner / Developer

Description of development:

Planning Status:

Development Plan: Carmarthenshire LDP allocation: GA3/h27

Planning Consent	Application Type	Permission Date	Application No
15 residential bungalows (Peter Jackson)	Outline	07/01/2005	E/08590
RM (4 dwellings)	RM	11/11/2010	E/23117
14 bung (Hendre Homes)	RM	13/08/2007	E/13862
13 bung (Hendre Homes)	RM	13/08/2007	E/13863

The Site:



Grid Reference 260161

212226

Site Size:

Total Area 1.44ha

Categorisation:

Capacit	Comp prior to last Study	•	Units Rem @ 1/4/19	U/C	2020	2021	2022	2023	2024	Cat. 3	Cat. 4
27	26	1	0	0	0	0	0	0	0	0	0

<u>Brownfield</u>	• •	Greenfield:				
Total area Total %		Total Area	Total %			
0	0	1.44	100			



Adjacent Ffynnon Dawel SA19 7XZ

LPA Ref. No. D/172/01

Base Date: 1st April 2019

Housing Zone Dinefwr

Major Settlement Talley

Market Type Private Sector In 5 year supply since: 2009

Owner / Developer E Jones

Description of development:

Planning Status:

Development Plan: Carmarthenshire LDP allocation: SC25/h3

Planning Consent	Application Type	Permission Date	Application No
4 plots	Outline	21/11/2013	E/28965
	Outline	17/04/2007	E/15572
	Outline	14/05/2008	E/09983
3 houses	Full	27/11/2008	E/19796
4 houses	RM	07/07/2016	E/33843

The Site:



Grid Reference 263600

232500

Site Size:

Total Area 0.5 ha

Categorisation:

Capacity	Comp prior to last Study	-	Units Rem @ 1/4/19	U/C	2020	2021	2022	2023	2024	Cat. 3	Cat. 4
8	1	0	7	0	0	0	0	0	0	7	0

Brownfield		Greenfield:				
Total area	Total %	Total Area	Total %			
0	0	0.5	100			



Base Date: 1st April 2019

Site Name: Adj Dyffryn Glas

LPA Ref. No. D/172/02

Housing Zone Dinefwr

Major Settlement Talley

Market Type Private Sector In 5 year supply since: 2013

Owner / Developer E Jones

Description of development:

Planning Status:

Development Plan: Carmarthenshire LDP allocation: SC25/h5

Planning Consent	Application Type Permission Date Application No
	-
The Site:	

Grid Reference 263781 232688

Site Size:

Total Area 0.4 ha

Categorisation:

Capaci	Comp prior to last Study	-	Units Rem @ 1/4/19	U/C	2020	2021	2022	2023	2024	Cat. 3	Cat. 4
8	0	0	8	0	0	0	0	0	0	8	0

<u>Brownfield</u>	•	Greenfield:				
Total area Total %		Total Area	Total %			
	70					
0	0	0.4	100			
J	J	0.7	100			



Joint Housing Land Availability Study. Site Photoni

LPA Ref. No. D/172/03

Base Date: 1st April 2019

Housing Zone Dinefwr

Major Settlement Talley

Market Type Private Sector In 5 year supply since: 2015

Land at Edwinsford Arms

Owner / Developer

Description of development:

Planning Status:

Development Plan: Carmarthenshire LDP allocation: SC25/h4

Planning Consent	Application Type	Permission Date	Application No
	Full	23/08/2011	E/18376

The Site:

New site 2015. A number of pre-application submissions have been made

Grid Reference 263573 232756

Site Size:

Talyllychau / Talley

Total Area 0.2 ha

Categorisation: Forecast Completions

Capacit	Comp prior to last Study	-	Units Rem @ 1/4/19	U/C	2020	2021	2022	2023	2024	Cat. 3	Cat. 4
9	0	0	9	0	0	3	3	3	0	0	0

Brownfield	•	Greenfield:					
Total area	Total %	Total Area	Total %				



Base Date: 1st April 2019

Site Name: Adj Y Goedlan LPA Ref. No. D/185/02

Housing Zone Dinefwr

Major Settlement Ystradowen

Market Type Private Sector In 5 year supply since:

Owner / Developer

Description of development:

Planning Status:

Development Plan: Carmarthenshire LDP allocation: SC35/h2

Planning Consent	Application Type Permission Date Application No
	-
The Site:	



Site Size:

Total Area 0.47ha

Categorisation:

	Comp prior to last Study	Comp since last Study	Units Rem @ 1/4/19	U/C	2020	2021	2022	2023	2024	Cat. 3	Cat. 4
11	0	0	11	0	0	0	0	0	0	11	0

<u>Brownfield</u>	•	Greenfield:				
Total area	Total %	Total Area	Total %			
	70					
0	0	0.42	100			
U	U	0.43	100			



Base Date: 1st April 2019

Site Name: Land at New Road LPA Ref. No. D/185/03

Housing Zone Dinefwr

Major Settlement Ystradowen

Market Type Private Sector In 5 year supply since:

Owner / Developer

Description of development:

Planning Status:

Development Plan: Carmarthenshire LDP allocation: SC35/h4

Planning Consent	Application Type	Permission Date	Application No
	Outline	29/05/1997	E/00497
The Site:			



Grid Reference 0

Site Size:

Total Area 0.33ha

Categorisation:

					o. oodo: oop.ooo						
	Comp prior to last Study	Comp since last Study	Units Rem @ 1/4/19	U/C	2020	2021	2022	2023	2024	Cat. 3	Cat. 4
9	0	0	9	0	0	0	0	0	0	9	0

<u>Brownfield</u>	•	<u>Greenfield:</u>	
Total area	Total %	Total Area	Total %
0	0	0.33	100



Base Date: 1st April 2019

Site Name: Land off Pant y Brwyn LPA Ref. No. D/185/05

Housing Zone Dinefwr

Major Settlement Ystradowen

Market Type Private Sector In 5 year supply since: 2015

Owner / Developer CCC

Description of development:

Planning Status:

Development Plan: Carmarthenshire LDP allocation: SC35/h3

Planning Consent	Application Type	Permission Date	Application No
5 bungalows	Outline	11/09/2014	E/29083

The Site:



Grid Reference 275117

Site Size:

Total Area 0.2 ha

Categorisation:

	Comp prior to last Study	Comp since last Study	Units Rem @ 1/4/19	U/C	2020	2021	2022	2023	2024	Cat. 3	Cat. 4
5	0	0	5	0	0	1	2	2	0	0	0

	<u>Brownfield</u>	• •	Greenfield:				
Total area		Total %	Total Area	Total %			
	. Otal alca	1 Otal 70	i otal Alou	1 0 tai 70			



Base Date: 1st April 2019

Site Name: Land off Frondeg Terrace

LPA Ref. No. L/001/006

Housing Zone Llanelli

Market Type Housing Association - private In 5 year supply since: 2015

Owner / Developer Pobl

Description of An application is currently being conisdered for the removal of part of the S106 that relates to

development: financial contributions relating to S/22733.

Llanelli

Planning Status:

Major Settlement

Development Plan: Carmarthenshire LDP allocation: GA2/h21

Planning Consent	Application Type	Permission Date	Application No
Residential development (Mr AG Williams)	Outline	04/12/1997	S/773
Residential development (Chelmor Property)	Outline	23/11/2000	S/2738
24 dwellings (on part of the site)	Full	08/12/2014	S/22733
29 units (on part of the site)	Full	16/03/2018	S/36707

The Site:

69

Pobl Housing Association are due to commence on the site in 2017/18.

Comp since Units Rem

@ 1/4/19

65

last Study

4

Grid Reference 252042 200592

Site Size:

Total Area 2.10ha

Categorisation:

Capacity Comp prior

to last Study

0

Forecast Completions 2023 2024 Cat. 3 Cat. 4 U/C 2020 2021 2022 25 0 20 20 0 0 0 0

<u>Brownfield</u>		Greenfield:	
Total area	Total %	Total Area	Total %
0	0	2	100



Base Date: 1st April 2019

200060

Site Name: Land south of Llys Pendderi, Bynea

LPA Ref. No. L/001/011

Housing Zone Llanelli **Major Settlement** Llanelli

Market Type Private Sector In 5 year supply since:

Owner / Developer

Description of development:

Planning Status:

Development Plan: Carmarthenshire LDP allocation: GA2/h45 (part)

Planning Consent	Application Type Permission Date Application No
	0 -

The Site:

Remaining area of GA2/h45 - which is currently being built by Permission.

Site Size:

Total Area 1 ha

Grid Reference 254740

Categorisation: **Forecast Completions**

	Comp prior to last Study	Comp since last Study	Units Rem @ 1/4/19	U/C	2020	2021	2022	2023	2024	Cat. 3	Cat. 4
35	0	0	35	0	0	0	0	0	0	35	0

Brownfield		Greenfield:	
Total area		Total Area	Total %
0	0	5.4	100



Base Date: 1st April 2019

Site Name: Adj Gors Fach, Penceiliog

LPA Ref. No. L/001/017

Housing Zone Llanelli

Major Settlement Llanelli

Market Type Private Sector In 5 year supply since: 2017

Owner / Developer CCC & A Rees & G Roberts

Description of development:

Planning Status:

Development Plan: Carmarthenshire LDP allocation: GA2/h30

Planning Consent	Application Type Permission Date	Application No
		-

The Site:

A Masterplan Document has been prepared, which includes this and adjoining allocated land (GA2/h31 and GA2/h56) sets out the development parameters. The Transportation and Highways Department have also been commissioned to develop the Highway design. The Council is considering delivering part of the site as part of the affordable housing programme or openly market the site for development by a private developer.

Categorisation:

Gatogoricationi					Forecast Completions						
		Comp since		U/C	2020	2021	2022	2023	2024	Cat. 3	Cat. 4
	to last Study	last Study	@ 1/4/19								
185	0	0	185	0	0	0	30	40	50	65	0

Forecast Completions



Grid Reference 253407 201051

Site Size:

Total Area 8.23ha

Brownfield:			Greenfield:				
Total area		Total %	Total Area	Total %			
	0	0	8.23	100			



Glasfryn Nurseries, Glasfryn Terrace SA15 3LL

LPA Ref. No. L/001/019

Base Date: 1st April 2019

Housing Zone Llanelli

Llanelli Major Settlement

Market Type Private Sector In 5 year supply since: 2001

Owner / Developer Parker Brothers Llanelli Limited

Description of development:

Planning Status:

Development Plan: Carmarthenshire LDP allocation: GA2/h3

Application Type	Permission Date	Application No
Reserved Matters	26/05/1999	S/01768
Full	10/01/2007	S/14976
Full	18/01/2016	S/33081
Full	08/10/2015	S/27547
Full	15/09/2016	S/34213
	Reserved Matters Full Full Full	Full 10/01/2007 Full 18/01/2016 Full 08/10/2015

The Site:



Grid Reference 251042

201135

Site Size:

Total Area 0.40ha

Categorisation:

Capac	to last Study	_	Units Rem @ 1/4/19	U/C	2020	2021	2022	2023	2024	Cat. 3	Cat. 4
10	8	0	2	1	1	0	0	0	0	0	0

Brownfield:			Greenfield:				
	Total area	Total %	Total Area	Total %			
				70			
	0	100	0	0			
	U	100	U	U			



Major Settlement

Joint Housing Land Availability Study: Site Proforma

Parc Brynderi (Former Genwen Road & Pendderi)

LPA Ref. No. L/001/023

Base Date: 1st April 2019

Housing Zone Llanelli Llanelli

Market Type Private Sector In 5 year supply since: 2005

Owner / Developer Persimmon Homes

Description of development:

Planning Status:

Development Plan: Carmarthenshire LDP allocation: GA2/h46 & h45(part)

Planning Consent	Application Type	Permission Date	Application No
	Outline	22/12/2015	S/15702
	RM	11/07/2017	S/33342

The Site:

This site now combines part of Land South of Llys Pendderi.

Grid Reference 254780 199900

Site Size:

Total Area 8.5 ha

Categorisation: **Forecast Completions**

	Comp prior to last Study	Comp since last Study	Units Rem @ 1/4/19	U/C	2020	2021	2022	2023	2024	Cat. 3	Cat. 4
240	0	52	188	30	28	50	50	30	0	0	0

<u>Brownfield</u>	•	Greenfield:			
Total area	Total %	Total Area	Total %		
0	0	4	100		



Land at Pentrepoeth (Adj. Parcbrynmawr)

LPA Ref. No. L/001/027

Base Date: 1st April 2019

Housing Zone Llanelli Llanelli **Major Settlement**

Market Type Private Sector In 5 year supply since: 2017

Owner / Developer CCC

Description of development:

Planning Status:

Development Plan: Carmarthenshire LDP allocation: GA2/h24

Planning Consent	Application Type Permission Date Application No
	-

The Site:

Discussions have commenced on developing the site.

Grid Reference 251260 202030

Site Size:

Total Area 4.11ha

Categorisation: **Forecast Completions**

	Comp prior to last Study	Comp since last Study	Units Rem @ 1/4/19	U/C	2020	2021	2022	2023	2024	Cat. 3	Cat. 4
100	0	0	100	0	0	0	0	20	20	60	0

Brownfield		Greenfield:				
Total area		Total Area	Total %			
0	0	4.11	100			



Site Name: Penllwyngwyn Farm, Remainder of site / Maes y Bryn

LPA Ref. No. L/001/034

Base Date: 1st April 2019

Housing Zone Llanelli

Major Settlement Llanelli

Market Type Private Sector In 5 year supply since: 2013

Owner / Developer Bowtree Ltd

Description of development:

Planning Status:

Development Plan: Carmarthenshire LDP allocation: GA2/h49

Planning Consent	Application Type	Permission Date	Application No
	Outline	10/07/2008	S/15323
9 dwellings - 6 houses - 3 bungalows (DH Williams)	Full	22/12/1999	S/01959
Retain development (6 houses & 3 bungalows)	Full	02/11/2005	S/10984
Ext of time by 5 years	VoC	15/12/2004	S/08862
	Full	10/07/2008	S/14372
34 dwellings	RM	20/03/2018	S/36679

The Site:

S/27346: Variation of condition 3/1/15 for a further 3 years. S/36809: Deed of variation to remove the affordable housing element.

Categorisation: Forecast Completions

	Comp prior to last Study	Comp since last Study	Units Rem @ 1/4/19	U/C	2020	2021	2022	2023	2024	Cat. 3	Cat. 4
50	16	8	26	9	10	7	0	0	0	0	0



Grid Reference 254860 200960

Site Size:

Total Area 1.50ha

<u>Brownfield</u>	•	Greenfield:				
Total area	Total %	Total Area	Total %			
0	0	2	100			



Morfa Park, "Springfields" Clos Granby

LPA Ref. No. L/001/040

Base Date: 1st April 2019

Housing Zone Llanelli

Major Settlement Llanelli

Housing Association - Private

In 5 year supply since: 2015

Owner / Developer Grwp Gwalia & Llanelli Joint Venture

Market Type

Description of development:

Planning Status:

Development Plan: Carmarthenshire LDP allocation: GA2/h13

Planning Consent	Application Type	Permission Date	Application No
40 dwellings (Family HA)	Full	17/02/1992	D5/13944
Sheltered accomodation - 28 flats & wardens flat	Full	09/03/1992	D5/14485
135 dwellings, road & garages (JS Bloor)	Full	19/05/1994	D5/16283
25 units	Full	01/10/2013	S/27604

The Site:

Permission has been granted for a brain injury rehabilitation residential care home (S/21854). Capacity reduced on the site in the LDP to 60 on the remaining land to allow for a mixed use development. Gwalia are currently developing the 25 units on part of the site, the remaining area is owned by a Joint Venture.

Categorisation:

Catogorication					Forecast Completions						
	Comp prior to last Study	Comp since	Units Rem @ 1/4/19	U/C	2020	2021	2022	2023	2024	Cat. 3	Cat. 4
60	25	0	35	0	0	0	15	20	0	0	0

Egrapast Completions



Grid Reference 251141 198779

Site Size:

Total Area 3.48ha

Brownfield:			Greenfield:				
	Total area	Total %	Total Area	Total %			
	3	100	0	0			



Base Date: 1st April 2019

Site Name: Parc Gitto/Llwynhendy Road

LPA Ref. No. L/001/042

Housing Zone Llanelli

Major Settlement Llanelli

Market Type Private Sector In 5 year supply since:

Owner / Developer Estate of WJ Thomas

Description of development:

Planning Status:

Development Plan: Carmarthenshire LDP allocation: GA2/h37

Application Type Permission	on Date Application No
Outline	S/38518

Grid Reference 253692 199697

Site Size:

Total Area 1.30ha

Categorisation:

Capacit	y Comp prior to last Study	•	Units Rem @ 1/4/19	U/C	2020	2021	2022	2023	2024	Cat. 3	Cat. 4
30	0	0	30	0	0	0	0	15	15	0	0

Brownfield	• •	Greenfield:				
Total area	Total %	Total Area	Total %			
0	0	1.30	100			



Land at Glyn y Swistir, Swiss Valley

LPA Ref. No. L/001/060

Base Date: 1st April 2019

Housing Zone Llanelli

Major Settlement Llanelli

Market Type Private Sector In 5 year supply since: 2005

Owner / Developer Mr & Mrs Honeybun

Description of development:

Planning Status:

Development Plan: Carmarthenshire LDP allocation: GA2/h26

Planning Consent	Application Type	Permission Date	Application No
Residential development	Outline	13/05/2005	S/06591
VoC to increase no dwellings from 6 to 5	VoC	18/10/2007	S/17050
Ext to estate road to facilitate residential devpt	Full	24/04/2008	S/18526
VoC to allow ext of time	VoC	20/12/2012	S/27299
Plot 1	Full	21/10/2013	S/28548
Plot 3	Full	18/04/2012	S/26199

The Site:

Development is on going.

Categorisation:

Plot 5 - RM granted 3/7/15 W/31981; S/37500 - between 16 & 18

Forecast Completions

				1 Orccast Completions							
	Comp prior to last Study	-	Units Rem @ 1/4/19	U/C	2020	2021	2022	2023	2024	Cat. 3	Cat. 4
6	4	0	2	0	1	1	0	0	0	0	0



Grid Reference 251925 203058

Site Size:

Total Area 0.9 ha

Brownfield	• •	Greenfield:				
Total area	Total %	Total Area	Total %			
0	0	0.9	100			



Base Date: 1st April 2019

Site Name: Rear of 60 Coedcae Road

LPA Ref. No. L/001/083

Housing Zone Llanelli

Major Settlement Llanelli

Market Type Private Sector In 5 year supply since:

Owner / Developer Mrs M Pugh

Description of development:

Planning Status:

Development Plan: Carmarthenshire LDP allocation: GA2/h17

Comp since Units Rem

@ 1/4/19

5

last Study

0

Planning Consent	Application Type	Permission Date	Application No
4 houses & 1 bungalow.	Outline	21/02/2008	S/17394

The Site:

5

Site is an old builders compound.

to last Study

0

Grid Reference 251964 200186

Site Size:

Total Area 0.3 ha

Categorisation:

Capacity Comp prior

Forecast Completions U/C 2023 2024 Cat. 3 Cat. 4 2020 2021 2022 0 0 0 0 0 0 5 0

Brownfiel	<u>ld:</u>	Greenfield:	Greenfield:				
Total area	Total %	Total Area	Total %				



LPA Ref. No. L/001/085

Base Date: 1st April 2019

Site Name: Stradey Park & adjoining land (Parc y Strade)

Housing Zone Llanelli **Major Settlement** Llanelli

Market Type **Private Sector** In 5 year supply since: 2008

Owner / Developer Taylor Wimpey

Description of development:

Planning Status:

Development Plan: Carmarthenshire LDP allocation: GA2/h2

Comp since Units Rem

@ 1/4/19

70

last Study

24

Planning Consent	Application Type	Permission Date	Application No
Up to 450 residential units	Outline	27/06/2007	S/12058
355 dwellings & assoc works	RM	27/01/2011	S/18743





Grid Reference 249782

200834

Site Size:

Total Area 9.9 ha

Categorisation:

355

Capacity Comp prior

to last Study

261

Forecast Completions U/C 2023 2024 Cat. 3 Cat. 4 2020 2021 2022 62 8 0 0 0 0 0 0

Brownfield		Greenfield:				
Total area Total %		Total Area	Total %			
3.3	33.3	6.6	66.6			



Base Date: 1st April 2019

Site Name: Land at Cefncaeau

LPA Ref. No. L/001/086

Housing Zone Llanelli

Major Settlement Llanelli

Market Type Private Sector In 5 year supply since: 2017

Owner / Developer Tata Steel

Description of development:

Planning Status:

Development Plan: Carmarthenshire LDP allocation: GA2/h35

Planning Consent	Application Type Permission Date Application No
	-

The Site:

An application for 94 dwellings has been approved subject to sigining a S106 (S/34991). A developer is interested in the site.

Categorisation: Forecast Completions

Capacity Comp prior Comp since Units Rem U/C 2020 2021 2022 2023

	Comp prior to last Study	Comp since last Study	Units Rem @ 1/4/19	U/C	2020	2021	2022	2023	2024	Cat. 3	Cat. 4
300	0	0	300	0	0	30	50	50	50	120	0



Grid Reference 253381 199524

Site Size:

Total Area 10.2ha

<u>Brownfield</u>		Greenfield:				
Total area	Total %	Total Area	Total %			
0	0	10.2	100			



North Dock (P&DB Site) LPA Ref. No. L/001/088

Housing Zone Llanelli

Llanelli Major Settlement

Market Type Private Sector In 5 year supply since: 2016

Owner / Developer CCC

Description of development:

Planning Status:

Development Plan: Carmarthenshire LDP allocation: GA2/MU7

Planning Consent	Application Type	Permission Date	Application No
Redevelop mixed use inc residential	Outline	15/04/2008	S/18032

The Site:

Demolition work has been completed, and work is progressing with bringing the site forward for residential use.

Categorisation:					Forecas	t Comple	etions				
Capacity	Comp prior	Comp since	Units Rem	U/C	2020	2021	2022	2023	2024	Cat. 3	Cat. 4
	to last Study	last Study	@ 1/4/19								
335	0	0	335	0	0	0	0	25	25	285	0



Base Date: 1st April 2019

Grid Reference 249596 199914

Site Size:

Total Area 12 ha

<u>Brownfield</u>	• •	Greenfield:				
Total area	Total %	Total Area	Total %			
		12	100			



Pemberton Road, Pemberton

LPA Ref. No. L/001/091

Base Date: 1st April 2019

Housing Zone Llanelli

Major Settlement Llanelli

Market Type **Private Sector** In 5 year supply since: 2013

Owner / Developer Mr Radnedge & LAW

Description of development:

Planning Status:

Development Plan: Carmarthenshire LDP allocation: GA2/h34

Comp since Units Rem

@ 1/4/19

9

0

0

4

last Study

0

Planning Consent	Application Type	Permission Date	Application No
	Outline	15/05/2012	S/18528
	Outline	02/06/2016	S/32805

Grid Reference 253011 200341

Site Size:

Total Area 0.3 ha

Categorisation:

9

Capacity Comp prior

to last Study

0

The Site:

Forecast Completions U/C 2023 2024 Cat. 3 Cat. 4 2020 2021 2022

5

0

0

0

0

Brownfield	•	Greenfield:				
Total area	Total %	Total Area	Total %			
0.3	100	0	0			



Base Date: 1st April 2019

Site Name: Land at Y Waun, Penceiliogi

LPA Ref. No. L/001/097

Housing Zone Llanelli

Major Settlement Llanelli

Market Type Public Sector In 5 year supply since: 2014

Owner / Developer CCC

Description of 26 Affordable bungalows

development:

Planning Status:

Development Plan: Carmarthenshire LDP allocation: GA2/h33

Planning Consent	Application Type	Permission Date	Application No
26 bungalows	Outline	05/06/2013	S/25729

The Site:

CCC to construct & will consist of affordable units made up of a mix of low-cost home ownership & intermediate market rental properties.

Categorisation: Forecast Completions

•	Comp prior to last Study	Comp since last Study	Units Rem @ 1/4/19	U/C	2020	2021	2022	2023	2024	Cat. 3	Cat. 4
26	0	0	26	0	13	13	0	0	0	0	0



Grid Reference 253344 200844

Site Size:

Total Area 0.7 ha

Brownfield:			<u>Greenfield:</u>	
Total area		Total %	Total Area	Total %
		70		70
			0.7	



Base Date: 1st April 2019

Site Name: 13 & 15 Station Road

LPA Ref. No. L/001/098

Housing Zone Llanelli

Major Settlement Llanelli

Market Type Private Sector In 5 year supply since: 2014

Owner / Developer Mr M Taffetsauffer

Description of Conversion of existing building to 11 flats

development:

Planning Status:

Development Plan: Carmarthenshire LDP allocation: w/f

Planning Consent	Application Type	Permission Date	Application No
Conversion to 11 flats on upper floors	Full	16/04/2014	S/29644
The Site:			

Grid Reference 250570

200045

Site Size:

Total Area 0.04ha

Categorisation:

Capac	ty Comp prior to last Study	•	Units Rem @ 1/4/19	U/C	2020	2021	2022	2023	2024	Cat. 3	Cat. 4
11	0	0	11	11	0	0	0	0	0	0	0

	Brownfield		Greenfield:	-
Total area T		Total %	Total Area	Total %
		70		70
	0.04			



Base Date: 1st April 2019

Site Name: Beech Grove, Pwll LPA Ref. No. L/001/101

Housing Zone Llanelli Llanelli **Major Settlement**

Market Type Private Sector In 5 year supply since: 2015

Owner / Developer CCC

Description of development:

Planning Status:

Development Plan: Carmarthenshire LDP allocation: GA2/h1

Planning Consent	Application Type Permission Date Application No
	0

The Site:

New LDP Site. The site is due to be marketed for development during 2017/18.

Grid Reference 247461 201319

Site Size:

Total Area 0.7 ha

Categorisation:

Categorisation:				Forecas	Forecast Completions						
		Comp since		U/C	2020	2021	2022	2023	2024	Cat. 3	Cat. 4
	to last Study	last Study	@ 1/4/19								
10	0	0	10	0	0	0	0	5	5	0	0

Brownfield:			Greenfield:			
	Total area Total %		Total Area	Total %		
			0.7	100		



Base Date: 1st April 2019

Site Name: Heol Goffa, Dimpath

LPA Ref. No. L/001/102

Housing Zone Llanelli **Major Settlement** Llanelli

Market Type Private Sector In 5 year supply since: 2015

Owner / Developer

Description of development:

Planning Status:

Development Plan: Carmarthenshire LDP allocation: GA2/h8

Planning Consent	Application Type Permission Date	Application No
		0

The Site:

New LDP Site



Site Size:

Total Area 1.3 ha

Categorisation:

	Comp prior to last Study	Comp since last Study	Units Rem @ 1/4/19	U/C	2020	2021	2022	2023	2024	Cat. 3	Cat. 4
30	0	0	30	0	0	0	0	15	15	0	0

Brownfield	<u>. </u>	Greenfield:	
Total area	Total %	Total Area	Total %



Site Name: Llys yr Hen Felin (remaining land) SA15 3PH

LPA Ref. No. L/001/103

Base Date: 1st April 2019

Housing Zone Llanelli

Major Settlement Llanelli

Market Type Housing Association - private

In 5 year supply since: 2015

LFA Kei. No. L/001/103

Owner / Developer Pobl

Description of CONVERSION OF THE MALTINGS BUILDING AND BARLEY KILN AND THE FORMER

development: BUCKLEYS BREWERY SITE IN LLANELLI TO PROVIDE 20 NO. RESIDENTIAL

APARTMENTS

Planning Status:

Development Plan: Carmarthenshire LDP allocation: GA2/h4

Planning Consent	Application Type	Permission Date	Application No
Conversion into 10 units & 6 dwellings	Full	16/10/2014	S/30189
Conversion to 20 apartments	Full	13/03/2018	S/36519



200584

Site Size:

Total Area 2.3 ha

The Site:

Work is due to start shortly. Remains of Former Buckleys Brewery.

Categorisation:

(Comp prior to last Study	Comp since last Study	Units Rem @ 1/4/19	U/C	2020	2021	2022	2023	2024	Cat. 3	Cat. 4
	27	0	0	27	20	0	0	0	0	0	0	0

Brownfield	:	Greenfield:				
Total area	Total %	Total Area	Total %			
2.3	100					



Former Garage, Marsh Street SA15 1AU

LPA Ref. No. L/001/104

Base Date: 1st April 2019

Housing Zone Llanelli

Major Settlement Llanelli

Market Type Housing Association - private In 5 year supply since: 2016

Owner / Developer Mr W Rees / Pobl

Description of Proposed demolition of all buildings & construction of 19 dwellings

development:

Planning Status:

Development Plan: Carmarthenshire LDP allocation: GA2/h9

Planning Consent	Application Type	Permission Date	Application No
	Full	19/07/2016	S/14791

The Site:

New LDP Site

Grid Reference 25087 199492

Site Size:

Total Area 0.4 ha

Categorisation: Forecast Completions

•	Comp prior to last Study	Comp since last Study	Units Rem @ 1/4/19	U/C	2020	2021	2022	2023	2024	Cat. 3	Cat. 4
19	0	0	19	0	0	19	0	0	0	0	0

<u>Brownfield</u>	•	Greenfield:					
Total area	Total %	Total Area	Total %				



Base Date: 1st April 2019

Site Name: The Avenue (West), Delta Lakes

LPA Ref. No. L/001/105

Housing Zone Llanelli

Llanelli

Market Type Private Sector In 5 year supply since: 2015

Owner / Developer

Major Settlement

Description of development:

Planning Status:

Development Plan: Carmarthenshire LDP allocation: GA2/h15

Planning Consent	Application Type Permission Date Application No
	0

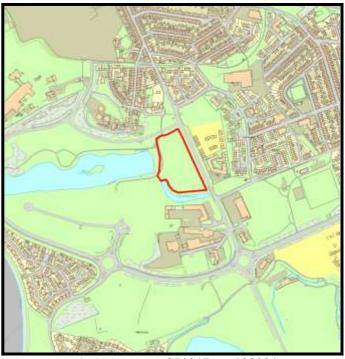
The Site:

Part of the Wellness and Life Science Development site (S/36948) which is being progressed as part of the Swansea Bay City Deal project.

Categorisation:

						. ••p					
	Comp prior to last Study	Comp since last Study	Units Rem @ 1/4/19	U/C	2020	2021	2022	2023	2024	Cat. 3	Cat. 4
60	0	0	60	0	0	0	30	30	0	40	0

Forecast Completions



Grid Reference 251017 198931

Site Size:

Total Area 2.2 ha

<u>Brownfield</u>	• •	Greenfield:					
Total area	Total %	Total Area	Total %				



Base Date: 1st April 2019

Site Name: Land at Penallt, Stebonheath

LPA Ref. No. L/001/106

Housing Zone Llanelli

Major Settlement Llanelli

Market Type Private Sector In 5 year supply since: 2015

Owner / Developer CCC

Description of development:

Planning Status:

Development Plan: Carmarthenshire LDP allocation: GA2/h18

Planning Consent	Application Type Permission Date Application No
	0

The Site:

New LDP Site

Grid Reference 251847 200311

Site Size:

Total Area 2 ha

Categorisation: Forecast Completions

Capacity	Comp prior to last Study		Units Rem @ 1/4/19	U/C	2020	2021	2022	2023	2024	Cat. 3	Cat. 4
60	0	0	60	0	0	0	0	10	10	40	0

Brownfield	•	Greenfield:					
Total area	Total %	Total Area	Total %				



Land at Nightingale Court, Coedcae

LPA Ref. No. L/001/107

Base Date: 1st April 2019

Housing Zone Llanelli

Major Settlement Llanelli

Market Type Private Sector In 5 year supply since: 2015

Owner / Developer

Description of development:

Planning Status:

Development Plan: Carmarthenshire LDP allocation: GA2/h19

Planning Consent	Application Type Permission Date Application No
	0

The Site:

New LDP Site

Grid Reference 252354 200264

Site Size:

Total Area 1.9 ha

Categorisation:

		Comp prior to last Study	Comp since last Study	Units Rem @ 1/4/19	U/C	2020	2021	2022	2023	2024	Cat. 3	Cat. 4
	50	0	0	50	0	0	0	0	0	10	40	0

<u>Brownfield</u>	•	Greenfield:				
Total area	Total %	Total Area	Total %			



Opposite Playing Field, Llanerch SA15 3EJ

LPA Ref. No. L/001/108

Base Date: 1st April 2019

Housing Zone Llanelli
Major Settlement Llanelli

Market Type Private Sector In 5 year supply since:

Owner / Developer Hywel Dda Health Trust

Description of development:

Planning Status:

Development Plan: Carmarthenshire LDP allocation: GA2/h23

Planning Consent	Application Type Permission Date Application No
	0

The Site:

Although this is allocated for housing, the site has changed to C2 use and is being used by for business use: Train to Engage Property Ltd.

Categorisation: Forecast Completions

					i oi coas	1 Orcoust Completions					
Capacity	Comp prior to last Study		Units Rem @ 1/4/19	U/C	2020	2021	2022	2023	2024	Cat. 3	Cat. 4
0	0	0	0	0	0	0	0	0	0	0	0



Grid Reference 251555 200904

Site Size:

Total Area 0.25ha

<u>Brownfield</u>	•	Greenfield:				
Total area	Total %	Total Area	Total %			



Base Date: 1st April 2019

Site Name: **Dafen East Gateway**

LPA Ref. No. L/001/109

Housing Zone Llanelli **Major Settlement** Llanelli

Market Type Private Sector In 5 year supply since: 2015

Owner / Developer **Description of**

Planning Status:

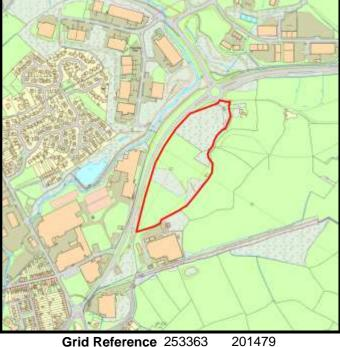
development:

Development Plan: Carmarthenshire LDP allocation: GA2/h27

Application Type Permission Date Application No
0

The Site:

New LDP Site



Site Size:

Total Area 5.6 ha

Categorisation:

		Comp prior to last Study	Comp since last Study	Units Rem @ 1/4/19	U/C	2020	2021	2022	2023	2024	Cat. 3	Cat. 4
	150	0	0	150	0	0	0	0	20	30	100	0

	Brownfield	<u>. </u>	Greenfield:					
Total area Total %			Total Area	Total %				



Southern Unit, AVON Inflatables, Dafen

LPA Ref. No. L/001/110

Base Date: 1st April 2019

Housing Zone Llanelli

Major Settlement Llanelli

Private Sector

In 5 year supply since: 2015

Owner / Developer

Description of development:

Market Type

Planning Status:

Development Plan: Carmarthenshire LDP allocation: GA2/h29

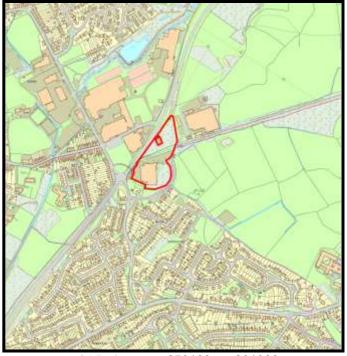
Planning Consent	Application Type Permission Date Application No
	0

The Site:

New LDP Site. A large portion of the site is now being used as employment use, therefore the numbers on the site have been reduced.

Categorisation: **Forecast Completions**

			i Ulecas								
Capacity	Comp prior to last Study	Comp since last Study	Units Rem @ 1/4/19	U/C	2020	2021	2022	2023	2024	Cat. 3	Cat. 4
20	0	0	20	0	0	0	0	0	0	20	0



Grid Reference 253183 201086

Site Size:

Total Area ha

<u>Brownfield</u>	• •	Greenfield:					
Total area	Total %	Total Area	Total %				



Land off Bryncoch, Penceiliogi, Dafen

LPA Ref. No. L/001/111

Base Date: 1st April 2019

Housing Zone Llanelli

Major Settlement Llanelli

Market Type **Private Sector** In 5 year supply since: 2017

Owner / Developer CCC

Description of development:

Planning Status:

Development Plan: Carmarthenshire LDP allocation: GA2/h31

Planning Consent	Application Type Permission Date	Application No
		0

The Site:

New Site 2015. A Masterplan Document has been prepared, which includes this and adjoining allocated land (GA2/h30 and GA2/h56) sets out the development parameters. The Transportation and Highways Department have also been commissioned to develop the Highway design. The Council is considering delivering part of the site as part of the affordable housing programme or openly market the site for development by a private developer.

Categorisation:

Categorisation:						Forecast Completions					
	Comp prior to last Study	Comp since last Study	Units Rem @ 1/4/19	U/C	2020	2021	2022	2023	2024	Cat. 3	Cat. 4
125	0	0	125	0	0	0	0	25	25	75	0



Grid Reference 253487 200894

Site Size:

Total Area 3.8 ha

<u>Brownfield</u>	•	Greenfield:				
Total area	Total %	Total Area	Total %			
			100			



Base Date: 1st April 2019

Housing Zone Llanelli

Major Settlement Llanelli

Market Type Private Sector In 5 year supply since: 2015

Bryncoch West, Dafen

Owner / Developer CCC

Description of development:

Planning Status:

Development Plan: Carmarthenshire LDP allocation: GA2/h32

Planning Consent	Application Type Permission Date Application No
	0

The Site:

New LDP Site.

Grid Reference 253188 200786

LPA Ref. No. L/001/112

Site Size:

Total Area 0.5 ha

Categorisation: **Forecast Completions**

	Comp prior to last Study	Comp since last Study	Units Rem @ 1/4/19	U/C	2020	2021	2022	2023	2024	Cat. 3	Cat. 4
15	0	0	15	0	0	0	0	5	10	0	0

	<u>Brownfield</u>		<u>Greenfield:</u>					
	Total area	Total %	Total Area	Total %				
			0.5	100				



Former Glynderwen Factory, Llwynhendy Road

LPA Ref. No. L/001/114

Base Date: 1st April 2019

Housing Zone Llanelli

Major Settlement Llanelli

Market Type Private Sector In 5 year supply since: 2015

Owner / Developer Anne Mathias

Description of development:

Planning Status:

Development Plan: Carmarthenshire LDP allocation: GA2/h38

Planning Consent	Application Type Permission Date Application No
	0

The Site:

New LDP Site. The landowner has been contacted to ascertain their intentions with the site, they have responded by saying that they have been contacted by someone who wishes to develop the site.

Categorisation: Forecast Completions

				i Orecas	i diecasi completions						
	Comp prior to last Study	Comp since last Study	Units Rem @ 1/4/19	U/C	2020	2021	2022	2023	2024	Cat. 3	Cat. 4
8	0	0	8	0	0	0	0	8	0	0	0



Grid Reference 253794 199813

Site Size:

Total Area 0.3 ha

<u>Brownfield</u>	• •	Greenfield:						
Total area	Total %	Total Area	Total %					



Site Name: Penllwynrhodyn Road West, Llwynhendy

LPA Ref. No. L/001/115

Base Date: 1st April 2019

Housing Zone Llanelli

Major Settlement Llanelli

Market Type Private Sector In 5

In 5 year supply since: 2013

Owner / Developer

Description of development:

Planning Status:

Development Plan: Carmarthenshire LDP allocation: GA2/h39

Planning Consent	Application Type Permission Date Application No
	0

The Site:

New LDP Site

Grid Reference 254103 199809

Site Size:

Total Area 0.4 ha

Categorisation: Forecast Completions

	Comp prior to last Study		Units Rem @ 1/4/19	U/C	2020	2021	2022	2023	2024	Cat. 3	Cat. 4
11	0	0	11	0	0	0	0	0	5	6	0

Brownfield		Greenfield:					
Total area	otal area Total %		Total %				
		0.4	100				



Penllwynrhodyn Road East, Llwynhendy

LPA Ref. No. L/001/116

Base Date: 1st April 2019

Housing Zone Llanelli

Major Settlement Llanelli

Market Type Private Sector

In 5 year supply since: 2015

Owner / Developer Enid Morgan / Soar Chapel Trustees

Description of development:

Planning Status:

Development Plan: Carmarthenshire LDP allocation: GA2/h40

Application Type Permission Date Application No
0

The Site:

New LDP Site. A pre-application has been received on the site.

Grid Reference 254144 199774

Site Size:

Total Area 1 ha

Categorisation:

	Comp prior to last Study	Comp since last Study	Units Rem @ 1/4/19	U/C	2020	2021	2022	2023	2024	Cat. 3	Cat. 4
25	0	0	25	0	0	0	0	10	15	0	0

Brownfield	•	Greenfield:						
Total area	Total %	Total Area	Total %					



LPA Ref. No. L/001/117

Base Date: 1st April 2019

Housing Zone Llanelli

Major Settlement Llanelli

Market Type Private Sector In 5 year supply since: 2015

Brynmefys, Furnace

Owner / Developer Carmarthenshire County Council

Description of development:

Planning Status:

Development Plan: Carmarthenshire LDP allocation: GA2/h55

Planning Consent	Application Type Permission Date A	pplication No
		0

The Site:

New LDP Site. A development brief has been prepared for the site by the Council. The site is currently for sale.

Grid Reference 249927

202345

Site Size:

Total Area 2.5 ha

Categorisation:

70

Capacity Comp prior

to last Study

0

	Forecast Completions											
/	Comp since last Study	Units Rem @ 1/4/19	U/C	2020	2021	2022	2023	2024		Cat. 3	Cat. 4	
	0	70	0	0	0	20	25	25		0	0	

Brownfield		Greenfield:					
Total area	Total %	Total Area	Total %				
2.5	100						



Base Date: 1st April 2019

Site Name: Ynys Las, CefnCaeau LPA Ref. No. L/001/118

Housing Zone Llanelli

Major Settlement Llanelli

Market Type **Private Sector** In 5 year supply since: 2017

Owner / Developer CCC

Description of development:

Planning Status:

Development Plan: Carmarthenshire LDP allocation: GA2/h41

Planning Consent	Application Type Permission Date Application No
	0

The Site:

New LDP Site. The former school buildings have now been demolished. A development brief has been prepared and the site is currently being marketed, with some interest to date.

Categorisation: **Forecast Completions**

Capacit	Comp prior to last Study	-	Units Rem @ 1/4/19	U/C	2020	2021	2022	2023	2024	Cat. 3	Cat. 4	
45	0	0	45	0	0	0	0	20	25	0	0	



Grid Reference 253226 199836

Site Size:

Total Area 1.3 ha

<u>Brownfield</u>	• •	Greenfield:					
Total area	Total %	Total Area	Total %				



Base Date: 1st April 2019

Site Name: Llys y Bryn, Penceiliogi

LPA Ref. No. L/001/119

Housing Zone Llanelli

Major Settlement Llanelli

Market Type Private Sector

In 5 year supply since: 2016

Owner / Developer

Description of development:

Planning Status:

Development Plan: Carmarthenshire LDP allocation: GA2/h56

Planning Consent	Application Type Permission Date Application No
	0

The Site:

New LDP Site. New Site 2015. A Masterplan Document has been prepared, which includes this and adjoining allocated land (GA2/h30 and GA2/h31) sets out the development parameters. The Transportation and Highways Department have also been commissioned to develop the Highway design. Marketing of the site will commence on completion of this work.

Categorisation:

- Catogorioanom						Forecast Completions					
	Comp prior to last Study	Comp since last Study	Units Rem @ 1/4/19	U/C	2020	2021	2022	2023	2024	Cat. 3	Cat. 4
145	0	0	145	0	0	0	0	0	0	145	0

Forecast Completions



Grid Reference 253675 200851

Site Size:

Total Area 4.6 ha

	<u>Brownfield</u>	:	<u>Greenfield:</u>	
Total area Total %			Total Area	Total %
	i otai ai oa	Total 70	i otai Ai ca	i Otal 70



Major Settlement

Joint Housing Land Availability Study: Site Proforma

Base Date: 1st April 2019

Site Name: Dylan, Trallwm

LPA Ref. No. L/001/120

Housing Zone Llanelli

Llanelli

Market Type Public Sector In 5 year supply since: 2016

Owner / Developer CCC

Description of development:

Planning Status:

Development Plan: Carmarthenshire LDP allocation: GA2/h57

Planning Consent	Application Type	Permission Date	Application No
34 affordable homes	Full	13/12/2018	S/36465

The Site:

Categorisation:

Housing Revenue funded scheme being delivered by CCC. The site is being cleared April 2019.

Forecast Completions

	Comp prior to last Study	Comp since last Study	Units Rem @ 1/4/19	U/C	2020	2021	2022	2023	2024	Cat. 3	Cat. 4
34	0	0	34	0	14	20	0	0	0	0	0



Grid Reference 253946 200150

Site Size:

Total Area 1 ha

<u>Brownfield</u>	•	Greenfield:					
Total area	Total %	Total Area	Total %				



Former DRAKA site, Copperworks Road

LPA Ref. No. L/001/121

Base Date: 1st April 2019

Housing Zone Llanelli

Major Settlement Llanelli

Market Type Private Sector In 5 year supply since: 2015

Owner / Developer

Description of development:

Planning Status:

Development Plan: Carmarthenshire LDP allocation: GA2/MU2

Planning Consent	Application Type Permission Date Application No
	0

The Site:

New LDP Site. Planning permission has been granted for a new primary school on half of the site and is currently being built, therefore the residential element on the site has been halved from the allocation in the LDP.

Categorisation:

Cap		Comp prior to last Study	Comp since last Study	Units Rem @ 1/4/19	U/C	2020	2021	2022	2023	2024	Cat. 3	Cat. 4
7	' 5	0	0	75	0	0	0	0	30	30	15	0

Forecast Completions



Grid Reference 250639 199201

Site Size:

Total Area ha

<u>Brownfield</u>	•	Greenfield:					
Total area	Total %	Total Area	Total %				



Base Date: 1st April 2019

Site Name: **Trostre Gateway** LPA Ref. No. L/001/122

Housing Zone Llanelli **Major Settlement** Llanelli

Market Type Private Sector In 5 year supply since: 2017

Owner / Developer

Description of development:

Planning Status:

Development Plan: Carmarthenshire LDP allocation: GA2/MU4

Planning Consent	Application Type Permission Date Application No
	0
The Cite	

The Site:

New LDP Site



Grid Reference 252318

Site Size:

Total Area ha

Categorisation:

		Comp prior to last Study	Comp since last Study	Units Rem @ 1/4/19	U/C	2020	2021	2022	2023	2024	Cat. 3	Cat. 4
	70	0	0	70	0	0	0	0	0	20	50	0

	Brownfield		Greenfield:				
Total area Total %		Total Area	Total %				
ĺ							



Base Date: 1st April 2019

Site Name: 107 Station Road (SA15 1YS)

LPA Ref. No. L/001/124

Housing Zone Llanelli Llanelli **Major Settlement**

Market Type Private Sector

In 5 year supply since: 2016

Owner / Developer Martin Taffetsauffer

Description of development:

Conversion of office into 7 flats

Planning Status:

Development Plan: Carmarthenshire LDP allocation: w/f

Planning Consent	Application Type	Permission Date	Application No
7 flats	Full	27/07/2015	S/32874

The Site:

New windfall site 2016.

Grid Reference 250748 199503

Site Size:

Total Area 0.01ha

Categorisation:

Capaci	y Comp prior to last Study	-	Units Rem @ 1/4/19	U/C	2020	2021	2022	2023	2024	Cat. 3	Cat. 4
7	0	7	0	0	0	0	0	0	0	0	0

Brownfield	•	Greenfield:				
Total area	Total %	Total Area	Total %			
0.01	100					



Land at Harddfan, Bryn SA14 9UE

LPA Ref. No. L/001/125

Base Date: 1st April 2019

Housing Zone Llanelli

Llanelli **Major Settlement**

Market Type Private Sector In 5 year supply since: 2016

Owner / Developer Carmarthenshire County Council

Description of

Outline residential - indicative of 4-6 dwellings

development:

Planning Status:

Development Plan: Carmarthenshire LDP allocation: GA2/h48 (part)

Planning Consent	Application Type	Permission Date	Application No
	Outline	26/05/2016	S/33659

The Site:

New windfall site 2017.

Grid Reference 254870 200582

Site Size:

Total Area 0.15ha

Categorisation:

	Comp prior to last Study	Comp since last Study	Units Rem @ 1/4/19	U/C	2020	2021	2022	2023	2024	Cat. 3	Cat. 4
6	0	0	6	0	0	6	0	0	0	0	0

	<u>Brownfield</u>		Greenfield:				
Total area		Total %	Total Area	Total %			
				70			
	0	0	0.15	100			



Base Date: 1st April 2019

Site Name: All Saints Church, Goring Road SA15 3HW

LPA Ref. No. L/001/126

Housing Zone Llanelli

Major Settlement Llanelli

Market Type Private Sector In 5 year supply since: 2018

Owner / Developer Mr P Francis

Description of Conversion to 9 residential units

development:

Planning Status:

Development Plan: Carmarthenshire LDP allocation: w/f

Planning Consent	Application Typ	e Permission Date	Application No
9 NO 1 & 2 BED RESIDENTIAL UNITS	Full	19/06/2017	S/32047

The Site:

Site is currently for sale.

Grid Reference 250547 20

200699

Site Size:

Total Area 0.28ha

Categorisation:

Capacity	Comp prior	Comp since	Units Rem	U/C	2020	2021	2022	2023	2024	Cat. 3	Cat. 4
	to last Study	-	@ 1/4/19	0,0	2020	2021	2022	2020	2021		ou
9	0	0	9	0	0	9	0	0	0	0	0

Brownfield:			Greenfield:				
Total area Tot		Total %	Total Area	Total %			
	. Otal aloa	Total 70	i otai 7 ii oa	Total 70			



Base Date: 1st April 2019

Site Name: South of 73 Parc Gitto, Llanelli

LPA Ref. No. L/001/127

Housing Zone Llanelli

Major Settlement Llanelli

Market Type Private Sector In 5 year supply since:

Owner / Developer Mr & Mrs Davies

Description of development:

Planning Status:

Development Plan: Carmarthenshire LDP allocation: w/f

Planning Consent	Application Type	Permission Date	Application No
10 dwellings	Outline	05/05/2017	S/32678

The Site:



Grid Reference 253627 1

199483

Site Size:

Total Area 1 ha

Categorisation:

Ca		Comp prior to last Study	Comp since last Study	Units Rem @ 1/4/19	U/C	2020	2021	2022	2023	2024	Cat. 3	Cat. 4
	10	0	0	10	0	0	5	5	0	0	0	0

<u>Brownfield</u>	• •	Greenfield:				
Total area Total %		Total Area	Total %			



Site Name: Land R/O 22 Llwynhendy Road, Llanelli SA14 9DP LPA Ref. No. L/001/128

Base Date: 1st April 2019

Housing Zone Llanelli

Major Settlement Llanelli

Market Type Private Sector In 5 year supply since: 2019

Owner / Developer Palmtree Homes

Description of

Demolition of existing structures, widening of existing access and development of the site for 6

development:

semi-detached bungalows.

Planning Status:

Development Plan: Carmarthenshire LDP allocation: w/f

Planning Consent	Application Type	Permission Date	Application No
6 bungalows	Full	25/02/2019	S/36816

The Site:

New site 2019.

Grid Reference 253575 200013

Site Size:

Total Area 0.1 ha

Categorisation: **Forecast Completions**

Capacit	Comp prior to last Study	•	Units Rem @ 1/4/19	U/C	2020	2021	2022	2023	2024	Cat. 3	Cat. 4
6	0	0	6	0	0	6	0	0	0	0	0

<u>Brownfield</u>		Greenfield:					
Total area	Total %	Total Area	Total %				
. otal aloa	. Gta. 70	· Otal / li Oa	. C ta. 70				



Former NRW Laboratory, Pen-y-Fai Lane, Llanelli SA15 4EL LPA Ref. No. L/001/129

Housing Zone Llanelli

Major Settlement Llanelli

Market Type Private Sector In 5 year supply since:

Owner / Developer NRW

Description of Demolition of existing buildings and proposed residential buildings (approx 8)

development:

Planning Status:

Development Plan: Carmarthenshire LDP allocation: w/f

Planning Consent	Application Type	Permission Date	Application No
	Outline	28/03/2019	S/36817

The Site:

New site 2019.

Grid Reference 249753 201501

Base Date: 1st April 2019

Site Size:

Total Area 0.08ha

Categorisation: Forecast Completions

	Comp prior to last Study	Comp since last Study	Units Rem @ 1/4/19	U/C	2020	2021	2022	2023	2024	Cat. 3	Cat. 4
8	0	0	8	0	0	0	4	4	0	0	0

<u>Brownfield</u>		Greenfield:				
Total area	Total %	Total Area	Total %			



WRW Construction Ltd, 3-5 Goring Road, Llanelli SA15 3HF

LPA Ref. No. L/001/130

Base Date: 1st April 2019

Housing Zone Llanelli

Major Settlement Llanelli

Market Type Housing Association - private In 5 year supply since: 2019

Owner / Developer Pobl

Description of

COU of existing offices to provide 8 Housing Association flats

development:

Planning Status:

Development Plan: Carmarthenshire LDP allocation: w/f

Application Type	Permission Date	Application No
Full	13/12/2018	S/37971
		Full 13/12/2018

The Site:

New site 2019.

Grid Reference 250506 200648

Site Size:

Total Area 0.05ha

Categorisation:

Capacity	Comp prior to last Study	-	Units Rem @ 1/4/19	U/C	2020	2021	2022	2023	2024	Cat. 3	Cat. 4
8	0	0	8	0	8	0	0	0	0	0	0

<u>Brownfield</u>	•	Greenfield:				
Total area	Total %	Total Area	Total %			
. Otal aloa	Total 70	i otai 7 ii oa	Total 70			



Base Date: 1st April 2019

Site Name: Dolau Fan LPA Ref. No. L/003/05

Housing Zone Llanelli

Major Settlement Burry Port

Market Type Private Sector In 5 year supply since: 2001

Owner / Developer J Morgan

Description of development:

Planning Status:

Development Plan: Carmarthenshire LDP allocation: T2/1/h7

Planning Consent	Application Type	Permission Date	Application No
12 dwellings	Full	26/11/1992	D5/14245
Residential development - 2 dwellings	Full	04/05/2010	S/22592
Residential development - 2 dwellings	Full	07/02/2019	S/37798

The Site:



Grid Reference 245217

201938

Site Size:

Total Area 0.76ha

Categorisation:

•	Comp prior to last Study	Comp since last Study	Units Rem @ 1/4/19	U/C	2020	2021	2022	2023	2024	Cat. 3	Cat. 4
5	1	0	4	0	1	0	0	0	0	5	0

	Brownfield		Greenfield:			
Total area		Total %	Total Area	Total %		
	0	0	0	100		



Base Date: 1st April 2019

Site Name: Bay View, Graig LPA Ref. No. L/003/06

Housing Zone Llanelli

Major Settlement Burry Port

Market Type Private Sector In 5 year supply since:

Owner / Developer Mrs R Thomas

Description of development:

Planning Status:

Development Plan: Carmarthenshire LDP allocation: T2/1/h4

Planning Consent	Application Type	Permission Date	Application No
Road, plots, drainage & house types	Full	25/02/1999	S/1560
Residential development (Mrs R Thomas)	Outline	03/09/1992	D5/15007
Residential development (Mrs R Thomas)	Outline	12/10/1995	D5/17188
Amendment to house types	Full	09/12/2004	S/08163





Grid Reference 244419

201636

Site Size:

Total Area 0.84ha

Categorisation:

	Comp prior to last Study	Comp since last Study	Units Rem @ 1/4/19	U/C	2020	2021	2022	2023	2024	Cat. 3	Cat. 4
9	0	0	9	0	0	0	0	0	0	9	0

	Brownfield		Greenfield:				
Total area		Total %	Total Area	Total %			
	0	0	1	100			



Land at Glanymor Terrace, Burry Port, SA16 0NE

LPA Ref. No. L/003/08

Base Date: 1st April 2019

Housing Zone Llanelli
Major Settlement Llanelli

Market Type In 5 year supply since: 2019

Owner / Developer Western Solar Ltd

Description of development:

Planning Status:

Development Plan: Carmarthenshire LDP allocation: w/f

Planning Consent	Application Type	Permission Date	Application No
32 Units	Full	27/03/2019	S/38235

The Site:

New windfall site 2019.

Grid Reference 244948 200724

Site Size:

Total Area 1.4 ha

Categorisation: Forecast Completions

	Comp prior to last Study	Comp since last Study	Units Rem @ 1/4/19	U/C	2020	2021	2022	2023	2024	Cat. 3	Cat. 4
32	0	0	32	0	12	20	0	0	0	0	0

Brownfield	• •	Greenfield:				
Total area	Total %	Total Area	Total %			
1.4	100					



Base Date: 1st April 2019

Site Name: Goodig (Pen y Porth) LPA Ref. No. L/003/12

Housing Zone Llanelli

Burry Port Major Settlement

Market Type Housing Association - private In 5 year supply since: 2016

Owner / Developer Pobl

Description of Mixture of ownership: Help to buy; Open market sales; & shared ownership

development:

Planning Status:

Development Plan: Carmarthenshire LDP allocation: T2/1/h9

Planning Consent	Application Type	Permission Date	Application No
			-
Residential development, upheld on appeal	Outline	27/10/2008	S/18113
103 houses	Full	19/11/2018	S/36993

The Site:



Grid Reference 245519 201329

Site Size:

Total Area 4.56ha

Categorisation:

	Comp prior to last Study	Comp since last Study	Units Rem @ 1/4/19	U/C	2020	2021	2022	2023	2024	Cat. 3	Cat. 4
103	0	0	103	0	20	43	40	0	0	0	0

<u>Brownfield</u>	•	Greenfield:				
Total area	Total %	Total Area	Total %			
0	0	4.56	100			



Base Date: 1st April 2019

Site Name: **Dyfatty North** LPA Ref. No. L/003/18

Housing Zone Llanelli

Major Settlement Burry Port

Market Type Private Sector In 5 year supply since: 2017

Owner / Developer M & D Ras

Description of development:

Planning Status:

Development Plan: Carmarthenshire LDP allocation: T2/1/h12

Planning Consent	Application Type Permission Date A	pplication No
		0

The Site:

New LDP site. The landowner is actively trying to sell the site.

last Study

0

Grid Reference 245867 201310

Site Size:

Total Area 1.6 ha

Categorisation:

40

Capacity Comp prior

to last Study

0

Forecast Completions Comp since Units Rem U/C 2023 2024 Cat. 3 Cat. 4 2020 2021 2022 @ 1/4/19 35 40 0 0 0 0 0 5 0

<u>Brownfield</u>		Greenfield:					
Total area Total %		Total Area	Total %				
1.6	100	0	0				



Base Date: 1st April 2019

201195

Site Name: **Dyfatty South** LPA Ref. No. L/003/19

Housing Zone Llanelli

Major Settlement Burry Port

Market Type Private Sector In 5 year supply since:

Owner / Developer

Description of development:

Planning Status:

Development Plan: Carmarthenshire LDP allocation: T2/1/h13

Planning Consent	Application Type Permission Date A	pplication No
		0

The Site:

20

A pre-application has been submitted on part of the site for 7 new homes.

Grid Reference 245909

Site Size:

0

Total Area 0.9 ha

Categorisation:

Capacity Comp prior

to last Study

0

Forecast Completions Comp since Units Rem U/C 2023 2024 Cat. 3 Cat. 4 2020 2021 2022 last Study @ 1/4/19 0 20 0 0 0 0 0 13

	Brownfield		Greenfield:					
Total area		Total %	Total Area	Total %				
	0	0	0.9	100				



Base Date: 1st April 2019

Site Name: **Heol Waun Wen** LPA Ref. No. L/003/20

Housing Zone Llanelli

Burry Port Major Settlement

Market Type Private Sector In 5 year supply since: 2015

Owner / Developer CCC

Description of development:

Planning Status:

Development Plan: Carmarthenshire LDP allocation: T2/1/h14

Planning Consent	Application Type P	Permission Date	Application No
			0

The Site:

Categorisation:

New LDP site. Discussions with adjoining land owner ongoing regarding possible joint sale/development.

Forecast Completions

Capaci	cy Comp prior to last Study	•	Units Rem @ 1/4/19	U/C	2020	2021	2022	2023	2024	Cat. 3	Cat. 4
10	0	0	10	0	0	0	5	5	0	0	0



Grid Reference 243912 201106

Site Size:

Total Area 0.7 ha

<u>Brownfield</u>	• •	<u>Greenfield:</u>		
Total area	Total %	Total Area	Total %	
0	0	0.7	100	



Sea View Public House, 3 Gors Road SA16 OEL

LPA Ref. No. L/003/21

Base Date: 1st April 2019

Housing Zone

Llanelli

Major Settlement

Burry Port

Market Type

Private Sector

In 5 year supply since: 2016

Owner / Developer M Properties - Mark Vizard

Description of

Demolition of existing public house & develop 6 3bed & 4 2 bed terraced houses

development:

Planning Status:

Development Plan: Carmarthenshire LDP allocation: w/f

Planning Consent	Application Type	Permission Date	Application No
	Full	14/07/2015	S/28746

The Site:

New site 2016 Study.

Grid Reference 244478 200790

Site Size:

Total Area 0.15ha

Categorisation:

: 0:0000 0 0:00000											
	Comp prior to last Study	Comp since last Study	Units Rem @ 1/4/19	U/C	2020	2021	2022	2023	2024	Cat. 3	Cat. 4
10	0	0	10	0	4	6	0	0	0	0	0

<u>Brownfield</u>		Greenfield:					
Total area Total %		Total Area	Total %				
0.15	100	0	0				



Site 4 Burry Port Harbour East

LPA Ref. No. L/003/22

Base Date: 1st April 2019

Housing Zone

Llanelli

Major Settlement

Burry Port

Market Type

Private Sector

In 5 year supply since: 2016

Owner / Developer Carmarthenshire County Council

Description of

A mixed use development consisting of retail, commercial, pub / restaurant & residential use.

development:

Planning Status:

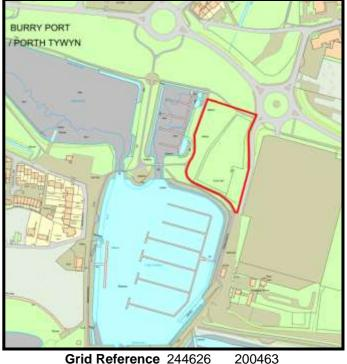
Development Plan: Carmarthenshire LDP allocation: T2/1/MU1

Planning Consent	Application Type	Permission Date	Application No
Retail, Commercial, Pub/restaurant & residential	Outline	25/11/2015	S/30597
VoC - extension of time	VoC		S/38105

The Site:

New site 2016 Study. A mixed use development consisting of retail, commercial, pub / restaurant & residential use. Residential units are likely to consist of a small number of flats on upper floors above the ground floor retail units. 20 units is an esitmate. Site is to be marketed in the coming months.

Categorisation:						Forecast Completions					
	Comp prior to last Study	Comp since last Study	Units Rem @ 1/4/19	U/C	2020	2021	2022	2023	2024	Cat. 3	Cat. 4
20	0	0	20	0	0	0	0	10	10	0	0



Grid Reference 244626

Site Size:

Total Area 1.2 ha

<u>Brownfield</u>	•	Greenfield:	-	
Total area	Total %	Total Area	Total %	



Site 5 & 6 Burry Port Harbour (Adj Former Grillo Site)

LPA Ref. No. L/003/23

Base Date: 1st April 2019

Housing Zone

Llanelli

Major Settlement

Burry Port

Owner / Developer Carmarthenshire County Council

Market Type

Private Sector

In 5 year supply since: 2016

Description of

Up to 134 dwellings

development:

Planning Status:

Development Plan: Carmarthenshire LDP allocation: w/f

Planning Consent	Application Type Per	rmission Date	Application No
Up to 134 dwellings	Outline 2	25/11/2015	S/30598
VoC - ext of time	VoC		S/38251

The Site:



Grid Reference 244835

200325

Site Size:

Total Area

3.2 ha

Categorisation:

Capacity	Comp prior	Comp since	Units Rem	U/C	2020	2021	2022	2023	2024	Cat. 3	Cat. 4
	to last Study	last Study	@ 1/4/19								
134	0	0	134	0	0	29	35	35	35	0	0

<u>Brownfield</u>	• •	Greenfield:					
Total area	Total %	Total Area	Total %				
3.2	100						



Base Date: 1st April 2019

Site Name: **Former Grillo Site** LPA Ref. No. L/003/24

Housing Zone Llanelli

Burry Port Major Settlement

Market Type **Private Sector** In 5 year supply since: 2016

Owner / Developer Castletown Estates

Description of Redevelopment of the site for up to 230 homes

Comp since Units Rem

@ 1/4/19

230

last Study

0

development:

Planning Status:

Development Plan: Carmarthenshire LDP allocation: w/f

Planning Consent	Application Type	Permission Date	Application No
Up to 230 Houses	Outline	27/01/2016	S/30678
VoC - extension of time	VoC		S/38251

The Site:



Grid Reference 244731

Site Size:

Total Area 4.6 ha

Categorisation:

230

Capacity Comp prior

to last Study

0

	Forecas	t Comple	etions					
J/C	2020	2021	2022	2023	2024	Ca	at. 3	Cat. 4
0	0	40	50	50	50		40	0

В	rownfield	•	Greenfield:	_
T	otal area	Total %	Total Area	Total %
		70		
	4.6	100		
	4.6	100		



Land adjacent to Maes yr Haf

LPA Ref. No. L/037/01

Base Date: 1st April 2019

Housing Zone Llanelli

Cross Hands **Major Settlement**

Market Type Private Sector In 5 year supply since: 2019

Owner / Developer Mr J Singh

Description of development:

Planning Status:

Development Plan: Carmarthenshire LDP allocation: GA3/h46

Date Application No	Permission Date	Application Type	Planning Consent
S/01815	09/09/1999	Full	10 3 bed houses & 2 4 bed houses
S/13257	10/07/2006	VoC	Extend existing time limit of S/01815
S/22921	01/04/2011	Outline	Residential development (Mr J Singh)
S/35926		Full	9 dwellings - not yet determined
_		Full	9 dwellings - not yet determined

The Site:

Works to investigate potneital mine shafts is currently taking place.

Grid Reference 256100 212510

Site Size:

Total Area 0.40ha

Categorisation: **Forecast Completions**

Ca	•	Comp prior to last Study	Comp since last Study	Units Rem @ 1/4/19	U/C	2020	2021	2022	2023	2024	Cat. 3	Cat. 4
	10	0	0	10	0	0	0	0	5	5	0	0

Brownfield Total area		Greenfield: Total Area	Total %
0	0	0	100



LPA Ref. No. L/037/03

Base Date: 1st April 2019

Site Name: 53 Carmarthen Road

Housing Zone Llanelli

Major Settlement Cross Hands

Market Type Private Sector In 5 year supply since: 1997

Owner / Developer Haywood Homes

Description of development:

Planning Status:

Development Plan: Carmarthenshire LDP allocation: GA3/h59

Application Type Permission Date Application No
es development of 10 Outline 16/03/2000 S/02281
Full 25/02/2013 S/18782
M (105 units) VoC 20/03/2012 S/18560
nt on whole site Outline 20/03/2012 S/19223
t on whole site Outline 20/03/2012

The Site:

First recorded as forming part of the five year housing land supply = 1997. Other applications include: D5/13207 (Outline for 105 dwellings); D5/15940; S/00400. Site capacity increased from 105 to 177 (2014 Study), S/34888 (amendments to the positioning of dwellings)

Categorisation: Forecast Completions

	Comp prior to last Study	Comp since last Study	Units Rem @ 1/4/19	U/C	2020	2021	2022	2023	2024	Cat. 3	Cat. 4
105	37	0	68	0	0	8	20	20	20	0	0



Grid Reference 255794 213036

Site Size:

Total Area 4.25ha

	Brownfield		Greenfield:				
Total area		Total %	Total Area	Total %			
	0	0	4	100			



Base Date: 1st April 2019

Site Name: Adj Pantgwyn

LPA Ref. No. L/037/05

Housing Zone Llanelli

Major Settlement Cross Hands

Market Type Private Sector In 5 year supply since: 2015

Owner / Developer Magnet Properties

Description of development:

Planning Status:

Development Plan: Carmarthenshire LDP allocation: GA3/h47

Planning Consent	Application Type	Permission Date	Application No
Residential development	Outline	06/10/2010	S/19241
82 dwellings	Outline	23/06/2017	S/33925

The Site:

Smaller site is allocated in the LDP for 65 units. VoC application to extend period has been refused due to the applicant not willing to pay towards education facilities.

Categorisation: Forecast Completions

- <u></u>											
	Comp prior to last Study	-	Units Rem @ 1/4/19	U/C	2020	2021	2022	2023	2024	Cat. 3	Cat. 4
65	0	0	65	0	0	0	20	25	20	0	0



Grid Reference 255910 212746

Site Size:

Total Area 6.84ha

<u>Brownfield</u>	•	Greenfield:				
Total area	Total %	Total Area	Total %			
0	0	6.84	100			



West Tip, West Cross Hands (Maes y Parc)

LPA Ref. No. L/037/06

Base Date: 1st April 2019

Housing Zone Llanelli

Cross Hands **Major Settlement**

Market Type Private Sector In 5 year supply since: 2013

Owner / Developer Persimmon Homes

Description of Mixed use development including 202 houses, a food superstore, medical care facility,

residential home and workingman's club. development:

Planning Status:

Development Plan: Carmarthenshire LDP allocation: GA3/MU1

Planning Consent	Application Type	Application Type Permission Date	
			-
	Outline	14/12/2012	S/23696
	RM	21/10/2014	W/30397
	Outline	19/12/2017	W/34955
43 dwellings	RM	20/06/2018	W/36612

The Site:

Development is underway.

Grid Reference 256068 213490

Site Size:

Total Area 17 ha

Categorisation: **Forecast Completions**

	Comp prior to last Study	Comp since last Study	Units Rem @ 1/4/19	U/C	2020	2021	2022	2023	2024	Cat. 3	Cat. 4
202	67	34	101	19	24	35	35	35	0	0	0

Brownfield	•	Greenfield:					
Total area	Total %	Total Area	Total %				
17	100						



Base Date: 1st April 2019

Site Name: The Yard, Heol Hen SA15 5YD

LPA Ref. No. L/054/02

Housing Zone Llanelli

Major Settlement Cynheidre

Market Type Private Sector In 5 year supply since: 2013

Owner / Developer Mr & Mrs Murphy

Description of development:

Planning Status:

Development Plan: Carmarthenshire LDP allocation: w/f

Planning Consent	Application Type	Permission Date	Application No
	Outline	16/04/2013	S/27831
6 dwellings	RM	16/08/2017	S/33355

The Site:

A RM planning application has been submitted for 6 units (S/33355)

Grid Reference 248973 207186

Site Size:

Total Area 0.2 ha

Categorisation:

						i di doddi ddii pidilolid						
	•	Comp prior to last Study	Comp since last Study	Units Rem @ 1/4/19	U/C	2020	2021	2022	2023	2024	Cat. 3	Cat. 4
	6	0	0	6	2	2	2	0	0	0	0	0

<u>Brownfield</u>	• •	Greenfield:				
Total area	Total %	Total Area	Total %			
0.2						



Base Date: 1st April 2019

Site Name: Adj Ael y Bryn LPA Ref. No. L/054/03

Housing Zone Llanelli

Major Settlement Cynheidre

Market Type Private Sector In 5 year supply since: 2014

Owner / Developer Mrs S Hooper

Description of development:

Planning Status:

Development Plan: Carmarthenshire LDP allocation: w/f

Planning Consent	Application Type	Permission Date	Application No
8 dwellings	Outline	05/07/2013	S/28271
6 dwellings	RM	16/08/2017	S/33355

The Site:



Grid Reference 249000 207216

Site Size:

Total Area 0.3 ha

Categorisation:

	Comp prior to last Study	Comp since	Units Rem @ 1/4/19	U/C	2020	2021	2022	2023	2024	Cat. 3	Cat. 4
8	0	0	8	0	2	3	3	0	0	0	0

<u>Brownfield</u>	• •	Greenfield:					
Total area	Total %	Total Area	Total %				



Base Date: 1st April 2019

LPA Ref. No. L/071/01

Site Name: OS No. 7468, Heol Hen (SA15 5HB)

Housing Zone Llanelli

Major Settlement Five Roads

Market Type Private Sector In 5 year supply since: 2005

Owner / Developer

Description of Se

Self build site

development:

Planning Status:

Development Plan: Carmarthenshire LDP allocation: SC37/h1

Planning Consent	Application Type	Permission Date	Application No
plot 3	Full	10/05/2016	S/32209
plot 1 - detatched dwelling (Mr & Mrs Thorne)	Full	12/05/2008	S/18656
plot 12 - 4 bed dwelling (Mr R Kirk)	Full	18/12/2009	S/22045
plot 11	Full	08/02/2008	S/18036
plot 5	Full	27/06/2014	S/30069
plot 2	Full	19/06/2014	S/30117

The Site:

The site is allocated, along with L/071/03 Adj Parc Elin Mawr as one site in the LDP - SC37/h1 Plot 4 - Full granted 28/4/15 (S/31448)

Categorisation: Forecast Completions

					i Ci Cous	t Oompie	,,,,,,,					
	Comp prior to last Study	Comp since last Study	Units Rem @ 1/4/19	U/C	2020	2021	2022	2023	2024	Cat. 3	Cat. 4	
16	13	2	1	0	1	0	0	0	0	0	0	



Grid Reference 248736 205674

Site Size:

Total Area 1.73ha

Brownfield	• •	Greenfield:				
Total area	Total %	Total Area	Total %			
0	0	2	100			



Base Date: 1st April 2019

Site Name: Adj Parc Elin Mawr

LPA Ref. No. L/071/04

Housing Zone Llanelli

Major Settlement Five Roads

Market Type Private Sector In 5 year supply since: 2014

Owner / Developer Mr A Cosimetti

Description of development:

Planning Status:

Development Plan: Carmarthenshire LDP allocation: SC37/h1

Application Type	Permission Date	Application No
Outline	19/08/2013	S/25584
Outline	21/09/2017	S/33277
	Outline	

The Site:

The site is allocated, along with L/071/01 OS No. 7468, Heol Hen as one site in the LDP - SC37/h1. Application S/33277 not yet determined and is for an increased capacity of 20 dwellings

Categorisation: Forecast Completions

	Comp prior to last Study	Comp since last Study	Units Rem @ 1/4/19	U/C	2020	2021	2022	2023	2024	Cat. 3	Cat. 4
13	0	0	13	0	0	3	5	5	0	0	0



Grid Reference 248870 205675

Site Size:

Total Area 0.76ha

<u>Brownfield</u>	• •	Greenfield:				
Total area Total %		Total Area	Total %			
		0.76	100			



Base Date: 1st April 2019

Site Name: Land adjacent Little Croft LPA Ref. No. L/071/05

Housing Zone

Llanelli

Major Settlement

Five Roads

Market Type

Private Sector

In 5 year supply since: 2015

Owner / Developer

Description of development:

Planning Status:

Development Plan: Carmarthenshire LDP allocation: SC37/h3

Planning Consent	Application Type Permission Date Application No
	0

The Site:

Categorisation:

Interest has been shown by a developer & a pre-application has been submitted.

Forecast Completions

	Comp prior to last Study		Units Rem @ 1/4/19	U/C	2020	2021	2022	2023	2024	Cat. 3	Cat. 4
25	0	0	25	0	0	0	5	10	10	0	0



Grid Reference 248987 205610

Site Size:

Total Area 1.2 ha

<u>Brownfield</u>	:	Greenfield:				
Total area Total %		Total Area	Total %			
		1.2	100			



LPA Ref. No. L/080/05

Base Date: 1st April 2019

Housing Zone Llanelli

Major Settlement Hendy

Market Type Private Sector In 5 year supply since: 2001

Llanedi Road, Hendy

Owner / Developer Anton Developments

Description of development:

Planning Status:

Development Plan: Carmarthenshire LDP allocation: T3/7/h9

Planning Consent	Application Type	Permission Date	Application No
6 dwellings (Mr & Mrs Thomas)	Outline	23/11/2000	S/2719
6 plots (Anton Devpts)	Outline	18/06/2012	S/26477
6 detatched homes (Anton Devpts)	Full	17/02/2005	S/08943
2 dwellings (Anton Devpts)	Full	22/05/2015	S/31804
plots 1-6	RM	04/09/2015	S/32177

The Site:



Grid Reference 258164

Site Size:

Total Area 0.74ha

Categorisation:

Ca	•	Comp prior to last Study	Comp since last Study	Units Rem @ 1/4/19	U/C	2020	2021	2022	2023	2024	Cat. 3	Cat. 4
	6	2	2	2	1	1	0	0	0	0	0	0

Brownfield		Greenfield:			
Total area	Total %	Total Area	Total %		
0	0	1	100		



West side of Bronallt Road (Coed y Bronallt)

LPA Ref. No. L/080/06

Base Date: 1st April 2019

Housing Zone Llanelli

Major Settlement Hendy

Market Type Private Sector In 5 year supply since: 2001

Owner / Developer Self build

Description of development:

Planning Status:

Development Plan: Carmarthenshire LDP allocation: T3/7/h6

Planning Consent	Application Type	Permission Date	Application No
Residential development	Full	16/03/1995	D5/16775
Residential development	Outline	23/10/1989	D5/11875
5 dwellings (Mr N Mcdonnell)	Full	28/09/2006	S/13870
Plot 14 - 1 dwelling (Mr G Davies)	Full	15/05/2006	S/12665
plot 7	Full	01/10/2007	S/17005
plot 9	Full	06/05/2015	S/31757

The Site:

S/34339 - CLEUD 13/10/16



Site Size:

Total Area 3.65ha

Categorisation: **Forecast Completions**

Ca		Comp prior to last Study	Comp since last Study	Units Rem @ 1/4/19	U/C	2020	2021	2022	2023	2024	Cat. 3	Cat. 4
	37	32	4	1	1	0	0	0	0	0	0	0

Brownfield	• •	Greenfield:				
Total area	Total %	Total Area	Total %			
0	0	4	100			



Base Date: 1st April 2019

Site Name: East side of Bronallt Road

LPA Ref. No. L/080/07

Housing Zone Llanelli
Major Settlement Hendy

Market Type Private Sector In 5 year supply since: 2017

Owner / Developer Mr JT Jones / Greenway Homes

Description of development:

Planning Status:

Development Plan: Carmarthenshire LDP allocation: T3/7/h5

Planning Consent	Application Type	Permission Date	Application No
Residential development (Mr & Mrs JT Jones)	Outline	30/07/2009	S/13659
8 houses on part of the site	Full	10/04/2018	S/34537



Site Size:

Total Area 1.14ha

Categorisation:

The Site:

: 0:00000 00:00000												
		Comp prior to last Study	Comp since last Study	Units Rem @ 1/4/19	U/C	2020	2021	2022	2023	2024	Cat. 3	Cat. 4
	28	0	0	28	2	6	10	10	0	0	0	0

<u>Brownfield</u>		Greenfield:				
Total area	Total %	Total Area	Total %			
0	0	1 14	100			
U	U	1.14	100			



Base Date: 1st April 2019

Site Name: **Fforest Garage** LPA Ref. No. L/080/08

Housing Zone Llanelli **Major Settlement** Hendy

Market Type Private Sector In 5 year supply since: 2015

Owner / Developer Mr R Edwards

Description of development:

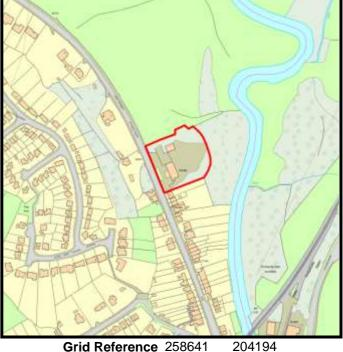
Planning Status:

Development Plan: Carmarthenshire LDP allocation: T3/7/h7

Planning Consent	Application Type	Permission Date	Application No
	Outline	06/02/2008	S/17720

The Site:

New LDP Site.



Grid Reference 258641

Site Size:

Total Area 0.5 ha

Categorisation:

	Comp prior to last Study	_	Units Rem @ 1/4/19	U/C	2020	2021	2022	2023	2024	Cat. 3	Cat. 4
17	0	0	17	0	0	0	8	9	0	0	0

<u>Brownfield</u>	:	Greenfield:				
Total area Total %		Total Area	Total %			
		0.5	100			



Base Date: 1st April 2019

204275

Site Name: Adjacent Clos y Wern

LPA Ref. No. L/080/09

Housing Zone Llanelli
Major Settlement Hendy

Market Type Private Sector In 5 year supply since: 2015

Owner / Developer Mr & Mrs Fletcher

Description of development:

Planning Status:

Development Plan: Carmarthenshire LDP allocation: T3/7/h2

Planning Consent	Application Type Permission Date	Application No
		0

The Site:

New LDP Site. A pre-application has been received in respect of building 8 dwellings on the site (PA/13492)

- . . .

Site Size:

Total Area 0.4 ha

Grid Reference 257458

Categorisation: Forecast Completions

	Comp prior to last Study	Comp since last Study	Units Rem @ 1/4/19	U/C	2020	2021	2022	2023	2024	Cat. 3	Cat. 4
5	0	0	5	0	0	0	3	2	0	0	0

Brownfield	•	Greenfield:				
Total area	Total %	Total Area	Total %			
		0.4	100			



Site Name: Land adjacent Clos Ty Gwyn / Cwrt Y Bedw (SA4 0XL)

LPA Ref. No. L/080/10

Base Date: 1st April 2019

Housing Zone Llanelli

Major Settlement Hendy

Market Type Private Sector In 5 year supply since: 2015

Owner / Developer Persimmon Homes

Description of development:

Planning Status:

Development Plan: Carmarthenshire LDP allocation: T3/7/h3

Planning Consent	Application Type	Permission Date	Application No
91 dwellings	Full	08/02/2016	S/31228

The Site:

New LDP Site.

Grid Reference 257543 203727

Site Size:

Total Area 2.3 ha

Categorisation:

•	Comp prior to last Study	Comp since last Study	Units Rem @ 1/4/19	U/C	2020	2021	2022	2023	2024	Cat. 3	Cat. 4
91	71	20	0	0	0	0	0	0	0	0	0

Brownfield	• •	Greenfield:				
Total area Total %		Total Area	Total %			
		2.3	100			



Site Name: Land between Clayton Road and East of Bronallt Road

LPA Ref. No. L/080/11

Base Date: 1st April 2019

Housing Zone Llanelli

Major Settlement Hendy

Market Type Private Sector In 5 year supply since: 2015

Owner / Developer Mr JT Jones

Description of development:

Planning Status:

Development Plan: Carmarthenshire LDP allocation: T3/7/h4

Planning Consent	Application Type Permission Date Application No
	0

The Site:

New LDP Site

Grid Reference 258349 203984

Site Size:

Total Area 1 ha

Categorisation:

	Comp prior to last Study	Comp since last Study	Units Rem @ 1/4/19	U/C	2020	2021	2022	2023	2024	Cat. 3	Cat. 4
20	0	0	20	0	0	0	0	10	10	0	0

<u>Brownfield</u>	•	Greenfield:				
Total area Total %		Total Area	Total %			
		1	100			



Land adjacent to Clos Benallt Fawr

LPA Ref. No. L/080/12

Base Date: 1st April 2019

Housing Zone Llanelli

Major Settlement Hendy

Market Type Private Sector In 5 year supply since: 2016

Owner / Developer Persimmon Homes

Description of development:

Planning Status:

Development Plan: Carmarthenshire LDP allocation: T3/7/h8

Planning Consent	Application Type Permission Da	te Application No
Not yet determined	Full	S/38255

The Site:

New LDP Site. Permission has been refused & appeal dismissed (S/35215 on 5/4/18) against officer recommendation, the application was submitted by Permission.

Categorisation: Forecast Completions

Capac	to last Study	-	Units Rem @ 1/4/19	U/C	2020	2021	2022	2023	2024	Cat. 3	Cat. 4
35	0	0	35	0	0	15	20	0	0	0	0



Grid Reference 258292 204636

Site Size:

Total Area 1.8 ha

Brownfield	• •	Greenfield:				
Total area Total %		Total Area	Total %			
		1.8	100			



Major Settlement

Joint Housing Land Availability Study: Site Proforma

Base Date: 1st April 2019

Site Name: Land adj to Stockwell Lane LPA Ref. No. L/085/06

Housing Zone Llanelli

Kidwelly

Market Type Private Sector

In 5 year supply since: 2016

Owner / Developer David Lloyd George Developments

Description of development:

Planning Status:

Development Plan: Carmarthenshire LDP allocation: T3/3/h3

Planning Consent	Application Type	Permission Date	Application No
			-
plot6 - 4 bed house (Mr PF Hartnoll)	RM	28/06/2007	S/16369
Propsed Residential development (David Lloyd	Outline		S/17768
6 dwellings	Outline	12/08/2004	S/07328

The Site:



Site Size:

Total Area

5.06ha

Categorisation:

Ca _l		Comp prior to last Study	Comp since last Study	Units Rem @ 1/4/19	U/C	2020	2021	2022	2023	2024	Cat. 3	Cat. 4
	95	0	0	95	0	0	0	0	0	0	95	0

<u>Brownfield</u>	:	<u>Greenfield:</u>				
Total area	Total %	Total Area	Total %			
			100			



Land opposite Parc Pendre (SA17 4TE)

LPA Ref. No. L/085/08

Base Date: 1st April 2019

Housing Zone Llanelli

Major Settlement Kidwelly

Market Type Private Sector In 5 year supply since: 2016

Owner / Developer Carmarthenshire County Council

Description of 18 no. two storey dwellings together new cul de sac and access to existing access to highway

development:

Planning Status:

Development Plan: Carmarthenshire LDP allocation: w/f

Planning Consent	Application Type	Permission Date	Application No
	Full	30/11/2006	S/13109
	Outline	06/03/2017	S/30578

The Site:



Grid Reference 240992

206308

Site Size:

Total Area 1.73ha

Categorisation:

Capac	ty Comp prior to last Study	•	Units Rem @ 1/4/19	U/C	2020	2021	2022	2023	2024	Cat. 3	Cat. 4
18	0	0	18	0	0	0	10	8	0	0	0

<u>Brownfield</u>	• •	Greenfield:				
Total area Total %		Total Area	Total %			
		1.73	100			



LPA Ref. No. L/085/09

Base Date: 1st April 2019

Housing Zone Llanelli

Major Settlement Kidwelly

Market Type Private Sector In 5 year supply since: 2013

Land adj to Brodawel

Owner / Developer Mr EP Roberts

Description of development:

Planning Status:

Development Plan: Carmarthenshire LDP allocation: T3/3/h5

Planning Consent	Application Type	Permission Date	Application No
9 dwellings	Outline	02/10/2013	S/25519
Residential development (Mary Roberts & Philipp	Outline	11/04/2008	S/15953
Extension of time	VOC	15/04/2019	S/36141



The Site:

Grid Reference 240891 206147

Site Size:

Total Area 1.0 ha

Categorisation:

	Comp prior to last Study		Units Rem @ 1/4/19	U/C	2020	2021	2022	2023	2024	Cat. 3	Cat. 4
9	0	0	9	0	0	0	0	0	0	9	0

Brownfield	:	Greenfield:				
Total area	otal area Total %		Total %			
		1.0	100			



Base Date: 1st April 2019

LPA Ref. No. L/085/10

Site Name: Adj Parc Pendre

Housing Zone Llanelli

Major Settlement Kidwelly

Market Type Private Sector In 5 year supply since: 2016

Owner / Developer Mr & Mrs Smith

Description of development:

Planning Status:

Development Plan: Carmarthenshire LDP allocation: T3/3/h4

Planning Consent	Application Type	Permission Date	Application No
			-
6 storey dwelling (Mr PF Hartnoll)	Outline	12/08/2004	S/07328
plot 7	Full	22/11/2006	S/14432
Residential development	Outline	09/05/2011	S/14663
VoC to extend period of time to submit RM (not det	VoC		S/30141

The Site:

A commitment has been made to build a new school on the site, and the planning application is currently being progressed, as a result, the capacity has been reduced to 0.

Categorisation: Forecast Completions

	Comp prior to last Study	Comp since last Study	Units Rem @ 1/4/19	U/C	2020	2021	2022	2023	2024	Cat. 3	Cat. 4
0	0	0	0	0	0	0	0	0	0	0	0



Grid Reference 241240 20650

Site Size:

Total Area 1.49ha

<u>Brownfield</u>	• •	<u>Greenfield:</u>				
Total area	Total %	Total Area	Total %			
0	0	1.49	100			



Site Name: Butter Factory & Coal Yard, Station Road (Llys y Foryd) LPA Ref. No. L/085/11

Base Date: 1st April 2019

Housing Zone Llanelli

Major Settlement Kidwelly

Market Type Private Sector In 5 year supply since: 2008

Owner / Developer Morgan Construction

Description of development:

Planning Status:

Development Plan: Carmarthenshire LDP allocation: T3/3/h6

Planning Consent	Application Type	Permission Date	Application No
Residential development	Outline	18/01/2008	S/13372
2 phases - Ph 1 - 7 houses; Ph 2 - 16 apartments	RM	27/11/2008	S/19788
4 dwellings	Full	27/06/2011	S/24732
19 dwellings	Full	13/09/2012	S/26093

The Site:



Grid Reference 240299

206427

Site Size:

Total Area 0.66ha

Categorisation:

•	Comp prior to last Study	Comp since last Study	Units Rem @ 1/4/19	U/C	2020	2021	2022	2023	2024	Cat. 3	Cat. 4
36	29	0	7	0	7	0	0	0	0	0	0

<u>Brownfield</u>	• •	Greenfield:				
Total area	Total %	Total Area	Total %			
0.66	100	0	0			



Land to the rear of Park View Drive, Station Road

LPA Ref. No. L/085/13

Base Date: 1st April 2019

Housing Zone Llanelli

Major Settlement Kidwelly

Market Type Private Sector In 5 year supply since: 2015

Owner / Developer GRD Ltd

Description of development:

Planning Status:

Development Plan: Carmarthenshire LDP allocation: T3/3/h7

Planning Consent	Application Type	Permission Date	Application No
24 dwellings	Outline	12/09/2017	S/34146
9 bungalows (on part)	RM	24/05/2018	S/36660

The Site:



Grid Reference 240370

Site Size:

Total Area 1.2 ha

Categorisation:

•		Comp prior to last Study	Comp since last Study	Units Rem @ 1/4/19	U/C	2020	2021	2022	2023	2024	Cat. 3	Cat. 4	
	24	0	0	24	0	0	9	8	7	0	0	0	

Brownfield		Greenfield:				
Total area	Total %	Total Area	Total %			
			70			
		4.0	400			
		1.2	100			



In 5 year supply since: 2015

Land adjacent Former Dinas Yard Factory

LPA Ref. No. L/085/14

Base Date: 1st April 2019

Housing Zone LI

Llanelli

Major Settlement Kidwelly

Market Type Private Sector

Owner / Developer Bryan Beynon

Description of development:

Planning Status:

Development Plan: Carmarthenshire LDP allocation: T3/3/h10

Planning Consent	Application Type	Permission Date	Application No
	Outline	12/01/2018	S/33973

The Site:

New LDP site. S/33973 also covers L/085/15.

Grid Reference 241092 206259

Site Size:

Total Area 1.5 ha

Categorisation:

	Comp prior to last Study	Comp since last Study	Units Rem @ 1/4/19	U/C	2020	2021	2022	2023	2024	Cat.	3 Cat. 4
30	0	0	30	0	0	0	10	10	10	0	0

<u>Brownfield</u>	•	Greenfield:				
Total area	Total %	Total Area	Total %			
		1.5	100			



Joint Housing Land Availability Study. Site Photonin

Former Dinas Yard Factory

LPA Ref. No. L/085/15

Base Date: 1st April 2019

Housing Zone Llanelli

Major Settlement Kidwelly

Market Type Private Sector In 5 year supply since: 2015

Owner / Developer Mr Bryan Beynon

Description of development:

Planning Status:

Development Plan: Carmarthenshire LDP allocation: T3/3/h9

Planning Consent	Application Type	Permission Date	Application No
	Outline	12/01/2018	S/33973

The Site:

New LDP site. S/33973 also covers L/085/14.

Grid Reference 240993 20

206215

Site Size:

Total Area 1.3 ha

Categorisation:

	Comp prior to last Study	Comp since last Study	Units Rem @ 1/4/19	U/C	2020	2021	2022	2023	2024	Cat. 3	Cat. 4
20	0	0	20	0	0	0	0	10	10	0	0

Brownfield		Greenfield:				
Total area	Total %	Total Area	Total %			
	. 0.0 /0		70			
1.3	100					
	. 00					



Base Date: 1st April 2019

LPA Ref. No. L/085/16

Site Name: Land at Parc Pendre

Housing Zone Llanelli

Major Settlement Kidwelly

Market Type **Private Sector** In 5 year supply since: 2017

Owner / Developer CCC

Description of development:

Planning Status:

Development Plan: Carmarthenshire LDP allocation: w/f

Planning Consent	Application Type	Permission Date	Application No
	Outline	06/03/2017	S/30577

The Site:

A commitment has been made to build a new school on the site, and the planning application is currently being progressed, as a result, the capacity has been reduced to 0.

Categorisation:

Categorisation:						t Comple	etions				
	Comp prior to last Study	Comp since last Study	Units Rem @ 1/4/19	U/C	2020	2021	2022	2023	2024	Cat. 3	Cat. 4
0	0	0	0	0	0	0	0	0	0	0	0



Grid Reference 240967 206294

Site Size:

Total Area 0.48ha

<u>Brownfield</u>	•	Greenfield:				
Total area	Total %	Total Area	Total %			



Base Date: 1st April 2019

Site Name: 16 Y Garreg Llwyd

LPA Ref. No. L/095/02

Housing Zone Llanelli

Major Settlement Llanedi

Market Type Private Sector In 5 year supply since: 2015

Owner / Developer Anton Developments

Description of development:

Planning Status:

Development Plan: Carmarthenshire LDP allocation: SC36/h1

Planning Consent	Application Type Permiss	ion Date Application No
Road and plot layout for 8 dwellings - NYD	Full	S/37922

The Site:

New LDP site. The landowners have progressed initial survey work and have begun works to formulate a layout for a formal pre-application submission. Informal discussions have taken place with offciers of the LPA.

Categorisation: Forecast Completions

						t Gompi	,,,,,,,					
		Comp since last Study	Units Rem @ 1/4/19	U/C	2020	2021	2022	2023	2024	С	at. 3	Cat. 4
7	0	0	7	0	0	3	4	0	0		0	0



Grid Reference 258515 207150

Site Size:

Total Area 0.8 ha

<u>Brownfield</u>	•	Greenfield:				
Total area	Total %	Total Area	Total %			
		0.8	100			



Adj Morlais Tinplate Works (Aberllwchwr) (SA14 8AH)

Base Date: 1st April 2019

Housing Zone Llanelli

Major Settlement Llangennech

Market Type In 5 year supply since: 2005 **Private Sector**

Owner / Developer

Description of development:

Planning Status:

Development Plan: Carmarthenshire LDP allocation: GA2/h51

Planning Consent	Application Type	Permission Date	Application No
	Outline	03/04/1989	11277
Residential development - renewal of D5/11277	Outline	30/03/1992	D5/14538
Residential development (Mr & Mrs H Davies)	RM	12/11/1997	S/00646

The Site:

Development is underway. LDP has enlarged the site. Other applications include: S/14662 (plot 7) approved 20/12/06; S/15255 (plot 28) approved 22/2/07. S/28463 (plot 33) approved 14/8/13; S/28120 (plot 21) approved 19/6/13; S/33200 (plot 36) approved 2/3/16; S/33974 (plot 38); S/33725 (plot 49); S/33974 (plot 38); S/34104 (Plot H, adj 48); S/34709 (plot G); S/35552 (plot 51); S/36607 (plot 36); S/37356 (plot 39).

Categorisation:

Categorisation:						Forecast Completions					
	• •	Comp since	_	U/C	2020	2021	2022	2023	2024	Cat. 3	Cat. 4
	to last Study	last Study	@ 1/4/19								
42	32	2	8	1	2	3	2	0	0	0	0



LPA Ref. No. L/104/06

Grid Reference 256067 200885

Site Size:

Total Area 2.74ha

<u>Brownfield</u>	•	Greenfield:			
Total area	Total %	Total Area	Total %		
3	100	0	0		



LPA Ref. No. L/104/09

Base Date: 1st April 2019

Housing Zone Llanelli

Major Settlement Llangennech

Market Type Private Sector In 5 year supply since: 2016

Box Farm

Owner / Developer Mr J Roberts

Description of development:

Planning Status:

Development Plan: Carmarthenshire LDP allocation: GA2/h50

Planning Consent	Application Type	Permission Date	Application No
7 units	Outline	02/05/2017	S/33213

The Site:

New LDP site.

Grid Reference 255932 200908

Site Size:

Total Area 0.4 ha

Categorisation: Forecast Completions

	•	Comp prior to last Study	Comp since last Study	Units Rem @ 1/4/19	U/C	2020	2021	2022	2023	2024		Cat. 3	Cat. 4
	7	0	0	7	0	0	3	4	0	0		0	0
Į		U	U	'	U	U	<u> </u>		0	U	l L	U	

Brownfield	• •	Greenfield:				
Total area	Total area Total %		Total %			
		0.4	100			



Base Date: 1st April 2019

Site Name: Golwg yr Afon

LPA Ref. No. L/104/10

Housing Zone Llanelli

Major Settlement Llangennech

Market Type Private Sector In 5 year supply since: 2015

Owner / Developer CCC

Description of development:

Planning Status:

Development Plan: Carmarthenshire LDP allocation: GA2/h52

Planning Consent	Application Type Permission Date	Application No
		0

The Site:

New LDP site. A Phase 1 Habitat Survey, Vegetation Clearance Method and Dormouse Survey have beed carried out and the site has recently been cleared in readiness for marketing.

Categorisation: Forecast Completions

	Comp prior to last Study	Comp since	Units Rem @ 1/4/19	U/C	2020	2021	2022	2023	2024	Cat. 3	Cat. 4
50	0	0	50	0	0	0	0	25	25	0	0



Grid Reference 256076 201171

Site Size:

Total Area 2.1 ha

<u>Brownfield</u>	• •	Greenfield:			
Total area	Total %	Total Area	Total %		
		2.1	100		



Base Date: 1st April 2019

Site Name: Opposite Parc Morlais

LPA Ref. No. L/104/11

Housing Zone Llanelli

Major Settlement Llangennech

Market Type Private Sector In 5 year supply since: 2015

Owner / Developer Mr K Thomas

Description of development:

Planning Status:

Development Plan: Carmarthenshire LDP allocation: GA2/h53

Application Type Permission Date Application No
0

The Site:

New LDP site. Pre-application discussions have taken place.

last Study

0

Comp since Units Rem

@ 1/4/19

30

Grid Reference 256473 202092

Site Size:

Total Area 1.3 ha

Categorisation:

30

Capacity Comp prior

to last Study

0

Forecast Completions U/C 2023 2024 Cat. 3 Cat. 4 2020 2021 2022 0 0 0 0 15 15 0 0

<u>Brownfield</u>	• •	Greenfield:			
Total area	Total %	Total Area	Total %		
		1.3	100		



Base Date: 1st April 2019

Site Name: Maesydderwen

LPA Ref. No. L/104/12

Housing Zone Llanelli

Major Settlement Llangennech

Market Type Private Sector In 5 year supply since: 2015


Owner / Developer Carmarthenshire County Council

Description of development:

Planning Status:

Development Plan: Carmarthenshire LDP allocation: GA2/h54

Planning Consent	Application Type	Permission Date	Application No
1 supported dwelling	Full	08/12/2011	S/25648
	Outline	20/02/2017	S/34584



202515

Site Size:

Total Area 0.4 ha

Categorisation:

The Site:

Capacit	Comp prior to last Study	<u>-</u>	Units Rem @ 1/4/19	U/C	2020	2021	2022	2023	2024	Cat. 3	Cat. 4
8	1	0	7	0	0	0	3	4	0	0	0

Brownfield	• •	Greenfield:			
Total area Total %		Total Area	Total %		
		0.4	100		



Major Settlement

Joint Housing Land Availability Study: Site Proforma

LPA Ref. No. L/110/02

Base Date: 1st April 2019

Site Name: Adjacent St Nons Church SA14 6BE

Housing Zone Llanelli

Market Type Private Sector In 5 year supply since: 2013

Owner / Developer Mr Evans & Mr Owen

Llannon

Description of development:

Planning Status:

Development Plan: Carmarthenshire LDP allocation: w/f

Planning Consent	Application Type	Permission Date	Application No
CL47c	Adopted Plan		CUDP
34 dwellings	Outline	04/04/2013	S/24486
34 dwellings	RM	29/01/2016	S/32126

The Site:

A technical start has been made, and conditions are being discharged.

Categorisation:				Forecas	t Comple	etions					
Capacity	Comp prior	Comp since	Units Rem	U/C	2020	2021	2022	2023	2024	Cat. 3	Cat. 4
	to last Study	last Study	@ 1/4/19								
34	0	0	34	0	4	10	10	10	0	0	0



Grid Reference 254045 208381

Site Size:

Total Area 1.4 ha

<u>Brownfield</u>	•	Greenfield:			
Total area	Total %	Total Area	Total %		
		1.4	100		



Base Date: 1st April 2019

Site Name: Land north of Clos Rebecca

LPA Ref. No. L/110/03

Housing Zone Llanelli

Major Settlement Llannon

Market Type Private Sector In 5 year supply since: 2015

Owner / Developer Pennant Homes

Description of development:

Planning Status:

Development Plan: Carmarthenshire LDP allocation: SC34/h5

Planning Consent	Application Type	Permission Date	Application No
48 dwellings	Full	29/01/2019	S/36934
The Site:			



Grid Reference 254116

Site Size:

Total Area 1.8 ha

Categorisation:

Capa		or Comp since last Study	Units Rem @ 1/4/19	U/C	2020	2021	2022	2023	2024	Cat. 3	Cat. 4
48	0	0	48	0	0	16	16	16	0	0	0

Brownfield	• •	Greenfield:			
Total area	Total %	Total Area	Total %		
		1.8	100		



Base Date: 1st April 2019

Site Name: Land opposite Parc y Garreg

LPA Ref. No. L/127/05

Housing Zone Llanelli

Major Settlement Mynyddygarreg

Market Type Private Sector In 5 year supply since: 2015

Owner / Developer Nigel Short

Description of development:

Planning Status:

Development Plan: Carmarthenshire LDP allocation: SC17/h4

Planning Consent	Application Type	Permission Date	Application No
Up to 32 units	Outline	31/08/2017	S/32362

The Site:

New LDP site



Grid Reference 242079 207391

Site Size:

Total Area 1 ha

Categorisation:

A 14				11/0						0 1 0	~
Capacity	Comp prior	Comp since	Units Rem	U/C	2020	2021	2022	2023	2024	Cat. 3	Cat. 4
	to last Study	last Study	@ 1/4/19								
32	0	0	32	0	0	10	12	10	0	0	0

Brownfield	• •	Greenfield:				
Total area	Total %	Total Area	Total %			
	100					



Gwenllian Court Hotel, Mynyddygarreg SA17 4LW

LPA Ref. No. L/127/06

Base Date: 1st April 2019

Housing Zone

Llanelli

Major Settlement Mynyddygarreg

Market Type Private Sector In 5 year supply since: 2017

Owner / Developer M Blewett

Description of

Demolition of hotel and construction of 3 houses & conversion to 3 linked houses

development:

Planning Status:

Development Plan: Carmarthenshire LDP allocation: w/f

Planning Consent	Application Type	Permission Date	Application No
6 houses	Full	12/09/2016	S/32708

The Site:



Grid Reference 242142

207733

Site Size:

Total Area 0.37ha

Categorisation:

Capacit	Comp prior to last Study	•	Units Rem @ 1/4/19	U/C	2020	2021	2022	2023	2024	Cat. 3	Cat. 4
6	0	0	6	0	3	3	0	0	0	0	0

Brownfield	• •	Greenfield:				
Total area	Total %	Total Area	Total %			
0.37	100					



Base Date: 1st April 2019

Site Name: Former Speedway Garage

LPA Ref. No. L/135/01

Housing Zone Llanelli

Major Settlement Pembrey

Market Type Private Sector In 5 year supply since:

Owner / Developer

Description of development:

Planning Status:

Development Plan: Carmarthenshire LDP allocation: T2/1/h1

Planning Consent	Application Type	Permission Date	Application No
Demolition of vacant garage & residential development	Outline	11/11/1999	S/02112

The Site:

S/14031 & S/14033 refused 27/9/06 (plots 11 &12).

Grid Reference 241968 201747

Site Size:

Total Area 1.58ha

Categorisation: Forecast Completions

	Comp prior to last Study	Comp since last Study	Units Rem @ 1/4/19	U/C	2020	2021	2022	2023	2024	Cat. 3	Cat. 4
32	2	0	30	0	0	0	0	0	0	30	0

Total area		Total Area	Total %
1	40	1	60



Base Date: 1st April 2019

Site Name:

Cwrt Farm

LPA Ref. No. L/135/03

Housing Zone Llanelli

Major Settlement Pembrey

Market Type Private Sector In 5 year supply since: 2007

Owner / Developer Charles Church

Description of development:

Planning Status:

Development Plan: Carmarthenshire LDP allocation: T2/1/h2

Planning Consent	Application Type Permissi	ion Date Application No
100 dwellings - Not yet determined	Full	S/21597

The Site:

Full planning permission has been applied for, but not yet determined (S/21597) by Charles Church, for 100 dwelligs. The applicant has put in revised plans and the application is progressing. LDP Increased capacity from 50 to 75.

Categorisation:

Categorisation:					Forecas	t Comple	etions				
	Comp prior to last Study	Comp since last Study	Units Rem @ 1/4/19	U/C	2020	2021	2022	2023	2024	Cat. 3	Cat. 4
	to last Study	last Study	@ 1/ -1 /13								
75	0	0	75	0	0	15	30	30	0	0	0



Grid Reference 242668 201438

Site Size:

Total Area 4.6 ha

Brownfield		Greenfield:				
Total area	Total %	Total Area	Total %			
0	0	4.6	100			



Base Date: 1st April 2019

Site Name: Lando Road LPA Ref. No. L/135/04

Housing Zone Llanelli

Major Settlement Pembrey

Market Type Private Sector In 5 year supply since: 2015

Owner / Developer CCC

Description of development:

Planning Status:

Development Plan: Carmarthenshire LDP allocation: T2/1/h10

Planning Consent	Application Type Permission Date	Application No
		0

The Site:

New LDP site



Grid Reference 241779

Site Size:

Total Area 0.6 ha

Categorisation:

Capa		Comp prior to last Study	Comp since last Study	Units Rem @ 1/4/19	U/C	2020	2021	2022	2023	2024	Cat. 3	Cat. 4
20)	0	0	20	0	0	0	0	0	0	20	0

Brownfield	•	Greenfield:				
Total area	Total %	Total Area	Total %			



Base Date: 1st April 2019

Site Name: Garreglwyd

LPA Ref. No. L/135/05

Housing Zone Llanelli

Major Settlement Pembrey

Market Type Private Sector In 5 year supply since: 2015

Owner / Developer Carmarthenshire County Council.

Description of development:

Planning Status:

Development Plan: Carmarthenshire LDP allocation: T2/1/h11

Planning Consent	Application Type	Permission Date	Application No
14 affordable houses	Full	24/07/2018	S/36380

The Site:



Grid Reference 242332 201550

Site Size:

Total Area 0.5 ha

Categorisation:

Сар	•	Comp prior to last Study	Comp since last Study	Units Rem @ 1/4/19	U/C	2020	2021	2022	2023	2024	Cat. 3	Cat. 4
1	14	0	0	14	0	0	14	0	0	0	10	0

<u>Brownfield</u>	• •	Greenfield:				
Total area	Total %	Total Area	Total %			
i otai ai oa	i Otai 70	i otai 7 ii oa	i Otal 70			



Base Date: 1st April 2019

Site Name:

Incline Inn

LPA Ref. No. L/152/03

Housing Zone Llanelli

Major Settlement Ponthenri

Market Type Private Sector In 5 year supply since:

Owner / Developer Alan Morgan

Description of development:

Planning Status:

Development Plan: Carmarthenshire LDP allocation: T3/5/h10

Planning Consent	Application Type	Permission Date	Application No
	Outline	30/07/2008	S/18914

The Site:



Grid Reference 247661

209330

Site Size:

Total Area

0.16ha

Categorisation:

	Comp prior to last Study	Comp since	Units Rem @ 1/4/19	U/C	2020	2021	2022	2023	2024	Cat. 3	Cat. 4
7	0	0	7	0	0	0	0	0	0	7	0

Brownfield	•	Greenfield:					
Total area	Total %	Total Area	Total %				



Base Date: 1st April 2019

Site Name: Land at Ty'n y Waun Farm

LPA Ref. No. L/152/04

Housing Zone Llanelli

Major Settlement Ponthenri

Market Type Private Sector In 5 year supply since: 2015

Owner / Developer Mrs Griffiths

Description of development:

Planning Status:

Development Plan: Carmarthenshire LDP allocation: T3/5/h9

Planning Consent	Application Type	Permission Date	Application No
4 dwellings on part of site	Outline	23/08/2013	S/28766
2 bungalows	Outline	29/06/2017	S/35571

The Site:

New LDP site

Grid Reference 247915 209516

Site Size:

Total Area 1 ha

Categorisation:

Capacit	y Comp prior to last Study	•	Units Rem @ 1/4/19	U/C	2020	2021	2022	2023	2024	Cat. 3	Cat. 4
30	0	0	30	0	0	0	4	4	4	18	0

<u>Brownfield</u>	•	Greenfield:					
Total area	Total %	Total Area	Total %				
. Otal aloa	Total 70	i otai 7 ii oa	Total 70				



OS2636-2834-2943, the B4317

LPA Ref. No. L/154/01

Base Date: 1st April 2019

Housing Zone Llanelli

Major Settlement Pontyates

Market Type Private Sector In 5 year supply since: 2017

Owner / Developer Plan & Build / M Pursey

Description of development:

Planning Status:

Development Plan: Carmarthenshire LDP allocation: T3/5/h6

Planning Consent	Application Type	Permission Date	Application No
Residential development (Mr SB James)	Outline	19/07/2001	S/3107, S/440
	Outline	25/09/2003	GW/05118
Residential development (Plan & Build)	Outline	21/12/2006	S/14453

The Site:

The landowner has been contacted to ascertain their intentions with the site, they intend to submit outline permission during the next year. Development should commence shortly after.

Categorisation: **Forecast Completions**

	Comp prior to last Study	-	Units Rem @ 1/4/19	U/C	2020	2021	2022	2023	2024	Cat. 3	Cat. 4
	to last stady	last Stady	© 17-17 1 0								
18	2	0	16	0	0	8	8	0	0	0	0



Grid Reference 247260 208360

Site Size:

Total Area

1.46ha

Brownfield		Greenfield:				
Total area	Total %	Total Area	Total %			
0	0	1	100			



Base Date: 1st April 2019

Site Name: Land at Heol Llanelli, Danybanc Road

LPA Ref. No. L/154/02

Housing Zone Llanelli

Major Settlement Pontyates

Market Type Private Sector In 5 year supply since:

Owner / Developer Eatonfield Holdings (since gone into administration)

Description of development:

Planning Status:

Development Plan: Carmarthenshire LDP allocation: T3/5/h8

Planning Consent	Application Type Permission Date Application No
	-
The Site:	

Grid Reference 247957

207976

Site Size:

Total Area 3.26ha

Categorisation:

С		Comp prior to last Study	Comp since last Study	Units Rem @ 1/4/19	U/C	2020	2021	2022	2023	2024	Cat. 3	Cat. 4
	100	0	0	100	0	0	0	0	0	0	100	0

Brownfield		Greenfield:				
Total area	Total %	Total Area	Total %			
0	0	3	100			



Base Date: 1st April 2019

Site Name:

LPA Ref. No. L/154/03

Housing Zone Llanelli

Major Settlement Pontyates

Market Type Private Sector In 5 year supply since: 2015

Cae Canfas

Owner / Developer Mr Glyn Rees

Description of development:

Planning Status:

Development Plan: Carmarthenshire LDP allocation: T3/5/h7

Planning Consent	Application Type Permission Date Application No
	0
The Site:	

Grid Reference 247495 2

Pont-iets / Pontyates

208169

Site Size:

Total Area 0.6 ha

Categorisation:

Capacit	Comp prior to last Study	•	Units Rem @ 1/4/19	U/C	2020	2021	2022	2023	2024	Cat. 3	Cat. 4
8	0	0	8	0	0	0	0	4	4	0	0

Brownfield:			Greenfield:					
	Total area	Total %	Total Area	Total %				



8 Heol Llanelli, Pontyates SA15 5TU

Base Date: 1st April 2019

LPA Ref. No. L/154/04

Housing Zone Llanelli

Major Settlement Pontyates

Market Type Private Sector In 5 year supply since: 2017

Owner / Developer AJ Building & Plastering

Description of development:

Planning Status:

Development Plan: Carmarthenshire LDP allocation: w/f

Planning Consent	Application Type	Permission Date	Application No
6 Townhouses	Full	12/05/2016	S/30874

The Site:



Grid Reference 24711

208228

Site Size:

Total Area 0.2 ha

Categorisation:

С		Comp prior to last Study	Comp since last Study	Units Rem @ 1/4/19	U/C	2020	2021	2022	2023	2024	Cat. 3	Cat. 4
	6	0	0	6	0	3	3	0	0	0	0	0

<u>Brownfield</u>		Greenfield:				
Total area	Total %	Total Area	Total %			
0.2	100	0	0			



Base Date: 1st April 2019

Site Name: Adj 39 Heol y Felin

LPA Ref. No. L/155/06

Housing Zone Llanelli

Major Settlement Pontyberem

Market Type Private Sector In 5 year supply since:

Owner / Developer G Redmond

Description of development:

Planning Status:

Development Plan: Carmarthenshire LDP allocation: T3/6/h3

Planning Consent	Application Type	Permission Date	Application No
	Outline	17/02/2005	S/08853
	RM	02/06/2008	S/18460

The Site:



Grid Reference 249825 21

211649

Site Size:

Total Area 0.2 ha

Categorisation:

	Comp prior to last Study	Comp since last Study	Units Rem @ 1/4/19	U/C	2020	2021	2022	2023	2024	Cat. 3	Cat. 4
6	0	0	6	0	0	0	0	0	0	6	0

<u>Brownfield</u>	•	Greenfield:				
Total area Total %		Total Area	Total %			
	70		70			
0.2	100					



Land adj Ffordd Aneurin (SA15 5DH)

LPA Ref. No. L/155/09

Base Date: 1st April 2019

Housing Zone

Llanelli

Major Settlement

Pontyberem

Market Type

Private Sector

In 5 year supply since: 2016

Owner / Developer Carmarthenshire County Council **Description of**

development:

Planning Status:

Development Plan: Carmarthenshire LDP allocation: w/f

Planning Consent	Application Type	Permission Date	Application No
	Outline	14/12/2015	S/30509

The Site:

The site was removed from the Study in 2015 as it had no status, it returned in the 2016 Study as it obtained planning permission. Site is currently for sale.

Categorisation: **Forecast Completions**

						i diecasi completions						
Ca		Comp prior to last Study	Comp since last Study	Units Rem @ 1/4/19	U/C	2020	2021	2022	2023	2024	Cat. 3	Cat. 4
	84	0	0	84	0	0	0	0	0	0	84	0



Grid Reference 249635 211639

Site Size:

Total Area 5 ha

<u>Brownfield</u>	•	Greenfield:				
Total area Total %		Total Area	Total %			
		5	100			



Base Date: 1st April 2019

Site Name: Ffynon Fach, Bancffosfelen

LPA Ref. No. L/155/10

Housing Zone Llanelli

Major Settlement Pontyberem

Market Type **Private Sector** In 5 year supply since: 2015

Owner / Developer Sauro Construction

Description of development:

Planning Status:

Development Plan: Carmarthenshire LDP allocation: w/f

Planning Consent	Application Type Permission Da	ate Application No
4 dwellings	Outline	S/23231
4 dwellings	RM	S/26236
21 dwellings	Full 11/11/2014	S/29117
19 dwellings	Full 18/08/2016	S/32841





Grid Reference 248800

211968

Site Size:

Total Area 0.1 ha

Categorisation:

	Comp prior to last Study	Comp since last Study	Units Rem @ 1/4/19	U/C	2020	2021	2022	2023	2024	Cat. 3	Cat. 4
23	4	4	15	4	2	6	3	0	0	0	0

	<u>Brownfield</u>	• •	Greenfield:					
Total area Total %		Total Area	Total %					
Total aloa Total 70			70					
			0.4	400				
			0.1	100				



Coalbrook Tip (N & NW of Heol Aneddfa)

LPA Ref. No. L/155/11

Base Date: 1st April 2019

Housing Zone

Llanelli

Major Settlement

Pontyberem

Market Type

Private Sector

In 5 year supply since: 2016

Owner / Developer

Description of

CCC

development:

Planning Status:

Development Plan: Carmarthenshire LDP allocation: T3/6/h4

Planning Consent	Application Type Permission Date Application No
	-

The Site:

LDP has allocated a smaller site area than the UDP. The site is within the Council's capital receipt programme for disposal and will be marketed shortly.

Categorisation: Forecast Completions

C	•	Comp prior to last Study	Comp since last Study	Units Rem @ 1/4/19	U/C	2020	2021	2022	2023	2024	Cat. 3	Cat. 4
	20	0	0	20	0	0	0	6	7	7	0	0



Grid Reference 250495 21

211329

Site Size:

Total Area 1 ha

<u>Brownfield</u>	•	Greenfield:				
Total area	Total %	Total Area	Total %			
1	100	0	0			



Land adj Llwynpiod, Bancffosfelen

LPA Ref. No. L/155/12

Base Date: 1st April 2019

Housing Zone

Llanelli

Major Settlement Pontyberem

Market Type Private Sector In 5 year supply since: 2017

Owner / Developer CCC

Description of development:

Planning Status:

Development Plan: Carmarthenshire LDP allocation: T3/6/h2

Planning Consent	Application Type Permission Date Application No
	0
The Site:	

Grid Reference 249476

211843

Site Size:

Bancffosfelen

Total Area 2.4 ha

Categorisation:

						i di ddadi ddiiipidiidiid					
	Comp prior to last Study	Comp since last Study	Units Rem @ 1/4/19	U/C	2020	2021	2022	2023	2024	Cat. 3	Cat. 4
40	0	0	40	0	0	0	0	0	10	30	0

<u>Brownfield</u>		Greenfield:					
Total area Total %		Total Area	Total %				
		2.4	100				



Base Date: 1st April 2019

Site Name: Land off Ashgrove

LPA Ref. No. L/155/13

Housing Zone Llanelli

Major Settlement Pontyberem

Market Type Private Sector In 5 year supply since: 2015

Owner / Developer Douch & Sons

Description of development:

Planning Status:

Development Plan: Carmarthenshire LDP allocation: T3/6/h5

Planning Consent	Application Type Permission Date	Application No
		0

The Site:

Categorisation:

The landowner has been contacted to ascertain their intentions with the site, he has undertaken surveys and spoken to a developer about progressing with the site.



(Comp prior to last Study	Comp since last Study	Units Rem @ 1/4/19	U/C	2020	2021	2022	2023	2024	Cat. 3	Cat. 4
	6	0	0	6	0	0	0	3	3	0	0	0



Grid Reference 250775 211148

Site Size:

Total Area 0.17ha

<u>Brownfield</u>	•	<u>Greenfield:</u>				
Total area Total %		Total Area	Total %			
		0.17	100			



Base Date: 1st April 2019

210561

Site Name: Land off Heol Llannon

LPA Ref. No. L/155/14

Housing Zone Llanelli

Major Settlement Pontyberem

Market Type Private Sector In 5 year supply since: 2016

Owner / Developer Peter Davidson

Description of development:


Planning Status:

Development Plan: Carmarthenshire LDP allocation: T3/6/h6

Planning Consent	Application Type Permission Date	Application No
		0

The Site:

New LDP site. A pre-application has been received for 60 units on the site (also incorporating adjoining land).



Site Size:

Total Area 2.2 ha

Categorisation:

<u> </u>	- Catogorioanom					Forecast Completions					
	Comp prior to last Study	Comp since last Study	Units Rem @ 1/4/19	U/C	2020	2021	2022	2023	2024	Cat. 3	Cat. 4
55	0	0	55	0	0	0	10	10	10	25	0

Brownfield	•	Greenfield:				
Total area Total %		Total Area	Total %			
		2.2	100			



LPA Ref. No. L/177/01

Base Date: 1st April 2019

Site Name: Adj Filling Station, Bryncaerau

Housing Zone Llanelli

Major Settlement Trimsaran

Market Type Private Sector In 5 year supply since:

Owner / Developer Sean Dufy

Description of development:

Planning Status:

Development Plan: Carmarthenshire LDP allocation: T3/4/h1

Planning Consent	Application Type	Permission Date	Application No
	Outline	21/11/2002	GW/2504
T9b	Adopted Plan		CUDP
Road & plots layout for 7 houses	Full	07/07/2004	S/06919

The Site:



Grid Reference 244250 20

205311

Site Size:

Total Area 0.62ha

Categorisation:

С	•	Comp prior to last Study	Comp since last Study	Units Rem @ 1/4/19	U/C	2020	2021	2022	2023	2024	Cat. 3	Cat. 4
	7	0	0	7	0	0	0	0	0	0	7	0

<u>Brownfield</u>	•	Greenfield:				
Total area Total %		Total Area	Total %			
0	0	1	100			



Base Date: 1st April 2019

Site Name: Land at Heol Llanelli

LPA Ref. No. L/177/02

Housing Zone Llanelli

Major Settlement Trimsaran

Market Type Private Sector In 5 year supply since: 2005

Owner / Developer Kenoak Properties Ltd

Description of development:

Planning Status:

Development Plan: Carmarthenshire LDP allocation: T3/4/h6 (part)

Planning Consent	Application Typ	e Permission Date	Application No
			-
7 detatched dwellings (Phase 1)	Full	07/01/2005	S/07068
Proposed dwelling (plot5)	Full	19/11/2007	S/17585
Plot 2	Full	16/11/2009	S/21696
Plot 7	Full	29/05/2012	S/26438
Plot 10	Full	07/08/2013	S/28682



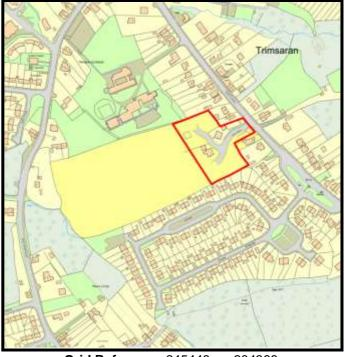
Site capacity reduced to 7 units (S/07068) - phase 1 of overall site.

last Study

Comp since Units Rem

@ 1/4/19

3



Grid Reference 245448 204368

Site Size:

Total Area 0.60ha

Categorisation:

Capacity Comp prior

to last Study

3

U/C	2020	2021	2022	2023	2024	Cat. 3	Cat. 4
Ο	1	1	1	0	0	0	0

Brownfield		Greenfield:				
Total area	Total %	Total Area	Total %			
0	0	1	100			



Base Date: 1st April 2019

Site Name: Adjacent County Primary School & Trilwm LPA Ref. No. L/177/03

Housing Zone Llanelli

Trimsaran

Major Settlement Market Type Private Sector

In 5 year supply since:

Owner / Developer

Description of development:

Planning Status:

Development Plan: Carmarthenshire LDP allocation: T3/4/h6 (part)

Planning Consent	Application Type	Permission Date	Application No
1 plot (Mr Stuart Jones)	Full	16/11/2009	S/21696
—			
The Site:			

Grid Reference 245357 204351

Site Size:

Total Area 1.09ha

Categorisation:

	Comp prior to last Study	Comp since last Study	Units Rem @ 1/4/19	U/C	2020	2021	2022	2023	2024	Cat. 3	Cat. 4
20	0	0	20	0	0	0	0	0	0	20	0

Brownfield	• •	Greenfield:				
Total area Total %		Total Area	Total %			
0	0	1	100			



Base Date: 1st April 2019

Site Name: Opposite Trilwm

LPA Ref. No. L/177/04

Housing Zone Llanelli

Major Settlement Trimsaran

Market Type Private Sector In 5 year supply since: 2012

Owner / Developer Kenwood Developments

Description of development:

Planning Status:

Development Plan: Carmarthenshire LDP allocation: T3/4/h7

Comp since

last Study

0

Planning Consent	Application Type	Permission Date	Application No
Residential development (no's not known)	Outline	09/08/2011	S/20834
Access Road & 6 plots on part of the site	Full	07/08/2003	GW/03659



204273

Site Size:

Trimsaran

Total Area 2.27ha

Categorisation:

23

Capacity Comp prior

to last Study

The Site:

Forecast Completions								
Units Rem @ 1/4/19	U/C	2020	2021	2022	2023	2024	Cat. 3	Cat. 4
22	0	0	0	0	0	0	22	0

Brownfield:			Greenfield:	
	Total area	Total %	Total Area	Total %
	0	0	1	100



LPA Ref. No. L/177/06

Base Date: 1st April 2019

Site Name: Adj 21 Heol Waun y Clun

Housing Zone Llanelli

Major Settlement Trimsaran

Market Type Private Sector In 5 year supply since:

Owner / Developer Mr JR Griffiths

Description of development:

Planning Status:

Development Plan: Carmarthenshire LDP allocation: T3/4/h4

Planning Consent	Application Type	Permission Date	Application No
	Full	22/07/1992	D5/13952
	Outline	03/10/1988	10700
Residential development	Outline	15/09/2005	S/10471
20 dwellings, access road (Mr JR Grifiths)	RM	23/12/2008	S/19881



Categorisation:

The landowner is seeking to sell the site.

Forecast Completions

					i Oiccas	t Compi	,110113			4	
		Comp since last Study		U/C	2020	2021	2022	2023	2024	Cat. 3	Cat. 4
20	0	0	20	0	0	0	0	0	0	20	0



Grid Reference 245099 204334

Site Size:

Total Area 0.53ha

<u>Brownfield</u>	•	Greenfield:				
Total area	Total %	Total Area	Total %			
0	0	1	100			



Base Date: 1st April 2019

Site Name: Adj Primary School

LPA Ref. No. L/177/07

Housing Zone Llanelli

Major Settlement Trimsaran

Market Type Private Sector In 5 year supply since:

Owner / Developer

Description of development:

Planning Status:

Development Plan: Carmarthenshire LDP allocation: T3/4/h6 (part)

Planning Consent	Application Type Permission Date Application No
	-
The Site:	

Grid Reference 245290 20

204327

Site Size:

Total Area 1.16ha

Categorisation:

Forecast Completions

	Comp prior to last Study	Comp since last Study	Units Rem @ 1/4/19	U/C	2020	2021	2022	2023	2024	Cat. 3	Cat. 4
28	0	0	28	0	0	0	0	0	0	28	0

Brownfield: Greenfield:
Total area Total % Total Area Total %

0 0 1.16 100



LPA Ref. No. L/177/08

Base Date: 1st April 2019

Site Name: North of Maes y Ffynnon

Housing Zone Llanelli

Major Settlement Trimsaran

Market Type Private Sector In 5 year supply since: 2012

Owner / Developer Mrs J Griffiths

Description of development:

Planning Status:

Development Plan: Carmarthenshire LDP allocation: T3/4/h5

on No	Application No	Permission Date	Application Type	Planning Consent
3068	S/23068	28/06/2011	Outline	Residential development
)231	S/30231	07/10/2015	VoC	Extend time
5524	S/35524	25/01/2018	VoC	Extend time
-				
_				

The Site:

Categorisation:

The landowner is seeking to sell the site.



-	Comp prior to last Study	Comp since last Study	Units Rem @ 1/4/19	U/C	2020	2021	2022	2023	2024	Cat. 3	Cat. 4
35	0	0	35	0	0	0	0	0	0	35	0



Grid Reference 245091 204196

Site Size:

Total Area 1.62ha

Brownfield	• •	Greenfield:				
Total area	Total %	Total Area	Total %			
0	0	1.62	100			



Base Date: 1st April 2019

Site Name: Rear of 7 Bryncaerau LPA Ref. No. L/177/10

Housing Zone Llanelli

Major Settlement Trimsaran

Market Type Private Sector In 5 year supply since: 2015

Owner / Developer Mr I Powell

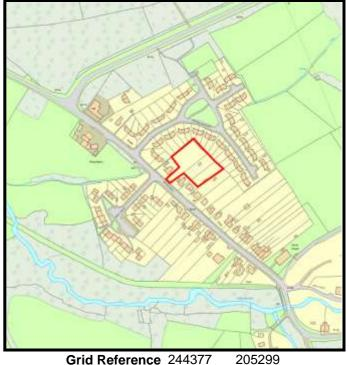
Description of development:

Planning Status:

Development Plan: Carmarthenshire LDP allocation: T3/4/h2

Planning Consent	Application Type	Permission Date	Application No
	Outline	29/06/2009	S/17083
9 dwellings - Awaiting signing of S106	Outline		S/26460

The Site:



205299

Site Size:

Total Area 0.3 ha

Categorisation:

Capa		Comp prior to last Study	Comp since last Study	Units Rem @ 1/4/19	U/C	2020	2021	2022	2023	2024	Cat. 3	Cat. 4
1	1	0	0	11	0	0	3	4	4	0	0	0

Brownfield	•	Greenfield:					
Total area	Total %	Total Area	Total %				



Base Date: 1st April 2019

Site Name: No. 20 Bryncaerau

LPA Ref. No. L/177/11

Housing Zone Llanelli

Major Settlement Trimsaran

Market Type Private Sector In 5 year supply since: 2015

Owner / Developer Mr P Pursglove

Description of development:

Planning Status:

Development Plan: Carmarthenshire LDP allocation: T3/4/h3

Planning Consent	Application Type	Permission Date	Application No
6 dwellings	Full	09/05/2018	S/23850

The Site:

Capacity of 5 due to net gain.

Grid Reference 244412 205166

Site Size:

Total Area 0.2 ha

Categorisation:

(Comp prior to last Study	Comp since last Study	Units Rem @ 1/4/19	U/C	2020	2021	2022	2023	2024	Cat. 3	Cat. 4
	5	0	0	5	0	0	2	3	0	0	0	0

Brownfield		Greenfield:					
Total area	Total %	Total Area	Total %				
	70	7 0	70				
0.2	100						
	Total area	Total area Total %	Total area Total % Total Area				



Site Name: 62 Heol y Neuadd, Llys Rafelston

LPA Ref. No. L/178/01

Base Date: 1st April 2019

Housing Zone Llanelli

Major Settlement Tumble

Market Type Private Sector In 5 year supply since: 2016

Owner / Developer Ravelston

Description of development:

Planning Status:

Development Plan: Carmarthenshire LDP allocation: GA3/h57

Planning Consent	Application Type	Permission Date	Application No
	Outline	06/01/1992	D5/14343
	Reserved Matters	14/01/1993	D5/14897
Detached 4 bed house (plot 2)	Full	30/10/2009	S/21720

The Site:



Grid Reference 253882

212265

Site Size:

Total Area 0.93ha

Categorisation:

	Forecas	t Compl	etions
_	0000	0004	0000

	Comp prior to last Study	Comp since last Study	Units Rem @ 1/4/19	U/C	2020	2021	2022	2023	2024	Cat. 3	Cat. 4
14	9	0	5	0	0	0	0	0	0	5	0

<u>Brownfield</u>		Greenfield:					
Total area	Total %	Total Area	Total %				
0	17	1	83				



Base Date: 1st April 2019

Site Name: Rhydycerrig Estate, Cwmmawr

LPA Ref. No. L/178/06

Housing Zone Llanelli

Major Settlement Tumble

Market Type Private Sector In 5 year supply since: 2013

Owner / Developer TRJ

Description of development:

Planning Status:

Development Plan: Carmarthenshire LDP allocation: GA3/h54

- /01/2008 S/15458
/01/2008 S/15458
/06/2013 S/24072
/06/2013

The Site:

The landowner has been contacted to ascertain their intentions with the site, the site is within their 5 year plan to complete.

Categorisation: Forecast Completions

					i oi coas	t Goillbic	,,,,,,				
Capacity	Comp prior to last Study		Units Rem @ 1/4/19	U/C	2020	2021	2022	2023	2024	Cat. 3	Cat. 4
13	3	0	10	0	0	0	0	0	0	10	0



Grid Reference 253140 212268

Site Size:

Total Area 1.21ha

<u>Brownfield</u>	•	Greenfield:					
Total area	Total %	Total Area	Total %				
1.21	100	0	0				



Base Date: 1st April 2019

Site Name: Central Garage, Llannon Road

LPA Ref. No. L/178/08

Housing Zone Llanelli

Major Settlement Tumble

Market Type Private Sector In 5 year supply since: 2014

Owner / Developer Main Unit Ltd

Description of development:

Planning Status:

Development Plan: Carmarthenshire LDP allocation: w/f

Planning Consent	Application Type	Permission Date	Application No
31 dwellings	Outline	24/02/2014	S/26485
24 dwellings	Full	19/06/2017	S/35152

The Site:



Grid Reference 254555

211400

Site Size:

Total Area 0.9 ha

Categorisation:

Capacit	Comp prior to last Study	•	Units Rem @ 1/4/19	U/C	2020	2021	2022	2023	2024	Cat. 3	Cat. 4
24	0	0	24	0	4	10	10	0	0	0	0

<u>Brownfield</u>	• •	Greenfield:				
Total area Total %		Total Area	Total %			
0.9	100	0	0			



Land between 22 & 28 Bethesda Road

Base Date: 1st April 2019

LPA Ref. No. L/178/13

Housing Zone Llanelli

Major Settlement Tumble

Market Type Private Sector In 5 year supply since: 2013

Owner / Developer Trustees of Rubec & Elloughton

Description of development:

Planning Status:

Development Plan: Carmarthenshire LDP allocation: GA3/h56

Planning Consent	Application Type	Permission Date	Application No
	Outline	19/03/2013	S/24446
Extension of time	VoC	03/02/2019	S/33805

The Site:

Categorisation:

The landowner has been contacted to ascertain their intentions with the site, after gaining permission on application S/33805 they intend to sell the site.

Forecast Completions

	Comp prior to last Study	-	Units Rem @ 1/4/19	U/C	2020	2021	2022	2023	2024	Cat. 3	Cat. 4
50	0	0	50	0	0	0	0	0	0	50	0



Grid Reference 253563 211957

Site Size:

Total Area 1.1 ha

<u>Brownfield</u>	•	Greenfield:			
Total area Total %		Total Area	Total %		
1.1	100	0	0		



Former Tumble RFC, Heol y Neuadd SA14 6EL

LPA Ref. No. L/178/15

Base Date: 1st April 2019

Tumble / Y Tymbl

Housing Zone Llanelli

Major Settlement Tumble

Market Type Private Sector In 5 year supply since: 2014

Owner / Developer Bassett & Macgregor Ltd

Description of development:

Planning Status:

Development Plan: Carmarthenshire LDP allocation: w/f

Planning Consent	Application Type	Permission Date	Application No
Demolition of Club & construction 10 houses	Full	07/03/2014	S/28624

The Site:

New Site 2014

Grid Reference 254060 212034

Site Size:

Total Area 0.2 ha

Categorisation: Forecast Completions

	Comp prior to last Study	Comp since last Study	Units Rem @ 1/4/19	U/C	2020	2021	2022	2023	2024	Cat. 3	Cat. 4
10	8	0	2	0	2	0	0	0	0	0	0

Brownfield Total area		Greenfield: Total Area	Total %
0.2	100	0	0



Land to the north of Tycroes Rugby Club, Penygarn Road SA18 3NY

LPA Ref. No. L/180/06

Base Date: 1st April 2019

Housing Zone Llanelli

Major Settlement Tycroes

Market Type Private Sector In 5 year supply since: 2016

Owner / Developer C Jenkins

Description of Up to 27 dwellings (3 affordable)

development:

Planning Status:

Development Plan: Carmarthenshire LDP allocation: w/f

Planning Consent	Application Type	Permission Date	Application No
Up to 27 dwellings	Outline	12/06/2015	S/29469
27 dwellings	RM	19/03/2019	S/37358

The Site:



Grid Reference 260828

210569

Site Size:

Total Area 1.3 ha

Categorisation:

Capacity	Comp prior to last Study	-	Units Rem @ 1/4/19	U/C	2020	2021	2022	2023	2024	Cat. 3	Cat. 4
27	0	0	27	0	0	7	10	10	0	0	0

Brownfield	• •	Greenfield:				
Total area Total %		Total Area	Total %			
0	0	1.3	100			



Base Date: 1st April 2019

Site Name: **Fforestfach** LPA Ref. No. L/180/11

Housing Zone Llanelli

Major Settlement Tycroes

Market Type Private Sector In 5 year supply since:

Owner / Developer Haywood Homes

Description of development:

Planning Status:

Development Plan: Carmarthenshire LDP allocation: GA3/h22

Planning Consent	Application Type Pe	ermission Date	Application No
27 dwellings	Full	01/04/2014	

The Site:



Grid Reference 261602

210444

Site Size:

Total Area 1.1 ha

Categorisation:

	•	Comp prior to last Study	Comp since last Study	Units Rem @ 1/4/19	U/C	2020	2021	2022	2023	2024	Cat. 3	Cat. 4
	27	0	0	27	0	7	10	10	0	0	0	0

<u>Brownfield</u>		Greenfield:			
Total area	Total %	Total Area	Total %		
0	0	1.1	100		



LPA Ref. No. L/180/12

Base Date: 1st April 2019

Site Name: Land at Heol Ddu

Housing Zone Llanelli

Major Settlement Tycroes

Market Type Private Sector In 5 year supply since: 2015

Owner / Developer PD Edenhall Ltd

Description of development:

Planning Status:

Development Plan: Carmarthenshire LDP allocation: GA3/h23

Planning Consent	Application Type	Permission Date	Application No
	Outline	21/05/2014	S/13960
Extension of time	VoC	28/12/2017	S/36609

The Site:

The applicant has submitted an application to discharge a condition on application S/13960. An application to vary the condition for the submission of reserved matters for a further 2 years.

Categorisation: Forecast Completions

Capacity	Comp prior	Comp since	Units Rem	U/C	2020	2021	2022	2023	2024	Cat. 3	Cat. 4
	to last Study	last Study	@ 1/4/19								
127	0	0	127	0	0	20	20	20	20	47	0



Grid Reference 260220 209994

Site Size:

Total Area 5.1 ha

<u>Brownfield</u>	• •	<u>Greenfield:</u>	
Total area	Total %	Total Area	Total %
5.1	100		