

Government Gazette

OF THE STATE OF NEW SOUTH WALES

Number 71

Friday, 29 August 2014

Published under the authority of the Government by the Parliamentary Counsel

LEGISLATION

Assents to Acts

ACTS OF PARLIAMENT ASSENTED TO

Legislative Council Office, Sydney, 26 August 2014

IT is hereby notified, for general information, that Her Excellency the Governor has, in the name and on behalf of Her Majesty, this day assented to the undermentioned Acts passed by the Legislative Council and Legislative Assembly of New South Wales in Parliament assembled, viz.:

Act No. 40, 2014 – An Act to constitute the St. Shenouda Coptic Orthodox Monastery (NSW) Property Trust and to specify its functions and to provide for the vesting of certain property in the Trust and for other purposes. [St. Shenouda Coptic Orthodox Monastery (NSW) Property Trust Act 2014]

Act No. 41, 2014 – An Act relating to the accessibility of mainstream services and facilities, the promotion of community inclusion and the provision of funding, support and services for people with disability and for other purposes. [Disability Inclusion Act 2014]

DAVID BLUNT, Clerk of the Parliaments

Other Legislation

THREATENED SPECIES CONSERVATION ACT 1995

NSW Scientific Committee

Notice of Preliminary Determinations

THE Scientific Committee has made Preliminary Determinations proposing that the following be listed in the relevant Schedules of the Threatened Species Conservation Act 1995.

Critically Endangered Species (Part 1 of Schedule 1A)

Eucalyptus sp. Cattai (Gregson s.n., 28 Aug 1954), a tree *Genoplesium insigne* D.L.Jones a terrestrial orchid

Critically Endangered Ecological Community (Part 2 of Schedule 1A) Agnes Banks Woodland in the Sydney Basin Bioregion Artesian Springs Ecological Community in the Great Artesian Basin

Endangered Ecological Community (Part 3 of Schedule 1)

Coolac-Tumut Serpentinite Shrubby Woodland in the NSW South Western Slopes and South Eastern Highlands Bioregions

Any person may make a written submission regarding these Preliminary Determinations. Send submissions to Suzanne Chate, PO Box 1967, Hurstville BC 1481. Submissions close 24 October 2014.

Copies of these Determinations, which contain the reasons for the determinations, may be obtained free of charge on the Internet www.environment.nsw.gov.au, by contacting the Scientific Committee Unit, PO Box 1967, Hurstville BC 1481. Tel: (02) 9585 6940 or Fax (02) 9585 6606 or in person at the Office of Environment and Heritage Information Centre, Level 14, 59-61 Goulburn Street, Sydney. Copies of the determinations may also be obtained from National Parks and Wildlife Service Area Offices and Visitor Centres, subject to availability.

Professor MICHELLE LEISHMAN, Chairperson, Scientific Committee



Notice of Final Determination

under the

Threatened Species Conservation Act 1995

The Scientific Committee established under the *Threatened Species Conservation Act 1995* has made a final determination to insert *Pterostylis chaetophora* M.A. Clem. & D.L. Jones as a vulnerable species under that Act and, accordingly, Schedule 2 to that Act is amended by inserting in alphabetical order the following in Part 1 under the heading "Orchidaceae" (under the heading "Plants"):

Pterostylis chaetophora M.A. Clem. & D.L. Jones

This Notice commences on the day on which it is published in the Gazette. Dated, this 24th day of July 2014.

Professor Michelle Leishman Chairperson of the Scientific Committee

Copies of final determination and reasons

Copies of the final determination and the reasons for it are available to members of the public (free of charge) as follows:

- (a) on the Internet at www.environment.nsw.gov.au,
- (b) by contacting the Scientific Committee Unit, by post C/- Office of Environment and Heritage, PO Box 1967, Hurstville BC NSW 1481, by telephone (02) 9585 6940 or by facsimile (02) 9585 6606,
- (c) in person at the Office of Environment and Heritage Information Centre, Level 14, 59–61 Goulburn St, Sydney.

s2014-275-06.d03



New South Wales

Notice of Final Determination

under the

Threatened Species Conservation Act 1995

The Scientific Committee established under the *Threatened Species Conservation Act 1995* has made a final determination to insert the species referred to in paragraph (a) as an endangered species under that Act and, as a consequence, to omit reference to the species referred to in paragraph (b) as a vulnerable species and, accordingly:

(a) Schedule 1 to that Act is amended by inserting in alphabetical order in Part 1 in the matter relating to Myrtaceae under the heading "Plants":

Eucalyptus macarthurii H. Deane & Maiden

(b) Schedule 2 to that Act is amended by omitting the following from Part 1 in the matter relating to Myrtaceae under the heading "Plants":

Eucalyptus macarthurii Deane & Maiden

This Notice commences on the day on which it is published in the Gazette. Dated, this 1st day of August 2014.

Professor Michelle Leishman Chairperson of the Scientific Committee

Copies of final determination and reasons

Copies of the final determination and the reasons for it are available to members of the public (free of charge) as follows:

- (a) on the Internet at www.environment.nsw.gov.au,
- (b) by contacting the Scientific Committee Unit, by post C/- Office of Environment and Heritage, PO Box 1967, Hurstville BC NSW 1481, by telephone (02) 9585 6940 or by facsimile (02) 9585 6606,
- (c) in person at the Office of Environment and Heritage Information Centre, Level 14, 59–61 Goulburn St, Sydney.

s2014-276-58.d02

2955

OFFICIAL NOTICES

Appointments

Department of Premier and Cabinet, Sydney 27 August 2014

CONSTITUTION ACT 1902

Ministerial Arrangements During the Absence from Duty of the Premier, Minister for Infrastructure and Minister for Western Sydney

PURSUANT to section 36 of the Constitution Act 1902, Her Excellency the Governor, with the advice of the Executive Council, has authorised the Honourable A. J. STONER, M.P., to act for and on behalf of the Premier and Minister for Infrastructure and that the Honourable A. L. AYRES, M.P., to act for and on behalf of the Minister for Western Sydney for the period from 2 to 6 September 2014, inclusive.

> MIKE BAIRD, M.P., Premier

GAMING AND LIQUOR ADMINISTRATION ACT 2007

Appointment

Independent Liquor and Gaming Authority

HER Excellency the Governor, with the advice of the Executive Council, has appointed David Bruce ARMATI under section 7 (1) (b) of the Gaming and Liquor Administration Act 2007 as a part-time member of the Independent Liquor and Gaming Authority from 31 August 2014 until 30 August 2018.

HER Excellency the Governor, with the advice of the Executive Council, has appointed David Bruce ARMATI under section 7 (4) of the Act as the Deputy Chairperson of the Authority from 31 August 2014 until 30 August 2018.

TROY GRANT, Minister for Hospitality, Gaming and Racing and Minister for the Arts

Roads and Maritime Services

ROADS ACT 1993

LAND ACQUISITION (JUST TERMS COMPENSATION) ACT 1991

Notice of Compulsory Acquisition of Land at Marsden Park in the Blacktown City Council area

Roads and Maritime Services by its delegate declares, with the approval of Her Excellency the Governor, that the land described in the schedule below is acquired by compulsory process under the provisions of the Land Acquisition (Just Terms Compensation) Act 1991 for the purposes of the Roads Act 1993.

K Durie Manager, Compulsory Acquisition & Road Dedication Roads and Maritime Services

SCHEDULE

ALL that piece or parcel of land situated in the Blacktown City Council area, Parish of Gidley and County of Cumberland, shown as Lot 24 Deposited Plan 1190560, being part of the land in Certificate of Title 1/213579.

The land is said to be in the possession of Jerry Xerri and Emanuela Xerri (registered proprietors) and Roads and Maritime Services (lessee).

(RMS Papers: SF2013/158690; RO SF2013/6039)

ROADS ACT 1993

Notice of Dedication of Land as Public Road at Manildra in the Cabonne Council area

Roads and Maritime Services, by its delegate, dedicates the land described in the schedule below as public road under section 10 of the Roads Act 1993.

K Durie Manager, Compulsory Acquisition & Road Dedication Roads and Maritime Services

SCHEDULE

All those pieces or parcels of land situated in the Cabonne Council area, Parish of Dulladerry and County of Ashburnham, shown as Lots 3 and 4 Deposited Plan 1192436.

(RMS Papers: SF2014/065128/1; RO SF2013/164006)

Department of Trade and Investment, Regional Infrastructure and Services

MINERALS

NOTICE is given that the following applications have been received:

EXPLORATION LICENCE APPLICATION

(T14-1122)

No. 5071, KBL MINING LIMITED (ACN 129 954 365), area of 100 units, for Group 1, dated 22 August 2014. (Cobar Mining Division).

MINING LEASE APPLICATIONS

(T14-1510)

No. 483, SPUR HILL U.T. PTY LTD (ACN 139 090 814) AND SPUR HILL NO2 PTY LIMITED (ACN 139 147 667), area of about 2776.6 hectares, to mine for coal, dated 19 August 2014. (Singleton Mining Division).

(T14-1511)

No. 484, SPUR HILL U.T. PTY LTD (ACN 139 090 814) AND SPUR HILL NO2 PTY LIMITED (ACN 139 147 667), area of about 14 hectares, to mine for coal, dated 19 August 2014. (Singleton Mining Division).

> The Hon. ANTHONY ROBERTS, M.P., Minister for Resources and Energy

NOTICE is given that the following application has been granted:

EXPLORATION LICENCE APPLICATIONS

(T14-1039)

No. 4994, now Exploration Licence No. 8286, CLAYSTONE MASONRY PTY LTD (ACN 081 802 879), Counties of Burnett and Murchison, Map Sheet (9038), area of 18 units, for Group 1 and Group 2, dated 8 August 2014, for a term until 8 August 2017.

(T14-1086)

No. 5040, now Exploration Licence No. 8279, RANGOTT MINERAL EXPLORATION PTY LIMITED (ACN 002 536 825), County of Blaxland, Map Sheet (8132), area of 3 units, for Group 1, dated 29 July 2014, for a term until 29 July 2017.

> The Hon. ANTHONY ROBERTS, M.P., Minister for Resources and Energy

PETROLEUM EXPLORATION LICENCE APPLICATIONS

(T13-1415)

No. 158 lodged by CEEMAC PTY LTD over 40 blocks in the (Orange Mining Division). Refusal took effect on 19 August 2014.

(T14-1701)

No. 159 lodged by CEEMAC PTY LTD over 12 blocks in the (Orange Mining Division). Refusal took effect on 19 August 2014.

(T14-1702)

No. 160 lodged by CEEMAC PTY LTD over 127 blocks in the (Orange Mining Division). Refusal took effect on 19 August 2014.

The Hon. ANTHONY ROBERTS, M.P., Minister for Resources and Energy

NOTICE is given that the following application has been withdrawn:

EXPLORATION LICENCE APPLICATION

(T14-1120)

No. 5069, PERILYA BROKEN HILL LIMITED (ACN 099 761 289), County of Yancowinna, Map Sheet (7233). Withdrawal took effect on 22 August 2014.

The Hon. ANTHONY ROBERTS, M.P., Minister for Resources and Energy

NOTICE is given that the following applications for renewal have been received:

(14-2820)

Authorisation No. 307, HARTLEY VALLEY COAL COMPANY PTY LTD (ACN 000 185 697), area of 2430 hectares. Application for renewal received 22 August 2014.

(14-2821)

Authorisation No. 416, COALEX PTY LTD (ACN 000 694 315) AND CLARENCE COAL INVESTMENTS PTY LIMITED (ACN 003 772 174), area of 1639 hectares. Application for renewal received 22 August 2014.

(14-2822)

Authorisation No. 451, COALEX PTY LTD (ACN 000 694 315), area of 699.7 hectares. Application for renewal received 22 August 2014.

(12-3582)

Exploration Licence No. 5609, NEWCREST OPERATIONS LIMITED (ACN 009 221 505), area of 1 units. Application for renewal received 19 August 2014.

(12-4188)

Exploration Licence No. 5979, TEMPLAR RESOURCES PTY LTD (ACN 085 644 944), area of 7 units. Application for renewal received 22 August 2014.

(06-0097)

Exploration Licence No. 6616, GLENELLA QUARRY PTY LTD (ACN 117 019 155), area of 9 units. Application for renewal received 21 August 2014.

(06-0230)

Exploration Licence No. 6631, THOMSON RESOURCES LTD (ACN 138 358 728), area of 19 units. Application for renewal received 18 August 2014.

(T08-0123)

Exploration Licence No. 7305, STANDARD IRON PTY LTD (ACN 131 971 438), area of 8 units. Application for renewal received 25 August 2014.

(T10-0040)

Exploration Licence No. 7599, GOLD AND COPPER RESOURCES PTY LIMITED (ACN 124 534 863), area of 1 units. Application for renewal received 22 August 2014.

(T10-0041)

Exploration Licence No. 7600, GOLD AND COPPER RESOURCES PTY LIMITED (ACN 124 534 863), area of 16 units. Application for renewal received 22 August 2014.

(T12-1046)

Exploration Licence No. 7960, CGNM RESOURCES PTY LTD (ACN 139 443 137), area of 7 units. Application for renewal received 21 August 2014.

The Hon. ANTHONY ROBERTS, M.P., Minister for Resources and Energy

RENEWAL OF CERTAIN AUTHORITIES

NOTICE is given that the following authorities have been renewed:

(08-6630)

Exploration Licence No. 5525, ANGLO COAL (DARTBROOK) PTY LTD (ACN 000 012 813) AND MARUBENI COAL PTY LTD (ACN 009 932 236), County of Brisbane, Map Sheet (9033), area of 692 hectares, for a further term until 21 September 2016. Renewal effective on and from 15 August 2014.

(13-1044)

Mining Lease No. 1308 (Act 1992), TAHMOOR COAL PTY LTD (ACN 076 663 968), Parish of Couridjah, County of Camden, Map Sheet (9029-4-S), area of 13.16 hectares, for a further term until 2 March 2035. Renewal effective on and from 24 June 2014.

(13-2398)

Mining Lease No. 1318 (Act 1992), CHARBON COAL PTY LIMITED (ACN 064 237 118) AND SK NETWORKS RESOURCES AUSTRALIA PTY LTD (ACN 003 964 225), Parish of Clandulla, County of Roxburgh, Map Sheet (8832-2-S, 8932-3-S), area of 983 hectares, for a further term until 29 June 2026. Renewal effective on and from 26 June 2014.

(13-2632)

Mining Lease No. 1323 (Act 1992), CENTENNIAL SPRINGVALE PTY LIMITED (ACN 052 096 812) AND SPRINGVALE SK KORES PTY LIMITED (ACN 051 015 402), Parish of Lidsdale, County of Cook; and Parish of Marrangaroo, County of Cook, Map Sheet (8931-3-S), area of 30.24 hectares, for a further term until 3 August 2035. Renewal effective on and from 28 June 2014.

> The Hon. ANTHONY ROBERTS, M.P., Minister for Resources and Energy

WITHDRAWAL OF APPLICATION FOR RENEWAL

NOTICE is given that the application for renewal in respect of the following authority has been withdrawn:

(14 - 1596)

Exploration Licence No. 6246, CARPENTARIA EXPLORATION LIMITED (ACN 095 117 981), County of Narromine, Map Sheet (8532), area of 6 units. The authority ceased to have effect on 8 August 2014.

> The Hon. ANTHONY ROBERTS, M.P., Minister for Resources and Energy

EXPIRY

(T91-0505)

Mineral Lease No. 6393 (Act 1906), REGINALD JOHN O'CONNELL, Parish of Naradin, County of Yancowinna. This title expired on 21 August 2014.

> The Hon. ANTHONY ROBERTS, M.P., Minister for Resources and Energy

NOTICE is given that the following application has been received:

REQUEST FOR CANCELLATION OF AUTHORITY

(T07-0531)

Exploration Licence No. 7195, ICARUS MINES PTY LTD (ACN 140 149 515), County of Argyle, area of 90 units. Application for Cancellation was received on 21 August 2014.

(T12-1173)

Exploration Licence No. 8073, GREENBURY PTY LIMITED (ACN 123 076 442), County of Wellesley, area of 10 units. Application for Cancellation was received on 21 August 2014.

(T13-1058)

Exploration Licence No. 8155, OCHRE RESOURCES PTY LTD (ACN 112 833 351), Counties of Wynyard and Goulburn, area of 100 units. Application for Cancellation was received on 22 August 2014.

The Hon. ANTHONY ROBERTS, M.P., Minister for Resources and Energy

PRIMARY INDUSTRIES

STOCK DISEASES ACT 1923

Appointment of Inspector

Notification No. 562

I, ANDREW COLIN SANGER, Director, Biosecurity Compliance, with the delegated authority of the Secretary of the Department of Trade and Investment, Regional Infrastructure and Services, pursuant to section 22C of the Stock Diseases Act 1923 ("the Act") and pursuant to section 6 (1) of the Act, hereby appoint Alicia Lynette MELLBERG as an inspector for the purposes of the Act.

Dated this 20th day of August 2014.

A. C. SANGER, Director, Biosecurity Compliance, Department of Primary Industries (an office within the Department of Trade and Investment, Regional Infrastructure and Services)

STOCK DISEASES ACT 1923

Appointment of Inspectors

Notification No. 562

I, ANDREW COLIN SANGER, Director, Biosecurity Compliance, with the delegated authority of the Secretary of the Department of Trade and Investment, Regional Infrastructure and Services, pursuant to section 22C of the Stock Diseases Act 1923 ("the Act") and pursuant to section 6 (1) of the Act, hereby appoint Justine Helen McNALLY, Heidi Elizabeth AUSTIN and Megan Elizabeth DAVIES as inspectors for the purposes of the Act.

Dated this 26th day of August 2014.

A. C. SANGER, Director Biosecurity Compliance, Department of Primary Industries (an office within the Department of Trade and Investment, Regional Infrastructure and Services)

STOCK MEDICINES ACT 1989

ORDER

Authorisation of Inspector

I, ANDREW COLIN SANGER, Director, Biosecurity Compliance, with the delegated authority of the Secretary of the Department of Trade and Investment, Regional Infrastructure and Services, pursuant to section 64 of the Stock Medicines Act 1989 ("the Act") and pursuant to section 48 of the Act, hereby authorise Alicia Lynette MELLBERG, to be an inspector for the purposes of the Act.

Dated this 20th day of August 2014.

A. C. SANGER, Director, Biosecurity Compliance, Department of Primary Industries (an office within the Department of Trade and Investment, Regional Infrastructure and Services)

LANDS

ARMIDALE CROWN LANDS OFFICE 108 Faulkner Street (PO Box 199A), Armidale NSW 2350 Phone: (02) 6770 3100 Fax (02) 6771 5348

NOTICE OF PURPOSE OTHER THAN THE **DECLARED PURPOSE PURSUANT** TO SECTION 34A (2) OF THE **CROWN LANDS ACT 1989**

PURSUANT to section 34A (2) (b) of the Crown Lands Act 1989, the Crown reserve with the declared public purpose specified in Column 2 of the Schedule, is to be used or occupied for a purpose other than the declared purpose specified in Column 1 of the Schedule.

> **KEVIN HUMPHRIES, M.P.,** Minister for Natural Resources, Lands and Water

SCHEDULE

Column 1

RI 531698)

Column 2

Grazing (Relevant Interest -Reserve No. 96290 Public Purpose: Future public requirements Notified: 27 August 1982 File Reference: 14/01689

SCHEDULE

Column 2

Column 1

Access (Relevant Interest -Section 34A Licence -RI 535444):

Storage Area (Relevant Interest -Section 34A Licence -RI 535444)

Section 34A Licence -

Reserve No. 751517 Public Purpose: Future public requirements Notified: 29 June 2007 File Reference: 14/05003

REVOCATION OF RESERVATION OF CROWN LAND

PURSUANT to section 90 of the Crown Lands Act 1989, the reservation of Crown land specified in Column 1 of the Schedule hereunder is revoked to the extent specified opposite thereto in Column 2 of the Schedule.

> **KEVIN HUMPHRIES, M.P.,** Minister for Natural Resources, Land and Water

> > Column 2

SCHEDULE

Column 1 Land District: Inverell Local Government Area: Guyra Shire Council Locality: Tingha Reserve No. 753678 Public Purpose: Future public requirements Notified: 29 June 2007 File Reference: 08/6311

The part being Lot 136, DP 753678, Parish: Swinton, County: Hardinge

DUBBO CROWN LANDS OFFICE 45 Wingewarra Street (PO Box 1840), Dubbo NSW 2830 Phone: (02) 6883 3300 Fax: (02) 6884 2067

ROADS ACT 1993

ORDER

Transfer of a Crown Road to a Council

IN pursuance of the provisions of section 151, Roads Act 1993, the Crown roads specified in Schedule 1 are transferred to the Roads Authority specified in Schedule 2 hereunder, as from the date of publication of this notice and as from that date the roads specified in Schedule 1 cease to be a Crown road.

KEVIN HUMPHRIES, M.P.,

Minister for Natural Resources, Lands and Water

SCHEDULE 1

The Crown public road west and part south of Lots 79 and 137, DP 756880 and west of Lot 136, DP 756880. Also the Crown public road east and part north of Lot 239, DP 756880, Parish of Erudgere, County of Wellington (as shown in diagram below, highlighted in red).



SCHEDULE 2

Road Authority: Mid-Western Regional Council. File No.: W538481 – 14/06862 Council's Reference: P1528811

GOULBURN OFFICE 159 Auburn Street, Goulburn NSW 2580 (PO Box 2215, Dangar NSW 2309) Phone: (02) 4824 3700 Fax: (02) 4822 4287

NOTICE OF PURPOSE OTHER THAN THE DECLARED PURPOSE PURSUANT TO SECTION 34A (2) OF THE CROWN LANDS ACT 1989

PURSUANT to section 34A (2) (b) of the Crown Lands Act 1989, the Crown reserve with the declared public purpose specified in Column 2 of the Schedule, is to be used or occupied for a purpose other than the declared purpose specified in Column 1 of the Schedule.

KEVIN HUMPHRIES, M.P.,

Minister for Natural Resources, Lands and Water

SCHEDULE

Column 1

Column 2

Grazing (Relevant Interest – Section 34A Licence – RI 535124) File Ref: 14/04172 Reserve No. 94330 Public Purpose: Future public requirements Notified: 20 February 1981 File Reference: 14/04172

GRAFTON OFFICE 49-51 Victoria Street, Grafton NSW 2460 (PO Box 2185, Dangar NSW 2309) Phone: 1300 886 235 Fax: (02) 6642 5375

NOTIFICATION OF CLOSING OF A ROAD

IN pursuance of the provisions of the Roads Act 1993, the road hereunder described is closed and the lands comprised therein cease to be public road and the rights of passage and access that previously existed in relation to the road is extinguished. Upon closing, title to the land, comprising the former public road, vests in the body specified in the Schedule hereunder.

> KEVIN HUMPHRIES, M.P., Minister for Natural Resources, Lands and Water

> > Description

Parish – Uralla; County – Sandon Land District – Armidale; LGA – Uralla

Road Closed: Lot 1, DP 1195098. File No.: 10/15270

Schedule

On closing, the land within Lot 1, DP 1195098 remains vested in the State of New South Wales as Crown land.

NOTICE OF PURPOSE OTHER THAN THE DECLARED PURPOSE PURSUANT TO SECTION 34A (2) OF THE **CROWN LANDS ACT 1989**

PURSUANT to section 34A (2) (b) of the Crown Lands Act 1989, the Crown reserve with the declared public purpose specified in Column 2 of the Schedule, is to be used or occupied for a purpose other than the declared purpose specified in Column 1 of the Schedule.

> KEVIN HUMPHRIES, M.P., Minister for Natural Resources, Lands and Water

SCHEDULE

Column 1

Column 2

Grazing (Relevant Interest -) Reserve No. 42990 Public Purpose: Temporary common for the use of the residents of Coraki Notified: 12 August 1908 File Reference: 13/09833

SCHEDULE

Column 2

Column 1

Grazing (Relevant Interest -) Reserve No. 90875 Public Purpose: Future public requirements Notified: 26 August 1977 File Reference: 13/09833

NOTICE OF PURPOSE OTHER THAN THE **DECLARED PURPOSE PURSUANT** TO SECTION 34A (2) OF THE **CROWN LANDS ACT 1989**

PURSUANT to section 34A (2) (b) of the Crown Lands Act 1989, the Crown reserve with the declared public purpose specified in Column 2 of the Schedule, is to be used or occupied for a purpose other than the declared purpose specified in Column 1 of the Schedule.

KEVIN HUMPHRIES, M.P.,

Column 2

Minister for Natural Resources, Lands and Water

SCHEDULE

Column 1 Agriculture (Relevant Interest -Section 34A Licence -RI 535265)

Reserve No. 751365 Public Purpose: Future public requirements Notified: 29 June 2007 File Reference: 13/15194

SCHEDULE

Column 2

Reserve No. 752817 Public Purpose: Future public requirements Notified: 29 June 2007 File Reference: 14/05924

SCHEDULE

Column 1

RI 536901)

Column 1

Driveway

RI 536901);

(Relevant Interest -

Section 34A Licence -

Section 34A Licence -

Access (Relevant Interest -

Access (Relevant Interest -Section 34A Licence -RI 536773);

Encroachments (Relevant Interest -Section 34A Licence -RI 536773)

Column 2 Dedication No. 1000277 Public Purpose: Hospital addition

Notified: 9 January 1959 File Reference: 13/09969

NEWCASTLE OFFICE 437 Hunter Street, Newcastle NSW 2300 (PO Box 2215, Dangar NSW 2309) Phone: (02) 1300 886 235 Fax: (02) 4925 3517

NOTICE OF PUBLIC PURPOSE PURSUANT TO SECTION 34A (2) (B) OF THE CROWN LANDS ACT 1989

PURSUANT to section 34A (2) (b) of the Crown Lands Act 1989, the Crown reserve specified in Column 1 of the Schedule is to be occupied for the additional purpose specified in Column 2 of the Schedule.

> KEVIN HUMPHRIES, M.P., Minister for Natural Resources, Lands and Water

SCHEDULE

Column 1

Column 2 Communication Facilities

Reserve No. 752458 Public Purpose: Future public requirements Notified: 29 June 2007 Parish: Dyrring County: Durham

NOTICE OF PUBLIC PURPOSE PURSUANT TO SECTION 34A (2) (B) OF THE CROWN LANDS ACT 1989

PURSUANT to section 34A (2) (b) of the Crown Lands Act 1989, the Crown reserve specified in Column 1 of the Schedule is to be occupied for the additional purpose specified in Column 2 of the Schedule.

> KEVIN HUMPHRIES, M.P., Minister for Natural Resources, Lands and Water

SCHEDULE

Column 1 Reserve No. 362 Public Purpose: Travelling stock Notified: 29 July 1878 Parish: Paringi County: Wentworth *Column 2* Communication Facilities

NOTIFICATION OF CLOSING OF A ROAD

IN pursuance of the provisions of the Roads Act 1993, the road hereunder described is closed and the lands comprised therein cease to be public road and the rights of passage and access that previously existed in relation to the road is extinguished. Upon closing, title to the land, comprising the former public road, vests in the body specified in the Schedule hereunder.

KEVIN HUMPHRIES, M.P., Minister for Natural Resources, Lands and Water Description

Parishes – Little Billabung, Forest Creek; County – Goulburn Land District – Albury; LGA – Greater Hume

Road Closed: Lot 1, DP 1198615. File No.: 07/5921:AD

Schedule

On closing, the land within Lot 1, DP 1198615 remains vested in the State of New South Wales as Crown land.

Description

Parish – Coolamin; County – Northumberland Land District – Maitland; LGA – Cessnock

Road Closed: Lot 372, DP 1174978.

File No.: MD05H556

Schedule

On closing, the land within Lot 372, DP 1174978 remains vested in the State of New South Wales as Crown land.

Description

Parish – Waugan; County – Ashburnham Land District – Forbes; LGA – Forbes

Road Closed: Lot 10, DP 1197685. File No.: 14/01758

Schedule

On closing, the land within Lot 10, DP 1197685 remains vested in the State of New South Wales as Crown land.

Description

Parish – Bulgeraga; County – Gregory Land District – Warren; LGA – Warren

Road Closed: Lot 1, DP 1181772. File No.: 12/02189:JT

Schedule

On closing, the land within Lot 1, DP 1181772 remains vested in the State of New South Wales as Crown land.

Description

Parish – Ganbenang; County – Westmoreland Land District – Lithgow; LGA – Lithgow

Road Closed: Lots 1-2, DP 1197597. File No.: CL/00420

Schedule

On closing, the land within Lots 1-2, DP 1197597 remains vested in the State of New South Wales as Crown land.

Parish – Nangar; County – Ashburnham Land District – Molong; LGA – Cabonne

Road Closed: Lot 1, DP 1195049. File No.: CL/00351

Schedule

On closing, the land within Lot 1, DP 1195049 remains vested in the State of New South Wales as Crown land.

On closing, the land within Lot 1, DP 1195049 becomes vested in the State of New South Wales as Crown Land.

Council's reference: 117621

Description

Parish – Broughton; County – Durham Land District – Singleton; LGA – Singleton

Road Closed: Lot 1, DP 1199121.

File No.: 13/14907

Schedule

On closing, the land within Lot 1, DP 1199121 remains vested in the State of New South Wales as Crown land.

Description

Parish – Boomley; County – Lincoln Land District – Dubbo; LGA – Warrumbungle

Road Closed: Lot 1, DP 1198837.

File No.: 09/11781

Schedule

On closing, the land within Lot 1, DP 1198837 remains vested in the State of New South Wales as Crown land.

Description

Parish – Errol; County – Bathurst Land District – Blayney; LGA – Blayney

Road Closed: Lot 1, DP 1188247. File No.: CL/00115

Schedule

On closing, the land within Lot 1, DP 1188247 remains vested in the State of New South Wales as Crown land.

Description

Parish – Lennox; County – Bathurst Land District – Orange; LGA – Cabonne

Road Closed: Lot 2, DP 1199105.

File No.: CL/00268

Schedule

On closing, the land within Lot 2, DP 1199105 remains vested in the State of New South Wales as Crown land.

SYDNEY METROPOLITAN OFFICE Level 12, Macquarie Tower, 10 Valentine Avenue, Parramatta NSW 2150 (PO Box 3935, Parramatta NSW 2124) Phone: (02) 8836 5300 Fax: (02) 8836 5365

ROADS ACT 1993

ORDER

Transfer of a Crown Road to Council

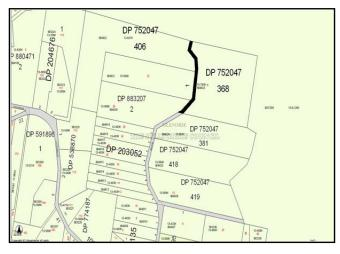
IN pursuance of the provisions of section 151, Roads Act 1993, the Crown public road specified in Schedule 1 is transferred to the Roads Authority specified in Schedule 2, as from the date of publication of this notice and from that date the road specified in Schedule 1 ceases to be a Crown public road.

> KEVIN HUMPHRIES, M.P., Minister for Natural Resources, Lands and Water and Minister for Western NSW

SCHEDULE 1

Land District – Windsor; Local Government Area – The Hills Shire; Parish – Nelson; County – Camden;

Crown public road known as Neich Road at Glenorie as shown by solid black shading on the diagram hereunder.



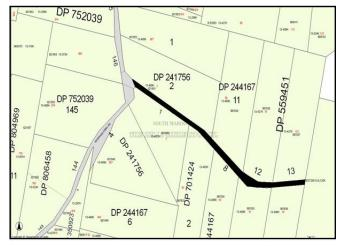
SCHEDULE 2

Roads Authority: The Hills Shire Council File No.: 14/06002

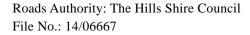
SCHEDULE 1

Land District – Windsor; Local Government Area – The Hills Shire; Parish – Maroota; County – Cumberland;

Crown public road known as Kearney Road at South Maroota as shown by solid black shading on the diagram hereunder.



SCHEDULE 2



TAMWORTH OFFICE 25-27 Fitzroy Street (PO Box 535), Tamworth NSW 2340 Phone: (02) 6764 5100 Fax: (02) 6766 3805

ROADS ACT 1993

Order

Transfer of Crown Road to Council

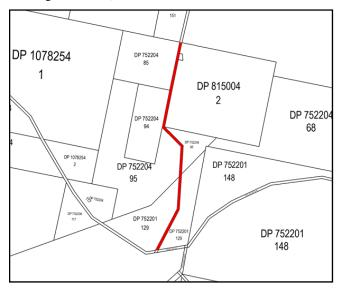
IN pursuance of provisions of section 151, Roads Act 1993, the Crown public road specified in Schedule 1 is transferred to the Roads Authority specified in Schedule 2 hereunder, as from the date of publication of this notice and as from that date the road specified in Schedule 1 ceases to be Crown public road.

KEVIN HUMPHRIES, M.P., Minister for Natural Resources, Lands and Water and Minister for Western NSW

SCHEDULE 1

Parishes – Wilson and Veness; County – Darling Land District – Tamworth L.G.A. – Tamworth Regional Council

Crown public road of 20.115 metres wide and described as within of Lot 129 in DP 752201 and Lot 95 in DP 752204 and east of Lots 85 and 94 in DP 752204 (as highlighted in the diagram below).



SCHEDULE 2

Roads Authority: Tamworth Regional Council File No.: 07/1417

WESTERN REGION OFFICE 45 Wingewarra Street, Dubbo NSW 2830 (PO Box 2185, Dangar NSW 2309) Fax: (02) 6884 2067

Phone: (02) 6883 5400

ADDITION TO RESERVED CROWN LAND

PURSUANT to section 88 of the Crown Lands Act 1989, the Crown land specified in Column 1 of the Schedule hereunder is added to the reserved land specified opposite thereto in Column 2 of the Schedule.

KEVIN HUMPHRIES, M.P., Minister for Natural Resources, Lands and Water

Column 2

SCHEDULE

Column 1

Land District: Walgett North Local Government Area: Walgett Shire Council Locality: Lightning Ridge Lot 182, DP 1076808, Parish Wallangulla, County Finch Area: 2601m² File Reference: 09/18582-02 Reserve No. 1024168 Public Purpose: Opal mining and exploration and public access Notified: 4 December 2009 Lot 128, DP 1118679, Parish Wallangulla, County Finch Lot 1952, DP 763834, Parish Kigwigil, County Finch Lot 3, DP 1158025, Parish Wallangulla, County Finch Lot 4, DP 1163616, Parish Wallangulla, County Finch Lot 1, DP 1167811, Parish Wallangulla, County Finch Lot 433, DP 1076808, Parish Wallangulla, County Finch Lot 2, DP 1164755, Parish Wallangulla, County Finch Lot 8001, DP 1169647, Parish Wallangulla, County Finch Lot 2, DP 1153975, Parish Wallangulla, County Finch Lot 1, DP 1145840, Parish Blackwood, County Finch Lot 500, DP 1193984, Parish Wallangulla, County Finch Lot 1000, DP 1117849, Parish Wallangulla, County Finch Lot 1003, DP 1117849, Parish Wallangulla, County Finch Lot 2, DP 1194722, Parish Mebea, County Finch New Area: 5169ha

DISSOLUTION OF RESERVE TRUST

PURSUANT to section 92 (3) of the Crown Lands Act 1989, the reserve trust specified in Column 1 of the Schedule hereunder, which was established in respect of the reserve specified opposite thereto in Column 2 of the Schedule, is dissolved.

> **KEVIN HUMPHRIES, M.P.** Minister for Natural Resources, Lands and Water

> > Column 2

SCHEDULE

Column 1 Canegrass Artesian Bore **Reserve Trust**

Reserve No. 97386 Public Purpose: Artesian bore Notified: 17 August 1984 File Reference: WL86R73

SCHEDULE

Broken Hill HACC Centre Reserve Trust

Column 2 Reserve No. 1001048 Public Purpose: Community purposes, accommodation Notified: 13 February 1998

File Reference: WL98R2

NOTICE OF PURPOSE OTHER THAN THE DECLARED PURPOSE PURSUANT TO SECTION 34A (2) OF THE **CROWN LANDS ACT 1989**

PURSUANT to section 34A (2) (b) of the Crown Lands Act 1989, the Crown reserve with the declared public purpose specified in Column 2 of the Schedule, is to be used or occupied for a purpose other than the declared purpose specified in Column 1 of the Schedule.

> KEVIN HUMPHRIES, M.P., Minister for Natural Resources, Lands and Water

SCHEDULE

Column 1 Dugout (Relevant Interest -Section 34A Licence -RI 535704) File reference 14/05150; Dugout (Relevant Interest -Section 34A Licence -RI 534705) File Reference: 14/03941

Column 2

Reserve No. 1013834 Public Purpose: Future public requirements Notified: 29 June 2007

Column 1

OFFICIAL NOTICES

OFFICIAL NOTICES

GRANTING OF A WESTERN LANDS LEASE

IT is hereby notified that under the provisions of section 28A of the Western Lands Act 1901, the Western Lands Leases of the lands specified in the following Schedule have been granted to the undermentioned persons.

The leases are subject to the provisions of the Western Lands Act 1901 and the Regulations thereunder. The land is to be used only for the purpose of Residence.

Initial rent will be \$100.00 per annum and re-assessed thereafter annually on 1 April of each year.

The Conditions and Reservations annexed to such leases are those Conditions published in the *New South Wales Government Gazette* of 20 March 2009, Folios 1416-1418.

All amounts due and payable to the Crown must be paid to the Department of Trade & Investment, Crown Lands by the due date.

KEVIN HUMPHRIES, M.P.,

Minister for Natural Resources, Lands and Water

WLL No.	Name of Lessee	File No.	Folio identifier	Area	Term o	f Lease		
W LL 110.	Nume of Lessee	File NO.	Folio identifier m^2	m^2	From	То		
15219	Bruce Ian THEW	14/01037	120/1120765	2851	28 August 2014	27 August 2034		
16267	Gladys Rosemarie Anne ENDACOTT	08/11494	57/1076808	3051	28 August 2014	27 August 2034		

Administrative District – Walgett North; Shire – Walgett Parish – Wallangulla/Mebea; County – Finch

WATER

WATER ACT 1912

APPLICATIONS under section 10, Part 2 of the Water Act APPLICATION under section 10, Part 2 of the Water Act 1912, as amended, have been received from:

PHILIP ANDREW McLENNAN for a pump on the Clarence River on Lot 16, DP 9270, Parish of Southampton, County of Clarence, for irrigation of 2 hectares (10 megalitres). Entitlement by way of permanent transfer (Our Ref: 30SL067283).

LINDA MARGARET CRESTANI for a pump on the Orara River on Lot 100, DP 1119091, Parish of Elland, County of Clarence, for irrigation of 9.5 hectares (63 megalitres). Entitlement by way of permanent transfer (Our Ref: 30SL067284).

Any inquiries should be directed to (02) 6641 6500. Written objections, from any local occupier or statutory authority, specifying the grounds and how their interests are affected, must be lodged with the NSW Office of Water, Locked Bag 10, Grafton NSW 2460 within 28 days of this publication.

> BART KELLETT. Water Regulation Officer

WATER ACT 1912

1912, as amended, has been received from:

RONALD MARTIN SMITH and LYNN SMITH for a pump on Poperaperan Creek on Easement within Lot 382, DP 857538, Parish of Moonee, County of Fitzroy, for water supply for domestic purposes (1 megalitre). Replacement licence (Our Ref: 30SL067286).

Any inquiries should be directed to (02) 6641 6500. Written objections, from any local occupier or statutory authority, specifying the grounds and how their interests are affected, must be lodged with the NSW Office of Water, Locked Bag 10, Grafton NSW 2460 within 28 days of this publication.

> BART KELLETT, Water Regulation Officer

Other Notices

ANTI-DISCRIMINATION ACT 1977

Exemption Order

- (A) Under the provisions of section 126 of the Anti-Discrimination Act 1977 (NSW), and on the recommendation of the Anti-Discrimination Board, but for the purposes only of meeting the Applicant's legal obligations pursuant to, Technical Assistance Agreements (TAA), pursuant to the United States International Traffic in Arms Regulations ('ITAR") and Export Administration Regulations ("EAR) ("the US Regulations"), the Applicant is granted an exemption from the provisions of sections 8, 10 and 51 and 52 of the Anti Discrimination Act 1977 to the extent necessary to permit the Applicant to do the following:
 - (a) ask present and future employees and contractors to disclose their full names;
 - (b) ask present and future employees and contractors to declare their exact citizenship (including any dual citizenship) and their country of birth;
 - (c) require present and future employees and contractors to produce a photocopy of their passport(s);
 - (d) require present and future employees and contractors to wear a badge confirming their right to access ITAR controlled defence articles, technical data and defence services (ITAR Controlled Material) or their level of access to any ITAR Controlled Material. Such badges may be coded but not in such a way as to identify the citizenship, as declared, or country of birth of the person, or the reasons for that person's level of access;
 - (e) require present and future employees and contractors involved in projects which use ITAR Controlled Material, to notify the Applicant of any change to their citizenship status, to the best of their knowledge and belief;
 - (f) restrict access, by means of transfer if necessary, to controlled technology to particular members of the Applicant's workforce, based on their citizenship or country of birth;
 - (g) reject applications from prospective employees and contractors for positions related to projects which use ITAR Controlled Material, based on the prospective employee or contractor's citizenship, as declared, or country of birth, but not on the basis of the prospective employee's descent, or ethnic or ethno-religious or national origin;
 - (h) advertise controlled positions with the Applicant as being subject to the exemption order;
 - (i) record and maintain a register (Register) of those employees and contractors that are permitted to access ITAR Controlled Material or work on controlled projects due to citizenship, or country of birth status. Access to the Register to be limited to only those employees, (including contractors' staff), contract workers and agents of the Applicant with a need to know; and
 - (j) ask present and future employees and contractors to execute a non-disclosure agreement in accordance with the license or technical assistance agreement required by the Department of State, United States

of America, in the event they are authorised to have access to ITAR Controlled Material.

- (B) This Exemption Order does not extend to any other identification, collection, storage or use of information in relation to any employee in respect of that employee's race, colour, nationality, descent or ethnic, ethnoreligious or national origin. Except to the extent expressly provided herein, this Exemption Order does not excuse, or purport to excuse, the Applicant from complying with their obligations pursuant to the Anti-Discrimination Act 1977 (NSW) or any other legislation or at common law.
- (C) The Applicant is required, prior to taking any action permitted by this Exemption Order, to provide all employees, and prospective employees with:
 - express notice that they may be adversely affected by this exemption if they are not an Australian citizen or if they hold dual citizenship;
 - (ii) a reasonable explanation in plain English of the nature of any adverse effects of such action to them; and
 - (iii) information (at the time of recruitment in the case of prospective employees) about how they can apply for Australian citizenship.
- (D) In addition to the above conditions the Applicant is required to:
 - 1. produce comprehensive anti-discrimination policies governing all aspects of the work and workforce, including management, and with particular regard to race discrimination, vilification and harassment and victimisation;
 - 2. establish concise and comprehensive dispute resolution and grievance procedures to receive, investigate and resolve discrimination complaints and grievances and, in particular, those relating to race discrimination, vilification and harassment and victimisation;
 - implement training programs, including at induction, to ensure that all members of the Applicants' workforces, including management, are fully informed of their rights and obligations under such policies and procedures particularly with regard to issues of race discrimination, vilification, harassment and victimisation;
 - 4. ensure that all members of the workforce, including management, receive regular education and training in issues of discrimination, particularly race discrimination, vilification, harassment and victimisation;
 - 5. take steps to fully inform the workforce, including management, of their rights under the Anti-Discrimination Act 1977 (NSW) (ADA) and, in particular (but not limited to) the complaints procedure under the ADA and to ensure that all members of the workforce, including management, are aware of the rights of aggrieved persons to take their complaints to the Anti-Discrimination Board and through the New South Wales Civil and Administrative Tribunal;

29 August 2014

- 6. take steps to fully inform the workforce, including management, of the requirements of, and their rights and obligations under, the Racial Discrimination Act 1975 (Cth);
- 7. notify the Board if the discriminatory terms and provisions of the relevant US legislation and/or Regulations are repealed or become inoperative, so that this Exemption Order may be revoked or amended.
- (E) The Applicant is required to advise the Anti-Discrimination Board, every six months from the date of this Exemption Order, over the three year period specified in the order, of:
 - (1) The steps they have taken to comply with all the above conditions, including:
 - (a) the number of job applicants rejected for ITAR purposes, but subsequently appointed to other roles within each reporting period
 - (b) the number of employees retrenched or redeployed due to ITAR requirements and any steps taken to minimise retrenchment or redeployment, and any steps taken generally to mitigate the impact of the Applicant's responsibility under ITAR on the deployment of its workforce within each reporting period;
 - (c) the number of vacancies advertised within each reporting period, including the number of such vacancies where candidates were required to satisfy ITAR related requirements.
 - (2) The implementation and compliance generally with the terms of this Exemption Order.
- (F) The Applicant is required to take all reasonable steps to ensure that any employees adversely affected by this exemption order, retain employment with the Applicant, and do not suffer a reduction in wages, salary or opportunity for advancement.

If the Applicant, in order to enable it to comply with the US Regulations or related contractual obligations associated with the US Regulations, moves a member of the workforce from one project to another, the Applicant must take reasonable steps both to explain to that person why the transfer has occurred and to avoid any racebased hostility that might result from the transfer.

Where prospective employees adversely affected by this Exemption Order would otherwise have been acceptable to the Applicant as employees, the Applicant is required to consider and, if feasible, implement reasonable and practicable alternatives to rejection, such as employment in other work or obtaining the necessary approvals under the US Regulations.

In this Exemption Order:

- (a) the expression 'the Applicant' means Raytheon Australia Pty Ltd; and
- (b) the expression 'ITAR Controlled Material' means controlled defence articles, technical data and defence services which is the subject of export controls under the US Regulations.

This exemption is for a period of five years.

Dated this 21st day of August 2014.

STEPAN KERKYASHARIAN, A.O., President, Anti-Discrimination Board of NSW

ASSOCIATIONS INCORPORATION ACT 2009

Cancellation of Incorporation Pursuant to Section 76

TAKE notice that the incorporation of the following associations is cancelled by this notice pursuant to section 76 of the Associations Incorporation Act 2009.

- The Australian Charity Football Incorporated Inc9885705
- Aloysie Second Chance Incorporated Inc9881441
- ANC International Organisation Incorporated Inc9884508
- Asia Pacific Union Incorporated Inc9881416
- Australia Chinese Student Club Incorporated Inc9879693
- Australian Chinese Student and Scholar Association Incorporated – Inc9878747
- Australian Overseas Student Assistance Association Incorporated – Inc9879754
- Australian Small Business Association Incorporated Inc9879942
- House of Indonesia Incorporated Inc9878049
- International Blue Sea Operation Incorporated Inc9883606
- JHAL Incorporated Inc9885315
- Probate Incorporated Inc9879818
- Sydney New Oriental Incorporated Inc9879712
- Society of Chinese Australian Academies Incorporated – Inc9879157
- Tsing Hua Alumni Association in Austalia Incorporated – Inc9879914
- Australian Business, Education & Migration Advisers Incorporated – Inc9880583
- (The) Vietnamese Dynamic Students (VDS) Incorporated – Inc9880005
- Pabrik Productions Incorporated Inc9883379

S.O.S. – Straight of da Streets Incorporated – Inc9880388

- Space3 Gallery Incorporated Inc9881678
- Vespa Club of Australia Incorporated Inc9880458
- Associazione Giovani Calabresi Australia Incorporated – Inc9883184
- Aust Eco-Cultural Association Incorporated Inc9877662
- Australian Anhui Association of Fellow Provincials Incorporated – Inc9882509
- Giffoni Film Festival Australia Incorporated Inc9885122
- Australian Escrow Incorporated Inc9881710
- Colleagues Rowing Club Incorporated Inc9878008

Creative Humanity Party Incorporated – Inc9880579

- DRAG (Darlinghurst Residents Action Group) Incorporated – Inc9881545
- Forever Young Academy Incorporated Inc9884481
- Splinter Theatre Company Inc Inc9879706

Surry Hills Central Incorporated - Inc9880764

Sydney Korean Women's Cultural Centre Incorporated – Inc9884505 The Reid Group Association Incorporated – Inc9880043 Triumphant! International Incorporated – Inc9885786

Bless Australia Incorporated – Inc9883398

Imagine Institute Incorporated - Inc9883410

OUTFM Incorporated – Inc9878161

Paddington Public School Community – Kids for Kids Incorporated – Inc9882653

RBay and EBay Residents' Association Incorporated - Inc9883900

Cancellation is effective as at the date of gazettal.

Dated this 27th day of August 2014.

ROBYNE LUNNEY, Delegate of the Commissioner, NSW Fair Trading

ASSOCIATIONS INCORPORATION ACT 2009

Cancellation of Incorporation Pursuant to Section 74

TAKE notice that the incorporation of the following associations is cancelled by this notice pursuant to section 74 of the Associations Incorporation Act 2009.

The Garden Northgong Incorporated - Inc9876470

Oz Guiding Hands Incorporated – Inc9888042

Richmond Valley Ratepayers & Residents Association Incorporated – Inc9884067

Green Day Out Incorporated – Inc9892243

C3 Church Foundation Incorporated – Y1494120

Drummoyne and Districts Historical Society Incorporated – Y2035106

Performance Illawarra Incorporated - Inc9879394

Hunter Valley Land Sailing Club Incorporated – Inc9893756

NSW Bioplastics Association Incorporated - Inc9883988

Rural Kiama Incorporated - Inc9883187

Mudbug Inc – Inc9893726

Calare District 4x4 Club Incorporated - Inc9894116

Zensen Lismore Judo Incorporated - Inc9888871

Avoca Beach Garden Club Inc – Y1445529

Southern Sydney Youth Refuge Association Incorporated – Y2268222

Australian Irish Welfare Bureau and Resource Centre (Illawarra) Incorporated – Y2427721

Children's Friends Incorporated - Inc9883365

Northern Beaches Natural Health & Wellness Cluster Incorporated – Inc9897534

TheBegaValley Network Incorporated - Inc9884294

The Light of Truth Incorporated - Inc9893461

Cancellation is effective as at the date of gazettal.

Dated 27th day of August 2014.

ROBYNE LUNNEY, Delegate of the Commissioner, NSW Fair Trading

DISTRICT COURT ACT 1973

District Court of New South Wales

Direction

PURSUANT to section 32 of the District Court Act 1973, I direct that the District Court shall sit in its civil jurisdiction at the place and time shown as follows:

10.00am	13 April 2015 (1 week)
	Sitting Cancelled
10.00am	4 May 2015 (2 weeks)
	In lieu of 27 April 2015
	(4 weeks)
10.00am	1 June 2015 (1 week)
	Sitting Cancelled
	10.00am 10.00am 10.00am

Dated this 21st day of August 2014.

D. M. PRICE, Chief Judge

DISTRICT COURT ACT 1973

District Court of New South Wales

Direction

PURSUANT to section 32 of the District Court Act 1973, I direct that the District Court shall sit in its civil jurisdiction at the place and time shown as follows:

Gosford 10.00am 3 November 2014 (2 weeks) In lieu of 10 November 2014 (1 week)

Dated this 25th day of August 2014.

D. M. PRICE, Chief Judge

GEOGRAPHICAL NAMES ACT 1966

ERRATUM

IN the notice referring to the assignment and discontinuation of geographical place names shown on the PARRAMATTA RIVER 1:25000 Topographic Map, Folio 675, 18 February 1977, the reserve name *Prince Alfred Park* was incorrectly assigned, the correct name for this reserve is *Prince Alfred Square*. This notice corrects that error.

D. MOONEY, Chairman

Geographical Names Board, PO Box 143, Bathurst NSW 2795

GEOGRAPHICAL NAMES ACT 1966

PURSUANT to the provisions of section 8 of the Geographical Names Act 1966, the Geographical Names Board hereby notifies that it proposes to assign the name:

Mayworth Park for a Reserve adjacent to Mayworth Avenue which also has a frontage to Widderson Street in the Port Macquarie-Hastings LGA.

The position and extent for this feature is recorded and shown within the Geographical Names Register of New South Wales. The proposal can also be viewed and submissions lodged on the Geographical Names Board website at (www. gnb.nsw.gov.au) from Friday, 29 August until Friday, 26 September 2014, alternatively written submissions may be lodged with the Secretary, Geographical Names Board, 346 Panorama Avenue, Bathurst NSW 2795.

In accordance with section 9 of the Geographical Names Act 1966 all submissions lodged may be subject to a freedom of information application and may be viewed by third party to assist the Board in considering this proposal.

> D. MOONEY, Chairman

Geographical Names Board, PO Box 143, Bathurst NSW 2795

PARENTS AND CITIZENS INCORPORATION ACT 1976

Section 13 (4)

Notice of Incorporation of Parents and Citizens Associations

THE following associations are hereby incorporated under the Parents and Citizens Associations Incorporation Act 1976.

- 1. Tingha Public School
- 2. Woniora Road School
- 3. Ingleburn High School
- 4. Warrawong High School

R/Director, Legal Services, Department of Education and Communities

PARENTS AND CITIZENS INCORPORATION ACT 1976

Section 13 (4)

Notice of Incorporation of Parents and Citizens Associations

THE following associations are hereby incorporated under the Parents and Citizens Associations Incorporation Act 1976:

- 1. Coorabell Public School
- 2. Governor Philip King Public School
- 3. Hill Top Public School
- 4. Seven Hills Public School
- 5. Cumberland High School

R/Director, Legal Services, Department of Education and Communities

PARENTS AND CITIZENS INCORPORATION ACT 1976

Section 13 (4)

Notice of Incorporation of Parents and Citizens Associations

THE following associations are hereby incorporated under the Parents and Citizens Associations Incorporation Act 1976:

- 1. Anna Bay Public School
- 2. Glenhaven Public School
- 3. Oran Park Public School

R/Director, Legal Services, Department of Education and Communities

POISONS AND THERAPEUTIC GOODS ACT 1966

Order under Clause 175 (1), Poisons and Therapeutic Goods Regulation 2008

Withdrawal of Drug Authority

IN accordance with the provisions of Clause 175 (1) of the Poisons and Therapeutic Goods Regulation 2008 an order has been made on Dr Ian Maxwell SULLIVAN, MED0001118388, of 12 Boorowa Street, Young NSW 2594, prohibiting him until further notice, as a medical practitioner from supplying or having possession of drugs of addiction as authorised by Clause 101 of the Regulation and issuing a prescription for a drug of addiction as authorised by Clause 77 of the Regulation.

This order is to take effect on and from 22 August 2014.

Dated at Sydney, 22 August 2014.

Dr MARY FOLEY, Secretary, Department of Health, New South Wales

POISONS AND THERAPEUTIC GOODS ACT 1966

Order under Clause 175 (1), Poisons and Therapeutic Goods Regulation 2008

Withdrawal of Drug Authority

IN accordance with the provisions of Clause 175 (1) of the Poisons and Therapeutic Goods Regulation 2008 an Order has been made on Mr Andrew William MANZIE of 78 Bee Farm Road, Springwood NSW 2777, prohibiting him, until further notice, as an ambulance officer employed in the Ambulance Service of NSW from having possession of and supplying drugs of addiction as authorised by Clause 101 (1) the Regulation.

This Order is to take effect on and from 25 August 2014.

Date at Sydney, 21 August 2014.

Dr MARY FOLEY, Secretary, Ministry of Health, New South Wales

POISONS AND THERAPEUTIC GOODS ACT 1966

POISONS AND THERAPEUTIC GOODS REGULATION 2008

Clause 35: Exemption to the Form of Prescription of Restricted Substances

IN accordance with Clause 35 (5) of the Poisons and Therapeutic Goods Regulation 2008, made under the Poisons and Therapeutic Goods Act 1966, I, Bruce Battye, Acting Chief Pharmacist, as a duly appointed delegate of the Secretary, NSW Ministry of Health do hereby exempt a registered medical practitioner who prescribes a restricted substance to a resident in a facility listed in Schedule 1 from the requirements of Clause 35 (1) (a) to (h) inclusive of the Poisons and Therapeutic Goods Regulation 2008.

Pursuant to Clause 35 (6) of the Regulation, this exemption is issued subject to the following conditions:

1. The prescription must be detailed on the National Residential Medication Chart published by the Australian Commission on Safety and Quality in Health Care and amended from time to time.

- 2. The prescription on the National Residential Medication Chart is issued by the medical practitioner in accordance with the requirements in the 'National Residential Medication Chart User Guide for Medical Practitioners – Valid for Phased Implementation to May 2014' published by the Australian Commission on Safety and Quality in Health Care and amended from time to time.
- 3. This exemption does not apply to a prescription issued for the following restricted substances:
 - a) Special restricted substances included in Appendix B to the Poisons and Therapeutic Goods Regulation 2008, or
 - b) Restricted substances listed in Clause 37 of the Poisons and Therapeutic Goods Regulations 2008.
- 4. The exemption is only valid until 31 March 2015.
- 5. For the avoidance of doubt, this exemption **does not apply** to a prescription issued for the supply of a drug of addiction (Schedule 8 substance).

SCHEDULE 1

Millrace Hostel; 422 Rouse Street, Tenterfield	
Mercy Place Albury; 578 Poole Street, Albury	
HammondCare Erina; 341 Terrigal Drive, Erina	
BCS Yallambi Centre; 268 Pennant Hills Road, Carlingford	
Leighton Lodge Nursing Home; 10 Murrua Road, North Turramurra	
BCS Cooinda Court; 159-165 Balaclava Road, Marsfield	
The Meadows; Judd Avenue, Hammondville	
HammondCare Southwood; Judd Avenue, Hammondville	
Bond House; Judd Avenue, Hammondville	
The Pines; Judd Avenue, Hammondville	
BCS Dorothy Henderson Lodge; 157 Balaclava Road, Marsfield	
HammondCare Woy Woy; 286 Railway Street, Woy Woy	
Seabreeze Community Aged Care; 41-51 Ballina Stree Pottsville	et,
Presbyterian Aged Care Apsley Riverview; 2E Hill Street, Walcha	
Calare Residential Aged Care Facility; 124 March Street, Orange	
Blacktown Nursing Home; 190 Stephen Street, Blacktown	
Guildford Nursing Home; corner Railway Terrace and Bursill Street, Guildford	
Greenwood Nursing Home; 9-17 Hinemoa Avenue, Normanhurst	
Manly Vale Nursing Home; corner Condamine and Gordon Streets, Manly Vale	
Mountview Nursing Home; 57 Mulgoa Road, Penrith	
Seven Hills Nursing Home; 1 Crews Road, Seven Hill	s
Wyoming Nursing Home; 47 Grosvenor Crescent, Summer Hill	
Yagoona Nursing Home; 253 Cooper Road, Yagoona	

Caroline Cl	nisholm Nursing Home;						
274 Burns Bay Road, Lane Cove							
Glenwood Nursing Home; 34 Greenwich Road,							
Greenwich							
Sirius Cove	Nursing Home; 17 Clanalpine Street,						
Mosman							
Hammond	Care Horsley; 116 Shone Avenue, Horsley						
Menaville M	Nursing Home; 121 Frederick Street,						
Rockdale							
Alloa Aged	Care; 34 Bayview Street, Arncliffe						
BCS Orana	Centre; 193-201 Brisbane Water Drive,						
Point Clare							
Hammond	Care Miranda; 19 Kiama Street, Miranda						

The exemption to the Form of Prescription of Restricted Substances issued under Clause 35 of the Poisons Therapeutic Goods Regulation on the 30th of May 2014 for the purpose of the National Residential Medication Chart is hereby revoked.

Signed this 27th day of August 2014.

BRUCE BATTYE, Acting Chief Pharmacist, Delegate of the Secretary

POISONS AND THERAPEUTIC GOODS ACT 1966 POISONS AND THERAPEUTIC GOODS REGULATION 2008

Clause 39: Exemption to the Supply on Prescription in Proper Form of Restricted Substances

IN accordance with Clause 39 (4) of the Poisons and Therapeutic Goods Regulation 2008, made under the Poisons and Therapeutic Goods Act 1966, I, Bruce Battye, Acting Chief Pharmacist, as a duly appointed delegate of the Secretary, NSW Ministry of Health, do hereby exempt a pharmacist working in a pharmacy included on the Pharmacy of Council of New South Wales Register of Pharmacies that is listed in Column B of Schedule 1 from the requirements of Clause 39 (1) of the Poisons and Therapeutic Goods Regulation 2008.

Pursuant to Clause 39 (5) of the Regulation, this exemption is issued subject to the following conditions:

- 1. The prescription is issued on the National Residential Medication Chart published by the Australian Commission on Safety and Quality in Health Care and amended from time to time, by a medical practitioner in accordance with the requirements in the 'National Residential Medication Chart User Guide for Medical Practitioners – Valid for Phased Implementation to May 2014' also published by the Australian Commission on Safety and Quality in Health Care and amended from time to time.
- 2. The prescription is in relation to a resident of a facility listed in Column A of Schedule 1 and is dispensed by a pharmacist working in a pharmacy included on the Pharmacy of Council of New South Wales Register of Pharmacies that is listed in the corresponding row of Column B of Schedule 1.
- The supply of a restricted substance by a pharmacist is in accordance with 'National Residential Medication Chart User Guide for Pharmacists – Valid for Phased Implementation to May 2014'

published by the Australian Commission on Safety and Quality in Health Care and amended from time to time.

- 4. A duplicate copy of the prescription issued on the National Residential Medication Chart must be retained at the pharmacy for a period of two years commencing on the latest date on which a restricted substance was supplied, and be made available for an inspection by an inspector appointed under Section 42 of the Poisons and Therapeutic Goods Act 1966.
- 5. This exemption does not apply to the supply on a prescription issued for the following restricted substances:
 - a) Special restricted substances included in Appendix B to the Poisons and Therapeutic Goods Regulation 2008, or
 - b) Restricted substances listed in Clause 37 of the Poisons and Therapeutic Goods Regulations 2008.
- 6. The exemption is only valid until 31 March 2015.
- 7. For the avoidance of doubt, this exemption does not apply to the supply of a drug addiction (Schedule 8) substance.

SCHEDOLE I							
Column A	Column B						
Millrace Hostel; 422 Rouse Street, Tenterfield	Tenterfield Soul Pattinson Chemist; 248 Rouse Street, Tenterfield						
Mercy Place Albury; 578 Poole Street, Albury	Terry White Chemist Albury; 541-543 Dean Street, Albury						
HammondCare Erina; 341 Terrigal Drive, Erina	Luca's Chemist at Copa; Shop 3, 202-204 Del Monte Place, Copacabana						
BCS Yallambi Centre; 268 Pennant Hills Road, Carlingford	Gilchrist's Pharmacy; 465 Forest Road, Bexley						
Leighton Lodge Nursing Home; 10 Murrua Road, North Turramurra	Pharmacy 4 Less Hornsby; 171 Pacific Highway, Hornsby						
BCS Cooinda Court; 159-165 Balaclava Road, Marsfield	Gilchrist's Pharmacy; 465 Forest Road, Bexley						
The Meadows; Judd Avenue, Hammondville	J. M. Chen L. Chen Chemists; 44 Walder Road, Hammondville						
HammondCare Southwood; Judd Avenue, Hammondville	J. M. Chen L. Chen Chemists; 44 Walder Road, Hammondville						
Bond House; Judd Avenue, Hammondville	J. M. Chen L. Chen Chemists; 44 Walder Road, Hammondville						

SCHEDULE 1

Column A	Column B
The Pines; Judd Avenue, Hammondville	J. M. Chen L. Chen Chemists; 44 Walder Road, Hammondville
BCS Dorothy Henderson Lodge; 157 Balaclava Road, Marsfield	Gilchrist's Pharmacy; 465 Forest Road, Bexley
HammondCare Woy Woy; 286 Railway Street, Woy Woy	Mega Save Chemist Erina Fair; Shops 343-44, Erina Fair, Erina
Seabreeze Community Aged Care; 41-51 Ballina Street, Pottsville	Pottsville Waters Pharmacy; Shop 1, Pottsville Waters Shopping Centre, 7 Overall Drive, Pottsville
Seabreeze Community Aged Care; 41-51 Ballina Street, Pottsville	Cabarita Pharmacy Boganar; Shop 1, 49-51 Coast Road, Bogangar
Presbyterian Aged Care Apsley Riverview; 2E Hill Street, Walcha	King's Pharmacy; 10n Derby Street, Walcha
Calare Residential Aged Care Facility; 124 March Street, Orange	Best Buy Pharmacy Orange; 171 Lords Place, Orange
Blacktown Nursing Home; 190 Stephen Street, Blacktown	Chemist Connect; Shops 10 & 11, 368 Hamilton Road, Fairfield West
Guildford Nursing Home; corner Railway Terrace and Bursill Street, Guildford	Chemist Connect; Shop 11, 368 Hamilton Road, Fairfield West
Greenwood Nursing Home; 9-17 Hinemoa Avenue, Normanhurst	Mega Save Chemist – Randwick; 153 Alison Road, Randwick
Manly Vale Nursing Home; corner Condamine and Gordon Streets, Manly Vale	Chemist Connect; Shops 10 & 11, 368 Hamilton Road, Fairfield West
Mountview Nursing Home; 57 Mulgoa Road, Penrith	Chemist Connect; Shops 10 & 11, 368 Hamilton Road, Fairfield West
Seven Hills Nursing Home; 1 Crews Road, Seven Hills	Chemist Connect; Shops 10 & 11, 368 Hamilton Road, Fairfield West
Wyoming Nursing Home; 47 Grosvenor Crescent, Summer Hill	Chemist Connect; Shops 10 & 11, 368 Hamilton Road, Fairfield West

Column A	Column B	
Yagoona Nursing Home; 253 Cooper Road, Yagoona	Family Pharmacy Granville; 1/60 South Street, Granville	
Yagoona Nursing Home; 253 Cooper Road, Yagoona	Roseland Day & Night Chemist; 1252 Canterbury Road, Roselands	
Yagoona Nursing Home; 253 Cooper Road, Yagoona	Kim Vinh Pharmacy; 310 Chapel Road, Bankstown	
Yagoona Nursing Home; 253 Cooper Road, Yagoona	Pharmacy 4 Less Lakemba; 10/49 The Boulevarde, Lakemba	
Caroline Chisholm Nursing Home; 274 Burns Bay Road, Lane Cove	Gavin Starr – Pharmacist Advice; 36 Burns Bay Road, Lane Cove	
Glenwood Nursing Home; 34 Greenwich Road, Greenwich	Gavin Starr – Pharmacist Advice; 36 Burns Bay Road, Lane Cove	
Sirius Cove Nursing Home; 17 Clanalpine Street, Mosman	Gavin Starr – Pharmacist Advice; 36 Burns Bay Road, Lane Cove	
HammondCare Horsley; 116 Shone Avenue, Horsley	Night & Day Chemist Warrawong; 45 King Street, Warrawong	
Menaville Nursing Home; 121 Frederick Street, Rockdale	Carlton Railway Pharmacy; 34 Carlton Parade, Carlton	
Alloa Aged Care; 34 Bayview Street, Arncliffe	Carlton Railway Pharmacy; 34 Carlton Parade, Carlton	
BCS Orana Centre; 193-201 Brisbane Water Drive, Point Clare	Point Clare Pharmacy; 61 Brisbane Water Drive, Point Clare	
HammondCare Miranda; 19 Kiama Street, Miranda	Kingsway Night & Day Pharmacy; Shops 8 & 9, 206-214 The Kingsway, Cronulla	

The exemption to the Supply on Prescription in Proper Form of Restricted Substances issued under Clause 35 of the Poisons Therapeutic Goods Regulation on the 30th of May 2014 for the purpose of the National Residential Medication Chart is hereby revoked.

Signed this 27th day of August 2014.

BRUCE BATTYE, Acting Chief Pharmacist, Delegate of the Secretary

RURAL FIRES ACT 1997

Local Bush Fire Danger Period Variation

PURSUANT to section 82 of the Rural Fires Act 1997, as amended, the Commissioner of the NSW Rural Fire Service, following consultation with the local stakeholders, declares the following Local Bush Fire Danger Period Variation:

Area of Variation:

Blue Mountains City Council

The Local Bush Fire Danger period has been extended for the period commencing 1 September until 30 September 2014.

During this period permits pursuant to section 87 of the Rural Fires Act 1997, as amended, will be required for the lighting of fire for the purposes of land clearance or fire breaks.

Dated: 22 August 2014.

ROB ROGERS, A.F.S.M., Deputy Commissioner, Director, Operational Services (delegate)

RURAL FIRES ACT 1997

Local Bush Fire Danger Period Variation

PURSUANT to section 82 of the Rural Fires Act 1997, as amended, the Commissioner of the NSW Rural Fire Service, following consultation with the local stakeholders, declares the following Local Bush Fire Danger Period Variation:

Area of Variation: Blacktown City Council

Fairfield City Council Penrith City Council

The Local Bush Fire Danger period has been extended for the period commencing 1 September until 30 September 2014.

During this period permits pursuant to section 87 of the Rural Fires Act 1997, as amended, will be required for the lighting of fire for the purposes of land clearance or fire breaks.

Dated: 22 August 2014.

ROB ROGERS, A.F.S.M., Deputy Commissioner, Director, Operational Services (delegate)

RURAL FIRES ACT 1997

Local Bush Fire Danger Period Variation

PURSUANT to section 82 of the Rural Fires Act 1997, as amended, the Commissioner of the NSW Rural Fire Service, following consultation with the local stakeholders, declares the following Local Bush Fire Danger Period Variation:

Area of Variation:

Hawkesbury City Council

The Local Bush Fire Danger period has been extended for the period commencing 1 September until 30 September 2014. During this period permits pursuant to section 87 of the Rural Fires Act 1997, as amended, will be required for the lighting of fire for the purposes of land clearance or fire breaks.

Dated: 22 August 2014.

ROB ROGERS, A.F.S.M., Deputy Commissioner, Director, Operational Services (delegate)

RURAL FIRES ACT 1997

Local Bush Fire Danger Period Variation

PURSUANT to section 82 of the Rural Fires Act 1997, as amended, the Commissioner of the NSW Rural Fire Service, following consultation with the local stakeholders, declares the following Local Bush Fire Danger Period Variation:

Area of Variation:

The Council of the Municipality of Kiama Shellharbour City Council Wollongong City Council

The Local Bush Fire Danger period has been extended for the period commencing 1 September until 30 September 2014.

During this period permits pursuant to section 87 of the Rural Fires Act 1997, as amended, will be required for the lighting of fire for the purposes of land clearance or fire breaks.

Dated: 22 August 2014.

ROB ROGERS, A.F.S.M., Deputy Commissioner, Director, Operational Services (delegate)

RURAL FIRES ACT 1997

Local Bush Fire Danger Period Variation

PURSUANT to section 82 of the Rural Fires Act 1997, as amended, the Commissioner of the NSW Rural Fire Service, following consultation with the local stakeholders, declares the following Local Bush Fire Danger Period Variation:

Area of Variation: Camden Council Campbelltown City Council Liverpool City Council

The Local Bush Fire Danger period has been extended for the period commencing 1 September until 30 September 2014.

During this period permits pursuant to section 87 of the Rural Fires Act 1997, as amended, will be required for the lighting of fire for the purposes of land clearance or fire breaks.

Dated: 22 August 2014.

ROB ROGERS, A.F.S.M., Deputy Commissioner, Director, Operational Services (delegate)

RURAL FIRES ACT 1997

Local Bush Fire Danger Period Variation

PURSUANT to section 82 of the Rural Fires Act 1997, as amended, the Commissioner of the NSW Rural Fire Service, following consultation with the local stakeholders, declares the following Local Bush Fire Danger Period Variation:

Area of Variation: Wingecarribee Shire Council Wollondilly Shire Council

The Local Bush Fire Danger period has been extended for the period commencing 1 September until 30 September 2014.

During this period permits pursuant to section 87 of the Rural Fires Act 1997, as amended, will be required for the lighting of fire for the purposes of land clearance or fire breaks.

Dated: 22 August 2014.

ROB ROGERS, A.F.S.M., Deputy Commissioner, Director, Operational Services (delegate)

RURAL FIRES ACT 1997

Local Bush Fire Danger Period Variation

PURSUANT to section 82 of the Rural Fires Act 1997, as amended, the Commissioner of the NSW Rural Fire Service, following consultation with the local stakeholders, declares the following Local Bush Fire Danger Period Variation:

Area of Variation:

Tamworth Regional Council

The Local Bush Fire Danger period has been extended for the period commencing 1 September until 30 September 2014.

During this period permits pursuant to section 87 of the Rural Fires Act 1997, as amended, will be required for the lighting of fire for the purposes of land clearance or fire breaks.

Dated: 22 August 2014.

ROB ROGERS, A.F.S.M., Deputy Commissioner, Director, Operational Services (delegate)

RURAL FIRES ACT 1997

Local Bush Fire Danger Period Variation

PURSUANT to section 82 of the Rural Fires Act 1997, as amended, the Commissioner of the NSW Rural Fire Service, following consultation with the local stakeholders, declares the following Local Bush Fire Danger Period Variation:

Area of Variation:

Sutherland Shire Council

The Local Bush Fire Danger period has been extended for the period commencing 1 September until 30 September 2014. During this period permits pursuant to section 87 of the Rural Fires Act 1997, as amended, will be required for the lighting of fire for the purposes of land clearance or fire breaks.

Dated: 22 August 2014.

ROB ROGERS, A.F.S.M., Deputy Commissioner, Director, Operational Services (delegate)

RURAL FIRES ACT 1997

Local Bush Fire Danger Period Variation

PURSUANT to section 82 of the Rural Fires Act 1997, as amended, the Commissioner of the NSW Rural Fire Service, following consultation with the local stakeholders, declares the following Local Bush Fire Danger Period Variation:

Area of Variation:

Gunnedah Shire Council Liverpool Plains Shire Council Upper Hunter Shire Council

The Local Bush Fire Danger period has been extended for the period commencing 1 September until 30 September each year.

During this period permits pursuant to section 87 of the Rural Fires Act 1997, as amended, will be required for the lighting of fire for the purposes of land clearance or fire breaks.

Dated: 27 August 2014.

ROB ROGERS, A.F.S.M., Deputy Commissioner, Director, Operational Services (delegate)

PASSENGER TRANSPORT REGULATION 2007

Clause 76 (1) (c) Designation of Routes

Order

Bus passenger services

Transport for NSW, pursuant to Clause 76 of the Passenger Transport Regulation 2007, does by this Order designate each of the following bus routes as a route for which a smartcard may be used:

Operator: State Transit Authority

Routes:

406	412	413	415	422	426	428
431	441	444	445	470	473	476
477	478	479	487	490	491	492
493	495					
		1				
L23	L28]				
603	604	604b	607	609e	612a	612b
612h	612i	613	615	615b	615c	615d
615e	615f	618b	623a	623b	624	627
628	628a	629	637	648	653a	662h
667	669	669c	669d	671b	672	672c

672e	673a	674a	674b	674c	675b	676
676b	677b	678	678a	678b	678e	684a
684f	684g	687a	687b	688	690a	690f
691	692a	692b	692c	692f	692h	692i
692k	692n	692s	693	693a	693b	695b
699a						

To facilitate the progressive introduction of smartcard technology on the Operator's bus fleet, this Order applies only to buses displaying a sign "Opal bus" or "Opal on this bus".

Date of effect

This Order takes effect on 3 September 2014.

Dated: 25 August 2014.

FERGUS GAMMIE, Deputy Director-General, Transport Services (a Delegate of Transport for NSW)

PASSENGER TRANSPORT REGULATION 2007

Clause 76 (1) (c) Designation of Routes

Order

Bus passenger services

Transport for NSW, pursuant to Clause 76 of the Passenger Transport Regulation 2007, does by this Order designate each of the following bus routes as a route for which a smartcard may be used:

Operator: Hunter Valley Buses Pty Ltd

Routes:

ales.	utes.						
260	261	262	263	267	268	269	
270	271	273	274	275	276	278	
279	280	281					
6153	6157	6159	6161	6163	6164	6165	
6177	6179	6181	6183	6185	6187	6189	
6193	6195	6197	6199	6203	6204	6205	
6206	6207	6208	6209	6211	6213	6215	
6217	6218	6220	6221	6222	6223	6225	
6226	6227	6229	6239	6240	6241	6244	
6249	6254	6256	6258	6260	6266	6271	
6276	6278	6279	6280	6281	6283	6289	
6290	6291	6292	6294	6400	6401	6402	
6403	6404	6405	6406	6407	6409	6410	
6411	6412	6413	6414	6415	6416	6417	
6418	6419	6420	6421	6422	6423	6424	
6425	6426	6427	6428	6429	6430	6431	
6432	6433	6434	6435	6436	6437	6438	
6439	6440	6441	6442	6443	6444	6445	
6446	6447	6448	6450	6452	6453	6454	
6455	6456	6457	6458	6459	6460	6461	
6462	6463	6464	6465	6466	6468	6469	
6470	6471	6472	6473	6474	6475	6476	
6477	6478	6479	6480	6481	6482	6483	

29 August	2014
-----------	------

6484	6485	6486	6487	6488	6489	6490
6491	6493	6495	6497	6499	6501	6503
6505	6507	6509	6511	6517	6519	6521
6523	6525	6527	6529	6531	6600	6601
6602	6603	6605	6606	6607	6608	6609
6610	6611	6612	6613	6615	6616	6617
6618	6619	6620	6621	6622	6623	6624
6625	6626	6627	6628	6629	6630	6631
6632	6633	6634	6635	6636	6637	6638
6639	6640	6641	6642	6643	6644	6646
6648	6649	6651	6652	6653	6654	6655
6656	6657	6658	6659	6660	6661	6662
6663	6664	6665	6668	6669	6670	6671
6672	6674	6676	6677	6678	6679	6680

Date of effect

This Order takes effect on 1 September 2014.

Dated: 25 August 2014.

FERGUS GAMMIE, Deputy Director-General, Transport Services (a Delegate of Transport for NSW)

TRANSPORT ADMINISTRATION ACT 1988

LAND ACQUISITION (JUST TERMS COMPENSATION) ACT 1991

Notice of Compulsory Acquisition of Land for the Purposes of Transport for NSW

TRANSPORT for NSW, with the approval of Her Excellency the Governor with the advice of the Executive Council, declares that the land described in Schedule 1 hereto is acquired by compulsory process with vacant possession and remains subject to Strata Scheme 42994, under the provisions of the Land Acquisition (Just Terms Compensation) Act 1991 (NSW) for the purposes of exercising the functions of Transport for NSW in respect of the construction, operation and maintenance of the transport infrastructure project known as CBD and South East Light Rail providing light rail from Circular Quay to Kingsford and Randwick via Surry Hills and Moore Park as authorised by the Transport Administration Act 1988 (NSW).

Dated this 13th day of June 2014.

CHRIS LOCK, Deputy Director General, Transport Projects, Transport for NSW

SCHEDULE 1

All that piece or parcel of land situated at Surry Hills in the Local Government area of Sydney, Parish of Alexandria, County of Cumberland and State of New South Wales, being Lot 1 in Strata Plan 42994 and said to be in the possession of Ian Graham Stocks.

All that piece or parcel of land situated at Surry Hills in the Local Government area of Sydney, Parish of Alexandria, County of Cumberland and State of New South Wales, being Lot 2 in Strata Plan 42994 and said to be in the possession of Matthew Thomas Shearer and Susan Noella O'Keefe (registered proprietors) and National Australia Bank Limited (mortgagee).

All that piece or parcel of land situated at Surry Hills in the Local Government area of Sydney, Parish of Alexandria, County of Cumberland and State of New South Wales, being Lot 3 in Strata Plan 42994 and said to be in the possession of Lucinda Alice Holdforth and Sydney William Hickman (registered proprietors) and Westpac Banking Corporation (mortgagee).

All that piece or parcel of land situated at Surry Hills in the Local Government area of Sydney, Parish of Alexandria, County of Cumberland and State of New South Wales, being Lot 4 in Strata Plan 42994 and said to be in the possession of Darren Michael Lipnicki and Emily Jane Roper and Transport for NSW (Caveator).

All that piece or parcel of land situated at Surry Hills in the Local Government area of Sydney, Parish of Alexandria, County of Cumberland and State of New South Wales, being Lot 5 in Strata Plan 42994 and said to be in the possession of David Scott Thompson (registered proprietor) and Commonwealth Bank of Australia (mortgagee).

All that piece or parcel of land situated at Surry Hills in the Local Government area of Sydney, Parish of Alexandria, County of Cumberland and State of New South Wales, being Lot 6 in Strata Plan 42994 and said to be in the possession of Doreen Phaik Leng Khoo.

All that piece or parcel of land situated at Surry Hills in the Local Government area of Sydney, Parish of Alexandria, County of Cumberland and State of New South Wales, being Lot 7 in Strata Plan 42994 and said to be in the possession of George Borecki (registered proprietor) and National Australia Bank Limited (mortgagee).

All that piece or parcel of land situated at Surry Hills in the Local Government area of Sydney, Parish of Alexandria, County of Cumberland and State of New South Wales, being Lot 8 in Strata Plan 42994 and said to be in the possession of Henry Tze Han Chou and Sharon Chiang.

All that piece or parcel of land situated at Surry Hills in the Local Government area of Sydney, Parish of Alexandria, County of Cumberland and State of New South Wales, being Lot 9 in Strata Plan 42994 and said to be in the possession of Adrian Francis Churchill (registered proprietor) and Westpac Banking Corporation (mortgagee).

All that piece or parcel of land situated at Surry Hills in the Local Government area of Sydney, Parish of Alexandria, County of Cumberland and State of New South Wales, being Lot 10 in Strata Plan 42994 and said to be in the possession of Ian John Altschwager.

All that piece or parcel of land situated at Surry Hills in the Local Government area of Sydney, Parish of Alexandria, County of Cumberland and State of New South Wales, being Lot 11 in Strata Plan 42994 and said to be in the possession of Malcombe Hill and Ann Hill.

All that piece or parcel of land situated at Surry Hills in the Local Government area of Sydney, Parish of Alexandria, County of Cumberland and State of New South Wales, being Lot 12 in Strata Plan 42994 and said to be in the possession of Van Alexander Joseph Gencur (registered proprietor) and National Australia Bank Limited (mortgagee). All that piece or parcel of land situated at Surry Hills in the Local Government area of Sydney, Parish of Alexandria, County of Cumberland and State of New South Wales, being Lot 13 in Strata Plan 42994 and said to be in the possession of Athanasia Levadetes (registered proprietor) and ING (Australia) Bank (mortgagee).

All that piece or parcel of land situated at Surry Hills in the Local Government area of Sydney, Parish of Alexandria, County of Cumberland and State of New South Wales, being Lot 14 in Strata Plan 42994 and said to be in the possession of John Peter Salvestro and Valda Maria Salvestro.

All that piece or parcel of land situated at Surry Hills in the Local Government area of Sydney, Parish of Alexandria, County of Cumberland and State of New South Wales, being Lot 15 in Strata Plan 42994 and said to be in the possession of Amphora Nominees Pty Limited.

All that piece or parcel of land situated at Surry Hills in the Local Government area of Sydney, Parish of Alexandria, County of Cumberland and State of New South Wales, being Lot 16 in Strata Plan 42994 and said to be in the possession of Nathalie Claudie Denise Bruel (registered proprietor) and Citigroup Pty Limited (mortgagee).

All that piece or parcel of land situated at Surry Hills in the Local Government area of Sydney, Parish of Alexandria, County of Cumberland and State of New South Wales, being Lot 17 in Strata Plan 42994 and said to be in the possession of Angela Kay Deadman.

All that piece or parcel of land situated at Surry Hills in the Local Government area of Sydney, Parish of Alexandria, County of Cumberland and State of New South Wales, being Lot 18 in Strata Plan 42994 and said to be in the possession of Sing Wing Chik and Chiu Ming Lau (registered proprietors) and Westpac Banking Corporation (mortgagee).

All that piece or parcel of land situated at Surry Hills in the Local Government area of Sydney, Parish of Alexandria, County of Cumberland and State of New South Wales, being Lot 19 in Strata Plan 42994 and said to be in the possession of Peggy Lee.

All that piece or parcel of land situated at Surry Hills in the Local Government area of Sydney, Parish of Alexandria, County of Cumberland and State of New South Wales, being Lot 20 in Strata Plan 42994 and said to be in the possession of Christine Patricia Curran (registered proprietor) and Westpac Banking Corporation (mortgagee).

All that piece or parcel of land situated at Surry Hills in the Local Government area of Sydney, Parish of Alexandria, County of Cumberland and State of New South Wales, being Lot 21 in Strata Plan 42994 and said to be in the possession of Bogoja Trpeski and Naumka Trpeski.

All that piece or parcel of land situated at Surry Hills in the Local Government area of Sydney, Parish of Alexandria, County of Cumberland and State of New South Wales, being Lot 22 in Strata Plan 42994 and said to be in the possession of Carsten Koehler (registered proprietor) and Westpac Banking Corporation (mortgagee).

All that piece or parcel of land situated at Surry Hills in the Local Government area of Sydney, Parish of Alexandria, County of Cumberland and State of New South Wales, being Lot 23 in Strata Plan 42994 and said to be in the possession of Pai Chu Tsoi. All that piece or parcel of land situated at Surry Hills in the Local Government area of Sydney, Parish of Alexandria, County of Cumberland and State of New South Wales, being Lot 24 in Strata Plan 42994 and said to be in the possession of Erasmo Roppolo and Jan Roppolo (registered proprietors) and Commonwealth Bank of Australia (mortgagee).

All that piece or parcel of land situated at Surry Hills in the Local Government area of Sydney, Parish of Alexandria, County of Cumberland and State of New South Wales, being Lot 25 in Strata Plan 42994 and said to be in the possession of Matthew Thomas Shearer and Susan Noella O'Keefe.

All that piece or parcel of land situated at Surry Hills in the Local Government area of Sydney, Parish of Alexandria, County of Cumberland and State of New South Wales, being Lot 26 in Strata Plan 42994 and said to be in the possession of Alan Ray Davidson.

All that piece or parcel of land situated at Surry Hills in the Local Government area of Sydney, Parish of Alexandria, County of Cumberland and State of New South Wales, being Lot 27 in Strata Plan 42994 and said to be in the possession of Lynne Christine Clifford (registered proprietor) and Westpac Banking Corporation (mortgagee).

All that piece or parcel of land situated at Surry Hills in the Local Government area of Sydney, Parish of Alexandria, County of Cumberland and State of New South Wales, being Lot 28 in Strata Plan 42994 and said to be in the possession of Tony Yoke Meng Tham and Susan Lai Kuen Tham.

All that piece or parcel of land situated at Surry Hills in the Local Government area of Sydney, Parish of Alexandria, County of Cumberland and State of New South Wales, being Lot 29 in Strata Plan 42994 and said to be in the possession of Michael O'Connor and Charmian Gai O'Connor (registered proprietors) and Commonwealth Bank of Australia (mortgagee).

All that piece or parcel of land situated at Surry Hills in the Local Government area of Sydney, Parish of Alexandria, County of Cumberland and State of New South Wales, being Lot 30 in Strata Plan 42994 and said to be in the possession of Leith Suleiman Salem.

All that piece or parcel of land situated at Surry Hills in the Local Government area of Sydney, Parish of Alexandria, County of Cumberland and State of New South Wales, being Lot 31 in Strata Plan 42994 and said to be in the possession of John William Gavin Lose.

All that piece or parcel of land situated at Surry Hills in the Local Government area of Sydney, Parish of Alexandria, County of Cumberland and State of New South Wales, being Lot 32 in Strata Plan 42994 and said to be in the possession of Alan Kuczynski and Swietlana Kuczynski (registered proprietors) and Commonwealth Bank of Australia (mortgagee).

All that piece or parcel of land situated at Surry Hills in the Local Government area of Sydney, Parish of Alexandria, County of Cumberland and State of New South Wales, being Lot 33 in Strata Plan 42994 and said to be in the possession of John David Bedwell (registered proprietor) and Firstmac Finance Pty Ltd (mortgagee).

All that piece or parcel of land situated at Surry Hills in the Local Government area of Sydney, Parish of Alexandria, County of Cumberland and State of New South Wales, being Lot 34 in Strata Plan 42994 and said to be in the possession of Norman Bechler and Klara Bechler. All that piece or parcel of land situated at Surry Hills in the Local Government area of Sydney, Parish of Alexandria, County of Cumberland and State of New South Wales, being Lot 35 in Strata Plan 42994 and said to be in the possession of Kosem Nominees Pty Limited.

All that piece or parcel of land situated at Surry Hills in the Local Government area of Sydney, Parish of Alexandria, County of Cumberland and State of New South Wales, being Lot 36 in Strata Plan 42994 and said to be in the possession of Doreen Phaik Leng Khoo.

All that piece or parcel of land situated at Surry Hills in the Local Government area of Sydney, Parish of Alexandria, County of Cumberland and State of New South Wales, being Lot 37 in Strata Plan 42994 and said to be in the possession of Andrew James Carnie (registered proprietor) and Westpac Banking Corporation (mortgagee).

All that piece or parcel of land situated at Surry Hills in the Local Government area of Sydney, Parish of Alexandria, County of Cumberland and State of New South Wales, being Lot 38 in Strata Plan 42994 and said to be in the possession of Loan Kieu Renaud (registered proprietor) and Commonwealth Bank of Australia (mortgagee).

All that piece or parcel of land situated at Surry Hills in the Local Government area of Sydney, Parish of Alexandria, County of Cumberland and State of New South Wales, being Lot 39 in Strata Plan 42994 and said to be in the possession of Andrew Ching-Ming Chiou and Peggy Hewi-Pi Chiou.

All that piece or parcel of land situated at Surry Hills in the Local Government area of Sydney, Parish of Alexandria, County of Cumberland and State of New South Wales, being Lot 40 in Strata Plan 42994 and said to be in the possession of Craig Justin Andrews, Rebecca Arwen Andrews, Ann Marie Andrews and Reginald Hubert Andrews (registered proprietors) and Australia and New Zealand Banking Group (mortgagee)

All that piece or parcel of land situated at Surry Hills in the Local Government area of Sydney, Parish of Alexandria, County of Cumberland and State of New South Wales, being Lot 41 in Strata Plan 42994 and said to be in the possession of Peter Guy Bryant.

All that piece or parcel of land situated at Surry Hills in the Local Government area of Sydney, Parish of Alexandria, County of Cumberland and State of New South Wales, being Lot 42 in Strata Plan 42994 and said to be in the possession of Charles Che-Keung Cheung and Simon Che-Ho Cheung (registered proprietors) and Westpac Banking Corporation (mortgagee).

All that piece or parcel of land situated at Surry Hills in the Local Government area of Sydney, Parish of Alexandria, County of Cumberland and State of New South Wales, being Lot 43 in Strata Plan 42994 and said to be in the possession of Annette Isabel Devilee.

All that piece or parcel of land situated at Surry Hills in the Local Government area of Sydney, Parish of Alexandria, County of Cumberland and State of New South Wales, being Lot 44 in Strata Plan 42994 and said to be in the possession of Jacqueline Kate Amos and Karen Daphne Amos (registered proprietors) and Heritage Bank Limited (mortgagee). All that piece or parcel of land situated at Surry Hills in the Local Government area of Sydney, Parish of Alexandria, County of Cumberland and State of New South Wales, being Lot 45 in Strata Plan 42994 and said to be in the possession of David Crandell and Victor Lau (registered proprietors) and St George Bank Limited (mortgagee).

All that piece or parcel of land situated at Surry Hills in the Local Government area of Sydney, Parish of Alexandria, County of Cumberland and State of New South Wales, being Lot 46 in Strata Plan 42994 and said to be in the possession of Murugasu Puvaneswary and Thavaraja Singham.

All that piece or parcel of land situated at Surry Hills in the Local Government area of Sydney, Parish of Alexandria, County of Cumberland and State of New South Wales, being Lot 47 in Strata Plan 42994 and said to be in the possession of Erasmo Roppolo and Jan Roppolo.

All that piece or parcel of land situated at Surry Hills in the Local Government area of Sydney, Parish of Alexandria, County of Cumberland and State of New South Wales, being Lot 48 in Strata Plan 42994 and said to be in the possession of Alice Ching Wan Lo (registered proprietor) and National Australia Bank (mortgagee).

All that piece or parcel of land situated at Surry Hills in the Local Government area of Sydney, Parish of Alexandria, County of Cumberland and State of New South Wales, being Lot 49 in Strata Plan 42994 and said to be in the possession of Barbara Joyce O'Donoghue and Transport for NSW (Caveator)

All that piece or parcel of land situated at Surry Hills in the Local Government area of Sydney, Parish of Alexandria, County of Cumberland and State of New South Wales, being Lot 50 in Strata Plan 42994 and said to be in the possession of David James Curry and Mark Andrew Lilley and Transport for NSW (Caveator).

All that piece or parcel of land situated at Surry Hills in the Local Government area of Sydney, Parish of Alexandria, County of Cumberland and State of New South Wales, being Lot 51 in Strata Plan 42994 and said to be in the possession of Robert Gordon Ross Watson and Bryan James Carroll (registered proprietors) and AMP Bank Limited (mortgagee).

All that piece or parcel of land situated at Surry Hills in the Local Government area of Sydney, Parish of Alexandria, County of Cumberland and State of New South Wales, being Lot 52 in Strata Plan 42994 and said to be in the possession of Michael John Keenan and Sarah Jessica Blooman (registered proprietor) and St George Bank Limited (mortgagee).

All that piece or parcel of land situated at Surry Hills in the Local Government area of Sydney, Parish of Alexandria, County of Cumberland and State of New South Wales, being Lot 53 in Strata Plan 42994 and said to be in the possession of Kuang Chong Aow and Virginia Koon-Kow Lai.

All that piece or parcel of land situated at Surry Hills in the Local Government area of Sydney, Parish of Alexandria, County of Cumberland and State of New South Wales, being Lot 54 in Strata Plan 42994 and said to be in the possession of Wayne Bryant (registered proprietor) and Westpac Banking Corporation (mortgagee).

All that piece or parcel of land situated at Surry Hills in the Local Government area of Sydney, Parish of Alexandria, County of Cumberland and State of New South Wales, being Lot 55 in Strata Plan 42994 and said to be in the possession of Alan Robert Fien and Anne Romaine Fien. All that piece or parcel of land situated at Surry Hills in the Local Government area of Sydney, Parish of Alexandria, County of Cumberland and State of New South Wales, being Lot 56 in Strata Plan 42994 and said to be in the possession of Barbara Helen Bertram (registered proprietor) and Westpac Banking Corporation (mortgagee).

All that piece or parcel of land situated at Surry Hills in the Local Government area of Sydney, Parish of Alexandria, County of Cumberland and State of New South Wales, being Lot 57 in Strata Plan 42994 and said to be in the possession of Geoffrey Steele Redford Harrison (registered proprietor) and Commonwealth Bank of Australia (mortgagee).

All that piece or parcel of land situated at Surry Hills in the Local Government area of Sydney, Parish of Alexandria, County of Cumberland and State of New South Wales, being Lot 58 in Strata Plan 42994 and said to be in the possession of Adrian John Rumore.

All that piece or parcel of land situated at Surry Hills in the Local Government area of Sydney, Parish of Alexandria, County of Cumberland and State of New South Wales, being Lot 59 in Strata Plan 42994 and said to be in the possession of Gavin John Toovey (registered proprietor) and AMP Bank Limited (mortgagee).

All that piece or parcel of land situated at Surry Hills in the Local Government area of Sydney, Parish of Alexandria, County of Cumberland and State of New South Wales, being Lot 60 in Strata Plan 42994 and said to be in the possession of Dione Angelos and Andreana Angelos (registered proprietor) and Westpac Banking Corporation (mortgagee).

All that piece or parcel of land situated at Surry Hills in the Local Government area of Sydney, Parish of Alexandria, County of Cumberland and State of New South Wales, being Lot 61 in Strata Plan 42994 and said to be in the possession of Ramesh Patel and Urmila Patel.

All that piece or parcel of land situated at Surry Hills in the Local Government area of Sydney, Parish of Alexandria, County of Cumberland and State of New South Wales, being Lot 62 in Strata Plan 42994 and said to be in the possession of Magdalena Toth (registered proprietor) and Australia and New Zealand Banking Group Limited (mortgagee).

All that piece or parcel of land situated at Surry Hills in the Local Government area of Sydney, Parish of Alexandria, County of Cumberland and State of New South Wales, being Lot 63 in Strata Plan 42994 and said to be in the possession of Stuart Soh Tiew Seow (registered proprietor) and National Australia Bank (mortgagee). All that piece or parcel of land situated at Surry Hills in the Local Government area of Sydney, Parish of Alexandria, County of Cumberland and State of New South Wales, being Lot 64 in Strata Plan 42994 and said to be in the possession of Rowan Paolo Parchi (registered proprietor) and National Australia Bank (mortgagee).

All that piece or parcel of land situated at Surry Hills in the Local Government area of Sydney, Parish of Alexandria, County of Cumberland and State of New South Wales, being Lot 65 in Strata Plan 42994 and said to be in the possession of Timothy James Parsons (registered proprietor) and Qantas Staff Credit Union Limited (mortgagee).

All that piece or parcel of land situated at Surry Hills in the Local Government area of Sydney, Parish of Alexandria, County of Cumberland and State of New South Wales, being Lot 66 in Strata Plan 42994 and said to be in the possession of Hiromi Lauren and Graham Lauren (registered proprietors) and AFSH Nominees Pty Ltd (mortgagee).

All that piece or parcel of land situated at Surry Hills in the Local Government area of Sydney, Parish of Alexandria, County of Cumberland and State of New South Wales, being Lot 67 in Strata Plan 42994 and said to be in the possession of Christopher William Dent.

All that piece or parcel of land situated at Surry Hills in the Local Government area of Sydney, Parish of Alexandria, County of Cumberland and State of New South Wales, being Lot 68 in Strata Plan 42994 and said to be in the possession of Justin Pillay (registered proprietor) and ING Bank (Australia) Limited (mortgagee).

All that piece or parcel of land situated at Surry Hills in the Local Government area of Sydney, Parish of Alexandria, County of Cumberland and State of New South Wales, being Lot 69 in Strata Plan 42994 and said to be in the possession of Rosemary Jean Sheehy (registered proprietor) and National Australia Bank (mortgagee).

All that piece or parcel of land situated at Surry Hills in the Local Government area of Sydney, Parish of Alexandria, County of Cumberland and State of New South Wales, being the common property in the Strata Scheme based on Strata Plan 42994 and said to be in the possession of The Owners – Strata Plan No. 42994.

PRIVATE ADVERTISEMENTS

COUNCIL NOTICES

BATHURST REGIONAL COUNCIL

Roads Act 1993

Land Acquisition (Just Terms Compensation) Act 1991

Notice of Compulsory Acquisition of Land

BATHURST REGIONAL COUNCIL declares with the approval of Her Excellency the Governor that the lands described in the schedule below, excluding only those mines or deposits of minerals in the land expressly reserved to the Crown, are acquired by compulsory process in accordance with the Land Acquisition (Just Terms Compensation) Act 1991 for a public road.

Dated at Bathurst this 1st day of April 2014. DAVID SHERLEY, General Manager, Bathurst Regional Council, Private Mail Bag 17, Bathurst NSW 2795.

SCHEDULE

Lot 1, DP 876259	
Lot 2, DP 876259	
Lot 5, DP 876259	[7629]

BATHURST REGIONAL COUNCIL

Roads Act 1993, Section 10

Dedication of Land as a Public Road

NOTICE is hereby given that pursuant to section 10 of the Roads Act 1993, Bathurst Regional Council hereby dedicates the land described in the Schedule below as a public road. DAVID SHERLEY, General Manager, Bathurst Regional Council, Private Mail Bag 17, Bathurst NSW 2795.

SCHEDULE

Lot 13 in DP 1191218 being land situated on Lee Street, Kelso. [7630]

CABONNE COUNCIL

Notification of Bridge Naming

NOTICE is hereby given that Cabonne Council has named the bridge that is located on Cargo Road, approx. 600m east of the intersection with Lake Canobolas Road adjacent to Lot 2, DP 109486.

The new name for the bridge is "Ingham Bridge".

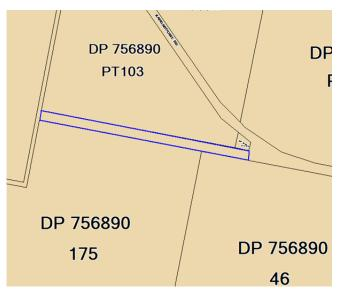
ANDREW L. HOPKINS, General Manager, Cabonne Council, PO Box 17, Molong NSW 2866. [7631]

CABONNE COUNCIL

Public Notice - Road Naming

NOTICE is hereby given that Cabonne Council in pursuance of section 162 of the Roads Act 1993, has now determined the road name for the new road that runs off Kangaroobie Road, 720 metres west of Burrendong Way and passes between Lots 175, DP 756890 and PT103, DP 756890 is 'Griffith Lane'.

The extent of the new road is depicted on the map below.



ANDREW L. HOPKINS, General Manager, Cabonne Council, PO Box 17, Molong NSW 2866. [7632]

CONARGO SHIRE COUNCIL

Roads Act 1993, Section 162 (1) Roads Regulation 2008, Division 2, Clause 9

Naming of Public Roads

NOTICE is hereby given that Conargo Shire Council, in pursuance of the abovementioned Act, and Regulation, has named the following roads described hereunder:

Description of Road	Proposed Name
Starts at Hartwood Road, south of Lot 126, DP 756330 and north of Lot 78, DP 756305 and runs west along the southern boundary of Lot 126, DP 756330 and then turns north between Lot 126, DP 756330 and Lot 29, DP 56330 and ends at the southern boundary of Lot 9, DP 756330	Dedinis Road
Starts at Woodvale Road, south of Lot 67, DP 756330 and north of Lot 72, DP 756305 and runs east along the southern boundary of Lot 67, DP 756330 and Lot 29, DP 756330 and ends at Dedinis Road (proposed name) which is the eastern edge of Lot 29, DP 56330 and Lot 11, DP 1007643	Moores Road
Starts at Woodvale Road at the eastern boundary of Lot 71, DP 756305 on the north side of Lot 71, DP 756305 and the southern side of Lot 1, DP 529063 and runs west stopping at Drivers Road, south of Lot 1, DP 1096310 and north of Lot 28, DP 756344	Hermiston Lane

BARRY BARLOW, General Manager, PO Box 56, Deniliquin NSW 2710. [7633]

Naming of Public Roads

NOTICE is hereby given that Maitland City Council, in pursuance of section 162 of the Roads Act 1993 and Part 2 of the Roads Regulation 2008, has approved the following new road name/s for gazettal:

Deposited Plan:DP 1187087Location:Off Grasshawk Drive, ChisholmRoad Name:Tigerhawk Drive

The above road name has been advertised and notified. No objections to the proposed name have been received during the prescribed 14 day period. DAVID EVANS, General Manager, Maitland City Council, High Street (PO Box 220), Maitland NSW 2320. [7634]

PORT STEPHENS COUNCIL

Roads Act 1993, Section 10

NOTICE is hereby given that pursuant to section 10, Roads Act 1993, Council hereby dedicates, as public road, the Council owned land set out in the schedule below.

Dated at Raymond Terrace this 29th day of August 2014. WAYNE WALLIS, General Manager, Port Stephens Council, PO Box 42, Raymond Terrace NSW 2324. (Council file PSC2010-03601)

SCHEDULE

Lot 1, DP 1146105

[7635]

TWEED SHIRE COUNCIL

Roads Act 1993

Naming of Public Roads

NOTICE is hereby given that the Tweed Shire Council, in pursuance of section 162 of the Roads Act 1993, has formally named the following roads previously dedicated in plans of Subdivision prior to the Roads Act 1993:

Banora Boulevard

- Bluegum Boulevard
- Blundell Boulevard
- Bosun Boulevard
- Sunset Boulevard

TROY GREEN, General Manager, Tweed Shire Council, PO Box 816, Murwillumbah NSW 2484. [7636]

TWEED SHIRE COUNCIL

Erratum

IN the notification appearing in the *New South Wales Government Gazette* of 6 February 2004, Folio 472 under the heading 'Roads Act 1993, section 162, Naming of Public Roads, Schedule 1 reads "Bells Boulevarde" and should be amended to read "Bells Boulevard".

TROY GREEN, General Manager, Tweed Shire Council, PO Box 816, Murwillumbah NSW 2484. [7637]

OTHER NOTICES

ESSENTIAL ENERGY

THIS notice was published in *NSW Government Gazette* No. 70 on 22 August 2014 on page 2949 with errors. The notice is republished in full hereunder with the gazettal date remaining 22 August 2014:

Electricity Supply Act 1995

Land Acquisition (Just Terms Compensation) Act 1991

Notice of Compulsory Acquisition of Easement for Electricity Purposes at Tallawang

ESSENTIAL ENERGY declares, with the approval of Her Excellency the Governor, with the advice of the Executive Council, that the Interest in Land described in Schedule 1 to this notice the terms of which are described in Schedule 2 to this notice are acquired by compulsory process in accordance with the provisions of the Land Acquisition (Just Terms Compensation) Act 1991, for the purposes of the Electricity Supply Act 1995.

Dated this 22nd day of August 2014. GARY HUMPHREYS, Chief Operating Officer, Essential Energy, PO Box 5730, Port Macquarie NSW 2444.

SCHEDULE 1

Locality: LGA: Land:	Tallawang Mid-Western Regional Lot 182 in DP 750762
Interest in Land:	Easement for overhead powerlines 30, 45 wide and variable width affecting Lot 182 in DP 750762 shown as "(E) Proposed easement for overhead powerlines 30, 45 wide and variable width" in DP 1176120
Parish:	Puggoon
County:	Bligh

SCHEDULE 2

The easement for overhead powerlines described in Schedule 1 is on the terms set out in Part A of Memorandum No. AG189384 registered on the Register held under the Real Property Act 1900 (NSW). [7638]

ESSENTIAL ENERGY

Electricity Supply Act 1995

Land Acquisition (Just Terms Compensation) Act 1991

Notice of Compulsory Acquisition of Easements for Electricity Purposes between Cooma and Bega

ESSENTIAL ENERGY declares, with the approval of Her Excellency the Governor, with the advice of the Executive Council, that the Interests in Land described in Schedule 1 to this notice the terms of which are described in Schedule 2 to this notice are acquired by compulsory process in accordance with the provisions of the Land Acquisition (Just Terms Compensation) Act 1991, for the purposes of the Electricity Supply Act 1995.

Dated this 29th day of August 2014. GARY HUMPHREYS, Chief Operating Officer, Essential Energy, PO Box 5730, Port Macquarie NSW 2444.

No.	Interest In Land	Locality	LGA	Parish	County
1	Easement for overhead powerlines 30 wide and variable affecting Lot 6 in DP 242762 shown as "Proposed Easement 30 wide and variable" in DP 1167900	Cooma	Cooma-Monaro Shire Council	Cooma	Beresford
2	Easement for overhead powerlines 30 wide affecting Lot 2 in DP 1033532 shown as "Proposed Easement 30 wide and 50 wide" in DP 1144991	Polo Flat	Cooma-Monaro Shire Council	Cooma	Beresford
3	Easement for overhead powerlines 30 wide affecting Lot 7303 in DP 1133948 shown as "Proposed Easement 30 wide and 50 wide" in DP 1144991	Cooma	Cooma-Monaro Shire Council	Cooma	Beresford
4	Easement for overhead powerlines 30 wide and 50 wide affecting Lot 7001 in DP 1023884 shown as "Proposed Easement 30 wide and 50 wide" in DP 1144991	Cooma	Cooma-Monaro Shire Council	Cooma	Beresford
5	Easement for overhead powerlines 30 wide affecting Lot 7302 in DP 1133948 shown as "Proposed Easement 30 wide and 50 wide" in DP 1144991	Cooma	Cooma-Monaro Shire Council	Cooma	Beresford
6	Easement for overhead powerlines 30 wide affecting Lot 7008 in DP 1066210 shown as "Proposed Easement 30 wide and 50 wide" in DP 1144991	Cooma	Cooma-Monaro Shire Council	Bunyan	Beresford
7	Easement for overhead powerlines 30 wide affecting Crown land being the Rock Flat Creek the centreline of which is shown in DP 1144991	Rock Flat	Cooma-Monaro Shire Council	Bunyan	Beresford
8	Easement for overhead powerlines 30 wide affecting Lot 7300 in DP 1161785 shown as "Proposed Easement 30 wide and 50 wide" affecting TS & CR 10228 in DP 1144991	Rock Flat	Cooma-Monaro Shire Council	Dangelong	Beresford
9	Easement for overhead powerlines 30 wide affecting Lot 163 in DP 750537 shown as "Proposed Easement 30 wide and 70 wide" in DP 1145001	Rock Flat	Cooma-Monaro Shire Council	Dangelong	Beresford
10	Easement for overhead powerlines 30 wide affecting Crown land being the Grannys Flat Creek the centreline of which is shown in DP 1145001	Rock Flat	Cooma-Monaro Shire Council	Palmerston	Beresford

SCHEDULE 1

No.	Interest In Land	Locality	LGA	Parish	County
11	Easement for overhead powerlines 30 wide affecting Crown land being the Tom Groggins Creek the centreline of which is shown in DP 1145001	Nimmitabel	Cooma-Monaro Shire Council	Nimmitabel	Beresford
12	Easement for overhead powerlines 30 wide affecting Crown land being the Brown Mountain Creek the centreline of which is shown in DP 1145547	Bemboka	Bega Valley Shire Council	Ooranook	Auckland
13	Easement for overhead powerlines 30 wide affecting Crown land being the Polacks Flat Creek the centreline of which is shown in DP 1145547	Bemboka	Bega Valley Shire Council	Ooranook	Auckland
14	Easement for overhead powerlines 30 wide affecting Crown land being the Grosses Creek shown as "Proposed Easement 30 wide" in DP 1170260	Buckajo & Bega	Bega Valley Shire Council	Meringo & Bega	Auckland
15	Easement for overhead powerlines 30 wide affecting Crown land being the Bega River shown as "Proposed Easement 30 wide" in DP 1170260	Buckajo & Bega	Bega Valley Shire Council	Meringo & Bega	Auckland

SCHEDULE 2

The easements for overhead powerlines described in Schedule 1 are on the terms set out in Part A of Memorandum No. AG189384 registered on the Register held under the Real Property Act 1900.

In so far as any Native Title rights and interests exist over the Crown land affected by the easement, the "nonextinguishment principle" as defined in section 238 of the Native Title Act 1993 (Cth) applies to the acquisition of the Interests in Land. [7639]

ESSENTIAL ENERGY

Electricity Supply Act 1995

Land Acquisition (Just Terms Compensation) Act 1991

Notice of Compulsory Acquisition of Easements for Electricity Purposes between Cooma and Bega

ESSENTIAL ENERGY declares, with the approval of Her Excellency the Governor, with the advice of the Executive Council, that the Interests in Land described in Schedule 1 to this notice the terms of which are described in Schedule 2 to this notice are acquired by compulsory process in accordance with the provisions of the Land Acquisition (Just Terms Compensation) Act 1991, for the purposes of the Electricity Supply Act 1995.

Dated this 29th day of August 2014. GARY HUMPHREYS, Chief Operating Officer, Essential Energy, PO Box 5730, Port Macquarie NSW 2444.

SCHEDOLE I						
No.	Interest in Land	Locality	LGA	Parish	County	
1	Easement for overhead powerlines 30 wide affecting the Crown road east of Lot 92 in DP 750555 shown as "Proposed Easement 30 wide and 70 wide" in DP 1145001	Rock Flat	Cooma-Monaro Shire Council	Palmerston	Beresford	
2	Easement for overhead powerlines 30 wide affecting the Crown road dissecting Lot 135 in DP 750555 shown as "Proposed Easement 30 wide and 70 wide" in DP 1145001	Rock Flat	Cooma-Monaro Shire Council	Palmerston	Beresford	
3	Easement for overhead powerlines 30 wide affecting the Crown road dissecting Lot 23 in DP 750555 and Lot 2 in DP 1093506 shown as "Proposed Easement 30 wide and 70 wide" in DP 1145001	Rock Flat	Cooma-Monaro Shire Council	Palmerston	Beresford	
4	Easement for overhead powerlines 30 wide affecting the Crown road west of Lot 1 in DP 378848 shown as "Proposed easement 30 wide and 50 wide" in DP 1153407	Buckajo	Bega Valley Shire Council	Meringo	Auckland	

SCHEDULE 1

SCHEDULE 2

The easements for overhead powerlines described in Schedule 1 are on the terms set out in Part A of Memorandum No. AG189384 registered on the Register held under the Real Property Act 1900. [7640]

COUNCIL NOTICES

COWRA SHIRE COUNCIL

Local Government Act 1993, Section 713

Sale of Land for Overdue Rates

NOTICE is hereby given to the owners of the properties listed hereunder that Cowra Shire Council has resolved, in pursuance of section 713 of the Local Government Act 1993, to sell the land described hereunder and on which the amount of rates stated in each case as at 30 June 2014 is due:

Owners or persons having an interest in the land (a)	Description of the Land (b)	Amount of rates (including extra charges) overdue for more than five (5) years (c)	Amount of all other rates (including extra charges) due and in arrears (d)	Total (e)
Lawgirl Pty Limited Wyse & Young International Pty Ltd By Caveat	Lots 5 & 6, Section 9, DP 758718 13 Blue Mantle Road, Wyangala Dam	\$11,04.95	\$1,432.17	\$2,537.12
A. and C. Boland National Australia Bank By Mortgage	Lots 8 & 9, DP113296; Lot A, DP 358518; Lots 36 & 37, DP 752946 Parish of Merriganowry	\$2,690.45	\$7,359.99	\$10,050.44
D. J. Snodgrass G. C. Daley E. G. Davey	Lots 10 & 11, Section 2, DP 9450 19 Main Street, Darbys Falls	\$531.58	\$2,192.52	\$2,724.10
M. T. and B. T. Keefe Westpac Banking Corporation By Mortgage	Lots 13, 14, 15 & 16, DP 5863 at Morongla 6132 Lachlan Valley Way, Cowra	\$755.36	\$1,213.77	\$1,969.13
Pro-Jet Enterprises Pty Ltd Global Network Link Pty Limited	Kangaroo Flat Road, Cowra Lot 104, DP 1045466	\$4,267.91	\$7,567.16	\$11,835.07

In default of payment to the Council of the amount stated above and any other rates (including extra charges) becoming due and payable after 30 June 2014, before the time fixed for the sale, the said land will be offered for sale by public auction on Friday, 28 November 2014 at 10am in the Council Chambers, located at 116 Kendal Street, Cowra. PAUL DEVERY, General Manager, Cowra Shire Council, 116 Kendal Street, Cowra NSW 2794. [7641]

ISSN 0155-6320

By Authority PETER MUSGRAVE, Government Printer