### Deed # 184296 Survey # 183970

#### PROPERTY DESCRIPTIONS

Lot 1:

Commencing at a rebar with no cap recovered at the South 1/4 Corner of Section 26, Township 4 North, Range 45 East of the Boise Meridian, Teton County, Idaho;

Thence N00°15'52"E along the East line of the Southwest 1/4 of Section 26 a distance of 201.10 feet to a rebar with aluminum cap set at the Southeast corner of this description and the "True Point of Beginning";

Thence N89'53'23"W a distance of 338.28 feet to a rebar with aluminum cap set on the South line of this description;

Thence \$71'13'32"W a distance of 276.92 feet to a rebar with aluminum cap set on the West line of the property described in Instrument #120620, as recorded in the miscellaneous records of the Teton County, Idaho, Recorder's Office; Thence N00'16'55"E a distance of 251.54 feet along the West line of the property described in Instrument #120620 to a rebar with plastic cap recovered at the Northwest corner of this description;

Thence S89'53'53"E a distance of 599.98 feet along the North line of the property described in Instrument #120620 to a rebar with plastic cap recovered on the East line of the Southwest 1/4 of Section 26;

Thence S00'15'52"W along the East line of the Southwest 1/4 of Section 26 a distance of 162.00 feet to the "True Point of Beginning", said parcel contains 2.50 acres more or less subject to easements and rights of way of record including a 30-foot county road right-of way along the East side of the property.

### Deed # Survey # 183970

#### Lot 2:

Beginning at a rebar with no cap recovered at the South 1/4 Corner of Section 26, Township 4 North, Range 45 East of the Boise Meridian, Teton County, Idaho; Thence N89'53'23"W along the South line of Section 26 a distance of 600.09 feet to a rebar with no cap recovered at the Southwest corner of the property described in Instrument #120620, as recorded in the miscellaneous records of the Teton County, Idaho, Recorder's Office;

Thence N0016'55"E a distance of 111.47 feet along the West line of the property described in Instrument #120620 to a rebar with aluminum cap set at the Northwest corner of this description;

Thence N7173'32"E a distance of 276.92 feet to a rebar with aluminum cap set on the North line of this description;

Thence S89'53'23"E a distance of 338.28 feet to a rebar with aluminum cap set on the East line of the Southwest 1/4 of Section 26;

Thence S00'15'52"W along the East line of the Southwest 1/4 of Section 26 a distance of 201.10 feet to the point of beginning, said parcel contains 2.50 acres more or less subject to easements and rights of way of record including a 30-foot county road right-of-way along the South and East sides of the property, a 60-foot road access easement along the west side of the property and a 20-foot utility easement as depicted on this plat.

### Deed # Survey # 185394

#### PROPERTY DESCRIPTION

PARCEL 1 PART OF THE E 1/2 OF SECTION 3 AND PART OF THE W 1/2 NE 1/4 OF SECTION 10, ALL WITHIN TWP. 5N., RNG. 44E., B.M., TETON COUNTY, IDAHO, BEING FURTHER DESCRIBED AS: FROM THE NE CORNER OF SAID SECTION 3; THENCE S 00°02'49"E, 342.45 FEET ALONG THE EASTERN BOUNDARY OF SAID SECTION 3 TO A POINT, AND AND THENCE S 60\*56'18"W. 1382.82 FEET TO THE POINT OF BEGINNING; THENCE N 60°56'18"E, 1382.82 FEET TO A POINT ON THE EASTERN BOUNDARY OF SAID SECTION 3. THENCE S 00°02'49"E, 2195.12 FEET TO THE EAST 1/4 CORNER OF SAID SECITON 3; THENCE S 00°02'49"E, 2589.36 FEET TO THE SE CORNER OF SAID SECTION 3; THENCE S 89"32'20"W, 1300.92 FEET TO A POINT; THENCE S 00°34'10"W, 2649,40 FEET TO A POINT; THENCE N 89"54'22"W. 1314.99 FEET TO A POINT: THENCE N 00°52'44"E, 2636.96 FEET TO A POINT; THENCE N 89°32'20"E, 385.49 FEET TO A POINT; THENCE N 00°54'11"E, 1858.88 FEET TO A POINT; THENCE N 89°46'29"E, 900.00 FEET TO A POINT; THENCE N 00°25'41"E, 297.07 FEET TO A POINT: THENCE N 57°53'22"E, 414.38 FEET TO A POINT; THENCE N 34°30'36"E, 294.58 FEET TO A POINT; THENCE N 01°41'47"W, 270.41 FEET TO A POINT: THENCE N 22°42'10"W, 1075.33 FEET TO A POINT; THENCE N 05°16'48"W. 247.10 FEET TO THE POINT OF BEGINNING.

LESS A PARCEL 2.30 ACRES IN SIZE, BEGINNING 1999.80 FEET, N 47°30'44"W OF THE SE CORNER OF SAID SECTION 3; THENCE N 89°05'59"W, 251.40 FEET TO A POINT; THENCE N 00°54'01"E, 398.20 FEET TO A POINT; THENCE S 89°05'59"E, 251.40 FEET TO POINT; THENCE S 00°54'01"W, 398.20 FEET TO THE POINT OF BEGINNING.

CONTAINS 232.91 ACRES MORE OR LESS.

SUBJECT TO A 30 FOOT WIDE COUNTY ROAD AND UTILITY EASEMENT ALONG THE EAST SIDE OF SAID PROPERTY.



Tax #5837

# Deed # 185534 Survey # 185394

#### PROPERTY DESCRIPTION

#### PARCEL 2

PART OF THE E 1/2 E 1/2 OF SECTION 3, TWP. 5N., RNO. 44E., B.M., TETON COUNTY, IDAHO, BEING FURTHER DESCRIBED AS FROM THE NE CORNER OF SAID SECTION 3, S 00\*02'49"E, 342.45 FEET TO A POINT, AND S 60°56'10"W, 1392:82 FEET TO THE POINT OF BEGINNING; THENCE S 05°16'48"E, 247.10 FEET TO A POINT; THENCE S 05°16'48"E, 247.10 FEET TO A POINT; THENCE S 22°42'10"E, 1075.33 FEET TO A POINT; THENCE S 01°41'47"E, 270.41 FEET TO A POINT; THENCE S 34°30'36"W, 294.58 FEET TO A POINT; THENCE S 57°53'22"W, 414.38 FEET TO A POINT; THENCE S 57°53'22"W, 414.38 FEET TO A POINT; THENCE N 00°25'41"E, 1939.39 FEET TO A POINT; THENCE N 00°25'41"E, 1939.39 FEET TO A POINT;

CONTAINS 13.50 ACRES MORE OR LESS.

Replaced by 6738

## Deed # 185742 Survey # 185565

Part of the NE1/4 NW1/4 Section 35, TWP. 6N., RNG 45E., B.M., Teton County, Idaho, being further described as:

From the N1/4 corner of said Section 35, S 00°11'50" W. 1070.85 feet to the point of beginning; Thence S 00°11'50" W. 251.00 feet to a point; Thence S 89°59'10" W. 415.08 feet to a point; Thence N 00°33'40" E. 154.79 feet to a point; Thence S 89°26'20" E. 141.44 feet to a point; Thence N 00°33'40" E. 97.64 feet to a point; Thence N 89°59'10" E. 272.04 feet to the point of beginning.

Subject to a 40 foot County road and Utility easement along the Eastern and Southern Boundaries of said property.

# Deed # Survey # 185565

PART OF THE NE 1/4 NW 1/4 SECTION 35, TWP. 6N., RNG. 45E., B.M., TETON COUNTY, IDAHO, BEING FURTHER DESCRIBED AS: FROM THE N 1/4 CORNER OF SAID SECTION 35, S 00°11'50"W, 1070.85 FEET TO THE POINT OF BEGINNING; THENCE S 89°59'10"W, 272.04 FEET TO A POINT; THENCE N 00°33"40"E, 223.66 FEET TO A POINT; THENCE S 89°26'20"E, 60.56 FEET TO A POINT; THENCE N 00°33'40"E, 153.37 FEET TO A POINT; THENCE N 00°33'40"E, 209.09 FEET TO A POINT; THENCE N 89°51'24"E, 209.09 FEET TO A POINT; THENCE S 00°11'50"W, 376.88 FEET TO THE POINT OF BEGINNING.

CONTAINS 2.13 ACRES MORE OR LESS.

SUBJECT TO A 40 FOOT COUNTY ROAD AND UTILITY EASEMENT ALONG THE EASTERN BOUNDARY OF SAID PROPERTY.

### Deed # 182110 & 182142 Survey # 182109

DESCRIPTION PARCEL 1

MOST OF THE NE 1/4 SE 1/4 OF SECTION 8 AND THE NW 1/4 SW 1/4 OF SECTION 9. LYING EAST OF BITCH CREEK, TWP. 7 N., RNG. 45 E., B.M., TETON CO., IDAHO, BEING DESCRIBED AS: COMMENCING AT THE WEST 1/4 CORNER OF SAID SECTION 9; THENCE S 89°53'50" E, 659.78 FEET TO A POINT; THENCE SOUTH, 1039.00 FEET TO A POINT; THENCE WEST, 660.43 FEET TO THE SECTION LINE, THENCE WEST, 170.52 FEET MORE OR LESS TO THE THREAD OF BITCH CREEK; THENCE WEST, 89.48 FEET MORE OR LESS TO A POINT ON BITCH CREEK; THENCE N 56°00'00"E. 300.00 FEET TO A POINT ON BITCH CREEK; THENCE N 25°00'00"E, 400.00 FEET TO A POINT ON BITCH CREEK; THENCE N 10°00'00"E, 250.00 FEET TO A POINT ON BITCH CREEK; THENCE NORTH, 170.00 FEET TO A POINT ON BITCH CREEK; THENCE WEST, 320.00 FEET TO A POINT ON BITCH CREEK; THENCE N 46°34'03"W, 138.43 FEET TO A POINT ON THE NORTH LINE OF THE NE 1/4 SE 1/4 OF SECTION B; THENCE S 89°53'50" E. 820.00 FEET MORE OR LESS TO THE POINT OF BEGINNING.

CONTAINS 28.60 ACRES MORE OR LESS.

RESERVING UNTO THE GRANTOR, ITS HEIRS, SUCCESSORS AND ASSIGNS, A 60 FOOT ROADWAY, ACCESS AND UTILITY EASEMENT ACROSS SECTION 9, TWP. 7N., RNG. 45E., TETON COUNTY, WITH THE CENTERLINE BEING DESCRIBED AS FOLLOWS:

FROM THE SE CORNER OF THE N 1/2 S 1/2 OF SECTION 9, TWP. 7N., RNG. 45E., B.M., TETON COUNTY, IDAHO, WEST, 20.00 FEET TO THE CENTERLINE OF THE EXISTING FARM ACCESS ROAD;

THENCE NORTH, 615 FEET TO A POINT WHERE FARM ROAD TURNS WEST, THENCE S 89°38'00"W, 546.00 FEET TO A POINT;

THENCE S 84°13'00"W, 935.00 FEET TO A POINT; THENCE S 83°12'00"W, 776.00 FEET TO A POINT, THENCE N 80°48'00"W, 158.00 FEET TO A POINT; THENCE N 07°55'00"E, 290.00 FEET TO A POINT; THENCE N 43°50'00"W, 235.00 FEET TO A POINT; THENCE N 56°48'00"W; 345.00 FEET TO A POINT; THENCE S 80°15'00"W, 805.00 FEET TO A POINT; THENCE S 87°32'00"W, 218.00 FEET TO A POINT; THENCE N 74°40'00"W, 173.00 FEET TO A POINT; THENCE N 84°55'00"W, 258.00 FEET TO A POINT; THENCE N 56°53'00"W, 445.00 FEET TO THE CENTER OF A WIRE FENCE GATE; THENCE WEST, 20.00 FEET TO A POINT; THENCE SOUTH, 196.00 FEET TO A POINT; THENCE S 60°00'00"W, 120.00 FEET TO A POINT; THENCE S 40°00'00"W, 280.00 FEET TO A POINT; THENCE S 49°18'00"W. 110.00 FEET TO A POINT; THENCE S 58°30'00"W, 320.00 FEET TO A POINT; THENCE SOUTH, 160.00 FEET TO THE END OF EASEMENT.

#### Deed # 182111 & 182144 Survey # 182109

#### DESCRIPTION PARCEL 2

A PORTION OF THE E 1/2 SE 1/4 OF SECTION 8 AND THE W 1/2 SW 1/4 OF SECTION 9, TWP. 7 N., RNG. 45 E., B.M., TETON COUNTY, IDAHO, BEING FURTHER DESCRIBED AS: COMMENCING AT THE SE CORNER OF SAID SECTION 8; THENCE N 89°50'46"W, 1321.66 FEET TO THE SE CORNER OF THE SE 1/4 SE 1/4;

THENCE N 00°03'35"E, 1600.00 FEET MORE OR LESS TO BITCH CREEK; THENCE EAST, 460.99 FEET MORE OR LESS ALONG BITCH CREEK TO A POINT ON THE CREEK BANK;

THENCE EAST, 89.48 FEET MORE OR LESS TO A POINT ON BITCH CREEK; THENCE EAST, 770.52 FEET TO A POINT ON THE SECTION LINE; THENCE EAST, 660.43 FEET TO A POINT; THENCE SOUTH, 281.91 FEET TO A POINT; THENCE EAST, 101.20 FEET TO THE FENCE CORNER;

THENCE S 04 °12'48"E, 1325.30 FEET ALONG THE FENCELINE TO THE SECTION LINE; THENCE N 89°59'39"W, 860.00 FEET TO THE POINT OF BEGINNING.

CONTAINS 77.50 ACRES MORE OR LESS.

TOGETHER WITH THE FOLLOWING DESCRIBED 60 FOOT ROAD AND UTILITY EASEMENT.

FROM THE SE CORNER OF THE N 1/2 S 1/2 OF SECTION 9, TWP. 7N, RNG. 45E., B.M., TETON COUNTY, IDAHO, WEST, 20.00 FEET TO THE CENTERLINE OF THE EXISTING FARM ACCESS ROAD:

THENCE NORTH, 615 FEET TO A POINT WHERE FARM ROAD TURNS WEST, THENCE S 89°38'00"W, 546.00 FEET TO A POINT; THENCE S 84°13'00"W, 935.00 FEET TO A POINT; THENCE S 83°12'00"W, 776.00 FEET TO A POINT; THENCE N 80°48'00"W, 158.00 FEET TO A POINT; THENCE N 07"55'00"E, 290.00 FEET TO A POINT; THENCE N 43°50'00"W, 235.00 FEET TO A POINT; THENCE N 56°48'00"W, 345.00 FEET TO A POINT; THENCE S 80°15'00"W, 805.00 FEET TO A POINT; THENCE S 87°32'00"W, 218.00 FEET'TO A POINT; THENCE N 74°40'00"W, 173.00 FEET TO A POINT: THENCE N 84 °55'00"W, 258.00 FEET TO A POINT; THENCE N 56°53'00"W, 445.00 FEET TO THE CENTER OF A WIRE FENCE GATE THENCE WEST, 20.00 FEET TO A POINT; THENCE SOUTH, 196.00 FEET TO A POINT; THENCE S 60°00'00"W, 120.00 FEET TO A POINT; THENCE S 40°00'00"W, 280.00 FEET TO A POINT; THENCE S 49°18'00"W. 110.00 FEET TO A POINT; THENCE S 58°30'00"W, 320.00 FEET TO A POINT; THENCE SOUTH, 160.00 FEET TO THE END OF EASEMENT.

IN PROP

### Deed # 186261 Survey # 185811

#### LOT 1 PROPERTY DESCRIPTION

Commencing at a rebar with no cap recovered at the South 1/4 corner of Section 36, T6N, R45E, BM, Teton County, Idaho; Thence N89°35'45"W along the South line of Section 36 a distance of 672.52 feet to rebar with aluminum cap set at the "True Point of Beginning"; Thence N89°35'45"W along the South line of Section 36 a distance of 644.29 feet to a rebar with no cap recovered at the West 1/16 corner of Section 36; Thence N00°20'13"E along the West line of the SE 1/4 SW 1/4 of Section 36 a distance of 35.93 feet to a rebar with plastic cap recovered on the North Right of Way line of County Road 500 North; Thence N00°33'56"E along the West line of the SE 1/4 SW 1/4 of Section 36 a distance of 285.01 feet to a rebar with aluminum cap recovered at the Southeast corner of Lot 8, Wild Horse Subdivision; Thence N00°29'21"E along the West line of the SE 1/4 SW 1/4 of Section 36 a distance of 643.79 feet to a rebar with aluminum cap set at the Northwest corner of this description; Thence S89°36'35"E a distance of 643.79 feet to a rebar with aluminum cap set at the Northwest corner of this description; Thence S00°27'09"W a distance of 338.39 feet to the "True Point of Beginning", said parcel contains 5.00 acres more or less subject to easements and rights of way of record including a County Road and Utility Easement along the South property line.

RESTRICTION: The above Parcel may not be further split as defined by the Teton County Subdivision Ordinance 1-7-16, One Time Only Land Split of One Parcel of Land.

SUBJECT TO all easements, right of ways, covenants, restrictions, reservations, applicable building and zoning ordinances and use regulations and restrictions of record, and payment of accruing present year taxes and assessments as agreed to by parties above.

### Deed # 186262 Survey # 185811

#### LOT 2 PROPERTY DESCRIPTION

Beginning at a rebat with no cap recovered at the South 1/4 corner of Section 36, T6N, R45E, BM, Teton County, Idaho; Thence N89°35'45"W along the South line of Section 36 a distance of 672.52 feet to a set rebat with aluminum cap; Thence N00°27'09"E a distance of 338.39 feet to a set rebat with aluminum cap; Thence N89°36'35"W a distance of 643.79 feet to a rebat with aluminum cap set on the West line of the SE 1/4 SW 1/4 of Section 36; Thence N00°29'21"E along the West line of the SE 1/4 SW 1/4 of Section 36; Thence N00°29'21"E along the West line of the SE 1/4 SW 1/4 of Section 36 a distance of 984.66 feet to a rebat with no cap recovered at the Southwest 1/16 corner of Section 36; Thence S89°34'56"E along the North line of the SE 1/4 SW 1/4 of Section 36 a distance of 1317.16 to rebat with no cap recovered at the Center-South 1/16 corner of Section 36; Thence S00°29'42"W along the East line of the SE 1/4 SW 1/4 of Section 36 a distance of 1284.67 feet to rebat with plastic cap recovered on the North Right of Way line of County Road 500 North; Thence S01°14'51"W along the East line of the SE 1/4 SW 1/4 of Section 36.4 distance of 34.99 acres more or less subject to easements and rights of way of record including a County Road and Utility Easement along the South property line.

RESTRICTION: The above Parcel may not be further split as defined by the Teton County Subdivision Ordinance 1-7-16, One Time Only Land Split of One Parcel of Land.

SUBJECT TO all easements, right of ways, covenants, restrictions, reservations, applicable building and zoning ordinances and use regulations and restrictions of record, and payment of accruing present year taxes and assessments as agreed to by parties above.

## Deed # 178843 Survey # 178372

LEGAL DESCRIPTION PARCEL A

A parcel of land located in the NW4 NE4, NE4 NW4 and NW4 NW4 of Section 22, Township 4 North, Range 45 East, Bolse Meridian, Teton County, Idaho and more completely described as follows:

Beginning at the north quarter corner of Section 22, T4N, R45E, B.M., the TRUE POINT OF BEGINNING, thence first course, S 89°53'46" E - 964.00 feet, thence second course, S 00°00'00" W - 75.00 feet, thence third course, N 90°00'00" W - 50.00 feet, thence fourth course, S 00\*00'00" E - 100.00 feet, thence fifth course, N 90\*00'00' V - 14.00 feet, thence sixth course, S 00\*00'00' E - 1145.00 feet, thence seventh course, N 90\*00'00' E - 417.48 feet, thence eighth course, S 00\*18'35' V - 7.82 feet, thence ninth course, N 89°54'36° W - 1324.04 feet, thence tenth course, N 89\*54'09" W - 1438.02 feet, thence eleventh course, N 01\*50'38' E - 166.04 feet, thence twelfth course, N 04\*07'39' E - 212.38 feet, thence thirteenth course, N 06\*42'41' E - 109.79 feet, thence fourteenth course, N 10°18'28' E - 12.07 feet, thence fifteenth course, N 10 10 20 E - 28.86 feet, thence sixteenth course, N 16'12'31' E - 32.89 feet, thence seventeenth course, N 02'19'43' V - 33.23 feet, thence eighteenth course N 10'13'56' V - 71.51 feet, thence nineteenth course, N 00\*12'09' E - 76.40 feet, thence twentieth course, N 14\*52'11' V - 45.25 feet, thence twenty-first course, N 29\*20'51' V - 40.96 feet, thence twenty-second course, N 08\*59'32' V - 34.39 feet, thence twenty-fourth course, N 05º10'06" E - 25.28 feet; thence twenty-fifth course, N 18\*12'04' E - 53.64 feet, thence twenty-sixth course, N 24\*32'42' E - 60.07 feet, thence twenty-seventh course, N 11\*40'25' E - 59.02 feet, thence twenty-eighth course, N 06\*00'07' E - 86.30 feet, thence twenty-ninth course, N 04\*35'15' W - 156.32 feet, thence thirtleth course, N 00°07'43' E - 48.61 feet, thence thirty-first and final course, S 89'52'16' E - 1384.86 feet to the POINT OF BEGINNING,

Said parcel containing 70.61 acres

# Deed # 178483 Survey # 178372

LEGAL DESCRIPTION PARCEL B

Township 4 North, Range 45 East, Boise Meridian, Teton County, Idaho. Section 22: NW14 SE14 Said parcel containing 40.33 acres

### Deed # Survey # 178372

LEGAL DESCRIPTION PARCEL C - Option Parcel

A parcel of land located in the S½ NW¼ and the N½ SW¼ of Section 22, Township 4 North, Range 45 East, Bolse Meridian, Teton County, Idaho and more completely described as follows:

Beginning at the north quarter corner of Section 22, T4N, R45E, B.M., thence S  $00^{17}/05^{\circ}$  W - 1327.50 feet to the Center North 1/16th corner of Section 22, the TRUE POINT DF BEGINNING, thence first course,

S 00° 17' 05' W - 1327:50 feet, thence second course, \$ 00° 16'-52' V - 1327.22 féet, thence third course, S 80° 18' W = 662.92 feet, thence fourth course, S 89° 58' 18' W = 662.92 feet, thence fourth course, S 89° 59° 46' W = 363.47 feet, thence fifth course, N 88° 02' 28' W = 58.40 feet, thence slxth course, N 70° 52' 26' W = 80.06 feet, thence seventh course, N 66° 35' 07' W = 60.56 feet, thence eighth course, N 49° 59' 34' W - 46.95 feet, thence ninth course, N 33° 31' 23' W - 28.95 feet, thence tenth course, N 13° 50' 17' W - 26.03 feet, thence eleventh course, N 02° 15' 03' V - 24.22 feet, thence twelfth course, N 02 13 03 W - 24.22 Feet, thence twettin course, N 03' 50' 53' E - 246.74 feet, thence thirteenth course, N 02' 53' 33' E - 162.00 feet, thence fourteenth course, N 04' 21' 47' E - 117.50 feet, thence fifteenth course, N 15' 34' 33' E - 156.37 feet, thence sixteenth course, N 04' 10' 28' V - 128.16 feet, thence seventeenth course, N 01° 21' 26' E - 143.46 feet, thence eighteenth course, N 02° 35′ 58″ W - 181.98 feet, thence nineteenth course,  $05^{\circ}$  19' 42' E - 76.37 feet, thence twentieth course, N 11° 56' 51' W - 55.04 feet, thence twenty-first course, 20° 31' 32' W - 83.00 feet, thence twenty-second course N 20° 31' 32° W - 83.00 feet, thence twenty-second course, 13° 07' 55' W - 71.37 feet, thence twenty-third, N Ν N 16° 49' 34' W - 72.68 feet, thence twenty-fourth course, 40° 36' 36' W - 89.51 feet, thence twenty-fifth course, Ν 22° 09' 05' W - 195.72 feet, thence twenty-sixth course, 10° 41' 17' W - 261.79 feet, thence twenty-seventh course, 16° 08' 57' W - 64.01 feet, thence twenty-eighth course, N N  $N^{*}05^{*}$  00' 50' W - 66.47 feet, thence twenty-ninth course, N 09° 38' 28' W - 8.85 feet, thence thirtleth course, N 23° 01' 54' E - 7.16 feet, thence thirty-first course, N 45° 46' 28' E - 23.48 feet, thence thirty-second course, N 26° 14' 53' E - 53.82 feet, thence thirty-third course, N 11° 08' 46' E - 45.73 feet, thence thirty-fourth course, N 05° 07' 39' W - 104.84 feet; thence thirty-fifth course, N 09° 30' 57' E - 126.82 feet; thence thirty-sixth course, N 01° 50' 38' E - 37.43 feet, thence thirty-seventh and final course, S 89\* 54' 09" E - 1438.02 feet to the POINT DF BEGINNING.

Said parcel containing 80,15 acres.

## Deed # Survey # 178372

LEGAL DESCRIPTION PARCEL D

A parcel of land located in the NE¼ NE¼ of Section 21, and the NW¼ NW¼ of Section 22 Township 4 North, Range 45 East, Boise Meridian, Teton County, Idaho and more completely described as follows:

Beginning at the Northwest corner of Section 22, T4N, R45E, B.M., the TRUE PDINT DF BEGINNING; thence first course, S 89° 52′ 02′ E - 1264.09 feet, thence second course, S 00° 07′ 43″ W - 48.61 feet, thence third course, S 04° 35′ 15″ E - 156.32 feet, thence fourth course, S 06° 00′ 07″ W - 86.30 feet, thence flfth course, S 11° 40′ 25″ W - 59.02 feet, thence slxth course, S 11° 40′ 25″ W - 59.02 feet, thence slxth course, S 11° 40′ 25″ W - 53.64 feet, thence seventh course, S 18° 12′ 04″ W - 53.64 feet, thence ninth course, S 05° 10′ 06″ W - 25.28 feet, thence isth course, S 05° 10′ 06″ W - 25.28 feet, thence isth course, S 08° 59′ 32″ E - 34.39 feet, thence istenth course, S 14° 52′ 11″ E - 45.25 feet, thence istenth course, S 14° 52′ 11″ E - 45.25 feet, thence istenth course, S 10° 13′ 56′ E - 71.51 feet, thence fourteenth course, S 10° 13′ 56′ E - 71.51 feet, thence fifteenth course, S 10° 13′ 56′ E - 71.51 feet, thence isteenth course, S 10° 13′ 56′ E - 71.51 feet, thence isteenth course, S 10° 13′ 56′ E - 71.51 feet, thence isteenth course, S 10° 13′ 56′ E - 71.51 feet, thence isteenth course, S 10° 13′ 56′ E - 71.51 feet, thence isteenth course, S 10° 13′ 56′ E - 71.51 feet, thence isteenth course, S 10° 13′ 56′ E - 71.51 feet, thence isteenth course, S 10° 18′ 28′ W - 12.07 feet, thence isteenth course, S 10° 18′ 28′ W - 12.07 feet, thence isteenth course, S 06° 42′ 41′ W - 109.79 feet, thence twentleth course, S 01° 50′ 38′ W - 212.38 feet, thence twentleth course, S 01° 50′ 38′ W - 212.38 feet, thence twentleth course, N 89° 54′ 09′ W - 1211.72 feet, thence twently-first course, N 89° 54′ 09′ W - 1318.06 feet, thence twently-fourth and final course S 89° 45′ 12′ E - 1317.85 feet to the POINT DF BEGINNING.

Said parcel containing 78.10 acres

### Deed # Survey # 178372

LEGAL DESCRIPTION PARCEL E

A parcel of land located in the S½ NW¼ of Section 22, Township 4 North, Range 45 East, Boise Meridian, Teton County, Idaho and more completely described as follows:

Beginning at the Northwest corner of Section 22, T4N, R45E, B.M., thence S 00° 19' 07' W - 1329.04 feet to the TRUE PDINT DF BEGINNING; thence first course, S 89° 54' 09' E - 1211.72 feet, thence second course, S 01° 50' 38' W - 37.43 feet, thence third course, S 09° 30' 57' W - 126.82 feet, thence fourth course, S 05° 07' 39' E - 104.84 feet, thence fifth course, S 11° 08' 46' W - 45.73 feet, thence sixth course, S 26° 14' 53' W - 53.82 feet, thence sixth course, S 26° 14' 53' W - 23.48 feet, thence seventh course, S 45° 46' 28' W - 23.48 feet, thence tenth course, S 23° 01' 54' W - 7.16 feet, thence tenth course, S 09° 38' 28' E - 8.85 feet, thence tenth course, S 05° 00' 50' E - 66.47 feet, thence tenth course, S 16° 08' 57' E - 64.01 feet, thence tweifth course, S 10° 41' 17' E - 261.79 feet, thence fourteenth course, S 40° 36' 36' E - 89.51 feet, thence fifteenth course, S 10° 36' 36' E - 89.51 feet, thence sixteenth course, S 10° 36' 36' E - 89.51 feet, thence sixteenth course, S 10° 31' 32' E - 71.37 feet, thence sixteenth course, S 11° 51' E - 55.04 feet, thence eighteenth course, S 11° 51' E - 55.04 feet, thence sixteenth course, S 11° 51' E - 32.34 feet, thence twentieth course, S 05' 19' 42' W - 32.34 feet, thence twenty-first course, N 89' 55' 34' W - 1325.42 feet, thence twenty-first course, N 89' 55' 34' W - 1325.42 feet, thence twenty-first course, N 89' 55' 34' W - 1325.42 feet, thence twenty-first course,

Said parcel containing 38.29 acres

#### Deed # Survey # 178372

#### LEGAL DESCRIPTION PARCEL F

A parcel of land located in the NEX SEX of Section 21, the NVX SVX and the NEX SVX of Section 22, Township 4 North, Range 45 East, Boise Meridian, Teton County, Idaho and more completely described as follows:

Beginning at the West corner of Section 22, T4N, R45E, B.M., the TRUE PDINT DF BEGINNING; thence first course,  $89^{\circ}$  55' 34" E - 1325.42 feet, thence second course,  $89^{\circ}$  56' 13" E - 109.08 feet, thence third course,  $50^{\circ}$  19' 42" W - 44.03 feet, thence fourth course,  $50^{\circ}$  35' 58" E - 181.98 feet, thence fifth course,  $50^{\circ}$  35' 58" E - 181.98 feet, thence sixth course,  $50^{\circ}$  10' 21' 26" W - 143.46 feet; thence sixth course,  $50^{\circ}$  11' 26" W - 143.46 feet; thence seventh course,  $50^{\circ}$  13" W - 156.37 feet, thence eighth course,  $50^{\circ}$  53" W - 156.37 feet, thence tenth course,  $50^{\circ}$  53" W - 246.74 feet, thence tenth course,  $50^{\circ}$  53" W - 246.74 feet, thence twelfth course,  $50^{\circ}$  15' 03" E - 24.22 feet, thence twelfth course,  $50^{\circ}$  15' 03" E - 24.22 feet, thence fourteenth course,  $50^{\circ}$  15' 03" E - 24.55 feet, thence fourteenth course,  $53^{\circ}$  31' 23" E - 28.95 feet, thence fourteenth course,  $50^{\circ}$  55' 34" E - 46.95 feet, thence filteenth course,  $50^{\circ}$  52' 26" E - 80.06 feet, thence sixteenth course,  $88^{\circ}$  02' 28" E - 58.40 feet, thence sixteenth course,  $88^{\circ}$  02' 28" E - 58.40 feet, thence nineteenth course,  $89^{\circ}$  59' 34" W - 1325.61 feet, thence twentleth course,  $89^{\circ}$  59' 46" W - 299.21 feet, thence twentleth course,  $89^{\circ}$  29' 21" W - 1322.48 feet, thence twentleth course,  $89^{\circ}$  29' 21" W - 1322.48 feet, thence twently-first course,  $89^{\circ}$  29' 21" W - 1322.48 feet, thence twently-first course,  $89^{\circ}$  39" 31" 51' E - 1323.54 feet to the PDINT DF BEGINNING;

Said parcel containing 83.61 acres

# Deed # 186614 Survey # 18612

A PORTION OF THE SOUTH HALF SOUTHWEST QUARTER SOUTHWEST QUARTER AND THE SOUTH HALF SOUTHEAST QUARTER SOUTHWEST QUARTER SECTION 11, TOWNSHIP 6 NORTH, RANGE 45 EAST, BOISE MERIDIAN, TETON COUNTY, IDAHO, BEING FURTHER DESCRIBED AS: FROM THE SOUTH QUARTER CORNER OF SAID SECTION 11, N 00°20'11"W, 664.35 FEET AND S 89°58'30"W, 656.20 FEET TO THE POINT OF BEGINNING;

THENCE S 89°58'30"W, 854.40 FEET TO A POINT; THENCE N 00°20'11"W, 662.14 FEET TO A POINT; THENCE N 89°53'29"E, 854.40 FEET TO A POINT; THENCE S 00°20'09"E, 663.39 FEET TO THE POINT OF BEGINNING.

CONTAINS 13.00 ACRES, MORE OR LESS.

#### SUBJECT AND TOGETHER WITH A 30 FOOT ROAD AND UTILITY EASEMENT ON THE SOUTHERN PROPERTY LINE AS DESCRIBED IN INSTRUMENT #122794.

### Deed # 186613 Survey # 18612

A PORTION OF THE SOUTH HALF SOUTHEAST QUARTER SOUTHWEST QUARTER SECTION 11, TOWNSHIP 6 NORTH, RANGE 45 EAST, BOISE MERIDIAN, TETON COUNTY, IDAHO, BEING FURTHER DESCRIBED AS: FROM THE SOUTH QUARTER CORNER OF SAID SECTION 11, N 00°20'11"W, 664.35 FEET AND S 89°58'30"W, 656.20 FEET TO THE POINT OF BEGINNING; THENCE N 00°20'09"W, 663.39 FEET TO A POINT:

THENCE N 00°20'09"W, 663.39 FEET TO A POINT; THENCE N 89°53'29"E, 656.18 FEET TO A POINT; THENCE S 00°20'11"E, 664.35 FEET TO A POINT; THENCE S 89°58'30"W, 656.20 FEET TO THE POINT OF BEGINNING.

CONTAINS 10.00 ACRES, MORE OR LESS.

SUBJECT TO A 30 FOOT ROAD AND UTILITY EASEMENT ALONG THE SOUTHERN PROPERTY LINE AS DESCRIBED IN INSTRUMENT #122794.

SUBJECT TO A 30 FOOT COUNTY ROAD EASEMENT ALONG THE EASTERN PROPERTY LINE.

### Deed # 186645 Survey # 186647

PART OF THE N ½ N ½ NE 1/4 SW 1/4 OF SECTION 14, TOWNSHIP 6 NORTH, RANGE 45 EAST, BOISE MERIDIAN, TETON COUNTY, IDAHO, BEING FURTHER DESCRIBED AS:

FROM THE WEST QUARTER CORNER OF SAID SECTION 14, S 89°58'22"E, 2308.20 FEET ALONG THE NORTH LINE OF THE SW 1/4 TO THE POINT OF BEGINNING;

THENCE S 00°45'12"W, 330.45 FEET TO A POINT;

THENCE N 89°58'45"W, 659.44 FEET TO A POINT;

THENCE N 00°41'18"E, 330.51 FEET TO A POINT ON THE NORTH LINE OF THE SW 1/4;

THENCE S 89°58'22"E, 659.81 FEET ALONG THE NORTH LINE OF THE SW 1/4 TO THE POINT OF BEGINNING.

CONTAINS 5.00 ACRES MORE OR LESS.

SUBJECT TO AND TOGETHER WITH A 60 FOOT ROAD AND UTILITY EASEMENT ALONG THE NORTHERN PROPERTY BOUNDARY AS DESCRIBED IN INSTRUMENT #142153.

#### Deed # 186646 Survey # 186647

PART OF THE N ½ N ½ NE 1/4 SW 1/4 OF SECTION 14, TOWNSHIP 6 NORTH, RANGE 45 EAST, BOISE MERIDIAN, TETON COUNTY, IDAHO, BEING FURTHER DESCRIBED AS:

FROM THE WEST QUARTER CORNER OF SAID SECTION 14, S 89°58'22"E, 2308.20 FEET ALONG THE NORTH LINE OF THE SW 1/4 TO THE POINT OF BEGINNING;

THENCE S 89°58'22"E, 329.60 FEET ALONG THE NORTH LINE OF THE SW 1/4 TO A POINT;

THENCE S 00°45'12"W, 330.41 FEET ALONG THE EAST LINE OF THE SW 1/4 TO A POINT;

THENCE N 89°58'45"W, 329.60 FEET TO A POINT;

THENCE N 00°45'12"E, 330.45 FEET TO THE POINT OF BEGINNING.

CONTAINS 2.50 ACRES.

SUBJECT TO A 60 FOOT ROAD AND UTILITY EASEMENT ALONG THE NORTHERN PROPERTY BOUNDARY AS DESCRIBED IN INSTRUMENT #142153.

SUBJECT TO A COUNTY ROAD AND UTILITY EASEMENT ALONG THE EASTERN PROPERTY BOUNDARY.

### Deed # 186641 Survey # 186644

That portion of the west half of the northeast quarter of Section 19, Township 3 North, Range 46 East of the Boise Meridian, Teton County, Idaho described as follows:

Commencing at the northeast corner of said Section 19, said corner is marked with a rebar with a 2 ½ inch aluminum cap;

thence S58°49'19"W 1,972.05 feet to a the northeast corner of a parcel of land belonging to said Adam and Christina Riley, said corner is marked with a rebar and plastic cap bearing the inscription "AW ENG 2860" and the POINT OF BEGINNING for this description;

thence S00°05'18"E 262.36 feet to a rebar with aluminum cap bearing the inscription "NELSON ENGR PLS 11543";

thence S64°47'07"W 473.70 feet to a rebar with aluminum cap bearing the inscription "NELSON ENGR PLS 11543";

thence N15°54'46"W 182.42 feet to a rebar with aluminum cap bearing the inscription "AW ENG 2860";

thence N°73°56'04"E 132.94 feet to a bent rebar with plastic cap;

thence N54°17'06"E 431.60 feet to the POINT OF BEGINNING.

This description contains 2.20 acres more or less.

#### Deed # 186640 Survey # 186644

That portion of the west half of the northeast quarter of Section 19, Township 3 North, Range 46 East of the Boise Meridian, Teton County, Idaho described as follows:

Commencing at the northeast corner of said Section 19, said corner is marked with a rebar with a  $2\frac{1}{2}$  inch aluminum cap;

thence S58°49'19"W 1,972.05 feet to a the northeast corner of a parcel of land belonging to said Adam and Christina Riley, said corner is marked with a rebar and plastic cap bearing the inscription "AW ENG 2860";

thence S00°05'18"E 262.36 feet to a rebar with aluminum cap bearing the inscription "NELSON ENGR PLS 11543" and the POINT OF BEGINNING for this description;

thence S00°05'18"E 53.87 feet to a rebar with no cap;

thence S00°02'00"W 70.00 feet to a rebar with aluminum cap bearing the inscription "NELSON ENGR PLS 11543";

thence S89°58'06W 49.94 feet to a rebar with aluminum cap bearing the inscription "NELSON ENGR PLS 11543"

thence S00°02'00"W 111.32 feet to a rebar with aluminum cap bearing the inscription "NELSON ENGR PLS 11543"

thence S28°03'30"W 170.28 feet to a rebar with plastic cap bearing the inscription "PLS 827";

thence S68°02'32"W 238.04 feet to a rebar with plastic cap bearing the inscription "AW ENG 2860";

thence N15°54'46"W 283.55 feet to a rebar with aluminum cap bearing the inscription "NELSON ENGR PLS 11543"

thence N64°47'07"E 473.70 feet to the POINT OF BEGINNING.

This description contains 2.50 acres more or less.

# Deed # 186643 Survey # 186644

Commencing at the northeast corner of said Section 19, said corner is marked with a rebar with a 2 ½ inch aluminum cap;

thence S46°42'13"W 2,386.37 feet to a point on the south line of a parcel of land belonging to said William L. Hurt, said point is the previous southwest corner of said parcel of land and is marked with a rebar with no cap and the POINT OF BEGINNING for this description;

thence S68°02'32"W 86.28 feet to a rebar with plastic cap bearing the inscription "PLS 827";

thence N28°03'30'E 170.28 feet to a rebar with aluminum cap bearing the inscription "NELSON ENGR PLS 11543";

thence S00°02'00"W 118.00 feet to the POINT OF BEGINNING.

This description contains 0.11 acres more or less.

And subject to easements, rights-of-way, reservations, and restrictions, of sight and/or of record.

### Deed # 186672 Survey # 186671

A PART OF THE SE 1/4 NE 1/4 OF SECTION 2, TOWNSHIP 5 NORTH, RANGE 44 EAST, BOISE MERIDIAN, TETON COUNTY, IDAHO, BEING FURTHER DESCRIBED AS: FROM THE NORTHEAST CORNER OF SAID SECTION 2, S 00°08'55"W, 1804.37 FEET TO THE POINT OF BEGINNING; THENCE S 72°28'40"W, 1374.24 FEET TO A POINT; THENCE N 00°07'07"E, 883.93 FEET TO A POINT; THENCE S 89°50'50"E, 1309.86 FEET TO A POINT ON THE EAST SECTION LINE; THENCE S 00°08'55"W, 466.69 FEET ALONG THE EAST SECTION LINE TO THE POINT OF BEGINNING.

CONTAINS 20.3 ACRES.

SUBJECT TO A 30 FOOT COUNTY ROAD AND UTILITY EASEMENT ALONG A PORTION OF THE WESTERN PROPERTY BOUNDARY.

## Deed # 186673 Survey # 186671

A PART OF THE SE 1/4 NE 1/4 OF SECTION 2, TOWNSHIP 5 NORTH, RANGE 44 EAST, BOISE MERIDIAN, TETON COUNTY, IDAHO, BEING FURTHER DESCRIBED AS:


FROM THE NORTHEAST CORNER OF SAID SECTION 2, S 00°08'55"W, 1804.37 FEET TO THE POINT OF BEGINNING;

THENCE S 00°08'55"W, 870.99 FEET ALONG THE EAST SECTION LINE TO A POINT;

THENCE S 89°53'20"W, 1309.17 FEET TO A POINT; THENCE N 00°07'07"E, 459.78 FEET TO A POINT; THENCE N 72°28'40"E, 1374.24 FEET TO THE POINT OF BEGINNING.

CONTAINS 20.0 ACRES

SUBJECT TO A 30 FOOT COUNTY ROAD AND UTILITY EASEMENT ALONG THE WESTERN PROPERTY BOUNDARY.



## Deed # 186654 Survey # 186652

PART OF THE GOVERNMENT LOT 1 SECTION 35, TOWNSHIP 7N., RANGE 45E., B.M., TETON COUNTY, IDAHO, BEING FURTHER DESCRIBED AS:

FROM THE SOUTHEAST CORNER OF SAID SECTION 35, N 87°09'25"W, 1325.01 FEET ALONG THE SOUTH LINE OF GOVERNMENT LOT 1 AND N 00°24'28"W, 469.56 FEET ALONG THE WEST LINE OF GOVERNMENT LOT 1 TO THE POINT OF BEGINNING; THENCE N 00°24'28"W, 505.25 FEET TO THE NORTHWEST CORNER OF GOVERNMENT LOT 1;

THENCE 89°53'36"E, 449.56 FEET ALONG THE NORTH LINE OF GOVERNMENT LOT 1 TO A POINT;


THENCE S 31°09'32"W, 287.88 FEET TO A POINT;

THENCE S 48°49'54"W, 394.56 FEET TO THE POINT OF BEGINNING.

CONTAINS 3.00 ACRES MORE OR LESS.

# 5859

TOGETHER WITH A RIGHT-OF-WAY EASEMENT DESCRIBED IN INSTRUMENT #98163.



### Deed # 186653 Survey # 186652

PART OF THE GOVERNMENT LOT 1 SECTION 35, TOWNSHIP 7N., RANGE 45E., B.M., TETON COUNTY, IDAHO, BEING FURTHER DESCRIBED AS:

FROM THE SOUTHEAST CORNER OF SAID SECTION 35, N 87°09'25"W, 1325.01 FEET ALONG THE SOUTH LINE OF GOVERNMENT LOT 1 AND N 00°24'28"W, 469.56 FEET ALONG THE WEST LINE OF GOVERNMENT LOT 1 TO THE POINT OF BEGINNING;

THENCE N 48°49'54"E, 394.56 FEET TO A POINT; THENCE N 31°09'31"E, 287.88 FEET TO A POINT; THENCE N 89°53'36"E, 872.92 FEET TO THE NORTHEAST CORNER OF GOVERNMENT LOT 1; THENCE S 00°25'48"E, 224.53 FEET ALONG THE EAST LINE OF GOVERNMENT LOT 1 TO A POINT ON THE NORTH EDGE OF RAMMELL MOUNTAIN ROAD; THENCE S 60°44'35"W, 716.57 FEET ALONG THE NORTH EDGE OF RAMMELL MOUNTAIN ROAD TO A POINT; THENCE S 44°46'07"W, 398.84 FEET ALONG THE NORTH EDGE OF RAMMELL MOUNTAIN ROAD TO A POINT; THENCE S 63°41'38"W, 129.20 FEET ALONG THE NORTH EDGE OF RAMMELL MOUNTAIN ROAD TO A POINT; THENCE S 85°43'43"W, 296.48 FEET ALONG THE NORTH EDGE OF RAMMELL MOUNTAIN ROAD TO A POINT; THENCE S 85°43'43"W, 296.48 FEET ALONG THE NORTH EDGE OF RAMMELL MOUNTAIN ROAD TO A POINT; THENCE N 00°24'28"W, 429.54 FEET ALONG THE EAST LINE OF GOVERNMENT LOT 1 TO THE POINT OF BEGINNING.

CONTAINS 16.02 ACRES MORE OR LESS.

SUBJECT TO A ROAD AND UTILITY EASEMENT IN THE SOUTHWEST CORNER OF SAID DESCRIBED PARCEL.

#### Survey #186781

#### PROPERTY DESCRIPTION

#### PARCEL 1

A PART OF THE S 1/2 SW 1/4 SECTION 23, TWP. SN., RNG. 45E., B.M., TETON COUNTY, IDAHO, BEING FURTHER DESCRIBED AS: FROM THE SOUTH QUARTER CORNER OF SAID SECTION 23, N 00"08'41"W, 1326.09 FEET AND S 89"44'26"W, 560.75 FEET TO THE POINT OF BEGINNING; THENCE S 00"17"59"E. 660.00 FEET TO A POINT; THENCE S 89\*44'26"W, 843.20 FEET TO A POINT; THENCE N 00"08'41"W, 660.00 FEET TO A POINT; THENCE N 89\*44'26"E, 841.41 FEET TO THE POINT OF BEGINNING.

CONTAINS 12.76 ACRES MORE OR LESS.

TOGETHER WITH A 60 FOOT WIDE ROAD AND UTILITY EASEMENT, THE CENTERLINE OF SAID EASEMENT BEING FURTHER DESCRIBED AS: FROM THE S 1/4 CORNER OF SAID SECTION 23, N 00"08'41"W, 1070.79 FEET AND WEST, 52.37 FEET TO THE POINT OF BEGINNING;

THENCE WEST, 477.69 FEET TO THE POINT OF END.

#### Survey #186781

#### PARCEL 2

A PART OF THE S 1/2 SW 1/4 SECTION 23, TWP. 5N., RNG. 45E., B.M., TETON COUNTY, IDAHO, BEING FURTHER DESCRIBED AS: FROM THE SOUTH QUARTER CORNER OF SAID SECTION 23, N 00°08'41"W, 1326.09 FEET AND S 89°44'26"W, 560.75 FEET TO THE POINT OF BEGINNING; THENCE N 89°44'26"E, 507.69 FEET TO A POINT; THENCE S 00°17'59"E, 660.00 FEET TO A POINT; THENCE S 89°44'26"W, 507.69 FEET TO A POINT; THENCE N 00°17'59"W, 666.00 FEET TO THE POINT OF BEGINNING.

CONTAINS 7.24 ACRES MORE OR LESS.

SUBJECT TO A 60 FOOT WIDE ROAD AND UTILITY EASEMENT, THE CENTERLINE OF SAID EASEMENT BEING FURTHER DESCRIBED A FROM THE S 1/4 CORNER OF SAID SECTION 23, N 00\*08'41"W, 1070.79 FEET AND WEST, 52.37 FEET TO THE POINT OF BEGINNING;

THENCE WEST, 477.69 FEET TO THE POINT OF END.

### Deed # 186959 Survey # 184818

#### PROPERTY DESCRIPTION

#### PARCEL 7N

A PART OF THE E 1/2 NW 1/4 SW 1/4 SECTION 8, TWP. 4N., RNG., 45 E., B.M., TETON COUNTY, IDAHO. BEING FURTHER DESCRIBED AS: COMMENCING AT THE W 1/4 CORNER OF SAID SECTION 8, THENCE N 89°58'11"E, 659.75 FEET TO THE POINT OF BEGINNING; THENCE N 89°58'11"E, 659.75 FEET TO A POINT; THENCE S 00°05'22"W, 528.19 FEET TO A POINT; THENCE S 89°58'11"W, 659.78 FEET TO A POINT; THENCE N 00°05'32"E, 528.19 FEET TO THE POINT OF BEGINNING.

CONTAINS 8.00 ACRES MORE OR LESS.

SUBJECT TO A 30 FOOT WIDE ACCESS AND UTILITY EASEMENTS ALONG THE NORTHERN AND WESTERN PROPERTY BOUNDARIES. TOGETHER WITH A 30 FOOT WIDE ACCESS EASEMENT RUNNING FROM THE NORTHWEST CORNER OF SAID PARCEL 7N TO THE WEST 1/4 CORNER OF SAID SECTION 8.

# Deed # Survey # 184818

	PARCEL 7S	
	A PART OF THE E 1/2 NW 1/4 SW 1/4 SECTION 8, TWP. 4N, RNG.	
	45 E, B.M., TETON COUNTY, IDAHO, BEING FURTHER DESCRIBED AS:	A
	COMMENCING AT THE WEST 1/4 CORNER OF SAID SECTION 8,	
	THENCE N 89*58'11"E, 659.75 FEET TO A POINT	
-	THENCE S 00*05'32"W, 528.19 FEET TO THE POINT OF BEGINNING;	
	THENCE N 89°58'11"E, 659.78 FEET TO A POINT.	
	THENCE S 00°05'22"W, 796.55 FEET TO A POINT;	
	THENCE N 89*56'45"W, 659.82 FEET TO A POINT;	
	THENCE N 00°05'32"E, 795.57 FEET TO THE POINT OF BEGINNING.	
zen. Og		
	CONTAINS 12.06 ACRES MORE OR LESS.	2.1
	TOGETHER WITH AND SUBJECT TO A 30 FOOT ACCESS EASEMENT BEING	3 FUTHER
•	DESCRIBED AS:	an Taona an
	COMMENCING AT THE WEST QUARTER CORNER OF SECTION 8, TOWNSHI	IP 4 NORTH,
	RANGE 45 EAST, B.M. TETON COUNTY, IDAHO AND RUNNING N 89°58'11	"E,
	659,75 FEET; THENCE S 00°05'32" W, 871.00 FEET TO THE POINT OF EN	IDING.
• ••		sti

# Deed # Survey # 156955

#### PROPERTY DESCRIPTION PARCEL I

1.

PART OF THE SE 1/2 NE 1/4 NE 1/4 SE 1/4 OF SECTION 36. TWP. 5N, RNG. 45E. B.M.. TETON COUNTY. IDAHO. BEING FURTHER DESCRIBED AS: FROM THE E 1/4 CORNER OF SAID SECTION 36. THENCE SOUTH 332.18 FEET ALONG THE SECTION LINE TO THE TRUE POINT OF BEGINNING: THENCE SOUTH 332.18 FEET FURTHER ALONG THE SECTION LINE TO A POINT: THENCE S 89\*55'30"W. 329.45 FEET TO A POINT: THENCE N 00\*00'57"E. 332.03 FEET TO A POINT: THENCE N 89\*53'57"E. 329.36 FEET TO THE TRUE POINT OF BEGINNING.

CONTAINS 2.51 ACRES MORE OR LESS.

SUBJECT TO 60' COUNTY ROAD EASEMENT ALONG THE EASTERN BOUNDARY TOGETHER WITH AND SUBJECT TO A 30' ROAD AND UTILITY EASEMENT ALONG THE NORTHERN BOUNDARY.

ىر ئۇلغۇر . 1- يارىغىغۇ ۋەتلەرلەر ئەركەن 100 مىز بىلىغە رىزى دۆلغىتىدىغا . 1 مىز . 1 مىز

# Deed # Survey # 156955

PARCEL 2

PART OF THE SE 1/2 NE 1/4 NE 1/4 SE 1/4 OF SECTION 36. TWP. 5N. RNG. 45E., B.M., TETON COUNTY. IDAHO. BEING FURTHER DESCRIBED AS: FROM THE E 1/4 CORNER OF SAID SECTION 36. THENCE SOUTH 332.18 FEET ALONG THE SECTION LINE TO A POINT: THENCE S 09\*53'57"W. 329.36 FEET TO THE TRUE POINT OF BEGINNING: THENCE S 00\*00'57"W. 332.03 FEET TO A POINT: THENCE S 00\*00'57"W. 329.45 FEET TO A POINT: THENCE S 00\*01'54"E 256.17 FEET TO A POINT: THENCE N 00\*01'54"E 256.17 FEET TO A POINT: THENCE N 00\*01'54"E 256.17 FEET TO A POINT: THENCE N 00\*01'54"E 10.00 FEET TO A POINT: THENCE N 00\*01'54"E 10.00 FEET TO A POINT: THENCE S 09\*53'57"W. 6.00 FEET TO A POINT: THENCE S 00\*00'54"E 65.71 FEET TO A POINT: THENCE N 00\*01'54"E 65.71 FEET TO A POINT: THENCE S 09\*53'53"W. 329.36 FEET TO THE POINT OF BEGINNING.

CONTAINS 2.51 ACRES MORE OR LESS.

real and the

SUBJECT TO A 30<sup>4</sup> ROAD AND UTILITY EASEMENT ALONG THE NORTHERN BOUNDARY.

<u>......</u>

a an adama

# Survey #185812

#### PROPERTY DESCRIPTION

PARCEL 4

THE NE 1/4 NW 1/4 OF SECTION 15, TWP. 3N., RNG. 45E., B.M., TETON COUNTY, IDAHO, BEING FURTHER DESCRIBED AS: FROM THE N 1/4 CORNER OF SAID SECTION 15, \$ 00°00'56"W, 33.00 FEET AND N 89°42"00'W, 195.00 FEET ALONG THE SOUTH SIDE OF STATE HIGHWAY #31 RIGHT-OF-WAY TO THE POINT OF BEGINNING; THENCE S 00°00'34"W, 289.37 FEET TO A POINT; THENCE N 89°42'00"W, 150.00 FEET TO A POINT; THENCE N 89°42'00"E, 150.00 FEET TO A POINT; THENCE S 89°42'00"E, 150.00 FEET ALONG THE SOUTH SIDE OF STATE HIGHWAY #31 RIGHT-OF-WAY TO THE POINT OF BEGINNING.

CONTAINS 1.00 ACRES MORE OR LESS.

# Survey #185812

#### PROPERTY DESCRIPTION

#### INSTRUMENT #115369

THE NE 1/4 NW 1/4 OF SECTION 15, TWP. 3N., RNG. 45E., B.M., TETON COUNTY, IDAHO, BEING FURTHER DESCRIBED AS: FROM THE N 1/4 CORNER OF SECTION 15, S 00°00'56"W, 33.00 FEET AND N 89"42"00'W, 195.00 FEET ALONG THE SOUTH SIDE OF STATE HIGHWAY #31 RIGHT-OF-WAY TO THE POINT OF BEGINNING; THENCE S 89\*42'00"E, 195.00 FEET ALONG SOUTH SIDE OF STATE HIGHWAY 31 RIGHT-OF-WAY TO A POINT; THENCE S 00°00'56"W, 1122.63 FEET TO A POINT; THENCE N 89"41"02"W. 1321.48 FEET TO A POINT; THENCE N 00°00'34"E, 672.26 FEET TO A POINT; THENCE S 89"42'00"E, 726.00 FEET TO A POINT; THENCE N 00°00'34"E, 450.00 FEET TO A POINT; THENCE S 89°42'00"E, 250.59 FEET ALONG THE SOUTH SIDE OF STATE HIGHWAY #31 RIGHT-OF-WAY TO A POINT; THENCE S 00°00'34"W, 289.37 FEET TO A POINT; THENCE Sº89º42'00"E, 150.00 FEET TO A POINT; THENCE N 00°00'34"E, 289.37 FEET TO THE POINT OF BEGINNING.

CONTAINS 25.56 ACRES MORE OR LESS.

## Deed # 186489 Survey

#### EXHIBIT A

That parcel of land located in the south 1/2 of the north 1/2 of Section 29, Township 5 North, Range 46 East of the Boise Meridian, Teton County, Idaho described as follows:

Commencing at the northeast corner of said Section 29, said corner is marked with a rebar with a 2 inch aluminum cap (illegible);

Thence S00°27'19"E 1,179.84 feet along the east line of the north  $\frac{1}{2}$  of said Section 29 to a rebar with no cap and the POINT OF BEGINNING for this description;

Thence N89°55'01"W 1,938.65 feet to a rebar with no cap;

Thence S00°27'50"E 70.11 feet to a rebar & cap;

Thence N89°49'37"E 1,938.69 feet to a rebar and cap and the east line of the north 1/2 of said Section 29;

Thence NO0°33'40"W 61.45 feet along the east line of the north ½ of said Section 29 to the POINT OF BEGINNING.

The basis of bearing for this description is S00°27'19"E for the east line of the north ½ of said Section 29.

### Deed # 187574 Survey #185393

### PROPERTY DESCRIPTION

### MAHOGANY RIDGE HOLDINGS, LLC

A PART OF THE W 1/2 NW 1/4 OF SECTION 7, TWP. 4N., RNG. 45E., B.M., TETON COUNTY, IDAHO, BEING FURTHER DESCRIBED AS: FROM THE NORTHWEST CORNER OF SAID SECTION 7, S 89\*47'23"E, 964.76 FEET TO THE POINT OF BEGINNING; THENCE S 01\*14'00"E, 462.16 FEET TO A POINT; THENCE S 01\*14'00"E, 462.16 FEET TO A POINT; THENCE S 85\*19'12"E, 370.26 FEET TO A POINT; THENCE S 00\*30'02"W, 2157.32 FEET TO A POINT ON THE CENTER QUARTER LINE OF SAID SECTION 7; THENCE N 89\*49'45"W, 1335.19 FEET ALONG THE CENTER QUARTER LINE TO THE WEST QUARTER CORNER OF SAID SECTION 7; THENCE N 00\*13'26"E, 2649.72 FEET ALONG THE WEST SECTION LINE TO THE NORTHWEST CORNER OF SAID SECTION 7; THENCE S 89\*47'23"E, 964.76 FEET ALONG THE NORTH SECTION LINE TO THE POINT OF BEGINNING.

CONTAINS 77.48 ACRES MORE OR LESS.

SUBJECT TO A 30 FOOT COUNTY ROAD AND UTILITY EASEMENT ALONG THE NORTHERN PROPERTY BOUNDARY.

SUBJECT TO A 30 FOOT COUNTY ROAD AND UTILITY EASEMENT ALONG THE WESTERN PROPERTY BOUNDARY.

## Deed # Survey #185393

### MIKE SEWELL

A PART OF THE NE 1/4 NW 1/4 NW 1/4 OF SECTION 7, TWP, 4N, RNG. 45E., B.M., TETON COUNTY, IDAHO, BEING FURTHER DESCRIBED AS:

FROM THE NORTHWEST CORNER OF SAID SECTION 7, S 89°47'23"E, 964.76 FEET TO THE POINT OF BEGINNING; THENCE S 89°47'23"E, 383.22 FEET ALONG THE NORTH SECTION LINE TO A POINT; THENCE S 00°30'02"W, 491.52 FEET TO A POINT; THENCE N 85°13'12"W, 370.26 FEET TO A POINT; THENCE N 07°14'00"W, 462.16 FEET TO THE POINT OF BEGINNING.

CONTAINS 4.12 ACRES MORE OR LESS.

SUBJECT TO A 30 FOOT COUNTY ROAD AND UTILITY EASEMENT ALONG THE NORTHERN PROPERTY BOUNDARY.

### Survey # 185024

### PROPERTY DESCRIPTION

### PARCEL 1

A PART OF THE N 1/2 NE 1/4 OF SECTION 10 AND A PART OF THE N 1/2 NW 1/4 OF SECTION 11, ALL WITHIN TWP. 5N., RNG. 45E., B.M., TETON COUNTY, IDAHO, BEING FURTHER DESCRIBED AS: COMMENCING AT THE NORTHEAST CORNER OF SECTION 10, THENCE S 89°46'57"E. 1960. 12 FEET ALONG THE NORTH LINE OF SECTION 11 TO A POINT;

THENCE S 00°07'23"W, 1321.07 FEET TO A POINT ON THE SOUTH LINE OF THE N 1/2 NW 1/4 OF SECTION 11;

THENEE N 89\*52'15"W, 1957.63 FEET ALONG THE SOUTH LINE OF THE N 1/2 NW 1/4 OF SECTION 11 TO THE NORTH 1/16TH CORNER COMMON TO SECTIONS 10 AND 11;

THENCE N 89°48'29"W, 1983.67 FEET ALONG THE SOUTH LINE OF THE N 1/2 NE 1/4 OF SECTION 10 TO A POINT; THENCE N 00°17'54"E, 1325.16 FEET TO A POINT ON THE NORTH LINE OF SECTION 10;

THENCE S 89°46'38"E, 1977.13 FEET ALONG THE NORTH LINE OF SECTION 10 TO THE POINT OF BEGINNING.

CONTAINS 119.70 ACRES MORE OR LESS.

SUBJECT TO A COUNTY ROAD AND UTILITY EASEMENT ALONG THE NORTHERN PROPERTY BOUNDARY.

### Survey # 185024 Deed # 186842

### PROPERTY DESCRIPTION

### PARCEL 2

A PART OF THE NE 1/4 NW 1/4 OF SECTION 11, TWP. 5N., RNG. 45E., B.M., TETON COUNTY, IDAHO, BEING FURTHER DESCRIBED AS: FROM THE NORTH QUARTER CORNER OF SAID SECTION 11, N 89°46'57"W, 615.00 FEET TO THE POINT OF BEGINNING; THENCE S 00°13'57"W, 360.00 FEET TO A POINT; THENCE S 89°46'57"E, 558.20 FEET TO A POINT ON THE WESTERN EDGE OF STATE HIGHWAY (33) RIGHT-OF-WAY; THENCE S 00°07'23"W, 960.02 FEET ALONG THE WESTERN EDGE OF STATE HIGHWAY (33) RIGHT-OF-WAY; THENCE S 00°07'23"W, 960.02 FEET ALONG THE WESTERN EDGE OF STATE HIGHWAY (33) RIGHT-OF-WAY TO A POINT ON THE SOUTH LINE OF THE N 1/2 NW 1/4 OF SECTION 11; THENCE N 89°52'15"W, 676.39 FEET ALONG THE SOUTH LINE OF THE N 1/2 NW 1/4 OF SAID SECTION 11 TO A POINT; THENCE N 00°07'23"E, 1321.07 FEET TO A POINT ON THE NORTH LINE OF SAID SECTION 11;

THENCE S 89°46'57"E, 118.88 FEET ALONG THE NORTH LINE OF SAID SECTION 11 TO THE POINT OF BEGINNING.

CONTAINS 15.90 ACRES MORE OR LESS.

SUBJECT TO A COUNTY ROAD AND UTILITY EASEMENT ALONG THE NORTHERN PROPERTY BOUNDARY.

## Deed # 187690 Survey #186117

PARCEL 2-

PART OF THE NE 1/4 SW 1/4 OF SECTION 28, TWP. 6N., RNG. 45E., B.M., TETON COUNTY, IDAHO, BEING FURTHER DESCRIBED AS: FROM THE SOUTHWEST CORNER OF SAID SECTION 28, S 89°24'02"E, 1318.98 FEET, AND N 00°08'04"W, 1318.30 FEET TO THE POINT OF BEGINNING; THENCE N 00°08'04"W, 19.31 FEET TO A POINT; THENCE N 89°50'00"E, 4.22 FEET TO A POINT; THENCE NORTH, 135.00 FEET TO A POINT; THENCE NORTH, 45.62 FEET TO A POINT; THENCE S 89°19'33"E, 71.36 FEET TO A POINT; THENCE S 00°080'04"E, 200.00 FEET TO A POINT;

THENCE N 89°19'33"W, 76.00 FEET TO THE POINT OF BEGINNING.

### Deed # 187847 Survey # 180387

A portion of the southwest quarter of the southeast quarter of Section 23, Township 6 North, Range 45 East of the Boise Meridian, Teton County, Idaho and more particularly described as follows:

Commencing at a rebar with aluminum cap which monuments the south quarter corner of said Section 23;

Thence N06°18'46"E 460.94 feet to a rebar with aluminum cap bearing the inscription "H.L.E. PLS 4563" and the easterly right-of-way of County Road 50 West and the POINT OF BEGINNING for this description;

Thence N00°14'52"W 236.40 feet along said easterly right-of-way to a rebar with aluminum cap bearing the inscription "NELSON ENGR. PLS 11543";

Thence S89°11'32"E 466.77 feet to a rebar with aluminum cap bearing the inscription "NELSON ENGR. PLS 11543";

Thence S00°14'47"E 227.92 feet to a rebar with aluminum cap bearing the inscription "H.L.E. PLS 4563";

Thence S89°45'58"W 466.71 feet to the POINT OF BEGINNING.

Subject to: all easements, right of ways, covenants, restrictions, reservations, applicable building and zoning ordinances and use regulations of record, and payment of accruing taxes and assessments as agreed to by parties above.

### Deed #175494 Survey #175313

### LAGANA PROPERTY ADJUSTED

A parcel of land in the North 1/2 of the Northwest 1/4 of Section 3, T5N, R45E and the South 1/2 of the South 1/2 of Section 34, T6N, R45E of the Boise Meridian, Teton County, Idaho, more particularly described as follows:

Commencing at an iron pipe with aluminum cap recovered at the Northwest Corner of Section 3; Thence S89<sup>5</sup>40<sup>0</sup>5"E, 1323.24 feet along the North Line of Section 3 to a rebar with yellow plastic cap recovered at the True Point of Beginning;

Thence S00°19'44"W. 596.29 feet to a recovered rebar with yellow plastic cap:

Thence N89°48'07"W 1322.44 feet to a recovered rebar with yellow plastic cap;

Thence S00°24'27"W 60.30 feet to a recovered rebar with aluminum cap;

Thence S89°48'12"E 1322.49 feet to a recovered rebar with yellow plastic cap;

Thence S89°47'26"E 661.23 feet to a recovered rebar with yellow plastic cap;

Thence N00°22'17"E 342.36 feet to a set rebar with aluminum cap;

Thence S89°50'13"E 661.82 feet to a set rebar with aluminum cap;

Thence N00°20<sup>i</sup>49"E 310.28 feet to a rebar with aluminum cap recovered at the North 1/4 Corner of Section 3;

Thence N00°20'49"E 30.00 feet to a point on the South Boundary of the Fischer-Neff Subdivision; Thence N89°39'21"W, 1323.37 feet along the South Boundary of the Fischer-Neff Subdivision to a point;

Thence S00°19'44"W, 29.90 feet to the True Point of Beginning, said parcel contains 17.43 acres more or less subject to easements and rights of way of record.

## Deed #175494 Survey #175313

### PADILLA PROPERTY ADJUSTED

A parcel of land in the North 1/2 of the Northwest 1/4 of Section 3, T5N, R45E of the Boise Meridian, Teton County, Idaho, more particularly described as follows:

Commencing at a rebar with aluminum cap recovered at the North 1/4 Corner of Section 3, thence S00°20'49"W, 310.28 feet along the North/South Centerline of Section 3 to a rebar and aluminum cap set at the True Point of beginning;

Thence S00°20'49"W, 340.28 feet to a recovered rebar with yellow plastic cap;

Thence S89°58'58"W, 661.98 feet to a recovered rebar with yellow plastic cap;

Thence N00°22'17"E, 342.36 feet to a set rebar with aluminum cap;

Thence S89°50'13"E, 661.82 feet to the True Point of Beginning, said parcel contains 5.19 acres more or less subject to easements and rights of way of record.

### Deed # 151336 Survey #

A part of the S 1/2 Section 26, Township 5 North, Range 45 East of the Boise Meridian, Teton County, Idaho, being further described as:

From the S 1/4 Corner, thence North 2278.57 feet along the West line of the original Townsite of Driggs and thence N89°57'00''W 134.50 feet to the True Point of Beginning; thence South 88.40 feet to a point; thence N89°57'00''W 80.00 feet to a point; thence North 88.40 feet to a point; thence S89°57'00''E 80.00 feet to the True Point of Beginning.

RESERVING to the Grantors, their heirs and assigns, an easement for ingress and egress and utilities across the North 30 feet of said parcel.

TOGETHER WITH an easement for ingress and egress and utilities described as follows: Beginning at a point 49.5 feet West and 361 feet South of the Northeast corner of the Southwest quarter of Section 26, Township 5 North, Range 45 East of the Boise Meridian, Teton County, Idaho, and running thence West 85 feet; thence South 30 feet; thence East 85 feet; thence North 30 feet to the point of beginning.

## Deed #166935 Survey #166202

### PARCEL 1

PART OF THE W 1/2 SE 1/4 SECTION 5, TWP. 3N., RNG. 45E., B.M. TETON COUNTY, IDAHO, BEING FURTHER DESCRIBED AS: COMMENCING AT THE S 1/4 CORNER OF SAID SECTION 5, THENCE N 00°32'24"W, 1069.20 FEET TO A POINT; THENCE N 89°27'36"E, 325.19 FEET TO A POINT; THENCE N 00°32'24"W, 708.67 FEET TO A POINT; THENCE N 00°32'24"W, 708.67 FEET TO A POINT; THENCE N 80°44'47"W, 330.00 FEET TO A POINT; THENCE N 80°32'24"W, 798.14 FEET TO A POINT; THENCE N 89°57'53"E, 1319.28 FEET TO A POINT; THENCE S 00°29'57"E, 2636.20 FEET TO A POINT; THENCE N 89°51'30"W, 1317.45 FEET TO THE POINT OF BEGINNING.

CONTAINS 74.22 ACRES MORE OR LESS.

# Deed #166935 Survey #166202

PARCEL 2

PART OF THE W 1/2 SE 1/4 SECTION 5, TWP. 3N., RNG. 45E., B.M. TETON COUNTY, IDAHO, BEING FURTHER DESCRIBED AS: FROM THE S 1/4 CORNER OF SAID SECTION 5, THENCE N 00°32'24"W, 752.54 FEET TO THE POINT OF BEGINNING; THENCE N 30°57'48"W, 433.81 FEET TO A POINT; THENCE N 45°36'02"E, 115.00 FEET TO A POINT; THENCE N 45°36'02"E, 169.28 FEET TO A POINT; THENCE N 00°32'24"W, 527.93 FEET TO A POINT; THENCE S 80°44'47"E, 330.00 FEET TO A POINT; THENCE S 80°44'47"E, 330.00 FEET TO A POINT; THENCE S 80°42'4"E, 708.67 FEET TO A POINT; THENCE S 89°27'36"W, 325.19 FEET TO A POINT; THENCE S 80°32'24"E, 316.66 FEET TO THE POINT OF BEGINNING.

CONTAINS 6.93 ACRES MORE OR LESS.

Tax #5881

SEE TAX #6842

Deed # 137555 Survey #

A PART OF GOVERNMENT LOT 1, SECTION 30, TWP. 4N., RNG. 46E., B.M., TETON COUNTY, IDAHO, BEING FURTHER DESCRIBED AS: FROM THE SW CORNER OF SAID GOVERNMENT LOT 1, THENCE N 01°11'04"W, 722.00 FEET ALONG THE WESTERN SECTION LINE TO THE TRUE POINT OF BEGINNING; THENCE N 01°11'04"W, 234.00 FEET FURTHER ALONG THE WESTERN SECTION LINE TO A POINT; THENCE EAST, 190.38 FEET TO A POINT;

THENCE EAST, 190,50 TEET TO A FORT, THENCE S 00°50'10"W, 233.98 FEET TO A POINT; THENCE WEST, 182.13 FEET TO THE POINT OF BEGINNING.

CONTAINS 1.00 ACRE, MORE OR LESS.

# Deed #173390 Survey #173388

PARCEL D ROSALEE W. PARKS REMAINDER DESCRIPTION PART OF THE NE 1/4 SW 1/4 SECTION 11. TWP. 3N. RNG. 45E.. B.M., TETON COUNTY. IDAHO. BEING FURTHER DESCRIBED AS: FROM THE C 1/4 CORNER OF SAID SECTION 11: THENCE S 00'18'10'E. 1290.74 FEET ALONG THE SECTION LINE OF SAID SECTION 11 TO THE TRUE POINT OF BEGINNING: THENCE S 00'18'10'E. 137.90 FEET FURTHER ALONG THE SECTION LINE OF SAID SECTION 11 TO A POINT; THENCE S 89'58'02'W. 349.00 FEET TO A POINT: THENCE N 00'39'13'W. 197.91 FEET TO A POINT; THENCE N 09'39'13'W. 197.91 FEET TO THE POINT OF BEGINNING.

CONTAINS 1.51 ACRES MORE OR LESS.

SUBJECT TO A 30 FOOT WIDE COUNTY ROAD AND UTILITY EASEMENT ACROSS THE EAST SIDE.

# Deed #173390 Survey #173388

### PARCEL C ROSALIE W. PARK - NEW DESCRIPTION

PART OF THE NE 1/4 SW 1/4 SECTION 11. TWP. 3N., RNG. 45E,. B.M., TETON COUNTY, IDAHO, BEING FURTHER DESCRIBED AS; FROM THE C 1/4 CORNER OF SAID SECTION 11: THENCE S OG\*18'10"E, 1225.47 FEET ALONG THE SECTION LINE OF SAID SECTION 11 TO THE TRUE POINT OF BEGINNING;

THENCE S 00'18'10"E. 65.27' FEET ALONG THE SECTION LINE; THENCE N 89'57'00"W. 94.60 FEET TO A POINT; THENCE N 64'40'50"W. 105:80 FEET TO A POINT; THENCE N 89'57'00" W. 61.09 FEET TO A POINT; THENCE N 00'54'04" W. 86.93 FEET TO A POINT; THENCE S 88'13'45" W. 140.66 FEET TO A POINT; THENCE S 00'18'10"E. 63.21 FEET TO A POINT; THENCE N 89'58'02"E. 41.48 FEET TO A POINT; THENCE S 00'39'13"E. 130.16 FEET TO A POINT; THENCE N 89'58'02"E. 350.15 FEET TO THE TRUE POINT OF BEGINNING.

CONTAINS 1.00 ACRES MORE OR LESS.

SUBJECT TO A 30 FOOT WIDE COUNTY ROAD AND UTILITY EASEMENT RUNNING ALONG THE EAST PROPERTY BOUNDARY.

### Deed # 187639 Survey # 187638

A parcel of land being part of the NW1/4SW1/4 and part of the SW1/4SW1/4 Section 12, T6N, R45E, Boise Meridian, Teton County, Idaho, more particularly described as follows;

COMMENCING at the ¼ corner common to Section 11, T6N, R45E and said Section 12 which is marked by a rebar encased in a PVC sleeve with a 2" diameter aluminum cap inscribed "AWE ENG 2860" and other appropriate details;

**THENCE** along the north line of the SW1/4 of said Section 12, S 88°27'07"E, 430.56 feet to the **POINT OF BEGINNING** which is marked by a 5/8" diameter rebar with a 2 ½" diameter aluminum cap inscribed "IDPLS 7481";

THENCE continuing S 88°27'07"E, 894.79 feet to the northeast corner of the NW1/4SW1/4 of said Section 12 marked by a ½" diameter rebar with 1" diameter yellow plastic cap inscribed "FPA LS 4561";

THENCE along the east line of the NW1/4SW1/4 of said Section 12, S 00°19'13"W, 1313.49 feet to the southeast corner of said NW1/4SW1/4 which is marked by a rebar encased in a PVC sleeve with a 2" diameter aluminum cap inscribed "AWE ENG 2860" and other appropriate details;

**THENCE** continuing S 00°19'13"W, 37.86 feet to a point which lies approximately in the center of an existing gravel road marked by a 5/8" diameter rebar with a 2 ½" diameter aluminum cap inscribed "IDPLS 7481";

THENCE along the approximate centerline of an existing gravel road S 43°03'36"W, 216.98 feet to a 5/8" diameter rebar with a 2  $\frac{1}{2}$ " diameter aluminum cap inscribed "IDPLS 7481";

THENCE N 83°36'07"W, 747.09 feet to a 5/8" diameter rebar with a 2 ½" diameter aluminum cap inscribed "IDPLS 7481";

THENCE N 00°08'41"E, 1450.78 feet to the POINT OF BEGINNING.

### Deed # 187640 Survey # 187638

A parcel of land being part of the NW1/4SW1/4 and part of the SW1/4SW1/4 Section 12, T6N, R45E, Boise Meridian, Teton County, Idaho, more particularly described as follows;

**BEGINNING** at the ¼ corner common to Section 11, T6N, R45E and said Section 12 where is found a rebar encased in a PVC sleeve with a 2" diameter aluminum cap inscribed "AWE ENG 2860" and other appropriate details;

THENCE along the north line of the SW1/4 of said Section 12, S 88°27'07"E, 430.56 feet to a 5/8" diameter rebar with a 2 ½" diameter aluminum cap inscribed "IDPLS 7481";

THENCE S 00°08'41"W, 1450.78 feet to a 5/8" diameter rebar with a 2 <sup>1</sup>/<sub>2</sub>" diameter aluminum cap inscribed "IDPLS 7481";

**THENCE** S 83°36'07"E, 747.09 feet to the approximate center of an existing gravel road marked by a 5/8" diameter rebar with a 2  $\frac{1}{2}$ " diameter aluminum cap inscribed "IDPLS 7481";

THENCE along the approximate centerline of said road S 51°36'52"W, 189.02 feet to a 5/8" diameter rebar with a 2 ½" diameter aluminum cap inscribed "IDPLS 7481";

THENCE continuing along the approximate centerline of said road S 33°06'31"W, 500.10 feet to a 5/8" diameter rebar with a 2 ½" diameter aluminum cap inscribed "IDPLS 7481";

**THENCE** continuing along the approximate centerline of said road S 50°30'55"W, 217.43 feet to a 5/8" diameter rebar with a 2 ½" diameter aluminum cap inscribed "IDPLS 7481";

THENCE continuing along the approximate centerline of said road S 44°03'21"W, 386.63 feet to a 5/8" diameter rebar with a 2 ½" diameter aluminum cap inscribed "IDPLS 7481";

THENCE continuing along the approximate centerline of said road S 59°55'52"W, 272.26 feet to an intersection with the south line of said Section 12 marked by a 5/8" diameter rebar with a 2 ½" diameter aluminum cap inscribed "IDPLS 7481";

THENCE along the south line of said Section 12, N 88°39'17"W, 82.24 feet to the southwest corner of said Section 12 marked by a rebar encased in a PVC sleeve with a 2" diameter aluminum cap inscribed "AWE ENG 2860" and other appropriate details:

being the NW1/4SW1/4 and Part of the SW1/4SW1/4 Section 12, T6N, R45E, B.M., Teton County, Idaho"

## Deed # 187662 Survey # 187664

THE NORTH HALF EAST HALF EAST HALF NORTHWEST QUARTER SOUTHWEST QUARTER (N ½ E ½ E ½ NW 1/4 SW 1/4) OF SECTION 24, TOWNSHIP 4 NORTH, RANGE 45 EAST, BOISE MERIDIAN, TETON COUNTY, IDAHO.

CONTAINS 5.01 ACRES MORE OR LESS.

SUBJECT TO A 30 FOOT COUNTY ROAD AND UTILITY EASEMENT ALONG THE NORTHERN PROPERTY BOUNDARY.

SUBJECT TO A 30 FOOT ROAD AND UTILITY EASEMENT ALONG THE WESTERN PROPERTY BOUNDARY.

### Deed # 187663 Survey # 187664

THE SOUTH HALF EAST HALF EAST HALF NORTHWEST QUARTER SOUTHWEST QUARTER (S ½ E ½ E ½ NW 1/4 SW 1/4) OF SECTION 24, TOWNSHIP 4 NORTH, RANGE 45 EAST, BOISE MERIDIAN, TETON COUNTY, IDAHO.

CONTAINS 5.01 ACRES MORE OR LESS.

TOGETHER WITH A 30 FOOT ROAD AND UTILITY EASEMENT ALONG THE WESTERN PROPERTY BOUNDARY OF THE FOLLOWING DESCRIBED PROPERTY:

THE NORTH HALF EAST HALF EAST HALF NORTHWEST QUARTER SOUTHWEST QUARTER (N ½ E ½ E ½ NW 1/4 SW 1/4) OF SECTION 24, TOWNSHIP 4 NORTH, RANGE 45 EAST, BOISE MERIDIAN, TETON COUNTY, IDAHO.

### Deed # 181682 Survey # 181681

Replaces 5776

PART OF THE SOUTH HALF NORTHEAST QUARTER NORTHEAST QUARTER OF SECTION 25, TOWNSHIP 4 NORTH, RANGE 45 EAST, BOISE MERIDIAN, TETON COUNTY, IDAHO BEING FURTHER DESCRIBED AS: FROM THE NORTHEAST CORNER OF SAID SECTION 25, S 01°18'10"E, 672.08 FEET AND N 89°48'40"W, 383.20 FEET TO THE POINT OF BEGINNING; THENCE S 01°18'23"E, 671.77 FEET TO A POINT; THENCE N 89°41'12"W, 324.24 FEET TO A POINT; THENCE N 01°18'23"W, 671.07 FEET TO A POINT; THENCE S 89°48'40"E, 324.22 FEET TO THE POINT OF BEGINNING.

CONTAINS 5.00 ACRES MORE OR LESS.

SUBJECT TO A 30 FOOT COUNTY ROAD AND UTILITY EASEMENT ALONG THE SOUTHERN PROPERTY BOUNDARY, AND TOGETHER WITH AND SUBJECT TO A 30 FOOT ROAD AND UTILITY EASEMENT ALONG THE SOUTH HALF OF THE WESTERN PROPERTY BOUNDARY OF THE ABOVE DESCRIBED PARCEL, AS DESCRIBED IN INSTRUMENT #177123.



### Deed # 181683 Survey # 181681

# Replaces 5776

PART OF THE SOUTH HALF NORTHEAST QUARTER NORTHEAST QUARTER OF SECTION 25, TOWNSHIP 4 NORTH, RANGE 45 EAST, BOISE MERIDIAN, TETON COUNTY, IDAHO BEING FURTHER DESCRIBED AS: FROM THE NORTHEAST CORNER OF SAID SECTION 25, S 01°18'10"E, 672.08 FEET AND N 89°48'40"W, 383 20 FEET TO THE POINT OF BEGINNING; THENCE S 89°48'40"E, 383.20 FEET TO A POINT; THENCE S 01°18'23"E, 672.60 FEET TO A POINT; THENCE N 89°41'12"W, 383.22 FEET TO A POINT; THENCE N 01°18'23"W, 671.77 FEET TO THE POINT OF BEGINNING.

CONTAINS 5.91 ACRES MORE OR LESS.

SUBJECT TO A 30 FOOT COUNTY ROAD AND UTILITY EASEMENT ALONG THE SOUTHERN PROPERTY BOUNDARY OF THE ABOVE DESCRIBED PARCEL.

SUBJECT TO A 30 FOOT COUNTY ROAD AND UTILITY EASEMENT ALONG THE EASTERN PROPERTY BOUNDARY OF THE ABOVE DESCRIBED PARCEL.

### Deed # Survey # 156871

### PROPERTY DESCRIPTION - PARCEL I

PART OF THE NE 1/4 SE 1/4 SE 1/4 SE 1/4 SECTION 36, TWP. 5N., RNG. 45E., B.M., TETON COUNTY, IDAHO, BEING MORE PARTICULARLY DESCRIBED AS: COMMENCING AT THE SE CORNER OF SAID SECTION 36: THENCE N 00'09'19'W, 49B.27 FEET TO THE POINT OF BEGINNING: THENCE S 89'51'59'W, 329.86 FEET TO A POINT: THENCE N 00'08'22'W, 166.05 FEET TO A POINT: THENCE N 89'51'59'E. 329.81 FEET TO A POINT: THENCE S 00'09'18'E, 166.05 FEET TO THE POINT OF BEGINNING.

SUBJECT TO A 30 FOOT ROAD AND UTILITY EASEMENT ALONG THE EASTERN PROPERTY LINE AND A 30 FOOT ACCESS EASEMENT ALONG THE NORTHERN PROPERTY LINE.

### Deed # 189158 Survey # 156871

A part of the NE1/4SE1/4SE1/4SE1/4 Section 36, Township 5 North, Range 45 East Boise Meridian, Teton County, Idaho, being more particularly described as: Commencing at the SE corner of said Section 36; thence N00°09'18"W, 332.16 feet to the point of beginning: thence S89°53'41"W 329.90 feet to a point; thence N00°08'22"W 165.95 feet to a point; thence N89°51'59"E 329.86 feet to a point; thence S00°09'18"E 166.11 feet to the point of beginning.

### Deed # 189078 Survey # 186280

PART OF THE E 1/2 NW 1/4 NW 1/4 OF SECTION 25, TWP. 6N., RNG. 45E., B.M., TETON COUNTY, IDAHO, BEING FURTHER DESCRIBED AS: FROM THE NW CORNER OF SAID SECTION 25, S 89"25'16"E, 912.20 FEET TO THE POINT OF BEGINNING; THENCE S 06"05'00"E, 53.69 FEET TO A POINT; THENCE 175.74 FEET A LONG A 761.86 FOOT RADIUS CURVE TO THE RIGHT WITH A CENTRAL ANGLE OF 13\*13'00" AND A CHORD BEARING OF S 00"31'30"W. TO A POINT: THENCE S 07\*08'00"W, 167.06 FEET TO A POINT; THENCE 98.19 FEET ALONG A 865.53 FOOT RADIUS CURVE TO THE RIGHT WITH A CENTRAL ANGLE OF 6"30'00" AND A CHORD BEARING OF S 10\*45'00"W TO A POINT; THENCE S 14 • 17'32"W, 122.50 FEET TO A POINT; THENCE 65.40 FEET ALONG A 156:24 FOOT RADIUS CURVE TO THE LEFT WITH A CENTRAL ANGLE OF 23\*59'00" AND A CHORD BEARING OF S 00"48'30"W, TO A POINT; THENCE S 11°11'00"E, 11.04 FEET TO A POINT; THENCE N 89\*25'16"W, 189.75 FEET TO A POINT; THENCE N 00°18'42"E, 686.00 FEET TO A POINT; THENCE S 89°25'16"E, 250.00 FEET TO THE POINT OF BEGINNING.

CONTAINS 3.67 ACRES MORE OR LESS.

SUBJECT TO A 30 FOOT COUNTY ROAD AND UTILITY EASEMENT ALONG THE NORTHERN BOUNDARY.

### Deed # Survey # 186280

PART OF THE E 1/2 NW 1/4 NW 1/4 OF SECTION 25, TWP. 6N., RNG. 45E., B.M., TETON COUNTY, IDAHO, BEING FURTHER DESCRIBED AS: FROM THE NW CORNER OF SAID SECTION 25, S 89\*25'16"E, 912.20 FEET TO THE POINT OF BEGINNING; THENCE S 89°25'16"E, 109.20 FEET TO A POINT; THENCE S 00°20'56"W, 360.00 FEET TO A POINT; THENCE S 89°25'16"E, 303.00 FEET TO A POINT; THENCE S 00°20'56"W. 962.59 FEET TO A POINT: THENCE N 89°26'24"W, 661.34 FEET TO A POINT: THENCE N 00°18'42"E, 636.81 FEET TO A POINT; THENCE \$ 89°25'16"E, 189.75 FEET TO A POINT; THENCE N 11°11'00"W, 11.04 FEET TO A POINT; THENCE 65.40 FEET ALONG A 156.24 FOOT RADIUS CURVE TO THE RIGHT WITH A CENTRAL ANGLE OF 23°59'00" AND A CHORD BEARING OF N 00°48'30"E, TO A POINT; THENCE N 14 °17'32"E, 122.50 FEET TO A POINT; THENCE 98.19 FEET ALONG A 865.53 FOOT RADIUS CURVE TO THE LEFT WITH A CENTRAL ANGLE OF 6°30'00" AND A CHORD BEARING OF N 10°45'00"E, TO A POINT. THENCE N 07°08'00"E. 167.06 FEET TO A POINT: THENCE 175.74 FEET ALONG A 761.86 FOOT RADIUS CURVE TO THE LEFT WITH A CENTRAL ANGLE OF 13\*13'00" AND A CHORD BEARING OF N 00°31'30"E, TO A POINT: THENCE N 06°05'00"W. 53.69 FEET TO THE POINT OF BEGINNING:

CONTAINS 13.92 ACRES MORE OR LESS.

SUBJECT TO A 30 FOOT COUNTY ROAD AND UTILITY EASEMENT ALONG THE NORTHERN BOUNDARY.

### Deed # 187633 Survey # 187582

A portion of the east half of the southeast quarter of Section 34, Township 5 North, Range 45 East of the Boise Meridian, Teton County, Idaho described as follows:

Commencing at the southeast corner of said Section 34;

thence N00'03'08"E 767.42 feet along the east line of the southeast quarter of said Section 34 to the northerly right—of—way of County Road 75 South and the beginning of a non-tangent curve concave to the north having a radius of 720.00 feet and a chord bearing of S81'44'21"W and to which beginning a radial line bears N15'04'08"W and the POINT OF BEGINNING for this description;

thence westerly 171.11 feet along said curve and the right—of—way of said County Road 75 South through a central angle of 13\*36'59";

thence continuing along said right-of-way S88\*32'51"W 200,00 feet to the beginning of a curve concave to the north having a radius of 470,00 feet;

thence westerly 40.76 feet along said curve and the right—of—way of said County Road 75 South through a central angle of 04\*58\*10";

thence continuing along said right-of-way N86'28'59"W 282.81 feet;

thence N05'21'45"W 167.27 to the beginning of a curve concave to the east having a radius of 300.00 feet;

thence northerly 125.21 feet along said curve through a central angle of 23.54'51" to the beginning of a curve concave to the west having a radius of 300.00 feet;

thence northerly 222.81 feet along said curve through a central angle of 42'33'14" to the beginning of a curve concave to the east having a radius of 300.00 feet;

thence northerly 265.43 feet along said curve through a central angle of 50°41'39" to the beginning of a curve concave to the northwest having a radius of 300.00 feet;

thence northeasterly 139.86 feet along sold curve through a central angle of 26'42'41":

thence N00'01'10"W 312.92 feet;

thence S89°45′45E 666.81 feet to the east line of the southeast quarter of said Section 34;

thence S00°03'08"W 1,197.79 feet along the east line of the southeast quarter of said Section 34 to the POINT OF BEGINNING.

This description contains 19.36 acres more or less.

The basis of bearing for this description is N00°03'08"E for the east line of the southeast quarter of said Section 34 as surveyed by A.W. Engineering and shown on the Record of Survey for Allen Zohner, instrument # 149026, Teton County Clerk's Office, Teton County, Idaho.

# TAX# 5895

# DEED #189044 SURVEY #189042 REPLACE

Beginning at the Norhtwest Corner of Section 5, Township 5 North, Range 45 East of the Boise Meridian; running thence S.89°52'58"E. along the Section line 2632.144 feet to the North ¼ corner of said Section 5; thence S.89°52'10"E. along the North line of said Section 1303.269 feet; thence S.00°40'02"E. 665.02 feet; thence N.89°41'13"W. 2323.17 feet; thence N.00°18'47"E. 106.48 feet; thence N.25°14'56"E. 225.10 feet; thence N.55°39'07"W. 260.74 feet; thence N.68°30'50"W. 16.04 feet more or less to the centerline of South Leigh Creek; thence along the centerline of said creek the following four (4) courses; S.64°45'57"W. 59.30 feet; thence N.33°25'29"W. 87.51 feet; thence N.75°36'32"W. 42.26 feet; thence S.22°32'58"W. 40.00 feet; thence leaving said creek S.14°13'35"E. 319.49 feet; thence S.14°27'53"E. 113.36 feet; thence N.77°22'07"E. 87.46 feet; thence S.00°18'47"W. 83.50 feet; thence N.89°41'13"W. 1521.81 feet to the West line of said Section 5; thence N.09°09'21"E. along said West line 651.78 feet to the POINT OF BEGINNING.

TOGETHER WITH & SUBJECT TO: a readway access easement 30' feet in width, the East line and South line of which are described as follows:

Commencing at the Northwest corner of Section 5, Township 5 North, Range 45 East of the Bolse Meridian; running thence S.89°52'58"E. along the Section line 2632.144 feet to the North ¼ corner of said Section 5; thence S.89°52'10"E. along the North line of said Section 1303.269 feet to the TRUE POINT OF BEGINNING; running thence S.80°40'02"E. 665.02 feet; thence N.89°41'13"W. 2423.17 feet to the end of said easement.

SUBJECT TO: existing easements of record

# TAX# 5896

# DEED #189043 SURVEY #189042 REPLACE

Commencing at the Northwest corner of Section 5, Township 5 North, Range 45 East of the Boise Meridian; running thence S.89°52'58"E. along the Section line 2632.144 feet to the North ½ corner of said Section 5; thence S.89°52'10"E. along the North line of said Section 1303.269 feet; thence S.90°40'02"E. 665.02 feet; thence N.89°41'13"W. 2323.17 feet to the TRUE POINT OF BEGINNING; running thence N.00°18'47"E. 166.48 feet; thence N.25°14'56"E. 225.10 feet; thence N. 55°39'07W. 260.74 feet thence N.68°30'50"W. 16.94 feet more or less to the centerline of South Leigh Creek; thence along the centerline of said creek the following four (4) courses; S.64°45'57"W. 59.30 feet, thence N.33°25'29"W 87.51 feet; thence N.75°36'32"W. 42.26 feet; thence S.22°32'58"W. 40 feet; thence leaving said creek S.14°13'35"E. 319.49 feet; thence S.14°27'53"E. 113.36 feet; thence N.77°22'07"E. 87.46 feet; thence S.00°18'47"W. 83.50 feet; thence S.89°41'13"E. 100.00 feet to the TRUE POINT OF BEGINNING.

TOGETHER WITH & SUBJECT TO: a readway access essement 30' feet in width, the East line and South line of which are described as follows:

Commencing at the Northwest corner of Section 5, Township 5 North, Range 45 East of the Boise Meridian; running thence S.89°52'58"E. along the Section line 2632.144 feet to the North ¼ corner of said Section 5; thence S.89°52'10"E. along the North line of said Section 1303.269 feet to the TRUE POINT OF BEGINNING; running thence S.90°40'02"E. 665.02 feet; thence N.89°41'13"W. 2423.17 feet to the end of said easement.

SUBJECT TO: existing easements of record.

VE AND TO DOID 4- ----

### Deed # 189109 Survey # 189108

### PARCEL TWO

A PARCEL OF LAND LOCATED IN A PORTION OF THE NORTHEAST QUARTER OF SECTION 30, AND A PORTION OF THE SOUTHEAST QUARTER OF THE SOUTHEAST QUARTER OF SECTION 19, TOWNSHIP 5 NORTH, RANGE 46 EAST OF THE BOISE MERIDIAN, TETON COUNTY, IDAHO AND MORE PARTICULARLY DESCRIBED AS FOLLOWS:

BEGINNING AT THE NORTHEAST CORNER OF SAID SECTION 30, SAID CORNER IS MONUMENTED WITH A 5/8 INCH IRON ROD WITH A 2 INCH ALUMINUM CAP;

THENCE NO0"02'52"E 700.03 FEET;

THENCE \$52\*40'57"W 890.10 FEET TO THE POINT OF BEGINNING FOR THIS DESCRIPTION;

THENCE CONTINUING S52°40'57"W 264.05 FEET TO A REBAR WITH ALUMINUM CAP INSCRIBED "AW ENG 2860";

THENCE N89°58'32"W 419.96 FEET TO A REBAR WITH ALUMINUM CAP INSCRIBED 'AW ENG 2860";

THENCE S00°17'57"W 134.07 FEET TO A REBAR WITH ALUMINUM CAP INSCRIBED "AW ENG 2860";

THENCE \$83°32'14"E 265.73 FEET TO A REBAR WITH ALUMINUM CAP INSCRIBED "AW ENG 2860";

THENCE \$34°14'52"W 435.88 FEET TO A REBAR WITH ALUMINUM CAP INSCRIBED "AW ENG 2860";

THENCE \$57°04'44 W 290.06 FEET;

THENCE \$34°26'11"E 317.41 FEET;

THENCE N64"44'32"E 352.01 FEET;

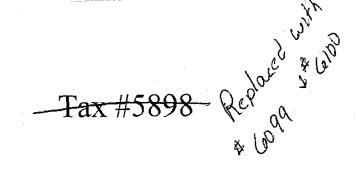
THENCE N90°00'00'E 885.63 FEET;

THENCE N00°00'00"E 953.40 FEET TO THE POINT OF BEGINNING.

THIS DESCRIPTION CONTAINS 20.00 ACRES MORE OR LESS.

THE BASIS OF BEARING FOR THIS DESCRIPTION IS S00°13'09"W FOR THE EAST LINE OF THE NORTHEAST QUARTER OF SAID SECTION 30

-



### Deed # 189110 Survey # 189108

A PARCEL OF LAND LOCATED IN A PORTION OF THE SOUTHEAST QUARTER OF THE NORTHWEST QUARTER AND A PORTION OF THE NORTHEAST QUARTER OF SECTION 30, AND A PORTION OF THE SOUTHEAST QUARTER OF THE SOUTHEAST QUARTER OF SECTION 19, TOWNSHIP 5 NORTH, RANGE 46 EAST OF THE BOISE MERIDIAN, TETON COUNTY, IDAHO AND MORE PARTICULARLY DESCRIBED AS FOLLOWS:

BEGINNING AT THE NORTHEAST CORNER OF SAID SECTION 30, SAID CORNER IS MONUMENTED WITH A 5/8 INCH IRON ROD WITH A 2 INCH ALUMINUM CAP;

THENCE S00°13'09\*W 2,650.72 FEET ALONG THE EAST LINE OF THE NORTHEAST QUARTER OF SAID SECTION 30 TO THE EAST 1/2 CORNER OF SAID SECTION 30, SAID CORNER IS MONUMENTED WITH A 5/8 INCH IRON ROD WITH A 2 INCH ALUMINUM CAP;

THENCE N89°37'49"W 2,668.01 FEET ALONG THE SOUTH LINE OF THE NORTHEAST QUARTER OF SAID SECTION 30 TO A REBAR AND ALUMINUM CAP INSCRIBED "AW ENG 2860";

THENCE N89°38'49"W 1,339.45 FEET ALONG THE SOUTH LINE OF THE NORTHEAST QUARTER OF SAID SECTION 30 TO A REBAR AND ALUMINUM CAP INSCRIBED "AW ENG 2860";

THENCE N00°21'22"E 1,321.73 FEET;

THENCE S89°27'12"E 1,332.98 FEET TO A REBAR AND ALUMINUM CAP INSCRIBED "AW ENG 2860";

THENCE N01\*12'16"E 259.29 FEET TO A REBAR AND ALUMINUM CAP INSCRIBED "AW ENG 2860";

THENCE N57"04'44"E 691.13 FEET;

THENCE S34°26'11"E 317.41 FEET;

THENCE N64°44'32"E 352.01 FEET;

THENCE N90°00'00"E 885.63 FEET;

THENCE N00°00'00"E 953.40 FEET

THENCE N52°40'57"E 890.10 FEET TO THE EAST LINE OF THE SOUTHEAST QUARTER OF SAID SECTION 19;

THENCE S00°02'52"W 700.03 FEET TO THE POINT OF BEGINNING.

THIS DESCRIPTION CONTAINS 171.98 ACRES MORE OR LESS.

THE BASIS OF BEARING FOR THIS DESCRIPTION IS S00°13'09"W FOR THE EAST LINE OF THE NORTHEAST QUARTER OF SAID SECTION 30

# Deed # 160847 Survey # 160845

A portion of the Southwest quarter Northeast quarter, and the Northwest quarter Southeast quarter of Section 16, Township 7 North, Range 45 East, Boise Meridian, Teton County, Idaho, being further described as:

From the West quarter corner of said Section 16, S 00°16'14" E, 1498.55 feet along the Western section line of said Section 16; N 89°49'58" E, 2642.81 feet and N 89°49'58" E, 30.00 feet to the point of beginning;

Thence N 00°12'13" E, 441.15 feet to a point;

Thence N 89°50'02" E, 248.10 feet to a point;

Thence S 00°07'30" W, 441.15 feet to a point;

Thence S 89°49'58" W, 245.57 feet to the point of beginning.

Contains 2.49 acres more or less.

Subject to a 60 foot road and utility easement for County Road 250 West.

### **TAX #5900**

### DEED #190873 SURVEY #190871

### LEGAL DESCRIPTION PARCEL 1

PART OF THE SOUTH HALF OF THE NORTH HALF (S 1/2 N 1/2) OF LOT 4, SECTION 19, TOWNSHIP 4 NORTH, RANGE 46 EAST OF THE BOISE MERIDIAN, TETON COUNTY, IDAHO DESCRIBED AS FOLLOWS:

BEGINNING AT A POINT THAT IS S.00'07'25"W. 1682,73 FEET ALONG THE SECTION LINE FROM THE WEST QUARTER CORNER OF SAID SECTION 19 AND RUNNING THENCE \$.89'46'02"E. 660.15 FEET; THENCE S.00'03'46"W. 300.60 FEET TO THE SOUTH LINE OF THE PROPERTY AS ESTABLISHED IN RECORD OF SURVEY, INSTRUMENT NO. 180068 FILED IN THE TETON COUNTY COURTHOUSE; THENCE N.89'44'32"W. 660.41 FEET ALONG SAID SOUTH LINE TO THE TO THE WEST LINE OF SAID SECTION 19; THENCE N.00'07'25"E. 300.34 FEET TO THE POINT OF BEGINNING.

PARCEL CONTAINS 4.55 ACRES

## TAX #5901

## DEED #190872 SURVEY #190871

### LEGAL DESCRIPTION PARCEL 2

PART OF THE SOUTH HALF OF THE NORTH HALF (S 1/2 N 1/2) OF LOT 4, SECTION 19, TOWNSHIP 4 NORTH, RANGE 46 EAST OF THE BOISE MERIDIAN, TETON COUNTY, IDAHO DESCRIBED AS FOLLOWS:

BEGINNING AT A POINT. THAT IS S.00'07'25"W. 1652.55 FEET ALONG THE SECTION LINE FROM THE WEST <sup>1</sup>/<sub>4</sub> CORNER OF SAID SECTION 19 AND RUNNING THENCE S.89'46'02"E. 1320.14 FEET, TO THE EAST LINE OF THE PROPERTY AS ESTABLISHED BY RECORD OF SURVEY, INSTRUMENT NO. 180168 FILED IN THE TETON COUNTY COURTHOUSE; THENCE ALONG SAID PROPERTY THE FOLLOWING TWO COURSES: (1) S.00'00'19"W. 331.09 FEET; THENCE (2) N.89'44'32"W. 660.41 FEET; THENCE N.00'03'46"E. 300.60 FEET, THENCE N.89'46'02"W 660.15 FEET, THENCE N00'15'12"E 30.18 TO THE POINT OF BEGINNING.

PARCEL CONTAINS 5.47 ACRES.

# Deed #173389 Survey #173388

### PARCEL B ORDUNO NEW DESCRIPTION

PART OF THE NE 1/4 SW 1/4 SECTION 11, TWP. 3N., RNG. 45E., B.M., TETON COUNTY, IDAHO, BEING FURTHER DESCRIBED AS: FROM THE G 1/4 CORNER OF SAID SECTION 11: THENCE S 00'18'10'E, 981.00 FEET ALONG THE SECTION LINE OF SAID SECTION 11 TO THE TRUE POINT OF REGINNING: THENCE S 00'18'10'E, 244.4T FEET FURTHER ALONG THE SECTION LINE OF SAID SECTION 11 TO A POINT: THENCE N 89'57'00'W, 94.60 FEET TO A POINT: THENCE N 89'57'00'W, 94.60 FEET TO A POINT: THENCE N 89'57'00'W, 96.63 FEET TO A POINT: THENCE N 89'57'00'W, 96.63 FEET TO A POINT: THENCE WEST. 140.62 FEET TO A POINT: THENCE WEST. 140.62 FEET TO A POINT: THENCE S 89'57'55'E, 199:00 FEET TO A POINT: THENCE S 58'50'56'E, 108:35 FEET TO A POINT: THENCE S 89'57'55'E, 190:00 FEET TO A POINT: THENCE S 89'57'55'E, 100:00 FEET TO A POINT: THENCE S 89'57'55'E, 100:00 FEET TO A POINT: THENCE S 89'57'55'E, 100:00 FEET TO A POINT:

CONTAINS 2.12 ACRES MORE OR LESS

SUBJECT TO A 30 FOOT WIDE ROAD AND UTILITY EASEMENT RUNNING ALONG THE NORTH PROPERTY BOUNDARY. ALSO SUBJECT TO A 30 FOOT WIDE COUNTY ROAD AND UTILITY EASEMENT RUNNING ALONG THE EAST PROPERTY BOUNDARY.

# Survey #173388-180287 & 186507

# Deed #167464

All of the THE KEARSLEY FAMILY LLC that lies south of the center line of Trail Creek in NE 1/4 SW 1/4 of Section 11, Twp. 3 N, Rng 45 E, B.M. Teton County, Idaho, being further described as: From the NE corner of the SW 1/4 of said Section 11, thence S 0°18'10" E, 495.0 feet and thence N 89°53'04" W, 170.00 feet to a point in Trail Creek, the true point of beginning:

The solution of the solution o		
Thence	N 89°53'04" W,	193.00 feet to a point on south property line;
Thence	N 48°40'30" W	475.00 feet alon g the property line to a point;
Thence	S 77°00'00" Ė,	105.00 feet to a point on center line of Trail Creek;
Thence	S 28°00'00" E,	141.10 feet to the south property line;
Thence	S 48°40'30" E,	96.12 feet to a point on center Trail Creek;
Thence	N 85°00'00" E,	110.00 feet along Trail Creek;
Thence	S 80°00'00" E,	76.00 feet along Trail Creek;
Thence -	S 54°40'45" E;	138.78 feet along Trail Creek center line;
Thence	S 31°25'41" E,	21.71 feet to the point of the point of beginning.
	Contains 0 (0	

Contains 0.60 acres more or less.

#### LANE WOOLSTENHULME -NEW PARCEL-

PART OF THE NE 1/4 SW 1/4 SECTION 11. TWP. 3N. RNG. 45E., B.M. TETON COUNTY. IDAHO, BEING FURTHER DESCRIBED AS: FROM THE C 1/4 CORNER OF SAID SECTION 11; THENCE S 00°18'10'E. 768.71 FEET ALONG THE SECTION LINE TO THE TRUE POINT OF BEGINNING; THENCE S 00°18'10'E. 212.49 FEET FURTHER ALONG THE SECTION LINE OF SAID SECTION 11 TO A POINT; THENCE N 58'50'56'W, 100.00 FEET TO A POINT; THENCE N 58'50'56'W, 100.00 FEET TO A POINT; THENCE N 58'50'56'W, 100.00 FEET TO A POINT; THENCE N 58'50'56'W, 140.00 FEET TO A POINT; THENCE N 58'50'56'W, 308.35 FEET TO A POINT; THENCE S 39'57'55'W, 140.00 FEET TO A POINT; THENCE S 39'57'25'W, 589.81 FEET TO A POINT; THENCE S 31'25'42'E, 232.91 FEET TO A POINT; THENCE S 31'25'42'E, 232.91 FEET TO A POINT; THENCE S 31'25'42'E, 322.91 FEET TO A POINT; THENCE S 89'40'55'E. 50.00 FEET TO THE POINT OF BEGINNING. CONTAINS 3.00 ACRES MORE OR LESS SUBJECT TO A 30 FOOT ROAD AND UTILITY EASEMENT ALONG THE SOUTHERN PROPERTY BOUNDARY. ALSO SUBJECT TO A COUNTY ROAD AND UTILITY EASEMENT RUNNING ALONG THE EASTERN PROPERTY BOUNDARY, BEING 30 FEET WIDE.

#### PARCEL "B"

LANE INC PROPERTY to LANE WOOLSTENHULME House Site -TRACT 2

PART OF THE NE 1/4 SW 1/4. SECTION 11. TWP. 3 NORTH. RNG. 45 EAST. B.M. TETON COUNTY. IDAHO. BEING FURTHER DESCRIBED AS: FROM THE WEST 1/4 CORNER OF SECTION 11 TWP. 3 NORTH. RNG 45 E. B.M.. TETON COUNTY. IDAHO. S 89°53'04' E. 2086.78 FEET:-THENCE SOUTH. 328.57 FEET TO THE POINT OF BEGINNING:

THENCE S 41°20'00" E. 286.92 FEET. TO AN IRON PIN: THENCE S 00°16'14 E. 71.0 FEET. TO AN IRON PIN: THENCE N 41°38'11" W. 276.25 FEET. TO AN IRON PIN: THENCE N 4°29'38" W. 80.22 FEET. THE POINT OF BEGINNING. CONTAINS 0.30 ACRES. TO BE ADDED TO LANE W. HOUSE DEED.

# Survey #186507

LAME MOOLSTENNKILME INC -TRACT I

PART OF THE NE 1/4 SW 1/4, SECTION 11, TWP. 3 NORTH, BNB. 45 EAST, B.M., TETON COUNTY, IDAHO, BEINE FURTHER DESCRIBED AS: FROM THE WEST 1/4 CORNER OF SECTION 11 TWP. 3 NORTH, BNB 45 E. B.M., TETON COUNTY, IDAHO; S B9\*53\*04\* E. 974 TR FEET, and SOUTH, LET. RO Fmet, TO THE POINT OF RESIDNING, A 5/28\* IRON PIN: THENCE N B0\* 18\*00\* E. B79.64 FEET, MORE OR LEES, TO AN IRON PIN: THENCE S 00\*37\*52\* E, 727.08\* FEET, TO AN IRON PIN; THENCE S 00\*37\*52\* E, 727.08\* FEET, TO AN IRON PIN; THENCE S 88\*21\*34\* W, 418.49 FEET, TO AN IRON PIN; THENCE S 88\*21\*34\* W, 418.49 FEET, TO AN IRON PIN; THENCE S 88\*21\*34\* W, 418.49 FEET, TO AN IRON PIN; THENCE S 88\*21\*34\* W, 436.83 FEET, TO AN IRON PIN; THENCE S 88\*20\*20\* W, 436.83 FEET, TO AN IRON PIN; THENCE N 00\*20\*35\* W; 729:30\*FEET, MORE OF LESS. TO THE POINT OF BEGINNING. CONTAINS 14.71 ACRES, MORE OF LESS.

### Survey #186507

LANE WOOLSTENHULME INC -TRACT 2

PART OF THE NE 1/4 SW 1/4. SECTION 11. TWP. 3 NORTH. RNG. 45 EAST. B.M., TETON COUNTY. IDAHO. BEING FURTHER DESCRIBED AS: FROM THE WEST 1/4 CORNER OF SECTION 11 TWP. 3 NORTH. RNG 45 E. B.M., TETON COUNTY. IDAHO: S B0\*53'04' E. 1855.90 FEET. AND SOUTH. 174.43 FEET. TO THE POINT OF BEGINNING. A 5/8" IRON PIN: WHICH POINT LIES N B0\*53'04"W. 780.00 FEET FROM THE CENTER 1/4 COMMER AND THENCE SOUTH. 174.43".

 THENCE EAST:
 63.87
 FEET. TO AN IRON PIN:

 THENCE
 SOUTH.
 6.06
 FEET. TO AN IRON PIN:

 THENCE
 SOUTH.
 6.06
 FEET. TO AN IRON PIN:

 THENCE
 S.2100'E.
 105.00
 FEET. TO AN IRON PIN:

 THENCE
 S.2100'E.
 141.11
 FEET. TO AN IRON PIN:

 THENCE
 S.21'00'E.
 141.11
 FEET. TO AN IRON PIN:

 THENCE
 S.04'29'38'E.
 B0.22'FEET. TO AN IRON PIN:

 THENCE
 S.00'16'14'E.
 276.25 FEET. TO AN IRON PIN:

 THENCE
 S.00'16'14'E.
 310.91 FEET. TO AN IRON PIN:

 THENCE
 S.00'16'14'E.
 310.91 FEET. TO AN IRON PIN:

 THENCE
 S.00'16'10'E.
 236.08 FEET. TO AN IRON PIN:

 THENCE
 S.00'18'10'E.
 236.08 FEET. TO AN IRON PIN:

 THENCE
 S.00'12'40'E.
 260.88 FEET. TO AN IRON PIN:

 THENCE
 M.0'12'40'E.
 260.88 FEET. TO AN IRON PIN:

 THENCE
 EAST.
 30.00 FEET. TO AN IRON PIN:

 THENCE
 S.00'12'40'E.
 260.88 FEET. TO AN IRON PIN:

 THENCE
 SAST.
 30.00 FEET. TO AN IRON PIN:

 THENCE
 N.00'37'52'W.
 72'08 FEE

CONTAINS 7.87 ACRES, MORE OR LESS.

#### Deed #187391

#### SUSAN ELIZABETH SORTH QUIT-CLAIM PARCEL

A TRACT OF LAND BEING A PORTION OF LOT 3, BLOCK 8, OF THE ORIGINAL PLAT OF THE TOWNSITE FOR THE CITY OF VICTOR, TOGETHER WITH A PORTION OF SAID BLOCK 8 DESIGNATED FOR AN ALLEYWAY ON SAID ORIGINAL PLAT, ALL LYING WITHIN THE NORTHEAST ONE-QUARTER OF SECTION 11, TOWNSHIP 3 NORTH, RANGE 45 EAST OF THE BOISE MERIDIAN, CITY OF VICTOR, TETON COUNTY, IDAHO, AND BEING MORE PARTICULARLY DESCRIBED AS FOLLOWS:

BEGINNING AT THE SW CORNER OF SAID LOT 3, BLOCK 8; THENCE NORTH A DISTANCE OF 116.50 FEET; THENCE EAST A DISTANCE OF 165.00 FEET; THENCE SOUTH A DISTANCE OF 117.89 FEET; THENCE S 89016'00"W A DISTANCE OF 165.01 FEET; THENCE NORTH A DISTANCE OF 3.50 FEET TO THE POINT OF BEGINNING; CONTAINING 19625 SQUARE FEET, OR 0.45 ACRE.

LESS #760

#### Deed #187392

A TRACT OF LAND BEING A PORTION OF LOT 4, BLOCK 8, OF THE ORIGINAL PLAT OF THE TOWNSITE FOR THE CITY OF VICTOR, TOGETHER WITH A PORTION OF SAID BLOCK 8 DESIGNATED FOR AN ALLEYWAY ON SAID ORIGINAL PLAT, ALL LYING WITHIN THE NORTHEAST ONE-QUARTER OF SECTION 11, TOWNSHIP 3 NORTH, RANGE 45 EAST OF THE BOISE MERIDIAN, CITY OF VICTOR, TETON COUNTY, IDAHO, AND BEING MORE PARTICULARLY DESCRIBED AS FOLLOWS:

COMMENCING AT THE SW CORNER OF SAID LOT 4, BLOCK 8; THENCE NORTH A DISTANCE OF 310.00 FEET TO THE NW CORNER OF THAT PARCEL OF LAND BEING PREVIOUSLY DESCRIBED AT INSTRUMENT NO. 164360 IN THE OFFICE OF THE TETON COUNTY CLERK AND RECORDER, BEING THE <u>POINT OF</u> <u>BEGINNING</u>; THENCE CONTINUING NORTH A DISTANCE OF 33.00 FEET; THENCE N 89°16'00"E A DISTANCE OF 165.01 FEET; THENCE SOUTH A DISTANCE OF 33.00 FEET; THENCE S 89°16'00"W A DISTANCE OF 165.01 FEET TO THE <u>POINT OF BEGINNING</u>; CONTAINING 5445 SQUARE FEET, OR 0.125 ACRE.

# Deed #162707 Survey #155882

From the Northeast corner of Section 13, Township 4 North, Range 44 E.,B.M. Teton County, Idaho, S 89°59'04" W, 1975.00 ft.; N 89°13'09" W, 140.89 ft.; S 00°01'28" E, 260.00 ft. and S 01°04'36" E, 340.50 feet to the true point of beginning; Thence N 89°59'04" E, 128.00 ft; Thence N 01°04'36" W, 196.12 ft.; Thence S 89°53'10" E, 166.97 ft.; Thence S 01°04'36" E, 263.16 ft.; Thence N 89°53'10" W, 163.81 ft.; Thence S 11°22'46" W, 760.31 ft.; Thence N 89°59'04" E, 34.06 ft,; Thence S 12°35'51" W, 30.55 ft.; Thence S 01°12'09" W, 131.57 ft.; Thence S 62°27'35" W, 188.68 ft.; Thence S 72°55'12" W, 211.01 ft.; Thence S 86°30'36" W, 99.75 ft.; Thence N 74°43'17" W, 69.71 ft.; Thence S 73°33'33" W, 13.24 ft.; Thence S 01°04'01" W, 124.97 ft.; Thence N 89°13'09" W, 140.89 ft.; Thence S 01°04'01" W, 124.97 ft.; Thence N 89°13'09" W, 140.89 ft.; Thence N 07th 1298.14 ft.; Thence N 89°59'04" E, 735.77 ft. to the true point of beginning.

Less Tax #5911

## Deed #189550

## Survey #189547

A part of the N1/2 of Section 13, Township 4 North, Range 44 East, Boise Meridian, Teton County, Idaho, being further described as:

Commencing at the East Quarter corner of said Section 13, thence S89°53'37"W 2,636.07 feet along the South line of the NE1/4 to the center quarter corner of said section; thence S89°53'37"W 76.78 feet to a point; thence N16°18'54"W 136.99 feet to a point; thence N84°52'00"E 561.95 feet to a point; thence N01°18'00"W 664.00 feet to a point; thence N73°47'00"E 160.00 feet to a point; thence N18°00'00"E 66.00 feet to a point; thence N03°30'00"W 73.00 feet to a point; thence N04°47'00"E 60.00 feet to a point; thence S62°27'35"W 20.00 feet to a point; thence N01°12'09"E 131.57 feet to a point; thence N12°35'51"E 30.55 feet to a point; thence N89°59'04"E 278.34 feet to a point; thence N00°01'28"W 742.50 feet to a point; thence N89°39'04"E 1,771.15 feet to the Section line; thence S00°15'04"W 1,986.15 feet to the point of beginning.

Also: The North Half of the Southeast Quarter (N1/2SE1/4), the Northeast Quarter Southwest Quarter (NE1/4SW1/4), the North Half Southeast Quarter Southeast Quarter (N1/2SE1/4SE1/4) all in Section 13, Township 4 North, Range 44 East, Boise Meridian, Teton County, Idaho.

Subject to an Existing County Road and Utility Easement along the Eastern Property Boundary.

# Deed #189549 Survey #189547

A PART OF THE SW 1/4 NE 1/4 AND A PART OF THE SE 1/4 NW 1/4 SECTION 13, TWP. 4N., RNG. 44E., B.M., TETON COUNTY, IDAHO, BEING FURTHER DESCRIBED AS: FROM THE NORTH QUARTER CORNER OF SAID SECTION 13, S 00°01'28"E, 2650.30 FEET TO THE CENTER QUARTER CORNER, S 89°53'37"W, 76.78 FEET AND N 16°18'54"W, 136.99 FEET TO THE POINT OF BEGINNING;

THENCE N 16°18'54"W, 201.21 FEET TO A POINT; THENCE N 02°02'11"E, 427.50 FEET TO A POINT; THENCE S 89°13'09"E, 140.89 FEET TO A POINT; THENCE N 01°04'01"E, 124.97 FEET TO A POINT; THENCE N 79°33'33"E, 24.52 FEET TO A POINT; THENCE N 33°22'04"E, 72.13 FEET TO A POINT; THENCE S 74°43'17"E, 69.71 FEET TO A POINT; THENCE N 86°30'36"E, 99.75 FEET TO A POINT; THENCE N 72°55'12"E, 211.01 FEET TO A POINT; THENCE N 62°27'35"E, 208.68 FEET TO A POINT; THENCE S 04°47'00"W, 60.00 FEET TO A POINT; THENCE S 03°30'00"E, 73.00 FEET TO A POINT; THENCE S 18°00'00"W, 66.00 FEET TO A POINT; THENCE S 73°47'00"W, 160.00 FEET TO A POINT; THENCE S 01°18'00"E, 664.00 FEET TO A POINT; THENCE S 84°52'00"W, 561.95 FEET TO THE POINT OF BEGINNING.

ENCOMPASSING 10.72 ACRES MORE OR LESS.

# Deed #189925 Survey #155882

A part of the Northeast ¼ of Section 13, Township 4 North, Range 44 East, Boise Meridian, Teton County, Idaho, being further described as:

From the center ¼ corner of said Section 13, thence North 00°01'28" West, 877.09 feet to the point of beginning; thence North 00°01'28" West, 360.41 feet along the West line of the Northeast ¼ of said Section 13 to a point; thence North 89°59'04" East, 596.16 feet to a point; thence South 12°35'51" West, 30.55 feet to a fence corner; thence along a fence line, South 01°12'09" West, 131.57 feet to a point; thence along a fence line, South 62°27'35" West, 188.68 feet to a point; thence along a fence line, South 72°55'12" West, 211.01 feet to a point; thence along a fence line South 86°30'36" West, 99.75 feet to a point; thence along a fence line North 74°43'17" West, 69.71 feet to a point; thence along a fence line, South 33°22'04" West, 72.13 feet to a point; thence along a fence line, South 79°33'33" West, 11.27 feet to the point of beginning.

As per Boundary Adjustment recorded in records of Teton County, Idaho.

### Deed #190257

A portion of the west half of Lot 1, the west half of Lot 4, a portion of the east half of Lot 6 and the east half of Lot 7 all in Block 3 of the City of Driggs and more particularly described as follows:

BEGINNING at the northwest corner of Lot 1, Block 3 of the City of Driggs;

Thence West 22.25 feet along the north line of Lot 2, Block 3 of the City of Driggs;

Thence South 214.50 feet to the north line of said Lot 6;

Thence East 6.25 feet along the north line of said Lot 6;

Thence South 22.00 feet;

Thence West 91.25 feet to the west line of the east half of said Lot 6;

Thence South 192.5 feet along the west line of the east half of said Lots 6 and 7 to the southwest corner of the east half of said Lot 7;

Thence East 107.25 feet along the south line of said Lot 7 to the southeast corner of said Lot 7;

Thence North 214.50 feet along the east line of said Lots 7 and 6 to the southwest corner of said Lot 4;

Thence East 107.25 feet along the south line of said Lot 4 to the southeast corner of the west half of said Lot 4;

Thence North 152.50 feet along the East line of the west half of said Lots 4 and 1;

Thence West 85.00 feet;

Thence North 62.00 feet to the north line of said Lot 1;

Thence West 22.25 feet to the POINT OF BEGINNING.

This description contains 1.00 acres more or less.

### Deed #189852

FOR VALUE RECEIVED, Harold Jack Driggs and Neta C. Driggs Living Trust, P.O. Box 26, Driggs, Idaho 83422, the Grantor, does hereby grant, bargain, sell and convey unto Alberto Martinez and Margarita Martinez, husband and wife and Aurelio Martinez and Francisca Martinez, husband and wife, P.O. Box 834, Driggs, Idaho 83422, the Grantee, the following described property:

A portion of the east half of Lot 6, Block 3 of the City of Driggs, Teton County, Idaho and more particularly described as follows:

Commencing at the northwest corner of the east half of Lot 2, Block 3 of the City of Driggs;

Thence South 214.50 feet to the northwest corner of the east half of said Lot 6 and the POINT OF BEGINNING for this description;

Thence South 22.00 feet along the west line of the east half of said Lot 6;

Thence East 91.25 feet;

Thence North 22.00 feet to the north line of the east half of said Lot 6;

Thence West 91.25 feet to the POINT OF BEGINNING.

This description contains 0.05 acres more or less.

The basis of bearing for this description is based on the Official Plat for the City of Driggs.

And subject to easements, rights-of-way, reservations, and restrictions, of sight and/or of record.

# Deed #185834 Survey #166469

#### PROPERTY DESCRIPTION

SUSAN RAMMELL - PROPERTY

A PORTION OF THE SW 1/4 SECTION 13, TWP. 3N., RNG. 45E., B.M., TETON COUNTY, IDAHO, BEING FURTHER DESCRIBED AS: FROM THE SW CORNER OF SAID SECTION 13, THENCE N89\*41'18"E, 575.83 FEET ALONG THE SOUTH SECTION LINE TO A POINT, THENCE N00\*01'09"W, 733.46 FEET TO THE POINT OF BEGINNING; THENCE N 00\*01'09"W, 1905.81 FEET TO A POINT; THENCE S 89\*44'00"E, 2059.74 FEET TO A POINT; THENCE S 00\*05'13"E, 1907.45 FEET TO A POINT; THENCE S 00\*05'13"E, 1907.45 FEET TO A POINT; THENCE N 89\*41'18"W, 2062.01 FEET TO THE POINT OF BEGINNING. LESS HIGHWAY 33 WHICH CONTAINS 2.34 ACRES.

Tax #5914 (10)

CONTAINS 87.86 ACRES MORE OR LESS.

# Deed #185834 Survey #166469

#### PROPERTY DESCRIPTION

#### SHARON RAMMELL - PROPERTY

A PORTION OF THE SW 1/4 SECTION 13 AND A PORTION OF THE NW 1/4 SECTION 24, TWP. 3N, RNG. 45E., B.M., TETON COUNTY, IDAHO, BEING FURTHER DESCRIBED AS: FROM THE NW CORNER OF SAID SECTION 24, THENCE S89°41'18"E, 575.83 FEET ALONG THE NORTH SECTION LINE TO A POINT, THENCE NO0°01'09"W, 733.46 FEET TO THE POINT OF BEGINNING; THENCE S 89°41'18"E, 2062.01 FEET TO A POINT; THENCE S 00°05'13"E, 733.46 FEET TO A POINT; THENCE S 00°05'13"E, 733.46 FEET TO A POINT; THENCE S 89°41'18"W, 255.00 FEET TO A POINT; THENCE S 50°35'14"W, 1377.27 FEET TO A POINT; THENCE S 00°01'05"E, 1759.88 FEET TO A POINT; THENCE S 00°01'05"E, 1759.88 FEET TO A POINT; THENCE N 88°05'06"W, 46.34 FEET TO A POINT; THENCE N 89°44'39"W, 697.15 FEET TO A POINT; THENCE N 89°44'39"W, 697.15 FEET TO A POINT; THENCE N 00°01'09"W, 3372.94 FEET TO THE POINT OF BEGINNING.

Tax #5915

CONTAINS 90.53 ACRES MORE OR LESS.

# DEED # 185832 SURVEY # 166469

Commencing at a point which is S89°42'00"E along said Section line 575.84 feet and S00°01'00"E, 2640.0 feet, more or less, to the quarter line of Section 24, from the northwest corner of Section 24, Township 3 North, Range 45 E, Boîse Meridian, Teton County, Idaho, and running thence S89°42<sup>t</sup>00"E along said quarter line 744.13 feet, more or less, to the 1/16 line of said Section; thence S00°31'00"W, 702.00 feet; thence N89°46'00"W, 33.00 feet; thence N82°40'00"W, 55.04 feet; thence S00°31'00"W, 335.80 feet; thence N82°40'00"W, 686.46 feet; thence N00°01'00"W, 898.69 feet, more or less, to the POINT OF BEGINNING.

Together with water rights appurtenant thereto and necessary rights-ofway or easements for delivery of such water. Also together with any necessary right-of-way across adjacent property if necessary for adequate access.

# DEED # 190442 SURVEY # 190441

#### PROPERTY DESCRIPTION

#### PARCEL 1

MOST OF THE E 1/4 SE 1/4 OF SECTION 8, TWP. 3N., RNG. 45E., B.M. TETON COUNTY, IDAHO, BEING FURTHER DESCRIBED AS: COMMENCING AT THE E 1/4 CORNER OF SAID SECTION 8, THENCE S 00°06'41" E, 2160.49 FEET TO A POINT; THENCE S 87°59'12"W, 499.43 FEET TO A POINT; THENCE S 87°59'12"W, 499.43 FEET TO A POINT; THENCE SOUTH, 426.82 FEET TO A POINT; THENCE N 89°41'46"W, 822.01 FEET TO A POINT; THENCE N 00°07'32"W, 2602.91 FEET TO A POINT; THENCE S 89°53'41"E, 1322.63 FEET TO THE POINT OF BEGINNING.

CONTAINS 74.05 ACRES MORE OR LESS.

# DEED # 190480 SURVEY # 190441

#### PROPERTY DESCRIPTION

#### PARCEL 2

PART OF THE SE CORNER E 1/2 SE 1/4 OF SECTION 8, TWP. 3N., RNG. 45E., B.M., TETON COUNTY, IDAHO, BEING FURTHER DESCRIBED AS: FROM THE E 1/4 CORNER OF SAID SECTION 8, S 00°06'41"E, 2160.49 FEET TO THE POINT OF BEGINNING; THENCE S 00°06'41"E, 447.00 FEET TO A POINT; THENCE N 89°41'52"W, 500.00 FEET TO A POINT; THENCE NORTH, 426.82 FEET TO A POINT; THENCE N 07°59'12"E, 499.43 FEET TO THE POINT OF BEGINNING.

CONTAINS 5.01 ACRES MORE OR LESS.

# DEED#190089 SURVEY # 190091

#### LEGAL DESCRIPTION

PARCEL 6N

PART OF THE  $W_2^1$  OF THE NE $_1^1$  OF THE NW $_2^1$  SECTION 24, TOWNSHIP 4 NORTH, RANGE 45 EAST, BOISE MERIDIAN, TETON COUNTY IDAHO AND FURTHER DESCRIBED AS FOLLOWS.

BEGINNING AT A POINT THAT IS \$89°41'48"E 1323.83' FROM THE NORTHWEST CORNER OF SECTION 24, THENCE \$89°43'32"E 661.75', THENCE \$00°15'51"W 490.00', THENCE N89°44'09"W 225.00', THENCE \$31°22'00"W 409.91', THENCE N89°44'09"W 225.00', THENCE N00°15'19"E 841.19' TO THE POINT OF BEGINNING CONTAINS 10.11 ACRES.

SUBJECT TO A 50.00' UTILITY EASEMENT ALONG THE EAST PROPERTY LINE.

# DEED# 190090 SURVEY # 190091

#### LEGAL DESCRIPTION

PÁRCEL 6S

PART OF THE  $W_2^1$  OF THE  $NE_4^1$  OF THE  $NW_4^1$  SECTION 24, TOWNSHIP 4 NORTH, RANGE 45 EAST, BOISE MERIDIAN, TETON COUNTY IDAHO AND FURTHER DESCRIBED AS FOLLOWS.

BEGINNING AT A POINT THAT IS S89°41'48"E 1323.83' FROM THE NORTHWEST CORNER OF SECTION 24 AND S00°15'19"W 841.19', THENCE S89°44'09"E 225.00', THENCE N31°22'00"E 409.91', THENCE S89°44'09"E 225.00', THENCE S00°15'51"W 839.65', THENCE N89°51'04"W 661.67', THENCE N00°15'19"E 490.00' TO THE POINT OF BEGINNING CONTAINS 10.11 ACRES . SUBJECT TO A 10.00' IRRIGATION EASEMENT ALONG THE WEST AND SOUTH PROPERTY LINE,

DEED #190485

A PARCEL OF LAND LOCATED IN THE SOUTHEAST QUARTER OF THE SOUTHEAST QUARTER OF SECTION 23, TOWNSHIP 6 NORTH, RANGE 45 EAST OF THE BOISE MERIDIAN, TETON COUTNY, IDAHO AND MORE PARTICULARLY DESCRIBED AS FOLLOWS:

COMMENCING AT THE SOUTHEAST CORNER OF SAID SECTION 23; THENCE N89°47'47"W 400.00 FEET ALONG THE SOUTH LINE OF THE SOUTHEAST QUARTER OF SAID SECTION 23 TO THE POINT OF BEGINNING FOR THIS DESCRIPTION;

THENCE CONTINUING N89°47'47"W 385.01 FEET ALONG THE SOUTH LINE OF THE SOUTHEAST QUARTER OF SAID SECTION 23;

THENCE NO0°26'16"E 794.76 FEET TO A POINT;

THENCE S89°47'47"E 782.14 FEET TO THE EAST LINE OF THE SOUTHEAST QUARTER OF SAID SECTION 23;

THENCE SOO° 13'52"W 194.75 FEET ALONG THE EAST LINE OF THE SOUTHEAST QUARTER OF SAID SECTION 23;

THENCE N89°47'47"W 400.00 FEET;

THENCE S00°13'52"W 600.00 FEET TO THE POINT OF BEGINNING.

THE BASIS OF BEARING FOR THIS DESCRIPTION IS N89°47'47"W FOR THE SOUTH LINE OF THE SOUTHEAST QUARTER OF SAID SECTION 23.



### **DEED #190835**

PART OF THE SW1/4NE1/4 SECTION 14, TOWNSHIP 3 NORTH, RANGE 45 EAST, BOISE MERIDIAN, TETON COUNTY, IDAHO, BEING FURTHER DESCRIBED AS: COMMENCING AT THE CENTER 1/4 CORNER OF SAID SECTION 14, THE POINT OF BEGINNING; THENCE N 00°04'22'W, 330.00 FEET ALONG THE CENTER 1/4 LINE TO A POINT; THENCE S 89°39'34"E, 660.00 FEET TO A POINT; THENCE S 00°04'22"E, 330.00 FEET TO A POINT ON THE SOUTH LINE OF THE NE1/4 OF SECTION 14; THENCE N 89°39'34"W, 660.00 FEET ALONG THE SOUTH LINE OF THE NE1/4 TO THE POINT OF BEGINNING.

LESS AND EXCEPTING THEREFROM THE FOLLOWING DESCRIBED PROPERTY: PART OF THE S1/2SW1/4NE1/4 OF SECTION 14, TOWNSHIP 3 NORTH, RANGE 45 EAST, BOISE MERIDIAN, TETON COUNTY, IDAHO, BEING FURTHER DESCRIBED AS: COMMENCING AT THE CENTER 1/4 CORNER OF SAID SECTION 14; THENCE N 00°04'22"W, 330.00 FEET TO A POINT; THENCE S 89°39'34"E, 349.79 FEET TO A POINT; THENCE S 00°04'22"E, 330.00 FEET TO A POINT; THENCE N 89°39'34"W, 349.79 FEET TO THE POINT OF BEGINNING.

ALSO LESS AND EXCEPTING THEREFROM THE EXISTING COUNTY ROAD RIGHT-OF-WAY ALONG THE SOUTH BOUNDARY OF THE ABOVE DESCRIBED PROPERTY.

TOGETHER WITH A 30 FOOT UTILITY EASEMENT OVER AND ACROSS THE NORTH 30 FEET OF THE FOLLOWING DESCRIBED PROPERTY: PART OF THE \$1/2\$W1/4NE1/4 OF SECTION 14, TOWNSHIP 3 NORTH, RANGE 45 EAST, BOISE MERIDIAN, TETON COUNTY, IDAHO, BEING FURTHER DESCRIBED AS: COMMENCING AT THE CENTER 1/4 CORNER OF SAID SECTION 14; THENCE N 00°04'22"W, 330.00 FEET TO A POINT; THENCE S 89°39'34"E, 349.79 FEET TO A POINT; THENCE S 00°04'22"E, 330.00 FEET TO A POINT; THENCE N 89°39'34"W, 349.79 FEET TO THE POINT OF BEGINNING.

### DEED #190741 SURVEY #190740

#### PROPERTY DESCRIPTION

PARCEL 1

PART OF THE SE 1/4 OF THE SE 1/4 OF THE NE 1/4 OF SECTION 18, FWP: 34, FMG, 45E, B.M., TETON COUNTY, IDAHO, BEING FURTHER DESCRIBED AS: FROM THE FAST 1/4 CORNER OF SAID SECTION 18,

N 00°03'42°W, 46.00 FEET AND S 89°58'02″W, 243.66 FEET FO THE POINT OF DEGINNING; THENCE S 02°58 02″W, 179.68 FEET TO A POINT; THENCE NORTH, 238.01 FEET TO A POINT; THENCE N 66°15'37″E, 180.27 FEET TO A POINT; THENCE S 00°00″07″W, 249.66 FEET TO THE POINT OF BEGINNING.

CONTAINS 1.0 ACRES.

SUBJECT TO A 30 FOOT ROAD AND UTILITY EASEMENT ALONG THE EASTERN PROPERTY BOUNDARY.

### DEED #190742 SURVEY #190740

#### PROPERTY DESCRIPTION

#### PARCEL 2

PART OF THE SE 1/4 OF THE SE 1/4 OF THE NE 1/4 OF SECTION 18, TWP. 3N., RNG. 45E., B.M., TETON COUNTY, IDAHO, BEING FURTHER DESCRIBED AS:

FROM THE EAST 1/4 CORNER OF SAID SECTION 18, N 00°03'42"W, 46.00 FEET, S 89°58'02"W, 243.66 FEET AND N 00°00'07."E, 249.66 FEET TO THE POINT OF BEGINNING; THENCE S 86°15'37"W, 180.27 FEET TO A POINT; THENCE NORTH, 386.76 FEET TO A POINT; THENCE S 79°06'38"E, 183.20 FEET TO A POINT; THENCE S 00°00'07"W, 340.39 FEET TO THE POINT OF BEGINNING.

TOGETHER WITH A 30 FOOT ROAD AND UTILITY EASEMENT ALONG THE EASTERN BOUNDARY OF THE FOLLOWING DESCRIBED PROBERTY: PART OF THE SE 1/4 OF THE SE 1/4 OF THE NE 1/4 OF SECTION 18, TWP. 3N., RNG. 45E., B.M., TETON COUNTY, IDAHO, BEING FURTHER DESCRIBED AS:

FROM THE EAST 1/4 CORNER OF SAID SECTION 18, N 00°03'42"W, 46.00 FEET, S 89°58'02"W, 243.66 FEET AND N 00°00'07"E, 249.66 FEET TO THE POINT OF BEGINNING; THENCE S 00°00"07"W, 249.66 FEET TO A POINT; THENCE S 89°58'02"W, 179.88 FEET TO A POINT; THENCE NORTH, 238.01 FEET TO A POINT; THENCE N 86°15'37"E, 180.27 FEET TO THE POINT OF BEGINNING.

CONTAINS 1.5 ACRES MORE OR LESS.

# DEED #190842 SURVEY #190840

#### LEGAL DESCRIPTIONS

#### PARCEL NO. 1

Part of the West Half of the Northwest Quarter (W 1/2 NW 1/4) and the Southeast Quarter of the Northwest Quarter (SE 1/4 NW 1/4) of Section 20, Township 3 North, Range 45 East of the Boise Meridian, Teton County, Idaho described as follows:

Beginning at a point that is \$.00°20'31"E. 384.89 feet along the section line from the Northwest corner of said Section 20, said point of beginning being a point on a curve on the southerly right—of—way line of U.S. Highway No. 31; thence 408.29 feet along said curve to the left, Curve Data: Radius = 1482.50 feet, Delta = 15'46'47", Chord bearing = . N.36\*35'31"E. 407.00 feet; thence S.55\*55'00"E. 500.33 feet to a point of curve; thence 161.36 feet along said curve to the left, Curve Data: Radius = 574.83 feet, Delta = 16'05'00'', Chord bearing = 5.63'57'30''E. 160.83 feet: thence S.72'00'00"E, 309.31 feet to at point of curve; thence 340.24 feet along said curve to the right, Curve Data: Radius = 257.92 feet, Delta = 75'34'56", Chord bearing = S.34'12'32"E. 316.10 feet to a point of compound curve; thence 262.54 feet along said curve to the right, Curve Data: Radius = 206.62 feet, Delta = 72\*48'04", Chord bearing = S.39'58'58"W. 245.23; thence S.76'22'59"W. 417.60 feet to a point of curve; thence 246.58 feet along said curve to the left, Curve Data: Radius = 105.13 feet, Delta = 134'23'00", Chord bearing = S.09\*11'30"W. 193.82 feet; thence S.58\*00'00"E, 384.25 feet; thence S.05'33'44"E. 537.01 feet to a point on a curve; thence 138.19 feet along said curve to the left, Curve Data: Radius = 1195.15 feet, Delta = 6'37'29", Chord bearing N.73'48'44"E. 138.11 feet to a point of reverse curve; thence 149.47 feet along said curve to the right, Curve Data: Radius = 1457.74 feet, Delta = 5'52'30'', Chord bearing = N.73'26'15''E. 149.41 feet; thence S.00'06'33"E. 732.03 feet; thence S.89'51'41"W. 1320:71 feet to the West Quarter corner of said Section 20; thence N.00'20'31"W. 2251.03 feet along the west line of said Section 20 to the point of beginning.

Parcel contains 59.21 acres.

# DEED #190841 SURVEY #190840

#### PARCEL NO. 2

Part of the West Half of the Northwest Quarter (W 1/2 NW 1/4) and the Southeast Quarter of the Northwest Quarter (SE 1/4 NW 1/4) of Section 20, Township 3 North, Range 45 East of the Boise Meridian, Teton County, Idaho described as follows:

Beginning at a point that is S.89'58'13"E. 275.01 feet along the section from the Northwest corner of said Section 20 and running thence S.89 58'13"E. 1044.85 feet; thence S.00 22'19"E. 1315.74 feet; thence N.89'57'03"E. 1320.53 feet: thence S.00'21'31"E. 1314.24 feet: thence S.89°51'41"W. 1314.24 feet; thence N.00°06'33"W. 732.03 feet to a point on a curve; thence 149.47 feet along said curve to the left, Curve Data: Radius = 1457.74 feet, Delta = 5'52'30'', Chord bearing = 5.73'26'15''W. 149.41 feet to a point of reverse curve; thence 138,19 feet along said reverse curve to the right, Curve Data: Radius = 1195.15 feet, Delta = 6'37'29", Chord bearing = S.73'48'44"W. 138.11 feet; thence N.05'33'44"W. 537.01 feet; thence N.58'00'00"W. 384.25 feet to a point of curve; thence 246.58 feet along said curve to the right, Curve Data: Radius = 105.13 feet, Delta = 13423'00'', Chord bearing = N.09'11'30''E. 193.82 feet; thence N.76\*22'59"E. 417.60 feet to a point of curve; thence 262.54 feet along said curve to the left, Curve Data: Radius = 206.62 feet, Delta = 72'48'04'', Chord bearing = N.39'58'58''E, 245.23 feet to a point of compound curve; thence 340.24 feet along said compound curve to the left, Curve Data: Radius = 257.92 feet, Delta ቋ 75'34'56'', Chord bearing = N.34'12'32''W. 316.10 feet; thence (6) N.72'00'00"W. 309.31 feet to point of curve; thence (7) 161.36 feet along said curve to the right, Curve Data: Radius = 574.83, Delta =  $16^{\circ}05^{\circ}00^{\circ}$ , Chord bearing = N.63 57'30"W. 160.83 feet; thence (7) N.55'55'00"W. 500.33 feet to a point on a curve on the southerly N.55'55'00"W. 500.33 feet to a point on a curve on the southerly right—of—way line of U.S. Highway No. 31; thence 65.31 feet along said curve and right-of-way, Curve Data: Radius = 1482.50 feet, Delta = 2'31'27'', Chord bearing = N.27'26'24''E. 65.31 feet to the point of ĝ beginning.

Parcel contains 59.17 acres.

# **DEED #191083**

PART OF THE NE1/4SW1/4 SECTION 11, TOWNSHIP 3 NORTH, RANGE 45 EAST, BOISE MERIDIAN, TETON COUNTY, IDAHO, BEING FURTHER DESCRIBED AS: FROM THE CENTER 1/4 CORNER OF SAID SECTION 11, S 37°28'27"W, 26.54 FEET TO THE CITY CONTROL POINT AND S 89°16'00"W, 60.00 FEET TO A POINT ON THE WEST HIGHWAY RIGHT OF WAY, WEST OF THE HIGHWAY ROAD CENTERLINE, BEING THE POINT OF BEGINNING;

THENCE S 00°13'30"W, 90.10 FEET ALONG A LINE PARALLEL TO AND 60 FEET WEST OF THE ROAD CENTERLINE TO A POINT;

THENCE S 01°38'30"E, 108.00 FEET ALONG A SPIRAL CURVE WITH A CENTRAL ANGLE OF 06°07'30" TO A POINT;

THENCE S 29°30'00"E, 20.50 FEET TO A POINT THAT LIES 50 FEET WEST OF THE HIGHWAY CENTERLINE;

THENCE S 05°51'13"E, 217.09 FEET ALONG A SPIRAL CURVE WITH A CENTRAL ANGLE OF 06°07'30" TO A POINT;

THENCE N 89°57'11"W, 115.31 FEET TO A POINT;

THENCE S 44°34'05"W, 31.63 FEET TO A POINT;

THENCE N 54°40'48"W, 138.78 FEET TO A POINT;

THENCE N 80°00'00"W 76.00 FEET TO A POINT;

THENCE S 85°00'00"W, 110.00 FEET TO A POINT; THENCE N 42°45'00"W, 94.45 FEET TO A POINT;

THENCE N 28°00'00"W, 141.11 FEET TO A POINT;

THENCE N 77°00'00"W, 105.00 FEET TO A POINT;

THENCE NORTH 6.06 FEET TO A POINT;

THENCE WEST 82.58 FEET TO A POINT;


THENCE NORTH 137.67 FEET TO A POINT;

THENCE N 89°16'00"E, 49.50 FEET ALONG THE SOUTHERN BOUNDARY LINE OF BLOCK 14 TO A POINT;

THENCE N 89°16'00"E, 660.00 FEET ALONG THE SOUTHERN BOUNDARY LINE OF BLOCK 14 TO A POINT;

THENCE N 89°16'00"E, 6.00 FEET TO THE POINT OF BEGINNING.

### RPB0088000006AA RP03N45E114801A




οy

# **DEED #191084 SURVEY #190929**

#### LEGAL DESCRIPTION

PARCEL 1

BEGINNING AT A POINT THAT IS N00°00'20"E 881.47 FEET FROM THE SOUTHWEST CORNER SECTION 27, TOWNSHIP 4 NORTH, RANGE 45 EAST, BOISE MERIDIAN, TETON COUNTY IDAHO AND RUNNING THENCE N00°00'20"E 440.53 FEET, THENCE \$89°47'05"E 1450.62 FEET, THENCE \$05°20'48"W 1329.25 FEET, THENCE N89°42'05"W 60.23 FEET, THENCE N05°20'48"E 607.00 FEET, THENCE N77°53'50"W 1353.19 FEET TO THE POINT OF BEGINNING. THE ABOVE DESCRIBED PARCEL CONTAINS 20.00 ACRES.



# DEED #191084 SURVEY #190929

#### LEGAL DESCRIPTION

PARCEL 2

COMMENCING AT THE SOUTHWEST CORNER SECTION 27, TOWNSHIP 4 NORTH, RANGE 45 EAST, BOISE MERIDIAN, TETON COUNTY IDAHO AND RUNNING THENCE N00°00'20"E 881.47 FEET, THENCE S77°53'50"E 1353.19 FEET, THENCE S05°20'48"W 607.00 FEET, THENCE N89°42'05"W 1326.89 FEET, TO THE POINT OF BEGINNING. THE ABOVE DESCRIBED PARCEL CONTAINS 22.18 ACRES.

# **DEED #191206**

A portion of Lot 1 Section 4 of Township 4 North, Range 45 East, Bolse Meridian, Teton County, Idaho, being further described as: Commencing at the Northeast corner of said Section 4; and running thence South 0°36'17" East 82.44 feet along the Eastern Section line to the true point of beginning; thence further along the Eastern Section line South 0°36'17" East 520 feet to a point; thence South 89°23'43" West 416.06 feet to a point; thence North 0°36'14" West 526.96 feet to a point; thence South 89°38'48" East 416.12 feet to the point of beginning.

TAX #5931 Deleted to 20090

PARCEL 2 (REMAINDER)

A PART OF THE SW 1/4 NW 1/4 SECTION 26, TWP. 4N., RNG. 45 COUNTY, IDAHO, BEING FURTHER DESCRIBED AS:

FROM THE W 1/4 CORNER OF SAID SECTION 28. THENCE N 00'12' ALONG THE WESTERN SECTION LINE TO THE TRUE POINT OF BEGIN THENCE N 00'12' H'E. 248.26 FEET FURTHER ALONG THE WESTER A POINT:

THENCE N 89'46'11"E. 428.58 FEET TO A POINT: THENCE S 00'12'11"W, 259.94 FEET TO A POINT: THENCE N 88'40'08"W, 428.65 FEET TO THE POINT OF BEGINNIN

CONTAINS 2.50 ACRES. MORE OR LESS.

SUBJECT TO A COUNTY ROAD AND UTILITY EASEMENT ALONG THE ILINE.

TAX #5932 Derered to 5932

From the W 1/4 corner of said Section 26, N 00°12'11" 1328.72 feet along the Section line to the Northwest corner of the SW 1/4 NW 1/4, the Point of Beginning;

Thence S 89°53'19" E, Thence S 00°14'28" W, Thence N 88°40'08" W, Thence N 00°12'11" E, Thence S 89°46'11" W, Thence N 00°12'11" E,

854.03 feet to a point;
289.73 feet to a point;
425.31 feet to a point;
259.94 feet to a point;
428.58 feet to a point on the Section line;
23.29 feet to the point of Beginning.

Contains 3.00 acres more or less.

# DEED #191254 SURVEY #191255

#### **PROPERTY DESCRIPTIONS**

PARCEL 1A

A PART OF THE NE 1/4 NE 1/4 SECTION 26, TWP, 6N, RNG, 45E, B.M., TETON COUNTY, IDAHO, BEING FURTHER DESCRIBED AS: FROM THE NORTHEAST CORNER OF SAID SECTION 26, THENCE N 89'48'11"W, 1046.76 FEET ALONG THE NORTHERN SECTION LINE TO THE POINT OF BEGINNING: THENCE S 00'28'00"W, 541.23 FEET TO A POINT; THENCE S 89'25'00"W, 541.23 FEET TO A POINT; THENCE S 89'25'00"K, 62.50 FEET TO A POINT; THENCE S 89'25'00"K, 589.06 FEET TO A POINT; THENCE S 00'28'00"K, 589.06 FEET TO A POINT; THENCE S 00'08'00"W, 589.06 FEET TO A POINT ON THE SOUTH LINE OF THE NE 1/4 NE 1/4 OF SAID SECTION 26; THENCE N 89'45'38"W, 427.85 FEET ALONG THE SOUTH LINE OF THE NE 1/4 NE 1/4 TO THE SW CORNER OF THE NE 1/4 NE 1/4 OF SAID SECTION 26; THENCE N 00'21'13"E, 1322.17 FEET ALONG THE WEST LINE OF THE NE 1/4 NE 1/4 TO THE NW CORNER OF THE NE 1/4 NE 1/4 OF SAID SECTION 26; THENCE N 00'21'13"E, 1322.17 FEET ALONG THE WEST LINE OF THE NE 1/4 NE 1/4 TO THE NW CORNER OF THE NE 1/4 NE 1/4 OF SAID SECTION 26; THENCE S 89'48'11"E, 266.53 FEET ALONG THE NORTHERN SECTION LINE TO THE POINT OF BEGINNING.

CONTAINS 10.00 ACRES, MORE OR LESS.

SUBJECT TO A COUNTY ROAD AND UTILITY EASEMENT ALONG THE NORTHERN PROPERTY LINE.

# DEED #191254 SURVEY #191255

#### PARCEL 18

A PART OF THE NE 1/4 NE 1/4 SECTION 26, TWP. 6N.; RNG. 45E., B.M., TETON COUNTY, IDAHO, BEING FURTHER DESCRIBED AS: FROM THE NORTHEAST CORNER OF SAID SECTION 26, THENCE N 89'48'11"W, 654.49 FEET ALONG THE NORTHERN SECTION UNE TO THE POINT OF BEGINNING; THENCE S 00'21'02"W, 1322.66 FEET TO A POINT ON THE SOUTH LINE OF THE NE 1/4 NE 1/4 OF SAID SECTION 26; THENCE N 89'45'38"W, 231.02 FEET ALONG THE SOUTH LINE OF THE NE 1/4 NE 1/4 OF SAID SECTION 26 TO A POINT; THENCE N 00'26'00"E, 589,06 FEET TO A POINT; THENCE N 00'26'00"E, 589,06 FEET TO A POINT; THENCE N 03'26'00"W, 191.00 FEET TO A POINT; THENCE N 89'37'00"W, 210,00 FEET TO A POINT; THENCE N 89'32'00"E, 62.50 FEET TO A POINT; THENCE N 00'28'00"E, 541.23 FEET TO A POINT ON THE NORTHERN SECTION LINE OF SAID SECTION 26; THENCE S 89'45'11"E, 392.27 FEET ALONG THE NORTHERN SECTION LINE TO THE POINT OF BEGINNING.

CONTAINS 10.00 ACRES, MORE OR LESS.

SUBJECT TO A COUNTY ROAD AND UTILITY EASEMENT ALONG THE NORTHERN PROPERTY LINE.

### DEED #190598 SURVEY #190597

#### Legal Description for Parcel A

A Parcel of land situated in the N ½ of Gov. Lot 2 and N ½ SE ¼ NW ¼, all in Section 30, Township 4 North, Range 46 East, Boise Meridian, Teton County, Idaho, more particularly described as follows: Commencing at the N 1/16 corner of said section 30, from which the Section corner common to sections 30,19, 25 and 24 lies N 01°20′45″ W, 1345.24 feet; thence along the northerly line of said Gov. Lot 2,

- A) S 89°43'38"E, 1288.40 feet to the NE corner of an adjoining parcel, marked by a 5/8" rebar with a plastic cap; thence, along the easterly line of said parcel.
- B) S 01°15'05"E, 50.53 feet to an angle point in said parcel, marked by a 5/8" rebar with a plastic cap; thence, along a line parallel with the northerly line of said Gov. Lot 2,
- C) S 89°43'38"E, 22.63 feet to the NW corner of said Parcel A being 9.00 feet west of the easterly line of said Gov. Lot 2, marked by a 5/8" rebar with plastic cap and being the POINT OF BEGINNING; thence, continuing along said parallel line and a line parallel with the north line of the SE1/4 NW1/4 of said sec.30,
- D) S 89°43'38" E, 370.00 feet to a point in said parcel A, marked by a 5/8" rebar with plastic cap located on the south side of a gravel road; thence,
- E) S 01° 15' 05" E, 488.58 feet to a point marked by a 5/8" rebar with plastic cap, thence;
- F) N.89°43'38" W, 370.00 feet to a point on the west line of Parcels A and B, said point being 9.00 feet West of the Line and east line of the said Gov. Lot 2, marked by a 5/8" rebar with plastic cap, thence;
- G) N.01°15'05" W, 488.58 feet along a line 9.00 feet westerly of the said East line of Gov. Lot 2 to the POINT OF BEGINNING.

Containing 180,773.6 sq. ft. or 4.15 acres, more or less.

Subject to all Covenants, Deed Restrictions, Rights, Rights-of-Way and Easements of Record.

#### Legal Description for Ingress/Egress Access Roadway Across Parcel B to Parcel A

A permanent ingress/egress easement across land situated in the N ½ SE ¼ NW ¼, all in Section 30, Township 4 North, Range 46 East, Boise Meridian, Teton County, Idaho, and called Parcel B, and more particularly described as follows:

Commencing at the N  $\frac{1}{16}$  corner of said section 30, from which the Section corner common to sections 30,19, 25 and 24 lies N 01°20'45" W, 1345.24 feet; thence, along the northerly line of said Gov. Lot 2,

- A) S 89°43'38"E, 1288.40 feet to the NE corner of an adjoining parcel, marked by a 5/8" rebar with a plastic cap; thence, along the easterly line of said adjoining parcel,
- B) S 01°15'05"E, 50.53 feet to an angle point in said parcel, marked by a 5/8" rebar with a plastic cap; thence, along a line parallel with the northerly line of said Gov. Lot 2,
- C) S 89°43'38"E, 22.63 feet to the NW corner of said Parcel A marked by a 5/8" rebar with plastic cap; thence, continuing along said parallel line and a line parallel with the north line of the SE1/4 NW1/4 of said sec.30,
- D) S 89°43'38" E,425.25 feet to the NE corner of said Parcel A, and a common corner with said Parcel B, to a point marked by a 5/8" rebar with a plastic cap; thence continuing,
- E) S 89°43'38" E, 75.00 feet to a point located approximately on the north side of a gravel road, locally called 525 South, and the POINT OF BEGINNING of a 20.00 foot wide ingress/egress easement for a gravel access roadway to allow access to Parcel A across Parcel B; thence along the following courses and distances to the of termination on the common property line between Parcels A nad B,
- F) S 30° 41' 08" E, 30.00 feet to a point on the said centerline of a gravel access roadway, said point being a Point of Curve, thence,
- G) Along a Curve to the Right, with a Central Angle of 62° 26' 12", a radius of 33.00 feet, and a Long Chord which bears S 0° 31' 58" West, 40.00 feet, to a point, said point being a Point of Compound Curve, thence,
- H) Continuing along a Curve to the right, with a Central Angle of 33° 23' 55", a radius of 200.00 feet, and a Long Chord which bears S 48° 27' 01" West, 120.00 feet, to a point of Tangency, thence
- S 65° 08' 58"W, 55.0 feet, more or less, to a point on the common boundary line between Parcels A and B, and the POINT OF TERMINATION

### DEED #190599 SURVEY #190597

#### Legal Description for Parcel B

A Parcel of land situated in the N ½ SE ½ NW ½, all in Section 30, Township 4 North, Range 46 East, Boise Meridian, Teton County, Idaho, more particularly described as follows:

EE TAX #6835

Commencing at the N 1/16 corner of said section 30, from which the Section corner common to sections 30,19, 25 and 24 lies N 01°20'45" W, 1345.24 feet; thence, along the northerly line of said Gov. Lot 2,

- A) S 89°43'38"E, 1288.40 feet to the NE corner of an adjoining parcel, marked by a 5/8" rebar with a plastic cap; thence, along the easterly line of said parcel.
- B) S 01°15'05"E, 50.53 feet to an angle point in said parcel, marked by a 5/8" rebar with a plastic cap; thence, along a line parallel with the northerly line of said Gov. Lot 2,
- C) S 89°43'38"E, 392.63 feet to the NW corner of said Parcel B, marked by a 5/8" rebar with plastic cap and being the POINT OF BEGINNING; thence, continuing along a line parallel with the north line of the SE1/4 NW1/4 of said sec.30,
- D) S 89°43'38" E, 176.47 feet to an angle point in said parcel B, marked by a 5/8" rebar with plastic cap located on the south side of a gravel road; thence.
- on the south side of a gravel road; thence, E) N 60°50'39" E, 102.81 feet to the north line of said SE ¼ NW ¼ being an angle point is said parcel B marked by a 5/8" rebar with plastic cap located south of a gravel road; thence, along said north line,
- F) S 89°43'38" E, 66.99 feet to the NW corner of said parcel B marked by a 5/8" rebar with plastic cap; thence, along a line parallel with the east line of said Gov. Let 2,
- G) S 01°15'05" E, 672.64 feet to the southerly line of said N ½ SE ¼ NW ¼ of said Sec. 30, being the SE corner of said parcel marked by a 5/8" rebar with plastic cap; thence, along said southerly line,
- H) N 89°43'36" W, 704.35 feet a point 9.00 feet westerly of the east line of said Gov. Lot 2, marked by a 5/8" rebar with plastic cap, thence, along a line parallel with said east line of Gov. Lot 2,
- i) N 01°15'05" W, 133.52 feet along a line 9.00 feet westerly of the east line of Gov. Lot 2 to a point marked by a 5/8" rebar with plastic cap, thence
- J) S 89°43'38" E, 370.00 feet to a point marked by a 5/8" rebar with plastic cap, thence
- K) N 89°43'36" W, 488.58 feet to the POINT OF BEGINNING.

Containing 262,991.95 sq. ft. or 6.04 acres, more or less.

Subject to all Covenants, Deed Restrictions, Rights, Rights of Way and Easements of Record.

#### Legal Description for Ingress/Egress Access Readway Across Parcel B to Parcel A

A permanent ingress/egress casement across land situated in the N ½ SE ½ NW ¼, all in Section 30, Township 4 North, Range 46 East, Boise Meridian, Teton County, Idaho, and called Parcel B, and more particularly described as follows:

Commencing at the N <sup>1</sup>/<sub>18</sub> corner of said section 30, from which the Section corner common to sections 30,19, 25 and 24 lies N 01°20'45" W, 1345.24 feet; thence, along the northerly line of said Gov. Lot 2,

- A) S 89°43'38"E, 1288.40 feet to the NE corner of an adjoining parcel, marked by a 5/8" rebar with a plastic cap; thence, along the easterly line of said adjoining parcel,
- B) S 01°15'05"E, 50.53 feet to an angle point in said parcel, marked by a 5/8" rebar with a plastic cap; thence, along a line parallel with the northerly line of said Gov. Lot 2,
- G) S 89°43'38"E, 22.63 feet to the NW corner of said Parcel A marked by a 5/8" rebar with plastic cap; thence, continuing along said parallel line and a line parallel with the north line of the SE1/4 NW1/4 of said sec.30,
- D) S 89°43'38" E,425.25 feet to the NE corner of said Parcel A, and a common corner with said Parcel B, to a point marked by a 5/8" rebar with a plastic cap; thence continuing, –
- E) S 89°43'38" E, 75.00 feet to a point located approximately on the north side of a gravel road, locally called 525 South, and the POINT OF BEGINNING of a 20.00 feet wide ingress/egress easement for a gravel access roadway to allow access to Parcel A acress Parcel B; thence along the following courses and distances to the of termination on the common property line between Parcels A nad B,
- F) S 30° 41' 08" E, 30.00 feet to a point on the said centerline of a gravel access roadway, said point being a Point of Curve, thence,
- G) Along a Curve to the Right, with a Central Angle of 62° 26' 12", a radius of 33.00 feet, and a Long Chord which bears S 0° 31' 58" West, 40.00 feet, to a point, said point being a Point of Compound Curve, thence,
- H) Continuing along a Curve to the right, with a Central Angle of 33° 23' 55", a radius of 200.00 feet, and a Long Chord which bears S 48° 27' 01" West, 120.00 feet, to a point of Tangency, thence
- I) S 65° 08' 58"W, 55.0 feet, more or less, to a point on the common boundary line between Parcels A and B, and the POINT OF TERMINATION

### DÉED #190802 SURVEY #190770

#### Parcel 1:

A parcel of land within the N1/2 of Government Lot 5, Section 30, Township 4 ( Range 46 East of the Boise Meridian, Teton County, Idaho, more particularly des follows;

Commencing at an aluminum pipe with an aluminum cap inscribed "PELS 2860" at the Northeast corner of Section 30;

thence S00'08'37"W a distance of 180.85' along the east line of Section 35 to c the south right of way line of County Road 500 South (Fox Creek Canyon Road) "True Point of Beginning" of the parcel being described herein, said point bears N78'17'48"W, 2.20' from a rebar with aluminum cap inscribed "PELS 2860;

thence S00'08'37"W a distance of 185.73' the along the east line of Section 35 thread of Fox Creek;

thence N43'07'48"W along the thread of Fox Creek a distance of 194.12'; thence leaving the thread of Fox Creek S42'41'02"W a distance of 117.42' to a g thence the following courses along the game trail:

N73'24'44"W a distance of 153.64';

S79 29'56"W a distance of 78.00';

S36'05'53"W a distance of 43.96';

S6017'36"W a distance of 238.70' to the intersection of the game trail with the boundary line of said Parcel 1;

thence N00'03'56"W a distance of 371.24' along the west line of Parcel 1 to a p the south right of way line of County Road 500 South;

thence the following courses along the south right of way line of County Road 5 S85\*22'36."E a distance of 176.13' to a recovered rebar with no cap;

S7817'48"E a distance of 505.32' to the "True Point of Beginning", said parcel 3.07 acres more or less, subject easements and rights of way of record.

2

픊

63

Ϋ́

### **DEED #190803 SURVEY #190770**

Parcel\_2; A parcel of land within the N1/2 of Government Lot 5, Section 30, Township 4 North, Range 46 East of the Boise Meridian, Teton County, Idaho, more particularly described as follows;

Commencing at an aluminum pipe with an aluminum cap inscribed "PELS 2860" recovered at the Northeast corner of Section 30;

thence S00'08'37"W distance of 366.58' along the east line of Section 35 to the thread of Fox Creek, said point being the "True Point of Beginning" of the parcel being described herein;

thence N43'07'48"W along the thread of Fox Creek a distance of 194.12;

thence leaving the thread of Fox Creek S42'41'02"W a distance of 117.42' to a game trail; thence the following courses along the game trail: 2

N73'24'44"W a distance of 153.64';

S79'29'56"W a distance of 78.00';

S36'05'53"W a distance of 43.96';

\$60"17"36"W a distance of 238.70' to the intersection of the game trail with the west boundary line of said Parcel 2;

thence \$00'03'56"E a distance of 165.51' to a point;

thence S89'56'04"W a distance of 118.48' to a recovered rebar with aluminum cap inscribed "PELS 2860";

thence N88'59'16"W a distance of 314.83' to a recovered rebar with aluminum cap inscribed "PELS 2860";

thence \$10\*54'13"E a distance of 61,36' to a recovered rebar with plastic cap inscribed "PELS 2860";

thence S88'55'45"E a distance of 1088.71' to a recovered rebar with plastic cap inscribed tion "PELS 2860"; : and

thence S88'55'45"E a distance of 1.65' to a point on the east line of Section 35; thence NO'08'37"E a distance of 309.53' along the east line of Section 35 to the "True

Point of Beginning", said parcel contains 6.07 acres more or less, subject easements and rights of way of record.

# DÈED #191364 SURVEY #187875

#### **PROPERTY DESCRIPTION**

PART OF THE S 1/2 NE 1/4 OF SECTION 27, TWP. 4N, RNG. 45E, B.M., TETON COUNTY, IDAHO, BEING FURTHER DESCRIBED AS: FROM THE NORTHEAST CORNER OF SAID SECTION 27, S 00\*15:38"W, 1328.76" FEET TO THE POINT OF BEGINNING; THENCE N 00\*15:38"W, 244.00 FEET TO A POINT; THENCE N 00\*15:38"E 244.00 FEET TO A POINT; THENCE N 00\*15:38"E 244.00 FEET TO A POINT; THENCE N 00\*15:38"E 244.00 FEET TO A POINT; THENCE S 09\*57'17"E, 23100 FEET TO THE POINT OF BEGINNING.

**CONTAINS 1.29 ACRES MORE OR LESS.** 

SUBJECT TO A COUNTY ROAD AND UTILITY EASEMENT ALONG THE EASTERN BOUNDARY OF DESCRIBED PROPERTY.

### DEED #191531 SURVEY #191533

A PORTION OF GOVERNMENT LOT 1 SECTION 7, TOWNSHIP 6 NORTH, RANGE 45 EAST, BOISE MERIDIAN, TETON COUNTY, IDAHO, BEING FURTHER DESCRIBED AS: COMMENCING AT THE NORTHWEST CORNER OF SAID SECTION 7, THENCE N 89°07'04"E, 256.00 FEET TO A POINT; THENCE SOUTH, 841.31 FEET TO A POINT; THENCE S 89°07'04"W, 261.78 FEET TO A POINT; THENCE N 00°23'38"E, 841.42 FEET TO THE POINT OF BEGINNING.

CONTAINS 5.00 ACRES MORE OR LESS.

### DEED #191532 SURVEY #191533

A PORTION OF GOVERNMENT LOT 1 SECTION 7, TOWNSHIP 6 NORTH, RANGE 45 EAST, BOISE MERIDIAN, TETON COUNTY, IDAHO, BEING FURTHER DESCRIBED AS: FROM THE NORTHWEST CORNER OF SAID SECTION 7, N 89°07'04"E, 256.00 FEET TO THE POINT OF BEGINNING; THENCE N 89°07'04"E, 1037.26 FEET TO A POINT; THENCE S 00°13'00"W, 841.37 FEET TO A POINT; THENCE S 89°07'04"W, 1034.08 FEET TO A POINT; THENCE NORTH. 841.31 FEET TO THE POINT OF BEGINNING.

CONTAINS 20.00 ACRES MORE OR LESS.

### **DEED** #191592

A part of Section 5, Township 5 North, Range 46 East, Boise Meridian, Teton County, Idaho, being further described as:

From the W1/4 Corner of said Section 5, S 89°43'39"E., 1319.46 feet along the south line of the NW1/4 and S 00°06'41"W., 383.75 feet to a point in a fence line and S 89°20'07"E., 323.22 feet along said fence line to the true point of beginning;

thence North 621.51 feet to a point;

thence East 322.00 feet to a point;

thence South 625-25 feet to a point in a fenceline;

thence N 89°20'07"W., 322.02 feet along said fenceline to the point of beginning.

SUBJECT TO AND TOGETHER WITH a road and utility easement across a part of Section 5, Township 5 North, Range 46 East, Boise Meridian, Teton County, Idaho, for ingress and egress to the parcel described above, and for the use of, but not limited to, electric, telephone, and cable ty utilities, being bounded by the following described lines: From the W 1/4 corner of said Section 5, thence S 89°43'39"E., 1319.46 feet along the south line of the NW 1/4 and thence N 00°06'41"E., 234.01 feet and thence East, 1287.58 feet to the true point of beginning;

thence South 30.00 feet to a point;

thence West, 913.62 feet to a point;

thence around a cul-de-sac easement, 314.16 feet along a 60.00 foot radius curve to the right, having a central angle of 300°00'00" and a chord bearing north, 60.00 feet to a point; thence East, 240.04 feet to a point;

thence North, 578.04 feet to a point;

thence around a cul-de-sac easement, 314.16 feet along a 60.00 foot radius curve to the right, having a central angle of 300°00'00" and a chord bearing East, 60.00 feet to a point; thence South, 578.04 feet to a point;

thence East, 613.58 feet to a point;

thence South, 30.00 feet to the point of beginning.

SOMETIMES known as Parcel 2 of Indian Ridge Development.

### DEED #191256 SURVEY #188843

#### PROPERTY DESCRIPTION

PARCEL 2 A PORTION OF THE NE 1/4 SW 1/4 MM 1/4 SECTION 11, TWP. 3N, RNG. 45E, B.M., TETON COUNTY, IDAHO, BEING FURTHER DESCRIBED AS: FROM THE NORTHEAST CORNER SW 1/4 MM 1/4 OF SAID SECTION 11, N 89\*39'32"W, 9.75 FEET ALONG THE 1/16 LINE TO A POINT AND SOUTH, 95.38 FEET TO THE POINT OF BEGINNING; THENCE SOUTH, 137.17 FEET FURTHER TO A POINT ON THE NORTH LINE OF THE RIGHT-OF-WAY OF STATE HIGHMAY 31; THENCE N 89\*57'39"W, 82.00 FEET ALONG THE RIGHT OF WAY OF STATE HIGHWAY 31 TO A POINT; THENCE NORTH, 137.17 FEET TO A POINT; THENCE S 89\*57'13"E, 82.00 FEET TO THE POINT OF BEGINNING.

CONTAINS 11,247 SQ. FT., (0.26 ACRES MORE OR LESS).

### DEED #191256 SURVEY #188843

#### **PROPERTY DESCRIPTION**

PARCEL 1 A PORTION OF THE NE 1/4 SW 1/4 NW 1/4 SECTION 11, TWP. 3N, RNG. 45E., B.M., TETON COUNTY, IDAHO, BEING FURTHER DESCRIBED AS: FROM THE NORTHEAST CORNER SW 1/4 NW 1/4 SAID SECTION 11, N 89\*39'32'W, 9.75 FEET ALONG THE 1/16 LINE TO THE POINT OF BEGINNING; THENCE SOUTH, 95.38 FEET TO A POINT; THENCE N 89\*57'13'W, 82.00 FEET TO A POINT; THENCE N 89\*57'13'W, 82.00 FEET TO A POINT; THENCE SOUTH, 137.17 FEET TO A POINT ON THE NORTH LINE OF THE RIGHT-OF-WAY OF STATE HIGHWAY 31; THENCE N 89\*57'39'W, 96.64 FEET ALONG THE RIGHT OF WAY OF STATE HIGHWAY 31 TO A POINT; THENCE N 00\*20'04'W, 233.50 FEET TO A POINT ON THE NORTH 1/16 LINE OF THE NE 1/4 SW 1/4 NW 1/4 OF SAID SECTION 11; THENCE S 09\*39'32''E, 180.00 FEET ALONG THE 1/16 LINE TO THE POINT OF BEGINNING.

CONTAINS 30,536 SQ. FT., (0.70 ACRES MORE OR LESS).

### SURVEY # 191548

#### PARCEL 1

PART OF THE NORTHWEST  $\frac{1}{4}$  OF THE NORTHWEST  $\frac{1}{4}$ SECTION 33, TOWNSHIP 6 NORTH, RANGE 45 EAST, BOISE MERIDIAN, TETON COUNTY IDAHO AND FURTHER DESCRIBED AS FOLLOWS.

BEGINNING AT THE NORTHWEST CORNER OF SECTION 33, THENCE S89°07'48"E 655.96 FEET TO THE POINT OF BEGINNING. THENCE S89°07'48"E 469.62 FEET TO THE WEST LINE OF GEOPON SUBDIVISION ,THEN ALONG SAID WEST LINE S00°28'45"W 27.42 FEET, THENCE S00°32'27"W 332.59 FEET, THENCE N89°15'21"W 469.76 FEET, THENCE N00°29'492"E 31.91 FEET, THENCE N00°29'49"E 299.65 FEET, THENCE N00°29'49"E 28.45 FEET TO THE POINT OF BEGINNING. THE ABOVE DESCRIBED PARCEL CONTAINS 3.88 ACRES.

# SURVEY #192279

### PARCEL 2

PART OF THE NORTHWEST  $\frac{1}{4}$  OF THE NORTHWEST  $\frac{1}{4}$ SECTION 33, TOWNSHIP 6 NORTH, RANGE 45 EAST, BOISE MERIDIAN, TETON COUNTY IDAHO AND FURTHER DESCRIBED AS FOLLOWS.

BEGINNING AT THE NORTHWEST CORNER OF SECTION 33, THENCE S89°07'48"E 655.96 FEET, THENCE S00°29'49"W 28.45 FEET, THENCE S00°29'49"W 299.65 FEET, THENCE S00°29'49"W 31.91 FEET TO THE POINT OF BEGINNING. THENCE S89°07'48"E 469.68 FEET TO THE WEST LINE OF GEOPON SUBDIVISION, THENCE ALONG SAID WEST LINE S00°27'27"W 548.25 FEET, THENCE S89°33'47"E 149.93 FEET, THENCE S00°28'07"W 82.90 FEET, THENCE N89°30'53"W 620.03 FEET, THENCE N00°29'49"E 634.17 FEET TO THE POINT OF BEGINNING. THE ABOVE DESCRIBED PARCEL CONTAINS 7.11 ACRES.

e.

### SURVEY #191549

#### LEGAL DESCRIPTION

PARCEL 1

PART OF THE NE<sup>1</sup>/<sub>4</sub> OF THE NW<sup>1</sup>/<sub>4</sub> AND A PORTION OF THE NW<sup>1</sup>/<sub>4</sub> OF THE NE<sup>1</sup>/<sub>4</sub> SECTION 33, TOWNSHIP 6 NORTH, RANGE 45 EAST, BOISE MERIDIAN, TETON COUNTY IDAHO AND FURTHER DESCRIBED AS FOLLOWS.

BEGINNING AT THE NORTHWEST CORNER OF SECTION 33, THENCE S89°07'48"E 1319.00 FEET TO THE POINT OF BEGINNING. THENCE 89°07'48"E 81.29 FEET, THENCE S84°16'58"E 550.64 FEET, THENCE S00°50'37"W 496.02 FEET, THENCE S89°28'21"E 803.96 FEET, THENCE S00°31'39"W 138.66 FEET, THENCE S17°19'50"E 82.49 FEET, THENCE N89°09'23"W 1465.33 FEET, THENCE N01°13'09"E 755.45 FEET TO THE POINT OF BEGINNING. THE ABOVE DESCRIBED PARCEL CONTAINS 14.66 ACRES:

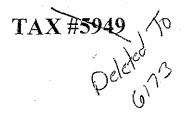
### SURVEY #191549

#### **LEGAL DESCRIPTION**

PARCEL 2

PART OF THE NE $\frac{1}{4}$  OF THE NW $\frac{1}{4}$  AND A POTRTION OF THE NW  $\frac{1}{4}$  OF THE NE  $\frac{1}{4}$  SECTION 33, TOWNSHIP 6 NORTH, RANGE 45 EAST, BOISE MERIDIAN, TETON COUNTY IDAHO AND FURTHER DESCRIBED AS FOLLOWS.


BEGINNING AT THE NORTHWEST CORNER OF SECTION 33, THENCE S89°07'48"E 1319.00 FEET, THENCE S89°07'48'E 81.29 FEET, THENCE S84°16'58"E 550.64 FEET TO THE POINT OF BEGINNING. THENCE S84°16'58"E 649.42 FFET, THENCE S29°53'39"E 305.05 FEET, THENCE S00°31'39"W 174.22 FEET, THENCE N89°28'21"W 803.96 FEET, THENCE N00°50'37"E 496.02 FEET TO THE POINT OF BEGINNING. THE ABOVE DESCRIBED PARCEL CONTAINS 8.03 ACRES



### DEED #191757 SURVEY #191**7**55

## **LEGAL DESCRIPTION PARCEL: 1**

BEGINNING AT THE SOUTH QUARTER CORNER OF SECTION 2, TOWNSHIP 6 NORTH, RANGE 45 EAST OF THE BOISE MERIDIAN, TETON COUNTY, IDAHO AND RUNNING THENCE S 89°31'33"E. 1371 23 FEET, THENCE N.0°28'27"E. 400:00 FEET TO THE TRUE POINT OF BEGINNING; THENCE N.0°28'27"E. 680:00 FEET; THENCE S 89°31'33"E. 326:00 FEET; THENCE S.0°28'27"W. 680:00 FEET; THENCE N.89°31'33"W. 326:00' TO THE POINT OF BEGINNING CONTAINING 5:089 ACRES



### DEED #191756 SURVEY #191**7**55

## **LEGAL DESCRIPTION PARCEL: 2**

BEGINNING AT THE SOUTH QUARTER CORNER OF SECTION 2, TOWNSHIP 6 NORTH, RANGE 45 EAST OF THE BOISE MERIDIAN, TETON COUNTY, IDAHO AND RUNNING THENCE S 89°31'33"E. 1371.23 FEET: THENCE N.0°28'27"E. 1080.00 FEET; THENCE S.89°31'33"E. 326.00 FEET TO THE TRUE POINT OF BEGINNING; THENCE S.89°31'33"E. 326.00 FEET; THENCE S.0°28'27"W. 680.00 FEET; THENCE N.89°31'33"W-326.00 THENCE N.0°28'27"E. 680.00 FEET TO THE POINT OF BEGINNING CONTAINING 5.089 ACRES.

## SURVEY # 191534

A parcel of land identified as PARCEL ONE and located in the southeast quarter of the northwest quarter of Section 2, Township 6 North, Range 45 East of the Boise Meridian, Teton County, Idaho and more particularly described as follows:

BEGINNING at the northeast corner of the southeast quarter of the northwest quarter (the center-north 1/16th corner) of said Section 2;

thence S00°18'18"W 630.79 feet along the east line of the northwest quarter of said Section 2 to a rebar with aluminum cap inscribed "NELSON ENGR. PLS 11543";

thence N82°18'32"W 714.11 feet to a rebar with aluminum cap inscribed "NELSON ENGR. PLS 11543";

thence N30°36'42"E 97.71 feet to a rebar with no cap;

thence N30°35'34"E 511.82 feet to a rebar with no cap;

thence N88°29'38"E 400.94 feet to the POINT OF BEGINNING.

This description contains 7.50 acres more or less.

The basis of bearing for this description is geodetic north derived from GPS measurements based on the WGS 84 coordinate system.

And subject to easements, rights-of-way, reservations, and restrictions, of sight and/or of record.

RESTRICTION: This is a one time only split of one parcel of land and this parcel cannot be split again under this provision.

## **SURVEY # 191534**

A parcel of land identified as PARCEL TWO and located in the southeast quarter of the northwest quarter of Section 2, Township 6 North, Range 45 East of the Boise Meridian, Teton County, Idaho and more particularly described as follows:

Commencing at the northeast corner of the southeast quarter of the northwest quarter (the center-north 1/16th corner) of said Section 2;

thence S00°18'18"W 630.79 feet along the east line of the northwest quarter of said Section 2 to a rebar with aluminum cap inscribed "NELSON ENGR. PLS 11543" and the POINT OF BEGINNING for this description;

thence continuing S00°18'18"W 134.00 feet along the east line of the northwest quarter of said Section 2 to a rebar with aluminum cap inscribed "NELSON ENGR. PLS 11543";

thence N89°25'03"W 416.57 feet to a rebar with aluminum cap inscribed "NELSON ENGR. PLS 11543";

thence S30°34'57"W 113.16 feet to a rebar with plastic cap inscribed "AW ENG 2860;

thence N89°25'03"W 422.58 feet to a rebar with aluminum cap inscribed "NELSON ENGR. PLS 11543";

thence N30°50'39"E 272.96 feet to a rebar with no cap;

thence N30°36'42"E 97.71 feet to a rebar with aluminum cap inscribed "NELSON ENGR. PLS 11543";

thence S82°18'32"E 714.11 feet to the POINT OF BEGINNING.

This description contains 4.18 acres more or less.

The basis of bearing for this description is geodetic north derived from GPS measurements based on the WGS 84 coordinate system.

And subject to easements, rights-of-way, reservations, and restrictions, of sight and/or of record.

RESTRICTION: This is a one time only split of one parcel of land and this parcel cannot be split again under this provision.

## SURVEY # 191534

A parcel of land located in the southeast quarter of the northwest quarter of Section 2, Township 6 North, Range 45 East of the Boise Meridian, Teton County, Idaho and more particularly described as follows:

Commencing at the northeast corner of the southeast quarter of the northwest quarter (the center-north 1/16th corner) of said Section 2;

Thence S00°18'18"W 764.79 feet along the east line of the northwest quarter of said Section 2 to a rebar with aluminum cap inscribed "NELSON ENGR. PLS 11543" and the POINT OF BEGINNING for this description;

thence continuing S00°18'18"W 98.00 feet along the east line of the northwest quarter of said Section 2 to a rebar with plastic cap inscribed "AW ENG 2860";

thence N89°25'03"W 473.63 feet to a rebar with plastic cap inscribed "AW ENG 2860";

thence N30°34'57"E 113.16 feet to a rebar with aluminum cap inscribed "NELSON ENGR. PLS 11543";

thence S89°25'03"E 416.57 feet to the POINT OF BEGINNING.

This description contains 1.00 acres more or less.

The basis of bearing for this description is geodetic north derived from GPS measurements based on the WGS 84 coordinate system.

And subject to easements, rights-of-way, reservations, and restrictions, of sight and/or of record.

## SURVEY # 191799

#### PARCEL ONE

A parcel of land located in the northwest quarter of the northeast quarter of Section 6, Township 5 North, Range 46 East of the Boise Meridian, Toton County, Idaho and more particularly described as follows:

BEGINNING at the north quarter corner of said Section 6 thence N89°42'09"E 347.41 feet along the north line of the northeast quarter of said Section 6;

thence \$00°09'11"W 314.06 feet;

thence S89°42'58"W 347.55 feet to the west line of the northeast quarter of said Section 6;

thence N00°10'46"E 313.98 fect along the west line of the northeast quarter of said Section 6 to the POINT OF BEGINNING.

LESS county road right-of-way.

This description contains 2.50 acres more or less.

The basis of bearing for this description is N89°42'09"E for the north line of the northeast quarter of said Section 6.

SUBJECT TO a 30-foot wide access and utility easement described as follows;

BEGINNING at the north quarter corner of said Section 6;

thence S00°10'46"W 313.98 feet along the west line of the northeast quarter of said Section 6;

thence N89°42'58"E 30.00 feet;

thence N00°10'46"E 313.98 feet;

thence S89°42'58"W 30.00 feet to the POINT OF BEGINNING for this description.

LESS county road right-of-way.

This description contains 0.43 acres more or less.

The basis of bearing for this description is N39°42'09"E for the north line of the northeast quarter of said Section 6.

## SURVEY # 191799

#### PARCEL TWO

A parcel of land located in the northwest quarter of the northeast quarter of Section 6, Township 5 North, Range 46 East of the Boise Meridian, Teton County, Idaho and more particularly described as follows:

COMMENCING at the north quarter corner of said Section 6;

thence S00°10'46"W 313.98 feet along the west line of the northeast quarter of said Section 6 to the POINT OF BEGINNING for this description;

thence continuing S00°10'46"W 313.98 feet along the west line of the northeast quarter of said Section 6;

thence N89°43'48"E 347.70 feet;

thence N00°09'11"E 314.06 feet;

thence \$89°42'58"W 347.55 feet to the POINT OF BEGINNING.

This description contains 2.50 acres more or less.

The basis of bearing for this description is N89°42'09"E for the north line of the northeast quarter of said Section 6.

TOGETHER WITH a 30-foot wide access and utility easement described as follows;

BEGINNING at the north quarter corner of said Section 6;

thence S00°10'46"W 313.98 feet along the west line of the northeast quarter of said Section 6;

thence N89°42'58"E 30.00 feet;

thence N00°10'46"E 313.98 feet;

thence \$89°42'58"W 30.00 feet to the POINT OF BEGINNING for this description.

LESS county road right-of-way.

This description contains 0.43 acres more or less.

The basis of bearing for this description is N89°42'09"E for the north line of the northeast quarter of said Section 6.

### **DEED** #191975

A Parcel of Land in the SW ¼ NE ¼ Section 25, Township 4 North, Range 45 East, Boise Meridian, Teton County, Idaho, being more particularly described as follows:

Beginning at a Point at the intersection of the north-south midsection line of said Section 25 and the thread of Fox Creek, which Point lies N00°31'15"W, 252.90 feet from the center one-quarter Corner of Said Section;

Thence along said north-south midsection line, N00°31'15"W, 340.03 feet to a point in the centerline of County Road 550 South;

Thence along said centerline, N81°27'14"E, 152.11 feet to a point;

Thence S00°31'28"E, 316.20 feet the thread of the channel of Fox Creek;

Thence along the thread of Fox Creek, S76°41'52"W, 45.40 feet to a point;

Thence along the thread of Fox Creek, N85°22'43"W, 45.42 feet to a point;

Thence along the thread of Fox Creek, S56°52'00"W, 72.53 feet the a Point of Beginning;

Containing 1.10 acres more or less.

Subject to a 30 foot wide county road and utility easement along the northern property line.

### DEED #147555 SURVEY #138445

A PART OF THE NW 1/4 NW 1/4 SECTION 27, TWP. 4N., BNG. 45E., B.M., TETON COUNTY, IDAHO, BEING FURTHER DESCRIBED AS; COMMENCING AT THE SW CORNER OF THE NW 1/4 NW 1/4 DF SAID SECTION 27: THENCE N 00'00'37"E. 411.02 FEET ALDNG THE WESTERN SECTION LINE OF SAID SECTION 27 TO A POINT: THENCE S 09'56'54"E, 529.90 FEET TO A POINT; THENCE S 00'00'37"W, 41T-02 FEET TO A POINT; THENCE S 00'00'37"W, 41T-02 FEET TO A POINT ON THE SOUTH LINE OF THE NN 1/4 NW 1/4 OF SAID SECTION 27: THENCE N 89'56'54"W, 529.90 FEET ALONG THE SOUTH LINE OF THE NW 1/4 NW 1/4 OF SAID SECTION 27 TO THE POINT OF BEBINNING.

CONTAINS 5.00 ACRES. NORE OR LESS.

SUBJECT TO A 40 FOOT ROAD AND UTILITY EASEMENT ALCOND THE WESTERN PROPERTY LINE.

### DEED #138446 SURVEY #138445

A PART OF THE N 1/2 Nº 1/4 SECTION 27, TWP. AN., RNG. 45E. B.M., TETON COUNTY, IDAHO, BEING FURTHER DESCRIBED AS: COMMENCING AT THE SE CORNER OF THE NE 1/4 AW 1/4 OF SAID SECTION 27: THENCE N 89°56'54°W, 2119.16 FEET ALONG THE SOUTH LINE OF THE N 1/2 NW 1/4 OF SAID SECTION 27 TO A POINT: THENCE N 00°00'37°E, 411,02 FEET TO A POINT: THENCE S 89°56'54°E, 2120.05 FEET TO A POINT; THENCE S 89°56'54°E, 2120.05 FEET TO A POINT; THENCE S 00°00'37°K, 411,02 FEET TO A POINT ON THE EAST LINE OF THE NW 1/4 OF SAID SECTION 27; THENCE S 00°08'03°W, 411,02 FEET ALONG THE EAST LINE OF THE NW 1/4 OF SAID SECTION 27 TO THE POINT OF BEGINNING.

CONTAINS 20.00 ACRES, MORE OR LESS.

# DEED #192212 SURVEY #192214

#### **PROPERTY DESCRIPTION**

PARCEL 1

GOVERNMENT LOTS 1, 2, AND THE N 1/2 N 1/2 GOVERNMENT LOT 3 SECTION 19, TWP. 4.N., RNG. 45E., B.M., TETON COUNTY, IDAHO, BEING FURTHER DESCRIBED AS: COMMENCING AT THE NORTHWEST CORNER OF SAID SECTION 19, THENCE S 89\*58'27"E, 1324.41 FEET TO A POINT; THENCE S 00\*08'34 "W, 2649.04 FEET TO A POINT; THENCE S 00\*08'34 "W, 2649.04 FEET TO A POINT; THENCE S 00\*16'32"W, 331.85 FEET TO A POINT; THENCE N 89\*53'19"W, 1330.26 FEET TO A POINT; THENCE N 00\*30'21"E, 332.03 FEET TO A POINT; THENCE N 00\*14'26"E, 2646.90 FEET TO THE POINT OF BEGINNING.

CONTAINS 90.75 ACRES MORE OR LESS.

SUBJECT TO A 30 FOOT COUNTY ROAD AND UTILITY EASEMENT ALONG THE NORTHERN BOUNDARY OF SAID PROPERTY. TOGETHER WITH AND SUBJECT TO A 35 FOOT ROAD AND UTILITY EASEMENT DESCRIBED IN INSTRUMENT# 121261.

### DEED SURVEY #187875

#### **PROPERTY DESCRIPTION**

PART OF THE S 1/2 NE 1/4 OF SECTION 27, TWP. 4N., RNG. 45E., B.M., TETON COUNTY, IDAHO, BEING FURTHER DESCRIBED AS: FROM THE NORTHEAST CORNER OF SAID SECTION 27, S 00°15'38"W, 1572.76 FEET TO THE POINT OF BEGINNING; THENCE S 00°15'38"W, 420.38 FEET TO A POINT; THENCE S 00°15'38"W, 420.38 FEET TO A POINT; THENCE S 00°11'51"W, 663.56 FEET TO A POINT; THENCE S 00°11'51"W, 663.56 FEET TO A POINT; THENCE S 00°10'03"E, 225.00 FEET TO A POINT; THENCE N 89°53'02"W, 1129.43 FEET TO A POINT; THENCE N 89°53'02"W, 193.60 FEET TO A POINT; THENCE N 89°53'02"W, 193.60 FEET TO A POINT; THENCE N 89°53'02"W, 193.60 FEET TO A POINT; THENCE S 89°57'17"E, 2417.98 FEET TO A POINT; THENCE S 89°57'17"E, 24100 FEET TO A POINT; THENCE S 89°57'17"E, 231.00 FEET TO A POINT;

CONTAINS 58.19 ACRES MORE OR LESS.

SUBJECT TO A COUNTY ROAD AND UTILITY EASEMENT ALONG THE EASTERN AND SOUTHERN BOUNDARIES OF DESCRIBED PROPERTY.



## DEED #188422 SURVEY #119354

#### PARCEL 2

A PORTION OF THE NE 1/4 NE 1/4 SECTION 7, TWP. 6N., RNG. 46E., B.M., TETON COUNTY, IDAHO, BEGIN FURTHER DESCRIBED AS; FROM THE N 1/4 CORNER OF SAID SECTION 7, N 89 28'17"E, 1469.58 FEET ALONG THE NORTH SECTION LINE TO THE TRUE POINT OF BEGINNING; THENCE N 85 28'17"E, 824.77 FEET ALONG THE NORTH SECTION LINE TO A POINT ON THE WARD PROPERTY CORNER; THENCE SOUTH, 390.00 FEET ALONG WARD PROPERY LINE TO A POINT:

THENCE S 17 55'41 W, 848.19 FEET TO A POINT:

THENCE WEST. 413.92 FEET MORE OR LESS ALONG BADGER CREEK TO A POINT:

THENCE N 56 07 41 W. 180.33 FEET TO A POINT:

THENGE NORTH, 1088.89 FEET TO THE POINT OF BEGINNING: CONTAINS 20.00 AGRES MORE OR LESS.

SUBJECT TO A COUNTY ROAD AND UTILITY EASEMENT ALONG THE NORTHERN PROPERTY LINE.

## DEED #192062 SURVEY #119354

#### PARCEL 4

A PORTION OF THE N 1/2 SECTION 7. TWP. 6N., RNG. 45E., B.M., TETON COUNTY, IDAHO, BEING DESCRIBED AS:

FROM THE N 1/4 OF SAID SECTION 7. S 89 28'17 W. 130.65 FEET ALONG THE NORTH SECTION LINE TO THE TRUE POINT OF BEGINNING:

THENCE S 56° 07'41"E. 193.35 FEET TO A POINT MORE OR LESS ON BADGER CREEK: THENCE S 01°52'10"W. 1211.40 FEET TO A POINT, THE SE CORNER NE 1/4 NW 1/4: THENCE S 89° 28'43"W, 651.18 FEET ALONG THE SOUTH LINE OF THE NE 1/4 NW 1/4 TO A POINT:

THENCE N 00° 29'41 E. 1319.71 FEET TO A POINT ON THE NORTH SECTION LINE: THENCE N 89° 28'47'E. 518.75 FEET TO THE POINT OF BEGINNING. CONTAINS 20.00 ACRES MORE OR LESS.

SUBJECT TO A COUNTY ROAD AND UTILITY EASEMENT ALONG THE NORTHERN PROPERTY LINE.

## SURVEY #119354

# PARCEL 5

10

THE WESTERN 20 ACRES OF THE NE 1/4 NW 1/4 SECTION 7. TWP. 6N., RNG. 45E.. B.M., TETON COUNTY, IDAHO, BEING FURTHER DESCRIBED: BEGINNING AT THE NW CORNER OF SAID NE 1/4 NW 1/4; THENCE N 89°28'17"E, 660.27 FEET ALONG THE NORTH SECTION LINE TO A POINT: THENCE S 00°29'41"W, 1319.71 FEET TO A POINT ON THE SOUTH LINE OF THE NE 1/4 NW 1/4: THENCE S 89°28'43"W, 660.27 FEET TO A POINT. THE SW CORNER NE 1/4 NW 1/4: THENCE S 00°29'41"E, 1319.63 FEET TO THE POINT OF BEGINNING. CONTAINS 20.00 ACRES MORE OR LESS. SUBJECT TO A COUNTY ROAD AND UTILITY EASEMENT ALONG THE NORTHERN PROPERTY LINE.

HERE SHOW

370

ð

## SURVEY #119354

#### PARCEL 8

A PORTION OF THE NE 1/4 NE 1/4 SECTION 7. TWP. 6N., RNG. 45E., B.M., TETON COUNTY. IDAHO, BEING FURTHER DESCRIBED AS: FROM THE NORTHEAST CORNER OF SAID SECTION 7, SOUTH 1200.00 FEET AND WEST 40.40 FEET TO THE POINT OF BEGINNING: THENCE S 01°11'31"W. 474.12 FEET ALONG STATE HIGHWAY 32 RIGHT-OF-WAY LINE TO A POINT; THENCE N 80°29'07"W, 571.27 FEET ALONG EXISTING FENCE LINE TO A POINT; THENCE N 04°23'38"E. 460.27 FEET TO A POINT; THENCE N 04°23'38"E. 460.27 FEET TO A POINT; THENCE EAST, 545.67 FEET TO THE POINT OF BEGINNING. CONTAINS 5.98 ACRES MORE OR LESS. SUBJECT TO A 60 FOOT ROAD AND UTILITY EASEMENT ALONG THE SOUTHERN PROPERTY LINE.

# DEED #192213 SURVEY #192214

### **PROPERTY DESCRIPTION**

### PARCEL 2

PART OF THE S 1/2 N 1/2 GOVERNMENT LOT 3 SECTION 19, TWP. 4N, RNG. 45E., B.M., TETON COUNTY, IDAHO, BEING FURTHER DESCRIBED AS: FROM THE WEST QUARTER CORNER OF SAID SECTION 19, S 00°30'21"W, 332.03 FEET AND S 89°53'19" E, 765.13 FEET TO THE POINT OF BEGINNING; THENCE S 89° 53'19"E, 565.13 FEET TO A POINT; THENCE S 00°16'32"W, 331.85 FEET TO A POINT; THENCE N 82°53'45"W, 565.79 FEET TO A POINT; THENCE N 00°23'26"E, 331.92 FEET TO THE POINT OF BEGINNING.

CONTAINS 4.31 ACRES MORE OR LESS.

TOGETHER WITH AND SUBJECT TO A 35 FOOT ROAD AND UTILITY EASEMENT DESCRIBED IN INSTRUMENT# 121261.

## **DEED** #192334

#### Description:

An approximately 3.0 acre parcel of ground lying in the W ½ W ½ of the E ½ NW ¼ of Section 12, Township 4 North, Range 44 East, B.M., Teton County, Idaho.

Being described as follows;

Commencing at the NW Corner of the SE ¼ NW ¼ of said Section 12, being the point of beginning; thence N 00°17'30"E, 75.57 feet, along the West line of said SW ¼ NE ¼ NW ¼ point; thence S 88°41'52"E, 360.05 feet along the centerline of the county road; thence S 00° 17'30"W, 360.00 feet; thence West, 360.00 feet; thence N 00°17'30" E, 292.62 feet more or less to the point of beginning.

#### DEED #189039

A parcel of land located in Government Lot one of Section 29, the northeast quarter of the northwest quarter of Section 29, the south half of Government Lot four of Section 20 and the southeast quarter of the southwest quarter of Section 20, Township 5 North, Range 46 East of the Boise Meridian, Teton County, Idaho and more particularly described as follows:

BEGINNING at the northeast corner of said Section 29, said corner is marked with a rebar and 2 inch aluminum cap (illegible);

Thence S00°27'38"E 121.27 feet along the east line of said Government Lot one of Section 29 to a 5/8 inch rebar with aluminum cap inscribed NELSON ENGR PLS 11543; Thence N89°55'10"W 660.82 feet to a 5/8 inch rebar with aluminum cap inscribed NELSON

ENGR PLS 11543;

Thence S00°27'38"E 503.93 feet to a 5/8 inch rebar with aluminum cap inscribed NELSON ENGR PLS 11543;

Thence N89°49'37"W 1,277.94 feet to a 5/8 inch rebar with aluminum cap inscribed NELSON ENGR PLS 11543;

Thence NO0°27'35"W 622.63 feet to the north line of said Section 29 and a  $\frac{1}{2}$  inch rebar with no cap;

Thence continuing N00°27'35"W 289.23 feet to a 1/2 inch rebar with no cap;

Thence S89°55'10"E 1,938.76 feet to a ½ inch rebar with no cap and the east line of said Government Lot 4 of Section 20;

Thence S00°27'14"E 288.73 feet along the east line of said Government Lot 4 of Section 20 to the POINT OF BEGINNING.

The basis of bearing for this description is N00°27'38"W for the east line of said Government Lot one of said Section 29.

0.265 cfs of Water Rights No 22-13215 and 0.478 cfs of Water Right No. 22-13216 for the combined irrigation of 30 acres of land.

Together with a right-of-way and easement to use the Waddell ditch to transport the water diverted under the above described water rights to the above described property.

### DEED #192260

#### Approximate acreage: 7.65 acres

Description:

A parcel of land located in Government Lot one of Section 29, Township 5 North, Range 46 East of the Bolse Meridian, Teton County, Idaho and more particularly described as follows:

Commencing at the northeast corner of said Section 29, said corner is marked with a rebar and 2 inch aluminum cap (illegible);

Thence S00°27'38"E 121.27 feet along the east line of said Government Lot one to a 5/8 inch rebar with aluminum cap Inscribed "NELSON ENGR PLS 11543" and the POINT OF BEGINNING for this description;

Thence N89°55'10"W 660.82 feet to a 5/8 inch rebar with aluminum cap inscribed "NELSON ENGR PLS 11543";

Thence S00°27'38"E 503.93 feet to a 5/8 inch rebar with aluminum cap inscribed "NELSON ENGR PLS 11543";

Thence S89°49'37"E 660.83 feet to a 5/8 inch rebar with aluminum cap inscribed "NELSON ENGR PLS 11543" and the east line of said Government Lot one;

Thence N00°27'38"W 504.99 feet along the east line of said Government Lot one to the POINT OF BEGINNING.

This description contains 7.65 acres more or less.

The basis of bearing for this description is N00°27'38"W for the east line of said Government Lot one of said Section 29.

. )

# TAX #5969

# Approximate acreage: 4.698 acres

A parcel of land located in the south half of Government Lot one of Section 29 and the northeast quarter of the northwest quarter of Section 29, Township 5 North, Range 46 East of the Boise Meridian, Teton County, Idaho and more particularly described as follows:

Commencing at the Northeast corner of said Section 29, said corner is marked with a rebar and 2 inch aluminum cap (illegible);

Thence S00°27'38"E 626.26 feet along the east line of said Government Lot one to a 5/8inch rebar with aluminum cap inscribed "NELSON ENGR PLS 11543" and the POINT OF BEGINNING for this description;

Thence N89°49'37"W 1,938.77 feet to a 5/8 inch rebar with aluminum cap inscribed "NELSON ENGR PLS 11543";

Thence S00°27'33"E 107.01 feet to a ½ inch rebar with plastic cap;

Thence S89°55'01"E 1,938.75 feet to a bent rebar and the east line of said Government Lot one;

Thence N00°27'38"W 104.14 feet along the east line of said Government Lot one to the POINT OF BEGINNING.

This description contains 4.698 acres more or less.

The basis of bearing for this description is N00°27'38"W for the east line of said Government Lot one of said Section 29.

Together with all improvements and appurtenances.

### **DEED #193042**

#### EXHIBIT "A"

Seginning at a point that is South 89\*41\*27" East 1907.22 feet from the Southwest cornor of the Morthwest Quarter of Section 15, Township 3 North, Range 45 East, Boise Meridian, Teton County, Idaho, and running thence South 89\*41'27" East 405.37 feet; thence North 0\*00'28" Meat 660.26 feet; thence South 89\*41'56" East 330.35 feet to a point on the East line of said Northwest Quarter; thence North 0\*00'24" West 825.31 feet along said East line; thence North 89\*42'25" Meat 735.60 feet; thence South 0\*00'32" East 1485.40 feet to the point of beginning.

Subject to an easement 20 feet wide, the center line described as follows: Beginning'at a point 70 rods South of the Northeast corner of the Northwest Quarter of Section 15. Township 3 Worth. Range 45 East. foise Meridian, and running thence South 50 rods to the Northeast corner of the E1/2521/2521/4941/4 of said Section 15.

## DEED #151359

Section 5: Section 5: Section 5 and located in the S<sup>1</sup>/<sub>2</sub> of said Section 5 described as follows: Beginning at the W<sup>1</sup>/<sub>4</sub> section corner of said Section 5; thence S2°21'16"W, on the West section line of said Section 5, 145.00 feet; thence leaving said section line S89°35'45"E, parallel with the E-W centerline of said Section 5, 5209.00 feet to a point on the East section line of said Section 5; thence N2°37'50"E, on said East section line 145.00 feet to the E<sup>1</sup>/<sub>4</sub> section corner of said Section 5; thence N89°35'45"W, on the E-W centerline of said Section 5, 5209.70 feet to the point of beginning.

TAX # 5972

DEED # INSTR# 193035 A Parcel of Land Situated in Teton County, State of Idaho, Township 6 North, Range 46 East of the Boise Meridian, Section 19, More Particularly Described as Follows: Beginning at the Northeast Corner of Section 19, Township 6 North, Range 46 East, B.M.

Thence S89°39'39"W for a Distance of 2634.24 Feet to the North Quarter (N1/4) Corner of said Section 19;

Thence S00°14'31"W for a Distance of 1313.75 Feet to the Northwest Corner of the Southwest Quarter (SW1/4) of the Northeast Quarter (NE1/4) of said Section 19, said point also being the True Point of Beginning.

Thence N89°47'17"E along the North line of said Southwest Quarter (SW1/4) for a Distance of 495.50 Feet;

Thence S00°12'44"E for a Distance of 177.00 Feet;

Thence S40°35'27"E for a Distance of 276.85 Feet to the Centerline of the Dry Ridge Read;

Thence S49°30'00"W along the Centerline of the Dry Ridge Road for a Distance of 194.00 Feet;

Thence S58°50'00"W along the Centerline of the Dry Ridge Road for a Distance of 180.00 Feet, said point being the beginning of a Curve Left, Delta = 36 °52'17" Radius = 370.00' Arc = 238.11' for a Chord Distance of 234.02 Feet and a Chord Bearing of S46°08'16"W;

Thence S20°00'00"W along the Centerline of the Dry Ridge Road for a Distance of 85.00 Feet;

Thence S17°30'00"W along the Centerline of the Dry Ridge Road for a Distance of 211.00 Feet;

Thence S15°00'00"W along the Centerline of the Dry Ridge Road for a Distance of 125.00 Feet;

Thence S29°25'00"W along the Centerline of the Dry Ridge Road for a Distance of 75.00 Feet;

Thence  $335^{\circ}00'00''W$  along the Centerline of the Dry Ridge Road for a Distance of 77.00 Feet to a point on the South line of the Northeast Quarter (NE1/4) of said Section 19:

Thence \$89°54'55"W along said South line for a Distance of 23.56 Feet to the Center of Section 19;

Thence N00°14'31"E along the West line of the Northeast Quarter (NE1/4) of said Section 19 for a Distance of 1313.75 Feet to the True Point of Beginning, Containing 10.42 Acres More or Less.

Subject to: Easements and Right-of-Ways for highways, roads, ditches, canals, power poles, and transmission lines as they exist.

Subject to: A 20 Foot Ingress/Egress and Utility Easement the Centerline More Particularly Described as Follows: Beginning at the Northeast Corner of Section 19. Township 6 North, Range 46 East, B.M.

19, Township 6 North, Range 45 East, B.M. Thence \$89'39'39''W for a Distance of 2634.24 Feet to the North Quarter (N1/4) Corner of said Section 19;

Thence S00°14'31"W for a Distance of 2627.50 Feet to the Center of said Section 19;

Thence N89°54'55"E along the South line of the Northeast Quarter (NE1/4) of said Section 19 for a Distance of 23.56 Feet to the Centerline of the Dry Ridge Road:

Thence N35°00'00"E along the Centerline of the Dry Ridge Road for a Distance of 77.00 Feet;

Thence N29°25'00"E along the Centerline of the Dry Ridge Road for a Distance of 75.00 Feet to the True Point of Beginning;

Thence N68°00'00"W for a Distance of 55.00 Feet; Thence N48°00'00"W for a Distance of 30.00 Feet; Thence N20°30'00"W for a Distance of 35.00 Feet; Thence N05°00'00"W for a Distance of 40.00 Feet; Thence N01°00'00"E for a Distance of 85.00 Feet; Thence N06°30'00''E for a Distance of 65.00 Feet; Thence N13°00'00"E for a Distance of 50.00 Feet, Thence N21°30'00'E for a Distance of 275.00 Feet; Thence N09°30'00"E for a Distance of 100.00 Feet; Thence N08°45'00"E for a Distance of 80.00 Feet, Thence N20°00'00"E for a Distance of 50.00 Feet; Thence N34°45'00'E for a Distance of 180.00 Feet, Thence N40°00'00'E for a Distance of 100.00 Feet, Thence N67°30'00"E for a Distance of 100.00 Peet, Thence N\$1°00'00"E for a Distance of 60.80 Feet to the end of said 20 foot Ingress/Egress and Utility Easement. Subject to: A 90 Foot Utility Easement Described as Follows: Beginning at the Northeast Corner of Section 19, Township 6 North, Range 46 East, B.M. Thence S89°39'39"W for a Distance of 2634.24 Feet to the North Quarter (N1/4)

Corner of said Section 19; Thence S00°14'31"W for a Distance of 1313.75 Feet to the Northwest Corner of the Southwest Ouarter (SW1/4) of the Northeast Ouarter (NE1/4) of said Section

### DEED # INSTR# 193035

#### Parcel 2

A Parcel of Land Situated in Teton County, State of Idaho, Township 6 North, Range 46 East of the Boise Meridian, Section 19, More Particularly Described as Follows: Beginning at the Northeast Corner of Section

19, Township 6 North, Range 46 East, B.M. Thence S89°39'39"W for a Distance of 2634.24 Feet to the North Quarter (N1/4) Corner of said Section 19; Thence S00°14'31"W for a Distance of 1313.75 Feet to the Northwest Corner of the Southwest Quarter

(SW1/4) of the Northeast Quarter (NE1/4) of said Section 19; Thence N89°4717"E along the North line of said Southwest Quarter (SW1/4) for a Distance of 495.50 Feet, said point also being the True Point of Beginning.

Thence N89°47'17"B along said North line for a Distance of 642.23 Feet to the Centerline of the Dry Ridge Road:

Thence S65°52'30"W along the Centerline of the Dry Ridge Road for a Distance of 66.46 Feet; Thence S55°50'00"W along the Centerline of the Dry Ridge Road for a Distance of 75.00 Feet; Thence S49°00'00"W along the Centerline of the Dry Ridge Road for a Distance of 95.50 Feet; Thence S45°00'00"W along the Centerline of the Dry Ridge Road for a Distance of 290.00 Feet; Thence S49°30'00"W along the Centerline of the Dry Ridge Road for a Distance of 81.00 Feet;

Thence N40°35'27"W for a Distance of 276.85 Feet;

Thence N00°12'44"W for a Distance of 177.00 Feet to the True Point of Beginning, Containing 3.03 Acres More or Less.

Subject to: Easements and Right-of-Ways for highways, roads, ditches, canals, power poles, and transmission lines as they exist.

Together with: A 20 Foot Ingress/Egress and Utility Easement the Centerline More Particularly Described as

Fogenner with: A 20 Foot ingress/Egress and Outily Easement the Centerinte where Particularly Described as Follows: Beginning at the Northeast Corner of Section 19, Township 6 North, Range 46 East, B.M. Thence S89°39'39'W for a Distance of 2634.24 Feet to the North Quarter (NI/4) Corner of said Section 19; Thence S00°14'31'W for a Distance of 2627.50 Feet to the Center of said Section 19; Thence N89°54'55''E along the South line of the Northeast Quarter (NE1/4) of said Section 19 for a Distance of 23.56 Feet to the Centerline of the Dry Ridge Road; Thence N39°00''E along the Centerline of the Dry Ridge Road for a Distance of 77.00 Feet; Thence N29°25'00''E along the Centerline of the Dry Ridge Road for a Distance of 75.00 Feet to the True Parity of Residence

Point of Beginning;

Thence N68°00/00"W for a Distance of 55.00 Feet:

TIME	1100 00.00 44	HOT & LATSTRIKE VI JJ.VU I VVI,	
Thence	N48°00'00"W	for a Distance of 30.00 Feet;	
Thence	N20°30'00"W	for a Distance of 35.00 Feet;	
Thence	N05°00'00"W	for a Distance of 40.00 Feet;	
Thence	N01°00'00"E	for a Distance of 85.00 Feet;	
Thence	N06°30'00"E	for a Distance of 65.00 Feet;	
Thence	N13°00'00"E	for a Distance of 50.00 Feet;	
Thence	N21°30'00"E	for a Distance of 275.00 Feet;	
Thence	N09°30'00"E	for a Distance of 100.00 Feet;	
Thence	N08°45'00"E	for a Distance of 80.00 Feet;	
Thence	N20°00'00"E	for a Distance of 50.00 Feet;	
Thence	N34°45'00"E	for a Distance of 180.00 Feet;	
Thence	N40°00'00"E	for a Distance of 100.00 Feet:	

Thence N67°30'00"E for a Distance of 100.00 Feet;

Thence N81°00'00"E for a Distance of 60.80 Feet to the end of said 20 foot Ingress/Egress and Utility Easement.

Together with: A 90 Foot Utility Easement Described as Follows: Beginning at the Northeast Corner of Section 19, Township 6 North, Range 46 East, B.M.

Thence \$89°39'39"W for a Distance of 2634.24 Feet to the North Quarter (N1/4) Corner of said Section 19; Thence S00°14'31"W for a Distance of 1313.75 Feet to the Northwest Corner of the Southwest Quarter (SW1/4) of the Northeast Quarter (NE1/4) of said Section 19;

Thence N89°47'17"E along the North line of said Southwest Quarter (SW1/4) for a Distance of 405.50 Feet to the True Point of Beginning. Thence N89°47'17"E along said North line for a Distance of 90.00 Feet; Thence S00°12'44"E for a Distance of 122.71 Feet; Thence S81°00'00"W for a Distance of 60.80 Feet;

Thence S67°30'00"W for a Distance of 32.33 Feet;

Thence N00°12'44"W for a Distance of 144.26 Feet to the True Point of Beginning.

# DEED #192567 SURVEY #193063

#### PARCEL ONE

A parcel of land being a portion of that deed described in instrument # 96842 on file in the Teton County Clerk's Office, Teton County, Idaho and located in the south half of Section 16, the northeast quarter of Section 20 and the northwest quarter of the northwest quarter of Section 21, Township 7 North, Range 44 East of the Boise Meridian, Teton County, Idaho and more particularly described as follows:

BEGINNING at the southwest corner of said Section 16, said corner is marked with a Bureau of Reclamation brass cap; thence N00°49'00"W 1,313.22 feet along the west line of the southwest quarter of said Section 16; thence the following courses:

- 1. N89°45'47"E 1,316.26 feet;
- 2. S70°00'55"E 1,978.95 feet;
- 3. S40°04'13"W 739.38 feet;
- 4. S86°19'15"W 1,224.00 feet;
- 5. N69°47'28W 660.29 feet;
- 6. S40°00'00"W 1,100.00 feet;
- 7. S62°40'39"W 991.41 feet;
- 8. S00°19'47"W 1,556.44 feet;
- 9. S89°38'38"W 450.00 feet;
- 10. N00°23'11"E 2,626.75 feet;

11. N89°40'52"E 1,188.86 feet more or less to the POINT OF BEGINNING.

This description contains 121.97 acres more or less.

The basis of bearing for this description is N00°49'00"W for the west line of the southwest quarter of said Section 16.

<u>TOGETHER WITH</u> a thirty-foot wide easement for access and utilities, the southerly line of which is parallel and coincident with the following described line:

# DEED #192568 SURVEY #193063

#### PARCEL TWO

A parcel of land being a portion of that deed described in instrument # 96842 on file in the Teton County Clerk's Office, Teton County, Idaho and located in Section 16, Township 7 North, Range 44 East of the Boise Meridian, Teton County, Idaho and more particularly described as follows:

Commencing at the south quarter corner of said Section 16, said corner is marked with a Bureau of Reclamation brass cap; thence N40°02'13"E 824.34 feet to the POINT OF BEGINNING; thence the following courses:

- 1. N70°00'55"W 1,978.95 feet;
- 2. N00°41'52"W 1,313.70 feet;
- 3. N89°44'30"E 1,318.99 feet;
- 4. N00°34'44"W 1,314.18 feet;
- 5. S41°47'28"E 3,027.23 feet;
- 6. N89°46'30"W 465.31 feet;
- 7. S45°08'26"W 820.11 feet;

8. S40°04'13"W 622.42 feet to the POINT OF BEGINNING.

This description contains 121.97 acres more or less.

The basis of bearing for this description is N89°45'32"E for the south line of the southeast quarter of said Section 16.

<u>SUBJECT TO</u> a thirty-foot wide easement for access and utilities, the southerly line of which is parallel and coincident with the following described line:

COMMENCING at the south quarter corner of said Section 16, said corner is marked with a Bureau of Reclamation brass cap; thence N40°02'13"E 824.34 feet to the POINT OF BEGINNING; thence the following courses:

1. N40°04'13"E 622.42 feet;

# DEED #192566 SURVEY #193063

#### PARCEL THREE

A parcel of land being a portion of that deed described in instrument # 96842 on file in the Teton County Clerk's Office, Teton County, Idaho and located in the east half of Section 16 and the west half of Section 15, Township 7 North, Range 44 East of the Boise Meridian, Teton County, Idaho and more particularly described as follows:

COMMENCING at the east quarter corner of said Section 16, said corner is marked with a Bureau of Reclamation brass cap; thence N00°20'28"W 1,315.12 feet to the POINT OF BEGINNING; thence the following courses:

- 1. \$18°36'47"E 2,560.59 feet;
- 2: \$59°10'00"W 65.00 feet;
- 3. S54°00'00"W 771.43 feet;
- 4. S70°15'00"W 535.08 feet;
- 5. N16°55'39"W 861.57 feet;
- 6. N89°46'30"W 8.91 feet;
- 7. N41°47'28"W 3,027.23 feet;
- 8. N89°43'13"E 2,643.42 feet to the POINT OF BEGINNING.

This description contains 121.97 acres more or less.

The basis of bearing for this description is N00°20'27"W for the east line of the southeast quarter of said Section 16.

<u>SUBJECT TO</u> a thirty-foot wide easement for access and utilities, the southerly line of which is parallel and coincident with the following described line:

COMMENCING at the east quarter corner of said Section 16, said corner is marked with a Bureau of Reclamation brass cap; thence S33°34'34"W 1,146.07 feet to the POINT OF BEGINNING; thence the following courses:

1. S89°46'30"E 8.91 feet;

# DEED #192569 SURVEY #193063

#### PARCEL FOUR

A parcel of land being a portion of that deed described in instrument # 96842 on file in the Teton County Clerk's Office, Teton County, Idaho and located in Section 15, Township 7 North, Range 44 East of the Boise Meridian, Teton County, Idaho and more particularly described as follows:

Commencing at the west quarter corner of said Section 15, said corner is marked with a Bureau of Reclamation brass cap; thence S36°03'45"E 1,375.06 feet to the POINT OF BEGINNING; thence the following courses:

- 1. N18°36'47"W 2,560.59 feet;
- 2. N89°26'40"E 2,666.75 feet;
- 3. S00°10'24"E 1,291.61 feet;
- 4. N88°45'27"E 2,012.94 feet;
- 5. S74°50'01"W 3,317.98 feet;
- 6. S66°30'00"W 399.75 feet;
- 7. S59°10'00"W 345.54 feet to the POINT OF BEGINNING.

This description contains 121.97 acres more or less.

The basis of bearing for this description is N00°20'27"W for the west line of the southwest quarter of said Section 15.

<u>SUBJECT TO</u> a thirty-foot wide easement for access and utilities, the southerly line of which is parallel and coincident with the following described line:

COMMENCING at the west quarter corner of said Section 15, said corner is marked with a Bureau of Reclamation brass cap; thence S36°03'45"E 1,375.06 feet to the POINT OF BEGINNING; thence the following courses:

- 1. N59°10'00"E 345.54 feet;
- 2. N66°30'00"E 399.75 feet;
- 3. N74°50'01"E 3,317.98 feet.

# DEED #192672 SURVEY #192673

PARCEL

THE E 1/2 NW 1/4 NW 1/4, SEC. 14, TWP. 6 N., RNG. 44E., B.M., TETON COUNTY, IDAHO. CONTAINS 20.02 ACRES MORE OR LESS.

SUBJECT TO A 30 FOOT COUNTY ROAD AND UTILITY EASEMENT ACROSS THE NORTH BOUNDARY. SUBJECT TO A 50 FOOT WIDE ROAD AND UTILITY EASEMENT ACROSS THE WEST BOUNDARY.

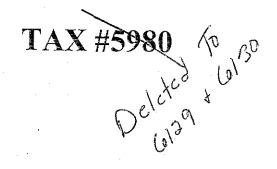
# DEED #192671 SURVEY #192673

PARCEL 2

THE E 1/2 SW 1/4 NW 1/4. SEC. 14. TWP. 6 N. RNG. 44E. B.M.. TETON COUNTY. IDAHO

CONTAINS 20.03 ACRES MORE OR LESS.

TOGETHER WITH A 50 FOOT WIDE ROAD AND UTILITY EASEMENT RUNNING FROM THE NORTHWEST CORNER OF SAID PROPERTY. N 0'01'48"W. 1321.83 FEET: THENCE EAST 50.00 FEET: THENCE S 00'01'48"E. 1321.83 FEET: THENCE WEST 50.00 FEET TO THE POINT OF BEGINNING.



# DEED #193213 SURVEY #193153

#### **PROPERTY DESCRIPTION**

THE SE 1/4 OF THE SW 1/4 OF SECTION 27, TWP. 4N., RNG. 45E., B.M., TETON COUNTY, IDAHO, BEING FURTHER DESCRIBED AS: FROM THE SOUTH 1/4 CORNER OF SAID SECTION 27, N 89°42'38"W, 580.87 FEET TO THE POINT OF BEGINNING: THENCE N 89°42'38"W, 733.14 FEET TO A POINT; THENCE N 05-20-01"E, 1329.24 FEET TO A POINT; THENCE \$ 89°45'16"E, 1193.52 FEET TO A POINT; THENCE S 00°08'10"W, 715.62 FEET TO A POINT; THENCE N 89"44'29"W, 8.34 FEET TO A POINT; THENCE \$ 82"45'31"W, 53.00 FEET TO A POINT; THENCE S 63°15'31"W, 126:00 FEET TO A POINT; THENCE S 74 "15" 31" W, 61.50 FEET TO A POINT; THENCE S 41"15'31"W, 30.00 FEET TO A POINT; THENCE S 36°45'31"W, 57.50 FEET TO A POINT; THENCE S 33°15'31"W, 84.00 FEET TO A POINT; THENCE S 68°15'31"W, 92.00 FEET TO A POINT; THENCE 5 30°00'31"W, 111:00 FEET TO A POINT; THENCE S 73°30'31"W, 39.00 FEET TO A POINT; THENCE S 35°45'31"W, 41:00 FEET TO A POINT; THENCE S 27°30'31"W, 33.62 FEET TO A POINT. THENCE N 89"44"29"W, 30.67 FEET TO A POINT: THENCE S 00°15'31"W. 183.35 FEET TO THE POINT OF BEGINNING.

CONTAINS 32.34 ACRES MORE OR LESS.

## SURVEY # 153029

#### PROPERTY DESCRIPTIONS

PARCEL 1 THE W 1/2 N 1/2 NE 1/4 NE 1/4 OF SECTION 36, TWP. 5N, RNG. 45E, B.M., TETON COUNTY, 1DAHO, BEING FURTHER DESCRIBED AS: FROM THE NE CORNER OF SAID SECTION 36, THENCE S 88'41'46"W, 657.21 FEET ALONG THE SECTION LINE OF SAID SECTION 36 TO THE POINT OF BEGINNING; THENCE S 00'07'26"E. 661.42 FEET TO A POINT; THENCE S 00'07'26"E. 661.42 FEET TO A POINT; THENCE S 88'57'07"W, 328.76 FEET TO A POINT; THENCE N 00'06'29"W, 659.96 FEET TO A POINT ON THE SECTION LINE; THENCE N 88'41'46"E, 328.60 FEET ALONG THE SECTION LINE TO THE POINT OF BEGINNING;

CONTAINS 4.98 ACRES MORE OR LESS.

SUBJECT TO COUNTY ROAD EASEMENT ALONG THE NORTHERN BOUNDARY TOGETHER WITH AND SUBJECT TO A 60' X 60'ACCESS EASEMENT.

### SURVEY # 153029

#### PROPERTY DESCRIPTIONS

PARCEL 2	1 .
THE W 1/2 N 1/2 NE 1/4 NE 1/4 OF SECTION 36, TWP. 5N,	
RNG. 45E, B.M., TETON COUNTY, IDAHO, BEING FURTHER DES	CRIBED AS;
FROM THE NE CORNER OF SAID SECTION 36, THENCE S 88'41	46"W. 657 21 FEET ALONG
THE SECTION LINE OF SAID SECTION 36 TO A POINT:	
THENCE S 88:41 46 W. 328.60 FEET FURTHER TO THE POINT	OF BEGINNING:
THENCE S 00'06'29'E, 659.96 FEET TO A POINT:	
THENCE S 88*57'07"W. 328.76 FEET TO A POINT:	
THENCE N 00'05'32"W, 658.49 FEET TO A POINT:	
THENCE N 88 41 46 E, 328.60 FETT TO THE POINT OF BEGIN	NING.
CONTAINS 4 OF ACRES MORE OR LESS	

CONTAINS 4.97 ACRES MORE OR LESS.

SUBJECT TO COUNTY ROAD EASEMENT ALONG THE NORTHERN BOUNDARY TOGETHER WITH AND SUBJECT TO A 60' X 60'ACCESS EASEMENT.

# **DEED** #153780

Tract 1: A parcel of land located in the South half of Section 29, Township 6 North, Range 46 East Boise Meridian, Teton county, Idaho, more particularly described as follows:

Commencing at a point marking the Southwest corner of said Section 29 marked by a 5/8 inch rebar; thence North 89°54'00" East, 1322.64 feet along the South Section line of said section 29 to a  $\frac{1}{2}$  inch rebar with a yellow plastic cap stamped Equinox PLS 5711; thence continuing along said South Section line, North 89°54'00" East, 296.66 feet to a  $\frac{1}{2}$  inch rebar with a yellow plastic cap stamped Equinox PLS 5711; thence leaving said South Section line, North 00°00'00" East, 598.96 feet; thence North 02°22'13" East, 125.56 feet; thence North 65 33 25 East, 92.00 feet to the Real Point of Beginning; thence North 65 33 25 East, 186.52 feet; thence North 02 22 13 East, 60.02 feet; thence North 89 54 00 East 63.41 feet; thence North 58°50'51" East, 130.78 feet; thence North 89°54'00" East, 31.19 feet; thence North 79°50'51" East, 14.31 feet; thence North 89°54'00" East, 20.00 feet; thence North 00°47'21" West, 355.13 feet; thence South 89°54'47" West, 737.52 feet; thence South 02°22'13" West, 320.44; thence South 54°05'20"

Tract 2: An easement for access more particularly described as follows: Commencing at a point marking the Southeast corner of Teton Shadows Subdivision, as per the recorded plat thereof, Teton County, Idaho; thence South along the South Section line of Section 29, Township 6 North, Range 46 East, Boise Meridian, South 89°54'00" West, 30.07 feet; thence leaving said Section line and following the centerline of a 60 feet wide easement, North 03°47'30"East, 434.40 feet to the beginning of an 86.78 foot curve to the left whose radius is 105.00 feet, through a delta angle of 47° 21' 20"; thence North 43°33'50" West, 15.13 feet to the center of a cul-de-sac; thence North 20°06'06" East, 75.00 feet to a point marking the beginning of the centerline of a 40 foot wide access easement; thence along the following courses and distances; North 03°50'51" East, 233.30 feet; North 21°39'09" West, 75.50 feet; North 66°39'09" West, 106.00 feet; North 53°09'09" West, 87.00 feet; North 85°09'09" West 94.00 feet; South 79 50 51 West, 258.00 feet; South 75 50 51 West, 27.50 feet; South 58 50 51 West, 133.35 feet; South 89°54'00" West, 69.82 feet, to the point of ending.

#### DEED #188615 INSTR#

### LEGAL DESCRIPTIONS

PARCEL NO. 1

PART OF THE SOUTH HALF OF LOT 5, BLOCK 2 OF THE VICTOR TOWNSITE, TETON COUNTY, IDAHO DESCRIBED AS FOLLOWS:

BEGINNING AT THE SOUTHWEST CORNER OF LOT 5 AND RUNNING THENCE N 0° 00' 32" W, 115.00 FEET ALONG THE LOT LINE;

N 89° 16' 00" E, 164.96 FEET TO THE EAST LINE OF SAID LOT 5; THENCE S 0° 00' 00" W, 115.00 FEET ALONG SAID EAST LINE TO THE SOUTH LINE OF SAID LOT 5; THENCE S 89° 15' 00" W, 164.94 FEET TO THE POINT OF BEGINNING.

#### DEED #187617 INSTR#

#### PARCEL NO. 2

TAX #59

#5985 Deleted Replaced With # 66612

Partial the South Half of Lot 5. Black 2 of the Victor Townsile, Teton County, Idaha described as follows:

Beginning at a point that is N.000'32"W. 115.00 feet along the lat line from the Southwest corner of sold Lat 5 and running themas N.000'32"W. 50.00 hest along wold lat line to the north line of the south holf of sold Lat 5. Block 2 of the Victor Townster, theories N.8918'00'E. 184.97 hist along sold north line to the east line of sold Lat 5; thence 5.000'00"K. 50.00 hest along sold east line; thence 5.8918'00"K. 154.96 feet to the point of beginning.

2 . 1

Partiel contains 8248 square feet, 0.19 acres

# Survey #154975 Deed #193793

PARCEL 3B

A PART OF THE WEST 1/2 OF SECTION 19, TWP. 4N.. RNG. 46E., B.M., TETON COUNTY, IDAHO, BEING FURTHER DESCRIBED AS: COMMENCING AT THE WEST 1/4 CORNER OF SAID SECTION 19 AND RUNNING N 89\*58'18"E. 660.68 FEET TO THE POINT OF BEGINNING; THENCE N 00\*01'55"W. 660.99 FEET TO A POINT; THENCE N 89\*57'36"E. 660.60 FEET TO A POINT; THENCE S 00\*02'19"E 661.12 FEET TO A POINT; THENCE S 89\*58'18"W 660.68 FEET TO THE POINT OF BEGINNING, CONTAINS 10.03 ACRES MORE OR LESS.

# Survey #154975 Deed #193794

PARCEL 3A

A PART OF THE WEST 1/2 OF SECTION 19. TWP. 4N, RNG. 46E., B.M., TETON COUNTY, IDAHO, BEING FURTHER DESCRIBED AS: BEGINNING AT THE WEST 1/4 CORNER OF SAID SECTION 19. BEING THE POINT OF BEGINARING THENCE N CO'OI'31"W, 660.86 FEET TO A POINT: THENCE N 89'57'36"E, 660.99 FEET TO A POINT: THENCE S 00'0I'55"E, 660.99 FEET TO A POINT: THENCE S 89'58'18"W, 660.68 FEET TO THE POINT OF BEGINNING. CONTAINS 10.03 ACRES MORE OR LESS.

SUBJECT TO A 30 FOOT ROAD AND UTILITY EASEMENT ALONG THE NORTHERN PROPERTY LINE AND A COUNTY ROAD AND UTILITY EASEMENT ALONG THE WESTERN PROPERTY LINE.

# DEED #194149 SURVEY #176395

#### PROPERTY DESCRIPTION Parcel |

FROM THE NE CORNER OF SECTION 10. TWP. 6 N., RNB. 45 E., B.M., TETON COUNTY, IDAHO, RUNNING S 89.43'21" W, 788.84 FEET TO THE POINT OF BEGINNING.

THENCE SOUTH, 659.36 FEET TO A POINT: THENCE S 89 48 03"W. 530.03 FEET TO A POINT: THENCE N 00 47 50" E. 499.79 FEET TO A POINT IN CENTER COUNTY ROAD: THENCE N 52 12 00"E. 110 94 FEET ALONG CENTER COUNTY ROAD: THENCE 289.02 FEET ALONG A 441.60 FOOT RADIUS CURVE TO THE RIGHT WITH WITH A 284.06 FOOT CHORD BEARING N 70 57 41" E: THENCE N 89 43 22" E. 166.87 FEET TO THE POINT OF BEGINNING. SUBJECT TO A 30 FOOT WIDE COUNTY ROAD EASEMENT ALONG THE NORTH BOUNDARY. CONTAINS 7.52 ACRE. MORE OR LESS.

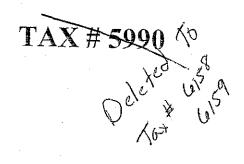
## DEED #194149 SURVEY #176395

#### Parcel 2

THE NE 1/4 NE 1/4 OF SECTION 10 AND THE NW 1/4 NW 1/4 OF SECTION 11. TWP. 6 N. RNG.45 E. B.M. TETON COUNTY, LESS NORTH WEST PARCEL BEING 530.00 FEET EAST & 660.00 FEET NORTH. BEING FURTHER DESCRIBED AS: FROM THE NE CORNER OF SAID SECTION 10. THE POINT OF BEGINNING:

THENCE N 89'58'33"E, 1293.94 TO A POINT; THENCE S 00'30'04" W, 1323 89 TO A POINT; THENCE N 89'53'48"W, 1301.18 FEET TO A POINT; THENCE S 89'52'44"W, 1309.17 FEET TO A POINT; THENCE N 00'47'50"E. 658.76 FEET TO A POINT; THENCE N 89'48'03"E, 530.03 FEET TO A POINT; THENCE N 089'48'03"E, 530.03 FEET TO A POINT; THENCE N 89'48'03"E, 530.80 FEET TO THE POINT OF BEGINNING.

SUBJECT TO A 30 FOOT WIDE COUNTY ROAD EASEMENT ALONG THE NORTH BOUNDARY. CONTAINS 71.10 ACRE, MORE OR LESS.



### SURVEY #181349

#### PROPERTY DESCRIPTION Parcel 1

A PORTION OF THE SW 1/4 NE 1/4 SEC 17. TWP. 4 N., RNG. 45E., B.M., TETON COUNTY, IDAHO. BEING FURTHER DESCRIBED AS: FROM THE SOUTH CORNER OF SAID SECTION 17. N 00°06'27" E:, 99.0 FEET TO THE POINT OF BEGINNING.

THENCE N 00°06'20" E, 1224.64 FEET ALONG THE WEST LINE OF THE NE 1/4 TO A POINT: THENCE S 89°57'15" E. 1319.65 FEET TO THE NE CORNER OF THE SW 1/4 NE 1/4; THENCE S 00°07'30" W. 513.97 FEET ALONG THE EAST LINE OF THE SW 1/4 NE 1/4; THENCE N 89°59'54" W. 792.86 FEET TO A POINT: THENCE S 00°06'27" W. 709.65 FEET TO A POINT; THENCE N 89°59'54" W. 526.59 FEET TO THE POINT OF BEGINNING. CONTAINS 24.16 ACRES MORE OR LESS.

SUBJECT TO A 20 FOOT WIDE ROAD AND UTILITY EASEMENT BEING DESCRIBED AS THE CENTERLINE BEING ID FEET EAST OF THE SW CORNER OF THE NE 1/4 AND RUNNING: THENCE N 0'06'27" E. 690 FEET ALONG THE CENTERLINE OF EXISTING ROADWAY: THENCE EAST. 512.0 FEET MORE OR LESS TO PROPERTY LINE.

### **SURVEY #181349**

#### PROPERTY DESCRIPTION Parcel 2

A PORTION OF THE S 1/2 NE 1/4 SEC 17, TWP. 4 N., RNG. 45E., B.M. TETON COUNTY, IDAHO. BEING FURTHER DESCRIBED AS: FROM THE CENTER 1/4 CORNER OF SAID SECTION 17. N 00°06'27" E, 99.0 FEET. AND S 89°59'54" E, 526 59 FEET TO THE POINT OF BEGINNING. THENCE N 00°06'27" E, 709.65 FEET TO A POINT:

 THENCE S 89'59'54" E.
 792.86 FEET TO THE EAST LINE OF THE SW 1/4 NE 1/4:

 THENCE S 00'07'30" W.
 99.15 FEET TO A POINT:

 THENCE S 89'59'54" E.
 265.00 FEET TO TETON RIVER:

 THENCE S 14'08'08" W.
 629.56 ALONG THE RIVER:

 THENCE N 89'59'54" W.
 905.22 FEET TO THE POINT OF BEGINNING.

CONTAINS 15.57 ACRES MORE OR LESS.

TOGETHER WITH A 20 FOOT WIDE ROAD AND UTILITY EASEMENT BEING DESCRIBED AS THE CENTERLINE BEING 10 FEET EAST OF THE SW CORNER OF THE NE 1/4 AND RUNNING: THENCE N 0.06'27" E. 690 FEET ALONG THE CENTERLINE OF EXISTING ROADWAY: THENCE EAST. 512.0 FEET MORE OR LESS TO PROPERTY LINE.

# Deed #135628

Beginning 318 feet South of the East Quarter corner of Section 6, Township 6 North, Range 45 East, Lyise Meridian, Teton County, Idaho and running thence South 80 feet there or less to the North Boundary line or the original townsite plat of the City of Felt; thence West 271 feet; thence North 80 feet more or less to a point directly West of the point of beginning; thence East 272 feet to the POINT OF BEGINNING.

TOGETHER with an easement to use, repair, and replace the existing waterline situated on and across the grantor's retained property located immediately to the north of the above described property, specifically described as follows:

Beginning at the East Quarter corner of Section 6, Township 6 North, Range 45 East, Boise Meridian, Teton County, Idaho, and running thence South 318 feet, thence West 417.4 Seet, thence North 318 feet, thence East 417.4 feet to the POINT OF BEGINNING.

Subject to reservations in United States and State Patents, estating and recorded Right-of-ways, Easements, Zoning, Building and Sondivision ordinances; Taxes and Assessments as prorated between the parties hereto.

## Survey #194856 Deed #194857 & #194858

#### Parcel 1

A Parcel of Land Situated in Teton County, State of Idaho, Township 4 North, Range 45 East of the Boise Meridian, Section I, More Particularly Described as Follows: Beginning at the Northeast Corner of Section I. Township 4 North, Range 45 East, B.M. Thence S00°17'55"E along the East line of Section 1 for a Distance of \$59.58 Feet to the True Point of Beginning. Thence S00°17'55"E along said East line for a Distance of 202.08 Feet: Thence S89°53'13"W for a Distance of 1360.00 Feet. Thence N00°17'55"W for a Distance of 400.00 Feet to a point on the North line of the South Half (S1/2) of Government Lot 2; along said North line of Lot 2 and thence following the North line of Government 1 of 1 for a Thence N89°54'27"E Distance of 1048,00 Feet, Thence S00°17'55"E for a Distance of 190.77 Feet: Thence S88°52'05"E for a Distance of 312.10 Feet to the True Point of Beginning, Containing 11.09 Acres More or Less. Subject to: A Thirty (30') Foot County Road and Utility Easement along the East Boundary of described property. Subject to: Easements and Right-of-Ways for highways, roads, ditches, canals, power poles, and transmission lines as mey exist.

#### Narrative

This Survey was Performed at the Request of Lenace Burnside. His Property has been Surveyed Multiple times. See Record of Survey Instrument No.s 119923, 120261, 162336, 163668 and 174651. All the Previous Surveys were based on a Calculated Center of Section. I have based this Survey & Section Breakdown off of Found Corners as Shown on this Survey. The Purpose of this Record of Survey is for a Boundary line Adjustment. Chris Burnside owns Warranty Deed Instrument No. 174653. She is going to deed said Parcel back to Lenace Burnside so Parcel 1, as shown on this Survey. can be created. Parcel 2 is the Remainder of the Original Lenace Bunside Property.

## Survey #194856 Deed #194859

#### Parcel 2

A Parcel of Land Situated in Tercin County, State of Idaho, Township 4 North, Range 45 East of the Boise Meridian. Section I, More Particularly Described as Follows: Beginning at the Northeast Corner of Section I. Towaship 4 North, Range 45 East, B.M.

Thence \$00°17'55"E along the East line of Section 1 for a Distance of 1061.66 Feet to the True Point of Beginning.

Thence S00°17'55"E along said East line for a Distance of 500.52 Feet:

Thence S89°53'14"W for a Distance of 359.37 Feet;

Thence S00°17'55"E for a Distance of 424.25 Feet to a point on the South line of the North Half (N1/2) of the South Half (S1/2) of the Northeast Quarter (NE1/4) of Section 1:

Thence S89°53'14"W for a Distance of 2280.32 Feet to the Southwest Corner of said North Half (N1/2); Thence N60°19'15"W for a Distance of 1325.22 Feet to the Northwest Corner of the South Half (S1/2) of Government Lot 2:

Thence N89°54'27"E along the North line of said Government Lot 2 for a Distance of 1280.21 Feet:

Thence S00°17'55"E for a Distance of 400.00 Feet; Thence N89°53'13"E for a Distance of 1360.00 Feet to the True Point of Beginning, Containing 64.31 Acres More or Less.

Subject to: A Thirty (30') Foot County Road and Utility Easement along the East Boundary of described property. Subject to: Easements and Right-of-Ways for highways, roads, ditches, canals, power poles, and transmission lines as they exist.

#### Narrative

This Survey was Performed at the Request of Lenace Burnside. His Property has been Surveyed Multiple times. See Record of Survey Instrument No.s 119923, 120261, 162336, 163668 and 174651. All the Previous Surveys were based on a Calculated Center of Section. I have based this Survey & Section Breakdown off of Found Corners as Shown on this Survey. The Purpose of this Record of Survey is for a Boundary line Adjustment. Chris Burnside owns Warranty Deed Instrument No. 174653. She is going to deed said Parcel back to Lenace Burnside so Parcel 1, as shown on this Survey. can be created. Parcel 2 is the Remainder of the Original Lenace Bunside Property.

## TAX#5995

## DEED#194873 SURVEY #194871

THE N ½ SW 1/4 NE 1/4 OF SECTION 6, TOWNSHIP 4 NORTH, RANGE 45 EAST, BOISE MERIDIAN, TETON COUNTY, IDAHO, BEING FURTHER DESCRIBED AS: FROM THE NORTHWEST CORNER OF SAID SECTION 6, S 00°10'43"W, 1321.13 FEET, S 89°57'02"E, 1322.63 FEET AND S 89°57'17"E, 1329.29 FEET TO THE POINT OF BEGINNING; THENCE S 89°57'17"E, 1319.67 FEET TO A POINT; THENCE S 00°28'30"E, 661.94 FEET TO A POINT; THENCE N 89°56'10"W, 1322.14 FEET TO A POINT; THENCE N 00°15'42"W, 661.49 FEET TO THE POINT OF BEGINNING.

CONTAINS 20.07 ACRES MORE OR LESS.

SUBJECT TO AN EXISTING COUNTY ROAD AND UTILITY EASEMENT ALONG THE NORTHERN BOUNDARY OF SAID PROPERTY.

To have and to hold, all and singular the above-described premises together with the appurtenances unto Grantee and her heirs and assigns forever.

### TAX#5996

## DEED#194872 SURVEY #194871

THE S ½ NW 1/4, N ½ SW 1/4, NW 1/4 SE 1/4 AND PART OF THE S ½ SW 1/4 NE 1/4 OF SECTION 6, TOWNSHIP 4 NORTH, RANGE 45 EAST, BOISE MERIDIAN, TETON COUNTY, IDAHO, BEING FURTHER DESCRIBED AS:

FROM THE NORTHWEST CORNER OF SAID SECTION 6, S 00°10'43"W, 1321.13 FEET TO THE POINT OF BEGINNING; THENCE S 89°57'02"E, 1322.63 FEET TO A POINT; THENCE S 89°57'17"E, 1329.29 FEET TO A POINT; THENCE S 00°15'42"E, 661.49 FEET TO A POINT; THENCE S 89°56'10"E, 1322.14 FEET TO A POINT; THENCE S 00°28'37"E, 661.93 FEET TO A POINT; THENCE S 00°28'37"E, 661.93 FEET TO A POINT; THENCE S 00°13'49"E, 1325.44 FEET TO A POINT; THENCE N 89°51'12"W, 1323.91 FEET TO A POINT; THENCE N 89°51'12"W, 1323.91 FEET TO A POINT; THENCE N 89°51'11"W, 2672.38 FEET TO A POINT; THENCE N 00°10'59"E, 1321.10 FEET TO A POINT; THENCE N 00°10'47"E, 1321.16 FEET TO THE POINT OF BEGINNING.

CONTAINS 221.99 ACRES MORE OR LESS.

SUBJECT TO AN EXISTING COUNTY ROAD AND UTILITY EASEMENT ALONG THE NORTHERN AND WESTERN PROPERTY BOUNDARIES.

#### DEED #186447 INSTR#

Part of the SW1/4 of Section 6, Township 6 North Range 44 East, Bolse Meridian, Teton County, Idaho, being further described as: Commencing at the West Quarter corner of said Section 6; Thence N 89°57'05" E, 589.14 feet to a point; Thence S 60°39'58" E, 869.59 feet to a point; Thence S 28°35'37" W, 1114.73 feet to a point; Thence N 60°40'59" W, 523.51 feet to a point; Thence N 51°51'32" W, 465.35 feet to a point on the West section line of said Section 6; Thence N 00°34'51" E, 860.59 feet along the said section line to the point of beginning.

SUBJECT TO all easements, right of ways, covenants, restrictions, reservations, applicable building and zoning ordinances and use regulations and restrictions of record, and payment of accruing present year taxes and assessments as agreed to by parties above.

TO HAVE AND TO HOLD the said premises, with its appurtenances, unto the said Grantee, and to the Grantee's heirs and assigns forever. And the said Grantor does hereby covenant to and with the said Grantee, that the Grantor is the owner in fee simple of said premises; that said premises are free from all encumbrances except current years taxes, levies, and assessments, and except U.S. Patent reservations, restrictions, easements of record and easements visible upon the premises, and that Grantor will warrant and defend the same from all claims whatsoever.

# Survey #195033

#### PROPERTY DESCRIPTION

MACMILLAN ADJUSTED DESCRIPTION

PART OF THE NE 1/4 NW 1/4 OF SECTION 21, TWP. 3N., RNG. 45E., B.M., TETON COUNTY, IDAHO, BEING FURTHER DESCRIBED AS: FROM THE N 1/4 CORNER OF SAID SECTION 21, N 89°39'00"W, 512.00 FEET ALONG THE SECTION LINE TO THE POINT OF BEGINNING; THENCE SOUTH, 463.91 FEET TO A POINT; THENCE S 06°32'08"W, 171.30 FEET TO A POINT; THENCE S 65°17'00"W, 132.42 FEET TO A POINT; THENCE N 39°40'00"W, 275.00 FEET TO A POINT; THENCE N 39°40'00"W, 275.00 FEET TO A POINT; THENCE N 27°08'41"W, 269.91 FEET TO A POINT; THENCE N 14°27'24"W, 248.52 FEET TO A POINT; THENCE S 89°39'00"E, 500.52 FEET TO THE POINT OF BEGINNING.

CONTAINS 5.62 ACRES MORE OR LESS.

SUBJECT TO A 30 FOOT COUNTY ROAD AND UTILITY EASEMENT ALONG THE NORTHERN BOUNDARY OF SAID PROPERTY.

# Survey #195033

#### PROPERTY DESCRIPTION

EBY ADJUSTED DESCRIPTION

PART OF THE NE 1/4 NW 1/4 OF SECTION 21, TWP. 3N., RNG. 45E., B.M., TETON COUNTY, IDAHO, BEING FURTHER DESCRIBED AS: FROM THE N 1/4 CORNER OF SAID SECTION 21, N 89°39'00"W, 1012.52 FEET ALONG THE SECTION LINE TO THE POINT OF BEGINNING; THENCE S 14°27'24"E, 248.52 FEET TO A POINT; THENCE S 14°27'24"E, 248.52 FEET TO A POINT; THENCE S 39°40'00"E, 259.91 FEET TO A POINT; THENCE S 39°40'00"E, 275.00 FEET TO A POINT; THENCE S 42°59'59"E, 425.60 FEET TO A POINT; THENCE S 42°59'59"E, 425.60 FEET TO A POINT; THENCE S 42°59'59"E, 425.60 FEET TO A POINT; THENCE S 13°30'00"E, 258.64 FEET TO A POINT; THENCE S 13°30'00"E, 258.64 FEET TO A POINT; THENCE N 89°33'45"W, 1225.88 FEET TO A POINT; THENCE N 00°03'05"W, 1315.32 FEET TO A POINT; THENCE S 89°39'00"E, 309.35 FEET TO THE POINT OF BEGINNING.

CONTAINS 22.72 ACRES MORE OR LESS.

SUBJECT TO A 30 FOOT COUNTY ROAD AND UTILITY EASEMENT ALONG THE NORTHERN BOUNDARY OF SAID PROPERTY.

## **DEED # 175113**

#### Parcel 1:

From the S 1/4 corner of Section 11, Township 3 North, Range 45 E., B.M. Teton County, Idaho, N 00° 20' 15" W, 979.00 ft. along the West line of the Southeast 1/4 of said Section 11 to the TRUE POINT OF BEGINNING;

Thence N 00° 20' 15" W, 110.00 ft. along the West quarter line; Thence East 220.00 ft.;

Thence North 10.00 ft.;

Thence N 45° 00' E, 16.00 ft. to the center of Trail Creek;

Thence following.along the centerline course of Trail Creek, N 86° 30' E, 140.00 ft.;

Thence S 30° 30' E, 142.00 ft.;

Thence S 14° 30' E, 50.00 ft.;

Thence S 49° 15' W, 131.62 ft. to a point on Trail Creek;

Thence N 60° 25' 20" W, 224.50 ft, to a point;

Thence S 25° 00' W, 89,00 ft. to a point in the canal;

Thence N 46° 50' 34" W, 126.70 ft. more or less along the canal;

Thence West 30.00 ft. to the TRUE POINT OF BEGINNING.

#### Parcel 2

From the S 1/4 corner of Sec.11, Twp. 3N, Rng. 45 E., B.M. Teton County, Idaho N 0° 20' 15" W, 973.0 ft. along the center 1/4 line and then East 160.0 ft. to the point of beginning; & BOGU

Thence S 71° 56' 56" E, 191.50 ft. to the centerline of Trail Creek;

Thence South 62.82 £t. along Trail Creek;

Thence S 26° 45' E, 80.44 ft. to a point on Trail Creek; Thence N 66° 06' 43" W, 279.87 ft. along the irrigation ditch;

Thence N 25° 00' E, 89.00 ft. to the point of beginning.

Together with an access easement being 30 ft. on each side of centerline running North 80.0 ft.

from the point of beginning; Thence West 130.0 ft, more or less to the county road.

# Deed #195411 Survey #195410

#### PARCEL 3A

A parcel of land located in the north half of the southeast quarter of Section 31, Township 6 North, Range 45 East of the Boise Meridian, Teton County, Idaho and more particularly described as follows:

Commencing at a robar with a 2 ½ inch aluminum cap marking the northeast corner of said Section 31;

thence \$13°33'56"W 2,735.41 feet to a 5/8 inch rebar with aluminum cap inscribed "NELSON ENGR PLS 11543" and the northeast corner of said Parcel 3A and the POINT OF BEGINNING for this description;

thence S89°14'46"W 330.63 feet along the north line of said Parcel 3A to a 5/8 inch rebar with aluminum cap inscribed "NELSON ENGR PLS 11543" and the northwest corner of said Parcel 3A;

thence S00°13'07"E 1,316.67 feet along the west line of said Parcel 3A to a 5/8 inch rebar with aluminum cap inscribed "NELSON ENGR PLS 11543" and the southwest corner of said Parcel 3A;

thence N89°11'17"E 330.63 feet along the south line of said Parcel 3A to a rebar with a 1 ½ inch aluminum cap inscribed "AW ENG 2860" and the southeast corner of said Parcel 3A;

thence N00°13'07"W 1,316.33 feet along the cast line of said Parcel 3A to the POINT OF BEGINNING.

This description contains 10.00 acres more or less.

SUBJECT TO a 30-foot wide access and utility easement the south line of which is parallel and coincident with the south line of said Parcel 3A. The sidelines of said 30-foot wide easement to begin at the west line of said Parcel 3A and to terminate at the east line of said Parcel 3A.

AND SUBJECT TO easements, rights-of-way, reservations, and restrictions, of sight and/or of record.

The basis of bearing for this description is geodetic north based on the WGS 84 coordinate system.

RESTRICTION: This is a one time only split of one parcel of land and this parcel cannot be split again under this provision.

# Deed #195412 Survey #195410

#### PARCEL 3B

A parcel of land located in the north half of the southeast quarter of Section 31, Township 6 North, Range 45 East of the Boise Meridian, Teton County, Idaho and more particularly described as follows:

Commencing at a rebar with a 2 1/2 inch aluminum cap marking the northeast corner of said Section 31;

thence S20\*03'11"W 2,835.34 feet to a 5/8 inch rebar with aluminum cap inscribed "NELSON ENGR PLS 11543" and the northeast corner of said Parcel 3B and the POINT OF BEGINNING for this description;

thence S8<sup>9</sup>e<sup>14</sup><sup>4</sup>6<sup>°</sup>W 330.63 feet along the north line of said Parcel 3B to a 5/8 inch rebar with aluminum cap inscribed (NELSON ENGR PLS 11543" and the northwest corner of said Parcel 3B;

thence S00<sup>6</sup>13'07"E 1,317.00 feet along the west line of said Parcel 3B to a rebar with a 2 inch aluminum cap inscribed "JORGENSEN ENG" and the southwest corner of said Parcel 3B;

thence N8971 1117"E 330.63 feet along the south line of said Parcel 3B to a a 5/8 inch rebar with aluminum cap inscribed "NELSON ENGR PLS 11543" and the southeast corner of said Parcel 3B;

thence N00,13,07"W 1,316.67 feet along the east line of said Parcel 3B to the POINT OF BEGINNING.

This description contains 10.00 acres more or less.

SUBJECT TO a 30-foot wide access and utility casement the south line of which is parallel and coincident with the south line of said Parcel 3B. The sidelines of said 30-foot wide casement to begin at the west line of said Parcel 3B and to terminate at the east line of said Parcel 3B.

AND SUBJECT TO easements, rights-of-way, reservations, and restrictions, of sight and/or of record.

The basis of bearing for this description is geodetic north based on the WGS 84 coordinate system.

RESTRICTION: This is a one time only split of one parcel of land and this parcel cannot be split again under this provision.

Tax #6003 SEE TAX #6839

### Survey # 195574 Deed # 195576

#### PROPERTY DESCRIPTION

#### PARCEL 1

PART OF THE NE 1/4 NE 1/4 SE 1/4 SECTION 12, TWP. 4N., RNG. 44E., B.M., TETON COUNTY, IDAHO, BEING FURTHER DESCRIBED AS: COMMENCING AT THE EAST 1/4 CORNER OF SAID SECTION 12, THENCE S 00°15'48"W, 506.00 FEET ALONG THE SECTION LINE TO A POINT; THENCE N 89°58'27"W, 437.15 FEET TO A POINT; THENCE N 00°15'48"E, 506.00 FEET TO A POINT; THENCE S 89°58'27"E, 437.15 FEET TO THE POINT OF BEGINNING.

CONTAINS 5.08 ACRES MORE OR LESS.

SUBJECT TO A COUNTY ROAD AND UTILITY EASEMENT ALONG THE EASTERN PROPERTY BOUNDARY.

Tax #6004

SEE TAX #6838

Survey # 195574 Deed # 195575

#### PROPERTY DESCRIPTION

PARCEL 2 THE SE 1/4 SE 1/4, PART OF THE N 1/2 SE 1/4, AND PART OF THE SE 1/4 NE 1/4 OF SECTION 12, ALL WITHIN TWP. 4N., RNG. 44E., B.M., TETON COUNTY, IDAHO, BEING FURTHER DESCRIBED AS: COMMENCING AT THE SOUTHEAST CORNER OF SAID SECTION 12 THENCE S 89°59'03"W, 1324.40 FEET TO A POINT; THENCE N 00°17'44 "E, 1323.63 FEET TO A POINT; THENCE N 89°59'42"W, 1323.65 FEET TO A POINT; THENCE N DO°19'51"E. 1323.99 FEET TO A POINT: THENCE S 89°58'47"E, 1322.83 FEET TO A POINT; THENCE N 00°16'33"E. 1324.87 FEET TO A POINT: THENCE S 89"58'25"E, 1123.01 FEET TO A POINT; THENCE S 00°01'35"W, 198.00 FEET TO A POINT; THENCE S 89°58'25"E, 198.00 FEET TO A POINT; THENCE S 00°13'26"W, 1126.86 FEET TO THE E 1/4 CORNER OF SAID SECTION 12; THENCE N 89°58'27"W, 437.15 FEET TO A POINT; THENCE S 00°15'48"W, 506.00 FEET TO A POINT, THENCE S 89\*58'27"E, 437.15 FEET TO A POINT; THENCE S 00°15'48"W, 2140 30 FEET TO THE POINT OF BEGINNING.

CONTAINS 154.88 ACRES MORE OR LESS.

SUBJECT TO A 30 FOOT COUNTY ROAD AND UTILITY EASEMENT ALONG THE NORTHERN, EASTERN AND SOUTHERN PROPERTY BOUNDARIES.

## Deed #195765 Survey #195767

#### PARCEL ONE

A parcel of land located in the east half of the east half of the northwest quarter of the southwest quarter of Section 25, Township 4 North, Range 45 East of the Boise Meridian, Teton County, Idaho and more particularly described as follows:

-BEGINNING at the northeast corner of the northwest quarter of the southwest quarter (the center-west  $\frac{1}{16}$  corner) of said Section 25;

thence S00°01'05"E 1,320.00 feet to the south line of the northwest quarter of the southwest quarter of said Section 25;

thence N89°26'26"W 30.00 feet along the south line of the northwest quarter of the southwest quarter of said Section 25;

thence N00°01'05"W 363.31 feet;

thence N89°26'26"W 300.00 feet;

thence N00°03'43"W 957.00 feet to the north line of the southwest quarter of said Section 25;

thence S89°26'26"E 330.00 feet along the north line of the southwest quarter of said Section 25 to the POINT OF BEGINNING.

This description contains 7.50 acres more or less.

The basis of bearing for this description is S89°26'26"E for the north line of the southwest quarter of said Section 25.

SUBJECT TO a 30-foot wide access and utility easement the east line of which is parallel and coincident with the east line of the northwest quarter of the southwest quarter of said Section 25. The sidelines of said easement to begin at the south right-of-way of county road 550 south and to terminate at the south line of the northwest quarter of the southwest quarter of said Section 25.

## Deed #195766 Survey #195767

#### PARCEL TWO

A parcel of land located in the east half of the east half of the northwest quarter of the southwest quarter of Section 25, Township 4 North, Range 45 East of the Boise Meridian, Teton County, Idaho and more particularly described as follows:

COMMENCING at the northeast corner of the northwest quarter of the southwest quarter (the center-west  $\frac{1}{16}$  corner) of said Section 25;

thence S00°01'05"E 1,320.00 feet to the south line of the northwest quarter of the southwest quarter of said Section 25;

thence N89°26'26"W 30.00 feet along the south line of the northwest quarter of the southwest quarter of said Section 25 to the POINT OF BEGINNING for this description;

thence N00°01'05"W 363.31 feet;

thence N89°26'26"W 300.00 feet;

thence S00°01'05"E 363.00 feet;

thence S89°26'26"E 300.00 feet to the POINT OF BEGINNING.

This description contains 2.50 acres more or less.

The basis of bearing for this description is S89°26'26"E for the north line of the southwest quarter of said Section 25.

TOGETHER WITH a 30-foot wide access and utility easement the east line of which is parallel and coincident with the east line of the northwest quarter of the southwest quarter of said Section 25. The sidelines of said easement to begin at the south right-of-way of county road 550 south and to terminate at the south line of the northwest quarter of the southwest quarter of said Section 25.

# Survey #194533

#### **PROPERTY DESCRIPTION**

#### PARCEL 1

PART OF THE E 1/2 NW 1/4 NE 1/4 SE 1/4 OF SECTION 36, TWP. 5N., RNG. 45E., B.M., TETON LOUNTY, IDAHO, BEING FURTHER DESCRIBED AS: FROM THE EAST 1/4 CORNER OF SAID SECTION 36, S 89°45'25"W, 658.53 FEET AND S 00°01'55"W, 164.16 FEET TO THE POINT OF BEGINNING; THENCE S 89°52'24"W, 263.21 FEET TO A POINT; THENCE N 00°01'55"E, 165.50 FEET TO A POINT; THENCE N 89°52'24"E, 263.21 FEET TO A POINT; THENCE S 00°01'55"W, 165.50 FEET TO THE POINT OF BEGINNING.

CONTAINS 1.00 ACRE OR MORE.

SUBJECT TO A 30 FOOT ROAD AND UTILITY EASEMENT ALONG THE NORTHERN BOUNDARY OF SAID PROPERTY.

SUBJECT TO AND TOGETHER WITH A 24 FOOT ACCESS EASEMENT WITH THE CENTER LINE BEING FURTHER DESCRIBED AS: FROM THE EAST 1/4 CORNER OF SAID SECTION 36, S 89° 45'25"W, 658.53 FEET, S 00°01'55"W, 29.97 FEET AND S 89°45'25"W, 25.08 FEET TO THE POINT OF BEGINNING; THENCE S 42°46'42"W, 8.34 FEET TO A POINT; THENCE 42.41 FEET ALONG A 90.00 FOOT RADIUS CURVE TO THE LEFT WITH A CENTRAL ANGLE OF 27°00'03" AND A CHORD BEARING OF S 29°16'40"W TO A POINT; THENCE 5 15°46'30"W, 150.76 FEET TO A POINT; THENCE 15.32 FEET ALONG A 140.00 FOOT RADIUS CURVE TO THE LEFT WITH A CENTRAL ANGLE OF 06°16'16" AND A CHORD BEARING OF S 12°38'30"W TO A POINT; THENCE S 09°30'22"W, 140.41 FEET THE POINT OF ENDING.

# Survey #194533

#### PROPERTY DESCRIPTION

PARCEL 2

PART OF THE E 1/2 NW 1/4 NE 1/4 SE 1/4 OF SECTION 36, TWP. 5N., RNG. 45E., B.M., TETON COUNTY, IDAHO, BEING FURTHER DESCRIBED AS: FROM THE EAST 1/4 CORNER OF SAID SECTION 36, S 89°45'25"W, 658.53 FEET AND S 00°01'55"W, 164.16 FEET TO THE POINT OF BEGINNING; THENCE S 00°01'55"W, 232.09 FEET TO A POINT; THENCE S 00°01'55"W, 232.09 FEET TO A POINT; THENCE S 00°01'55"W, 10.00 FEET TO A POINT; THENCE S 00°01'55"W, 6.00 FEET TO A POINT; THENCE S 89°53'57"W, 6.00 FEET TO A POINT; THENCE S 89°53'57"W, 6.00 FEET TO A POINT; THENCE S 89°53'57"W, 256.17 FEET TO A POINT; THENCE S 89°55'30"W, 263.21 FEET TO A POINT; THENCE S 89°55'30"W, 263.21 FEET TO A POINT; THENCE N 00°01'55"E, 498.03 FEET TO A POINT; THENCE N 89°52'24"E, 263.21 FEET TO THE POINT OF BEGINNING.

CONTAINS 3.01 ACRES MORE OR LESS.

SUBJECT TO AND TOGETHER WITH A 24 FOOT ACCESS EASEMENT WITH THE CENTER LINE BEING FURTHER DESCRIBED AS: FROM THE EAST 1/4 CORNER OF SAID SECTION 36, S 89° 45'25"W, 658.53 FEET, S 00°01'55"W, 29.97 FEET AND S 89°45'25"W, 25.08 FEET TO THE POINT OF BEGINNING, THENCE S 42°46'42"W, 8.34 FEET TO A POINT; THENCE 42.41 FEET ALONG A 90.00 FOOT RADIUS CURVE TO THE LEFT WITH A CENTRAL ANGLE OF 27°00'03" AND A CHORD BEARING OF S 29°16'40"W TO A POINT; THENCE 5 15°46'38"W, 150.76 FEET TO A POINT; THENCE 15.32 FEET ALONG A 140.00 FOOT RADIUS CURVE TO THE LEFT WITH A CENTRAL ANGLE OF 06°16'16" AND A CHORD BEARING OF S 12°38'30"W TO A POINT; THENCE S 09°30'22"W, 140.41 FEET TO THE POINT OF ENDING.

# Survey #196270 Deed #196269

#### PROPERTY DESCRIPTION

PARCEL 1 PART OF THE GOVERNMENT LOT 1 SECTION 35, TWP. 7N., RNG. 45E., B.M., TETON COUNTY, IDAHO, BEING FURTHER DESCRIBED AS: FROM THE EAST 1/4 CORNER OF SAID SECTION 35. S 00°19'11"E, 1313.37 FEET AND S 89°53'36"W, 772.92 FEET TO THE POINT OF BEGINNING; THENCE S 00"0 20"E, 723.67 FEET TO A POINT; THENCE S 44 46 07"W, 187 03 FEET ALONG THE NORTH EDGE OF RAMMELL MOUNTAIN ROAD TO A POINT; THENCE S 63\*4 38"W, 129.20 FEET ALONG THE NORTH EDGE OF RAMMELL MOUNTAIN ROAD TO A POINT; THENCE S 85"4",43"W, 298,48 FEET ALONG THE NORTH EDGE OF RAMMELL MOUNTAIN ROAD TO A POINT; THENCE N 00"24 28"W, 934, 79 FEET TO THE NORTHWEST CORNER OF GOVERNMENT LOT 1; THENCE N 89 52'36"E, 549.56 FEET TO THE POINT OF BEGINNING.

CONTAINS 11.04 ACRES MORE OR LESS.

TOGETHER WITH A RIGHT-OF-WAY EASEMENT DESCRIBED IN INSTRUMENT # 98163

# Survey #196270 Deed #196268

#### **PROPERTY DESCRIPTION**

#### PARCEL 2

PART OF THE GOVERNMENT LOT 1 SECTION 35, TWP. TN., RNG. 45E., B.M., TETON COUNTY, IDAHO, BEING FURTHER DESCRIBED AS: FROM THE EAST 1/4 CORNER OF SAID SECTION 35, S 00°19'11"E, 1313.37 FEET AND S 89°53'36"W, 772.92 FEET TO THE POINT OF BEGINNING; THENCE N 89°53'36"E, 772.92 FEET TO THE NORTHEAST CORNER OF GOVERNMENT LOT 1; THENCE S 00°25'48"E, 224.53 FEET TO A POINT; THENCE S 60°44'35"W, 716.57 FEET ALONG THE NORTH EDGE OF RAMMELL MOUNTAIN ROAD TO A POINT; THENCE S 44°46'07"W, 211.81 FEET ALONG THE NORTH EDGE OF RAMMELL MOUNTAIN ROAD TO A POINT; THENCE N 00°01'20"W, 723.67 FEET TO THE POINT OF BEGINNING.

CONTAINS 7.94 ACRES MORE OR LESS.

# Survey #196254 Deed #196253

#### PARCEL 2

THAT PORTION OF THE SE4 OF THE NE4 OF SECTION 36, TOWNSHIP 4 NORTH, RANGE 44 EAST OF THE BOISE MERIDIAN, TETON COUNTY, IDAHO, AS RECORDED ON INSTRUMENT #177990, OFFICE OF THE RECORDER OF TETON COUNTY, IDAHO, BEING MORE PARTICULARLY DESCRIBED AS FOLLOWS:

COMMENCING AT A 3"Ø ALUMINUM CAP RECORDED AT CP&FR #107327 IN THE OFFICE OF THE RECORDER OF SAID COUNTY AND THE NORTHEAST CORNER OF SAID SECTION 36; THENCE SO'25'14"E 1325.83 FEET TO A 2" ALUMINUM CAP; THENCE S89 10'14" 90.16 FEET ALONG THE SOUTH LINE OF LOT 10 OF THE SYRINGA PARK SUBDIVISION AS RECORDED ON PLAT #97731 IN THE OFFICE OF THE RECORDER OF SAID COUNTY TO A 1/2"& REBAR WITH A YELLOW PLASTIC CAP INSCRIBED "AW ENG LS 2860" AND THE TRUE POINT OF BEGINNING; THENCE S89'15'11"W 630.70 FEET ALONG THE SOUTH LINE OF THE SYRINGA PARK SUBDIVISION AS RECORDED ON PLAT #97731 IN THE OFFICE OF THE RECORDER OF SAID COUNTY TO A 2" ALUMINUM CAP INSCRIBED "NELSON ENGR. PLS 11543"; THENCE S39'38'14"W 301.49 FEET TO A 2" ALUMINUM CAP INSCRIBED "NELSON ENGR. PLS 11543"; THENCE SOO'00'W 20.00 FEET TO A 2" ALUMINUM CAP INSCRIBED "NELSON ENGR. PLS 11543"; THENCE N90'00'W 233.68 FEET TO A 2" ALUMINUM CAP INSCRIBED "NELSON ENGR. PLS 11543"; THENCE \$67"24'45"W 193.39 FEET TO A 2" ALUMINUM CAP INSCRIBED "NELSON ENGR. PLS 11543"; THENCE SO'30'52"E 89.68 FEET TO A 2" ALUMINUM CAP INSCRIBED "NELSON ENGR. PLS 11543"; THENCE S81'45'15"E 612.44 FEET TO A 2" ALUMINUM CAP INSCRIBED "NELSON ENGR. PLS 11543"; THENCE N88"14'52"E 471.18 FEET TO A 2" ALUMINUM CAP INSCRIBED "NELSON ENGR. PLS 11543"; THENCE N21'26'32"W 30.00 FEET TO A 1/2" REBAR; THENCE N12'06'15"W 75.74 FEET TO A 为" REBAR WITH A YELLOW PLASTIC CAP THAT IS NOT LEGIBLE; THENCE N65'00'45"E 57.85 FEET TO A 1/2" REBAR; THENCE N12'06'06"W 148.87 FEET TO A 1/2" REBAR WITH AN ORANGE PLASTIC CAP INSCRIBED "AW ENG LS 2860"; THENCE N65°57'05"E 140.70 FEET TO A 光"@ REBAR WITH AN ORANGE PLASTIC CAP INSCRIBED "AW ENG LS 2860"; THENCE N7 40'41"W 133.00 FEET TO A 3" REBAR WITH AN ORANGE PLASTIC CAP INSCRIBED "AW ENG LS 2860"; THENCE N54"56'35"E 63.83 FEET TO THE POINT OF BEGINNING; CONTAINING 9.29 ACRES MORE OR, LESS.

SUBJECT TO A 60 FOOT WIDE PUBLIC ACCESS EASEMENT AS RECORDED ON INSTRUMENT #125600 OF SAID OFFICE OF THE RECORDER.

THE BASIS OF BEARING FOR THIS SURVEY IS NO 25'14"W FOR THE EAST LINE OF THE NORTHEAST QUARTER OF THE NORTHEAST QUARTER OF SECTION 36 AS SHOWN HEREON.

# Survey #196254 Deed #196252

#### PARCEL 1

THAT PORTION OF THE SE¼ OF THE NE¼ OF SECTION 36, TOWNSHIP 4 NORTH, RANGE 44 EAST OF THE BOISE MERIDIAN, TETON COUNTY, IDAHO, AS RECORDED ON INSTRUMENT #177990, OFFICE OF THE RECORDER OF TETON COUNTY, IDAHO, BEING MORE PARTICULARLY DESCRIBED AS FOLLOWS:

COMMENCING AT A 3"¢ ALUMINUM CAP RECORDED AT CP&FR #107327 IN THE OFFICE OF THE RECORDER OF SAID COUNTY AND THE NORTHEAST CORNER OF SAID SECTION 36; THENCE S0'25'14"E 1325.83 FEET TO A 2"¢ ALUMINUM CAP; THENCE S89'10'14"W 90.16 FEET ALONG THE SOUTH LINE OF LOT 10 OF THE SYRINGA PARK SUBDIVISION AS RECORDED ON PLAT #97731 IN THE OFFICE OF THE RECORDER OF SAID COUNTY TO A ½"¢ REBAR WITH A YELLOW PLASTIC CAP INSCRIBED "AW ENG LS 2860"; THENCE S89'15'11"W 860.12 FEET ALONG THE SOUTH LINE OF SAID SYRINGA PARK SUBDIVISION TO THE SOUTHWEST CORNER OF LOT 8 OF SAID SUBDIVISION AND A 2"¢ ALUMINUM CAP INSCRIBED "AW ENG PE-LS 2860" AND THE TRUE POINT OF BEGINNING;

THENCE S89 13'28"W 378.05 FEET ALONG THE SOUTH LINE OF LOT 1 OF THE FOREST RIDGE SUBDIVISION AS RECORDED ON PLAT #128174 OF SAID COUNTY, TO A 2" ALUMINUM CAP INSCRIBED "  $\chi_s$  AW ENG PE-LS 2860":

THENCE SO 30'52"E 318.36 FEET TO A 2" ALUMINUM CAP INSCRIBED "NELSON ENGR. PLS 11543";

THENCE N67'24'45"E 193.39 FEET TO A 2" ALUMINUM CAP INSCRIBED "NELSON ENGR. PLS 11543";

THENCE N90'00'E 233.68 FEET TO A 2" ALUMINUM CAP INSCRIBED "NELSON ENGR. PLS 11543";

THENCE NO0'00'E 20.00 FEET TO A 2" ALUMINUM CAP INSCRIBED "NELSON ENGR. PLS 11543"; THENCE N36'38'14"E 301.49 FEET TO THE SOUTH LINE OF SAID LOT 8

THENCE N36'38'14"E 301.49 FEET TO THE SOUTH LINE OF SAID LOT 8 OF THE SYRINGA PARK SUBDIVISION AND A 2" ALUMINUM CAP INSCRIBED "NELSON ENGR. PLS 11543";

THENCE S89'15'11"W 229.42 FEET ALONG THE SOUTH LINE OF SAID LOT 8 TO THE POINT OF BEGINNING;

CONTAINING 3.00 ACRES MORE OR LESS.

SUBJECT TO A 60 FOOT WIDE PUBLIC ACCESS EASEMENT AS RECORDED ON INSTRUMENT #125600 OF SAID OFFICE OF THE RECORDER.

THE BASIS OF BEARING FOR THIS SURVEY IS NO 25'14"W FOR THE EAST LINE OF THE NORTHEAST QUARTER OF SECTION 36 AS SHOWN HEREON.

## Survey #191689

#### PROPERTY DESCRIPTION

LOT 2N-A

PART OF THE NORTH HALF OF LOT 2N, BLOCK 8, CITY OF VICTOR, TETON COUNTY, IDAHO, BEING FURTHER DESCRIBED AS:

FROM THE NORTHEAST CORNER OF SAID BLOCK 8, S 89°16'00"W, 235.00 FEET TO THE POINT OF BEGINNING; THENCE SOUTH, 165.00 FEET TO A POINT; THENCE S 89°16'00"W, 95.00 FEET TO A POINT; THENCE NORTH, 165.00 FEET TO A POINT; THENCE N 89°16'00"E, 95.00 FEET TO THE POINT OF BEGINNING.

CONTAINS 0.36 ACRES (15,674 sq. ft.) MORE OR LESS.

TOGETHER WITH AND SUBJECT TO A 20 FOOT WIDE DRIVEWAY EASEMENT BEING FURTHER DESCRIBED AS: BEGINNING AT THE NORTH PROPERTY CORNER COMMON TO PARCELS 2N-A AND 2N-B, BLOCK 8, CITY OF VICTOR AND RUNNING THENCE 10 FEET EACH SIDE OF THE PROPERTY LINE COMMMON TO SAID PARCELS 2N-A AND 2N-B, SOUTH 70 FEET TO THE POINT OF ENDING:

### Survey #191689

#### PROPERTY DESCRIPTION

LOT 2N-B

PART OF THE NORTH HALF OF LOT 2N, BLOCK 8, CITY OF VICTOR, TETON COUNTY, IDAHO, BEING FURTHER DESCRIBED AS:

FROM THE NORTHEAST CORNER OF SAID BLOCK 8, S 89°16'00"W, 165.00 FEET TO THE POINT OF BEGINNING; THENCE SOUTH, 165.00 FEET TO A POINT; THENCE S 89°16'00"W, 70.00 FEET TO A POINT; THENCE NORTH, 165.00 FEET TO A POINT; THENCE N 89°16'00"E, 70.00 FEET TO THE POINT OF BEGINNING.

CONTAINS 0.27 ACRES, (11,549 sq. ft.) MORE OR LESS.

TOGETHER WITH AND SUBJECT TO A 20 FOOT WIDE DRIVEWAY EASEMENT BEING FURTHER DESCRIBED AS: BEGINNING AT THE NORTH PROPERTY CORNER COMMON TO PARCELS 2N-A AND 2N-B, BLOCK 8, CITY OF VICTOR AND RUNNING THENCE 10 FEET EACH SIDE OF THE PROPERTY LINE COMMMON TO SAID PARCELS 2N-A AND 2N-B, SOUTH 70 FEET TO THE POINT OF ENDING.

# Survey #196592 Deed #196593

#### PARCEL 3A

A parcel of land located in the south half of the southwest quarter of Section 26, Township 4 North, Range 45 East of the Boise Meridian, Teton County, Idaho and more particularly described as follows:

COMMENCING AT a 5/8 inch rebar with no cap and the south quarter corner of said Section 26, corner perpetuation and filing record #90510;

thence S89°25'26"W 900.01 feet along the south line of the southwest quarter of said Section 26 to a bent rebar with no cap and the POINT OF BEGINNING for this description;

thence N00°25'51"W 363.00 feet;

thence S89°23'05"W 383.29 feet;

thence S00°25'51"E 100.80 feet to the northeast corner of the Brent Park Subdivision as shown on the Brent Park Subdivision Plat, instrument #157225, recorded in the Teton County Clerk's Office, Teton County, Idaho;

thence continuing S00°25'51"E 262.20 feet along the east line of said Brent Park Subdivision to a ½ inch rehar with no cap and the south line of the southwest quarter of said Section 26;

thence N89°23'05"E 383.29 feet along the south line of the southwest quarter of said Section 26 to the POINT OF BEGINNING.

SUBJECT TO a 24 foot-wide county road and utility easement the south line of which is parallel and coincident with the south line of the southwest quarter of said Section 26:

This description contains 3.19 acres more or less.

The basis of bearing for this description is S89°25'26"W for the south line of the southwest quarter of said Section 26 determined by GPS measurements using the WGS 84 coordinate system.

### Survey #196592 Deed #196594

#### PARCÉL 3B

A parcel of land located in the south half of the southwest quarter of Section 26, Township 4 North, Range 45 East of the Boise Meridian, Teton County, Idaho and more particularly described as follows:

COMMENCING AT a 5/8 inch rebar with no cap and the south quarter corner of said Section 26, corner perpetuation and filing record #90510;

thence N00°24'47"W 363.15 feet to a zebar with plastic cap and the POINT OF BEGINNING for this description;

thence S89°24'52"W 900.13 feet to a rebar with plastic cap inscribed "AW ENG 2860";

thence S89°23'05"W 383.29 feet to a rebar with aluminum cap inscribed "NELSON ENGR PLS 11543";

thence S00°25'51"E 100.80 feet to a rebar with aluminum can inscribed "NELSON ENGR PLS 11543" and the northeast corner of the Brent Park Subdivision as shown on the Brent Park Subdivision Plat, instrument #157225, recorded in the Teton County Clerk's Office, Teton County, Idaho;

thence S89°25'56"W 291.68 feet to a rebar with aluminum cap inscribed "AW ENG 2860";

thence N00°25'44"W 1,067.68 feet to the north line of the south half of the southwest quarter of said Section 26;

thence NS9°21'30"E 1,575.37 feet along the north line of the south half of the southwest quarter of said Section 26 to the northeast corner of the southwest quarter of said Section 26 (center south 1/16th corner);

thence S00°24'47"E 968.3.1 feet along the east line of the southwest quarter of said Section 26 to the POENT OF BEGINNING.

This description contains 35.67 acres more or less.

The basis of bearing for this description is S89°25'26"W for the south line of the southwest quarter of said Section 26 determined by GPS measurements using the WGS 84 coordinate system.

## Survey #194239 Deed #196492

PART OF THE SW 174 OF SECTION 26, TWP. 6N., RNG. 44E., B.M., TETON COUNTY, IDAHO, BEING FURTHER DESCRIBED AS: FROM THE NORTHWEST CORNER OF SAID SECTION 35, N 00°21'26"E, 1417.00 FEET ALONG THE WESTERN BOUNDARY OF SAID SECTION 26 TO THE POINT OF BEGINNING; THENCE N 00°21'26"E, 1212.12 FEET ALONG THE WESTERN BOUNDARY OF SAID SECTION 26 TO A POINT; THENCE S 89°55'16"E, 1321.44 FEET TO A POINT; THENCE S 00°22'58"W, 1315.73 FEET TO A POINT; THENCE N 89°52'14"W, 479.34 FEET TO A POINT; THENCE N 07°53'00"E, 70.84 FEET TO A POINT; THENCE N 07°53'00"E, 70.84 FEET TO A POINT;

CONTAINS 38.21 ACRES MORE OR LESS.

## Survey #194239 Deed #196492

THE W 1/2 NW 1/4 OF SECTION 35, THE S 1/2 SW 1/4 AND PART OF THE NW 1/4 SW 1/4 OF SEETION 26, TWP. 6N., RNG. 44E., B.M., TETON COUNTY, IDAHO, BEING FURTHER DESCRIBED AS: FROM THE NORTHWEST CORNER OF SAID SECTION 35, N 00°21'26"E, 14 17.00 FEET ALONG THE WESTERN BOUNDARY OF SAID SECTION 26 TO THE POINT OF BEGINNING; THENCE S 87\*42'00"E, 851.26 FEET TO A POINT; THENCE S 07\*53'00"W, 70.84 FEET TO A POINT; THENCE S 89\*52\*14 "E, 1800.17 FEET TO A POINT; THENCE S 00°24'30"W, 1316.90 FEET TO THE S 1/4 CORNER OF SAID SECTION 26; THENCE N 89"49'12"W, 1320.24 FEET ALONG THE SOUTHERN BOUNDARY OF SAID SECTION 26 TO A POINT; THENCE S 00°15'00"E, 2631.58 FEET TO A POINT; THENCE N 89°42'26"W, 1308.59 FEET TO THE W 1/4 CORNER OF SAID SECTION 35; THENCE N 00°30'16"W, 2629.12 FEET ALONG THE WESTERN BOUNDARY OF SAID SECTION 35 TO THE NW CORNER OF SAID SECTION 35; THENCE N 00"21'26"E, 1417.00 FEET ALONG THE WESTERN BOUNDARY OF SAID SECTION 26 TO THE POINT OF BEGINNING.

CONTAINS 160.82 ACRES MORE OR LESS.

# Survey #199326 CW Deed #199325

### PROPERTY DESCRIPTION

### PARCEL 2

PART OF THE N 1/2 SW 1/4 NW 1/4 OF SECTION 17, TWP. 5N., RNG. 45E., B.M., TETON COUNTY, IDAHO, BEING FURTHER DESCRIBED AS: FROM THE WEST 1/4 CORNER OF SAID SECTION 17, N 00°13'07"E, 664.02 FEET AND S 89°20'31"E, 661.04 FEET TO THE POINT OF BEGINNING; THENCE N 00°10'34"E, 331.99 FEET TO A POINT; THENCE N 00°13'07"E, 332.01 FEET TO A POINT; THENCE N 00°13'07"E, 332.01 FEET TO A POINT; THENCE S 89°20'18"E, 1321.09 FEET TO A POINT; THENCE S 89°20'18"E, 1321.09 FEET TO A POINT; THENCE S 00°08'01"W, 663.95 FEET TO A POINT; THENCE N 89°20'31"W, 661.04 FEET TO THE POINT OF BEGINNING.

CONTAINS 15.11 ACRES MORE OR LESS.

SUBJECT TO A 30 FOOT COUNTY ROAD AND UTILITY EASEMENT ALONG THE WESTERN BOUNDARY OF SAID PROPERTY.

TOGETHER WITH A 30 FOOT ROAD AND UTILITY EASEMENT BEING FURTHER DESCRIBED AS: FROM THE WEST 1/4 CORNER OF SECTION 17, N 00°13'07''E, 679.02 FEET TO THE CENTERLINE BEING THE POINT OF BEGINNING; THENCE S 89°20'31''E, 661.03 FEET TO THE POINT OF ENDING.

Correction Warranty Deed & Survey to Deed #196817 & Survey #196806

# Survey #199326 CW Deed #199324

### PROPERTY DESCRIPTION

#### PARCEL 1

PART OF THE N 1/2 SW 1/4 NW 1/4 OF SECTION 17, TWP. 5N., RNG. 45E., B.M., TETON COUNTY, IDAHO, BEING FURTHER DESCRIBED AS: FROM THE WEST 1/4 CORNER OF SAID SECTION 17, N 00°13'07"E, 664.02 FEET AND S 89°20'31"E, 661.04 FEET TO THE POINT OF BEGINNING; THENCE N 89°20'31"W, 661.04 FEET TO A POINT; THENCE N 00°13'07"E, 332.01 FEET TO A POINT; THENCE S 89°20'24"E, 660.79 FEET TO A POINT; THENCE S 00°10'34"W, 331.99 FEET TO THE POINT OF BEGINNING.

CONTAINS 5.04 ACRES MORE OR LESS.

SUBJECT TO A 30 FOOT COUNTY ROAD AND UTILITY EASEMENT ALONG THE WESTERN BOUNDARY OF SAID PROPERTY.

ALSO SUBJECT TO A 30 FOOT ROAD AND UTILITY EASEMENT ALONG THE SOUTHERN BOUNDARY OF SAID PROPERTY.

Correction Warranty Deed & Survey to Deed #196807 & Survey #196806

### Deed #196862 Survey #196863

### PROPERTY DESCRIPTION

Deleted Jo Beleted 32

Tax #6021

SE 1/4 SE 1/4

PART OF THE SE #4 SE 1/4 SECTION 2, TWP. 4N., RNG. 49E., B.M., TETON COUNTY, IDAHO, BEING FURTHER DESCRIBED AS: COMMENCING AT THE SE CORNER OF SAID SECTION 2; THENCE N 89°24 04 "W, ALONG THE SOUTH LINE OF SAID SECTION 2, \$13.98 FEET TO A POINT; THENCE N 00°33'00"W, 556.44 FEET TO A POINT; THENCE N 00°14'30"W, 103.60 FEET TO A POINT; THENCE N 89°24 04 "W, 12.30 FEET TO A POINT; THENCE N 00°17'13 W, 662.67 FEET TO A POINT; THENCE S 89°24 00"E, 1327.76 FEET TO A POINT; THENCE S 00°19'48"E, 1322.67 FEET TO THE POINT OF BEGINNING.

CONTAINS 40.12 ACRES MORE OR LESS.

SUBJECT TO A COUNTY ROAD AND UTILITY EASEMENT ALONG THE SOUTHERN PROPERTY LINE.

# Survey #197217 Survey #197219

<u>Property Description for Lot 5A:</u> A part of Lot 5, Block 13, Driggs Townsite, located in Section 26, Township 5 North, Range 45 East, B.M., Teton County, Idaho. Being further described as; Commencing at the SE corner of said Block 13; Thence N 89'58'08" W, 214.47 feet along the south boundary of Block 13; Thence N 00'00'44" W, 104.35 feet to the point of beginning;

Thence N 00'00'44" E, 110.16 feet to a point; Thence S 89'58'16" E, 103.88 feet to a point; Thence S 00'01'48" W, 110.16 feet to a point; Thence N 89'58'12" W, 103.00 feet to the point of beginning.

Contains 0.26 acres, more or less;

Subject to a 10 foot wide strip utility easement, being the easterly 10 feet of said Lot 5A, Block 13.

# Survey #197217 Survey #197219

### Property Description for Lot 5B:

A part of Lot 5, Block 13, Driggs Townsite, located in Section 26, Township 5 North, Range 45 East, B.M., Teton County, Idaho. Being further described as; Commencing at the SE corner of said Block 13; Thence N 00'00'52"E, 89.70 feet along the east boundary of Block 13, to the point of beginning; Thence N 89'58'12" W, 111.60 feet to a point; Thence N 00'01'48" E, 124.81 feet to a point; Thence S 89'58'16" E, 110.60 feet to a point; Thence S 00'00'52" W, 124.82 feet along the east boundary of

Block 13, to the point of beginning;

Contains 0.32 acres, more or less.

Subject to a 30 foot wide strip access and utility easement, being the northerly 30 feet of said Lot 5B, and a 10 foot wide strip utility easement, being the westerly 10 feet of said Lot 5B, Block 13.

# Survey #197218 Survey #197219

#### Property Description for Lot 8A:

A part of Lot 8, Block 13, Driggs Townsite, located in Section 26, Township 5 North, Range 45 East, B.M., Teton County, Idaho. Being further described as; Commencing at the SE Corner of said Block 13; Thence N 89'58'08" W, 112.31 feet along the south boundary of Block 13, to the point of beginning; Thence N 89'58'08" W, 102.16 feet continuing along the south boundary of Block 13, to a point; Thence N 00'00'44" E, 104.35 feet to a point; Thence S 89'58'12" E, 103.00 feet to a point; Thence S 00'01'48" W, 104.35 feet to the point of beginning;

Contains 0.25 acres, more or less.

# Survey #197218 Survey #197219

<u>Property Description for Lot 8B:</u> A part of Lot 8, Block 13, Driggs Townsite, located in Section 26, Township 5 North, Range 45 East, B.M., Teton County, Idaho. Being further described as; Beginning at the SE corner of said Block 13; Thence N 89'58'08" W, 112.31 feet along the south boundary of Block 13, to a point; Thence N 00°01'48" E; 89.70 feet to a point; Thence S 89'58'12" E, 111.60 feet to a point; Thence S 00'00'52" W, 89.70 feet along the east boundary of Block 13, to the point of beginning;

Contains 0.23 acres, more or less.

## Survey #197197

#### PROPERTY DESCRIPTION

#### LOT 4-W

PART OF LOT 4, BLOCK 19 OF DRIGGS ORIGINAL TOWNSITE, LOCATED IN SECTION 26, TWP. SN., RNG. 45E., B.M., TETON COUNTY IDAHO, BEING FURTHER DESCRIBED AS: FROM THE NE CORNER OF BLOCK 19, S 00°01'09"W, 107.27 FEET, AND N 89°58'04"W, 107.23 FEET TO THE POINT OF BEGINNING; THENCE S 00°01'10"W, 107.27 FEET TO A POINT; THENCE N 89°58'00"W, 107.24 FEET TO A POINT; THENCE N 00°01'00"E, 107.26 FEET TO A POINT; THENCE S 89°58'04"E, 107.24 FEET TO THE POINT OF BEGINNING.

CONTAINS 0.26 ACRES (11,502 SQ. FT.) MORE OR LESS.

TOGETHER WITH A 20 FOOT ROAD AND UTILITY EASEMENT ACROSS THE SOUTHERN PROPERTY BOUNDARY OF LOT 4-E.

SUBJECT TO A 20 FOOT UTILITY EASEMENT ALONG THE SOUTHERN PROPERTY BOUNDARY.

## Survey #197197

### PROPERTY DESCRIPTION

LOT 4-E PART OF LOT 4, BLOCK 19 OF DRIGGS ORIGINAL TOWNSITE, LOCATED IN SECTION 26, TWP. SN., RNG. 45E., B.M., TETON COUNTY IDANO, BEING FURTHER DESCRIBED AS: FROM THE NE CORNER OF BLOCK 19, S 00°01'09"W, 107.27 FEET TO THE POINT OF BEGINNING; THENCE S 00'01'09"W, 107.27 FEET TO A POINT; THENCE N 89"58'00"W, 107.23 FEET TO A POINT; THENCE N 00"01'10"E, 107.23 FEET TO A POINT; THENCE S 89"58'04"E, 107.23 FEET TO THE POINT OF BEGINNING.

CONTAINS 0 26 ACRES ( 11,502 SQ. FT.) MORE OR LESS.

SUBJECT TO A 20 FOOT ROAD AND UTILITY EASEMENT ALONG THE SOUTHERN PROPERTY BOUNDARY.

## Survey #190477

### PROPERTY DESCRIPTION

#### PARCEL 1

PART OF THE NE 1/4 SECTION 10, TWP. 3N., RNG. 45E., B.M., TETON COUNTY, IDAHO, BEING FURTHER DESCRIBED AS: FROM THE NORTH QUARTER CORNER OF SAID SECTION 10, S 89°55'43"E, 1055.74 FEET TO THE POINT OF BEGINNING; THENCE \$ 89°55'43"E, 165.00 FEET TO A POINT; THENCE \$ 00°24'19"E, 263.90 FEET TO A POINT; THENCE WEST, 169.02 FEET TO A POINT; THENCE WEST, 169.02 FEET TO A POINT; THENCE N 00°28'01"E, 264.10 FEET TO THE POINT OF BEGINNING.

CONTAINS 1.0 ACRES, (44,089 sq. ft.).

SUBJECT TO A 30 FOOT WIDE ROAD AND UTILITY EASEMENT AS DESCRIBED IN INSTRUMENT #188230 AND INSTRUMENT #188231.

### Survey #190477

### PROPERTY DESCRIPTION

#### PARCEL 2

PART OF THE NE 1/4 SECTION 10, TWP. 3N, RNG. 45E, B.M. TETON COUNTY, IDAHO, BEING FURTHER DESCRIBED AS: FROM THE NORTH QUARTER CORNER OF SAID SECTION 10, S 89°55'43"E, 1055.74 FEET AND S 00°28'01"W, 264.10 FEET TO THE POINT OF BEGINNING; THENCE EAST, 169.02 FEET TO A POINT; THENCE S 00°24'19"E, 319.19 FEET TO A POINT; THENCE S 47°01'14"W, 133.12 FEET TO A POINT; THENCE S 47°01'14"W, 133.12 FEET TO A POINT; THENCE S 80°00'00"W, 80.00 FEET TO A POINT; THENCE S 80°00'00"W, 80.00 FEET TO A POINT; THENCE N 16°31'59"W, 208.81 FEET TO A POINT; THENCE N 81°06'33"E, 63.34 FEET TO A POINT; THENCE N 00°28'01"E, 213.88 FEET TO THE POINT OF BEGINNING.

CONTAINS 168 ACRES MORE OR LESS, (73,350 sq. ft.).

TOGETHER WITH A 30 FOOT WIDE ROAD AND UTILITY EASEMENT AS DESCRIBED IN INSTRUMENT #188230 AND INSTRUMENT #188231.

# Survey #186697

#### **PROPERTY DESCRIPTION**

PARCEL 1 - NE 174 SW 1/4

THE NE 1/4 SW 1/4 SECTION 34, TWP. 4N., RNG. 45E., B.M., TETON COUNTY, IDAHO, LESS THE FOLLOWING DESCRIBED PARCEL BEING: FROM THE WEST 1/4 CORNER OF SAID SECTION 34, S 89°55'38"E, 1320.20 FEET AND S 00°15'11"W, 991.00 FEET TO THE POINT OF BEGINNING; THENCE S 89°44'02"E, 233.53 FEET TO A POINT; THENCE S 00°04'06"W, 336.39 FEET TO A POINT; THENCE N 89°58'07"W, 234.62 FEET TO A POINT; THENCE N 89°58'07"W, 234.62 FEET TO A POINT; THENCE N 00°15'11"E, 337.35 FEET TO THE POINT OF BEGINNING.

CONTAINS 38.43 ACRES MORE OR LESS.

# Survey #186697

#### **PROPERTY DESCRIPTION**

PARCEL 2

PART OF THE NE 1/4 SW 1/4 SECTION 34, TWP. 4N., RNG. 45E., B.M., TETON COUNTY, IDAHO, BEING FURTHER DESCRIBED AS: FROM THE W 1/4 CORNER OF SAID SECTION 34, S 89°55'38"E, 1320.20 FEET AND S 00°15'11"W, 991.00 FEET TO THE POINT OF BEGINNING; THENCE S 89°44'02"E, 233.53 FEET TO A POINT; THENCE S 00°04'06"W, 336.39 FEET TO A POINT; THENCE N 89°58'07"W, 234.62 FEET TO A POINT; THENCE N 00°15'11"E, 337.35 FEET TO THE POINT OF BEGINNING.

CONTAINS 1.81 ACRES MORE OR LESS

# Survey #186757 Deed #186761

### Parcel No. 2

A PART OF THE SOUTH HALF OF THE NORTH HALF AND A PART OF THE NORTH HALF OF THE SOUTH HALF OF SECTION 17, TOWNSHIP 4 NORTH, RANGE 46 EAST OF THE BOISE MERIDIAN. BEGINNING AT EAST QUARTER CORNER OF SAID SECTION; RUNNING THENCE SOUTH 00°28'23" EAST 1321.89 FEET TO THE SOUTHEAST CORNER OF THE NORTH HALF OF SAID SOUTH HALF; THENCE NORTH 89"54'26" WEST 3971.68 FEET TO THE SOUTHWEST CORNER OF THE NORTH HALF OF SAID SOUTH HALF; THENCE NORTH 00°16'43" EAST 1321.58 FEET ALONG THE WEST LINE OF SAID SECTION TO THE WEST QUARTER CORNER OF SAID SECTION; THENCE NORTH 00"16'43" EAST 100.00 FEET ALONG SAID WEST LINE TO THE SOUTHWEST CORNER OF THE ZOHNER PROPERTY; THENCE ALONG THE BOUNDARY LINE OF SAID ZOHNER PROPERTY THE FOLLOWING FIVE (5) COURSES; (1) SOUTH 81"32'05" EAST 102.76 FEET; (2) NORTH 51"10'38" EAST 384.66 FEET; (3) NORTH 58"23'33" EAST 202.77 FEET; (4) NORTH 74"20'56" EAST 106.82 FEET; (5) NORTH 00"16'43" EAST 130.41 FEET; THENCE NORTH 08"51'55" EAST 737.69 FEET TO THE NORTH LINE OF THE SOUTH HALF OF SAID NORTH HALF; THENCE SOUTH 89"54'53" EAST 3151.74 FEET ALONG SAID NORTH LINE TO THE NORTHEAST CORNER OF THE SOUTH HALF OF SAID NORTH HALF; THENCE SOUTH 00°28'23" EAST 1321.89 FEET ALONG THE EAST LINE OF SAID SECTION TO THE POINT OF BEGINNING. CONTAINING 222.74 ACRES.

LESS THE WEST 30.00 FEET FOR A COUNTY ROAD.

# Survey #190110 Deed #190108

### Parcel No. 1

A PART OF THE SOUTH HALF OF THE NORTH HALF OF SECTION 17, TOWNSHIP 4 NORTH, RANGE 46 EAST OF THE BOISE MERIDIAN. BEGINNING AT A POINT ON THE EAST RIGHT-OF-WAY LINE OF 200 EAST STREET LOCATED 1321.58 FEET SOUTH OO'16'43" WEST TO THE NORTHWEST CORNER OF SOUTH HALF OF SAID NORTH HALF AND SOUTH 89"54"53" EAST 30.00 FEET FROM THE NORTHWEST CORNER OF SAID SECTION; RUNNING THENCE SOUTH 89°54'53" EAST 755.25 FEET ALONG THE NORTH LINE OF SOUTH HALF OF SAID NORTH HALF; THENCE SOUTH 08"51'55" WEST 256.26 FEET TO THE CENTER OF DARBY CREEK; THENCE ALONG THE CENTER OF DARBY CREEK THE FOLLOWING EIGHT COURSES (1) SOUTH 75"12"05" WEST 118.14 FEET; (2) NORTH 79°56'25" WEST 76.13 FEET; (3) SOUTH 59"46'29" WEST 91.70 FEET; (4) SOUTH 83"05'36" WEST 134.10 FEET; (5) SOUTH 88\*22'04" WEST 140.24 FEET; (6) NORTH 78\*50'44" WEST 85.87 FEET; (7) SOUTH 33"18'40" WEST 78.53 FEET; (8) SOUTH 43"50'41" WEST 70.43 FEET TO SAID EAST RIGHT-OF-WAY LINE; THENCE NORTH 00"16'43" EAST 437.30 FEET ALONG SAID EAST RIGHT-OF-WAY LINE TO THE POINT OF BEGINNING. CONTAINING 5.34 ACRES.

# Survey #190110 Deed #190109

### Parcel No. 2

A PART OF THE SOUTH HALF OF THE NORTH HALF OF SECTION 17, TOWNSHIP 4 NORTH, RANGE 45 EAST OF THE BOISE MERIDIAN. BEGINNING AT A POINT ON THE EAST RIGHT-OF-WAY LINE OF 200 EAST STREET AND THE CENTER LINE OF DARBY CREEK LOCATED 1321.58 FEET SOUTH 00"16'43" WEST TO THE NORTHWEST CORNER OF SOUTH HALF OF SAID NORTH HALF AND SOUTH 89"54'53" EAST 30.00 FEET AND SOUTH 00°16'43" WEST 437.30 FEET FROM THE NORTHWEST CORNER OF SAID SECTION; RUNNING THENCE ALONG THE CENTER LINE OF DARBY CREEK THE FOLLOWING EIGHT COURSES (1) NORTH 43°50'41" EAST 70.43 FEET; (2) NORTH 33"18'40" EAST 78.53 FEET; (3) SOUTH 78"50'44" EAST 85.87 FEET; (4) NORTH 88°22'04" EAST 140.24 FEET; (5) NORTH 83°05'36" EAST 134.10 FEET; (6) NORTH 59'46'29" EAST 91.70 FEET; (7) SOUTH 79'56'25" EAST 76.13 FEET; (8) NORTH 75°12'05" EAST 118.14 FEET; THENCE SOUTH 08°51'55" WEST 481.43 FEET TO THE NORTHEAST CORNER OF THE ZOHNER PROPERTY; THENCE NORTH 89°54'53" WEST 645.11 FEET ALONG SAID NORTH LINE TO SAID EAST RIGHT-OF-WAY LINE; THENCE NORTH 00"16'43" EAST 291.75 FEET ALONG SAID RIGHT-OF-WAY LINE TO THE POINT OF BEGINNING. CONTAINING 6.38 ACRES.

# Survey 174838

### PARCEL 2 (GLADYS DAVIS)

A PORTION OF SECTION 26, TWP. 5N., RNG. 4SE., B.M., TETON'COUNTY, IDAHO BEING FURTHER DESCRIBED AS: FROM THE CENTER 1/4 CORNER, WEST, 49.50 FEET, TO THE POINT OF BEGINNING; THENCE S 89°50'04"W, 118.00 FEET TO A POINT; THENCE N 00°09'56"W, 120.00 FEET TO A POINT; THENCE N 89°50'04E, 118.00 FEET TO A POINT; THENCE S 00°09'56"E, 120.00 FEET TO THE POINT OF BEGINNING.

CONTAINS 0.33 ACRES MORE OR LESS.

Ą,

### Survey #178796

#### PARCEL 2

A PORTION OF THE SW 124 SE 124, SECTION 19, TWP. 3N., RNG., 46E., B.M., TETON COUNTY, IDAHO, BEING FURTHER DESCRIBED AS:

FROM THE SOUTH 1/4 CORNER OF SAID SECTION 19. RUNNING THENCE N 00°04'44" W. 1316.70 FEET ALONG THE CENTER 1/4 LINE OF SECTION 19 TO THE NW CORNER OF THE SW 1/4 SE 1/4: THENCE S 89°46'47" E. 317.17 FEET ALONG THE SECTION 1/16 LINE TO THE TRUE POINT OF BEGINNING; THENCE S 89°46'47" E. 134.02 FEET ALONG THE SECTION 1/16 LINE TO A POINT; THENCE S 21°21'12" E. 200 FEET TO A POINT; THENCE S 21°21'12" E. 200 FEET TO A POINT; THENCE 203.40 FEET ALONG A 6416.20 FOOT RADIUS CURVE TO THE LEFT WITH A CENTRAL ANGLE OF 01°48'59" AND A CHORD BEARING OF N\_23:8'45" WA F

CONTAINS 0.56 ACRES. MORE OR LESS.

### Deed #110214

### PROPERTY DESCRIPTION

A PORTION OF THE NE 1/4, SECTION 7. TWP 3No., RNU. 45E., B.M., TETON COUNTY, IDAHO, BEING FURTHER DESCRIBED AS: COMMENCING AT A POINT S B9° 52' 50° E, 561.24 FEET FROM THE SW CORNER OF THE NE 1/4 OF SAID SECTION 7: THENCE N 02° 30' 00° W, 189.03 FEET TO A POINT: THENCE S B7° 30' 00° W, 212.50 FEET TO A POINT: THENCE S B7° 30' 00° W, 212.50 FEET TO A POINT: THENCE S B7° 30' 00° E, 721.74 FEET TO A POINT: THENCE S B9° 52' 50° E, 721.74 FEET TO A POINT: THENCE S 00° 33' 15° E, 300.00 FEET TO A POINT: THENCE N B9° 52' 50° W, 528.76 FEET TO THE POINT OF BEGINNING.

SUBJECT TO A COUNTY ROAD AND UTILITY EASEMENT ALONG THE NORTHWEST PROPERTY LINE.

### Deed #198361

### Parcel #3:

From the North ¼ Corner of Section 35, Township 5 North, Range 45 East Boise Meridian, Teton County, Idaho and running thence South 908.50 feet along the West line of the SE ¼ and S89°57'00"E 49.50 feet to a point on the Highway Right of Way line, the point of beginning.

Thence North 66.00 feet to an Iron pin point;

thence S89°57'00"E (East) 330.00 feet along the property line to a point;

thence South 66.00 feet more or less to a point;

Thence N89°57'00"W (West) 330.00 feet to a point on Highway Right of Way to the point of beginning.

Subject to all easements, rights-of-way, covenants, conditions, restrictions, reservations, applicable building and zoning ordinances and use regulations of record, and payment of accruing present year taxes and assessments as agreed to by the parties hereto.

### DEED # 150623 SURVEY # 177458

The North ½, East ½, Southwest 1/4, Northeast 1/4, Northwest 1/4 Section 1, Township 4N, Range 45 E., B.M., Teton County, Idaho. Being further described as: Commencing at the North 1/4 corner of said Section 1, thence N 89°55'15"W, 662.19 feet along the section line to a point; Thence S 0°10'19"E, 663.09 feet to the point of beginning: Thence S 0°10'19"E, 331.54 feet to a point; Thence N 89°59'07"W, 331.08 feet to a point; Thence N 0°10'21"W, 331.67 feet to a point; Thence S 89°57'50"E, 331.09 feet to the point of beginning.

Replaces Tax # 4371

### DEED # 150623 SURVEY # 177458

The South ½, East ½, Southwest 1/4, Northeast 1/4, Northwest 1/4 Section 1, Township 4N, Range 45 E., B.M., Teton County, Idaho. Being further described as: Commencing at the North 1/4 corner of said Section 1, thence N 89°55'15"W, 662.19 feet along the section line to a point; Thence S 0°10'19"E, 994.63 feet to the point of beginning: Thence S 0°10'19"E, 331.54 feet to a point; Thence S 89°59'35"W, 331.08 feet to a point; Thence N 0°10'21"W, 331.67 feet to a point; Thence S 89°59'07"E, 331.08 feet to the point of beginning.

Replaces Tax # 4372

# DEED # 150940 SURVEY # 211634

Part of the North half Northeast quarter Northwest quarter Section 11, Township 5 North, Range 44 E.,B.M., Teton County, Idaho, being further described as: Commencing at the North quarter corner of Section 11, the point of beginning; Thence S 00°05'28"W, 662.30 feet along the section line to a point; Thence N 89°53'25"W, 661.64 feet to a point; Thence N 00°03'36"E, 622.15 feet to a point; Thence S 89°54'10"E, 662 feet to the point of beginning.

Replaces Tax # 4383

# DEED # 158640 SURVEY # 211634

Part of the N ½ NE ½ NW ½ Section 11, Township 5 North, Range 44 East, Boise Meridian, Teton County, Idaho, being further described as: From the N ½ corner of Section 11, South 00°05'28" West 662.30 feet and North 89°53'25" West 661.64 feet to the true point of beginning; thence North 89°53'25" West 661.64 feet to a point; thence North 00°01'44" East 662.01 feet to a point; thence South 89°54'10" East 662 feet to a point; thence South 00°03'36" West 662.15 feet to the true point of beginning.

Subject to a 60 foot road and utility easement along the western property line running through the Southern property line. Also subject to a 30 foot county road and utility easement along the North property line.

Replaces Tax # 4382

## DEED # 150873 SURVEY # 189210

#### 2nd REVISED COMMITMENT

#### ATTACHED LEGAL DESCRIPTION

#### Order No.: T10009

All of Government Lot 1 and part of the NE¼NW¼ Section 19 TWP, 6N., RNG, 48E., B.M., Teton County, Idaho being further descibed as:

Commencing at the North ¼ Corner of Section 19, said point being the True point of beginning: Thence S 00°14'31"W, 482.98 feet along the East line of said NW¼ to a point in the centerline of Grouse Creek;

Thence S 85°27'56"W, 469.21 feet to a point in the centerline of Grouse Creek;

Thence S 43°32'50"W. 340.00 feet to a point in the centerline of Grouse Creek;

Thence S 26°44'47'W, 228.00 feet to a point in the centerline of Grouse Creek;

Thence S 18°43'16'W, 383.00 feet to a point in the centerline of Grouse Creek;

Thence S 89°47'59"W, 1569.96 feet to the Southwest corner of said Government Lot 1:

Thence N 00°58'57"E, 1308.97 feet along the West line of said Government Lot 1 to the Northwest corner of said Section 19;

Thence N 89°40'59"E, 2464.28 feet along the North line of said Section 19 to the true point of beginning.

#### Subject to the following Easements:

- A County road easement along the Western property boundary

- An Access easement zone being bounded by the following description: Commencing at the Southwest corner of said Government Lot 1,

Thence North 25.0 faet to a point;

Thence East 270.00 feet to a point;

Thence N 09°E, 47.00 feet to a point;

Thence N 48°E, 277.00 feet to a point;

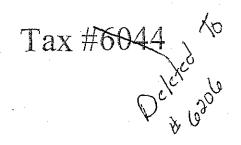
Thence N 77°E, 61.00 feet to a point;

Thence East 515.00 feet to a point;

Thence South 269.00 feet to a point on the Southern property line;

Thence S 89°47'59"VV, 1061.56 feet to the point of beginning.

Replaces Tax # 4377



# DEED # 181896 SURVEY # 157148

A part of Block 2, Driggs First Addition, located in Section 26, Township 5 North, Range 45 East, Boise Meridian, Teton County, Idaho. Being further described as: From the Southwest corner of said Block 2, thence North 268.00 feet along the West line ( Block 2 to the true point of beginning; Thence South 89° 57' 00" East 88.00 feet to a point;


Thence South 107.20 feet to a point;

Thence North 89° 57' 00" West 88.00 feet to a point;

Thence North 107.20 feet along the West line of said Block 2 to the point of beginning.

Subject to a 3 foot easement along the Northern boundary.

Replaces Tax # 4378



# DEED # 171740 SURVEY # 157148

A part of Block 2, Driggs First Addition, located in Section 26, Township 5 North, Range 45 East, Boise Meridian, Teton County, Idaho, being further described as: From the Southwest corner of said Block 2, thence North 160.80 feet along the Western line of Block 2: thence South 39°57'00" East, \$8.00 feet to the true point of beginning; thence North 107.20 feet to a point; thence South 89°57'00" East 118.00 feet to a point; thence South 107.20 feet to a point: thence North \$9°57'00" West 118.00 feet to the point of beginning.

Replaces Tax # 4379

Subject to a 3 foot easement along the Northern boundary.

### DEED # 162406 SURVEY #

A part of the S1/2SW1/4 Section 2, Township 3 North, Range 45 East, Bolse Meridian, Teton County, Idaho, being further described as:

Commencing at the South 1/4 corner of sald Section 2, Thence West 1068.12 feet to the true point of beginning; (which is 1567.5 feet from the Southwest corner of Section 2) Thence West 330.00 feet along the Section line to a point; Thence North 264.00 feet to a point;

Thence East 330.00 feet to a point;

Thence South 264.00 feet to the true point of beginning.

LESS AND EXCEPTING THEREFROM the existing City street along the South boundary of the above described property.

Replaced Tox # 4380

### DEED # 182154 SURVEY # 109166

Beginning at the Northwest corner of Lot 4, Block 10, Victor Townsite, Teton County, Idaho, and running thence South 165 feet, thence East 165 feet, thence North 90 feet, thence West 30 feet, thence North 75 feet, thence West 135 feet to the point of beginning.

Less: Beginning at a point 75.0 feet South from the Northeast corner of Lot 4, Block 10, Townsite of Victor, Teton County, Idaho, thence South 50 feet; thence West 5.0 feet; thence North 50 feet; thence East 5.0 feet to the point of beginning.

### DEED # 153584 SURVEY # 152749

### PROPERTY DESCRIPTIONS

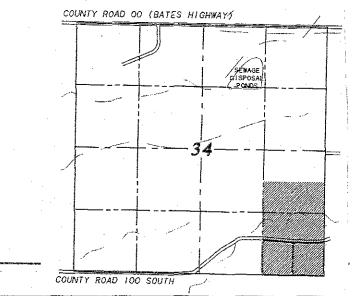
#### PARCEL 2

A PART OF THE NW 1/4 NE 1/4 SECTION 10, TWP. 3N., RNG. 45E., B.M., TETON COUNTY, IDAHO, BEING FURTHER DESCRIBED AS: FROM THE NE CORNER OF SAID SECTION 10, THENCE N 89°50'19" W, 926.97 FEET ALONG THE NORTHERN SECTION LINE AND THENCE S 00°00'40'E. 347.85 FEET TO THE TRUE POINT OF BEGINNING: THENCE S 00°00'40"E, 257.81 FEET TO A POINT: THENCE N 89°31'46"W, 170.04 FEET TO A POINT: THENCE N 00°27'59"E, 257.80 FEET TO A POINT: THENCE S 89°31'46"E. 167.89 FEET TO THE TRUE POINT OF BEGINNING.

CONTAINS 1.00 ACRES, MORE OR LESS.

TOGETHER WITH A 30 FOOT ROAD AND UTILITY EASEMENT RUNNING ALONG THE WESTERN BOUNDARY OF PARCEL 1 AS HEREIN PLATTED AND DESCRIBED.

Replaces Tax # 4452



### DEED # 160061 SURVEY # 153305

Replaces Tax # 4457

### PROPERTY DESCRIPTIONS

#### PARCEL I

A PART OF THE SE 1/4 SE 1/4 OF SECTION 34. TWP. 5N., RNG. 45E., B.M., TETON COUNTY, IDAHO, BEING FURTHER DESCRIBED AS: FROM THE SE CORNER OF SAID SECTION 34, THENCE N 89°44'44"W, 661.92 FEET ALONG THE SOUTHERN SECTION LINE TO THE TRUE POINT OF BEGINNING: THENCE N 89°44'44"W, 661.92 FEET FURTHER ALONG THE SOUTHERN SECTION LINE TO THE SW CORNER OF THE SE 1/4 SE 1/4 OF SAID SECTION 34: THENCE N 00°05'05"E, 728.73 FEET ALONG THE WEST LINE OF THE SE 1/4 SE 1/4 OF SAID SECTION 34 TO A POINT ON THE SOUTHERN RIGHT-OF-WAY LINE OF THE COUNTY ROAD: THENCE ALONG THE COUNTY ROAD RIGHT-OF-WAY, S 86'28'59"E, 662.08 FEET TO A

POINT:

THENCE SOUTH, 691.06 FEET TO THE TRUE POINT OF BEGINNING.

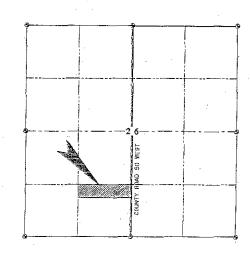
CONTAINS 10.78 ACRES, MORE OR LESS.

#### PARCEL 2

A PART OF THE SE 1/4 SE 1/4 OF SECTION 34, TWP. SN., RNG. 45E., B.M., TETON COUNTY, IDAHO, BEING FURTHER DESCRIBED AS: COMMENCING AT THE SE CORNER OF SAID SECTION 34, SAID POINT BEING THE TRUE POINT OF BEGINNING: THENCE N 89 \* 44 44 W, 661.92 FEET ALONG THE SOUTHERN SECTION LINE OF SAID SECTION 34 TO A POINT: THENCE NORTH, 691.06 FEET TO A POINT ON THE SOUTHERN RIGHT-OF-WAY LINE OF THE COUNTY ROAD: THENCE ALONG THE COUNTY ROAD RIGHT-OF-WAY. S 86°28'59"E, 249.79 FEET TO A POINT: THENCE ALONG THE COUNTY ROAD RIGHT-OF-WAY, 45.97 FEET ALONG A 530.00 FOOT RADIUS CURVE TO THE LEFT, HAVING A CENTRAL ANGLE OF 04'58'10" AND A CHORD BEARING S 88°58'04"E, 45.95 FEET TO A POINT: THENCE ALONG THE COUNTY ROAD RIGHT-OF-WAY. N 88°32'51"E, 200.00 FEET TO A POINT: THENCE ALONG THE COUNTY ROAD RIGHT-OF-WAY, 169.20 FEET ALONG A 780.00 FOOT RADIUS CURVE TO THE LEFT, HAVING A CENTRAL ANGLE OF 12.25'43" AND A CHORD BEARING N 82°19'59"E, 168.87 FEET TO A POINT ON THE EASTERN SECTION LINE OF SAID SECTION 34: THENCE S 00'03'08"W, 705.44 FEET ALONG THE EASTERN SECTION LINE OF SAID SECTION 34 TO THE POINT OF BEGINNING.

CONTAINS TO 39 ACRES MORE OR LESS

### DEED # 167033 SURVEY # 154839



#### PROPERTY DESCRIPTION

PARCEL 2

A PART OF THE SE I/4 SW I/4 SECTION 26, TWP. 6N, RNG. 45E., B.M., TETON COUNTY, IDAHO, BEING FURTHER DESCRIBED AS: FROM THE S I/4 CORNER OF SAID SECTION 26, THENCE N 00°26'08"E, 992.11 FEET ALONG THE SECTION LINE TO A POINT: THENCE N 89°39'53"W, 792.00 FEET TO THE TURE POINT OF BEGINNING; THENCE N 89°39'53"W, 528.00 FEET FURTHER TO A POINT; THENCE N 00°26'08"E, 330.00 FEET TO A POINT ON THE I/16 LINE; THENCE S 69°39'53"E, 528.00 FEET ALONG THE I/16 LINE; THENCE S 69°39'53"E, 528.00 FEET TO THE TRUE POINT BEGINNING

CONTAINS 4.00 ACRES MORE OR LESS.

SUBJECT TO A 60 ROAD AND UTILITY EASEMENT ALONG THE SOUTHERN BOUNDARY

Replaces Tox # 4463

### Deed #198434

### Survey #121278

A portion of the E½ SE¼ Section 18 and SW¼ Section 17, Township 3 North, Range 45 East, Boise Meridian, Teton County, Idaho, being further described as:

Commencing at the Southeast corner of said Section 18,

thence North 89°54'08" West 1321.04 feet and North 0°02'13" West 1226.91 feet to the point of beginning;

thence East 450.00 feet;

thence North 60°00'00" East 214.27 feet;

thence East 1177.29 feet;

thence South 11°21'40" West 803.92 feet;

thence North 80°26'22" West 56.65 feet,

thence 140.10 feet along a 158.45 foot radius curve to the right, with a chord bearing North 55°06'36" West 135.58 feet;

thence North 29°46'50" West 367.17 feet;

thence South 84°46'33" West 1310.23 feet;

thence North 0°02'13" West 394.69 feet, to the POINT OF BEGINNING.

TOGETHER WITH AND SUBJECT TO a 16-foot forest access easement, being 8 feet on each side of the following described centerline;

Commencing at the Southeast corner of Section 18;

thence North 89°54'08" West 1313.04 feet, to the POINT OF BEGINNING;

thence North 00°02'31" West 832.22 feet;

thence North 84°46'33" East 285.00 feet;

thence South 84°46'33" West 285.00 feet;

thence North 00°02'31" West 394.69 feet, to the POINT OF ENDING.

TOGETHER WITH AND SUBJECT TO the following described casement, a 60-foot wide road right of way and utility easement, being 30 feet on each side of the following described centerline;

COMMENCING at the Southeast corner of said Section 18;

thence North 31°15'10" East 641.18 feet, TO THE POINT OF BEGINNING;

thence North 80°26'22" West 56.65 feet;

thence 140.10 feet along a 158.15 foot radius curve to the right, with a chord bearing North 55°06'36" West 135.58 feet;

thence North 29°46'50" West 367.17 feet, to the POINT OF ENDING.

TOGETHER WITH AND SUBJECT TO a 15-foot utility easement, being 7.5 feet on each side of the following described centerline;

COMMENCING at the Southeast corner of Section 18; and North 31°15'10" East 641.18 feet; and North 80°26'22" West 56.65 feet; and 140.10 feet along a 158.45 foot radius curve to the right, with a chord bearing North 55°06'36" West 135.58 feet; and North 29°46'50" West 367.17 feet; to the POINT OF BEGINNING;

thence South 84°46'33" West, approximately 650 feet to the POINT OF ENDING.

### DEED # 194378 SURVEY # 151785

A parcel of land located in the South half of Section 29, Township 6 North, Range 46 East, Boise Meridian, Teton County, Idaho, and also a portion of 7 Arrow Ranch Mini Subdivision remaining parcel, more particularly described as follows: Commencing at a point marking the Southwest corner of said Section 29 marked by a 5/8 inch rebar; thence North 89°54'00" East 1322.64 feet along the South section line of said Section 29 to a ½ inch rebar with a yellow plastic cap stamped Equinox PLS 5711 said point being the real point of beginning; thence continuing along said South section line North 89°54'00" East 296.66 feet to a ½ inch rebar with a plastic cap stamped Equinox PLS 5711; thence leaving said South section line of said Section 29 North 00°00'00" East 598.96 feet; thence North 02°22'13" East 125.56 feet; thence North 65°33'25" East 92.00 feet; thence North 54°05'20" West 424.38 feet; thence South 02°22'13" West 1012.78 feet to the real point of beginning.

The above described parcel of land is subject to a 30 foot wide access easement more particularly described as follows: Commencing at a point marking the Southwest corner of Section 29; thence following the South section line of Section 29, North 89°54'00" East 1473.36 feet to the beginning of said easement; thence leaving said South section line and following the centerline of said 30 foot wide easement the following courses and distances: North 33°14'12" East 44.65 feet; North 38°50'33" East 37.86 feet; North 34°41'42" East 53.76 feet; North 14°42'25" East 34.66 feet; North 07°03'16" East 267.00 feet; North 05°28'02" East 109.88 feet; North 00°00'00" East 79.11 feet; North 02°33'13" East 76.83 feet said point marking the end of the easement.

Replaces Tax # 1465

## DEED # 181280 SURVEY # 153618

A part of the Northeast Quarter Section 9 and the South half Southeast Quarter of Section 4, Township 6 North, Range 45 East, Boise Meridian, Teton County, Idaho, being further described as: Commencing at the Southeast corner of said Section 4, the true point of beginning; thence South 00°41'51" West 1375.00 feet along the section line of said Section 9, to a point; thence South 82°26'50" West 394.01 feet to a point; thence North 75°37'08" West 419.14 feet to a point; thence South 38°06'57" West 511.17 feet to a point; thence North 87°12'21" West 331.28 feet to a point; thence South 15°32'49" West 196.45 feet to a point on the corner line of the county line road; thence South 85°34'23" West 100.02 feet for ther along the center line of the county road to a point; thence North 89°50'18" West 203.25 feet further along the center line of the county road to a point; thence North 83°31'50" West 78,63 feet further along the centerline of the county road to a point; thence North 68°22'16" West 484.56 feet further along the center line of the county road to a point; thence North 55°00'56" West 123.86 feet further along the center line of the county road to a point; thence North 78°03'54" West 120.94 feet further along the center line of the county road to a point; leaving the center line of the county road; thence North 24°17'53" East 1800.67 feet to a point on the Southern Section line of said Section 4; thence South 89°22'56" East 69.96 feet along the boundary line to a point; thence North 35°47'08" East 766.99 feet to a point; thence South 00°16'35" West 82.50 fect to a point; thence North 48°03'10" East 1141.66 feet to a point; thence South 89°47'00" East 462.00 feet to a point on the Section line of Section 4: thence South 00°16'35" West 1320.00 feet along the section line to the true point of beginning.

Subject to a 30 foot county road and utility easement along the West Half of the Southern property boundary,

Replaces Tax #'s 4447 + Sec 4 4466 -> Sec 9

## Deed #198394

Beginning at the NE corner of Lot 8, Blk 19, Tetonia Townsite, and running thence North 74 feet, thence West 130 feet, thence South 74 feet, thence East 130 feet to the place of beginning.

SUBJECT TO: All easements, right of ways, covenants, restrictions, reservations, applicable building and zoning ordinances and use regulations and restrictions of record, and payment of accruing present year taxes and assessments as agreed to by parties above.

### Deed #117884 Survey # 155882

From the NW Cornur of Section 12, "ownship 4 North, Range 44, E.B.M., S 89°52'23" E, 660 feet to the Point of Beginning; thence South, 330.00 feet to a point; thence East, 660.00 feet to a point; thence North, 330.00 feet to a point; thence West 660.00 feet to the Point of Beginning.

Containing approximately 5 acres more or less.

### DEED # 154610 SURVEY # 141094

A part of the NE ¼ Section 7, Township 6 North, Range 45 East, Boise Meridian, TetonCounty, Idaho, being further described as:


From the E ¼ Corner of said Section 7, thence S 89° 07' 27" W, 1800.47 feet along the South line of the NE ¼ to the true point of beginning; thence S 89° 07' 27" W, 833.98 feet further along the South line of the NE ¼ to the SW corner of the NE ¼ of said Section 7; thence N 00'08' 44" E, 1058.27 feet along the West line of the NE ¼ of said Section 7 to a point in a fence line; thence S 88° 50' 34" E, 833.97 feet along said fence line to a point: thence S 00' 08' 44" W, 1028.68 feet to the point of beginning.

TOGETHER WITH a 60 foot road and utility easement as described as follows:

A 60 foot road and utility easement across a part of the NE ¼ of Section 7, Township 6 North, Range 45 East, Boise Meridian, Teton County, Idaho, being bounded by the following described lines: From the E ¼ corner of said Section 7, thence S 89° 07' 27" W, 61.80 feet along the South line of the NE ¼ to a point in the Western right-of-way line of State Highway 32 the true point of beginning; thence S 89° 07' 27" W, 1738.66 feet further along the South line of the NE ¼ of Said Section 7 to a point; thence N 00° 08' 44" E, 60.01 feet to a pint: thence N 89° 07' 27" E, 1739.38 feet to a point on the Western right-of-way line of state Highway 32: thence S 00° 49' 39" W, 60.03 feet along said right-of-way to the point of beginning.

Subject to reservation in United States and State Patents: existing and recorded Right-of-ways, Easements, Zoning, Building and Subdivision ordinances: Taxes and Assessments as prorated between the parties hereto.

Replaces Tax # 4470



A PART OF THE SE 1/4 SECTION 23, TWP. 5N., RNG. 44E., B.M. TETON COUNTY, IDA BEING FURTHER DESCRIBED AS: COMMENCING AT THE SE CORNER OF SAID SECTION 23. THE TRUE POINT OF BEGINNING; THENCE N 89\*45'59"W. 558.80 FEET TO A POINT; THENCE NORTH, 938.81 FEET TO A POINT; THENCE S 89\*45'59"E, 554.78 FEET TO A POINT ON THE SECTION LINE OF SECTION 23 THENCE S 00\*14'44"E, 938.84 FEET ALONG THE SECTION LINE TO THE TRUE POINT OF BEGINNING.

CONTAINS 12.00 ACRES MORE OR LESS.

SUBJECT TO A COUNTY ROAD AND UTILITY EASEMENT ALONG THE EAST PROPERTY LINE. TOGETHER WITH ALL EASEMENTS AS DESCRIBED IN INSTRUMENT \*147878 IN THE RECORDS OF THE CLERK OF TETON COUNTY, IDAHO.

#### PROPERTY DESCRIPTIONS

PARCEL IB

A PART OF THE SE 1/4 SECTION 23, TWP. 5N., RNG. 44E., B.M. TETON COUNTY, IDAI BEING FURTHER DESCRIBED AS: FROM THE SE CORNER OF SAID SECTION 23, THENCE N 89°45'59"W, 558.80 FEET TO TI TRUE POINT OF BEGINNING; THENCE N 69°45'59"W, 371.20 FEET FURTHER TO A POINT; THENCE NORTH, 938.81 FEET TO A POINT; THENCE S 89°45'59"E, 371.20 FEET TO A POINT; THENCE S 89°45'59"E, 371.20 FEET TO A POINT; THENCE SOUTH, 938.81 FEET TO THE TRUE POINT OF BEGINNING.

CONTAINS 8.00 ACRES MORE OR LESS.

Replaces Tax # 4261

SUBJECT TO AND TOGETHER WITH ALL EASEMENTS AS DESCRIBED IN INSTRUMENT \*14787 IN THE RECORDS OF THE CLERK OF TETON COUNTY, IDAHO.

### DEED # 177398 SURVEY # 149276

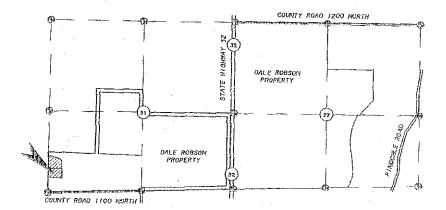
A part of the Northwest Quarter Southwest Quarter Section 11, Township 3 North, Range 45 East, Boise Meridian, Teton County, Idaho, being further described as: Commencing at the West Quarter corner of said Section 11, thence South 0°02'00" East 896.00 feet to the point of beginning thence South 88°19'00" East 195.00 feet to a point; thence South 0°02'00" East 224.00 feet to a point; thence North 88°19'00" West 195.00 feet to a point; thence North 0°02'00" West 224.00 feet along the section line to the point of beginning.

Subject and together with the following described sixty (60) foot access and utility easement being described as:

From the West Quarter corner of Section 11, Township 3 North, Range 45 East, Boise Meridian, Teton County, Idaho, South 00°02'00" East, 896.00 feet to the point of beginning; thence South 88°19'00" East, 682.00 feet; thence South 00°02'00" East, 60.00 feet; thence North 88°19'00" West, 682.00 feet; thence North 00°02'00" West, 60.00 feet to the point of beginning.

Replaces Tax # 44/02

### DEED # 179748 SURVEY # 151384



#### PROPERTY DESCRIPTIONS

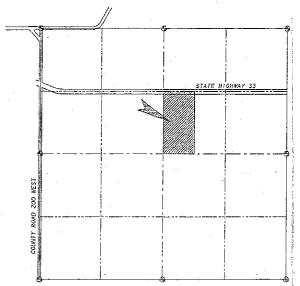
PARCEL 3A

A PART OF THE SW 1/4 SW 1/4 SECTION 31, TWP. 7N. RNG. 45E., B.M. TETON COUNTY, IDAHO, BEING FURTHER DESCRIBED AS: FROM THE SW CORNER OF SAID SECTION 31, THENCE N OO°11'09"E 436.05 FEET ALONG THE SECTION LINE TO THE TRUE POINT OF BEGINNING: THENCE N OO°11'09"E, 272.90 FEET ALONG THE SECTION LINE TO A POINT; THENCE S 89\*48'51"E, 391.96 FEET TO A POINT; THENCE S 02\*47'16"E, 273.27 FEET TO A POINT; THENCE N 89\*48'51"W, 406.13 FEET TO THE POINT OF BEGINNING

CONTAINS 2.50 ACRES MORE OR LESS.

SUBJECT TO A 60' ROAD AND UTILITY EASEMENT: SUBJECT TO AND TOGETHER WITH A 60' X 60' SHARED ACCESS EASEMENT.

Replaces Tax # 4423

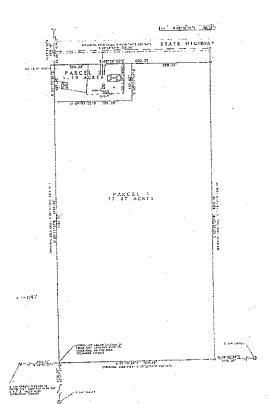


DEE # 151649 SURVEY # 151647

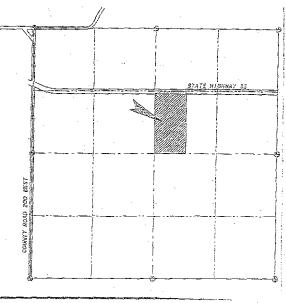
#### PROPERTY DESCRIPTION

PARCEL 1 A PART OF THE W 1/2 SW 1/4 NE 1/4 SECTION 34, TWP. 6N., RNG. 45E., B.M., TETON COUNTY. IDAHO. BEING FURTHER DESCRIBED AS: COMMENCING AT THE CENTER 1/4 CORNER OF SAID SECTION 34. THE POINT OF BEGINNING: THENCE N 00°11'57"E. 1104.79 FEET ALONG THE WEST LINE OF THE NE 1/4 OF SAID SECTION 34 TO A POINT: THENCE S 89°57'55"E, 329.38 FEET TO A POINT; THENCE N 00°12'09"E. 157.60 FEET TO A POINT ON THE RIGHT-OF-WAY OF STATE HIGHWAY 33 THENCE S 89°57'55"E. 329.38 FEET ALONG SAID RIGHT-OF-WAY TO A POINT ON THE EAST LINE OF THE W 1/2 SW 1/4 NE 1/4 OF SAID SECTION 34: THENCE S 00°12'21"W. 1259.19' FEET ALONG EAST LINE OF THE W 1/2 SW 1/4 NE 1/4 TO THE SE CORNER OF THE W 1/2 SW 1/4 NE 1/4 OF THE SAID SECTION 34: THENCE S 89°45'22"W. 658.63 FEET ALONG THE SOUTH LINE OF THE NE 1/4 TO THE POINT OF BEGINNING.

CONTAINS 17.87 ACRES, MORE OR LESS.



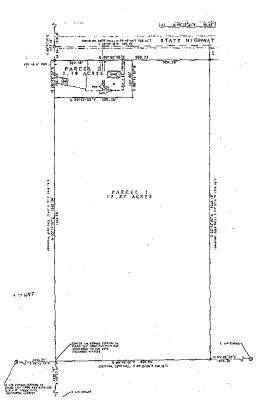
### DEE # 162893 SURVEY # 151647



#### PROPERTY DESCRIPTION

PARCEL 2 A PART OF THE W 1/2 SW 1/4 NE 1/4 SECTION 34. TWP. 6N.. RNG. 45E., B.M., TETON COUNTY, IDAHO, BEING FURTHER DESCRIBED AS: FROM THE CENTER 1/4 CORNER OF SAID SECTION 34; THENCE N 00°11'57"E, 1104.79 FEET ALONG THE WEST LINE OF THE NE 1/4 OF SAID SECTION 34 TO THE TRUE POINT OF BEGINNING: THENCE N 00°11'57"E 157.60 FEET 'FUTHER TO A POINT ON THE SOUTHERN RIGHT - OF -WAY LINE OF STATE HIGHWAY 33; THENCE S 89°57'55"E, 329.38 FEET ALONG SAID RIGHT-OF-WAY TO A POINT; THENCE S 00°12'09"W. 157.60 FEET TO A POINT; THENCE N 89°57'55"W. 329.38' FEET TO THE TRUE POINT OF BEGINNING;

CONTAINS 1.19 ACRES. MORE OR LESS.



# Survey #198287 Deed #198289

#### PROPERTY DESCRIPTION

PARCEL

THE NW 174 VE 1/4 SW 1/4 OF SECTION 19, TWP. 4N, RNG. 46E., B.M., TETON COUNTY, IDAHO, BEING FURTHER DESCRIBED AS: FROM THE W ST 1/4 CORNER OF SAID SECTION 19, N 89°58'18"E 1321.36 FEET TO THE POINT OF BEGINNING; THENCE N 89 58'18"E, 660.68 FEET TO A POINT; THENCE S 00 02'13"E, 662.46 FEET TO A POINT; THENCE N 89 59'10"W, 660.78 FEET TO A POINT; THENCE N 00 01'41"W, 661.97 FEET TO THE POINT OF BEGINNING.

CONTAINS 10. 4 ACRES MORE OR LESS.

SUBJECT TO A 30 FOOT ROAD AND UTILITY EASEMENT ALONG THE SOUTHERN PROPERTY BOUNDARY.

TOGETHER WITH A 60 FOOT ACCESS EASEMENT DESCRIBED IN INSTRUMENT # 175771.

# Survey #198287 Deed #198288

#### PROPERTY DESCRIPTION

PARCEL 2

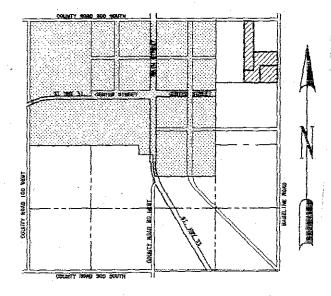
THE NE 1/4 N/E 1/4 SW 1/4 OF SECTION 19, TWP. 4N, RNG. 46 E., B.M. TETON COUNTY, IDAHO BEING FURTHER DESCRIBED AS: FROM THE WEST 1/4 CORNER OF SAID SECTION 19, N 89\*58'18"E, 1,992.04 FEET TO THE POINT OF BEGINNING; THENCE N 89\*58'18"E, 660.68 FEET TO A POINT; THENCE S 00\*02'44"E, 662.94 FEET TO A POINT; THENCE N 89\*59'10"W, 660.78 FEET TO A POINT; THENCE N 00\*02'13"W, 662.46 FEET TO THE POINT OF BEGINNING.

CONTAINS 10.05 ACRES MORE OR LESS.

TOGETHER WITH A 30 FOOT ROAD AND UTILITY EASEMENT BEING FURTHER DESCRIBED AS: FROM THE WEST 1/4 CORNER OF SAID SECTION 19, N 89°58'18"E, 1,321.36 FEET AND S 00°01'41"E, 646.97 FEET TO THE CENTERLINE BEING THE POINT OF BEGINNING; THENCE S 89°59'10"E, 660.78 FEET TO THE POINT OF ENDING.

ALSO TOGETHER WITH A 60 FOOT ACCESS EASEMENT DESCRIBED IN INSTRUMENT # 175771.

### DEE # 151840 SURVEY # 151091



PARCEL 2

A PART OF THE NE 1/4 NE 1/4 SECTION 11, TWP. 3N., RNG. 45E., B.M., TETON COUNTY, IDAHO, BEING FURTHER DESCRIBED AS: FROM THE NE CORNER OF SAID SECTION 11, THENCE SOUTH, 660.00 FEET ALONG THE EASTERN SECTION LINE TO A POINT, AND THENCE N 89\*44'45"W, 34.09 FEET TO A POINT N 89\*44'54"W, 493.91 FEET TO THE TRUE POINT OF BEGINNING: THENCE SOUTH, 458.15 FEET TO A POINT: THENCE N 89\*44'54"W. 200.15 FEET TO A POINT: THENCE N 89\*44'54"W. 200.15 FEET TO A POINT: THENCE N 00\*03'15"E. 1091.14 FEET TO A POINT ON THE SOUTH LINE OF THE COUNTY ROAD RIGHT-OF-WAY: THENCE S 89\*44'54"E, 199.12 FEET ALONG THE COUNTY ROAD RIGHT-OF-WAY TO A POINT; THENCE SOUTH, 633.00 FEET TO THE POINT OF BEGINNING.

CONTAINS 5.00 ACRES, MORE OR LESS.

Replaces Tax # 4,429

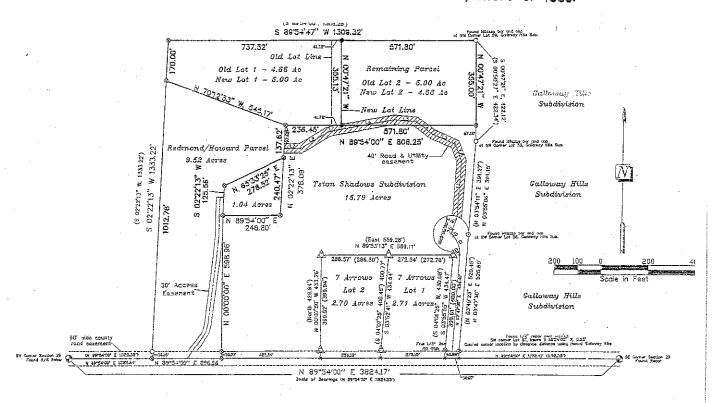
### DEED # 162445 SURVEY # 151259

#### PARCEL 2

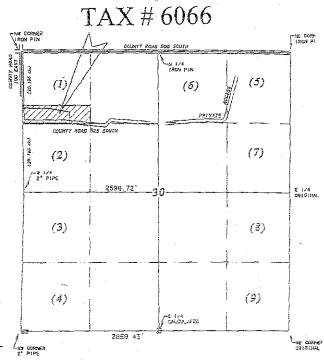
A parcel of land located in the south half of Section 29, T6N, R4**6E**, Boise Meridian, Teton County, Idaho, more particularly described as follows:

Commencing at a point marking the southwest corner of said Section 29 marked by a 5/8 inch rebar; thence N 89°54'00" E, 1619.30 feet along the south section line of said Section 29 to a 1/2 inch rebar with a yellow plastic cap stamped Equinox PLS 5711; thence leaving said south section line, N 00°00'00" E, 598.96 feet, thence N 89°54'00" E, 248.80 feet; thence N 02°22'13" E, 378.09 feet; thence N 89°54'00" E 236.45 feet to the Real Point of Beginning; thence N 00°47'21" W, 355.13 feet; thence N 89°54'47" E, 571.80 feet; thence S 00°47'21" E, 355.00 feet; thence S 89°54'00" W, 571.80 feet to the Real Point of Beginning.

The above described parcel of land contains 4.66 acres, more or less.



Replaces Tax # 4468



## DEED # 156064 SURVEY # 156055

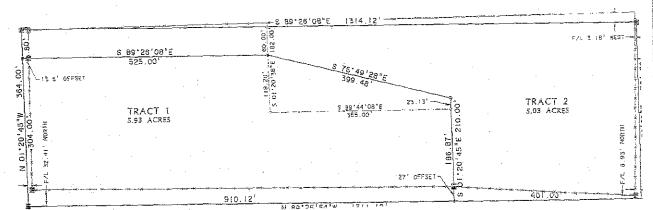
Replaces Tax # 4442

PROPERTY DESCRIPTION

TRACT 2 PART OF THE NW 1/4 NW 1/4 SECTION 30. TWP. 4N., RNG. 46E.. B.M. TETON COUNTY, IDAHO BEING FURTHER DESCRIBED AS; FROM THE NW CORNER OF SAID SECTION 30: THENCE S 01'20'45"W, 981.24 FEET ALONG THE SECTION LINE TO THE TRUE POINT OF BEGINNING: THENCE S 89'26'08"E. 1314.12 FEET TO A POINT ON THE EASTERN 1/16 LINE OF NW 1/4 NW 1/4 SECTION 30: THENCE S 00\*52'29"E, 364.00 FEET TO A POINT ON THE SOUTHERN 1/16 LINE OF NW 1/4 NW 1/4 SECTION 30: THENCE N 89'25'54"W. 401.00 FEET ALONG THE 1/16 LINE TO A POINT; THENCE N'01°20'45"W. 210.00 FEET TO A POINT: THENCE N 75\*49'28"W; 399.48 FEET TO A POINT : THENCE N 89°26'08"W, 525.00 FEET TO A POINT ON THE WESTERN SECTI LINE OF SECTION 30: THONGE N 01 20 45"W: 60,00 FEET ALONG THE SECTION LINE TO THE TRI POINT OF BEGINNING.

CONTAINS 5.03 ACRES MORE OR LESS.

SUBJECT TO ALL EASEMENTS AND WATER RIGHTS OF RECORD.



# Survey #149068 Deed #156134

#### PROPERTY DESCRIPTIONS

ADJUSTED PARCEL 8

A PART OF THE W 1/2 NW 1/4 SECTION 32, TWP, 7N, 45E. B.M., TETON COUNTY, IDAHO, BEING FURTHER DESCRIBED AS: COMMENCING AT THE NW CORNER OF SAID SECTION 32. THENCE S 0°12'32'E, 360.00 FEET ALONG THE SECTION LINE TO A POINT, THENCE N 89°58'54'E, 11.83 FEET TO THE POINT OF BEGINNING: THENCE N 89°58'54'E, 334.43 FEET TO A POINT; THENCE S 0°12'32'E, 1679.00 FEET TO A POINT; THENCE S 89°58'54'W, 331.06 FEET TO A POINT; THENCE S 89°58'54'W, 331.06 FEET TO A POINT; THENCE S 60°FEET ALONG A 5778.05 FOOT RADIUS CURVE TO THE RIGHT WITH A CENTRAL ANGLE OF 02'38'00' AND A CHORD BEARING N 0°46'22'W, 265.57 FEET TO A POINT; THENCE N 02'05'22'W, 420.63 FEET TO THE POINT OF SEGINNING.

CONTAINS 12.50 ACRES MORE OR LESS.

# Deed #152349

A portion of Sections 35 and 36, Township 7 North, Range 45 East, Boise Meridian, Teton County, Idaho, being further described as: Beginning at a point; that is South 86°57'31" East 266.60 feet along the Section line from the Southeast corner of said Section 35 and running thence South 86°57'31" East 64.57 feet; thence North 00°19'27" West 445.76 feet; thence North 85°35'15" West 480.53 feet to the easterly right of way line of proposed Beaver Boulevard; thence South 36°43'13" East 26.62 feet; thence South 49°25'49" East 154.01 feet; thence South 46°24'39" East 530.09 feet to the point of beginning. Subject to the following described envelope: Beginning at a point that is South 86°57'31" East 331.10 feet along the section line from the Southeast corner of said Section 35 and North 00°19'27" West 365.76 feet to the true point of beginning; thence North 00°19'27" West 80.00 feet; thence North 85°35'15" West 277.85 feet; thence South 00°19'27" East 80.00 feet; thence South 85°35'15" East 277.85 feet to the point of beginning.

Together with an easement for proposed Beaver Boulevard over a portion of Section 36, Township 7 North, Range 45 East, Boise Meridian, Teton County, Idaho, being further described as: A strip of land 30 feet on either side of the following described centerline: Beginning at a point that is South 86°27'31" East 220.45 feet from the Southeast corner of Section 35, Township 7 North, Range 45 East, Boise Meridian, running thence North 46°24'39" West 494.23 feet; thence North 49°25'49" West 156.57 feet; thence North 36°43'13" West 56.16 feet; thence North 38°14'29" West 67.53 feet; thence North 65°32'24" West 94.23 feet to the centerline of the existing Rammel Mountain Road.

TO HAVE AND TO HOLD the said premises, unto the said grantees, heirs and assigns forever.

## Deed #151079

#### Description:

Beginning at the Southeast corner of the Northeast Quarter of the Northeast Quarter of Section 33, Township 6 North, Range 45 East, Boise Meridian, Teton County, Idaho, and running thence North 15 feet, more or less, to the South right of way line of State Highway No. 33; thence following along said highway right of way line in a Northwesterly direction 176 rods, more or less, to the East Bank of the Tetonia Canal; thence up along said East Canal Bank in a Southeasterly direction 66 rods, more or less, to a point on the East Canal Bank, which point is 14 rods, more or less, North of the South line of the Northwest Quarter of the Northeast Quarter of said Section 33; thence West (crossing the canal) 33 feet; thence South 14 rods, more or less, to the South line of the Northwest Quarter of the Northeast Quarter; thence East along said South line 136 rods, more or less, to the point of beginning.

Together with 45 inches of the waters of North Leigh Creek or Spring Creek, being a portion of the waters decreed to O.W. Shaw property under decree dated June 1, 1890, of which the foregoing described piece is a portion thereof, which said original decree appears in Book 11 of the records of Teton County, Idaho, at Pages 23 and 96.

Less, Beginning at the Southeast corner of the Northeast Quarter of the Northeast Quarter of Section 33, Township 6 North, Range 45 East, Boise Meridian, Teton County, Idaho, and running thence North 15 feet, more or less, to the South right-of-way line of State Highway No. 33; thence following along said highway right-of-way line in the Northwesterly direction 400 feet, more or less, that point being the true point of

beginning; thence 34 feet South; thence 37 feet West; thence 16 feet North; thence 260 feet West; thence 123 feet North; thence 48 feet East; thence 73 feet North to the South right-of-way line of State Highway No. 33; following along said highway right-of-way line in a Southeasterly direction 306 feet, more or less, to the point of beginning.

Together with all of the interest of Grantors herein in and do that certain well agreement bearing date of the 7<sup>th</sup> of September 1961, between the following named parties, to-wit: Arthur Rammell, Richard Egbert, Adrian Cook, Clair S. Hanks, Warren Fullmer, Ralph Heileson, Robert Smellie and Russell Rammell, wherein the Grantors herein became and were entitled, subject to the terms and conditions thereof, to a 15% interest in said well.

#### Together with:

(1) All improvements, water, water rights, ditches, ditch rights, easements, tenements, hereditaments, appurtenances, reversions, remainders, rents, issues and profits.

P This tax # is for the less portion

# Survey #195761 Deed #192056

#### **BOUNDARY DESCRIPTION**

Existing Boundary Description - Warranty Deed Recorded as Instrument Number 75996.

Parcel 1 - Proposed Boundary Description

Part of Government Lot 3, Section 2, Township 5 North, Range 45 East, B.M., Teton County, Idaho described as:

Beginning at a point that is S00°33'28"E 542.37 feet along the East line of said Lot 3, from the North 1/4 corner of said Section 2, and running thence S00°33'28"E along the East line of said Lot 3, 257.70 feet; thence S89°26'32"W 338.11 feet; thence N00°33'28"W 257.70 feet; thence N89°26'32"E 338.11 feet to the point of beginning.

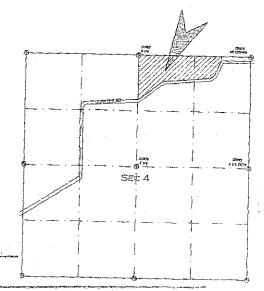
Parcel contains 2.00 acres, and is subject to an "Easement for Highway Purposes" granted unto the State of Idaho, dated July 10, 1935 and recorded as Intrument Number 27834. Parcel is also subject to any Rights-of Way or Easements of record.

#### NOTES

Basis of Bearing - Record of Survey Instrument Number 176158

This Survey was completed at the request of Kari Moulton to dissolve a description contained in a Warranty Deed recorded as Instrument Number 75996, and create a replacement description shown and described hereon as Parcel 1.

There may be existing easements of record that are not shown on this survey.



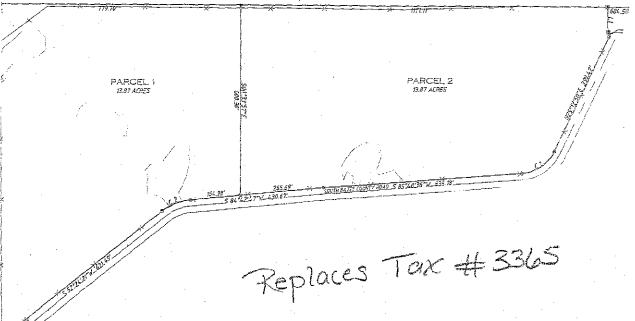
## DEED # 163244 SURVEY # 163242

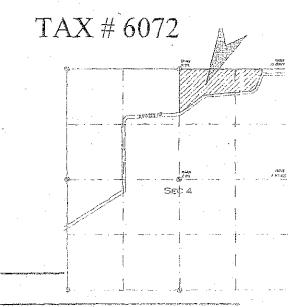
#### PROPERTY DESCRIPTION

PARCEL 1

A PORTION OF THE NE 1/4 SECTION 4, TWP. 4N, RNG. 45E, B.M. TETON COUNTY, IDAHO, BEING FURTHER DESCRIBED AS: COMMENCING AT THE N 1/4 CORNER OF SAID SECTION 4, THE POINT OF BEGINNING; THENCE S 89°52'28"E, 779.70 FEET ALONG THE SECTION LINE TO A POINT; THENCE S 00°33'57"E, 600.30 FEET TO A POINT; THENCE S 00°33'57"E, 600.30 FEET TO A POINT; THENCE S 84°42'47"W, 164.98 FEET TO A POINT; THENCE 97.34 FEET ALONG A 172.62 FOOT RADIUS CURVE TO THE LEFT WITH A 96.05 FOOT, CHORD BEARING S 68°33'34"W, ALONG ROAD NORTH FENCE LINE TO A POINT; THENCE S 52°24'21"W, 621.49 FEET TO A POINT; THENCE S 59°44'51"W, 23.61 FEET TO A POINT; THENCE S 70°28'48"W, 9.32 FEET TO A POINT; THENCE S 70°28'48"W, 9.32 FEET TO A POINT; THENCE N 00°33'57"W. 1046.50 FEET TO THE POINT OF BEGINNING.

CONTAINS 13.87 ACRES MORE OR LESS.





## DEED # 190999 SURVEY # 163242

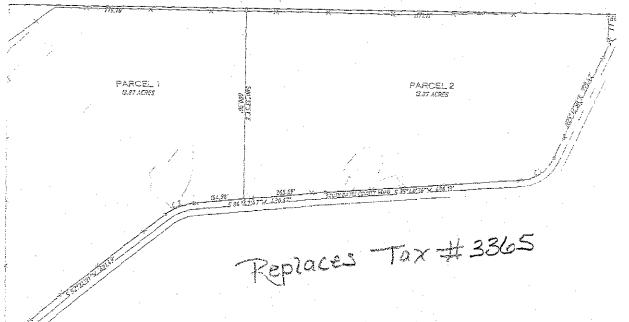
#### PROPERTY DESCRIPTION

PARCEL 2

A PORTION OF THE NE 1/4 SECTION 4, TWP. 4N, RNG. 45E, B.M. TETON COUNTY, IDAHO, BEING FURTHER DESCRIDED AS: COMMENCING AT THE N 1/4 CORNER OF SAID SECTION 4; THENCE S 09°52'20"E, 779.70 FEET ALONG THE SECTION LINE TO THE POINT DF BEGINNING; THENCE S 09°52'20"E, 1171.11 FEET FURTHER ALONG THE SECTION LINE TO A POINT; THENCE S 02°03'01"E, 70.89 FEET TO A POINT; THENCE S 02°03'01"E, 70.89 FEET TO A POINT; THENCE S 13°43'56"E, 14.92 FEET TO A POINT; THENCE S 13°43'56"E, 14.92 FEET TO A POINT ON THE NORTH FENCE OF THE COUNTY ROAD; THENCE S 25°12'50"W, 399.42 FEET ALONG COUNTY ROAD NORTH FENCE; THENCE 130.38 FEET ALONG A 123.55 FOOT RADIUS CURVE TO THE RIGHT WITH A 124.42 FOOT, CHORD BEARING S 55°26'43"W, ALONG ROAD NORTH FENCE LINE TO A POINT; THENCE S 85°40'36"W, 636.18 FEET TO A POINT;

THENCE N 00°33'57"W, 600.30 FEET TO THE POINT OF BEGINNING.

CONTAINS 13.87 ACRES MORE OR LESS.



# Survey #198807 Deed #198809

#### WEST PARCEL

Commencing at a rebar with a 2 inch aluminum cap, the center corner of said Section 11, as recorded in corner perpetuation and filing record #168890 in the Teton County Clerk's Office, Teton County, Idaho;

thence S04°27'16"E 601.24 feet to a rebar with a 2 inch aluminum cap inscribed "Clayton W Schwartz PLS 6609" and the east right-of-way of State Highway 33 and the POINT OF BEGINNING for this description;

thence N89°18'59"E 309.08 feet to a 5/8 inch rebar with a 2 inch aluminum cap inscribed "Nelson Engr PLS 11543";

thence S00°36'11"E 352.78 feet to a 5/8 inch rebar with a 2 inch aluminum cap insertibed "Nelson Engr PLS 11543";

thence \$89°19'31"W 308.38 feet to a rebar with a 2 inch aluminum cap inscribed "Jorgensen Eng PLS 6609" and the east right-of-way of State Highway 33;

thence N00°42'57"W 352.73 feet along the east right-of-way of State Highway 33 to the POINT OF BEGINNING.

This description contains 2.50 acres more or less.

The basis of bearing for this description is grid north based on the Idaho East State Plane Coordinate System.

SUBJECT TO a 30-foot wide easement for ingress and egress the north line of which is parallel and coincident with the north line of said West Parcel. The sidelines of said easement to begin at the east right-of-way of State Highway 33 and to terminate at the east line of said West Parcel.

# Survey #198807 Deed #198808

#### EAST PARCEL

Commencing at a rebar with a 2 inch aluminum cap, the center corner of said Section 11, as recorded in corner perpendition and filling record #168896 in the Teton County Clerk's Office, Teton County, Idaho;

thence S04°27'16''E 601.24 feet to a rebat with a 2 inch aluminum cap inscribed "Clayton W Schwartz PLS. 6609" and the east right-of-way of State Highway 33;

thence N89°18'59"E 309.08 feet to a 5/8 inch rebar with a 2 inch aluminum cap inscribed "Nelson Engr PLS 11543" and the POINT OF BEGINNING for this description;

thence N89°18'59"E 309.08 feet to a rebar with a 2 inch aluminum cap inscribed "Clayton W Schwartz PLS 6609";

thence S00°39'03"E 60.12 feet to a rebar with a 2 inch aluminum cap inscribed "Clayton W Schwartz PLS 6609";

thence S00°27'27"E 292.71 feet to a rebar with a 2 inch aluminum cap inscribed "Jorgensen Eng PLS 6609";

thence S89°19'31"W 308.38 feet to a 5/8 inch rebar with a 2 inch aluminum cap inseribed "Nelson Engr PLS 11543";

thence N00°36'11"W 352.78 feet to the POINT OF BEGINNING.

This description contains 2.50 acres more or less.

The basis of bearing for this description is grid north based on the Idaho East State Plane Coordinate System.

TOGETHER WITH a 30-foot wide easement for ingress and egress described as follows:

Commencing at a rebar with a 2 inch aluminum cap, the center corner of said Section 11, as recorded in corner perpetuation and filing record #168890 in the Teton County Clerk's Office, Teton County, Idaho;

thence S04°27'16"E 601.24 feet to a rebar with a 2 inch aluminum cap inscribed "Clayton W Schwartz PLS 6609" and the east right-of-way of State Highway 33 and the POINT OF BEGINNING for this description;

thence N89°18'59"E 309.08 feet to a 5/8 inch rebar with a 2 inch aluminum cap inscribed "Nelson Engr PLS 11543";

thence S00°36'11"E 30.00 feet;

thence S89°18'59"W 309.06 feet to the east right-of-way of State Highway 33;

thence N00°42'57"W 30.00 feet to the POINT OF BEGINNING.

This description contains 0.21 acres more or less.

The basis of bearing for this description is grid north based on the Idaho East State Plane Coordinate System.

## SURVEY # 198915 DEED # 198917

#### PARCEL 1

A parcel of land located in the northeast quarter of the northeast quarter of Section 13, Township 4 North, Range 45 East of the Baise Meridian, Teton County, ID and more particularly described as follows:

Commencing at a ½ inch rebar and the northeast corner of said Section 13, C.P.& F.R. #94789, 115225;

thence \$89.30'24"W 997.93 feet along the north line of the northeast quarter of said Section 13 to the POINT OF BEGINNING for this description;

thence continuing \$89'30'24"W 329.50 feet along the north line of the northeast quarter of said Section 13 to the west line of the northeast quarter of the northeast quarter of said Section 13;

thence S00'30'24"E 1,321.74 feet along the west line of the northeast quarter of the northeast quarter of said Section 13 to a 5/8 inch reber with aluminum cap inscribed "NELSON ENGR PLS 11543";

thence N89'30'57"E 329.50 feet along the south line of the northeast quarter of the mortheast quarter of said Section 13 to a 5/8 inch rebar with aluminum cap inscribed "NELSON ENGR PLS 14543";

thence NO0'30'24"W 1,321.79 feet to the POINT OF BEGINNING.

This description contains 10.00 acres more or less.

The basis of bearing for this description is grid north based on the Idaho East State Plane Coordinate System.

Subject to County Road 300 South Roght-Of-Way.

And subject to easements, rights-of-way, reservations, and restrictions, of sight and/or of record.

RESTRICTION: This is a one time only split of one parcel of land and this parcel cannot be split again under this provision.

## SURVEY # 198915 DEED # 198917

#### PARCEL 2

A parcel of land located in the northeast quarter of the northeast quarter of Section 13, Township 4 North, Range 45 East of the Boise Meridian, Teten County, ID and more particularly described as follows:

BEGINNING at a ½ inch reber and the northeast corner of said Section 13, Corner Perpetuation & Filing Record #94789, 115225;

thence S89'30'24"W 997.93 feet along the north line of the northeast quarter of said Section 13;

thence S00'30'24"E 1,321.79 feet to a 5/8 inch reber with aluminum cap inscribed "NELSON ENGR PLS 11543";

thence N89'30'57"E 1,331.31 feet along the south line of the northeast quarter of the northeast quarter of said Section 13 to the east line of the northeast quarter of said Section 13;

thence NOC'40'30"W 1,321.96 feet along the east line of the northeast quarter of said Section 13 to the POINT OF BEGINNING.

This description contains 30.34 acres more or tess.

The basis of bearing for this description is grid north based on the table East State Plane Coordinate System.

Subject to County Roads 300 South and 100 East Rights-Of-Way.

And subject to easements, rights-of-way, reservations, and restrictions, of sight and/or of record.

RESTRICTION: This is a one time only split of one parcel of land and this parcel cannot be split again under this provision.

# Survey #198883 Deed #198884

#### PROPERTY DESCRIPTION

PARCEL 2-A

PART OT THE NE 1/4 NE 1/4 OF SECTION 25. TWP. 4N., RNG. 44E., B.M., TETON COUNTY, IDAHO, BEING FURTHER DESCRIBED AS: FROM THE NORTHEAST CORNER OF SAID SECTION 25, N 89"58"00"W, 568.63 FEET TO THE POINT OF BEGINNING; THENCE S 11"51"04"W, 152.34 FEET TO A POINT; THENCE 5 28"06'18"W, 324 39 FEET TO A POINT; THENCE S 17\*25'46"E. 170.31 FEET TO A POINT: THENCE S 25"34"35"E, 201.51 FEET TO A POINT; THENCE S 10"53'34"E, 179.49 FEET TO A POINT; THENCE S 23"18'46"E, 229.57 FEET TO A POINT; THENCE S 05"37"18"W, 143.61 FEET TO A POINT; THENCE S 89"42"00"W, 774.02 FEET TO A POINT; THENCE N 00"36'40"W, 680.68 FEET TO A POINT; THENCE N-19"00'19"E, 77.26 FEET TO A POINT; THENCE N 07\*41'34"E, 141.89 FEET TO A POINT; THENCE N 04"55'06"W, 76.03 FEET TO A POINT; THENCE N 15\*37'43"W, 123.30 FEET TO A POINT; THENCE N 00°36'40"W, 225.17 FEET TO A POINT, Thence S 89"58'00"E, 714.64 FEET TO THE POINT OF BEGINNING.

CONTAINS 19.80 ACRES MORE OR LESS.

SUBJECT TO AND TOGETHER WITH A 60 FOOT ROAD AND UTILITY EASEMENT BEING 30 FEET EITHER SIDE OF THE FOLLOWING DESCRIBED CENTERLINE: FROM THE NORTHEAST CORNER OF SECTION 25, S 00\*31'39"E, 1306.51 FEET AND \$ 89"42'00"W, 1661.45 FEET TO THE POINT OF BEGINNING; THENCE N 33\*14'47"E. 56.00 FEET; THENCE N 55\*27"22"E, 88.80 FEET; THENCE N 30\*05'51"E, 167.48 FEET; THENCE N 20\*01'05"E, 180.49 FEET; THENCE N 09\*30'37"E, 86.53 FEET; THENCE N 31"13'51"E, 366.82 FEET; THENCE N 15\*31'26"W, 428.29 FEET; THENCE 132.78 FEET ALONG A 48.00 FOOT RADIUS CURVE TO THE RIGHT WITH A CENTRAL ANGLE OF 158"30'00" AND A CHORD BEARING OF N 63\*43'34"E; THENCE S 37"01"26"E, 473.03 FEET; THENCE 94.57 FEET ALONG A 117.79 FOOT RADIUS CURVE TO THE LEFT WITH A CENTRAL ANGLE OF 46"00'00" AND A CHORD BEARING OF S 60\*01'26"E. THENCE S 83"01"26"E, 94.00 FEET; THENCE 30.40 FEET ALONG A 104.83 FOOT RADIUS CURVE TO THE LEFT WITH A CENTRAL ANGLE OF 16"37"04" AND A CHORD BEARING OF N 88"40"03"E TO THE POINT OF ENDING.

# Survey #198883 Deed #198885

#### PROPERTY DESCRIPTION

#### PARCEL 2-B

PART OF THE NE 1/4 NE 1/4 OF SECTION 25, TWP. 4N, RNG. 44E, D.M, TETON COUNTY, IDAHO, BEING FURTHER DESCRIBED AS: COMMENCING AT THE NORTHEAST CORNER OF SAID SECTION 25; THENCE S 00"31"39"E, 1306.51 FEET TO A POINT; THENCE S 89"42'00"W, 516.06 FEET TO A POINT; THENCE N 05"3T"18"E, 143.61 FEET TO A POINT; THENCE N 05"3T"18"E, 143.61 FEET TO A POINT; THENCE N 23"18"46"W, 229.57 FEET TO A POINT; THENCE N 10"53'34"W, 179.49 FEET TO A POINT; THENCE N 10"53'34"W, 179.49 FEET TO A POINT; THENCE N 11"51'35"W, 201.51 FEET TO A POINT; THENCE N 11"51'46"W, 170.31 FEET TO A POINT; THENCE N 11"51'04"E, 152.34 FEET TO A POINT; THENCE N 11"51'04"E, 152.34 FEET TO A POINT; THENCE N 11"51'04"E, 152.34 FEET TO A POINT; THENCE S 89"58'00"E, 568.63 FEET TO THE POINT OF BEGINNING.

CONTAINS 18.71 ACRES MORE OR LESS.

TOGETHER WITH A 60 FOOT ROAD AND UTILITY EASEMENT BEING 30 FEET EITHER SIDE OF THE CENTERLINE WITH THE FOLLOWING DESCRIBED CENTERLINE: FROM THE NORTHEAST CORNER OF SECTION 25, 5 00"31'39"E. 1306.51 FEET AND S 89\*42'00"W, 1661.45 FEET TO THE POINT OF BEGINNING; THENCE N 33-14'47"E, 56.00 FEET; THENCE N 55"27"22"E, 88.80 FEET; THENCE N 30"05'51"E, 167.48 FEET; THENCE N 20\*01'05"E, 180.49 FEET; THENCE N 09"30'37"E, 86.53 FEET; THENCE N 31"13'51"E, 366.82 FEET; THENCE N 15\*31'26"W, 428.29 FEET; THENCE 132.78 FEET ALONG A 48.00 FOOT RADIUS CURVE TO THE RIGHT WITH A CENTRAL ANGLE OF 158\*30'00" AND A CHORD BEARING OF N 63\*43'34"E; THENCE S 37"01"26"E, 473.03 FEET; THENCE 94.57 FEET ALONG A 117.79 FOOT RADIUS CURVE TO THE LEFT WITH A CENTRAL ANGLE OF 46\*00'00" AND A CHORD BEARING OF \$ 60°01'26"E; THENCE S 83"01"26"E, 94.00 FEET; THENCE 30.40 FEET ALONG A 104.83 FOOT RADIUS CURVE TO THE LEFT WITH A CENTRAL ANGLE OF 16\*37\*04" AND A CHORD BEARING OF N 88°40'03"E TO THE POINT OF ENDING.

# Survey #199014 Deed #199012

#### PROPERTY DESCRIPTION

PARCEL 2A

PART OF THE NW 1/4 SW 1/4 OF SECTION 30, TWP. 7N., RNG. 45E., B.M., TETON COUNTY, IDAHO, BEING FURTHER DESCRIBED AS: FROM THE SOUTHWEST CORNER OF SAID SECTION 30, N 00°37'42"E, 1312.63 FEET TO THE POINT OF BEGINNING; THENCE N 00°37'42"E, 809.28 FEET TO A POINT; THENCE N 89°50'33"E, 538.11 FEET TO A POINT; THENCE S 00°37'42"W, 809.87 FEET TO A POINT; THENCE S 89°54'21"W, 538.10 FEET TO THE POINT OF BEGINNING.

CONTAINS 10.00 ACRES MORE OR LESS.

SUBJECT TO AND TOGETHER WITH A 30 FOOT ROAD AND UTILITY EASEMENT ALONG THE NORTHERN PROPERTY BOUNDARY OF SAID PARCEL.

TOGETHER WITH A 30 FOOT ROAD AND UTILITY EASEMENT ALONG THE NORTHERN PROPERTY BOUNDARY OF PARCEL 28 BEING 30 FEET ON THE SOUTH SIDE OF THE FOLLOWING DESCRIBED CENTERLINE: FROM THE SOUTHWEST CORNER OF SAID SECTION 30,

N 00°37'42"E, 1312.63 FEET, N 89°54'21"E, 1321.32 FEET AND N 00°15'32"W, 810.66 FEET TO THE POINT OF BEGINNING; THENCE ALONG THE NORTHERN PROPERTY BOUNDARY OF PARCEL 2B S 89°50'33"W, 770.68 FEET TO THE NORTHEAST CORNER OF PARCEL 2A BEING THE POINT OF ENDING.

# Survey #199014 Deed #199013

#### PROPERTY DESCRIPTION

PARCEL 2B PART OF THE NW 1/4 SW 1/4 OF SECTION 30, TWP. 7N., RNG. 45E., B.M., TETON COUNTY, IDAHO, BEING FURTHER DESCRIBED AS: FROM THE SOUTHWEST CORNER OF SAID SECTION 30, N 00°37'42"E, 1312.63 FEET AND N B9°54'21"E, 538.10 FEET TO THE POINT OF BEGINNING; THENCE N 00°37'42"E, 809.87 FEET TO A POINT; THENCE N 89°50'33"E, TT0.68 FEET TO A POINT; THENCE S 00°15'32"E, 810.66 FEET TO A POINT; THENCE S 89°54'21"W, 783.22 FEET TO THE POINT OF BEGINNING.

CONTAINS 14.45 ACRES MORE OR LESS.

SUBJECT TO AND TOGETHER WITH A 30 FOOT ROAD AND UTILITY EASEMENT ALONG THE NORTHERN PROPERTY BOUNDARY OF SAID PARCEL.

ALSO SUBJECT TO A 30 FOOT ROAD AND UTILITY EASEMENT ALONG THE EASTERN PROPERTY BOUNDARY AS DESCRIBED IN INSTRUMENT #122245.

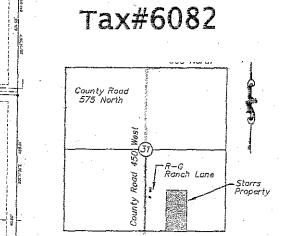
## Tax#6081

## Deed #167281

Township 4 North, Range 45 East, Boise Meridian, Teton County, Idaho Section 1: The West 528 feet of the SW1/4, LESS AND EXCEPTING THEREFROM beginning at the SW corner of said Section 1, and running thence North along the West Section line 330 feet; thence East 330 feet; thence South 330 feet to the South Section line; thence West 330 feet to the point of beginning. ALSO LESS AND EXCEPTING THEREFROM the existing county road right-of-way along the South boundary of the above described property.

TOGETHER WITH all appurtement water rights

# Survey #152408 Deed #152413



#### LEGAL DESCRIPTION LOT 2

Lot 1 9.99 Acres

Lot 2 9.99 Acres

TO MT:

A PARCEL OF LAND located in the SE1/4 of Section 31, T6N, R45E, Boise Meridian, Teton County, Idaho; said parcel is more particularly described as follows:

COMMENCING at the south one-quarter section corner of said Section 31, monumented with a steel reinforcement rod 5/8 ins. diameter, found this survey;

thence S89°47°31°E, along the south section line of said section 31, 704.56 feet to the SW corner of lot 2, monumented with a 5/8 inch diameter steel reinforcing bar with aluminum cap inscribed "JORGENSEN ASSOCIATES PLS 10306", set this survey and the POINT OF BEGINNING;

thence N1\*33'10"W, along the west line of said lot 2, 382.41 feet to a 5/8—inch diameter steel reinforcing bar with aluminum cap inscribed "AW ENG 2860" found this survey;

thence N1'29'22"W continuing along said west line of lot 2, 280.66 feet to the NW corner of said lot 2 identical with the SW corner of lot 1, monumented with a 5/8—inch diameter steel reinforcing bar with aluminum cap inscribed "JORGENSEN ASSOCIATES PLS 10306", set this survey

thence S89°58'11"E, along the north boundary of said lot 2, 60.04 feet to a point marking the SE corner of a 60 foot wide access easement monumented with a 5/8-inch diameter steel reinforcing bar with aluminum cap inscribed "JORGENSEN ASSOCIATES PLS 10306", set this survey;

thence S89'58'11"E, continuing along the north boundary of said lot 2, 597.29 feet to the NE corner of said lot 2 identical with the SE corner of lot 1, monumented with a 5/8—inch diameter steel reinforcing bar with aluminum cap inscribed "JORGENSEN ASSOCIATES PLS 10306", set this survey;

thence S171'56"E, along the east line of said lot 2, 665.01 feet to the SE corner of said lot 2 monumented with a 5/8—inch diameter steel reinforcing bar with aluminum cap inscribed "JORGENSEN ASSOCIATES PLS 10306", set this survey;

thence N89°47'31"W, along the south line of said lot 2 coincident with the south section line of said section 31, 653.59 feet to the SW corner of said lot 2 and the POINT OF BEGINNING;

said parcel CONTAINS 9.99 acres, more or less;

Subject to all easements recorded or unrecorded.

# Survey #193154

#### PROPERTY DESCRIPTION

BUSHONG PROPERTY

PART OF THE NE 1/4 NE 1/4 NE 1/4 SECTION 10,TWP. 3N., RNG. 45E., B.M., TETON COUNTY, IDAHO, BEING FURTHER DESCRIBED AS: COMMENCING AT THE NE CORNER OF SAID SECTION 10, THENCE S 00°07'58"W, 247.37 FEET TO A POINT THENCE N 89°54'22"W, 228.34 FEET TO A POINT; THENCE N 00°14'35"E, 248.86 FEET TO A POINT; THENCE S 89°31'46"E, 227.86 FEET TO THE NE CORNER OF SAID SECTION 10.

CONTAINS 1.30 ACRES (56,628.00 SQ. FT.) MORE OR LESS.

SUBJECT TO A 30 FOOT COUNTY ROAD AND UTILITY EASEMENT ALONG THE NORTHERN & EASTERN PROPERTY BOUNDARY.

## Survey #193154

#### PROPERTY DESCRIPTION

HANSEN PROPERTY

PART OF THE NE 1/4 NE1/4 NE 1/4 SECTION 10, TWP. 3N, RNG. 45E., B.M., TETON COUNTY, IDAHO, BEING FURTHER DESCRIBED AS: FROM-THE NE CORNER OF SAID SECTION 10, S 00°07'58"W, 247.37 FEET TO THE POINT OF BEGINNING; THENCE S 00°07'58"W, 172.64 FEET TO A POINT THENCE N 88°38'30"W, 225.05 FEET TO A POINT; THENCE N 88°38'30"W, 225.05 FEET TO A POINT; THENCE S 00°07'58"W, 168.19 FEET TO A POINT; THENCE S 80°07'58"W, 63.80 FEET TO A POINT; THENCE S 82°00'05"W, 88.14 FEET TO A POINT; THENCE S 82°00'05"W, 88.14 FEET TO A POINT; THENCE S 89°31'46"E, 145.57 FEET TO A POINT; THENCE S 89°31'46"E, 145.57 FEET TO A POINT; THENCE S 00°14'35"W, 13.36 FEET TO A POINT; THENCE S 89°54'22"E, 228.34 FEET TO THE POINT; OF BEGINNING.

CONTAINS 2.09 ACRES (91,040.40 SQ. FT.) MORE OR LESS.

SUBJECT TO A 30 FOOT COUNTY ROAD AND UTILITY EASEMENT ALONG THE EASTERN PROPERTY BOUNDARY.

## Survey #198964

PARCEL "A" LEGAL DESCRIPTION

PART OF THE SOUTHWEST QUARTER OF THE SOUTHWEST QUARTER OF SECTION 27, TOWNSHIP 4 NORTH, RANGE 45 EAST. OF THE BOISE MERIDIAN, TETON COUNTY, IDAHO DESCRIBED AS FOLLOWS:

COMMENCING AT THE SOUTHWEST CORNER OF SAID SECTION 27 AND RUNNING THENCE N00°00'20"E 1322.00 FEET; THENCE S89°47'05"E 769.94 FEET; THENCE S25°19'38"W 308.88 FEET; THENCE S15°49'27"E 170.74 FEET; THENCE S60°50'22"W 230.72 FEET; THENCE S00°00'00"W 46.09 FEET; THENCE S30°40'56"W 839.41 FEET TO THE SOUTH SECTION LINE OF SAID SECTION 27; THENCE ALONG SAID SECTION LINE N89°42'05"W 911.35 FEET TO THE POINT OF BEGINNING, CONTAINING 20.55 ACRES.

# Survey #198964

### PARCEL "B" LEGAL DESCRIPTION

PART OF THE SOUTHWEST QUARTER OF THE SOUTHWEST QUARTER OF SECTION 27, TOWNSHIP 4 NORTH, RANGE 45 EAST OF THE BOISE MERIDIAN, TETON COUNTY, IDAHO DESCRIBED AS FOLLOWS:

BEGINNING AT A POINT THAT IS N89°42'05"W 1313.18 FEET FROM THE SOUTH QUARTER CORNER OF SAID SECTION 27 AND RUNNING THENCE N89°42'05"W 415.54 FEET ALONG SAID SECTION LINE; THENCE N30°40'56"W 839.41 FEET; THENCE N00°00'00"W 46.09 FEET, THENCE N60°50'22"E 230.72 FEET; THENCE N15°49'27"W 170.74 FEET; THENCE N25°19'38"E 308.88 FEET; THENCE N89°47'05"E 680.68 FEET; THENCE S05°20'48"W 1329.25 FEET TO THE POINT OF BEGINNING, CONTAINING 21.63 ACRES.

# Survey #186450

#### PROPERTY DESCRIPTION

PARCEL 1

PART OF THE S 1/2 SW 1/4 OF SECTION 2, TWP. 3N, RNG. 45E., B.M., TETON COUNTY, IDAHO, BEING FURTHER DESCRIBED AS: FROM THE SOUTHWEST CORNER OF SAID SECTION 2, S 89°05'13"E, 726.00 FEET AND N 00°54'47"E, 264.00 FEET TO THE POINT OF BEGINNING;

THENCE N 00°54'47"E, 1056.00 FEET TO A POINT; THENCE S 89°05'13"E, 1848.00 FEET TO A POINT; THENCE S 00°54'47"W, 1056.00 FEET TO A POINT; THENCE N 89°05'13"W, 1848.00 FEET TO THE POINT OF BEGINNING.

LESS THE FOLLOWING DESCRIBED PROPERTY:

PART OF THE S 1/2 SW 1/4 OF SECTION 2, TWP. 3N, RNG. 45E., B.M., TETON COUNTY, IDAHO, BEING FURTHER DESCRIBED AS: FROM THE SOUTH QUARTER CORNER OF SAID SECTION 2, N 00°13'50"W, 584.05 FEET ALONG THE EAST SECTION LINE OF THE SOUTHWEST QUARTER OF SAID SECTION 2 AND N 89°05'13"W, 49.96. FEET TO THE POINT OF BEGINNING;

THENCE N 89°05'13"W, 420.00 FEET TO A POINT;

THENCE N 00°54'47"E, 90.00 FEET TO A POINT;

THENCE N 89°05'13"W, 268.00 FEET TO A POINT; THENCE 250.15 FEET ALONG A 710.00 FOOT RADIUS CURVE TO THE RIGHT WITH A 248.86 FOOT CHORD AND A CHORD BEARING OF N 78°59'37"W TO A POINT;

THENCE 295.24 FEET ALONG A 601.00 FOOT RADIUS CURVE TO THE LEFT WITH A 292.28 FOOT CHORD AND A CHORD BEARING OF N 03°24'10"W TO A POINT;

THENCE 393.70 FEET ALONG A 800.00 FOOT RADIUS CURVE TO THE RIGHT WITH A 389.74 FOOT CHORD AND A CHORD BEARING OF N 76°48'53"E TO A POINT;

THENCE S 89°05'13"E, 577.00 FEET TO THE EAST LINE OF THE COUNTY ROAD "50 WEST" RIGHT OF WAY;

THENCE S 00°54'47"W, 520.00 FEET ALONG THE COUNTY ROAD "50 WEST" RIGHT OF WAY TO THE POINT OF BEGINNING.

CONTAINS 35.03 ACRES MORE OR LESS.

# Survey #186450

#### PROPERTY DESCRIPTION

#### PARCEL 2

PART OF THE S 1/2 SW 1/4 OF SECTION 2. TWP. 3N., RNG. 45E., B.M., TETON COUNTY, IDAHO, BEING FURTHER DESCRIBED AS-FROM THE SOUTH QUARTER CORNER OF SAID SECTION 2. N 00°13'50"W, 584.05 FEET ALONG THE EAST SECTION LINE OF THE SOUTHWEST QUARTER OF SAID SECTION 2 AND N 89"05'13"W, 49.96 FEET TO THE POINT OF BEGINNING: THENCE N 89"05' 13"W, 420.00 FEET TO A POINT; THENCE N 00°54'47"E, 90.00 FEET TO A POINT; THENCE N 89°05'13"W, 268.00 FEET TO A POINT; THENCE 250.15 FEET ALONG A 710.00 FOOT RADIUS CURVE TO THE RIGHT WITH A 248.86 FOOT CHORD AND A CHORD BEARING OF N 78°59'37"W TO A POINT: THENEE 295.24 FEET ALONG A 601.00 FOOT RADIUS CURVE TO THE LEFT WITH A 292.28 FOOT CHORD AND A CHORD BEARING OF N 03°24'10"W TO A POINT THENCE 393.70 FEET ALONG A 800.00 FOOT RADIUS CURVE TO THE RIGHT WITH A 389.74 FOOT CHORD AND A CHORD BEARING OF N 76°48'53"E TO A POINT; THENCE S 89°05'13"E, 577.00 FEET TO THE EAST LINE OF THE COUNTY ROAD "50 WEST" RIGHT OF WAY; THENCE S 00°54'47"W, 520.00 FEET ALONG THE COUNTY

ROAD "50 WEST" RIGHT OF WAY TO THE POINT OF BEGINNING.

CONTAINS 9.77 ACRES MORE OR LESS.

### Survey #198850

#### PROPERTY DESCRIPTION

PART OF THE NW 1/4 SW 1/4 OF SECTION 14, TWP. 6N., RNG. 43E., B.M., TETON COUNTY, IDAHO, BEING FURTHER DESCRIBED AS: COMMENCING AT THE WEST QUARTER CORNER OF SAID SECTION 14; THENCE S 89\*40'34"E, 1326:98 FEET TO A POINT; THENCE S 00\*14'17"E, 660.19 FEET TO A POINT; THENCE N 89\*39'40"W, 1323.98 FEET TO A POINT; THENCE N 00\*29'53"W, 659.89 FEET TO THE POINT OF BEGINNING.

CONTAINS 20.08 ACRES OR MORE.

SUBJECT TO A COUNTY ROAD AND UTILITY EASEMENT ALONG THE NORTHWESTERN PROPERTY BOUNDARY.

# Survey #199598 Deed #199596

#### PROPERTY DESCRIPTION

RP04N45E263752

PART OF THE SW 1/4 NW 1/4 OF SECTION 26, TWP. 4N., RNG. 45E., B.M., TETON COUNTY, IDAHO, BEING FURTHER DESCRIBED AS: FROM THE NORTHWEST CORNER OF SAID SECTION 26, S 00°15'06"W, 1328.80 FEET TO THE POINT OF BEGINNING; THENCE S 89°50'24"E, 471.36 FEET TO A POINT; THENCE S 00°02'18"W, 261.61 FEET TO A POINT; THENCE N 88°37'13"W, 472.50 FEET TO A POINT; THENCE N 00°15'06"E, 271.55 FEET TO THE POINT OF BEGINNING.

CONTAINS 3.00 ACRES MORE OR LESS.

SUBJECT TO A 40 FOOT ROAD AND UTILITY EASEMENT ALONG THE SOUTHERN PROPERTY BOUNDARY.

SUBJECT TO A COUNTY ROAD AND UTILITY EASEMENT ALONG THE WESTERN PROPERTY BOUNDARY.

Replaces Tax # 5931

### Survey #199598 Deed #199597

#### PROPERTY DESCRIPTION

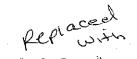
RP04N45E263753

PART OF THE SW 1/4 NW 1/4 OF SECTION 26, TWP. 4N., RNG. 45E., B.M., TETON COUNTY, IDAHO, BEING FURTHER DESCRIBED AS: FROM THE NORTHWEST CORNER OF SAID SECTION 26, S 00°15'06"W, 1328.80 FEET AND S 89°50'24"E, 471.36 FEET TO THE POINT OF BEGINNING; THENCE S 89°50'24"E, 382.67 FEET TO A POINT; THENCE S 00°17'23"W, 289.73 FEET TO A POINT; THENCE N 88°37'13"W, 381.50 FEET TO A POINT; THENCE N 00°02'18"E, 261.61 FEET TO THE POINT OF BEGINNING.

CONTAINS 2.50 ACRES MORE OR LESS.

TOGETHER WITH A 40 FOOT ROAD AND UTILITY EASEMENT ALONG THE SOUTHERN PROPERTY BOUNDARY OF RP04N45E263752 WITH 20 FEET EITHER SIDE OF CENTERLINE BEING FURTHER DESCRIBED AS: FROM THE NORTHWEST CORNER OF SAID SECTION 26, S 00°15'06"W, 1580.35 FEET TO THE POINT OF BEGINNING; THENCE S 88°37'13"E, 472,43 FEET TO THE POINT OF ENDING.

Replaces Tax # 5932



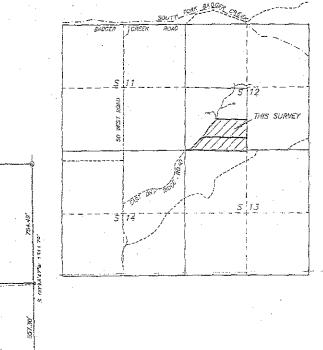
# Tax #6092 # 96

### Deed #125807

Beginning at the SW corner of the NW1/4SW1/4 of Section 25, Township 5 North, Range 45 East, Boise Meridian, Teton County, Idaho, and running East 132 feet to THE TRUE POINT OF BEGINNING; thence running East 97.5 feet; thence running North 209 feet more or less to Howard Avenue; thence West along Howard Avenue 97.5 feet; thence South 209 feet more or less to THE POINT OF BEGINNING.

Subject to reservations in United States and State Patents; existing and recorded Right-of-ways, Easements, Zoning, Building and Subdivision ordinances; Taxes and Assessments as prorated between the parties hereto.

VICINITY MAP SHOWNG SECTIONS 11, 12, 13 & 14 TSN, R45E, B.M., TETON COUNTY, IDAHG

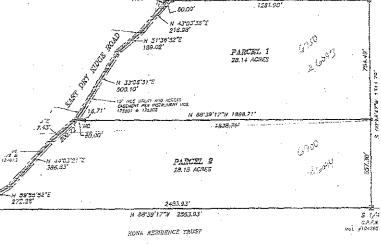


### DEED # 200100 SURVEY #200098

82.24

5.11 5.12

\$ 15



#### DESCRIPTION OF PARCEL 1

A parcel of land being part of the SW1/4 Section 12, T6N, R45E, Boise Meridian, Teton County, Idaho, more particularly described as follows;

BEGINNING at a point of the east line of said S#1/4, said point bears N 00°26'47"E, 557.30 feet from the 1/4 corner common to said Section 12 and Section 13, T6N, R45E, B.M. where is found a 5/8" diameter rebar with a 2" diameter aluminum cap inscribed "FPA LS 4561" and other appropriate details;

THENCE departing said east line, N 88'39'17"W, 1838.71 feet to a witness corner marked by a 5/8" diameter rebar with a 2 1/2" diameter aluminum cap inscribed "IDPLS 7481";

THENCE continuing, N 88°39'17<sup>°</sup>W, 60.00 feet to a point, said point lies in the approximate center of an existing gravel road;

' THENCE following the approximate center of said gravel road, through the following courses,

N 50°30'55°E, 18.71 faat;

N 33"06'31"E, 500.10 feet

N 51'36'52'E, 189.02 feet;

N 43'03'36"E, 216.98 faat;

THENCE departing said centerline, N 00°19'13"E, 37.86 feet to a point where is found a 1/2" diameter rebar with a 1" diameter yellow plastic cap inscribed "FPA LS 4551";

THENCE S 88°33'09"E, 60.00 feet to a witness corner marked by a 5/8" diameter rebar with a 2 1/2" diameter aluminum cap inscribed "IDPLS 7481";

THENCE continuing, S 88°33'09"E, 1261.90 feet to an intersection with said east line where is found a 1/2" diameter rebar with a 1" diameter yellow plastic cap inscribed "FPA LS 4561";

THENCE along said east line, S 00'26'47", 754.49 feet to the POINT OF BEGINNING;

Said parcel ENCOMPASSES an area of 28.14 acres more or laws

1100254

**GNOP** 

15.34

93

<

VICINITY MAP SECTIONS 11, 12, 13 & 14 TON, R45E, B.M., TETON COUNTY, IDAHO

59414

PO. 10

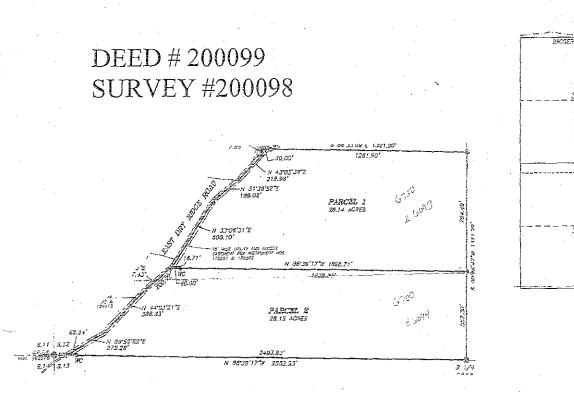
-513T - 5187 - 5156

FORK 34 DECP CHO

< 12

5 13

THIS SURVE



#### DESCRIPTION OF PARCEL 2

A parcel of land being part of the S₩1/4 Section 12, T6N, R45E, Boise Meridian, Teton County, Idaho, more particularly described as follows;

BEGINNING at a point on the south line of said Section 12, said point bears S 8839'17"E, 82.24 feet from the southwest corner of said Section 12 where is found a rebar encased in a PVC sleeve with a 2" diameter aluminum cap inscribed "AWE ENG 2860" and other appropriate details and lies in the approximate center of an existing gravel road;

THENCE departing said south line and following the approximate centerline of said gravel road through the following courses,

N 59'55'52"E, 272.26 feet;

N 44°03'21"E, 386.63 feet;

N 50'30'55"E, 200.72 feet;

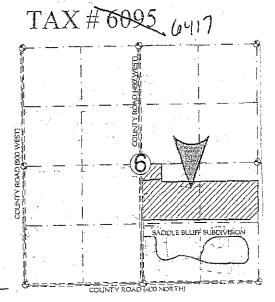
THENCE departing said centerline, S 88'39'17"E, 60.00 feet to a witness corner marked by a 5/8" diameter rebar with a 2 1/2" diameter aluminum cap inscribed "IDPLS 7481";

THENCE continuing, S 88°39'17"E, 1838.71 feet to an intersection with the east line of sold SW1/4 which is marked by a  $5/8^{\circ}$  diameter rebar with a 2  $1/2^{\circ}$ diameter aluminum cap inscribed "IDPLS 7481"

THENCE along said east line, S 00'26'47"W, 557.30 feet to the 1/4 corner common to said Section 12 and Section 13, T6N, R45E, B.M., where is found a 5/8" diameter rebar with a 2" diameter aluminum cap inscribed "FPA LS 4561" and other appropriate\_details;

THENCE along the south line of said Section 12, N 88°39'17"W, 2553.93 feet to the POINT OF BEGINNING;

Said parcel ENCOMPASSES an area of 28.15 acres more or less.



### DEED # 200010 SURVEY #200011

PART OF THE N 1/2 SE 1/4 OF SECTION 6, TWP. 5N., RNG. 45E., B.M., TETON COUNTY, IDAHO, BEING FURTHER DESCRIBED AS: COMMENCING AT THE CENTER 1/4 CORNER OF SAID SECTION 6; THENCE S 89°52'34 "E, 450.56 FEET TO A POINT; THENCE SOUTH, 290.86 FEET TO A POINT; THENCE S 88°20'00"W, 450.42 FEET TO A POINT; THENCE N 60°03'50"W, 305.25 FEET TO THE POINT OF BEGINNING.

CONTAINS 3.15 ACRES MORE OR LESS.

PROPERTY DESCRIPTION

PARCEL 1

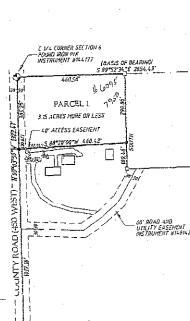
SUBJECT TO A 30 FOOT COUNTY ROAD AND UTILITY EASEMENT ALONG THE WESTERN PROPERTY BOUNDARY OF SAID PARCEL.

TOGETHER WITH A 40 FOOT ACCESS EASEMENT BEING FURTHER DESCRIBED AS: FROM THE CENTER QUARTER CORNER OF SAID SECTION 6 S 00°03'50"E, 305.25 FEET AND N 08°20'00"E, 30.01 FEET TO THE POINT OF BEELMINING; THENCE N 08°20'00"E, 92.04 FEET; THENCE S 00°03'50"E, 40.02 FEET; THENCE S 00°03'50"W, 92.04 FEET; THENCE N 00°03'50"W, 40.02 FEET TO THE POINT OF BEELMINIG. ACCESS TO THIS PARCEL IS FROM THE EXISTING ENTRANCE AT THE SOUTHWEST CORNER OF THE PROPERTY.

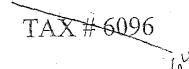
\$ 60gu

୍ବ<sup>ୁନ୍ଦି</sup>

PARCEL 2 57.55 ACRES MORE CR LESS



30' COUNTY ROAD AND UTILITY EASEMENT



#### PROPERTY DESCRIPTION

PARCEL 2 PART OF THE N 1/2 SE 1/4 OF SECTION 6, TWP. 5N., RHG. 45E., B.M., TETON COUNTY, IDAIKO, BEIMG FURTHER DESCRIBED AS: FROM THE CENTER 1/4 CORNER OF SAID SECTION 6, S 00°03'50"E, 305.25 FEET TO THE POINT OF BEGINNING; THENCE N 88"20'00"E, 460.42 FEET TO A POINT; THENCE SOUTH, 109.46 FEET TO A POINT; THENCE EAST, 2192.85 FEET TO A POINT; THENCE S 00°09'19"W, 934.26 FEET TO A POINT; THENCE N 89"42'56"W, 2649.44 FEET TO A POINT; THENCE N 09"32'50"W, 1017.16 FEET TO THE POINT OF BEGINNING.

CONTAINS 57.55 ACRES MORE OR LESS.


SUBJECT TO A 30 FOOT COUNTY ROAD AND UTILITY EASEMENT ALONG THE WESTERN PROPERTY BOUNDARY OF SAID PARCEL.

ALSO SUBJECT TO A 60 FOOT ROAD AND UTILITY EASEMENT AS DESCRIBED IN INSTRUMENT #140142

ALSO SUBJECT TO A 40 FOOT ALLESS EASEPENT BEING FUTHER DESCRIBED AS: FROM THE CENTER QUARTER CORNER OF SAID SECTION 6 S 00°03'SO'E, 305.25 FEET AND N 88°20'30'E, 30.01 FEET TO THE POINT OF BEGINNING; THENCE N 88°20'00'E, 92.04 FEET; THENCE S 00°03'50'E, 40.02 FEET;

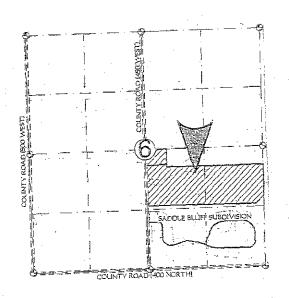
THENCE 5 80°20'00"W, 92.04 FEET;

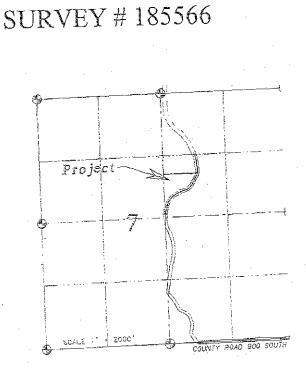
THENCE N 00°03'50"W, 40.02 FEET TO THE POINT OF BEGINNING. SUBJECT TO A 40 FOOT WIDE X 60 FOOT LOWS ACCESS EASEMENT AT THE EXISTING EASEMENT ON THE MORTHWEST CORNER, TO ACCESS INTO THE PARCEL ON THE NORTH.



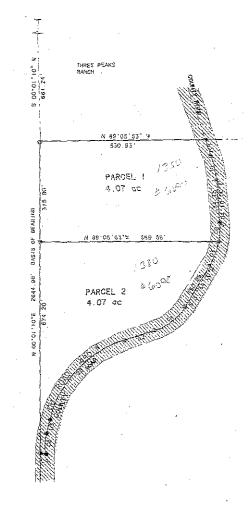
N 89 47 55 W 2549.44

### DEED # 200009 SURVEY #200011



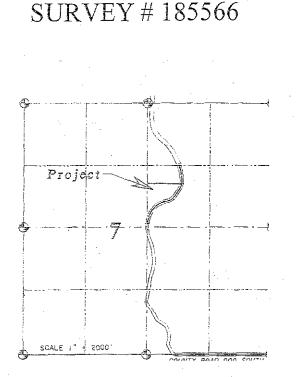


DEED # 185568

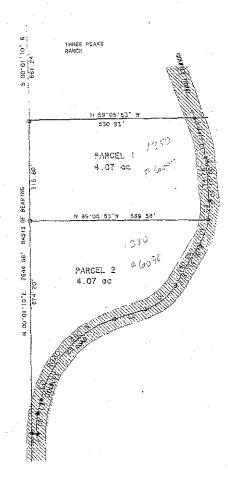


#### PROPERTY DESCRIPTION Purcel |

A PORTION OF THE W 1/2 NE 1/4 SEC 7, TWP. 3 N., RNG. 45E., B.M., TETON COUNTY, IDAHO, BEING FURTHER DESCRIBED AS: FROM THE NORTH 1/4 CORNER OF SAID SECTION 7, S 00°01'10" W, 861.24 FEET TO THE POINT OF BEGINNING: THENCE S 89°05'53" E, 530.83 FEET TO'A POINT IN THE CENTER OF COUNTY ROAD "45C W": THENCE S 19°41'00" E, 47.18 FEET ALONG COUNTY ROAD "450 W": THENCE 79.51 FEET ALONG A 293.60 FOOT RADIUS CURVE TO THE RIGHT WITH A CENTRAL ANGLE OF 15°31'00" AND A 79.27 FOOT CHORD, BEARING S 11°55'30" E: THENCE S 04°10'00" E, 134.75 FEET ALONG COUNTY ROAD "450 W": THENCE 60.30 FEET ALONG A 232.67 FOOT RADIUS CURVE TO THE RIGHT WITH A CENTRAL ANGLE OF 14°51'02" AND A 60.14 FOOT CHORD, BEARING S 03°15'31" W: THENCE N 89°05'53" W, 569.58 FEET TO A POINT ON THE WEST LINE OF THE NE 1/4 OF SAID SECTION 7. THENCE N 00°01'10" E, 315.80 FEET TO THE POINT OF BEGINNING. CONTAINS 4.07 ACRES MORE OR LESS.

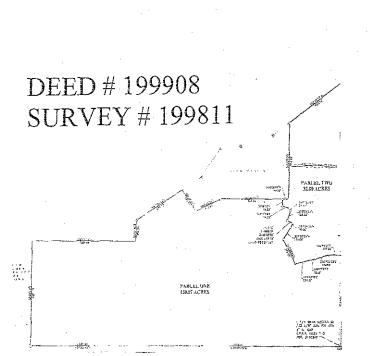


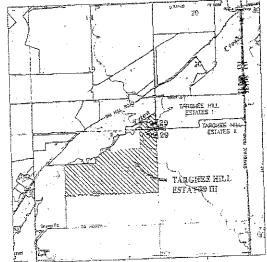
DEED # 185569



#### PROPERTY DESCRIPTION Parcel 2

A PORTION OF THE W 1/2 NE 1/4 SEC 7, TWP. 3 N., RNG. 45E., B.M., TETON COUNTY, IDAHO, BEING FURTHER DESCRIBED AS: FROM THE NORTH 1/4 CORNER OF SAID SECTION 7. S 00°01'10" W. 977.04 FEET TO THE POINT OF BEGINING: THENCE S 89'05'53" E. 569.58 FEET TO A POINT IN THE CENTER OF COUNTY ROAD "450 W": THENCE 84.80 FEET ALONG A 232.67 FOOT RADIUS CURVE TO THE RIGHT WITH A CENTRAL ANGLE OF A 20\*52'58" AND A 84.33 FOOT CHORD BEARING S 21\*07'31" W: THENCE S 31°34'00" ₩. 150.25 FEET ALONG COUNTY ROAD "450 ₩": THENCE 124.07 FEET ALONG A 168.52 FOOT RADIUS CURVE TO THE RIGHT WITH A CENTRAL ANGLE OF 42°11'00" AND A 121.29 FOOT CHORD, BEARING S 52°39'30" W; THENCE S 73.45'00" W. 102.56 FEET ALONG COUNTY ROAD "450 W": THENCE 363.39 FEET ALONG A 349.93 FOOT RADIUS CURVE TO THE LEFT WITH A CENTRAL ANGLE OF 59°30'00" AND A 347.28 FOOT CHORD, BEARING S 44'00'00" W; THENCE S 14°15'00" W. 44.20 FEET ALONG COUNTY ROAD "450 W": THENCE 64.35 FEET ALONG A 147.39 FOOT RADIUS CURVE TO THE LEFT WITH A CENTRAL ANGLE OF 25"OO'50" AND A 63.84 FOOT CHORD, BEARING S 01"44'35" W: THENCE N 89°05'53" W. 11.74 FEET TO THE WEST LINE OF THE NE 1/4 OF SAID SECTION 7: THENCE N 00'01'10" E, 674.20 FEET TO THE POINT OF BEGINNING. CONTAINS 4.07 ACRES MORE OR LESS.





#### PARCEL TWO

A PARCEL OF LAND LOCATED IN A PORTION OF THE NORTHEAST QUARTER OF SECTION 30, AND A PORTION OF THE SOUTHEAST QUARTER OF SECTION 19, TOWNSHIP 5 NORTH, RANGE 48 EAST OF THE BOISE MERIDIAN, TETON COUNTY, IDAHO AND MORE PARTICULARLY DESCRIBED AS FOLLOWS:

BEGINNING AT THE NORTHEAST CORNER OF SAID SECTION 30, SAID CORNER IS MONUMENTED WITH A 5/8 INCH IRON ROD WITH A 2 INCH ALUMINUM CAP;

THENCE N00\*02'52"E 700.03 FEET TO A 5/8 INCH REBAR WITH ALUMINUM CAP INSCRIBED "NELSON ENGR PLS 11543"; THENCE S52\*40'57"W 890.10 FEET TO A 5/8 INCH REBAR WITH ALUMINUM CAP INSCRIBED "NELSON ENGR PLS 11543"; THENCE S00\*00'00"E 953.40 FEET TO A 5/8 INCH REBAR WITH ALUMINUM CAP INSCRIBED "NELSON ENGR PLS 11543"; THENCE N90\*00'00"W 80.38 FEET TO A 5/8 INCH REBAR WITH ALUMINUM CAP INSCRIBED "NELSON ENGR PLS 11543"; THENCE S00\*00'00"E 89.30 FEET TO A 5/8 INCH REBAR WITH ALUMINUM CAP INSCRIBED "NELSON ENGR PLS 11543"; THENCE S00\*00'00"E 89.03 FEET TO A 5/8 INCH REBAR WITH ALUMINUM CAP INSCRIBED "NELSON ENGR PLS 11543"; THENCE S00\*00'00"E 89.03 FEET TO A 5/8 INCH REBAR WITH ALUMINUM CAP INSCRIBED "NELSON ENGR PLS 11543"; THENCE S73\*14'28"E 94.39 FEET TO A 5/8 INCH REBAR WITH ALUMINUM CAP INSCRIBED "NELSON ENGR PLS 11543"; THENCE S27\*18'33"E 31.11 FEET TO A 5/8 INCH REBAR WITH ALUMINUM CAP INSCRIBED "NELSON ENGR PLS 11543"; THENCE S27\*18'33"E 31.11 FEET TO A 5/8 INCH REBAR WITH ALUMINUM CAP INSCRIBED "NELSON ENGR PLS 11543"; THENCE S16\*02'53"W 132.30 FEET TO A 5/8 INCH REBAR WITH ALUMINUM CAP INSCRIBED "NELSON ENGR PLS 11543"; THENCE S00\*00'553"W 132.30 FEET TO A 5/8 INCH REBAR WITH ALUMINUM CAP INSCRIBED "NELSON ENGR PLS 11543"; THENCE S00\*0553"W 132.30 FEET TO A 5/8 INCH REBAR WITH ALUMINUM CAP INSCRIBED "NELSON ENGR PLS 11543"; THENCE S00.00 FEET, A CHORD BEARING OF S66\*31'35"E AND TO WHICH BEGINNING RADIAL LINE BEARS N19\*22'00"E; THENCE SOUTHEASTERLY 72.83 FEET ALONG SAID CURVE THROUGH A CENTRAL ANGLE OF 08\*12'50" TO A 5/8 INCH REBAR WITH ALUMINUM CAP INSCRIBED "NELSON ENGR PLS 11543";

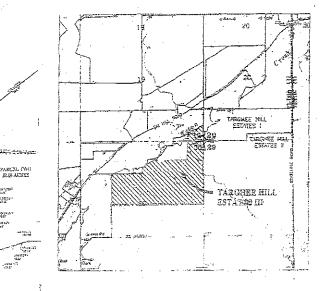
THENCE ON A NON-TANGENT LINE S27"34'50"W 60.00 FEET TO A 5/8 INCH REBAR WITH ALUMINUM CAP INSCRIBED "NELSON ENGR PLS 11543";

THENCE S20°32'53"W 179.09 FEET TO A 5/8 INCH REBAR WITH ALUMINUM CAP INSCRIBED "NELSON ENGR PLS 11543"; THENCE S27°08'25"E 345.84 FEET TO A 5/8 INCH REBAR WITH ALUMINUM CAP INSCRIBED "NELSON ENGR PLS 11543"; THENCE N74°40'16"E 204.37 FEET TO A 5/8 INCH REBAR WITH ALUMINUM CAP INSCRIBED "NELSON ENGR PLS 11543"; THENCE N76°16'27"E 60.02 FEET TO A 5/8 INCH REBAR WITH ALUMINUM CAP INSCRIBED "NELSON ENGR PLS 11543"; THENCE N76°16'27"E 60.02 FEET TO A 5/8 INCH REBAR WITH ALUMINUM CAP INSCRIBED "NELSON ENGR PLS 11543"; THENCE N74°59'28"E 180.98 FEET TO A 5/8 INCH REBAR WITH ALUMINUM CAP INSCRIBED "NELSON ENGR PLS 11543"; THENCE S89°46'51"E 177.98 FEET TO A 5/8 INCH REBAR WITH ALUMINUM CAP INSCRIBED "NELSON ENGR PLS 11543"; THENCE S89°46'51"E 177.98 FEET TO A 5/8 INCH REBAR WITH ALUMINUM CAP INSCRIBED "NELSON ENGR PLS 11543"; THENCE S89°46'51"E 177.98 FEET TO A 5/8 INCH REBAR WITH ALUMINUM CAP INSCRIBED "NELSON ENGR PLS 11543"; THENCE S89°46'51"E 177.98 FEET TO A 5/8 INCH REBAR WITH ALUMINUM CAP INSCRIBED "NELSON ENGR PLS 11543"; THENCE S89°46'51"E 177.98 FEET TO A 5/8 INCH REBAR WITH ALUMINUM CAP INSCRIBED "NELSON ENGR PLS 11543";

THENCE NO0°13'09"E 1493.71 FEET ALONG THE EAST LINE OF THE NORTHEAST QUARTER OF SAID SECTION 30 TO THE POINT OF BEGINNING.

THIS DESCRIPTION CONTAINS 32.00 ACRES MORE OR LESS.

THE BASIS OF BEARING FOR THIS DESCRIPTION IS NO0°13'09"E FOR THE EAST LINE OF THE NORTHEAST QUARTER OF SAID SECTION 30



#### PARCEL ONE

PARCES ON 139.97 ACRE

DEED #

SURVEY # 199811

A PARCEL OF LAND LOCATED IN A PORTION OF THE SOUTHEAST QUARTER OF THE NORTHWEST QUARTER AND A PORTION OF THE NORTHEAST QUARTER OF SECTION 30, TOWNSHIP 5 NORTH, RANGE 46 EAST OF THE BOISE MERIDIAN, TETON COUNTY, IDAHO AND MORE PARTICULARLY DESCRIBED AS FOLLOWS:

يون يرة الإردونية رويد المروكاتين

BEGINNING AT THE EAST CORNER OF SAID SECTION 30, SAID CORNER IS MONUMENTED WITH A 5/8 INCH IRON PIN WITH A 2 INCH ALUMINUM CAP:

THENCE N89"37'49"W 2,668.01 FEET ALONG THE SOUTH LINE OF THE NORTHEAST QUARTER OF SAID SECTION 30 TO A REBAR AND ALUMINUM CAP INSCRIBED "AW ENG 2850":

THENCE N89°38'49"W 1,339.45 FEET ALONG THE SOUTH LINE OF THE NORTHEAST QUARTER OF SAID SECTION 30 TO A REBAR AND ALUMINUM CAP INSCRIBED "AW ENG 2860";

THENCE N00°21'22"E 1,321.73 FEET:

THENCE S89°27'12"E 1.332.98 FEET TO A REBAR AND ALUMINUM CAP INSCRIBED "AW ENG 2860";

5,0072

322

THENCE N01°12'16"E 259.29 FEET TO A REBAR AND ALUMINL'M CAP INSCRIBED "AW ENG 2860".

THENCE N57°04'44"E 691.13 FEET TO A 5/8 INCH REBAR WITH ALUMINUM CAP INSCRIBED "NELSON ENGR PLS 11543"; THENCE \$34°26'11"E 317.41 FEET TO A 5/8 INCH REBAR WITH ALUMINUM CAP INSCRIBED \*NELSON ENGR PLS 11543\*; THENCE N64°44'32"E 352.01 FEET TO A 5/8 INCH REBAR WITH ALUMINUM CAP INSCRIBED "NELSON ENGR PLS 11543". THENCE N90°00'00'E 805.25 FEET TO A 5/8 INCH REBAR WITH ALUMINUM CAP INSCRIBED "NELSON ENGR PLS 11543"; THENCE S00°00'00"E 89.03 FEET TO A 5/8 INCH REBAR WITH ALUMINUM CAP INSCRIBED "NELSON ENGR PLS 11543"; THENCE \$73°14'28'E 94.39 FEET TO A 5/8 INCH REBAR WITH ALUMINUM CAP INSCRIBED "NELSON ENGR PLS 11543"; THENCE S27°18'33'E 31.11 FEET TO A 5/8 INCH REBAR WITH ALUMINUM CAP INSCRIBED "NELSON ENGR PLS 11543": THENCE \$16°02'53"W 132.30 FEET TO THE BEGINNING OF A NON-TANGENT CURVE CONCAVE TO THE SOUTHWEST HAVING A RADIUS OF 508.00 FEET, A CHORD BEARING OF \$66°31'35'E AND TO WHICH BEGINNING RADIAL LINE BEARS N19°22'00"E;

THENCE SOUTHEASTERLY 72.83 FEET ALONG SAID CURVE THROUGH A CENTRAL ANGLE OF 08°12'50" TO A 5/8 INCH REBAR WITH ALUMINUM CAP INSCRIBED "NELSON ENGR PLS 11543":

THENCE ON A NON-TANGENT LINE \$27°34'50"W 60.00 FEET TO A 5/8 INCH REBAR WITH ALUMINUM CAP INSCRIBED "NELSON ENGR PLS 11543";

THENCE \$30°32'53"W 179.09 FEET TO A 5/8 INCH REBAR WITH ALUMINUM CAP INSCRIBED "NELSON ENGR PLS 11543"; THENCE \$27°08'25"E 345.84 FEET TO A 5/8 INCH REBAR WITH ALUMINUM CAP INSCRIBED "NELSON ENGR PLS 11543"; THENCE N74°40'16"E 204.37 FEET TO A 5/8 INCH REBAR WITH ALUMINUM CAP INSCRIBED "NELSON ENGR PLS 11543"; THENCE N76°16'27'E 60.02 FEET TO A 5/8 INCH REBAR WITH ALUMINUM CAP INSCRIBED "NELSON ENGR PLS 11543"; THENCE N74°59'28"E 180.98 FEET TO A 5/8 INCH REBAR WITH ALUMINUM CAP INSCRIBED "NELSON ENGR PLS 11543". THENCE \$89"46"51"E 177.98 FEET TO TO A 5/8 INCH REBAR WITH ALUMINUM CAP INSCRIBED "NELSON ENGR PLS 11543"

AND THE EAST LINE OF THE NORTHEAST QUARTER OF SAID SECTION 30; THENCE S00°13'09"W 1157.01 FEET ALONG THE EAST LINE OF THE NORTHEAST QUARTER OF SAID SECTION 30 TO THE POINT OF BEGINNING.

THIS DESCRIPTION CONTAINS 139.97 ACRES MORE OR LESS.

THE BASIS OF BEARING FOR THIS DESCRIPTION IS S00°13'09"W FOR THE EAST LINE OF THE NORTHEAST QUARTER OF SAID SECTION 30

# Deed #201443 Survey #201444

#### PROPERTY DESCRIPTION

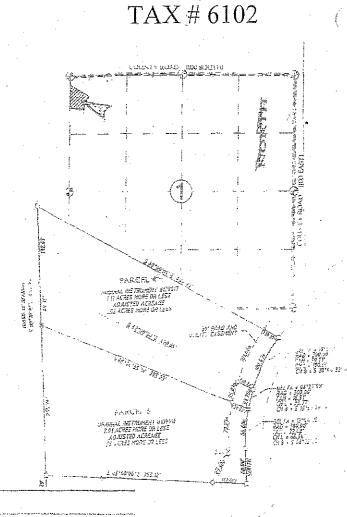
PARCEL 2

PART OF THE SE 1/4 NW 1/4 OF SECTION 31, TWP. 4N., RNG. 45E., B.M., TETON COUNTY, IDAHO, BEING FURTHER DESCRIBED AS: FROM THE CENTER 1/4 CORNER OF SAID SECTION 31, S 00°36'49"W, 1325.17 FEET, N 89°22'15"W, 1316.13 FEET, N 00°29'58"E, 1324.60 FEET AND N 00°39'50"E, 1045.52 FEET TO THE POINT OF BEGINNING; THENCE N 00°39'50"E, 231.00 FEET TO A POINT; THENCE S 89°26'05"E, 470.67 FEET TO A POINT; THENCE S 00°39'50"W, 231.00 FEET TO A POINT; THENCE N 89°26'05"W, 470.67 FEET TO THE POINT OF BEGINNING.

CONTAINS 2.50 ACRES MORE OR LESS.

SUBJECT TO A COUNTY ROAD AND UTILITY EASEMENT ALONG THE NORTHERN PROPERTY BOUNDARY OF SAID PARCEL.

### DEED # 200243 SURVEY # 200245



#### PROPERTY DESCRIPTION

#### PARCEL 4

A PART OF GOVERNMENT LOT 4, SECTION 1, TWP. 4N., RNG. 45E., B.M., TETON COUNTY, IDAHO, BEING FURTHER DESCRIBED AS: FROM THE NORTHWEST CORNER OF SAID SECTION 1, S 00°10'19"E, 261.54 FEET TO THE POINT OF BEGINNING; THENCE 5 60°00'00"E, 484.93 FEET TO A POINT; THENCE 5 60°00'00"E, 484.93 FEET TO A POINT; THENCE 100.47 FEET ALONG A 300.00 FOOT RADIUS CURVE TO THE LEFT WITH A CENTRAL ANGLE OF 19°11'20" AND A CHORD BEARING OF S 28°46'53"W TO A POINT; THENCE 33.78 FEET ALONG A 300.00 FOOT RADIUS CURVE TO THE LEFT WITH A CENTRAL ANGLE OF 06°27'09" AND A CHORD BEARING OF S 15°57'39"W TO A POINT; THENCE N 66°04'35"W, 395.93 FEET TO A POINT; THENCE N 66°04'35"W, 395.93 FEET TO A POINT;

#### CONTAINS 1.56 ACRES MORE OR LESS.

SUBJECT TO A 30 FOOT ROAD AND UTILITY EASEMENT : ALONG THE SOUTHERN PROPERTY BOUNDARY.

### DEED # 200242 SURVEY # 200245



PARCELE

A PART OF GOVERNMENT LOT 4, SECTION 1, TWP. 4N., RNG. 45E., B.M., TETON COUNTY, IDAHO, BEING FURTHER DESCRIBED AS: FROM THE NORTHWEST CORNER OF SAID SECTION 1, S 00°10'19"E, 463.56 FEET TO THE POINT OF BEGINNING; THENCE 5 66°04'35"E, 395.93 FEET TO A POINT; THENCE 56.68 FEET ALONG A 300.60 FOOT RADIUS CURVE TO THE LEFT WITH A CENTRAL ANGLE OF 12°44'05" AND A CHORD BEARING OF S 06°22'02"W TO A POINT; THENCE SOUTH, 60.00 FEET TO A POINT; THENCE N 85°00'00"W, 355.12 FEET TO A POINT; THENCE N 85°00'00"W, 355.12 FEET TO A POINT;

TAX # 6103

e(7 1)

CONTAINS 1.56 ACRES MORE OR LESS.

SUBJECT TO A 30 FOOT ROAD AND UTILITY EASEMENT ALONG THE SOUTHERN PROPERTY BOUNDARY.

### Deed #151544

Commencing at a point that is North 33 feet and North 89°46'04'' West 671.57 feet from the Southeast corner of the Southwest ½ Southeast ½ os Section 2, Township 3 North, Range 45 East, Boise Meridian, Teton County, Idaho, and running thence North 89°46'04'' West 105.97 feet to a point; Thence North 01°29'51'' East 228.92 feet to a point; thence East 99.99 feet to a point; Thence South 229.27 feet to the point of beginning.

SUBJECT TO all easements, right of ways, covenants, restrictions, reservations, applicable building and zoning ordinances and use regulations and restrictions of record, and payment of accruing present year taxes and assessments as agreed to by parties above.

### Deed #179103

#### EXHIBIT "A"

PARCEL "A" of the Boundary Adjustment Land Split recorded February 27, 2003 as Instrument No. 153306, more particularly described as follows:

FROM THE SOUTH 1/4 CORNER OF SAID SECTION 2. TOWNSHIP 3 NORTH, RANGE 45 EAST, BOISE MERIDIAN, TETON COUNTY, IDAHO S 89°46' 04" E. 357.92 FEET TO A POINT; THENCE N 00°11' 09" E. 139.10 FEET TO THE TRUE POINT OF BEGINNING; THENCE N 00° 11' 09" E. 122.00 FEET TO A POINT; THENCE EAST. 185.96 FEET TO A POINT; THENCE S 00° 59' 00" W. 122.00 FEET TO A POINT; THENCE S 89° 59' 41" W. 184.26 FEET TO THE POINT OF BEGINNING.

SUBJECT TO AND TOGETHER WITH A 60 FOOT ACCESS EASEMENT ALONG THE EAST PROPERTY LINE.

### Deed #197116

#### Tract No. 1:

Parcel "B" of the boundary adjustment land split recorded February 27, 2003 as Instrument No. 153306, more particularly described as follows:

From the South Quarter corner of said Section 2, Township 3 North, Range 45 East, Boise Meridian, Teton County, Idaho South 89°46'04" East, 357.92 feet to the True Point of Beginning;

Thence North 00°11'09" East, 139.10 feet to a point;

Thence North 89°59'41" East, 184.26 feet to a point;

Thence South 00°59'00" West 139.87 feet to a point;

Thence North 89°46'04" West, 182.31 fee4t to the Point of Beginning.

### Survey #125300

LOT IA

THE E 1/2 LOT 1, BLOCK 19, CITY OF DRIGGS, LOCATED WITHIN SECTION 26, TWP. 5N., RNG. 45E., B.M., TETON COUNTY, IDAHO, BEING FURTHER DESCRIBED AS; COMMENCING AT THE NE CORNER OF BLOCK 19: THENCE SOUTH, 107.25 FEET TO A POINT; THENCE N 89'57'00"W, 107.25 FEET TO A POINT; THENCE NORTH, 107.25 FEET TO A POINT; THENCE S 89'57'00"E, 107.25 FEET TO THE POINT OF BEGINNING.

CONTAINS 0.26 ACRE. MORE OR LESS.

### Survey #125300

#### LOTIB

THE W 1/2 LOT 1, BLOCK 19, CITY OF DRIGGS, LOCATED WITHIN SECTION 26, TWP. 5N.. RNG. 45E.. B.M.. TETON COUNTY, FROM THE NE CORNER OF BLOCK 19, THENCE N 89\*57'00"W, 107.25 FEET ALONG THE NORTH LINE OF SAID BLOCK 19 TO THE TRUE POINT OF BEGINNING: THENCE SOUTH. 107.25 FEET TO A POINT; THENCE N 89\*57'00"W, 107.25 FEET TO A POINT; THENCE NORTH, 107.25 FEET TO A POINT; THENCE S 89\*57'00"E, 107.25 FEET TO THE POINT OF BEGINNING.

CONTAINS 0.26 ACRE, MORE OR LESS.

### Survey #114437

PARCEL |

A PORTION OF THE SE 1/4 SECTION 10. TWP. 3N., RNG. 45E. B.M., TETON COUNTY, IDAHO, BEING DESCRIBED AS: BEGINNING AT A POINT WHICH LIES S 00° 02'00"E, 288.38 FEET FROM THE E 1/4 CORNER OF SAID SECTION 10, THE TRUE POINT OF BEGINNING: THENCE S 00° 02'00"E. 1196.62 FEET ALONG THE EASTERN SECTION LINE TO A POINT; THENCE N 89° 39'04"W, 1735.43 FEET TO A POINT ON HIGHWAY RIGHT-OF-WAY; THENCE N 34°12'49"E. 1441.06 FEET ALONG SAID RIGHT-OF-WAY TO A POINT; THENCE S 89° 39'04"E, 924.44 FEET TO THE POINT OF BEGINNING. CONTAINS 36.53 ACRES MORE OR LESS. SUBJECT TO A COUNTY ROAD AND UTILITY EASEMENT ALONG THE EASTERN PROPERTY LINE.

# Survey #200384 Deed #200375

#### PARCEL 1

PART OF THE SW 1/4 SECTION 13, TWP. 3N., RNG. 45E., B.M., TETON COUNTY, IDAHO, BEING FURTHER DESCRIBED AS: FROM THE SOUTHWEST CORNER OF SAID SECTION 13, S 89°41'18"E, 575.84 FEET, N 00°01'09"W, 2639.27 FEET, S 89°44'00"E, 1249.39 FEET AND S 46°26'37"E, 1119.78 FEET TO THE POINT OF BEGINNING, BEING S 00°05'13"E, 767.83 FEET FROM THE CENTER 1/4 CORNER OF SAID SECTION 13; THENCE S 00°05'13"E, 294.75 FEET TO A POINT; THENCE WEST, 300.45 FEET TO A POINT; THENCE NORTH, 580.00 FEET TO A POINT; THENCE S 46°26'37"E, 413.97 FEET TO THE POINT OF BEGINNING.

CONTAINS 3.01 ACRES (131,278 SQ. FT.) MORE OR LESS.

SUBJECT TO A 20 FOOT IRRIGATION AND UTILITY EASEMENT ALONG THE SOUTHERN BOUNDARY OF SAID PROPERTY.

# Survey #200436 Deed #200437

#### <u>TRACT 1</u>

COMMENCING at the West One—Quarter Corner of said Section 19; Thence SOO'28'31"W, 332.03 feet along the west line of said Section 19 to the northwest corner of said parcel of record in Instrument #185731 and Instrument #190444 being the POINT OF BEGINNING of this description of said Tract;

Thence S89°55'22"E, 125.00 feet along the north boundary of said record parcel;

Thence S50°30'04"E, 522.77 feet to the intersection with the south boundary of said record pardel;

Thence N89'56'58"W, 531.15 feet along said south boundary to the southwest corner of said record parcel, which lies on the west line of said Section 19;

Thence NOO'28'31"E, 332.23 feet along the west boundary of said record parcel and the west line of said Section 19 to the POINT OF BEGINNING; said TRACT contains 2.50 ACRES more or less; said TRACT is monumented as shown on this map.

# Survey #200436 Deed #200438

#### TRAGT 2

COMMENCING at the West One—Quarter Corner of said Section 19; Thence SOO'28'31"W, 332.03 feet along the west line of said Section 19 to the northwest corner of said parcel of record in Instrument #185731 and Instrument #190444;

Thence S89'55'22"E, 125.00 feet along the north boundary of said record parcel to the POINT OF BEGINNING of this description of said Tract;

Thence S89°55'22"E, 640.35 feet continuing along said north boundary to the northeast corner of said record parcel; Thence S00°22'08"W, 331.87 feet along the east boundary of

said record parcel to the southeast corner of said record parcel; Thence N89 56 58"W, 234.82 feet along the south boundary of said record parcel;

Thence N50'30'04"W, 522.77 feet to the POINT OF BEGINNING; Subject to a 35 foot access and utility easement along the south and east boundary of said Tract.

said TRACT contains 3.33 ACRES more or less; said TRACT is monumented as shown on this map.

# Deed #200562 Survey #200564

Commencing at a BLM Brass CAP at the the Northeast corner of Section 2, Township 6 North, Range 45 East of the Boise Baseline Meridian, Teton County, Idaho; thence N 86\*58'00" W 70.00 feet; thence South 426.00 feet to the true point of beginning; thence N 86\*58'00" W 266.70'; thence S 00\*00'00" 329.62'; thence N 84\*18'39" E 39.04' to a point of curvature; thence 23.28 along a curve to the right, said curve having a central angle of 26\*40'37", a radius of 50' and a chord that bears S 82\*21'02" E 23.07'; thence S 69\*00'44" E 55.11' to a point of curvature; thence 612.72 feet along a curve to the left, said curve having a central angle of 35\*06'23", a radius of 1000' and a chord that bears S 86\*33'55" E 603.18 feet; thence N 75\*52'54" E 139.84 feet; thence N 00\*06'03" E 300.45 feet; thence N 86\*28'35" W 586.19 feet to the point of beginning. Containing 7.035 Acres.

This survey crosses Sec 1 & 2 in T6N R45E and also Sec 35 & 36 in T7N R45E. This tax number has two RP#'s in Sec 1 & 2.

# Deed #200563 Survey #200564

Beginning at a point that lies N 86°58'00" W 70.00 feet from the Northeast corner of Section 2, Township 6 North, Range 45 East of the Boise Baseline Meridian, Teton County, Idaho, and running thence South 426.00 feet; thence S 86°28'35" E 586.19 feet; thence N 00°06'03" E 71.69'; thence N 37°40'55" W 77.61'; thence N 42°55'13" W 431.46'; thence N 46°24'55" W 337.89'; thence S 00°12'29" E 220.00' to the point of beginning. Containing 5.00 Acres.

This survey crosses Sec 1 & 2 in T6N R45E and also Sec 35 & 36 in T7N R45E. This tax number has four RP#'s in Sec 1 & 2 also Sec 35 & 36.

# DEED # 200624 SURVEY # 200596

### PROPERTY DESCRIPTION

PARCEL 1

PART OF THE N 1/2 SE 1/4 NW 1/4 OF SECTION 6, TWP. 5N., RNG. 45E, B.M., TETON COUNTY, IDAHO, BEING FURTHER DESCRIBED AS: FROM THE N 1/4 CORNER OF SAID SECTION 6, S 00°03'34"E, 1316.46 FEET TO THE POINT OF BEGINNING; THENCE S 00°03'34"E, 495.46 FEET TO A POINT; THENCE S 00°00'56"E, 495.46 FEET TO A POINT; THENCE N 00°00'56"E, 495.46 FEET TO A POINT; THENCE N 00°00'56"E, 495.46 FEET TO A POINT; THENCE N 09°56"16"E, 1318.44 FEET TO THE POINT OF BEGINNING.

CONTAINS 15.00 ACRES MORE OR LESS.

SUBJECT TO A COUNTY ROAD AND UTILITY EASEMENT ALONG THE EASTERN BOUNDARY OF SAID PROPERTY.

### DEED # 200623 SURVEY # 200596

#### PROPERTY DESCRIPTION

PARCEL 2

PART OF THE SE 1/4 NW 1/4 OF SECTION 6 TWP 5N, RNG 45E, B.M., TETON COUNTY, IDAHO, BEING FURTHER DESCRIBED AS: FROM THE CENTER 1/4 CORNER OF SAID SECTION 6, N 00°03'34"E, 435 00 FEET TO THE POINT OF BEGINNING; THENCE N 89°53'22"W, 500 00 FEET TO A POINT; THENCE S 00°03'34"E, 435 00 FEET TO A POINT; THENCE N 89°53'22"W, 820 18 FEET TO A POINT; THENCE N 89°53'22"W, 820 18 FEET TO A POINT; THENCE N 00°00'56"E, 828.63 FEET TO A POINT; THENCE N 89°56'16"E, 1319 09 FEET TO A POINT; THENCE S 00°03'34"E, 397.62 FEET TO THE POINT OF BEGINNING.

CONTAINS 20.17 ACRES MORE OR LESS.

SUBJECT TO A COUNTY ROAD AND UTILITY EASEMENT ALONG THE EASTERN PROPERTY BOUNDARY.

# Survey #200601 Deed #200602

#### LEGAL DESCRIPTION - PARCEL 2

A parcel of land located in the SW4SE4, Section 1, Township 3 North, Range 45 east of the Boise Meridian, Teton County, Idaho and being more particularly described as follows:

Beginning at a point on the west line of the SE4 of soid Section 1 from which the South ¼ corner of soid Section 1 bears S00'05'24"E 45.00 feet; thence along soid west line N00'05'24"W 376.00 feet; thence S89'57'58"E 320.00 feet; thence S00'05'24"E 376.00 feet; thence N89'57'58"W 320.00 feet to the Point of Beginning.

Subject to a 30 foot wide County road easement along the west line of said parcel.

Said parcel contains an area of 2.76 acres, more or less.

Basis of Bearing is S89'57'58"E on the south line of the SE% Section 1; Township 3 North; Range 45 East of the Boise Meridian.

# Survey #200601 Deed #200603

#### LEGAL DESCRIPTION - PARCEL 1

A parcel of land located in the SWASEA, Section 1, Township 3 North, Range 45 east of the Boise Meridian, Teton County, Idaho and being more particularly described as follows:

The N&SW4SE4, SW4SW4SE4, N&SE4SW4SE4, Excepting the following described parcel:

Beginning at a point on the west line of the SE% of said Section 1 from which the South ½ corner of said Section 1 bears S00\*05\*24\*E 45.00 feet; thence along said west line N00\*05\*24\*W 376.00 feet; thence S89\*57\*58\*E 320.00 feet; thence S00\*05\*24\*E 376.00 feet; thence N89\*57\*58\*W 320.00 feet to the Point of Beginning.

Subject to a 30 foot wide County road easement along the west line of said parcel and a 16.5 foot wide Mud Lake Road Easement as recorded in Instrument #95712.

Said parcel contains an area of 32.35 acres, more or less.

Basis of Bearing is S89'57'58"E on the south line of the SE¼ Section 1; Township 3 North; Range 45 East of the Boise Meridian.

# Survey #201005 Deed #201004

#### PROPERTY DESCRIPTION

PARCEL 2 PART OF THE W 1/2 NE 1/4 OF SECTION 7, TWP. 3N., RNG. 45E., B.M., TETON COUNTY, IDAHO, BEING FURTHER DESCRIBED AS: FROM THE EAST 1/4 CORNER OF SAID SECTION 7, N 00"02'02"W, 1975.60 FEET ALONG THE EASTERN BOUNDARY OF SAID SECTION 7 AND N 89°05'53"W, 1805.49 FEET TO THE POINT OF BEGINNING; THENCE S 08"10'00"W, 471.81 FEET TO A POINT; THENCE S 87"35'00"W, 100.00 FEET TO A POINT; THENCE S 68"25'16"W, 296.66 FEET TO A POINT; THENCE 92.73 FEET ALONG A 168.52 FOOT RADIUS CURVE TO THE LEFT WITH A CENTRAL ANGLE OF 31"31"32" AND A CHORD BEARING OF N 47\*19'46"E TO A POINT; THENCE N 31\*34'00"E, 150.25 FEET TO A POINT; THENCE 145.11 FEET ALONG A 232.67 FOOT RADIUS CURVE TO THE LEFT WITH A CENTRAL ANGLE OF 35\*44'00" AND A CHORD BEARING OF N 13"42'00"E TO A POINT; THENCE N 04°10'00"W, 134.75 FEET TO A POINT; THENCE 79.51 FEET ALONG A 293.59 FOOT RADIUS CURVE TO THE LEFT WITH A CENTRAL ANGLE OF 15\*31"00" AND A CHORD BEARING OF N 11\*55'30"W TO A POINT; THENCE N 19\*41'00"W, 47.18 FEET TO A POINT; THENCE \$ 89\*05'53"E, 305.11 FEET TO THE POINT OF BEGINNING.

CONTAINS 2,90 ACRES MORE OR LESS.

SUBJECT TO A 30 FOOT COUNTY ROAD AND UTILITY EASEMENT RUNNING ALONG THE WESTERN BOUNDARY OF SAID PROPERTY.

ALSO SUBJECT TO A 20 FOOT ROAD AND UTILITY EASEMENT WITH THE CENTERLINE BEING FURTHER DESCRIBED AS: FROM THE EAST 1/4 CORNER OF SECTION 7, N 00\*02'02"W, 1975.60 FEET, N 89\*05'53"W, 2110.60 FEET, S 19\*41'00"E, 47.18 FEET, S 11\*55'30"E, 79.27 FEET TO THE POINT OF BEGINNING; THENCE S 26\*32'29"E, 392.50 FEET TO THE POINT OF ENDING.

# Survey #201005 Deed #201006

### PROPERTY DESCRIPTION

PART OF THE NE 1/4 OF SECTION 7, TWP. 3N., RNG. 45E., B.M., TETON COUNTY, IDAHO, BEING FURTHER DESCRIBED AS: COMMENCING AT THE EAST 1/4 CORNER OF SAID SECTION 7; THENCE N 89\*16'29"W, 1553.15 FEET TO A POINT; THENCE N 00"03"06"E, 300.00 FEET TO A POINT; THENCE N 89°16'29"W, 695 87 FEET TO A POINT; THENCE 176.63 FEET ALONG A 184.90 FOOT RADIUS CURVE TO THE LEFT WITH A CENTRAL ANGLE OF 54 \*43'53" AND A CHORD BEARING OF N 14\*36'04 "W TO A POINT; THENCE N 41"58'00"W, 269 40 FEET TO A POINT; THENCE 275.23 FEET ALONG A 610.05 FOOT RADIUS CURVE TO THE RIGHT WITH A CENTRAL ANGLE OF 25"51'00" AND A CHORD BEARING OF N 29\*02'30"W TO A POINT; THENCE N 16"07"00"W, 85. 10 FEET TO A POINT; THENCE 78.12 FEET ALONG A 147.39 FOOT RADIUS CURVE TO THE RIGHT WITH A CENTRAL ANGLE OF 30\*21'58" AND A CHORD BEARING OF N 00\*55'59"W TO A POINT; THENCE N 14°15'00"E, 44.20 FEET TO A POINT; THENCE 363.39 FEET ALONG A 349.93 FOOT RADIUS CURVE TO THE RIGHT WITH A CENTRAL ANGLE OF 59"30'00" AND A CHORD BEARING OF N 44\*00'00"E TO A POINT; THENCE N 73\*45'00"E, 102.56 FEET TO A POINT; THENCE 31.35 FEET ALONG A 168.52 FOOT RADIUS CURVE TO THE LEFT WITH A CENTRAL ANGLE OF 10"39'28" AND A CHORD BEARING OF N 68\*25'16"E TO A POINT; THENCE N 68"25'16"E, 296.46 FEET TO A POINT; THENCE N 87\*35'00"E, 100.00 FEET TO A POINT; THENCE N 08"10'00"E, 471.41 FEET TO A POINT; THENCE S 89°05'53"E, 1805,49 FEET TO A POINT ON THE EASTERN BOUNDARY OF SAID SECTION 7; THENCE S 00°02'02"E, 1975 60 FEET ALONG THE EASTERN BOUNDARY OF SAID SECTION 7 TO THE POINT OF BEGINNING.

CONTAINS 98.31 ACRES MORE OR LESS.

SUBJECT TO A COUNTY ROAD AND UTILITY EASEMENT RUNNING THROUGH THE WESTERN PORTION OF SAID PROPERTY.

TOGETHER WITH A 20 FOOT ROAD AND UTILITY EASEMENT WITH THE CENTERLINE BEING FURTHER DESCRIBED AS: FROM THE EAST 1/4 CORNER OF SECTION 7, N 00"02'02"W, 1975.60 FEET, N 89"05'53"W, 2110.60 FEET, S 19"41'00"E, 47.18 FEET, S 11"55'30"E, 79.27 FEET TO THE POINT OF BEGINNING; THENCE S 26"32'29"E, 392 \$0 FEET TO THE POINT OF ENDING.